Ton Frely 1966 H-L

FAULTLESS
RECORD INDEX
PATENT PENDING
STATIONERS LOOSE LEAF CO.

If the surname does not appear in full in one of the columns to the left of the alphabetical key, refer to the page indicated to the right of the alphabetical key.

STATIONERS LOOSE LEAF CO.	FORM B-FAULTLESS INDEX NO.	1	mulcated to the right of the	aipii	ibelical Rey.			
	NAMES	Page	NAMES	Page	NAMES	Page	KEY	Page
,			Hansen, Hanson, Hanssen, Hensen / Hanusa, Hanuser	47 49	Haas, Haase Hahn	41	Haa	1
			1	-	Hale, Hall, Hail	45		4
			Hass, Hasse, Hasz	41	Harm, Harms	51	<b>T T a a</b>	
			Hayes, Hays	57	Harris, Harrison	53 55	Har	3
			The state of the s		Harvey, Harvie  Heintz  Hein, Heine, Heiney, Heinz, Heim, Heinz	_ ! #		
			Heritz, Herritz	65		1 [	TTO	`
			Hewitt, Hewett Hensen, Hanson, Hansen, Hanssen	67 <b>47</b>	Heiser, Heisler Held, Heldt, Helt	61 63	$H_{ m h}^{ m e}$	5
			nensen, nanson, nansen, nanssen	47_	Hill, Hills	69		
					Hines, Hinz, Hinze, Hintz, Hine	71	$H_n^i$	7
					Holt, Holtz	73		
					Horkan	75	TTO	
					Howard	77	Hot	9
					Huerth	79		
					Hutter	81	$H_z^u$	11
					Isenberg	83	T	13
							e de transcent de describé de transcent de de transcent d	
					Jackson Jantzen Jansen, Jensen, Janzen, Janssen Jantz	85 87 89	Jan	15
			I (Va ) (Va ) I	97	Jantz, Janz Johnston, Johnston, Johnston		managaman di atam	··· · · · · · ·
·			Junge (Young) (Younge) Jung	91		1	TO	;
					Jones Jorg, Jorges (George)	93 95	$\mathbf{J}_{\mathbf{Z}}$	17
		white is the design with	**************************************		Kapelka, Kapelke	99	Same and the last of the second of the secon	· · · · · · · · · · · · · · · · · · ·
, .					Kahn, Kaun	. 101	$\mathbb{K}_{\mathrm{d}}^{\mathrm{a}}$	19
			King	7.00	Kelley, Kelly	103		
				109	Keller, Kellar	105	т∕е	(
	· .				Kindschi	107	LAk	21
	Kohlman (Coleman) Collman	123	Koenig, Koenecke, Koehnke	117	Klitzke Knutzen, Knuteson, Knudtson	: 111 .		
		٠,	Koerth, Forth	119	Knutzen, Knuteson, Knudtson Knudson, Knudsen, Knutson, Knutsen,	1.13	<b>T 7 1</b>	
			Kohl (Cole) Kohls	121	Koch (Cook) (Cooke)	115	$\mathbf{p}$	23
		,	Kruse	131	Kraemer, Kramer (Cramer) Kremer	125		
Makes and a second seco					Kraus, Krause, Krauss Krueger, Kruger, Kroger, Kroeger	127 129	$\mathbb{Z}_{\mathbf{z}}^{\mathbf{r}}$	25
			Laymen	141	Lachmond, Lachmund	133	# · · · · · · · · · · · · · · · · · · ·	
					Lang, Lange, Lang	135	1 9	G) P7
					LaRue	137	J_/G	21
			Lienel	1145	Lee, Lees	139		. <del>4</del> ;
			Lins	147	Lehman, Lehmann	11:1	Te	20
			Litscher	149	Licht, Lichte	11:3	⊥⊿K	43
								·
						<u>r</u>	1 1	21
								OI.
			Luther	155	Lucht	151		2.3
	•				Luck, Lucke	153	12Z	33
	Firms and Corporations <b>H</b>	35	Firms and Corporations I-J-K	<b>27</b>	Firms and Corporations L	<sup>11</sup> 19 <b>39</b>		
	TT .	-		. U1 :	المستخدم ال		A .	1
					Lake Belton Development Co.\ Lake Redstone Development Corp.	157 159	FIRM	1S
<del></del>				7 ** * * * * * * * * * * * * * * * * *	have bedacous beverablished outh.	127		!
				· ·		. \	ANI	)
				4 1 mm			COR	P
y ·							CON	
- ស						\		غوال الرابات و المائورات

FAULTLESS

RECORD INDEX
PATENT PENDING
STATIONERS LOOSE LEAF CO.

If the surname does not appear in full in one of the columns to the left of the alphabetical key, refer to indicated to the right of the alphabetical key.

STATIONERS LOOSE LEAF CO.	FORM B-FAULTLESS INDEX NO. 1		indicated to the right of the	alpha	betical key.	
	NAMES	Page	NAMES	Page	NAMES	Page
			Hansen, Hanson	47	Haas, Haase	41
		1	Hanusa, Hanuser	49	Hehn	43
					Hale, Hall, Hail	45
			Hass, Hasse, Hasz	41	Harm, Harms	51
			Hayes	57	Harris, Harrison	53
		:			Harvey, Harvie Heinze	_55_
			Heritz, Herritz	65	Hein, Heine, Heiney, Heinz, Heim	59
			Hewitt, Hewett	67	Heiser, Heisler	61
4			<u> </u>	·	Held, Heldt, Helt	63
			<u>'</u>		Hill, Hills Hines, Hinz, Hinze, Hintz	69
		,			nines, ninz, ninze, nintz	71
					Holt, Holtz	73
					Horkan	75
					Howard	77_
					Huerth	79
					Hutter	81
·						
					Isenberg	83
		-				· produce consumer consumer
					Jackson	85.
					Jansen, Jensen, Janzen, Janssen	87
					Jantz	89
			Junge, (Young, Younge)	97	Johnson, Johnsen, Johnston, Jonsson	. 91
					Jones Jones (Common)	93
				===	Jorg, Jorges (George)	95
				1,	Kapelka, Kapelke Kahn, Kaun	99
					Acini, Addi	101
			King	109	Kelley, Kelly	103
			vrug	10)	Keller	105
					Kindschi	107
	Kohlman (Coleman)	123	Koenig, Koenecke, Koehnke	117	Klitzke	
			the second control of	119	Knutzen, Knuteson Knudson, Knudsen, Knutson, Knutsen	113
	• •		Kohl (Cole)	121	Koch (Cook)	115
			Kruse	131	Kraemer, Kramer (Cramer)	125
					Kraus, Krause, Krauss	127
			י במשישורים ליולי לי המפשבונה מתוכר של במקובנים והיבונים. והנוסי בשרוכר יה החושים	·	Krueger, Kruger, Kroger, Kroeger	129
			Layman	141	Lachmond, Lachmund	133
				<b>4</b>	Lang, Lange	135 137
			Lingol	71	LaRue	- *
			Liegel Lins	145 147	Lee, Lees Lehman, Lehmann	139 141
			Litscher	149	Licht, Lichte	143
					entropolitico de Companyo de C	
					e a unione de prime a supple a la prime de mandre de la mandre de primer de destructivo de destructivo de la mandre de la companyo	
	and the second s			-	entre estratura e en entre proceso de la composition della composition de la composition della composi	
			Luther	155	, Lucht	151
· · · · · · · · · · · · · · · · · · ·				1	Luck, Lucke	153
				;	Luetscher	1119
	Firms and Corporations H	35	Firms and Corporations I-J-K	37	Firms and Corporations L	39
		1	· · · · · · · · · · · · · · · · · · ·		Lake Delton Development Co.	157
· · · · · · · · · · · · · · · · · · ·		Section 2015		and to promise	Lake Redstone Development Corp.	159
I de la companya del companya de la companya del companya de la companya del la companya de la c	1,					Businesses of
		1		:		
	Committee of the commit			To a different state of the sta		•
		; ;		į, i-	· · · · · · · · · · · · · · · · · · ·	

DO LOCATE NAME BY REFERENCE TO KEYTABLE IN FRONT OF THIS SECTION.

	FAULTLESS RECORD INDEX	E NAME BY REFERENCE	CE TO REYTABLE IN F	RONT OF THIS SECTION.							H. C. MILLER CO., MILWAUKEE_Y-00304
		GRANTOR    GIVEN NAMES	GIVEN NAMES	GRANTEE	1. NO. OF INSTRUMENT		OF RI	ECEPTION		1. BOOK	DESCRIPTION OF LANDS
	SURNAME	A TO K	L TO Z		2. KIND OF INSTRUMENT		DAY	HOUR C	PART F DAY	2. PAGE	
	HAEFER .	Barbara E. David_D		Farmers_& Merchants_Bank	348289 Mortgage	1966 Jan	13	8:30	AM	233 239	Land in Village of Ableman. Pt. of NE corner SE4 NW4 Sec 33-12-5; etc.
	HANGER		Margaret Ann William D.	Baraboo National Bank	Mortgage 348511 Mortgage	Jan 1966 Jan.		4:15	l li	223	Lot 5 Pt: Lot 4, Blk. 9, Original Plat, City of Baraboo. Lots 23 & 24, Hein's Add. city of Baraboo.
	HALLER	Angeline	Michael A.	Baraboo National Bank	348699	1966	1 1			233	Pt: Lot 9 & 10, Block 12 Moore & Drowns AddBarabet
A STATE OF THE PROPERTY OF THE	Augustinemen wilker (1823) 2100- Sup application of principle (1831) Substitute before the common dated like a	Carolyn	A THE STREET OF THE STREET OF THE STREET		<b>Mortgage</b>	Feb. 1966		2:45		328	Lot 4, Block 39, City of Baraboo Part: SW4-SE4 and the SE4-SE4 of Sec. 3, T 8 N, R 3 E
	HACKL	James O.	laxine_ Josephine	STATE OF WISCONSIN	Sc.Easement 348819 W.Deed	1966		_11:10		328	Sauk_CoWisetc
	HAMBRECHT, Etal	John Mine Elizabeth	Josephine	Paul J. Breunig, etux	W.Deed 348846	Feb.		3:30	PM	208 328	Village of Sauk City.  Lots 5 and 6, Block 2, Thomas' Second Addition
	HANGER	John	Patricia	Raymond W. Farrey, etux	_W.Deed			11:30_	AM.		to City of Baraboo.  Lot 6, Block 7, Post and Hoxie's Addition to the
*** **********************************	HANKE, Etal	Clara	Richard	Clara Hanke, etal	_Q.C.Deed_	Mar. 1966	l 1	_8:30		307 328	Village_of_Spring_Green
	HANKE	Clara		Clara Hanke, etal	Q.C.Deed	Mar. 1966	7	8:30	ΑМ	309 329	Lots h & 5 in Bhock 7, Post and Hoxie's Addition to Village_ofSpring_Green.
Madditionary on manufact consensations on a suppression of mades of states of the Madistry of	HANOLD	James	). The graph Martin Spronthenger Martin State Could reduce to Martin count out to the state of the same days of the	Gladys Brockman	349405 Po. of Atty.	Apr.	1 1	10:45	ΑM	55	See Record
	HAGER, Estate		Max	Ida Hager	349412 Cert.Term.	1966 Apr,	12	0بلغبال	РM	329 68	SE SW4 SW4 Sec.2 TllN R6E; SW4 SE4 SW4 except Waldo St.same section, town and range.
	HANOLD	Helen L. Gerald S.		Lake Redstone Development Corp.	349453 W.Deed	1966 Apr.		8:30	AM	_329 _ <b>11</b> 0	Part: $SW_{4}^{1}$ $SW_{4}^{1}$ and the $SE_{4}^{1}$ $SW_{4}^{1}$ , Sec. 1, Tl3N, R3E, Town of LaValle.
	HAMES, etal	Harold	,	Waýne W. Wolter, etux.	349569 W.Deed	1966		8:30		329 226	Lot 189, Hiawatha at the Dells Subdivision, Village of Lake Delton
		Eunice Gerhart		THE BARABOO NATIONAL BANK	_349640	1966		8:45_	1 1	234 614	Pt: Sec. 7, TllN R7E (Being parts of NE4 NW4)
	HAGER, Estate	Herbert		Emma Hager, etal	349699	1966	l i			329 371	$NE_{4}^{1}NW_{4}^{1}$ Sec. 34, Tlon, R5E; $SE_{4}^{1}SW_{4}^{1}$ Sec. 27, Tlon,
	HAGEN	Grace Mary	Paul A.	Fred W. Zantow, etux	Amd.F. Jat. 349717	1966	<b>}</b> . ∣	3:30 3:30	1 1	329	R5E; SW4NE4 Sec. 27, T1ON, R5E, ETC
		Grace Hary	Mary C.		W.Deed 349919	May _ 1966				.235	SE' SW Sec. 9; NE' NW . & E' NW NW of Sec. 16.
	HANLEY		Wilbur M.	_Bank_of_North_Freedom etux	Mortgage 350007 W.Deed	1966	<b>j</b> l		1 1	97 <b>329</b>	$SE_{\overline{4}}SW_{\overline{4}}SW_{\overline{4}}$ ; $SW_{\overline{4}}SE_{\overline{4}}SW_{\overline{4}}$ ; All in Sec. 2, TllN, R6E;
	HAGER	Ida		George R. Bungess Jr.	W.Deed .350083	Ма <b>у</b> 1966	24	3:00	PM	669 329	Subject to Easement.  N's NW4 SE%; N's NE4 SE%; N's NE4 SE%; S's NW4 SE%;
	HANOLD	James		_Louann_VanZelst	W.Deed		27_	4:15_	PM.	728	
	HANOLD,	James		_James_WSeymour	350084 W•Deed		27	4 <b>:1</b> 5-1	PM-	730	S, Tl. 37, Second, Tolk RSB spill to being his spill
	HANOLD	James		Henry W. Horst, etux	350085 W.Deed	May	27	4:15	М	329 732	- W≥ NW4 Sw4 Sec. 22, T12N, R5E
	HANOLD	James		_Edward_EBrush,_etux	350086 W.Deed	1966 May	27_	4:15_I	M		E'z NW' SW', Sec. 22, T12N, R5E
	HANOLD	James		Morris Fromkin	350087 W.Deed	1966 May	27_	4:15.1	PM_		-SWA SWA Sec. 22, T12N R5E
	HANOLD	James		Ben Barkin	350088 W.Deed	1966 May	27	4:15_E	-M_	329 735	Was Els Swa Sec. 22, Tlan, R5E
	HANOLD	James		_David_Fromkin	350089 W.Deed	1966 May	27	4:15-1	PM-	329 736	
	HAGENAH	Edwin G.	Margaret	John H. Hagenah	350117 W.Deed	1966 June	ı	8:30 A	M	33	Thet Way Sec. 22, T12N, R5E. Thet Way Set Sec. 114, TT3N, R2E, except the night of roadway over and across the Northwest corner ETU.
	HAGENAH	Belva John H.		Edwin G. Hagenah, etux	350118 Mortgage	1966 June			1 1	235 282	The W2 SE4 Sec. 116, TI34, R2E, except the right of of roadway over and across the Northwest corner ETC
	HAMMERMEISTER	Fred	Minnie	Frank Hummel, etux .	350188	1966		10:30.	AM	330 112	Assessor's Lot No. 69 in the Village of Lime
	HAGEN, Etal	Harley R. Andrew J., A	Loreen M.	Farmers & Merchants Bank	W.Deed 350444 Mortgage	1966 June	22	8:30	AM	235 516	Part of Lots 6 and 7, Block 2, Clark's Addition to the City of Reedsburg.
	entricingular y constitución que y a gallary en acceptanción dels generals y el especialistica entre en el dels Albertales.	a gga anggaggan ng ggap, san salahakar panar tahun a maham sama angka na maham sama na	TO SERVICE AND PARTIES AND ADDRESS OF THE PARTIE	A S A S A MANAGEMENT AND A SHARE AND	350759	1966				330	
	_HAAG,_Etal	Evangeline	t salit film t this course of the salit sali	James M. McManamy, etux	W.Deed350996	1966		_4:30_		667 331	_Lot_1, Block_8, Original Plat, Village of Plain
		Charles	7313.	Stephen Bromley	Affidavit 351025	1966		9:45		331	Pt: Block 1, Dwinnell's Add to City of Reedsburg NE NE Sec. 31, TION, RSE; SE SW Sec. 27, TION, RSE; ETC
	HAGER, Etal	Kenneth Evelyn	Ruth	Edward Hager Mutual Life Insurance	<b>G.</b> C.Deed 351026	July 1966	29	4:10	PM	236	R5E; SW4NE4 Sec. 27, TION, R5E; ETC
	HAGER	Edward	La <b>G</b> ollda	Company of New York	_Mortgage 351148	July 1966	29	4:10	PM		NEANWA Sec. 34, SEASWA Sec. 27; all in TlON, R5E; SWANEA; EASEA NWA NEASWA NWASEA Sec. 27-10-5, ETG
The control of the co	HAGERTY, Etal	e most dan ramban wak sa m <u>akamanaka kasar</u> ahasi may sa yayay atawa kan (	Leo E.	Northern Natural Gas Co. First National Bank &	Easement			8:30	AM	331 346	NELSW1: part We SW1 part Se SW1 NW2 all in Sec. 15, Tl3, R3. SELSW1 Sec. 15, Tl3 R3; Part of Lot 18, Part Lot 19, Block 2, Remington,
THE PERSON OF THE PERSON AND PERSON OF THE P	HALBACH		Richard F.	Trust Company, Baraboo	351193 Mortgage 351455	Aug.	5	11:30			Jacobs, Thomas & Prenticeos Sub. City Baraboo.  NEASWA; Part Was SWA , all Sec. 15, Tl3N, R3E;  Part SWANWA Sec. 15; Part SEANEA Sec. 16 ETC 13-3 ET
	HAGERTY	Elane Lagold Leo E.	a	Gustav A. Sefkar, etux	W.Deed	Aug.	23	9:15	AM		Part SW4NW4 Sec. 15; Part SE4NE4 Sec. 16 ETC 13-3 ET
	HALSTED	James E.	ngha maga dalah da a a a a ka	_State_of_Wisconsin	351565 _Sc. Easemen	1966 _Aug.	29	2:10.	PM.	332 332	Pt: NE NA Sec. 8, TlON R7E
	HANSCH, Estate	Grace M.		Ross Hansch, etal	Sc. Easemen 351845 F. Jdt.	Sept.	20	<b>2:</b> 30	AM	332 314	Pt: NE NA Sec. 8, TION RTE.  Part Ez SWANEZ Sec. 34, TION, RGE: Lots 50to 8  inclusive Block 3 Vil. Lyons Now West Baraboo, ETC.
	HALLER		Thelma Catter	son Lottie Hinze	351959 W.Deed	1966 Sept.	28	10:25	AM	332 466	Lot 10, Block 1, H.H. Petter's Add., City of Baraboo, (Being Part NW Sec. 1/11/6) (1/3 Int.)
	HANSCH	Frances	Ross	Mrs. Eleanor M. Woelfl	352075 W•Deed	1966 Oct.		2:30		.332 .629	Pt: E SW4 NE4 Sec.34-12-6. Interest in & to Lots 5 to 8 inc.Blk 3 Village of W. Baraboo, etc.
	HANGER, Estate, By	The state of the s	And the same super-super	William D. Hanger, etux	352273 Adm.Deed	1966		11:10		. 333	Pt: Eb SW Sec. 35. Tien R6E. City of Baraboo.
	HAJ DUK	Helen Dmytro		Farmers & Merchants State Bank, Wisconsin Dells	352484 Mortgage	1966 Nov.		8:30		237 542	Part SWANWA SEANWA Sec. 16, T13N, R6E;
	HAMBRECHT	Agnes Eldon L.	Track Production and the State of State	Farmers & Citizens Bank	352746	1966 Nov.		3:30	-	238	See: Vol. 132 Deeds Page 5; Vol. 119 Deeds P. 612; Vol. 177 Deeds P. 222; Vol. 178-P324; Vol 179 P 320;
	AND AND ADMINISTRAÇÃO DE PROPERTO DE COMPANSA DE PROPERTO DE COMPANSA DE COMPANSA DE COMPANSA DE COMPANSA DE C	THE TAX OF AMERICA AND TO A SECURITION OF STREET	Muriel		Mortgage 352811 Mortgage	1966		1:30		238	E2 SE4; SE4NE4 Sec. 31+11-7; Part SE Corner SW1NE4
	HALWEG HANGER	Donald Cecile	Raymond	Bank of Prairie du Sac Lester L. Horstman, etux	352988	1966				334	Sec. 31. Part SWanE Sec. 8, Ti2N, R6E
				-	W.Deed 353042	Dec. 1966		9:45		334	
	HAGERTY	James M.	Louise	LaVerne Richards, etal	W. Deed. 353098	1966		2:10		238	Lot 1; Block 3, in Hennebergia Add., Vil. of LaValle
	HAMACHER',	Glenn L. Clara	Mary E,	Bank of Prairie du Sac,	Mortgage 353197	11967	,	10:45		238	Part of Sec. 1, T9N, R6E.
	HAINSTOCK, Etal	Harold		Almo Bohannan, etux	Satn•	Jan.	_4	8:30	MA	U15	Volume. 227 of Mortgages on Pies 238

FAULTLESS RECORD IN GRANTOR DATE OF RECEPTION 1. BOOK NO. OF INSTRUMENT DESCRIPTION OF LANDS GRANTEE GIVEN NAMES GIVEN NAMES . KIND OF INSTRUMEN 2. PAGE SURNAME MONTH HOUR а то к Clara 1967 238 490 353254 HAINSTOCK, Etal Almo Bohannan, etux Harold Satn. Volume 227 of Mortgages on Page 238. Jan. 10 8:30 AM Evangeline 353499 1967 334 2 HAAG Frank 8:30 AM 688 Victor P. Liegel Feb. Lot 2 & 3, Block 6, Village of Plain. Q. C. Deed 354228 1967 \_239 HANKINS. Opal Farmers & Merchants Bank 8:30 AM Hilbert B. Pt: Lot 3, Blk 10, Titus! Add to City of Reedsburg Apr. \_51. 495. Mortgage\_ Visconsin Department 354229 1967 239 of Veterans Affairs Hilbert B. 1,98 240 Pt: Lot 3, Blk 10, Titus! Add to City of Reedsburg All Tlin, R5E; HANKINS Opal Mortgage 354536 Margaret Ann William D. April 26 8:00 AM Baraboo National Bank, SWASELA Sec. 26: NWANELANELA NELAWANELA; Sec. 35: HANGER Mortgage. Undivided 1/3 interest in & to: 1967 .336 354623 Donald  $exttt{Muriel}$ Robert Halweg, etal HALWEG .8:45 484 NE SE Sec. 21, TIINR7E. NW SW Sec. 22 TIIN R7 May\_ W.Deed First National Bank and 354788 240 Pt: Lot 18, Pt Lot 19, Blk 2, Remington, Jacobs, 1967 Thomas & Prentice's Sub City of Baraboo. Pt. Lot 17, Blk-2. May 1967 HALBACH Edria L. Richard F. Trust Company of Baraboo Mortgage 12 4:00 240 Katherine 354912 Donald 22 8:30 AM HAGERTY, gtal State Bank of Cazenovia May \_350\_ Lot 1 Block 3, Henneberg's Add., Vil. LaValle. Mortgage .355906.. 338 1967 321 338 360 Raymond Richard L. Chapin, etux W.Deed 355952 July 1967 Pt: SW4 NE4 Sec. 8, Tl2N R6E HANGER Cecile 27\_3:30 PM Katherine Clara C. Rabuck, etal Lot 1, Block 3, Henneberg's Add., Vil. LaValle HAGERTY, etal Donald 1 9:10 W.Deed Aug. Helen L. -355967 1967 241 SEA SWA; Pt NEA SWA; Pt: SWA SWA Sec. 1 T13N R3E. Mortgage 356032 Pt:\_NW\ \_NE\ Sec.\_12;\_T13N\_R3E\_ HANOLD Gerald S tate Bank of Cazenovia 511 Aug... 338 428 1967 Saswa Sec. 3; Nanwa; Nwne; Sanea Seanwa; 10-13-5; HAMMERSCHMIDT Emil Winnie W.Deed Aug. 7 8:30 AM Ralph F. Hauser 1967 340 357148 Hiltrud 24 2:15 PM HANLEY Vil. of North Freedom 67 Lot 5, Draper's Second Sub., Vil. North Freedom Q.C.Deed Oct. 1967 357248 340 SW4 NW4 Sec. 6, Tl3N, R6E; (40 acres more or less Mary L. HANNUM Fred A. Lake Redstone Dev. Corp. Oct. 30 2:30 PM Option 209 Lots 5 & 6, Block 22, Turner and Grubb's Add.. 357580 W.Deed Barbara Cecil 1967 HAMILTON Daniel P. Ballweg 533 Village Sauk City. Nov. 21 9:35 AM Pt: SE cor SW4 NW4 Sec. 22, TllN R4E. Pt: NE cor. 357717 1%7 ..340 NW4 SW4 Sec. 22, all 22-11-4 HAMB URG Alvina Vernon Hamburg, etux W.Deed 656 30!9:20. Nov. 357903 1967 . 341 HALVERSON 18|1:30-PM-Mrs. Bernice Ludwig G. Alt, etux Q.C.Deed .113. Pt: NE -S=4-Sec. 12, T8N 43E. Dec. E NE Sec. 23, Tiln R6E, Pt: SW4 SE4 Sec. 14, Tiln \_\_358001 1967 .341 Agreemen R6E & SE'a SE'a Sec. 14 T11N R6E. 26 3:00 HALSTED Floyd B. Borkenhagen, etux Dec. .228. James\_E. 358137 1968 244 Ruth M. Robert G. Hansel, etux HANSEL Clarence D. 5 9:40 AM Satn. Jan. 141 Volume 220 of Mortgages on Page 268. 358659 WE SWA; SWA NWA; NEW SWA; all Sec. 21, Tl2N R5E 1968 342 W.Deed HAEFER 155 except 1 acre in SE cor SW SW Said Sec. 21 Leda Louann VanZelst 342 358698 1968 Clarence Hanko, etal HANKO Clarence Helen E. 26 | 8:30 AM W.Deed Feb. 197 Lot D Certified Survey No. 31, Ass. Plat-City Rdbg. 358721 1968 (As recorded in Vol. 205 on page 516) Verona\_C. Charles J. Happle dgmt.Sum.Set\_Feb\_ \_27 10:59 AM Lot\_8\_Blk\_6\_Dwinnell's Add City\_of\_Reedsburg. MPPLE, Estate Lands conveyed are described in 358788 1968 244 Agnes Vol. 178 of Deeds page 324, Vol. 179 Deeds page 320 West 85 feet of Lots 9, 10, 11, 12, Block 23, Turner & Grubb's Add., Village of Sauk City; Farmers & Citizens Bank Eldon L Barbara HAMBRECHT .10**:**30 -554 Mortgage Mar. 312 360 358910 1968 HAMILTON Cecil E. Luke Liegel W.Deed 13 9:20 AM Mar. Pt: Lots 1, 2 & 5, Blk 2, W.H. Jacobs' Sub to Carolyn M. 358991 1968 244 Baraboo Federal Savings the City of Baraboo: HAMMER 670 244 Mortgage: Donald A and Loan Association 1968 359051 26 721 HANGER Cecilia Raymond K. Farmers & Merchants Bank Mortgage Mar. 8:30 AM Part NE SE Sec. 17, Tl2N, R6E; Richland Center Federal 359222 245 1968 Virginia William F. 8 HACKL 8:30 AM 98 Part SW4NW4 Sec. 35, T9N, R3E; Savings & Loan Assin. Mortgage Apr. 359271 1968 .342 Cecile Raymond K. Ronald A. Alt, etux .697 **3**43 W.Deed 9:00 AM Pt: NE SE Sec. 17, T12N R6E. HANGER 359423 W.Deed 121 Apr. 23 11:15 AM HACKBUSH Laura A. Virgil Sprecher, etux Part NW4 SE4 Sec. 3, T9N, R5E; etc.... Evelyn Ruth 1968 343 359440 Wilferd Gasser, etux HAGER Edward A. 24 11:15 137 Part NE SE Sec. 30, Tlon, R5E; W.Deed Apr. Evelyn Ruth 1968 343 359441 HAGER Edward A. Lynn Grotophorst, etux Part SE SE Sec. 30, TION, R5E; 24 | 11:15 AM 138 W. Deed Apr. 359751 1968 343 450 0scar HACKL. Bernadetta W.Deed May 15 8:45 AM Pt: SW4 NE4 Sec. 29, T9N R3E, Town of Spring Green Fred Peck, etal 1968 344 360091 HANGER, Etal Cecile 7 8:00 AM Nathan L. Combs, etux W.Deed Part SW NE Sec. 8, Tl2N, R6E; Town Delton Raymond June 360190 W.Deed 1968 June 344 13 8:30 AM HACKBUSH 123 344 550 Pt: SE4-NE Sec. 4,-T9N-R5E. Laura A. W.L. Sprecher, etal ... 360642 1968 Cecile HANGER, Etal Ráymond Richard F. J. Boyd, etux W.Deed July 11 8:00 AM Part SWANE Sec. 8, Tl2N, R6E; 1968 344 620 360742 Lot 12 Blk 1 Lock Mirror Park Sub.; Lot 1, Blk 1 17 8:30 HALVORSEN Ethel E. Q.C.Deed July AM William T. Halvorsen Jr. Virgin Pine Sub., Mirror Lake, Town Delton. 360792 1968 31,1, 668 Pt: SW4 NE Sec. 8, T12N R6E. W.Deed 22 8:30 AM HANGER Cecile\_\_ Sidney Chapin, etux\_ July Raymond 1968 2116 360831 Rosemary Norman 0. July 23 1:30 Lot 14, Penguin Add. to Lake Redstone Sub., etc. Mortgage PM604 HANNA Lake Redstone Dev. Corp. 247 361025 1968 Lake Redstone Development HALVERSON Adeline F. Orin 0.Mortgage 361061 Lot 54 in Wren Add to Lake Redstone Sub. etc.
Part Lot 13, Walnut Hill, A Sub. of Block 8, W.H.
Jacob's Add. in the SE4 Sec. 26, Tl2Nk R6E-Baraboo 57 345 140 July 1968 3d 3:00 PM Shirley M. Robert G. HANSEL 8:30 Easement Wis. Power & Light Co. Aug. 345 647 361678 1968 HANGER Cecile Raymond K. Pt: NE SE' Sec. 17, T12N, R6E. Robert D. Gavin, etux . 6 8:30 AM W.Deed Sept. 361679 1968 345 HANGER 6 8:30 AM 648 Pt: NE SE Sec. 17, T12N R6E. Cecile Raymond K. Russell Cone etux W.Deed Sept 362261 1968 346 ert Heir. 362313 8 110:15 HANKE, Estate Frank. Clara Hanke, etal Lot 6, Blk 7, Post & Hoxie's Add to Spring Green. HALVENSLEBER Ernest, Ella Federal Land Bank Mortgage 10 2:55 PM 418 Oct. SWANE 4, Wase 4 Sec. 20; Tl3N, RhE; Margaret Ann William D. 346 552 362405 1968 Jakob Liblang, etux HANGER SW4SE4 Sec. 26, Tlln, R5E; 14 11:15 W.Deed Oct. NENW Sec. 34; SESW Sec. 27 TION R5E; Except lands 248 1968 Evelyn for hwy.; SWNE; ELSENW; NESW NWSE Sec. 27-10-5; Farmers & Citizens Bank Mortgage573 21 8:30 AM HAGER Edward Oct. 362561 21<u>.</u>8 23 8:30 AM Midwest Builders, Inc./ Oct Mortgage Pt: SE SE Sec. 30, Tl2N RLE. IRE : Josephine L. Lyle W.

	FAULTLESS-RECORD-INDEX		22 TO NETTABLE IN T	FRONT OF THIS SECTION.							H. C. MILLER CO., MILWAUKEE Y.88757
	1	RANTOR		CDANTET	1. NO. OF INSTRUMENT .	DATE	OF RE	CEPTION		1. BOOK	DESCRIPTION OF LANDS
	SURNAME	GIVEN NAMES A TO K	GIVEN NAMES L TO Z	GRANTEE	2. KIND OF INSTRUMENT	MONTH	DAY	HOUR	PART	2. PAGE	DESCRIPTION OF LANDS
			Shirley M.		362726	1968	-		-	347	(Being pt: SE4 SE4 Sec. 26-12-6)
	HANSEL		Robert G.	Helen D. Jackson	W.Deed	Nov.	1	3:10		142	Lots 22 & 23, Walnut Hill Sub. Town-Baraboo
	HAINSTOCK	Mrs. Carol		LeRoy Miller, etux	362793	1968	4	1:45	РМ	249_	Volume 188 of Fortgages on page 251.
	HAMERIEISTER	Eunice Gerhart		Baraboo National Bank	Satn. 363653	Nov. 1969	1	- 1	l li	2119 717	·
	Meicheldien '	4		Deracoo National Dank	Mortgage	Jan.	20	2:55	ЬW	ł	Part NE 4 NW 4 Sec. 7-11-7
	HAGEN	Doris J. Adrian <sup>E</sup> .		Wayne D. Mueller, etux	363713	1969	2),	1:30	PM.	348- 288	Pt: NE NE Sec. 35. TION ROE.
The second of th	HAGEN	Doris J. Adrian E.	. 1	William W. Luethy, etux	W.Deed 363762 W.Deed	1969		- 1	li.	37R I	Pt: NE NE Sec. 35, Tl2N R6E. Part NE NE Sof Sec. 35, Tl2N, R6E;
•	HAGEN	Jessie M.		WIIIIam w. Lue ony, e cux	363879	Jan. 1969	29	11:10	AM	345 348	City of Baraboo
	HAEFER	Ernest H.		Richard L. Buelow, etux	W.Deed		7_	3:20	РМ 🛚	456!	Pt: Ws Sw4 SE4 Sec 19, Tl2N R7E
	HAMLET, Etal		L.M.	Toonand II Plants	363938 W•Deed	1969	71.	10:35	ΛМ	348_	art Soc 26 Tion Ber
		Helen L.	LeMe /	Leonard H. Ploetz	364156	1969			- 1	348	SW4 NE4 Sec. 36, T12N R6E. Pt; NA NE4 T13N R3E Sec. 12; Pt; SE4 SW4
	HANOLD	Gerald Evangeline		Sauk County	Hwy. Convey 364398	. Mar.		9:50	AM	697 250	SW4 SW4 T13N R3E Sec. 1, Sauk County
and to design the control of the con	HAAG	Frank		The Farmers State Bank of Spring Green	Mortgage	Mar		12:40	AM		Lot 2 Blk 10 Village of Plain except S 65 ft.
<u>~</u>	HA NGER		Margaret Ann William D.	Baraboo National Bank	3644433 Mortgage	1969 Mar.	28	8:10	ΔМ	250   637	Part NE NE Sec. 35, Tl2N, R6E;
		Agnes		Michael T Tionel above	364599	1969				251 35	
	HALLER	Joseph	Peggy Lee	Michael J. Liegel, etux	Satn. 364720	Apr.	11	1:05	PM	35   349_	Volume 136 of Mortgages on Page 16.
	HAMMERMEISTER	Joel J.	Mabel	Bernard J. Rabata, etux Baraboo Federal Savings	W.Deed	Apr.	18_	11:40	AM		Lot 6 Blk 46, City of Baraboo, formerly Adams.
	HANKE	Delorice J.	Ralph A. Jr.		364823	1969		1	11.	251	West_56_Feat_of_Lot_2, Block_25, City_of_Barabod,
			rearbit ue or e		Mortgage 364824	Apr. 1969	Ì		- 1	193 251	Formerly Adams.
	HANKE	Delorice J.	Ralph A. Jr.	Oliver A. Erlandson, etux	Mortgage	Apr. 1969	24	1:45	PM	196 251	W 56 ft. Lot 2 Blk 25, City Baraboo, For. Adams.
	HALVERS ON	Adeline F.	Orin O.	Farmers & Merchants Bank	364900 Mortgage		30	8:30	MA	261.	Lot 54, Wren Add. to Lake Red. Sub., etc
·		-	Shirley M. Robert G.	Wisconsin Power and	364936.	1969				349	Part Lots 4 & 5, Walnut Hill, Walnut Hill Sub. of
AN ADMINISTRAÇÃO DE PRODUCTOR AND ADMINISTRAÇÃO DE LA CONTRAÇÃO DE LA CONTRAÇÃ	HANSEL		Topere G.	Light Company	Easement	May 1969	1.	8:30	WM	707·	Blk 8 WHJacobs Add-Baraboo SE 2 26-12-6; Lot 14;
	HANKE		Mary E.	Hankscraft Company	W.Deed	May	9	8:45	AM	7.7	Lot 22 Blk 7, South Park Add-City Reedsburg.
	HANKE, Etal		Mary E.	Hankscraft Company	365072 . W. Deed	1969 May	ا و	8:45	AM	350	Lot 284# Assessores Plat, Block 10, South Park — Add., City of Reedsburg.
ر از		Kor M	Russell W.	Bank of Prairie du Sac	365403	1969	i		Ì	251 251	Lot 5, No Lot 4, Pt Lot 6; except strip of land 8
	HANKINS .	Kay M.	unssett M.	Dank of Lightie on Dac '	Mortgage 365724	May     1969	29	11:25	AM II		across W end; Block 14, Vil. Prairie du Sac.
	HAPPLE .	Charles J.		Ronald H. Schrank, etux	W.Deed	June		8:30		350 634	Lot 8, Block 6, Dwinnell's Add-City Reedsburg.
	HANKE-	ļ.	Patricia Richard	Rita Massey .	366123 W.Deed		16	8:30	AM	35 <b>1</b> 253	Lots 4,5,6, Block 7, Post and Hoxie's Addition to Vil. of Spring Green.
	•	Agnes				1969 July 2	İ	:30	İ	35 <b>1</b> 339	SENW, NWNW, Sec. 29, TlON, RhE; Town Franklin.
	HALLER	Joseph Agnes		Gen. Telephone Co. of Wis.	366204	1969	i		i.	351	
	HALLER .	Joseph		Gen. Telephone Co. of Wis.	Esmt.	July	22	8:30	AM	341	SENW Sec. 29, TION, RhE; Town Franklin
•	HAMBURG, Estate	Ada		Ethel Lindloff, etal	366402 F.Jdt.		1	8:30	M	_351  525_	Original Plat, City of Reedsburg. Part Lot 6, Block 23, Part Lot 7, Block 23;
and the second company and the second company of the second compan	HAMBURG	Harold		Harold Hamburg, etux	366404	1969		- 1	i	_35 <b>1</b> [	Part Lot 6, Block 23, Part Lot 7, Block 23,
				Time Office Timine 17 P. O.	W.Deed 366479	Aug.	1	8:30	IM.	531 351	Original Plat, City of Reedsburg.
	HAGERTY		Leo	Leo Hagerty	Affidaivt	Aug.	6	3:30	РМ 📗	596	SE4 SW4 Sec. 15, NE4 SW4 & Pt: W2 SW4 Sec. 15-13-3
	HAGERTY	Elane LaGolda		Gustav A. Sefkar, etux	366480 Satn•	1969.	استرونه ک	3:30	рм	_252	The state of the s
	an in the Communication and the second				366481	Aug. 1969			-	351	Volume 236 of Mortgages on page 507.
	HAGERTY	Elane LaGolda Frieda J.	Leo E.	Gustav A. Sefkar, etux	W.Deed 366592	Aug. 1969	6	3:30	PM		Pt: Sula Swa Sec. 15 T13N R3E. NESW; SESW; SWSW; NWSW, w/exceptions, all being in
	HAGEMANN	Alvin V.	ToWare M	Clifford H. Fogo, etux The First National Bank and	Mortgage	Aug.	개	9:30	ам 🎚	7 <u>4</u> 253	Sec. 14, T13N, R2E;
	HACKET <b>T</b>	,		rne First National Bank and Trust Company of Baraboo	366636 Mortgage	1969 Aug.	10	8:40	ΔΜ ∥	253	Lot 3, Blk 20, City of Baraboo, formerly Adams.
,	HANSEL		Shirley M. Robert G.	Baraboo National Bank	366880	1969				253	93
* *** *** *** *** *** *** *** *** ***	AACHAThree did		WONGT.P G.	United States of America	Mortgage 366914	Sept. 1969	ا د	2:15	M		Lots 13 & 14, Walnut Hill Sub., City Baraboo.
	HANKINS	Erleen J.	Thomas G.	Farmers Home Administration	n Mortgage	Sept	9	2:15	PM !		Pt: SW4 NW4 Sec. 25, TION R6E.
	HANKE, Estate	Clana	:		367130_	1969		1		352	Blk 7
Commence of the second	,	Clara		Richard Hanke, etal	Fin.Jdgmt. 367174	Sept 2		4:15	- 11	112 253	Lots 4,5, & 6 / Post & Hoxie's Add., Vil. Spring Green.
There is a considerable to the constant of the	HANKO	Joseph M.	Phyllis M.	StateBank of Lime Ridge	Mortgage   367339	<b>Sept</b>     1969	. 26	y:00	AM    ii	SES THE	Part NW4 NW4 Sec. 29, Tlln, R3E, Town Washington.
	HALBMAN		Lucille	Andrew M. Mears, etux	Satn.	Oct.	6	8:30	AM	253 521	Volume 247 of Mortgages on page 297.  Volume 230 of Mortgages on page 94
	HANKE		Richard	Richard Hanke	367374		ا م	2.1.	D/4	352	Lot 4 & 5 Blk 7 Post&Hoxies Add to Vil. of SpringGreer
					Affidavit   367453	1969		2:45	l	. 353	Lot 6 Blk 7, Post & Hoxies Add to Vil.of Spring Green
	HANKO	Joseph M.	Phyllis M. Patricia A.	William E. Cortleyou, etux First National Bank and	W.Deed 367488	0ct.	15	8:30	AM	21 253 613	Pt: Nwa Nwa Sec. 29, TllN R3E, Townof Washington
the same of the same	HANGER		Robert J.	Trust Company of Baraboo	Mortgage	Oct.	16	11:25	AM	613	Part NE SE (2½ Miles West of Baraboo on SH 33.
•	HALPACH ,	Edria Į.	5	The First National Bank and Trust Company of <sup>B</sup> araboo	1	1969	- 1		- 11.	_253	Pt: Lots 18 & 19, Blk 2 Remington Jacobs, Thomas &
And the state of the same service and the same services of		Elnore K. Elmore L.	LOHALU P.	` <b>"</b>	Mortgage 367739	19691	- 1	11:00	AIM !	353	Prentice's Sub.City of Baraboo-Pt: Lot 17, Blk 2.
	HALVERSON	Elmore L.		James Sullivan	Q.C.Deed	1		8:30	AM		Lots 9 & 10, Block 13, Vil. of Spring Green.
	HANKE, Estate	Clara		Richard Hanke, etal	367793 — Final Jdgmt.	1969 Nov.	7	2:50	PΜ	353 309	Lots & 5 Blk 7 in Post & Hoxie's Add Village of
	·	Carol . James L.		Gordon E. Griffa, etux	367823	1969				309 - 353 - 330	Lots & 5 Blk 7 in Post & Hoxie's Add Village of SEAWA; Part NEASWA Sec. 29, Tl3N, R2E; NWA SEA Sec. 29, Tl3N, R2E;
to make the an appropriate management and the first		,	Dhar 3 4 - 34	•	L.Cont. Am.W.Deed_	Nov. 1969	- 1	i	- 1	353	The second secon
	HANKO	Joseph M.	Phyllis M.	William E. Cortleyou, etux United States of America	367826 367883	Nov.	T5	3:30	AM	334	Part NW4 NW4 Sec. 29, TllN, R3E; Town Washington. Ws SE4 NE4 SW4-24-13-2; Pt: NE4 SE4; NW4 NE4 (Pt) Sec.
	HAINSTOCK	Irene I.	Richard N.	Farmers Home Administration	n Mortgage	Nov.	14	2:10	РМ	153	ws
	HAIWEG	Donald	Muriel	Gen. Telephone Co. of Wis.	367970 Esmt.	1969 Nov.	24	8:00	AM	353	Part SENW Sec. 32-11-7; Town of Merrimac.
	TIANTARA				368003	1969	- 1		-	_353	
	HANNAM	Esther		Donald_Hannam	Q.C.Deed 368004	Nov. 1		4:35	!! MЧ	487 254	Pt: NW Sec. 21, T10N R6E, etc.
	HANNAM	Donald		Farmers & Citizens Bank, Sa				4:35	PM	215	Pt: NW4 Sec. 21, TlON R6E.
					! <u></u>		. !			<u></u>	

DO LOCATE NAME BY REFERENCE TO KEYTABLE IN FRONT OF THIS SECTION.

		- LOCATE NAME DI	REFERENCE TO RETT	ABLE IN FRONT OF THIS SECTION.							2 /r MILED CO MILWAILYEE V.00787	
	FAULTLESS-RECORD-INDEX	RANTOR				DATE	OF R	ECEPTIO	N		RCW BILLER VOL BILLIANDER 1-99/8/	
			GIVEN NAMES L TO Z	GRANTEE	1. NO. OF INSTRUMENT 2. KIND OF INSTRUMENT	MONTH	DAY	HOUR	PART DF DAY	1. BOOK 2. PAGE	DESCRIPTION OF LANDS	
	SURNAME	GIVEN NAMES A TO K	L TO Z	,					DFDAY			
		Ardith		General Telephone	368205	1969		_		353	The SE two-thirds of the NW4 of Sec. 18, Tlln, R3E,	
	HANOLD	Abe		Company of Wisconsin	Esmt.	17 1	11	8:30	MA	1	Town of Washington.	
	HAEFER, Estate	Connie		Edward H. Haefer	368282 Jdgmt.Sum.Se	1969	16	31.50	\ <sub>\ \</sub>	354	Wz SWą Sec.16; SF4 NE4 Sec.17 w/exceptions all T12 NE4 NW4 & NW4 NE4 w/exception all Sec. 21, T12N R5E	N R5E.
	IMBIBIT, DS 00 00	Committe		Edward II. Haerer	-368635	1970	10	11.90		354	and may a may may wy exception are second right sold	-
	HAAG, etal	Mrs. Dorothy		Robert E. Horn, etux	Q.C.Deed	Jan.	23	2:40	PM	312	Pt:NW4 Nw4 Sec. 7, T9N R4E.	
		Jan Se Bor Gong		State of Wisconsin (Depart		1970				354		
	HALWEG .		<sup>M</sup> arian	ment of Natural Resources)	Option. 368768	Jan.	23	10:30	AM	308	NEW WA Sec. 20, TIIN R7E; SEA NWA 20-11-7; Pt: NWA N	20-11-7 etc.
	HAIRE	Josephine	Lyle W.	Wisconsin Finance Corp.	Mortgage	1970 Feb.	9	1:30	PM	233	Part SElaSela Sec. 30, Tl2N, R4E;	
					368939	1970				354	Village of La Vall	e.
	HABERMAN, Etal	Agnes		Richard D. Endicott, etux	W.Deed_	Feb.	25	8:30	AM	567	Lot 4, Pt: Lot 5 & N Lots 10 & 11 Blk 7 Orig Plat	¥
				Inc.		1970		2.20	L.,	-355		
	HANNUM	Fred A.	Mary L.	N.E. Isaacson & Associates,	Land Cont	Mar.	9	3:30	PM.	t -	SW NASec. 6, Tl3N R6E.	
	HALWEG, Estate	. ,	Martin	Marian Halweg	369131— dgmt.Sum.Se	1970	10	30.05	, AM	355	Et NW4 20-11-7. Pt:NW4NE4 20-11-7./SW4NE4 20-117	
ĺ		_		Corp	369156	1970	10	10:05	A	355	Pt: W4 SE4 17-11-7. NW4SE4 Pt:SW4 SE4 17-11-7,et	<b>Č</b> •
	HAINSTOCK		Richard	Lake Redstone Development/		Mar.	11	11:0	DAM!		Pt: E'z SE'4 Sec. 24, T13N R2E; Pt: NW4SE'4 24-13-2.	
	11	Emeline R.		Corp		1970				355	21 27 3	<b>*</b>
	HAMBURG	Harold F Emeline R.		Lake Redstone Development/		1970	11	11:0	DAM		Sk NW Sec. 18, Tl3N R3E.	
	HAMBURG .	Harold F.		Corp. Lake Redstone Development/			וו	11:00	AM	355 63	N's NW4 & NW4 NE4 & N'2 S's NW4 24-13-2.	
		.,	Shirley M.		369189	1970				355		
	HANSEL	I	Robert G.	Dr. Monte W. McFadden	W.Deed	Mar.		2:35	PM	103 355	Pt:NE SW4 Sec. 36, T12N R6E	•
	НАРКА	Ann S. Gerald A.		State of Wisconsin, Dept. of Natural Resources	369212 Option	1970 Mar.	12	110	TPM	123	Lots 1 & 2, Block 3, Replat of Fern Dell Sub.,	
•		derara ne	Prescott G.	•	369238	1970	ري	4.20		<b>2</b> 55	Being part SE4NE4 Sec. 31, T13N, R6E; Town Delton	* 1
l	HACKETT'		LaVerna M.	Gladys Caflisch	Mortgage	:: 1	16	1:20	PM		Lot 3, Block 20, City Baraboo, formerly Adams.	
	. 7	43.	· ····		369222	1970	) [		i i	355		76 -
	HANKO, Etal	Alice .		Gen. Telephone Co. of Wis.				8:30	AM	135	Part Wa NWaNWa Sec. 29, TllN, R3E;	
ţ			70	G M-3-1	369223	1970		8.30		355 136	Part SELNEL Sec. 30, TllN, R3E;	
·	HA NKO	Joseph M.	Phyllis M.	Gen. Telephone Co. of Wis.	1		-	8:30	AM 		The same and the s	The state of the s
	UAMMEDMET CHEE P-1-1		Minni -	Fred Hammermeister	369347 Fin.Jdgmt.	1970	al.	70-1-	A3.	355	Lot 2 Blk 2 Miner & Bohn's Add to Vil.of Lime Ridge Elg NElg Sec.35 & NWg NWg Sec.36 & Slg SElg SElg Sec.20	ge
	HAMMERMEISTER, Estate		Minnie	rred nammermeister	369492	1970	24	10:45	AM	21 <sub>1</sub> 3 355	EZ NEZ DEC.)) & NWZ NWZ DEC.)O & SZ SEZ SEZ SEZ SEC.20	-rizn_k3E.w/except
٠.	HACKER, Estate	Frank B.	ļ	Marie M. Hacker	Jdgmt. Sum.S		.7	11:10	AN	373	Lots 9,10,11,12, Block 3 Unit No. 1, Dells Manor.	
10		Carolyn			369702	1970				355	no mi mi no ni mi no ni mon non	
	HACKL, Etal	James O.		Gen. Telephone Co. of Wisc						•	Pt: SE'4 NW4 Sec. 34; SW4 NW4 Sec. 35, T9N, R3E.	
	HACKL	Carolyn James 0.		Gen. Telephone Co. of Wis.	Easement	1970 Apr.	22	8:30	AM	355 552	Pt: St SEt Et SEt Sec. 3, T8N, R3E.	
-				· ·		1970				355	_	
	HACKL	Bernadette	Oscar.	Gen. Telephone Co. of Wis.	Easement	Apr.	22	8:30	AM	355 582	Pt: Who NE Sec. 29, T9N, R3E.	
		Ev <b>e</b> ngeline			,	1970	١	0 00		255	65 feet.	
	HAAG	Frank ·		Bank of Spring Green	Mortgage		Ø	-8:30	AM		Lot 2 Block 10 Village of Plain except the South	
1.	HALWEG		Marion	State of Wisconsin Departm of Natural Resources	W. Deed	1970 June	8	4:90	·рм		NE 4W 4; SE 4W 4; W 4NE 4 Pt; all Sec. 20, Tlln, R7E Pt: SW 4 SE 4 Sec. 17, Tlln, R7E, etc.	
		Amm (2		State of Wisconsin Departm	!	1970	Ĭ	4.90		<b>.</b>	Lot 1 & 2 Blk. 3 Replat of Fern Dell Sub., Being F	i · · · · · · · · · · · · · · · · · · ·
	нарка .	Ann S. Gerald A.		of Natural Resources	W. Deed	June	9_	11:00	ΑM	630	SE NE Sec. 31, Tl3N, R6E, Town of Delton.	
			Meralyn	Baraboo Federal Savings	B70537	1970				256		`
£ .	HAFERMAN .		Leonard	and Loan Association .	Mortgage		_10	3:15	PM	,	Pt: NW SE Sec. 21, T13N, R6E.	
÷-	HADM-		1788179799	www.www.www.www.www.ww.ww.ww.ww.ww.ww.w	XXXXXXX	XXXX	, W. W. V	VNVK m		XXX	VEDEVAL DA AN AN AN AN AN AN AN AN AN AN AN AN AN	
	XXXXX	Ella		XXXXXXXXXXXXXXXXXXXXXXXXXXXXXXXXXXXXXX	II I	XXXXX	الولعا	VATAN	KARA 	256	X&#XXXXXXXXXXXXXXXXXXXXXXXXXXXXXXXXXXX	
*	HALVENSLEBEN	Ernest		of St. Paul	370780 Mortgage	1970 July	2	8:25	AI		SW14 NE14, W15E14 Sec. 20, T13N, R4E.	
					370848_	1970	_			256	The West 155 feet of Lot 10, Ritzenthaler's Additi	on
	HALSTEAD	Elaine W.	Raymond W.	The Baraboo National Bank	Mortgage	July	6	4:05	PΝ		to Baraboo.	
	HALVERSON	Dorothy J Gerald F	•	Danis of Danisis to S.	370916	1970		٠ ٦٠	D3.6	25%	Land in, Simon's Addition Prairie du Sac.	
				Bank of Prairie du Saco State of Wisconsin, Depart	Mortgage 371058	1970	TO	2:15	PM	528 256	Prairie du Sac	
	HALVERSON	Dorothy J. Gerald F.		ment of Veterans Affairs	Mortgage	July	20	2:40	РМ	633	Assessor's Lot 37, Assessor's Plat, Village of /	
	TVA G: 277			The First National Bank	371204	1970	_			256	Lot & Block & City of Baraboo formerly Adams.	
	HACKETT ·	Judith A. Edward	Robert H.	& Trust Company of Baraboo The Mutual Life Insurance	Mortgage 371587	July 1970	29.	2:05	PM!	732	Pt: SE12 35-12-6.	
	HAGER	Edward Evelyn		Company of New York	Mortgage	1970   Aug	21	17.10	ΔМ	257 218	Pt:SWANE 4, EASE AND 4, NEASWA, NWASE 4 Sec. 27, TION, R5E, & NEAW 4 Sec. 27, TION, R5E w/except.	
i, .		Emeline R.	·	Branigar Lake Properties	371651	1970				358		1.72 en 197 en 197 e 197 e 198 e 198 e 198 e 198 e 198 e 198 e 198 e 198 e 198 e 198 e 198 e 198 e 198 e 198 e
	HAMBURG	Harold F.		of Wisconsin, Inc.	.W. Deed	Aug.	27	2:00	PM	. 176	S12 NW14 Sec. 18, T13N, R3E.	and the second of the second o
	. IIÁ MOITO C	Emeline R		Branigar Lake Properties		1970	_	0 0=		358	N2 NW4 NW4 NE4 N2 S W Sec. 24, T13N, R2E.	
	• HA MBURG	Harold F. Eunice		Wisconsin, Inc.	.W. Deed		27	2:00	PM			age of the factor of the first one common additional and applies of the factor of the
-	HAMMERMEISTER	Gerhart H.		The Baraboo National Bank	371818 Mortgage	1970 Sept	), [	2:55	Рм	257 · 372	Pt: NWA SEA & NEA SEA Sec. 19, T12N R7E.	
	, .	·		The First National Bank &	371959	1970				257	Lot No. 4 Blk 44 City of Baraboo, formerly Adams.	
	HACKETT	Judith A.	Robert H.	Trust Company of Baraboo	Mortgage	Sept	16	1:35	PM	473	(Pt:\SE4 35-12-6)	
	HAMBRECHT	James A.	Mary R.	United States of America	372075	1970	امم	0-1-	<b> </b> ,,		(Being Pt:NW4 NE4 Sec. 1-9-6)	
-		ranion ste	ricer A ire	<sup>r</sup> armers Home Administratio	11	Sept.	23	2:45	LW	568 358	Lot 3 Regenberg Sub. Village of Prairie du Sac	and I are write an extraording of the contraction and
	HARFER	Alang		Mabel R. Haefer	372120 Affidavit	1970 Sept.	28	8:30	AM	537	rt: Warsel Sel Nw Sec. 11, T12N RLE.	
: -				N.E. Isaacson and Associat	es_372121	1970		, -		358		
ļ ļ	HAEFER, Estate, By Ad	m•	Mahel	Inc.	ii i	Sept.	28	8:30	AM.	538	Pt: Was SEL SEL NW Sec. 11, Tl2N RLE.	,
	HANGER	Cecile	, ,	Raymond K. Hanger, etux	372129 Affidavit	1970 Sept	<b>~</b> 0	30.1	L.,	358 551	Vol. 191 of Deeds on page 76.	
	· · · · · · · · · · · · · · · · · · ·	Dorothy I.		The First National Bank &	372550	1970	20	<u> 10.4Ω</u>	VAIN	258	DECADE I LICH TOE	
		Albert C.		Trust Company of Baraboo	Mortgage		28	2:35	PM		Pt. NW4 SW4 & SW4 SW4 35-12-6	
	HANDITO	Alice			372561	1970		١		359		
`	HAMBURG	Harold	• .	Kent H. Struebing	W.Deed	Oct.	29	8:45	AM	155	Pt: Lots 6 & 7, Blk 23, Orig. Plat, City of Reedsb	brg
s	HAINSTOCK	Carol James		Richard Hainstock, etux	372901 Rel.& Satn.	1970 Nov.	21.	70.1.6	\ A.M.	258	Volume 228 of Montagan on non- 210	
· .				Branigar Lake Properties	372902 _	1970	44	±∪∓45	Ari		Volume 228 of Mortgages on page 340. all Ti3N R2E.	Many or a second of the second
	HAINSTOCK	Irene		of Wisconsin, Inc.	W.Deed _	Nov.	24	10:45	AM	418	SE'a Sec.24; E's SW'a Sec.24; NW NE'a Sec.25; NE'ANW'a Sec	25/
				·	373382	1970				360	1 1 1 1 1 1 1 1 1 1 1 1 1 1 1 1 1 1 1	
1:1-1	HAÇKBARTH	Eugene V	· Iois A.	Wilbert A. Schmidt, etux	Q.C. Deed	Dec.	_31	10:30	MA	259	Pt: NW1 NE1 Sec. 31, T12N, RIE. Pt: Standard Sec. 21, Pt: Ntan Netan Pt: Standard Netan Ne	
;; ;;	HACKBARTH, Etal	Eugene	Lois	The Production Credit Association of Baraboo	373437 Mortgage	1971 Jan.	6	1:15	PM		Pt: NEW NEW NEW Sec. 28: Nk NEW SW NEW Sec. 21 = 1	1 Tlan Rhe
		.9		The Production Credit	373438	1971		•		259	Pt: Nd NE NE SW Sec. 28; Nd NE NE NE Sec. 31, al Was SE4; Sw NE NE SW Sec. 26; Pt: NW SW , all Sec. 26	
	HAINSTOCK	Irene	Richard	Association of Baraboo.	Mortgage	Jan.	6	1:15	PM		T13N R2E.	No. of Anglick Anglicks with the Control of the Con
	Programme Control			4 •			1		1 1	· ·		11

DO LOCATE NAME BY REFERENCE TO KEYTABLE IN FRONT OF THIS SECTION.

	FAULTLESS_RECORD_INDEXG	RANTOR		CDANTEE	1. NO. OF INSTRUMENT	DATE	OF R	ECEPTIO	N	1. BOOK	DESCRIPTION OF LANDS
	SURNAME	GIVEN NAMES A TO K	GIVEN NAMES L TO Z	GRANTEE	2. KIND OF INSTRUMENT	MONTH	DAY	HOUR	PART OF DAY	2. PAGE	DESCRIPTION OF LANDS
	HALEY	Alice W.	William R.	Harry P. Hearn, etal	373829 Q.C.Deed	1971 Feb.	9	11:20	ΔМ	_360 345	SE Sec. 15-12-3; E SW 10-12-3; E NW 15-12-3 SE NE NE 1; SW NE 1; SE NW NE Sec. 15, T12N R3E.
	HAINSTOCK	Irene	Richard	Branigar Lake Properties of Wisconsin Inc.	373844	1971				259	
	·	Barbara	ntenard	Sauk City Electric	Satn. 374715	1971		8:30		361	Volume 258 of Mortgages on page 435.  Lots 5 through 8 and Lots 9 through 12 except W
	HAMILTON	Cecil		and Water Department .	Easement 374796	Apr. 1971	22	8:15	AM	277 260	85' - Block 23, Turner & Grubb Add. Vil. Sauk City.
	HAMBURG	Armond H.	Ruth A.	State Bank of Cazenovia	**ortgage 375075	Apr. 1971	27	2:50	PM		Land in Sec.32, T13N R3E - see record.
	HACKER	Annalee J. David J.	•	Bank of Middleton	Mortgage	May	.13	10:30	AM		Lots 1 & 2 Blk 14 Turner & Grubbs Add to Vil. Sauk Cit
The series of the series are a series and a series are series and the series are series and the series are series and the series are series are series and the series are series	HALWEG	Julia	Robert	eta Alpine Valley Ski Area, In Wisconsin Conference Assoc	375096 W. Deed	1971 May	114	10:40	ΑM	572	SE4 SW4 Sec. 22, SE4 Sec. 21, NaW4W4 Sec. 27, SE4 SW4 Sec. 22, all TllN, R7E, with exceptions.
	HACKETT	Charles H.	Mable	Wisconsin Conference Assoc of the Seventh Day Adventi	ts W.Deed			2:40	PM	361 717	Lot 9 blk 3, Peck's Add to City of Baraboo, formerly/
	HA CKBAR TH	Eugene	Lois A.	General Telephone Company of Wisconsin	375594_ Easement	197 June	11	8:30	AM	362_ 246	Pt: NE WE Sec. 31, Tl2N, RLE, Town of Reedsburg.
	HAMMOND	Ann George A.		John P. Odell, etux	375622 W.Deed	1971		_8 <b>:</b> 35		362_	N's NE'4; NE'4 NW'4 w/except. Sec. 1-13-4 and Land in Juneau County.
1		Cecile	Raymond K.	Lewis M. Peterson, etux	376038	1971 July		11:00		362	Pt: NE' SE' Sec. 17, T12N R6E.
	,	Gecile		·	W.Deed XXXXXX	XXXX				XXXXX	RKX XIER XSEXXROUXXXEXXIXEX
1	rkekræxxenklykeen			A A A A A A A A A A A A A A A A A A A	**************************************	1971			l li	363	and day and da
	IANUS	Chester V.	Sally A.	Donald Levy, etal	W.Deed376640	July 1971	26	2:30	PM	262	Lot 2 Blk 4 Unit 4 Dells Manor Town of Delton.  SW4 NE4; NE4SE4; E2 NE4 NW4; NW NE4 w/except.
	HACKL	Bernadetta	0scar	Bank of Spring Green	Mortgage 376713	Aug. 1971	4	1:45	ΡM	330 262	Pt: NEWNEW; NEW All Sec.29, T9N R3E etc.
	HANNAH,		Rita (Massey)	Bank of Spring Green	Mortgage	Aug	10	8:30	AM .	402	Lots 4,5,6, Blk 7 Post & Hoxie's Add Vil.SpringGreen
	HAMMER	Elmer	Margaret	Michael J. Gile, etux	377298	1971 Sept	9	10:2	5AM	147	Lot 2 Blk 1 Mrs. Wheeler's Add City of Baraboo Part of NE SW 36-12-6.
·	HA CKER	Annalee David		Sauk <sup>C</sup> ity Elec. & Water Dep Vil. Sauk City	Easement	1971 Sept.	13	8:30	AM	364 167	Pt: Lots 1 and 2, block 14, Turner & Grubb Addition Village of Sauk City.
		Joy W.	Sylvia J.	Branigar Lake Properties of Wisconsin, Inc.	377404	1971				263	Sub.  Lot 59 Staghorn Unit of Branigar's Dutch Hollow Lake
A STATE OF THE PARTY OF THE PARTY OF THE PARTY OF THE PARTY OF THE PARTY OF THE PARTY OF THE PARTY OF THE PARTY OF THE PARTY OF THE PARTY OF THE PARTY OF THE PARTY OF THE PARTY OF THE PARTY OF THE PARTY OF THE PARTY OF T	HAEFER		Leda	Henry W. Hoefer, etux	Mortgage 377476 Affidavit	1971 Sept	20	8:00	AM	364	Waswa & Swanwa all Sec. 21, Tl2N, R5E, w/except.
A STATE OF THE PARTY OF THE PAR	- 1 of all virtual scales is a first one of		Margaret	11 12	377635	1971			Ì	263	No Lot 1, Blk. 6, Orig. Plat City of Reedsburg.
	HAEFER	,,,, <u>, ,,,,,,,,,,,,,,,,,,,,,,,,,,,,,,</u>	Lester	The Reedsburg Bank	Mortgage 377633_	Sept. 1971				263	, , , , , , , , , , , , , , , , , , , ,
	HAMBURG	Benno L.	Mary	The Reedsburg Bank	Mortgage 377729	1971		3:30		364	Pt: Wane 4 8-13-4. Pt: Saswase 5-13-4. SE4 Sec. 19, Was SW4 Sec. 20, E2 SW4 NW4 Sec. 29,
	HANKO	Alice		Everett J. Cortleyou, etw	L.Contr. 378073	0ct. 1971	1	8:30	MA	508 365	Wa NWa Nwa Sec. 29, all Tlln, R3E.
	HAMM		Robert E.	Lawrence D. Black, etal	W.Deed 378300		19	4:10	PM	9 <u>1</u> 365	Land in Sec. 35, T13N R7E - see record Lot 2, Block 1, Mrs. Wheelers Addition to the City
	HAMMER	Elmer	Margaret	Michael J. Gile, etux	W. Deed	Nov.		2:10	PM	295	of Baraboo Pt: NE SW 4 36-12-6.
	HAMBURG	Charles B.		Frederick W. Droes	378447Affidavit	1971 Nov.	8	.8:30	AM	365	Pt: Lot 6, Blk 13, Mott's First Add City of Reedsbur
	HAMILTON, Estate		Ruth	Damon B. Hamilton	378511 OrderSum.Set	1971 Nov.	9	<u> </u>	_PM	365 193	Undivided 2/3 int in Assessor's Lot 21 Assessor's la
	HAMMERMEISTER	Eunice Gerhart H.		The Baraboo National Bank	378780 Mortgage	1971	2),	12:05	РM	264 164	Pt: NW4 SE4 & NE4 SE4 Sec.19, T12N R7E
- water to the control of the second tensor and the second tensor to the second second tensor to the second	НАММ	and the same of th	Monica Lee Steven H.	<u> </u>	378912	1971		3:35		264	Lot 10; Sta Lot 11; N 5 ft Wa Lot 9 all Blk 6
		, and an amount carry .	Patricia A. Robert J.	Bank of Spring Green The First National Bank & Trust Company of Barabo	Mortgage379200	Dec. 1971	l	1		547 265 82	Orig Plat Village of Spring Green. Pt: NE SE
		Eunice M.	ropers 9.		379231	1971		2:50		265	
		Gerhart H.	Margaret	The Baraboo National Bank	Mortgage 47498	Dec. 1972 Jan.		11:20		106 FILED	Pt: SEA NWA Sec. 7, TllN R7E
	HAEFER, Etal .	Dorothy J.	Lester	Farmers & Merchants Bank	Fin.St. 379449	Jan.   1972		8:30 1	M	366	acquired, etc.inPt: Lots 20 & 21 Blk 13 OrigPlatCityEd
	HALVERSON	Gerald F. Dorothy J.		Village of Prairie du Sac		Jan. 1972	13	11:15	AM		Pt: NW SW Sec. 1, T9N, R6E, Town of Prairie du Sec.
	HALVERSON	Gerald F.		Bank of Prairie du Sac	Mortgage	Jan.	13	11:15	AM	268	Pt: NW SW4 Sec. 1, T9N, R6E, Town of Prairie du Sac.
	HALCARZ	* *	Loretta J. Ronald J.	The Reedsburg Bank	379899 R.E.Sec.Agmt	1972 Feb.	16	8:30	AM		Pt: SE4 Sec.34, T14N.R6E
	HANKO			State Bank of Cazenovia	380028_ Mortgage	1972 Mar.	1	8:30	AM	265_ 714	St NE4 & St NW4 Sec. 33, T13N R3E w/ except.
	HAMBURG .	Charlene <sup>M</sup> ae Donald		Richland Center Federal Savings and Loan Associatio	380408 n Mortgage	1972 Mar.	30	8:30	AM	266 <u> </u>	Lot 19 Assessor's Plat of Black Hawk, Town of Troy
	HAEFER	Edward H.		General Telephone Company of Wisconsin		1	24	8:30	AM	368 169	Pt: Waswa Sec. 16, Tl2N, R5E, Town Excelsior.
· · · · · · · · · · · · · · · · · · ·			Michael A	The Baraboo National Ban	380848	1972 Apr.				266	E 32 ft Lot 9; & W 18 ft Lot 10, Blk 12, Moore & rown's Add. City Baraboo. Lot 4 Blk 39 City Barabans.
		Angeline	MANAI	KARAMAN XAMAMAAKAT XXXXAMAA	XXXXXX	XXXX	ŀ	•		368	
, .	natrach		THREEKE	NIXXIXANUSIN AVCO Financial Services of	381368	1972			·	267	X REXXX MAZNEX REALX X RATION
	HAIRE	Josephine L. Dorothy J.	Lyle W.	Wisconsin, Inc. (and all all all all all all all all all al	Mortgage 381716 W. Deed	May 1972 June	19	8:30	i li	369	Pt: SF4SE4 Sec. 30, Tl2N, R4E.
•	HALVERSON	Gerald F.		Anthony A. Palmer, etux The First National Bank &	W. Deed 382001	June 1972	5	11:50	ΑM	96° 268	Assessor's Lot 37, Village of Prairie du Sac. (Pt: SE 35-12-6)
	HACKETT	Judith A. Barbara S.		Trust Company of Baraboo	Mortgage 382182		16	10:05	AM	11 268	Lot 4 Blk 44 City of Baraboo, formerly Adams
	HAMMER	Edwin J.		The Baraboo National Bank	Mortgage	June	23	9:45	AM	184	Pt:NE NE Sec. 35, Tl2N, R6E, City of Baraboo.
	HALVERSON	Elizabeth J. Andreas M.		Branigar Lake Properties of Wisconsin, Inc.	382624 Mortgage	1972 July	14 1	1:00	AM	268 522	Lot 374 Sioux Trails Add Branigar's Dutch Hollow Lake Sub.
	HACKER .	Annalee J.  David J.	1	Harles M. Rethard, etux	382747 W. Deed			.8:30.	AM	370_ 37	Lots 1 and 2, Block 14, Turner and Grubb's Addition to Village of Sauk City.
	HALLER	Angeline	Michael A.	Harold J. Gavin, etal	382804 W. D <sub>eed</sub>	1972 July	24	10:05		37 <del>0</del> 73	Lot 4, Blk. 39, City of Baraboo, form. Adams.
	HALLER	Angeline	Michael A.	_The Baraboo_National_Bank	382812 Mortgage	1972				268 659	Pt: SW Sec. 35, Tl2N, R6E. The E 32 ft Lot 9 & W 18 ft of Lot 10, Blk. 12, Moore & Drown's Add. CityBaraboo.
,	HABITH	Frank A.	Louise	Raymond E. Goodman, etux	382897	197	2			370	The state of the s
`		TIGHT Me	TWITZE	reguliona no doodilan ecux	L.Contract	οπτλ	د ا ــ	_ں د ہی	uli	.110	Pt: SWANWA, NWASWA Sec. 24, T13N, R3E, Town LaValle.

LOCATE NAME BY REFERENCE TO KEYTABLE IN FRONT OF THIS SECTION

2-D

GRANTOR DATE OF RECEPTION воок NO. OF INSTRUMENT GRANTEE DESCRIPTION OF LANDS KIND OF INSTRUMENT GIVEN NAMES GIVEN NAMES A TO K ноик 2. PAGE SURNAME Meralyn Baraboo Federal Savings 1972 269 .383068. and Loan Association HAFERMAN Pt: NW4 SE4 Sec. 21, T13N R6E Leonard Mortgage 147 Aug. 4 2:35 PM 38 3118 Elaine LaGolda 1972 HAGERTY, Incomp. by Josephine Giblin, etal AM 10:30 262 Pt: SW4SW4 Sec. 22, Tl3N, R3E, Vil. LaValle. en. Gdn. Leo E. dn.Deed Aug. Joyce M. Branigar Lake Properties 383175 1972 269 Lot 439 Summit Add Branigar's Dutch Hollow Lake HAGEMANN Howard L. of Wisconsin, Inc. 11:50 AM 227 Mortgage Sub. Aug. 383448. W. Deed Lillian \_370 5**1**2 1972 21 8:30 AM Herb Damron Pt: SWANWA Sec. 22, Tl2N, R5E, etc. HAGI Roger Aug Carolyn Consent & Sub.Agmt. 52420 1972 20x60 Rochester Silo, unloader, tripod, etc. See record SW4 NW4 Sec. 35 Spring Green Township T8-9N,R3E. FILED Consent & Sub 21 10:05 HACKL James 0. Aug. Commodity Credit Corp. Dorothy I. 383834. 371 1972 Albert C. HAMILTON Cyril E. Thibert, etux 6 Pt: NW4 SW4 SW4 Sw4 Sec.35, T12N R6E W.Deed 3:55 PM Sept 3 .383848. 1972 HAGEN Andrew Lloyd Anderson 55 371 Assign.Mtg. Sept 8:30 Volume 235 of Mortgages on page 289 11972 State of Wisconsin \_384124\_\_ 184 371 HALWEG Marian Department of Natual Resources)Option 3:00 PM Pt: Swasea. Pt: Nwa Swa all Sec. 17, TllN R7E In Greenfield 384159 Carolyn General Telephone Company 1972 of Wisconsin Easement 20 B:30 AM 227 Pt: Sh NE Sec. 34, T9N R3E. HACKL James O. Sept. Lots 20 and 21, Block 7, South Park Addition 384178 371 1972 W. Deed 20 11:35 AM 243 HANKE, Etal Mary E. Hulburt Ervin R. Cole, etux Sept. to City of Reedsburg. Saint Paul 384235. 1972 St SE4 SE4 w/except.Sec.21; Nt NE4 NE4 w/except.St NE4 The Federal Land Bank of HACKBARTH, Etal Mortgage Eugene Lois Sept. 21 1:55 PM 375 NEA w/except; Wa NEA w/except. Sec.28 Na NEA w/except, 31-12-4.etc. Evangeline \_384648\_ 1972 371 538 371 666 Oct. 10 4;15 HAAG Frank W.Deed illage of Plain Lot 1 except S 30 ft Blk 6 Orig Plat Vil Flain. 384836 1972 Oct. 17 11:35 HANKO Alice Everett J. Cortleyou, etux Q.C. Deed AM ESWANWA: & Wanwanwa Sec. 29, Tlln, RJE 384892 HANLEY, Estate Order Sum.A.s. 18 696 Lot 2 Blk 4 Brown's Add City of Baraboo Lot 10 and St of Lot 11 and N 5 ft of W2 Lot 9 al Merl J. Hanley, etux Lucy 10:10 AM Monica Lee 385154\_ 372. 1972 Oct. |31 Block 6. Original Plat of Vil. Spring Green. W. Deed MMAH Steven H. Marie A. Jelle -372 385234 State of Wisconsin Depart-1972 Pt: SWSE Pt: NWSE all Sec. 17, Ill, R7E, Th. Greenfield. 163 ment of Natural Resources Nov. 2 1:45 PM Option Marian HALWEG Association of Baraboo 385320 SSEISEI w/except. Sec. 21; Pt: NENE NEW SEE WE Wexcept. WENE W/except. NEW Sec. 28; NEW SEYS Sec. \$1, T12N, RLE. 271 521 1972 6 The Production Credit/ ..... PM HACKBARTH, Etal Mortgage 2:30 Eugene Lois Nov. 385860 Real Estate 272 1972 Bernadetta Swarea; neasea; eaneana; & marea sec. 29-9-3. HACKL Oscar Bank of Spring Green 260 4 8:30 AM Sec. Agmt. Dec. Sparta Federal Savings -385987-1972 HANKO lfred 'F. Mary E. and Loan Association Mort gage 55206 Ct: SE SE Sec. 9, T13N R3E Town of LaValle, etc. 1090 COOP Corn Crib w/high-point roof on W Dec. 1973 10:05AM -344 FILED 10 8:30 AM HACKBARTH Empire Credit Company Fin. St. Sec. 28, T12N, RLE Eugene Lois Jan. \_\_\_387098 Mortgage 1973 Feb. 273 357 HAMILTON Bank of Prairie du Sac 12 8:30 AM Arden Land in Block 9, Original Plat Vil. Prairie du Sac 1973 Pt: Lots 1, 2, & 5 Block 2, W. H. Jacobs! Subdivision \_387238\_ Baraboo Federal Savings Carolyn M. City of Baraboo. 461 | 3:40 PM HAMMER Donald A. nd Loan Association Mortgage Feb. 20 Pt: Swawa Sec. 35, Tion, R5E, Pt: Swawa Sec. 35, Tion, R5E. Pt: Nwawa Sec. 35, Tion, R5E. 387589. 1973 374 .. HAGER Ruth Mar. 13 9:20 AM 439 Kenne th Elmer Enge, etux Easements 387899\_ 1973 374 State of Wisconsin, Dept. HAIWEG 624 Marian Mar. 30 9:35 AM of Natural Resources Option. See Volume 372 of Deeds, page 163. Wisconsin Power 388175 1973 Easement HACKL Bernadetta Oscar and Light Company Apr. | 17 8:30 AM Pt: NESSES Sec. 29, T9N, R3E Barbara E. 388183 Cons.Mtg. Pt: SEANW Sec. 33-12-5, Village of Ableman HAEFER Farmers & Merchants Bank Apr. 117 10:10 AM David D. 388196 1973 Cons.Mtg. 11:45 AM 486 HAMMER Apr. 17 Pt:Ez Outlot 5, Vil. of Litchfield, now City of Baraboo The Baraboo National Bank Larry .388366 1973 HAMER Gerald H. James M. Waters, etux W. Deed Apr. 26 Linda L. 10:30 AM 157 Pt: NE4 NW4 Sec. 18, T8N, R3E, Town of Spring Green. 388367 375 1973 W. Deed HAMER Christina M. James M. Waters, etux 26 10:30 AM Pt: NE4 NW4 Sec. 18, T8N, R3E, Town of Spring Green. 388411 8330 AM HAGENAH 30 648 Volume 235 of Mortgages on page 282. Edwin G. Margaret John H. Hagenah, etux Satn. Apr. 388711 Mortgage Builders & Remodelers, Inc. HAMBURG 14 125 June Vernon 8:30 AM Pt: NW SW Sec. 22, TllN, RLE. 389037 *-*--405 29 10:15 AM Lot 12, Block 1, Mackey's Second Add. to City of Reedsburg. HANKO Farmers & Merchants Bank Mortgage Clarence G. Wendy M. May 389240 1973 HAMILTON, Estate by Per. Rep. Damon Q.C.Deed 10:15 AM Kenneth H. Stewart, etux June Pt: SW Sec. 36, TION, R6E Ella Saint Paul 389317 1973 275 HALVENSLEBEN Ernest The Federal Land Bank of / 12 10:20 AM SWANEA, Wasea, Sec. 20, T13N, RLE. Mortgage June 619 389363 W. Deed Eunice 376 86 1973 Bary L. Hammermeister.etux 13 4:25 Gerhart H. HAMMERMEISTER Pt: NW SE & NE SE Sec. 19, T12N, R7E 389364 275 647 1973 Pt: NW SE 4 & NE SE 4 Sec. 19, T12N, R7E HAMMERME ISTER Gary L. The Baraboo National Bank 13 4:25 PM Rose M. Mortgage June 389465 \_ 376 150 Margaret Ann 1973 HANGER Leo W. Alwin, etux 3:00 PM William D. 18 Pt. E-5W4, Sec. 35, T12N, R6E. W. Deed June 389513 276 5 1973 HAIRE June 20 8:30 AM Josephine Lyle Monroe Finance Corporation Mortgage Pt: SE SE Sec. 30, Tl2N, RLE \_389603 1973 376 of Wisconsin, Inc. HAERTLEIN . Branigar Lake Properties/ George H. Marion Lot 236 Alpine Add. Branigar's Dutch Hollow Lake Sub., etc Q.C.Deed June 25 1:40 PM 251 The First National Bank 1973 276 Lot 4, Block 44, City Baraboo Form. Adams. Pt: ... 389831 HA CKETT Robert H. Judith A. & Trust Company of Baraboo Mortgage 253 390369 W. Deed 1973 Aug. 377 81 Pt:  $SW_{+}^{1}SE_{+}^{1}$  Sec. 9, T12N, R4E. Pt:  $S_{-}^{1}SW_{+}^{1}$  Sec. 16; Pt:  $NE_{+}^{1}NW_{+}^{1}$  Sec. 21; Pt:  $NW_{+}^{1}NE_{+}^{1}$ HANKO, Est. by Per. Rep. Pauline Daniel A. Mundth, etux 2 10:30 AM General Telephone 390425 1973 377 Easement 59900 Aug. | 1973 6 B:30 AM HAEFER Company of Wisconsin 116 Sec. 21, all T12, R5E, Town Excelsior. Edward H. Amendment of Document No. 55206.  $SW_{\overline{4}}^{1}NE_{\overline{4}}^{1}$  Sec. 28, Tl2N, R4E Empire Credit Company Div FILED 6 1:30 PM Fin. St. Aug. HACKBARTH Eugene Lois 390790 377 408 Vol. 179 Deeds, Page 550. Vol. 323 Deeds, Page 220. Pt. Assessor's Lot 280, City of Reedsburg. 1973 HANKO Herbert Matt P. Hanko Affidavit Aug. 23 8:30 AM. Mrs. Barbara General Telephone 391523 Pt: Lots 9, 10, 11 & 12 & Pt: Lot 12 all Block 23 HAMILTON 8:30 AM Cecil E Company of Wisconsin Easement Sept. 25 Turner & Grubb's Add. Vil. Sauk City 378 249 391685 1973 Gussa Hankins 0ct. 2 9:55 AM Lot 16, Blk 5 S. Park Add. City Reedsburg. HANKINS, Estate Cert.Term Guy Lillian 1973 378 391697 Pt:  $SW_{4}^{1}NW_{4}^{1}$  Sec. 22, T13N, R5E, etc. Herb Damron W. Deed Oct. 2 3:25 PM 267 HAGI Roger

LOCATE	NAME	BY	REFERENCE	то	KEYTABLE	IN	FRONT	OF	THIS	SECTION.

	LOCATE NAME I	3Y REFERENCE TO KE	EYTABLE IN FRONT OF THIS SECTION.					( 2-E
FAULTLESS RECORD INDEX	GRANTOR				DATE OF	RECEPTION		
SURNAME	GIVEN NAMES A TO K	GIVEN NAMES L TO Z	GRANTEE	1. NO. OF INSTRUMENT 2. KIND OF INSTRUMENT	MONTH DAY	T	1. BOOK 2. PAGE	DESCRIPTION OF LANDS
JOHNAME	A TO K	L TO Z	Shaha an III	602757	<u> </u>			λ
HAMILTON	Eleanore Page		State of Wisconsin(Depart ment of Natural Resources	Option		2:45 PM		Sec. 31, T13N, R6E Lot Blk. 2, Orig. Plat Vil. Fern Dell Tn. Delton
HAKE	Barbara A. Daniel D.	,	George Frantik, etux	392034 W. Deed	1973	8:45 AM	378	
· reproduction the contract of	•		of Wisconsin	392020	1973		378	Apply 10 Am of 2 and 10
HATZ, Trust	Jacob		General Telephone Company/	Easement 392302	1973	8:30 AM	278	Pt: SINW & NW SW Sec. 9, T9N, R6E, Tn Prairie duse
HANKO	Bernice	Leo Lillian V.	State Bank of Cazenovia State of Wisconsin(Depart	Mortgage	Nov. 2	8:30 AM	574	$S_{\frac{1}{2}NE_{\frac{1}{4}}}^{\frac{1}{4}} \& S_{\frac{1}{2}NW_{\frac{1}{4}}}^{\frac{1}{4}} Sec. 33, Tl3N, R3E, w/except.$
HATZ		Lillian V. Lyman	ment of Natural Resource	s) W.Deed		10:30 AM		$NE_{ij}^{1}NE_{ij}^{1}$ Sec. 31, TllN, R7E.
	Tono U	Robert E.	Sparta Federal Savings and Loan Association	392345 Mortgage	1973 Nov. 5	5 10:00 AM	278 4 621	Pt: $NW_{4}^{1}SW_{4}^{1}$ Sec. 27, T13N, R6E.
HAMPTON	Jane H.		State of Wisconsin(Depart	392343	1973		378	
HALWEG .		Marian	ment of Natural Resources)	392505	1973	10:00 AM	379	Pt: $SW_{\mu}^{1}SE_{\mu}^{1}Sec. 17$ , Tlln, $R7E$ $NW_{\mu}^{1}Sec. 19$ , Tlln, $R5E$ ; $E_{2}^{1}E_{2}^{1}SE_{\mu}^{1}NE_{\mu}^{1}Sec. 24$ ,
HANLEY	Beatrice I	N.	Wilbur M. Hanley The Federal Land Bank	Q.C.Deed 392905	Nov. 13 1973	3 8:30 A		TllN, R4E.
HAINSTOCK	Irene	Richard	of Saint Paul	Mortgage	De¢.7	4:15 P		$W_{2}^{1}SE_{4}^{1},SW_{4}^{1}NE_{4}^{1},NE_{4}^{1}SW_{4}^{1}$ Pt: $NW_{4}^{1}SW_{4}^{1}$ Sec. 26, T13N, R2E.
HAMILTON	Arden G.	Patricia J.	Bank of Prairie du Sac	393076 Mortgage	1973 Dec. 19	9:45 A		Lot 9 Lubec Meadows Sub. Vil. Prairie du Sac
		Patricia J.	Larry C. Roelke, etux	393273 W. Deed	1974	10:40 AM	380	Lot 1 Blk "A" Carlyn Sub. Vil. Prairie du Sac being plat of Blk 6 Jacob's Sub. NW SE 4 Sec. 1-9-6
HAMILTON	Arden G.	rauricia 0.		393342	1974		380	
HAMMER	Barbara S. Barbara A.	·	Edwin J. Hammer	Q.C.Deed	Jan. 9		M 108 380	Pt:NE NE Sec. 35, T12N, R6E, City of Baraboo.  all Parcel No. 5 in Certified survey Dated Dec.
HANNEMAN	Harold V.		Ray-Van, Inc.	Q.C.Deed	Jan. 22	2:35 P	M 215	28, 1970 in $NE_{11}^{1}$ Sec. 32, Tl2N, R6E, Tn. Baraboo
HAGEMANN	Joyce M. Howard L.		Richland Center Federal Savings and Loan Associati		1974 Jan. 2	5 8:30 AM	695	Lot 439 Summit Add. Branigar's Dutch Hollow Lake Sub
. M. Maria M. Materiania in cry is a synthesis of it is a management to an empirical method for the left to	Alfred F.	Mary	Company Excel Mortgage Insurance	393548 Affidavit	1974	2:13 P	380	Pt: $SE_{+}^{1}SE_{+}^{1}$ Sec. 9, Tl3N, R3E Town of LaValle, etc. Vol. 272 of records page 344.
HANKO			Excel Mortgage	393549	1974		380	
HANKO	Alfred F. Kathleen M.	Mary	Insurance Company The First National Bank &	Q.C.Deed 393701	Jan. 28	2:13 P	262	Pt: SE <sup>1</sup> <sub>4</sub> SE <sup>1</sup> <sub>4</sub> Sec. 9, T13N, R3E, Tn. LaValle Pt: Lots 2 & 3 Block 2 Skupniewitz's Sub.
∪ HADTRATH	Donald		Trust Company of Baraboo	Mortgage	Feb. 8	10:00 AM	85	City Baraboo
HAMILTON	Donald F.	Nancy K.	Baraboo Federal Savings and Loan Association	393872 Mortgage		5 3:35 P		Pt: Lot 2 all Lot 3 and Pt: Lot 4 all Isenberg's Addition to the City Baraboo.
HANDRICH, etal	Barbara J. Gary G.	,	Baraboo Federal Savings	393915 Mortgage	1974	10:55 AM	280	ElsElsEls, Sec. 7, Tl3N, R6E.
A REPORT OF THE PROPERTY OF THE AND ADDRESS OF THE PROPERTY OF	Barbara J.		and Loan Association Baraboo Federal Savings	64136	1974		FILED	Trac.: Mobile Homes: mower, blades, all equip &
HANDRICH, Etal	Gary G.	· · · · · · · · · · · · · · · · · · ·	and Loan Association State of Wisconsin(Depart		197+	7 10:55 A	380	furnishings, etc. E2SE tSEt Sec. 7, T13N, R6E, Defton.
HAMILTON	Eleanore Page		ment of Natural Resources	W.Deed 394074	Mar. 7	8:55 AM	1 668 380	Lot 4 Blk 2 Orig. Plat Vil. Fern Dell, Sec.31-13-6 Pt: Lot 5.Lct6 Blk. 7 Post & Hoxie's Addition
HANNAH	John W.	Rita(Massey)	Victor J. Bindl, etux	W. Deed	Mar. 11	8:30 AM	677	Village of Spring Green, T8N, R4E
HAINSTOCK	Delma		Ervin H. Vollbrecht	394142 Q.C.Deed	1974 Mar. 14	8:30 AM	380 728	Lot 6, Blk. 10, Mott's 1st Add., City of Reedsburg,
The state of the s	Evelyn Edward		General Telephone Company of Wisconsin	394165	1974 Mar. 15		381	Pt: E <sup>1</sup> / <sub>2</sub> SW <sup>1</sup> / <sub>4</sub> Sec. 27, TiON, R5E, Town Honey Creek
HAGER	Belva E.		Dairyland	394330	1974		381	The state of the s
HAGENAH	John H. Carolyn M.		Power Cooperative	Easement 394378		_	381	W <sub>2</sub> SE <sub>4</sub> Sec. 11, T13N, R2E Pt: Lots 1, 2, & 5 Block 2, W. H. Jacobs' Sub.
HAMMER	Donald A. (H	.)	Roger Harris Greenwood, e	tux W. Deed	Mar. 27	9:17 A	1 204	City Baraboo, etc.
HACKBARTH	Eugene	Lois	The Reedsburg Bank	394432 Mortgage 394664	1974 Mar. 29	8:30 AM	280 579	$N_{2}^{1}NE_{4}^{1}$ Sec. 28, w/except.Pt: $S_{2}^{1}SE_{4}^{1}SE_{4}^{1}$ Sec. 21, T12N, R4E. Pt: $SW_{4}^{1}NE_{4}^{1}$ ; $NE_{4}^{1}SW_{4}^{1}$ Sec. 28, T12N, R4E, etc.
HANGER		Margaret Ann William I		394664 nkscons R.E.	11974		281	Lot 5 & Pt: Lot 4 Blk 9, Orig. Plat City of Baraboo w/except. Lots 23 & 24 Hein's Add. City Baraboo
-vierrammid fluores: 49 schiq philosossumiranes na subspranhabenhibens (1974 na maddhniachdenna as main mach	V		General Telephone	394700	1974		381	A SECOND STATE OF THE SECOND S
HAGER	Kenneth	Ruth	Company of Wisconsin	Easement 395617	1974	6 8:30 AM	B82	du Sac
HACKBUSH		Laura	Paul Schmidlkofer, etux	L.Contract 395897		8:30 AM	454 383	Lots 6 & 7 Blk 1 W.T. Kelsey's Add. Vil. Prairie/
HANKO	Helen E.	ADDITIONAL OF A VARIABLE OF THE REPORT OF THE STATE OF TH	Clarence B. Hanko	Q.C.Deed	June 11	1:50 PM	10	1/3 Int. in Assessor's Plat Cert. Sur.#31 Lot D.
HANKO	Clarence B		James F. Gavin, etux	395898 W. Deed	1974 June 11	1:50 PM	383	Cert. Surv. #31 Lot D. Assessor's Plat City Reeds/
	Evelyn	NA SE E SE SERVICE DE LA SECULIA DE LA SECUL		395943	1974		282	
HAGER	Edward	Name at the second test of the s	Wisconsin Finance Corporati The First National Bank &	395998	1974		282	Pt: Lots18 and 19 Block 2 Remington, Jacobs, Thoma
HALBACH	Edria L.	Richard F.	Trust Company of Baraboo	Mortgage 396154	June 17	1:50 PM		& Prentice'S Sub. City Baraboo, etc.
HANEY	Andrew R.	Robert F.		k W. Deed	1974 June 26	8:30 A	195	Lot 10 Goldfinch Add, to Lake Redstone Sub.
HAMLIN	Ellen J. Donald Marion	l l	First Federal Savings and Loan Association of Ma	396206 dison Mtg.	1974	1 1	282	THE RESERVE AND A SECOND SECON
	Ellen J.		First Federal Savings and	396517	June 28	A LAND	282	
HAMLIN	Donald Mari		Loan Association of Madiso	396537	July 16 1974	. .8:05. AI	383	Pt: NWHNEH Sec. 1, T9N, R6E, Vil. Prairie du Sac, etc
HANGER	Cecilie	Raymond K	Donald E. Hirst, etux	W.Deed	July   16	5 11:35 A	¥ 447	
HANGER	Cecilie	Raymond K.	Donald E. Hirst, etux	396701 W. Deed		8:30 A	4383 551	Pt: $NE_{\psi}^{1}SE_{\psi}^{1}$ Sec. 17, Tl2N, R6E
HALLER	Angeline	Michael A.	The Baraboo National Bank	396714 R.E.Sec.Agm	1974 t. July 2	25_1:50_I	283	Pt: SWHSWH Sec. 35, T12N, R6E. Pt: Lot 9 & 10 Block 12 Moore & Drown's Add. City Baraboo
				396734	1974		283	Wollime 200 of Mortgages on page 188
HAMBURG	Joyce M.	Mary Mary	Arold Hamburg, etal	397244	1974	10:10 AM	. 93 381	Volume 200 of Mortgages on page 488  Pt: NW 14 NW 14 Sec. 19, T13N, R3E Lot 439 Summit
HAGEMANN	Howard L.		Vernon Electric Cooperativ	Esmt. 397439	Aug. 23	9:45 AM	1 187 381	Pt: NW <sup>1</sup> / <sub>1</sub> NW <sup>1</sup> / <sub>2</sub> Sec. 19, T13N, R3E Lot 439 Summit Sub. Dutch Hollow Lake
HACKBARTH	Eugene	Lois	Roger J. Giese, etu	W. Deed	Sept. 4	3:45 I	339	Pt: N=NE+ Sec. 31, Tl2N, R4E; SW+NE+ Sec.31-12-4
HACKBARTH	Eugene	Lois A.	The Reedsburg Bank	398203 Cons.R.E. Sec.Agmt.	Oct. 22	2 8:30 A		
HANGER		Margaret William	Jerald F. Schneider, etal	398272	1974	11:35 A	38 €	1
	_		United States of America	398473	1974		284 284	Lots 23 & 24, Hein's Add., City of Baraboo. $N_2^{1}NE_{+}^{1}$ Sec. 28, w/except.; $S_{-}^{1}SE_{+}^{1}SE_{+}^{1}$ Sec. 21 w/except T12N, R4E. Pt:SW $_{+}^{1}NE_{+}^{1}$ ; $NE_{+}^{1}SW_{+}^{1}$ Sec. 28-12-4
HACKBARTH	Eugene	Lois A.	Farmers Home Administration	n Mortgage 398487	197#	11:20 AM	305	<b>∥</b>
HAMMER		Larry Laverr	Michael Hammer	Decree	Nov. 7	8:30 AM		Decree and Order for Change of Name - See Record
•								•

ightharpoonup locate name by reference to keytable in front of this section.

FAULTLESS RECORD INDEX	RANTOR			1. NO. OF INSTRUMENT	DATE C	F RECEPTI	ON	1. BOOK	
SURNAME	GIVEN NAMES A TO K	GIVEN NAMES L TO Z	GRANTEE	2. KIND OF INSTRUMENT	MONTH I	DAY HOUR	PART OF DAY	2. PAGE	DESCRIPTION OF LANDS
HANKOI.	Bernice	Leo	George R. McConkey, etux	398547 Land Cont. 398606	1974 Nov. 1	12 8:30	MA	385 484 385	SanEla & Sanwa, Sec. 33-13-3, w/exceptions.
HANIFIN, Etal		Ruth Schweke	Norbert E. Isaacson, etux	W. Deed 398756	Nov. 1	15 9:5	5 AM	535 285	Lot 2, Block 9, of the Orig. Plat of City of Reedsburg. Lot 9, Lubec Meadows, a sub. Vill. Prairie du Sac.
HAMILTON	Arden G. Helen L.	<del></del>	Bank of Prairie du Sac.	R.E.Sec.Agm	Nov. 2	8:30	AM_	146	Land in Blk.9, Orig. Plat. Vill. Prairie du Sac, See
HANOLD	Gerold Agnes	-	Oakdale Electric Cooperation	79903 Te Esmt. 399023	1974 Dec. 1974	11 8:30	AM	386 69 285	Pt: WNNE Sec. 12, T13N, R3E, Tn. LaValle Lands in Volume 132 of Deeds on page 5 and Volume
HAMBRECHT	Eldon L. Barbara J.		Farmers & Citizens Bank	Mortgage 399188	Dec. 1	16 3:45	PM	348	119 of Deeds on page 612, with exceptions, etc.
HANDRICH, Etal	Gary G.		Tepee Park Campground, Inc.		Jan. 2	9:55	AM	260 386	Pt: SE <sup>1</sup> <sub>4</sub> SE <sup>1</sup> <sub>4</sub> Sec. 7, T13N, R6E
HAMMERMEISTER	Fred Doreen		Roy H. Nachreiner, etux		Jan. 1975	3 8:30	AM	277	Lot 2 Blk 2 Miner & Bohn's Add. Vil. Lime Ridge Lots 1, 2, 3, 4, 5, 7, 8, Block 14,
HAGELBERGER	Edward June B.		Delmer E. Holverson, etu	x W. Deed	Jan.	14 8:30	AM	394	Village of Valton
HANNAN	K. D.		E. James Brice Sauk-Prairie	399600 Land Cont. 399854	1975 Jan. 3	3:45	PM	386 602 286	Pt. NEWs, Sec. 35-12-6. NELSW, SELSW, ESSELNW, SWLNEL; NWLSEL Sec. 27,
HAGER	Edward		Veterinary Clinic, S.C.	Mortgage	<del>   -</del>	24 8:30		193	TION, R5E; NELTHWL Sec. 34, TION, R5E.
HAGSTROM	Gayle	Marvin H.	Farmers & Merchants Bank	399850 Mortgage		+ 8:30	. AM		Lot 2 and No Lot 3 Blk 2 Friede's Add. City Reedsbur
HAINSTOCK	Carol James_L		Gordon E. Griffa, etux	400685 W. Deed	1975 Apr. 2	22 10:3	30 AM		$SE_{\frac{1}{4}}^{\frac{1}{4}}NW_{\frac{1}{4}}^{\frac{1}{4}}$ ; & $NE_{\frac{1}{4}}^{\frac{1}{4}}SW_{\frac{1}{4}}^{\frac{1}{4}}$ Sec. 29, T13N, R2E w/except. NW $_{\frac{1}{4}}^{\frac{1}{4}}SE_{\frac{1}{4}}^{\frac{1}{4}}$ Sec. 29, T13N, R2E
HAGELBERGER	Doreen F. Edward G.		Farmers & Merchant s Bank	400720 Mortgage	1975 Apr. 2	3 10:20	MA, C	287 49 287	Pt: Lot 4 Blk 5 Titus Add. City Reedsburg, etc.
HAGSTROM	Gayle	Marvin H.	Ridge_Financial Corporation			25 8:30	MA	78	Lot 2 in $N_2^1$ Lot 3 Blk 2 Friedes Add. City Reedsburg
HALVENSLEBEN	Ella Ernest		Robert Halvensleben, etu	400751 Land Cont	1975 r. Apr.	25 8:30	MA C		$SW_{+}^{1}NE_{+}^{1} \& W_{-}^{1}SE_{+}^{1}$ Sec. 20, T13N, R4E
_HAGER	Edward		Maurice Enge	400826 W.Deed	1975 Apr. 2	29 3:15		388	$NE_{\frac{1}{4}}^{\frac{1}{4}}NW_{\frac{1}{4}}^{\frac{1}{4}}$ Sec. 34; $SE_{\frac{1}{4}}^{\frac{1}{4}}SW_{\frac{1}{4}}^{\frac{1}{4}}$ Sec. 27-10-5; $E_{\frac{1}{2}}^{\frac{1}{2}}SE_{\frac{1}{4}}^{\frac{1}{4}}NW_{\frac{1}{4}}^{\frac{1}{4}}$ Sec. 27-10-5, etc.
HAINSTOCK	Irene I		United States of America Farmers Home Administration	72950 Fin.St.	1975 Apr. 3	30 11:1		FILED	Town 0 and a sumplied inventory of
HANKINS	Erleen J	Thomas G.	2	Cons.R.E. Sec. Agmt.	1975 May 2	29 8:30	1 -	207	Pt: $SW_{u}^{1}NW_{u}^{1}$ Sec. 25, T10N, R6E.
HANKE	Delorice J.		Baraboo Federal Savings and Loan Association	401297 Mortgage	1975	30 10:5		454 287 483	Pt: Lot 2 Blk 25 City. Baraboo form Adams
HAGEMANN	Alvin		orth-West Telephone Company	401452	1975	9 11:35		388 458	NWANWA, Sec. 14-13-2, Town of Woodland.
Standard with Deliver 1900 and the standard standard of the standard standard of the standard	Mrs. Catherin			401600 1781	1975	7 9:50		388	Volume 159 on page 498
HAIGHT, Estate HAMMER	Edwin J.		Western Federal Savings	Jt. Prop. 402292 Mortgage	1975 July 2			288	Lots 7,8, & 9 Blk 1 English's Sub. City Baraboo
HAMILTON	Donna L. Craig J.	The second secon	The Baraboo National Bank	402603 Mortgage	1975	.5 4:00		288	Lot 12 Hickory Hills Sub. Tn. Merrimac
	Donna L. Craig J.		Walter C. Nadolny, etux	402604 W. Deed	1975		O PM	389	Pt: Frac. Gov. Lot 5, Sec. 9, TlON, R7E, Tn. Merrimac
HAMILTON HACKBARTH	Eugene	Lois A.	Erick Simniok, etux	403069	1975	2 12:01		390 282	Pt. $SE_{U}^{1}SW_{U}^{1}$ , Sec. 21-12-4.
				Q.C.Deed 403219 W. Deed	1975 Sept. 2		1	390 394	
HANKE, Etal		Mary E. Hulbur		403221	1975			390	Lot 13 Blk 11 South Park Add. City Reedsburg
HANKE, Etal		Mary E. Hulbu	Baraboo Federal Savings	W. Deed 403286	Sept. 2	22  8:30	AM.	396 289	Lot 12 Blk 11 South Park Add. City Reedsburg Lots 4 & 3 Certified Surv. in Vol. 2 Cert. Surv.
HALVORSEN	Joyce_A	Thomas C.	and Loan Association	Mortgage 403640	Sept. 2			290	Page 196 Pt: $SE_{i,j}^{1}SE_{i,j}^{1}$ & $SW_{i,j}^{1}SE_{i,j}^{1}$ 6-9-6, Tn. Prairie du Sa
HAEFER		Leda F.	Edward_Haefer, etux	Satn. 403728	1975	15 8:30		41 390	Volume 221 of Mortgages on page 443 Undivided one-half interest in and to Pt: Sec. 35
HAMM		Robert E.	Lawrence D. Black	W. Deed 403871	1975	L7 3:00		リンチ	T13N, R7E, Assessor's Plat Plummer's Grove-See Record
HAMMER	Edwin_J.	Linda A.	George A. Paske, etux	404030	1975	24 2:05	1	74	Pt: $NE_{\frac{1}{4}}^{1}NE_{\frac{1}{4}}^{1}$ Sec. 35, Tl2N, R6E, City Baraboo
HALWEG .	Julia G.	Robert M.	Ronald L. Lestikow, etux North-West	Land Contr.	Nov. 3	3:4	PN	391 178 391	Pt: $SE_{\mu}^{1}SW_{\mu}^{1}$ Sec. 22, TllN, R7E, Tn. Merrimac
HANKO	Barbara A.	Richard	Telephone Company United States of America	Esmt. 404250	Nov. 1975	6 8:30	AM	226 290	Pt: $NE_{\overline{4}}^{1}SE_{\overline{4}}^{1}$ Sec. 6, T13N, R3E
HAMM	David J.	, , , ,	Farmers Home Administration	Andread Anna Anna Anna Anna Anna Anna Anna An		14 8:30	MA	629 291	Pt: Lots 1 & 2 Blk 4 Titus' Add. City Reedshurg
HANSCHKE	Henry W. Kenneth	Theodore F.,	r. Farmers & Merchants Ba	commencement of a set of the commencement of the		9 10:00	AM	222	Lot 9 Hummingbird Add. Lake Redstone Sub., etc.
HAGER, Etal	Edward Cinda G.		Kenneth Hager, etux	Q.C.Deed 405414	Jan. 1	L3 8:30	MA C	392 309 100	Pt: SW4SE4 Sec. 27, T1ON, R5E. Lot 3 Cert. Surv. No. 219 Vol. 2 Cert.Surv. Page 219
_HALV <b>O</b> RSON	Gregory C.		State of Wisconsin Depart- ment of Veterans Affairs	Mortgage	Jan. 2	22 12:0	PM	178	being Pt: $SE_{\pm}^{1}SE_{\pm}^{1}$ Sec. 36-12-6, etc.
TT 4 3 (FFT 57) A 2 F	Arden G.	Patricia J.	Bank of Prairie du Sac	405831 Mortgage 406079	1976 Feb. 1	11::	15 AI	100 787 101	Lot 9 Lubec Meadows a Sub. Vil. Prairie du Sac
HAMILTON	•					3:55	PM		Lot 16 Bluebird Add. Lake Redstone Sub.
HAMILTON HAMLIN	Deloris M.	Roland M.	Beth C. Mularz, etvir				1	ו רחוד	DOU TO DESCRIPTION WAS BUILD TO THE PARTY OF
м Межения выполняющей общем расположения поставления поставления общения в поставления поставления поставления	Deloris M. Adeline F.	Roland M.	Willard Licht, etux	406530 W. Deed	1976 Apr. '	7 8:30	AM		Lot 54 Wren Add. to Lake Redstone Sub., etc.
HAMLIN .	Adeline F. Josephine	* ************************************	· · · · · · · · · · · · · · · · · · ·	406530 W. Deed • 406680 Mortgage	1976 Apr. 1 1976 Apr. 1	7 8:30 4 8:30		863 102 125	
HAMLIN HALVERSON	Adeline F.	Orin 0.	Willard Licht, etux of Madison, Inc	406530 W. Deed 406680 Mortgage 406808 Land Contr.	1976 Apr. 1 1976 Apr. 1 1976 Apr. 20	7 8:30 4 8:30	AM	863 102 125 102 297	Lot 54 Wren Add. to Lake Redstone Sub., etc.  SE <sup>1</sup> / <sub>4</sub> SE <sup>1</sup> / <sub>4</sub> Sec. 30, T12N, R4E Tn. Reedsburg  E <sup>1</sup> / <sub>2</sub> SE <sup>1</sup> / <sub>4</sub> Sec. 7, T13N, R6E
HAMLIN HALVERSON HAIRE	Adeline F. Josephine Barbara J. Gary G.	Orin 0.	Willard Licht, etux of Madison, Inc AVCO Financial Services Clauss Dells Tepee, Inc.	406530 W. Deed 406680 Mortgage 406808 Land Contr.	1976 Apr. 1 1976 Apr. 1 1976 Apr. 20 XXXXX	7 8:30 4 8:30 0 8:30	MA (	863 102 125 102 297 XXXX XXXX	Lot 54 Wren Add. to Lake Redstone Sub., etc.  SE <sup>1</sup> / <sub>4</sub> SE <sup>1</sup> / <sub>4</sub> Sec. 30, Tl2N, R4E Tn. Reedsburg  E <sup>1</sup> / <sub>2</sub> SE <sup>1</sup> / <sub>4</sub> SE <sup>1</sup> / <sub>4</sub> Sec. 7, Tl3N, R6E  XXXXXXXXXXXXXXXXXXXXXXXXXXXXXXXXXXX
HAMLIN HALVERSON HAIRE HANDRICH, Etal	Adeline F. Josephine Barbara J. Gary G.  XXXXXXXX Charlene Mae Donald	Orin 0.	Willard Licht, etux of Madison, Inc AVCO Financial Services Clauss Dells Tepee, Inc.	406530 W. Deed 406680 Mortgage 406808 Land Contrology XXXXXXXXXXXXXXXXXXXXXXXXXXXXXXXXXXXX	1976 Apr. 1 1976 Apr. 1 1976 Apr. 20 1878 XAMAXXXII 1976 May 4	7 8:30 4 8:30 0 8:30	AM AM XXXXX	863 102 125 102 297 XXXX XXXX XXXX XXXX XXXX XXX XXX XXX	Lot 54 Wren Add. to Lake Redstone Sub., etc.  SE <sup>1</sup> <sub>4</sub> SE <sup>1</sup> <sub>4</sub> Sec. 30, Tl2N, R4E Tn. Reedsburg  E <sup>1</sup> <sub>2</sub> SE <sup>1</sup> <sub>4</sub> SE <sup>1</sup> <sub>4</sub> Sec. 7, Tl3N, R6E
HAMLIN HALVERSON HAIRE HANDRICH, Etal HAWAXXXXX HAMBURG HACKER	Adeline F. Josephine Barbara J. Gary G. XXXXXXXX	Orin 0.	Willard Licht, etux of Madison, Inc AVCO Financial Services Clauss Dells Tepee, Inc. MXXXXXXXXXXXXXXXXXXXXXXXXXXXXXXXXXXXX	406530 W. Deed 406680 Mortgage 406808 Land Contr. MOKONX XXXXXXXXXXXXXXXXXXXXXXXXXXXXXXXXXX	1976 Apr. 1 1976 Apr. 1 1976 Apr. 20 10976X XAXXXXXXXXXXXXXXXXXXXXXXXXXXXXXXXXXX	7 8:30 4 8:30 0 8:30 3x 9x 9x 9x 0	AM AM (XXXX)	863 102 125 102 297 XXXX XXXX XXXX 102 728 103 239	Lot 54 Wren Add. to Lake Redstone Sub., etc.  SE <sup>1</sup> / <sub>4</sub> SE <sup>1</sup> / <sub>4</sub> Sec. 30, T12N, R4E Tn. Reedsburg  E <sup>1</sup> / <sub>2</sub> SE <sup>1</sup> / <sub>4</sub> SE <sup>1</sup> / <sub>4</sub> Sec. 7, T13N, R6E  XXXXXXXXXXXXXXXXXXXXXXXXXXXXXXXXXXX
HAMLIN HALVERSON HAIRE HANDRICH, Etal HAWAXXXXX HAMBURG	Adeline F.  Josephine Barbara J. Gary G.  XXXXXXXX Charlene Mae Donald Alvina M.	Orin 0.	Willard Licht, etux of Madison, Inc AVCO Financial Services Clauss Dells Tepee, Inc. MXXXXXXXXXXXXXXXXXXXXXXXXXXXXXXXXXXXX	406530 W. Deed 406680 Mortgage 406808 Land Contr. MOKUKA LANGURA  LOTIT W.Deed 407436 Mortgage	1976 Apr. 1 1976 Apr. 1 1976 Apr. 20 1976 May 14 1976 May 18 1976	7 8:30 4 8:30 0 8:30 3x 9x 9x 9x 0	AM AM (XAM) PM AM	863 102 125 102 297 XXXX XXXX 102 728 103 239 103	Lot 54 Wren Add. to Lake Redstone Sub., etc.  SELSELSELSELSELSELSELSELSELSELSELSELSELS

LP LOCATE	NAME E	BY REFEREN	ICE TO	KEYTABLE	IN	FRONT	OF THIS	SECTION

FAULTLESS RECORD INDEX					<del></del>					
	RANTOR			1. NO. OF INSTRUMENT	DATE O	F RE	CEPTION		1. BOOK	DECONITION OF LANCE
SURNAME	GIVEN NAMES - A TO K	GIVEN NAMES L TO Z	GRANTEE	2. KIND OF INSTRUMENT	MONTH D	DAY	HOUR	PART F DAY	2. PAGE	DESCRIPTION OF LANDS
				), ORFOR	7.07(				7.00	•
HAMMERMEISTER	Gary L.	Rose	The Baraboo National Bank	407597 Mortgage	1976 May 2	25	11:45	. AM	103 502	Pt: $NW_{u}^{1}SE_{u}^{1}$ & $NE_{u}^{1}SE_{u}^{1}$ Sec. 19, Tl2N, R7E
		Margaret Ann		407663	1976				103	
HANGER		William D.	James Dennis Hanger	W. Deed		28	9:50	AM	615	Pt: $NE_{+}^{1}NE_{+}^{1}$ Sec. 35, T12N, R6E
HANGER	James Dennis	.1%	William D. Hanger, etux	_407664 Mortgage	1976 May 2	28	9:50	AM	103. 616	Pt: $NE_{\frac{1}{4}}^{\frac{1}{4}}NE_{\frac{1}{4}}^{\frac{1}{4}}$ Sec. 35- Tl2N, R6E
IMMORAL	- Valles Deilitz		militum De Manger 9 e tear	407753	1976				103	
HACKER	Byron R.		Arthur F. Hawalleck	Q.C.Deed	June 2	_ 8:	30	AM		Lots 9,10,11,12,13 Blk 45 Vil. Lake Delton
HALVENSLEBEN, Est.	Frank J.		Margaret Halvensleben,eta	407876 Fin. Jdgmt	1976 June	8 9	:45	AM	103 917	$E_{\frac{1}{4}}^{1}$ Lot 11 and $W_{\frac{1}{2}}^{1}$ Lot 12 Block 1 Peck's Sub.
			Tomah Savings and	408015	1976				104	
HANGLEITNER	June_M	_Roger_R	Loan Association	Mortgage	June 1	5 1	0:45	AM	163	Lot 58 1st Add. Hiawatha Sub. Vill. Lake Delton.
HAMMERMEISTER, Est. 1	by Per.Rep. Fr	ed W.	Robert Reusch, etux	408202 W. Deed	1976 June	22	4:00	PM	_104 414	Tl2N, R3E w/except. E $\frac{1}{2}$ NE $\frac{1}{4}$ Sec. 35, &NW $\frac{1}{4}$ NW $\frac{1}{4}$ Sec. 36, S $\frac{1}{2}$ SE $\frac{1}{4}$ SE $\frac{1}{4}$ Sec. 26/
			State of Wisconsin, Depar	- 408248	1976		-			Lot I Cert. Surv. Map 370 vol. 2 Cert. Surv. 370
HAMBURG	James M. Emeline	Rachel E.	ment_of_Veterans_Affairs_	Mortgage 408319	June 2	<u> </u>	8:30	AM	477 104	in NW4 Sec. 5, T8N, R5E, Tn. Troy  Lot 98 and Pt: Lot 99 Staghorn Add. Branigar's
HAMBURG	Harold	-	Garold D. Markham, dux	W. Deed	June 28	3 1	:10	PM	573	Dutch Hollow Lake Sub.
TTA NUZO	03.000.000.00	Wan dan W	Formana ( Manahanta Ban)	408539	1976	8	10.00		. 104	Tot 10 Dile 1 Markeyia Can Add City Daddely
HANKO	Clarence G	. Wendy M.	Farmers & Merchants Bank First Financial Savings	Mortgage 408543	July 1976	-	10:00	AM	873 104	Lot 12 Blk. 1 Mackey's Sec. Add. City Reedsburg Lots 8 & 9 Block 5 and Pt: Lot 10 Blk 5 Sanfords
HANKO	Donald L.	Susan M.	& Loan Association	Mortgage	July	8	10:00	AM	882	Lots 8 & 9 Block 5 and Pt: Lot 10 Blk 5 Sanfords Add. Vil. Lavalle
HAT TED E-4-4-	Tomanh		Amer Heller	408606	1976	,	8:40	A34	105	$NW_{\downarrow \downarrow}^{1}NW_{\downarrow \downarrow}^{1}$ ; $SE_{\downarrow \downarrow}^{1}NW_{\downarrow \downarrow}^{1}$ Sec. 29; $NE_{\downarrow \downarrow}^{1}NW_{\downarrow \downarrow}^{1}$ Sec. 30, T10N, R <sup>1</sup> 4E. Mortgage Int. Vol. 222 Page 595
HALLER, Estate	Joseph	-	Agnes Haller State of Wisconsin	Abr.Fin.Jdg 409806	1976	-14.	0:40	AM	23 106	Wordske Inc. vor. 222 rage )9)
HANGER -	THE ST. P. C. THE PROGRAMME CONTROLLED A S. A. S	Raymond	Division of Highways	Access Cov.	Sep.	8	8:30	MA	819	Pt: $NE_{\pm}^{1}SE_{\pm}^{1}$ Sec. 17 Tl2N, R6E, Tn. Delton.
LIANTAWA	Tiber - 3 A	Massa T	N E Tanagan of this Tan	409955	1976	,,	8:30	^3	107	SWINUI Soo 6 mion der
_HANNUM	Fred A	Mary L.	N.E. Isaacson, of Wis., Inc.	W.Deed 410013	Sep. 1	L <del>'</del> 4. .	0:30	AM	75 <sub>-</sub>	$SW_{\overline{\mu}}^{1}NW_{\overline{\mu}}^{1}$ Sec. 6, T13N, R6E
HANKO, Est. by Per.I	Rep. Alice		Everett J. Cortleyou, etu	x W. Deed	Sep.	16	8:30	_AM	_150_	$SE_{ij}^{1}$ Sec. 19 and $W_{2}^{1}SW_{ij}^{1}$ Sec. 20, T11N, R3E
	Barbara		Formana 9 Oitians Dani-	410049 Montgage	1976		i	PM	107	Lot 8 Blk 23 Turner & Grubb's Add. Vil. Sauk City
HAMILTON	Cecil E.	Susan A.	Farmers & Citizens Bank State of Wisconsin Depart		Sep. 1				197	Pt: Lot 3 Blk 4 City of Baraboo being in
HAGEDORN		William A.		Mortgage		20	9:30	AM	239	NW÷SE÷ Sec. 35-12-6
HAMILTON	Helen C. David		R. L. Blank, Inc.	410111 W. Deed	1976	21	8:30	ΔМ	107 277	Sauk City Lots 12,13,14 Blk 24 Turner & Grubb's Add.Vil./
TIPLE II DION	, David		N. II. Braik, Inc.	410472	1976		رابد ين		107	Second
HANKO	Clarence G.	Wendy M.	Farmers & Merchants Bank	Mortgage	_Oct.	7.	9:30	_AM	774	Lot 4 Blk 1 Mackey's/Add. City of Reedsburg
HANKO	Clarence G.	Wendy M.	Farmers & Merchants Bank	410473 Mortgage	1976 Oct.	7	9:30	AM	107 776	Lot 12 Blk 1 Mackey's Sec. Add. City Reedsburg
	Juli Chico u.		Turners writerstands Server	410804	1976				108	Lot 5 adn $N_{\frac{1}{2}}$ Lot 4: Pt: Lot 6 all w/excepts.
HANKINS	Kay M.	Russell W.	Bank of Prairie du Sac	Mortgage	Oct.	_26	2:55	PM	300	Block 14 Vil. Prairied Sac
HACKBARTH	Eugene	Lois A.	Maramon Daly, etux	410957 W. Deed	1976 Nov. 1	3	3:15	PM	108 531	Pt: $SE_{\mu}^{1}SW_{\mu}^{1}$ Sec. 21, Tl2N, R4E
		Margaret		411068	1976	6			108	
HANGER		William	Jerald F. Schneider, etux	W. Deed 411198	Nov.	5_ 4	Ŀ: 0 <u>7_</u>	PN		Lots 23 & 24 Hein's Add. City Baraboo
HANCHETT	John C. Helen J.(Clar	  k )	The Baraboo National Bank		1976 Nov.	12	4:10	PN	108 911	Pt: $NE_{\mu}^{1}SW_{\mu}^{1}$ Sec. 36, Tl2N, R7E
Property	Barbara J.		,	411417	1976		·	_	109	
HANDRICH	Gary G.		Bank of Wisconsin Dells	Assign. L.C 411540	Nov. 2	24   8	3:30	AM	314 109	Assigns Reel 102 Image 297
HAGEN	Adrian E.		Judy A. Wedekind, etal	W. Deed	Dec.	1 10	):17	AM	481	$SE_{u}^{1}NE_{u}^{1}$ Sec. 14, TllN, R4E
	250		:	411542	1976	''		l	109	Pt: Lots 1,2 and 3 Block 3 Orig. Plat Vil.
HANKINS, Etal		Thomas G.	Lyle E. Kleinert, etal	Lease 411578	Dec. :	1   1	10:30	AM	483 109	Prairie du Sac NEUSE Sec. 29, T9N, R3E; and Pt: SWUNEU
HACKL	Bernadetta	Oscar	Richard N. Connell, etux United States of America		r. Dec.	2	3:50	PM	544	Sec. 29, T9N, R3E, Tn. Spring Green
TTA NIZTNIC	D	Downerd H	United States of America Farmers Home Administrati		1976 Dec. 2		2:55	DM.	109	Lots 11 & 12 Blk 19 Tuner & Grubb's Add. Vil.Sauk
HANKINS	Bernice A.	Raymond W.	raimers nome administrati	411601	1976	-	2.77	- M	109	Pt: $N = N = 1$ Sec. 28, Tl2N, R4E. Pt: $SW_{L}^{\perp}NE_{L}^{\perp}$ ; $NE_{L}^{\perp}SW_{L}^{\perp}$
HACKBARTH	Eugene .	Lois A.	The Reedsburg Bank	Mortgage_	_Dec,_	3_‡0	00:00	AM		Sec. 28, T12N, R4E, etc.
HAEFER		Leda	David D. Haefer, etux	_412099 W. Deed	1976 Dec. 2	י פ	0.30	ΔМ	_110 _315	$SW_{11}^{1}SE_{11}^{1}$ Sec. 9, Tl2N, R5E w/except.
	Barbara E.	neua		412100	1976			ĺ	110	
HAEFER	David D.	N	Farmers & Merchants Bank	Mortgage	Dec. 2	29	10:30	) AN		Pt: SWHSEH Sec. 9, Tl2N, R5E
HANLEY		Mary C. Wilbur M.	Wilbur M. Hanley, etux	412146 W. Deed	1976 Dec.	30	11:3	) AN	110 374	$S_{2}^{1}NW_{4}^{1}$ & $W_{2}^{1}SW_{4}^{1}NE_{4}^{1}$ Sec. 17, Tlln, R5E. $SE_{4}^{1}SW_{4}^{1}$ Sec. & $NE_{4}^{1}NW_{4}^{1}$ & $E_{2}^{1}NW_{4}^{1}NW_{4}^{1}$ Sec. 16, Tlln, R5E
Authors particularizabeth entering two - concentrational annual content of contents on the abstraction contents of contents on the abstraction of				412147	1976		1		110	One-third int. in: NWt Sec. 19, TllN, R5E; EzEzSE
HANLEY		Wilbur M.	Susan M. Hanley	W. Deed	Dec.		11:40	) AN		$NE_{\mu}^{1}$ Sec. 24, TllN, R4E, etc.
HANLEY		Wilbur M.	Mary Breitung, etal	412148 W. Deed	1976 Dec. 3		L:40	АМ	110 376_	One-third int. in: $NW_{\mu}^{1}$ Sec. 19, TllN, R5E; $E_{2}^{1}E_{2}^{1}SE_{4}^{1}$ NE $_{4}^{1}$ Sec. 24, TllN, R4E, etc.
		+		412149	1976	1			110	One-third Int. in: $NW_{11}^{\frac{1}{11}}$ Sec. 19, TllN, R5E; $E_{2}^{\frac{1}{12}}E_{2}^{\frac{1}{12}}SE$
HANLEY	ļ	Wilbur M.	Anne Asquith, etal	W. Deed	Dec.	30 1	L1:40	MA	377	$NE_{4}^{1}$ Sec. 24, TllN, R4E, etc.
HABITH	Frank A.		Raymond E. Goodman,	412914 W. Deed	1977 Fe <b>b.</b>	14	8:30	MA	111 519	Pt:SW $\frac{1}{4}$ NW $\frac{1}{4}$ ,NW $\frac{1}{4}$ SW $\frac{1}{4}$ Sec. 24, Tl3N, R3E, Tn. LaVelle
better administration (finish a course of ministration for the contraction for the second of the course of ministration for the second of the course of the second			Rock Island Arsenal Federa	412996	1977	-		-	111	
HAMMER		Michael	Credit_Union	Mortgage		18 8	3:30	MA		Pt: Outlot 5 Village of Litchfield now City Barab
HAMBURG	Herbert R.	Margaret E.	James H. Mueller, etux	413103 W.Deed	1977   Feb. 2	28	8:30	AM	111 774	Pt. SEuseu, Sec. 21-13-3, Village of LaValle.
			United States of America	414101	1977			ĺ	113	Pt: $N_{2}^{1}NE_{4}^{1}$ Sec. 28; Pt: $S_{2}^{1}SE_{4}^{1}SE_{4}^{1}$ Sec. 21 Tl2N, R41
HACKBARTH	Eugene	Lois A.	Farmers Home Administration Tomah Savings &	Mortgage 414404	Apr. 2	<u> </u>	o:30	AM	577 114	Pt:SW $^{1}_{\mu}$ NE $^{1}_{\mu}$ ;Pt:NE $^{1}_{\mu}$ SW $^{1}_{\mu}$ Sec. 28,Tl2N, R4E, etc.
HANGLEITNER	June M.	Roger R.	Loan Association	Mortgage	May 3	3	8:30	AM	77	Lot 58 First Add. Hiawatha Sub. Vil. Lake Delton
				414452	1977	-			114	
HANKO, Etal	Clarence G. Ernest, Ella	Wendy M.	Donovan Labansky The Federal Land	W. Deed 414598	May 1977	4	8:30	AM	143 114	Pt: $NW_{\overline{4}}^{1}SW_{\overline{4}}^{1}$ Sec. 35, Tl3N, R4E, Tn. Winfield
HALVENSLEBEN	Gloria	Robert	Bank of Saint Paul	Mortgage_	May :	10	8:40	AN	353	$SW_{\frac{1}{4}}^{\frac{1}{4}}NE_{\frac{1}{4}}^{\frac{1}{4}}$ , $W_{\frac{2}{5}}^{\frac{1}{5}}SE_{\frac{1}{4}}^{\frac{1}{4}}$ Sec. 20, Tl3N, R4E
NATCIM THE	Candina		Western Federal Savings	414740	1977				114	City of Reedsburg)
HAIGHT, Etal	Candice M.	Margaret	and Loan Association	Mortgage 415056	May 1	17	9:45	AN	569 115	Pt: $NW_{\frac{1}{4}}^{\frac{1}{2}}$ Sec. 10, Tl2N, R4E(Assessor's Lot 104/
HANGER		William	The Baraboo National Bank	Assign.L.	. May	27	3:35	P	102	Volume 375 of Deeds on page 443
HANKE Etal		Manur E Hallan	et Crair W Ablas atur	415119 W. Deed	1977 June :	,	8:30	ΔΜ.	115	Pt: Lots 1 and 2 Block 13 Mott's First Add. City of Reedsburg
HANKE, Etal		THE Y E. HULDU	t Craig W. Ahles, etux	415200	June   .	<u>+</u> .	2.34	WIAT	192 115	Lot 1 Indian HeightsSub. in Gov. Lot 6 Sec. 10.
HAMILTON	Frank D.		Arthur Humbert, etux	Q.C.Deed	June	3	8:30	_An	317	TION, R7E, Tn. Merrimac
									J <del>-1</del>	



2-H LOCATE NAME BY REFERENCE TO KEYTABLE IN FRONT OF THIS SECTION GRANTOR DATE OF RECEPTION NO. OF INSTRUMENT воок GRANTEE DESCRIPTION OF LANDS KIND OF INSTRUMEN PART HOUR GIVEN NAMES A TO K GIVEN NAMES L TO Z PAGE SURNAME Pt. Assessor's lots 44 & 45, Assessor's Plat, State of Wisconsin, 415422 Dept. of Veterans Affairs Village of Prairie du Sac. HAMBRECHT Mary R. Mortgage June 10 1:00 PM 634 James A. 415487 1977 9:45 AM Wendy M. Daniel L. Kane, etux June 14 Lot 12 Blk. 1 Mackey's 2nd Add. City of Reedsburg HANKO Clarence G. W. Deed 756 415502 1977 115 Evelyn HAGER Edward Maurice Enge, etux June 14 11:05 AM 777 Certified Survey No. 214 rec. Vol. 2, page 214. W.Deed The Federal Land Bank 415504 1977 115 HAGER Edward Sub.Agmt. 781 Volume 287 of Mortgages, page 141 of Saint Paul 14 11:05 AM June 115 814 415525 1977 Evelyn R. Pt: SELNWL Sec. 10, T9N, R6E 8:20 ank of Prairiedu Sac Mortgage June 15 MA Edward A. HAGER Lot 3 Regenberg Sub. Vill. Prairie du Sac 415592 115 1977 923 Mary R. Helen D. Reinhardt 17 8:30 AM pt. NW#NE#, Sec. 1-9-6. HAMBRECHT James A. June W. Deed 1977 415641 116 20 10:30 AM 43 June No Lot 4 Blk 1 Orig. Plat City Reedsburg, w/except Farmers & Merchants Bank Mortgage Clarence C Wendy M. HANKO 416148 1977 116 State of Wisconsin Depart-8 9:40 AM 810 ment of Veterans Affairs July Pt:  $SW_{\overline{\mu}}^{1}NE_{\overline{\mu}}^{1}$  &  $NW_{\overline{\mu}}^{1}NE_{\overline{\mu}}^{1}$  Sec. 1, T9N, R6E Vil. Prairie du Sac Douglas R. Mortgage HAMILTON Nancy J. 416206 116 1977 Baraboo Federal Savings Alice A. 895 12 8:30 AM and LoanAssociation Mortgage July Lot 9 and Pt: Lot 8 Blk. 49 Orig. Plat Vil. Sauk City HALFEN Frederick J. 1977 Lot 1 Reed's Add. City of Reedsburg. No lot 1, Margaret J. 416331 117 Blk. 6, Orig. Plat, City of Reedsburg. Farmers & Merchants Bank July 18 10:45 140 Lester AM HAEFER Mortgage 117 498 117 416543 11:30 Pt:  $SE_{4}^{1}SE_{4}^{1}$  Sec. 36, T13N, R3E, Tn. LaValle Farmers & Merchants Bank Mortgage +16615 25 AM Edward R. Sandra L. HANKO Dorothy J. 1977 July 28 AM Q.C.Deed 592 Pt:  $NW_{\overline{u}}^{1}SW_{\overline{u}}^{1}$  Sec. 1, T9N, R6E, Tn. Prairie du Sac Gerald F. Village of Prairie du Sac HALVERSON 416768 1977 117 Sandra K. Richard James The State Bank of Wonewoo Pt:  $NE_{11}^{1}SE_{11}^{1}$  & Pt:  $SE_{11}^{1}SE_{11}^{1}$  Sec. 6, T13N, R3E. 2 PM 3:50 815 Mortgage HANKO Aug. 416783 117 Dorothy J. 1977 AM 835 Village of Prairie du Sac Q.C.Deed Aug. |3 11:20 Pt: NWLSWL Sec. 1, T9N, R6E Gerald F. HALVERSON Dorothy A. 417201 1977 H. Nelson 443 Lot 37 Goldfinch Add. Lake Redstone Sub. etc. Charles W. Matthies, etux Aug. 19 11:38 HALVERSON W.Deed 417309 1977 118 Julia G. Robert M. Ronald L. Lestikow, etux Aug. 24 3:00 PM 597 Pt.  $SE_{1}^{1}SW_{1}^{1}$ , Sec. 22-11-7 Town of Merrimac. HALWEG W.Deed 118 417327 1977 624 Lot 83 Goldfinch Add. Lake Redstone Sub., etc. 8:30 AM Glaris Marjorie State Bank of Wonewoo Mortgage 25 HAMS Aug. 417379 118 197 10:50 AM 26 699 Pt:  $NW_{ii}^{1}SE_{ii}^{1}$  & Pt:  $NE_{ii}^{1}SE_{ii}^{1}$  Sec. 19-12-7 Farmers & Citizens Bank Mortgage Aug. HAMMERMEISTER Gary L. Rose M. 418249 1977 120 56 Gayle Marvin H. Farmers & Merchants Bank 8:30 AM Lot 2 pt. lot 3 Blk. 2 Friede's Add. City Reedsburk. Sep. 30 HAGSTROM E.Sec.Agt Baraboo Federal Savings Lot 24 The Windings loc. Gov't. lot 2, Sec. 25-10-6 Town of Prairie du Sac. 418386 1977 120 9:40 AM Mortgage 418520 Oct Marilyn A and Loan Association HAASL Jack L. Helen L. 12 8:30 AM <sup>---</sup>440 Kenneth W. Koenecke, etal Land Contr. Oct. Lot 3 Warbler Add. Lake Redstone Sub. Gerald S. HANOLD 418591 1977 120 8:30 AM 14 532 Lot 58 1st Add. Hiawatha Sub. Vill. Lake Delton. HANGLEITNER June M. Roger R. Harold D. Hubbard, etux W.Deed Oct. 418680 197 120 671 Lot 9 Block 40 City Baraboo form. Adams E. Myron Krainik, etux Q.C.Deed 18 2:12 PM Steven J. HANGER Pt:  $SE_{\mu}^{1}SE_{\mu}^{1}$  &  $SW_{\mu}^{1}SE_{\mu}^{1}$  Sec. 18 and  $NE_{\mu}^{1}$  & Gov. Lots 418711 Wisconsin River 20 8:30 Oct. Development Corp., etal Dflit. Lis Pen AM 277 1 & 2 Sec. 19, T8N, R4E, etc. Lloyd D. Jr. HANFORD, Etal, Intr.Ptff. Western Federal Savings 1977 418996 121 Irmtraud A. 180 Mortgage 31 10:20 AM Lot 14 Lake Virginia Sub. Town of Excelsior. and Loan Association HAGEN Erich O. Oct. Baraboo Federal Savings 419090 1977 121 Meralyn 11:30 AM 2 315 Pt:  $NW_{4}^{1}SE_{4}^{1}$  Sec. 21, T13N, R6E Leonard and Loan Association mortgage Nov. HAFERMAN 419082 1977 121 Lot 72 Plat of Pineland Unit III Tn. Spring Green 2 8:30 304 W. Deed AM William E. Myrna Kay Driscoll Nov. HALVERSON Georgian P. 419135 121 197 Lot 439 Summit Add. Braingar's Dutch Hollow Lake Sub. 378 Cert. Term. 3 4:10  $\cdot PM$ HAGEMANN, Est. Howard L. Hagemann Nov. Joyce M. Evangeline 419112 197 .R.E.S.Agt. β:30 AM 346 Bank of Spring Green Nov. Pt: Lot 2 Blk 10 Vil. Plain HAAG · Frank 419248 1977 12 Jessie M. 8 C.R.E.S.Agt PM 538 3:45  $W_{2}^{1}SW_{4}^{1}$  SE $_{4}^{1}SW_{4}^{1}$  Sec. 19, T12N, R7E Ernest H. The Baraboo National Bank Nov. HAEFER 419224 197 8:30 8 W. Deed Rosemary C. Coughlin Nov. AM 501 Lot 71 Plat of Pineland Unit III Tn. Spring Green HALVERSON Georgian P. William E. 419452 1977 Nov. 17 10:47 AM 121 829 Eunice M. HAMMERMEISTER Farmers & Citizens Bank Mortgage Pt:  $NE_{\mu}^{1}NW_{\mu}^{1}$  Sec. 7, TllN, R7E, Tn. Greenfield Gerhart H. Sandra K. 419531 1977 121 Pt. NETSET & SETSET, Sec. 6-13-3. HANKO 21 10:30 AM 921 Richard James State Bank of Wonewoc. Mortgage Nov. Lot 4 Cert. Survey No. 370 rec. Vol. 2, page 370, pt. Gov't. lot 5, Sec. 9-10-7, Town of Merrimac. Reel 107 Image 152. Lot 12 and  $N_2^1$  Lot 13 Bertha M. 419605 1977 122 HALLMAN Eldon H. W.Deed 419630 Walter C. Nadolny 70 23 4:15 PM Nov. 122 197 28 8:30 114 Block 24 Turner & Grubb's Add. Vil. Sauk City Part. Rel AM HAMILTON David R.L. Blank, Inc. Nov. 122 419732 1977 254 Mortgage 8:3d ΑM Pt: NELSWI Sec. 7, T8N, R4E, Vil. Spring Green Rita M. HANNAH John W. Bank of Spring Green Dec. 419734 122 197 8:30 Lot 4 & Pt: Lot 5 Blk 7 Post & Hoxie's Add. Vil. Spring Green Mortgage Dec. l AM 257 HANNAH John W. Rita Massey Bank of Spring Green 419988 122 197 Iots 13 & 16 Blk. 62 Vill. Lake Delton. 8:30 AM 637 HANGLEITNER, etal Roger R. Bank of Wisconsin Dells 15 Mortgage Dec 420062 1977 122 738 HAGER (Storm) Lot 30 Mockingbird Add. Lake Redstone Sub. Barry Bonnie R. Hager W. Deed 19 10:30 Dec. AM 1977 420099 122 20 2:00 PM 799 HALLER Volume 222 of Mortgages on page 595. Leslie Palmer, etux Dec Agnes Satn. 420179 122 Barbara E. 1977 27 \_10: do A Pt:  $SE_{\overline{\mu}}^{1}NW_{\overline{\mu}}^{1}$  Sec. 33, Tl2N, R5E, Vil. Rock Springs HAEFER Harold R. Weinke, etux .W. Deed 920 David D. Dec. 120271 Set. Abr.Ord.Sum 197 123 HAGEN, Est. Teman Thelma Hagen Lot 3 Blk 4 Case's Sub. City Baraboo 29 4:10 PM 110 Dec. 420399 1978 123 Satn. 11:35 AN 294 Reel 107 Image 152 MAMILTON David Jan. R.L. Blank, Inc. 421109 Cert. Term 1245 197 Feb. 2:45 PM [13 Lots 49 & 50 Mirror Lake Park in Sec.29-13-6 Tn. Welton John S. Margaret C. Hanko HANKO, Est. 124 Lot 1 Cert. Surv. 231 Vol. 2 On Page 231 in SWitSE 421166 1978 Mortgage Sec. 6-9-6 Tn. Prairie du Sac  $SW_{\overline{\mu}}^{1}NW_{\overline{\mu}}^{1}$  Sec. 35;  $SW_{\overline{\mu}}^{1}NE_{\overline{\mu}}^{1}$  Sec. 34;  $NW_{\overline{\mu}}^{1}NE_{\overline{\mu}}^{1}$  Sec. 34; David H. Nancy M. 8:30 430 HAAG Bank of Prairie du Sac Feb. 16 421249 1978 124 Land Contr. Feb. 20 8:30 AM 612 Pt:  $SW_{4}^{1}SE_{4}^{1}Sec.$  27, T10N, R5E Ruth Kenneth Ronald Dean Markley, etux HAGER 421254 124 1978 616 Lot 16 Blk 5 South Park Add. City Reedsburg, etc.

HANKINS

Gussa

Grede Foundries, Inc.

W. Deed

Feb. 20 10:30 AM

G	RANTOR		GRANTEE	1. NO. OF INSTRUMENT	DATE OF	Т	_	1. BOOK	DESCRIPTION OF LANDS
SURNAME	GIVEN NAMES A TO K	GIVEN NAMES L TO Z	GRANIEL	2. KIND OF INSTRUMENT	MONTH DAY	HOUR	PART OF DAY	2. PAGE	
	Ellen J.		D 1 0 D 1 1 1 0	421483	1978	0.20	A34	124 946	The Marineri Co. 1 O.6 Will Describe do Co. oto.
AMLIN	Donald Mario	on	Bank of Prairie du Sac	Mortgage 421523	Mar. 2	9:30		125	Pt: $NW_{\overline{1}}^{1}NE_{\overline{1}}^{1}$ Sec. 1-9-6 Vil. Prairie du Sac, etc. Pt: $NE_{\overline{1}}^{1}SE_{\overline{1}}^{1}$ Sec. 29, T9N, R3E; Pt: $SW_{\overline{1}}^{1}NE_{\overline{1}}^{1}$ Sec. 29, T9N, R3E, Tn. Spring Green, etc.
ACKL	Bernadetta	Oscar	Richard N. Connell, etux	W. Deed 421874	Mar. 3	10:	00_A1	1 50 125	Sec. 29, T9N, R3E, Tn. Spring Green, etc.
AMBURG	James M.	Rachel E	Scott J. Walsh, etux	W. Deed	Mar. 17	3:28	PM	523	Pt: $SE_{+}^{1}NW_{+}^{1}$ Sec. 5, T8N, R5E, Tn. Troy
INSTOCK	Irene Ione	Richard N.	Richland Center Federal Savings and Loan Associat	422030 ion Mortgage	1978 Mar. 27	8:30	AM	125 749	$W_{2}^{1}SE_{4}^{1}$ ; $SW_{4}^{1}NE_{4}^{1}$ ; $NE_{4}^{1}SW_{4}^{1}$ ; Pt: $NW_{4}^{1}SW_{4}^{1}$ Sec. 26 T13N, R2E
AEFER	Arthur	-	Wisconsin Power and Light Company	422077 Easement	1978 Mar. 29	1		125	
AGI	111 01101	Lillian Roger	The Reedsburg Bank	422324	1978 Apr. 11	1		126	Pt. $SE_{\mu}^{1}SE_{\mu}^{1}$ , Sec. 9-12-5, Town of Excelsion. Pt: $SW_{\mu}^{1}NW_{\mu}^{1}$ , Pt: $NW_{\mu}^{1}SW_{\mu}^{1}$ and Pt: $NE_{\mu}^{1}SW_{\mu}^{1}$ Sec. 22,
		Margaret		Mortgage 422353	1978		1	126	T13N, R5E
AEFER	Doreen F.	Lester	City of Reedsburg	Esmt. 422354	Apr. 12	8:30	MA		Lot 1 Reed's Add. City Reedsburg Pt:
AGELBERGER	Edward	Margaret An	City of Reedsburg	Esmt. 422487		8:3	MA D	126 304 126	Lot 5 Blk 5 & Pt: Lot 4 Titus Add. City Reedsbu
ANGER .		William D.	The Baraboo National Ban	k C.R.E.S.Ag		# 1:1	5 PI	į 576	Lot 5 & Pt: Lot 4 Blk 9 Orig. Plat City Baraboo
HAGER	Kenneth	Ruth	Ronald Dean Markley, etux	422495 Land Contr.	1978 Apr. 17	8:30	AM	126 583	$SW_{\overline{4}}^{1}NW_{\overline{4}}^{1}$ Sec. 35; $SW_{\overline{4}}^{1}NE_{\overline{4}}^{1}$ Sec. 34; $NW_{\overline{4}}^{1}NE_{\overline{4}}^{1}$ Sec. 34 $SW_{\overline{4}}^{1}SE_{\overline{4}}^{1}$ Sec. 27, T1ON, R5E
ALSTED, Deceased	James E.		James E. Halsted, Decease	422620 Death Cer	1978			126	Death Certificate - See Record
	James L.	Margaret A William D.	in	423005	1978			127	
HANGER		William D.	James M. Irwin, etal	Land_Contr 423176	May 5	2:50	_  _PM		$NW_{\overline{\mu}}^{1}NE_{\overline{\mu}}^{1}NE_{\overline{\mu}}^{1}$ ; $NE_{\overline{\mu}}^{1}NW_{\overline{\mu}}^{1}NE_{\overline{\mu}}^{1}$ Sec. 35, TllN, R5E Pt: $SW_{\overline{\mu}}^{1}$ Sec. 36, TlON, R6E also known as
AMILTON, Est. by Pe			KennethH. Stewart, etux	Q.C.Deed	May 12	8:3	MA O		Assessor's Lot 21 Vil. Prairie du Sac
HALVERSON, etal	Dorothy J. Gerald F.	* * * * * * * * * * * * * * * * * * *	Gerald F. Halverson, etal		1978 May 30	3:55	5 PM	128 343	Partnership Agreement - See Record.
HAMLET		Sandra L.	Village of North Freedom	423816 Q.C.Deed	1978 June 6			128 639	Pt: W1 Sec. 2, TllN, R5E
	, D-1- T			423843	1978			128	Lot 9 Lubec Meadows Sub. Vil. Prairie du Sac
HA CHMANN	Dale E.	Shirley	Farmers & Citizens Bank	Mortgage 423842	June 7			128	
AMILTON	Arden G	Patricia J.	Dale E. Hachmann, etux	W. Deed 423874	June 7	10:20	O AM		Lot 9 Lubec Meadows Sub. Vil. Prairie du Sac
ACKER	.Barbara	Marie M.	Glenn R. Heidtke, etux.	Land Cont 423866	r. June 8	11:	20 AM	128 783 128	Lot 9 thru 12 Blk 3 Unit 1 Dells Manor
ALGRIMSON	Harold H.		Orace W. Rogers, etux	W. Deed.	June 8	8:30	AM	771	Lot 14 Plat of Wismar Forest Tn. Spring Green
HANKINS	Jeanette Clare		Farmers & Merchants Bank	424119 Mortga <b>g</b> e	1978 June 19	10:2	ZD AM	129 211	Pt: Lot 9 Mott's Second Add. City Reedsburg
AEFER	Barbara E. David D.		General Telephone Company of Wisconsin	424145 Easement	1978 June 20	8:30	NA C	129 248	Pt. SW4SE4, Sec. 9-12-5.
Prints popularies				424361	1978			129	
IANKE	Constance G	. Robert L.	The Reedsburg Bank	Mortgage 424593	June 28 1978	1		538 129	Lot 13 Whippoorwill Add. Lake Redstone Sub.
HALVENSLEBEN, Etal	Ella L.		William_CBladl,_etal	W. Deed_ 424602	July 6_ 1978			861	$E_2^1SW_{\mu}^1SE_{\mu}^1$ Sec. 7, T13N, R4E
HAMMER	Edwin J.	Linda A.	The Baraboo National Bank	C.R.E.S.Ag	H [	3:30	PM	1	Lots 7,8,9, Blk 1 English's Sub. City Baraboo
HAMILTON	Arden	-	Robert V. Wells, etux.	424617 W. Deed	1978 July 7	10:1	5 AM	129 893	Pt: Lots 1 & 2 Blk 9 Orig. Plat Vil. Prairie du
	Barbara E. David D.		Farmers & Merchants Bank	424713 Mortgage	1978 July 12	10:	30 AM	130 79	Pt: $SW_{u}^{1}SE_{u}^{1}$ Sec. 9, Tl2N, R5E
AND A THE PROPERTY OF A COMMAND THE PARTY OF	THE CO. CO. CO. CO. CO. CO. CO. CO. CO. CO.			424939	1978		'	130	Lot 10 Shady Lake Est. In. Delton in NW 1 NW 1
HAGEN	Janette	A , to the quantity of the state of the stat	Bank of Wisconsin Dells	Mortgage 424973	July 21 1978		MA	388 130	Sec. 4-12-6
HALVERSON	Georgian P.	William E.	Douglas McNinch, etux State of Wisconsin Depart-	W. Deed 425012	July 24 1978	8:30	AM.	1442 130	Lot 70 Plat of Pineland Unit III  Pt. SWINE and NWINE Sec. 1. TON. R6E
<u> IAMILTON</u>	Douglas R.	Nancy J. Mary C.	ment of Veterans Affairs	Mortgage	July 24	11:8	20 Am	491	Pt: SWunEu and NWunEu Sec. 1, T9N, R6E Village of Prairie du Sac Lot 1 Cert. Surv. 767 Vol. 4 Cert. Surv. Page 76
IANLEY		Wilbur M.	Joseph P. Drier, etux	425025 W. Deed	July 25	8:30	MA	508	in $SE_{+}^{1}SW_{+}^{1}$ Sec. 9-11-5, Tn. Freedom
HAEFER		Margaret Lester	James Krueger, etal	425105 Land Contr.	1978 July 28	8:30	AM	130 619	N <sup>1</sup> / <sub>2</sub> Lot 1 Blk 6 Orig. Plat City Reedsburg
IANNAH	Taba M	Rita Massey	David Strahl, etux	425415 W. Deed	1978			131	Vil. Spring Green Lot 4 & Pt: Lot 5 Blk 7 Post & Hoxies Add./
IAMMAN	John W.		David Boranii, ecux	425659	Aug. 8	1.0.3	MA C	131	
HAMMERMETSTER	Gregory W.	Regina R.	Farmers and Citizens Bank	Mortgage 425677	Aug. 17	9:55	5 AM	464 131	Lot 14 Blk 1 Litchfield Add. City Baraboo
HAGER	Bonnie R.		Barry Storm (Hager)	W. Deed_	Aug. 18	9:45		489	Lot 30 Mockingbird Add. Lake Redstone Sub.  Lots 1 and 2 Hanger's Add. in NEuseu Sec. 17,
HANGER	Cecilia	Raymond K.	Charles M. Faber, etux	425783 W. Deed	1978 Aug. 23	11:	35 AI	635	Lots 1 and 2 Hanger's Add. in $NE_{4}^{L}SE_{4}^{L}$ Sec. 17, R6E, Tn. Delton
HANGER, Etal	Cecilia	Raymond K.	Charles M. Faber, etal	425920 Restriction	1978	1		131	Restriction on Lots 1 thru 14 Hanger's Add. Tn.I
and approximate the second second second second second second second second second second second second second	e neri ne rapandaniana atama e e quanta si sine da danier maner			425971	1978			131	Pt. N <sup>1</sup> / <sub>2</sub> lot 4 Blk. 1 Orig. Plat City Reedsburg.
HANKO	Clarence G.	Wendy M.	Arthur P. Janzen, etux Richland Center Federal	W.Deed 426000	1978	9:4		132	Pt: Lots 1,2,3,5,6,7,8 Block 7 Sec. 29, T13N,
HAINSTOCK	Irene Ione Barbara E.	Richard N.	Savings and loan Assoc.	Mortgage 426121	Sept. 1	8:30	AM	2 132	R2E Vil. Valton, etc.
HAEFER	David D.	<u> </u>	Harold R. Weinke, etux	W. Deed	Sep. 6	12:0	2 PM	233	Pt: $SE_{\overline{4}}^{1} NW_{\overline{4}}^{1} Sec. 33, T12N,R5E, Vil.Rock Springs$
HAIZLIP, Etal	Annette F.		Bank of Wisconsin Dells	426183 Mortgage		8:30	AM	132 _316_	Lot 216, Second Add. to Hiawatha Sub., Lake Delto
iaefer .	Barbara E. David D.	_	Farmers and Merchants Bank	426188 Mortgage	1978	8:30	АМ	132 323	Pt: SE <sup>1</sup> <sub>4</sub> NW <sup>1</sup> <sub>4</sub> Sec.33,Tl2N,R5E,Vil.of Rock Springs.
•		De		426180	1978			132	Lot 3 & Lot 4, Block 6, George D. Sanford's
HANGER	Cecile	Raymond	Marie L. Schyvinck	W. Deed :426425	1978	8:30	AM	313 132	Add. to Village of LaValle.  An undivided ½ int. in:
IAMA		Robert E.	Lawrence D. Black, etux	W.Deed	Sep. 18	1:50	PM.	132 655	Land in Sec. 35-13-7 - See Record.
IANEBUTH, Estate by	p. Admn.	Lydia G.	Thomas L. Robinson	426674 Q.C.Deed 427074	Sep. 27	3:10	PM	133 45 133	Lot 21 Warren Park Add. City Baraboo. Lot 1 Cert. Surv. 831 Vol. 4 Cert. Surv. Page
HALSTED, Est. by Per	_Rep_James_R		Willard F. Teelin, etux-	Per.Rep.Dee	d Oct. 17	1:0	5 P	645	LOU I CEPU. DURY. OSI VOI. 4 CEPU. DURY. Page
			<b>1</b>	427122	1978			133 714	Pt. NWHNWH, Sec. 36-12-6 City Baraboo.
HALBACH	James M.	Virginia C.	The Baraboo National Bank	Mortgage	Oct. 19	1 9:1	DIAM	<i>  1</i> .44	Pt. IMMIMMY. Dec. 20-TS-0 CITA DELENGO.



1979

Aug. 1979 9 2:15

10 3:22

PM

134

144

190

Volume 289 of Mortgages on page 174

Pt. Lot 1 Blk 14 Baraboo form. Adams

Satn.

433611

Per.Rep.Deed Aug.

Martin A.

HALSTED

HALSTED, Est. by Per.Rep. James E

Dorothy Weinke

<u>Lydia Carmen Pavia</u>

1	LOCATE	NAME	ΒY	REFERENCE	то	KEYTABLE	IN	FRONT	OF T	HIS	SECTION.

	RANTOR	61VP1 1127	GRANTEE	1. NO. OF INSTRUMENT 2. KIND OF INSTRUMENT		Ι	ECEPTIO		1. BOOK	DESCRIPTION OF LANDS
SURNAME	GIVEN NAMES A TO K	GIVEN NAMES L TO Z	:	2. KIND OF INSTRUMENT	MONTH	DAY	HOUR	PART OF DAY	2. PAGE	
HALLORAN		Patricia A.	Western Federal Saving and Loan Association	433640 Mortg <b>a</b> ge	1979 Aug.		11:00	AM	144 232	Pt. Lot 1 Blk 3 Clark's Add. City Reedsburg
HANKE	T E TRACTICONNOCI TO E E E E E E E E E E E E E E E E E E	_Marcelline_	Ronald R. Oates, etux	433770 W. Deed	1979		10:30		144 437	Lot 4 Gull Add. Lake Redstone Sub.
HALLADA, Est. by Per	Ren	Rudi	Anna Marie Hallada	434122 Per.Rep.Dee	1979		8:30		145	Lot 23 Sunrise Shore In Frac. Lot 3 $SW_{\frac{1}{4}}^{\frac{1}{4}}SW_{\frac{1}{4}}^{\frac{1}{4}}$ Sec. 36-11-7 & Frac. Lot 5 Sec. 1-10-7
•	_ ;			434353	1979				145	Pt: Lot, 1, Block 3, Clark's Add., City of Reedsburg
HALLORAN, Etal		Patricia A.	Vera R. Hale, etal	Easement 434777	1979		11:40	i l	146	
HAGEN	Harley R.	Lorene	D. B. Reinhart, etal	Land Cont. 435505	0ct.	<b>)</b>	8:30		45 147	Pt. lots 6 & 7 Blk. 2 Clark's Add, City Reedsbur Reel 122 Image 388. Reel 146 Image 611. Lot 8 Bl
HAMBURG	Charles B.	*†	Agnes L. O'Keefe	Affidavit 435567	Nov.		8:30	MA.	203 147	7 Mott's First Add. City Reedsburg
HANGER, etal	J. Dennis Jessie M.	, and as as the finer a medition cuttook or admine their that it entitled blood to	Jack M. Sprowls, etal	Agreement	Nov.	7	11:15	AM	290	Pt. NEuneu, Sec. 35-12-6 City Baraboo.
HAEFER	Ernest H.	- Additional blood bloom of multi-literature and additional bill for the annual of the additional and the ad	John E. Lee, etux	Q.C.Deed 435830	Nov 1979	_13	3:10	PM	147 447 147	Pt. $NW_{4}^{1}NW_{4}^{1}NE_{4}^{1}$ Sec. 20, Tl2N, R7E & $SW_{4}^{1}NW_{4}^{1}NE_{4}^{1}$ Sec.
HANKO	Clarence G	Wendy M	Shane J Murdock	W Deed	Nov	20	8:30	MA	685	Lot 4 Blk 1 Mackey's Second Add City Reedsburg
HALVERSON, Etal	Dorothy J Gerald F		Mark A Liegel, etal	435904 Land Contr	1979 Nov		8:30	AM	147 799	$E_{2}^{1}NE_{4}^{1}$ Sec 12 TION R3E; $SE_{4}^{1}SE_{4}^{1}$ Sec 1 TION R3E Pt $N_{2}^{2}NW_{4}^{1}$ Sec 7 TION, R4E, Tn Franklin
HANGER, Etal	J Dennis		Jack M Sprowls, etal	435916 Agmt	1979 Nov	23_	11:45	AM	147 817	Pt NELNEL Sec 35 Tl2N R6E
HANGER, Etal	J Dennis	THE PROPERTY OF THE PROPERTY O	Luy Pasko, etal	435917 Agmt	1979		11:45		147 819	Pt NELNEL Sec 35 Tl2N R6E City Baraboo
O DE LE RE : MARIEMENTE CONTROL - MARIEMENTA DE CANTON DE CONTROL - MARIEMENTA DE CONTROL - MARIEMENTO CONTROL - M			T ACTION TO ACTION OF COMMAND AT INCOMPANION TO A TO SEE AND THE FEW AT ACTION TO A TOP AND THE TOP AND AND ACTION TO ACT AND	436200	1979	************	_	AM	148	Lots 13 & 16 Blk 62 Vil. Lake Delton
HANGLEITNER		Roger R	Thomas A Meehan	Q C Deed 436486	Dec 1979	1		]	148	
HAINSTOCK	Irene I	Richard N Margaret Ann	Victor Posey, etux	Land Contr 436922	1980		8:30		149	Lot 1052 Hidden Meadow Add. Tn Woodland
HANGER		William D	James Dennis Hanger	Satn 436925		23	10:4	5 AM		Reel 103 Image 616
HANGER	James Dennis	· is a reserve reserve not specific extension and specific control of the control	Gary Doering, etux	. W Deed	Jan	23	10:4	5 AM	445	Pt $NE_{4}^{1}NE_{4}^{1}$ Sec 35 T12N R6E
HANGER	J_Dennis	name attanha viettan topaka paka paka katala ka	The Baraboo National Bank	436931 Mortgage	198 _Jan	23	1:15	PM	149 453	Pt $NE_{L}^{1}NW_{L}^{1}$ Sec 1 TllN R6E
HAESEMEYER		Vance	Jean A. Monteith	436952 W.Deed		24	8:30	AM	149 598	Lot 18, Wismer Forest, Tn. of Spring Green, loc. SELNEL Sec. 8, T8N, R3E.
HAINSTOCK	Irene I		United States of America Farmers Home Administration	436968 Motgage	1980 Jan	25	1:20	PM	149 626	WISEL; SWINEL; NELSWI; Pt NWISWI Sec 26, Tl3N R2E Lot 1052 Hidden Meadow Add Branigar's DutchHollow
IALVERSON	John M	лены за мажениет весько в для отпетеноставленноставленноставлена од	John M Halverson	437144 Affidavit	1980 Feb		8:30		149 903	Cert Surv Map 1026 Vol 4 Corr. to T8N R4E
				437228	1980 Feb				150 78	Reel 140 Image 361
IAMBURG, Etal	Charles B	MOSTITUS STORMANDES : SELECTION E MOSTE FARME WITH .	Marvin Hills, etux	Satn 437532	198	<b>b</b>			150 562	The state of the s
AGEN	Andrew J	to good Amelikansa situgugunga Asabasasa, Ku ti ti 13886 na manasa sa	Harley R Hagen, etux Commodity Credit Corp.	W Deed 107490	Mar 1980	m			Filed	Assessor's Lot 266 One 16 x 65 Mid West Silo, etc. loc.
HANGER	o of al transference and an experience action to the contract of the contract	Reuben	Sauk Co. ASCS Office The First National Bank	Fin.St. 437803	Mar. 1980	55	8:30	AM_	<u> </u>	E2SWISEI, Sec. 33, Tl2N, ROE Baraboo Twp  Pt SWLSWL Sec 35 Tl2N ROE and
HALLER	Angeline M Alice	Michael A	& Trust Company of Barabo		Mar 1980		2:20	PM	937 151	Lot 6 Blk 5 City Baraboo form Adams
HAMBURG	Charles B.		The Reedsburg Bank	Mortgage	Apr		10:0	O AM	610	NE <sub>4</sub> SE <sub>4</sub> Sec 3-12-4
HAMBURG	Alice Charles B.	TO THE SECOND AND THE SECOND IS SECOND IN SECOND SIZE AND ALL WORLD DO NO.	The Reedsburg Bank	438208 R.E. S. Ag		9	10:0	O AM	151 612	Lot 19 Mott's Second Add. City Reedsburg
HAGEN	Alice M Andrew J		Harley R. Hagen, etux	438278 W. Deed	1980 Apr	15	8:30	AM	151 722	Lots 1 & 2 Cert Surv 939 Vol 4 Page 939
HAIZLIP , Etal	Annette F.	** *** *** *** *** *** *** *** *** ***	Bank of Wisconsin Dells	438360 R.E.Agt.	1980 Apr.		8:30	AM	151 881	Lot216 Second Add. Hiawatha Sub Lake Delton
IANGER	J. Dennis	A see that can a him stade it put delive from this way t was at 1 as a	Western Federal Savings and Loan Association	438576 Mtg.& Assi	1980	-			152	Pt. $NE_{\mu}^{1}NW_{\mu}^{1}$ Secl, Tlln, R6E
· O months ( per ) is at possession or an artifact per than the man artifact at the control of t	Gayle	· 41 × mm an proposition for restriction as a proposition in a second	Farmers and Merchants Bank	438630	198 May	þ	11:3		152	Lot 2 and N\frac{1}{2} Lot 3 Blk 2 Friede's Add. City Reedsburg
HAGSTROM		Marvin H.		439117	1980				153_	
HAMMERLI	John Helen L.	y seement to programme at an and an and a second section of a	William H. Hegerfeld, etal	Satn. 439123	Jun 1980		2:0	) PM	188 153	Volume 280 of Mortgages on page 373  Lot 1 Cert Sury 1059 rec Vol 4 p 1059, loc.
HANOLD	Gerald S.		Daniel W. Dorow	Land Contr 439192	Jun 1980	1 -	8:30	ΑM	196 153	Lot 1 Cert Sury 1059 rec Vol 4 p 1059, loc. SW4SW4 & SE4SW4 Sec 1,T13N,R3E, Tn LaValle
HALVERSON	Catherine D.	Terry L.	William E. Halverson, etu Richland Center Federal	k Satn.	June	10	8:30	AM	293	Reel 141, Image 272. Lot 67 Plat of Pineland Unit III Tn. Spring Gree
HALGREN	Dennis J.	. <u></u>	Savings and Loan Associati			20	8:30	AM		in $NE_{\mu}^{1}SE_{\mu}^{1}Sec$ 7, T8N, R3E
IAMILTON		Terri J. Scott B.	The Baraboo National Bank	439609 CRES Agt		2	2:30	PM	153 890	pt. Lot 7 Blk 20 Baraboo form. Adams
HANNAI	John W.	Rita M.	Bank of Spring Green	439847 Mortgage	1980		8:30		154 291	Pt. NEuswi Sec 7, T8N, R4E, Vil. Spring Green
HALWEG	James	Susan Marian	Wisconsin Finance Corp.	439878 Mortgage	1980 July	]	9:35		154	Land in Sec. 17, TllN, R7E, see record
HAGSTROM	THE CHAIR CONTRACT OF THE CONT	Marvin H.	Gayle Hagstrom	440002 Q.C.Deed	1980		10:5	1	154	Lot2 & N2 Lot 3 Blk 2 Friede's Add. City Reedsbu
CONTRACTOR AND ADMITTAL TO A SAME SAME SAME SAME SAME SAME SAME SA	and the second s			440003	1980	1			154	and the second s
HAGSTROM	COME WITH POST OF THE AMERICAN CONTRACT COME TO A TOTAL OF THE STATE O	Marvin H.	Gayle Hagstrom	Q.C.Deed 108965	1980	ا .	10:5	1 "	TOTTET	Pt. Lot 11 Blk 14 Orig. Plat City Reedsburg
HACKBARTH	Eugene	Lois	Agristor Leasing	Fin.St. 108966	Aug 1980	. 6	8:30	MA (		Harvestore, etc. Sec. 20, R4E Th. Reedsburg
HACKBARTH	Eugene	<b>L</b> ois	Agristor Leasing	Fin.St.	Aug 1980		8:30	AM.	FILE	Harvestore, etc. Sec. 20 K4L, In. Reedsburg
HANKO	Clarence G.	Wendy M.	Farmers & Merchants Bank	Mortgage	Sep		10:3	ф ам	11	Sec. 9-12-4, etc.
HANLON	Colman, A.	Patricia M.	The Reedsburg Bank	441064 Mortgage	1980 Sep		1:35	PM	156 323	Lot 105 Plat of Buckhorn Properties
HALGREN, etal	Catherine D.		Richland Center Federal Savings & Loan Association	441428	1980 Oct.	_	8:30		156	Lots 65 & 66 Plat Pineland Unit III Tn. Spring (
IALVERSON	John M.	. че поположен меня не пост- чен сле се спечене дос дост- ченове че дополож	_	441791	198	†			157	Pt. $SW_{4}^{1}SW_{4}^{1}$ Sec 6, T8N, R4E, Tn. Spring Green
	Evelyn R.		Frank L. Kearney, etal	Affdivt442804	0ct. 1980			1	159_	
HAGER	Edward A.	Managadada Managada Managada na	Bank of Prairie du Sac	Mortgage 442825	Dec.		1:20	PM	H	Pt. SEHNWH, Sec. 10, T9N, R6E.
HAGEN	Harley R.	Loreen M.	Farmers & Merchants Bank	R.E.Sec.Agt.			1:00	PM	159 439	Lots 1 & 2 Certified Survey No. 939 rec. Vol. 4

H.C.Miller Company

DO LOCATE NAME BY REFERENCE TO KEYTABLE IN FRONT OF THIS SECTION.

SURNAME	GRANTOR  GIVEN NAMES A TO K	GIVEN NAMES L TO Z	GRANTEE	1. NO. OF INSTRUMENT 2. KIND OF INSTRUMENT	l	OF R	ECEPTIO HOUR		1. BOOK 2. PAGE	DESCRIPTION OF LANDS
HALWEG HALLADA, Estate HAMILTON HAASL	James Janet H. Donald L.	Susan Marian Rudi Terri J. Scott B.	Wisconsin Finance Corporat  Anna Marie Hallada  Baraboo Federal Savings and Loan Association  Donald L. Haasl, etux	442843 ion Mtg. 442860 Fin.Jdgmt. 442907 Mortgage 442971 Q.C.Deed	1980 Dec. 1980 Dec. 1980 Dec 1980 Dec	23 26	8:30 2:45	AM PM	561	Land in Sec. 17, TllN, R7E - See Record.  Lot 23 Sunrise Shore Plat Frac. lot 3 SW\(\frac{1}{4}\)SW\(\frac{1}{4}\), Sec 36-11-7 & frac. lot 5 Sec. 1-10-7 Tn. Merrimac.  pt. Lot 7 Blk 20 Baraboo form Adams  Unit 4 Bayridge Condominiums loc. NW\(\frac{1}{4}\)NW\(\frac{1}{4}\)  Sec 22, Tl3N, R6E, Tn. Delton, etc.
			•							
						an atomorphis a		Mariana Amerika		
		,								
						2 (7 A 2 ) (M)				
					Section for the section of the secti					

DO LOCATE NAME BY REFERENCE TO KEYTABLE IN FRONT OF THIS SECTION.

	FAULTLESS RECORD INDEX									H. C. MILLER CO., MILWAUKEE., Y-86364
		GRANTOR NAMES	GIVEN NAMES	GRANTEE	1. NO. OF INSTRUMENT	DATE	OF RE	CEPTION	1. BOOK	DESCRIPTION OF LANDS
	SURNAME ,	GIVEN NAMES A TO K	L TO Z	OMMILL	2. KIND OF INSTRUMENT	MONTH	DAY	HOUR OF DAY	2. PAGE	225 Horr of Enrips
	HASELWANDER .	Frank	Pearl	Otto F. Lehman, etux.	W.Deed	1966 Jan.	5	8:30 AM	327 241	Part of Block 13, Village of Sauk City, Original Plat.
	HART, Estate	Homer		Hazel Hart, etal	Fin.Jdgt.	1966 Jan	5	2:55 PM	327 247	See Record
	HARBERS	Edna S.	Theodore R.	Baraboo National Bank	348304 Mortgage	1966 Jan.	1 1	2:00 PM	233	Part Lot 34, etc.
	- pr	Edna S.	Theodore R.	Wisconsin Department of Veterans Affairs	348305	1966 Jan.		2:00 PM	233	Part: Lot 34, Ritz Corners Subdivision, Now in Village of West Baraboo.
	11	Edna S.	Theodore R.	Baraboo National Bank	348364 Mortgage	1966 Jan.	19	4:00 PM	233 277	Part Lot 34 Ritz Corners Subd., Now in Village of West Baraboo, etc.
	HARDING	Carolyn	Millard Jr.	William D. Hanger, etux	348510 W.Deed	1966 Jan.	28	4:15 PM	327 588	Lots 23 & 24, Hein's Addition to City of Baraboo
	HARBERS	Edna S.	Theodore R.	Baraboo National Bank	Mtg.			LO:30 AM		Part Lot 34, Ritz Corners Sub., Now in Village of West Baraboo.
	HAWLEY	Alice James A.		Milwaukee First Wis. Nat'l Bank	Agreement	1966 Feb,		8:30 AM	328 _185	W.H.Jacob's Sub-Div El00' of Lot 6 except N66' Blk 4, City of Baraboo, Sauk County
	HARPER	Estella		Robert Bruce Harper etux	348807 Q.C.Deed			8:30 AM		Part of Lot 1, and Lot 2, Block 18, Original Plat of the City of Reedsburg.
·-	HAWKINS	<u>,                                     </u>	Russell	Audrey Hawkins	348862 Q.C.Deed	1966 Mar.	3	10:00 AM		Part NE NW Sec. 1, TllN, R6E.
<b>-</b>	HARTIG, By Sp. Adm.		Wilhelm	Elmer Toeder, etux	348867 Ex. Deed 348877	1966 Mar.		1:25_P		Part: $NW_{4}^{1}$ SW Sec. 8, Tl2N, R5E.
	HAWLEY	Alice R. James A.	:	Paul E. Isenberg, etux.	W.Deed			1:30 PM	328 277	Part of Lot 6, Block 4, W. H. Jacobs' Subdivision, City of Baraboo.
	HAUSLADEN, Estate	Ferry		Bernadine DaAcquisto	F.Jdt. 349006	1966 Mar.	15	11:15 AN		Lot 9, Blk 4. Original Plat, Village of Plain
	HATZ, Etal			Myrtle E. Wayne H.	349137 Mortgage	1966 Mar.	24 1	LO: 00 AM	234 164 328	Part: $NE_{\frac{1}{4}}^{\frac{1}{4}}$ $NW_{\frac{1}{4}}^{\frac{1}{4}}$ Sec. 10, TlON, R6E. Part $NE_{\frac{1}{4}}^{\frac{1}{4}}SW_{\frac{1}{4}}^{\frac{1}{4}}$ and $SE_{\frac{1}{4}}^{\frac{1}{4}}SW_{\frac{1}{4}}^{\frac{1}{4}}$ Sec. 3, TlON, R6E, ETC
	HAUSHALTER, Estate	· · · · · · · · · · · · · · · · · · ·	Marie H.	Carl E. Haushalter	349188 CertTerm.	1966 Mar.	28	1:15 PM	579	Part: SWANWA Sec. 8, Tlon, R7E.
	HART		Ruth H. William Osbo	Miles H omes, Inc.	349450 Mortgage	1966 Apr.	18	8:30 AM		Part: SW4SW4, Sec. 29, NW4 NW4, Sec. 32, TlON, R6E.
	HARTLER, Etal	Daria Alex		S. P. Van Dyke	Mortgage_	1966 Apr.	22	8:30_AM	234 517	Part NW SE Sec. 9, T13N, R6E.
	HAWKINS		Robert T.	Baraboo National Bank	349611 Mortgage	1966 Apr.	1 1	9:30 AM	234 585	Part Lot 3, Block 2, W. H. Jacob's Subdivision, City of Baraboo( Being PT Lots 3 & 4 Blk 2)
The second section of the second second second second second second second second second second second second	HAWKINS .		Robert T.	Wisconsin Department of Veterans Affairs	349612 Mortgage	1966 Apr.	28	9:30 AM	234 _587	Part Lots 3 & 4, Block 2, W.H. Jacobs Subdivision, City of Baraboo, ETC.
	HARDING .	Carolyn	Millard Jr.	Elmer A. Henriksen, etux	349628 W.Deed		28	4:30 PM	329 2 <b>9</b> 3	City of Baraboo, ETC. Sign of Lot 20 and Eight Sign Lot 21, Block 3, W. H. Jacob's Subdivision, City of Baraboo, except alley.
	HASELWANDER .	Frances Frank, Sr.	,	Bernard Lucey, etux	349755 Satn.	1966 May	6	3:30 PM	4	Volume_196_of Mortgages_on_Page_118
	. HAYSSEN .	Helmae M. Harold H.		Harlan W. Watt, etux	349823 W.Deed		h1	11:00 AM		Lots 13 and 14 of Gruber's Grove in Sec. 24, TION, R6E, Town of Sumpter, Sauk City (First Addition)
	HAUSSEN -	Beverly J.	Robert E.	The Baraboo National Bank			18_	9:15_AM		Pt: SW4 NE4; Pt: NE corner NW4 SE4, all in Sec. 18 T12N, R7E Pt: NW corner W2 NW4 Sec.2, TllN R6E
	HATFIELD.		Virginia Virgil Thelma E.	The Baraboo National Bank	349937 Mortgage		18	3:00 PM		
	HARTJE	•	Marvin A.	Roger Craker	350618 Mortgage			8:30 AM		NE NW Sec.4, T12N, R3E.
,	HATZ	Jacob A.		General Telephone Company	350610 Easement 350795			8:30 AM	330 - 550 - 330	Pt: NW4 Sec. 9, T9N R6E, town Prairie du Sac.
	, HARDING	Carolyn	Millard Jr.	David G. Koepp, etux	W.Deed .		μt -   :	2:30 PM	330 698	TN2 Lot 26, W 32 ft. of the N2 Lot 25, Block 3, W. H. Jacob's Subdivision, City of Baraboo
	HAWKINS .	David Lee	MarilynJune	Roger Craker	350852 Mortgage	1966 July	19	10:30 - AM	236 103	NWA SWA; SWA NWA Sec.19, T13N RLE; NEW SELA SELA NEW Sec. 24 T13N R3E.
	By: Genera HAWKINS,_Incompeter	l Guardian t Alma		David Lee Hawkins, etux	Gdn's Deed.	July 1966	19	10:30 AN	331 20 236	SWA NWA Sec.19, T13N RLE; NWA SWA Sec.19 T13N RLE; SEA NEW Sec.24 T13N R3E; NEW SEA Sec.24 T13N R3E.
	HARDING	Carolyn K. Parry	·	Baraboo Federal Savings and Loan Association	350888 Mortgage	July	I .	4:00 PM	145	Lake Delton.  Lots 5 through 16, Block 11, Original Plat, Vil. of
	HARTMANN		Leonard	Cecil H. Anderson, etux	350937 Satisfaction	1966	26	11:10 AM	236 <b>196</b> 236	Volume 120 of Mortgages on page 618. Part SW4NW4 Sec. 35, Tion, RoE. Town Prairie du Sac.
	HATZ .	J. A.	Thelma	John Beinvogl	Pt. Rel.	July	29	8:30 AM	231	Part SW4NW4 Sec. 35, TlON, RoE. Town Prairie du Sac. Volume 194 of Mortgages on Page 100.  Part SE4SE4 Sec. 22, E2 E2 of SE4 Sec. 22; (part)
	HARTJE, Etal		Theima Mervin	Northern Natural Gas Co.	351144 Easement 351138	1966   Aug.   1966	4	8:30 AM	331 337 331	Part SE $\frac{1}{4}$ Sec. 22, E $\frac{1}{5}$ E $\frac{1}{5}$ of SE $\frac{1}{4}$ Sec. 22; (part) part $W_{\frac{1}{5}}$ NE $\frac{1}{4}$ Sec. 22; SW $\frac{1}{4}$ NE $\frac{1}{4}$ Sec. 22; All Tl3 R3.
	HARTJE	EDITH R.	Virgil.	Northern Natural Gas Co. Baraboo Federal Savings	Easement	Aug.		8:30 AM	325	Part SW1NW1; NW1NW1 All Sec. 36, Tl3, R3.
.* .	HARDING	Carolyn	Millard Jr.	and Loan Association	351259 Mortgage			3:45 PM		Lot 19, Ritz Corners Subdivision in the NW4NE4 SW4NE4; Sec. 34, T12N, R6E;
	HARDING .	Carolyn	Millard Jr.	Robert J. Grossenbacher	351291 L.Cont.			2:25 PN	ŀ	Lot 19 Ritz Corners Sub., Vil. West Baraboo.
	HAUSNER, Estate	Barbara Adam, Joseph	William H.	Anna R. Hausner, etal.	351605 Fin.Jdgmt. 351681	1966 Aug.	30	4:30 PM	332	Green.  Lot 3 & St Lot 2 Blk. 5, Hill's Add to Vil Spring  Lot 3, St Lot 2, Block 5, Hill's Addition to the
	HAUSNER, Etal	Caroline, Ger Anthony, Cath	William H. trude, erine, Anna R.	Anna R. Hausner, etal	Q.C.Deed 351779	Sept. 1966	6	8:30 AM	165	Village of Spring Green.  Part NEANWA Sec. 10, TION, R6E; NEASWA Sec. 3, TION
	HATZ, Etal .	•	Myrte E. Wayne H.	The Baraboo National Bank			13 2	2:15 FM	237 40	R6E; Part NW4NW4 Sec. 10-10-6, Etc
	HARLIN		Pearl E.	Ralph Tackett, etal	Q.C.Deed 351877			8:30 AM	332 369	Why SWhy Sec. 4; Shy SEly Sec. 5 (part); NEly SWhy Sec. 5, TllN R3E.  Vol. 304 of Deeds on page 388, amended in
	HARLIN		Pearl E.	1	1ssign. L.C. 352051			8:30 AM	332 370 332	Vol. 304 of Deeds on page 300, amended in  Vol. 306, page 240 to correct description  SEASE Sec. 33, TION, R5; NEANE Sec. 4, T9N, R5;  E2 NWANE Sec. 4 T9N, R5; NWANWA 3-9-5 ETC
	HARTMANN	Gordon L.	Mary Ann	Paul Sprecher, e tux	****	0ct. 1966	4	.8:30 AM	590 332	E $\frac{1}{2}$ NW $\frac{1}{4}$ NE $\frac{1}{4}$ Sec. 4 T9N, R5; NW $\frac{1}{4}$ NW $\frac{1}{4}$ 3-9-5 ETC W $\frac{1}{2}$ SW $\frac{1}{4}$ SW $\frac{1}{4}$ Sec. 4; S $\frac{1}{2}$ SE $\frac{1}{4}$ Sec. 5-Part; NE $\frac{1}{4}$ SW $\frac{1}{4}$ Sec.
	HARLIN, Estate		Ora	Pearl E. Harlin	F. Jat.	Oct. 1966		10:10 AM	716	$5$ ; $SE_4^1SW_4^1$ Sec. 5, T11N, R3E.
The transfer of the same and th	HASKINS	Ernest S.	Iva 0. Marjorie	Baraboo National Bank	Mortgage	1966 Oct. 1966	20 2	2:40.PM_	237 420 333	Part NE SW Sec. 1, TllN, R6E. Part of Lots 3 & 4, Block 2, W. H. Jacob's
	HAWKINS		Robert T. Nancy Lee	Robert T. Hawkins, etux Affairs	W.Deed 352423		24	8:30 AM	183	Subdivision, City of Baraboo.
	HASKINS		William Walte Mary Ann	r Administrator, Veterans'	Mortgage 352565	Nov. 1966		.10:1,5 AM	511	Pt: Swa Sec. 35, T12N, R6E. Part of Lots 13 and 14, Block 3, W. H. Jacob's
	HATZINGER		Robert J.	Baraboo National Bank	Mortgage	Nov.		9:00 AM		Sub., City of Baraboo
	• 1				1	,		, 1	·	

FAULTLESS RECORD DATE OF RECEPTION 1. BOOK NO. OF INSTRUMENT DESCRIPTION OF LANDS GRANTEE GIVEN NAMES 2. PAGE SURNAME . KIND OF INSTRUMENT MONTH HOUR Mary Ann Wisconsin Department of Veterans Affairs **3**52566 Mortgage 237 .612 Part of Lots 13 and 14, Block 3, W. H. Jacob's HATZINGER Robert J. Nov. 10 9:00 Subdivision to City of Baraboo. 352653 W. Deed 1966 333 HARDING Carolyn Millard Jr. Gene D. Parchem, etux Nov. 16 2:20 PM 545 Part Lots 20, 21 Block 3 WH Jacobs Sub.-Baraboo Baraboo Federal Savings 353109 1966 238 HARDING Edward Martha J. & Loan Association -36/18 Dec. Mortgage 27 10:15 -Pt: NW4-NW4,-NE4-NW4 Sec.-13,-T11N-R6E,-Tn.-Barabbo 353221 Satn. 5 10:45 AM John Beinvogl HATZ Jan. 460 Volume 191, of Mortgages on Page 100. SW4 SE4 Sec. 10 & E2 NW4 NE4, E2 SW4 NE4, 1 sq.rod SE4 NE4 & NE4 SE4 Sec. 15, All Tiln R6E. (Jt. Tenancy & Life Estate) 353266 1967 330 HASELTINE, Estate William E. Weston L. Haseltine Jan 372 ert.Term .353395. 1967 334 HASHEIDER Howard C. Shirley E. Sauk County Jan. 502 Hwy. Conv. \_10:0d Pt:\_SW\ SW\ &\_SE\ SW\ Sec.\_32,\_T10N\_R5E. . 353396 ... 1967 -334 Pt: SE4 NW4, SW4 NW4, NW4 NW4 NE4 NW4 Sec.5 T9N R5 HASHEIDER Helen. Marvin Hwy.Conv. -505-Sauk...County. \_10:0d Jan - 24 Carolyn Baraboo Federal Savings .353483 1967 238 Lots 5 through 16, Block 14, both inclusive, HARDING K. Parry Mortgage 353574 -664 239 & Loan Association Jan. 4:10 PM .Village\_of\_Delton,-now\_Village\_of\_Lake\_Delton. 1967 HARDING Lot 12, Block 11, Vil. West Baraboo, For. Lyons. Millard Jr. Baraboo National Bank. 8 Carolyn M. Mortgage. Feb. 9:15 AM 239 48 353642 1967  $N_2^1$  of Lot 19 Block 3, W. H. Jacob's Subdivision, Baraboo Federal Savings Millard Jr. Mortgage HARDING Carolyn M. 10 4:45 PM and Loan Association Feb. City of Baraboo; except N 1 rod of N2 for street 353658 1967 335 13 2:45 NE4 SW4, W2 SW4 & W3 NW4 SE4 Sec. 22 T11N R6E. el.of Lien \_141 HARTMAN Feb. Goldie Rodney\_Zantow.\_Dfdt. 353673 1967 239 HARTJE Emma J. 14 Norman H. State Bank of Wonewoc 9:00 Feb. AM NaW Sec. 5, Tl3N, R3E; \_\_Mortgage\_ 353748 239 Feb. 20 8:30 AM Volume 224 of Mortgages on Page 421. HARTIG, By Ex. Frederick H. Thies, etux Lydia M. Satn. Undivided interest in: parcel of land in Wa 353780 1967 335 HARTWIG Artella Q.C.Deed 21\_3:30\_ 31.2 NW1, Sec. 35, Tl2N R6E City of baraboo. Feb. Edwin A. Nelson Estate. 353974 1967 335 The E 34 Ft. of No of Lot 25, W 47 ft. 8 Inches of ENC. HARDING 501 Millard Jr. 13 10:00 AM Carolyn Lawrence H. Senger, etux Mar. W. Deed No Lot 24 Blk 3 WH Jacob's Sub., Baraboo Except N 1 rod. .354040 1967 Neil F. Mortimer, etux HARMON  ${}^{\mathrm{B}}\mathsf{ert}$ Lucille Mar. W.Deed 354158 566 Pt: NE NE Sec. 32, Tl2N R5E Village of Ableman 17 2:20 PM Alex 1967 335 728 Part NW4SE4 Sec. 9, Tl3N, R6E; Town of Delton HARTLER Daria 29 8:30 Roman And rushko, etal AM W.Deed Mar. atricia L. 1967 336 -354262 Town of Delton HARTMAN \_83 239 A parcel of land on the Wis. River in Sec. 11-13-6/Part Block 6; Part Lot 16; Lots 17, 18, & 19, Block 8; ETC... All Original Plat, Vil. Rock Springs.  $Raymond_B$ . Pearl F. Rohde Q.C.Deed 354302 L9:20. April 10 3:15 PM Bert H. Lucille Farmers State Bank, R.S. Mortgage 587 HARMON 354496 1967 HARDING Lot 19, Blk 3, W.H.Jacob's Sub. City of baraboo Carolyn M. Millard Jr. Frederick W. Martin. etux W.Deed. 336 504 Stof NW4 NE4 Sec. 1-11-6; (Formerly Known as Lots 2 3 Pt. lot 4 pt council st. Blok 9 Manchesters) 354636 196' Judy 2 2:00 HARDING Donald Arthur S. Bettendorf W.Deed May 354656 1967 336 North 1/2 of Lot 19, Block 3, Except the North 1 HARDING. Carolyn M. Millard Jr. Ronald H. Ninneman, etux rod thereof; W.H. Jacob's Sub., City of Baraboo. W.Deed May 3 10:30 AM 526 1967 354711 HARTWELL 606 Fanny C. R. W. Duane L. Klingenmeyer, etux NE NE NE Sec. 32, TllN, R5E; Town of Freedom 10 9:00 L. Cont. May AM 354898. 240 1967 Baraboo <sup>F</sup>ederal Savings & Mtg. \_337 240 Pt: NW NW NE NW Sec. 13, Till RoE. Tn. Barabo HARDING Edward. Martha\_J Loan Association Baraboo Federal Savings & 19 4:15 PM Judy K. 355060 1967 AM 504 Donald E. Mortgage Part NE SW NW SW Sec. 35, Tl2N, R6E; HARDING 31 11:30 Loan Association May 355426 1967 337 27 10:30 HASELWANDER Robert Herbert Frosch, etux June Frances 581 Lot\_9, Block\_9, Original Plat, Vil. Sauk City. \_W.Deed 1967 337 355489 HARDING Millard Jr. Carolyn M. James L. Bothell, etux Lot 12, Block 11, Vil. West Baraboo; For. Lyons. 30 2:15 PM· 632 L. Cont. June 241 355494 Satn. 1967 HASEIWANDER Frances Arnold M. Haselwander, etux 8:30 AM 97 Volume 221 of Mortgages on Page 383. July 3 355495 1967 337 HASELWANDER Arnold M. Russlyn Raymond G. Ederer, etux 3 8:30 AM 636 Lot 1 Block 1, Original Plat, Vil. Sauk City. W.Deed July 337 196 355552 HASKINS Robert L. Haskins, etux 698 Lot 6, Block 15, Village of Lyons Minnie M. 6 11:20 W.Deed July 355614 1967 Imogene 241 HASKINS Harvey Luebke, etux Mortgage Gerald G. July 10:10 AM 252 Lot 10, Block 2, Moore & Drowns Add. City Barabod 355849 Part NE4 SE4 Sec. 2, TllN, R6E; Lots 9 and 10, 25 9:35 AM Russell P. Mortgage 355859 403 July HASENBALG Elizabeth Baraboo National Bank Block 2, Brown's Add., City of Baraboo. Lot 12 lying N of alley described in V. 210 P. 328, Blk 2, Remington, Jacob's Thomas & Prentice-Baraboo. Lot 12, lying N of alley desc. in V. 210 P. 328, Blk. 1967 241 407 25 1:25 PM Mortgage July HAUGSBY James M. Mary Baraboo National Bank 355860 1967 241 409 Wisconsin Department of Veterans Affairs. 25 1:25 ΡM Mortgage July HAUGSBY. James M. Mary 2, Remington Jacob's Thomas & Prentice Add-Baraboo Wa SE4 NE4 SE4 Pt: SE4 NE4; Pt: SW4 NE4 20-9-4 E4 SW4 Pt: NE4 NW4 SW4 20-9-4 SE4 SE4 Sec.20, etc 355938 1967 338 349 338 375 Affidavi 355971 July 31 1967 4:40 PM HARTMANN Forrest D Ben T. Fuchs, etal Jeanette H. 2 4:15 PM Lot 10, Block 8, City Baraboo. HARGREAVES Elwin A. Fels, etux Q.C.Deed Everett C. 1967 Lots 10, 11, and 12, Block 14, Original Plat, Village of Spring Green; 356012 338 Harold Alan Luther, etal 412 HASLOW 4 1:30 PM W.Deed Aug. St Swia Sec. 3; Nt Nwia; Nwia Neia; St Neia Seia Nwia 356044 1967 241 Ralph F. Mortgage: 356118 HAUSER he Reedsburg Bank Aug. 1967 8 1.8:30 AM 580 241 Sec. 10, all in T13N R5E. Baraboo Federal Savings Part: Lot 18, Block 3, A.G. Tuttle's Sub., City Baraboo HASHEIDER. Crystal A. Paul D. 14 3:30 PM 645 and Loan Association Mortgage Aug. Elva 356215 1967 -338 HATZ Martin <sup>G</sup>. Ohlsen Pt: NEL NW Sec. 9 T9N R6E
Part Lot 4, Part of Council Street, Block 9,
Manchester's Add. Part NWNE 1-11-6; ETC... Jacob A. W.Deed \_621 338 Aug. 1967 356289 W.Deed Judy Donald Aug. 25 9:40 AM Arthur S. Bettendorf 698 HARDING 1967 356390 339 HARPISON David S. Marjorie R. Wisconsin Power & Light Co. Easement 1 8:30 AM .42 Pt: NW4 SE4 Sec. 24, T13N R5E, Town of Dellona Sept .356413 1967 339 HAZARD NE NE Sec. 34, Tlln R5E. Part W NW Sec. 2-11-6; Robert A. Virginia Thomas J. Lynch, etux Ardyce G. W.Deed Sept. 1967 1 2:35 PM \_67 339 356577 Affidavit HATFIELD 14 2:55 PM Virgil Virgil Hatfield, etux Sept Part NWANW Sec. 2, Tlln, R6E; City of Baraboo 203 356579 339 205 1967 Virginia Wisconsin Delephone Co. W.Deed 14 2:55 PM Part NWaNWa Sec. 2, TllN, RoE, City of Baraboo HATFIELD Sept. Virgil 35**6**580 Q.C.D. Virginia 339 207 1967 Wisconsin Delephone Co. Part NW NW Sec. 2, TllN, RoE; City of Baraboo HATFIELD Virgil Sept 14 2:55 356763 Lots 3 & 4, Blk 22, Turner & Grubb's Addition to\_ 1967 242 Baraboo Federal Savings HARMAN Donna L. Mortgage Sept 26 4:15 PM the Village of Sauk City. Paul J. 468\_ and Loan Association

LOCATE NAME BY REFERENCE TO KEYTABLE IN FRONT OF THIS SECTION.

	FAULTLESS RECORD INDEX										Ha Go MILLER CO., MILWAUKEE -Y-88757
	G SURNAME	RANTOR GIVEN NAMES A TO K	GIVEN NAMES L TO Z	GRANTEE	1. NO. OF INSTRUMENT 2. KIND OF INSTRUMENT	DATE	OF R	ECEPTION HOUR	PART OF DAY	1. BOOK 2. PAGE	DESCRIPTION OF LANDS
	HARMEL, Estate	Emil		Pearl Harmel	356850_ dgmt.Sum.Se	1967		11:15	AM	339 485	Wig NWia NEia Sec. 1 Tlln R7E.
	HARMEL	. ,	Pearl	Melvin C. Briggs, etux	356977 W.Deed 357056	1967		1:35 P		-339 588	W's NW NE Sec. 1 T11N R7E.
	HARMAN, Estate	Adelia	·	Paul W. Harman	Cert.Term.	Oct.		3:30	D36	339 <b>67</b> 5	E SE SE Sec. 30; Part NENE Sec. 31; NW SE Sec. 30, All 11-5; etc
	HASELWANDER, Sr. Est	Elva		Frances Haselwander	357093 Cert, of Ter 357099	1967 m.Oct 19 <b>67</b>	2	11:10	) AN	340 5 P <b>340</b>	SEN NWN Sec. 12, T9, R6E  Part NEW NWN Sec. 9, T9N, R6E; Sauk County
	HATZ	Jacob A. Imogene		Robert D. Rix, etux	W. Deed 357105	0ct. 1967	20	2:00	li li	340	
	HASKINS	Gerald G.		Bernard E. Harding etux	W.Deed 357106	1967		2:45	Ï	15 340	Lots 1 & 2, Blk. 10, Vil. W.Baraboo, for. Iyons
	HARDING	BernardiE. Erma M.	Mary K.	Iyman O. Trachsler Sr.	W.Deed. 357359	1967		2:45		16 340	Lots 1 & 2, Blk. 10, Vil.W.Baraboo, for. Lyons. Pt: Lots 5 & 6 Blk 11, Village of Spring Green
THE COLOR OF THE C	HASLOW HARMAN	Harold	Paul W.	George Buringa The Federal Land Bank of Saint Paul	Land Cont357366	Nov. 1967		3:15		243	NE NE NE Pt: NWA NE & NE NWA lying N & E Baraboo River: Pt: Se Sec. 31, all Sec. 31, Tl2N R6E. W 45 ft of Lot 7, Blk 5, & E 7 ft. Lot 8, Blk 5.
	HATCHER, Etal	BE NOT A PERSON WITH ANGLE AND A SERVICE SHEET OF SERVICE SERV	Lillian	lrene Kalish Wewer	Mortgage 357500 Land_Cont	Nov. 1967 Nov.		10:25 9:30	l l	207 340 369	W 45 ft ofLot 7, Blk 5, & E 7 ft. Lot 8, Blk 5.  Origo Plat of the Villageof La Valle
	HASHEIDER		Marvin	Wisconsin Power & Light Co	357519 Easement	1967 Nov.		8:30.		_340	Pt: NW4 NW4 Sec. 5, T9N R5E, Town of Troy.
	HARDING	Carolyn M.	Millard Jr.	James L. Bothell, etux	357685 W.Deed	1967	ll	9:35		487 340 630	Lot 12, Block 11, Village of West Baraboo.
TO THE PROPERTY OF THE PROPERTY OF THE TANK OF THE TANK OF THE PROPERTY OF THE	HAUSSEN	Beverly	Robert	Nationwide Development	357950	1967	I 1			5/1/1	The state of the s
Millerin v Net din indirektor alaksin svaratavahalise libinsidaksini i kilanini.	HASHEIDER	Howard C.	Shirley E.	Corporation Wis. Power & Light Co.	Mortgage 358269	1968		8:30	I	341 341	Part SW NE 1; Part NWSE; All Sec. 18, Tl2N, R7E;
· · · · · · · · · · · · · · · · · · ·	HASEIWANDER	Arnold	Russlyn	Louis Schwarz, etal	Easement 358372 Mortgage	1968		8:30   11:20	i	505 2144 293	Part SW SW Sec. 32, TlON, R5E;  Lot 3, Block 1, Schwarz's Addition to Village of Sauk City, Being part SW SE Sec. 1-9-6.
	HASELWANDER	Arnold	Russlyn	State of Wisconsin, Dept. of Veterans Affairs		1968	1	11:20		244	Lot 3, Block 1, Schwarz Add. Vil. of Sauk City.
	НАТСН	,	Viola Wilbur B.	Jacob C. Christopherson, et	358565	1968	"	ĺ	AΜ	342	Pt: St Lot 6, Blk 11 Trig Plat City of Reedsburg.
	HARDING	Carolyn	Millard Jr.	Verne Dreifke, etux	358748 W.Deed	1968 Feb.	28	2:50	PM	342 246	City of Baraboo. Pt: Lots 21,22, & 23 Blk 3 W.H.Jacob's Sub/
	HAUGH	imma Emma	: <u>:</u>	Bettie Kropp, etal	358986 Q.C.Deed	1968 Mar	20.	2:30	PM .	342 457 <b>245</b>	Land in the Village of La Valle,
	HASKINS	Hurvey	n	Wisconsin Finance Corp.	Mortgage.	Apr.		9:45 A		47	Lot 7, Block 2, Crawford's Add., City of Baraboo.
	HAYROTH	Erma	Mabel Ann	Gene D. Higgins Spring Green American	359282 W.Deed	1968 Apr.	10	3:00	PM		Pt: SW4 NE4 Sec. 1-11-6)
AND THE RESERVE TO SERVE THE SERVE T	HASLOW	Harold	41 1 11 N N N 11 11 10000 A		359311 Land Cont.		12	10:45	АМ		Lot 10, Blk 11, Orig. Plat, Village of Spring Green.
	HATZINGER		Mary Ann Robert J. Mary Ann	Orriel Philbrick	359738 W.Deed 359860	1 <i>9</i> 68 May 1 <i>9</i> 68	14	1:30	PM	_343 _437 _245	Pt: Lots 13, & 14, Blk 3, W.H.Jacob's Sub City-Barabo
	HATZINGER	Erma	Robert J.	The Baraboo National Bank	Mortgage		22.	1:10	P.M	605	Lot 11, Blk 18, Peck's Add to City of Baraboo Lot 10 & S Lot 11 Blk 14 Orig Plat Vil Sp. Green
		Harold		Alan Luther, etal .	Pt.Rel. 359997	June 1968	3.	1:00	РМ	715 343	Vol. 241 of Mortgages on page 554
	HASLOW	Erma Dona Jean		Roger R. Ringelstetter, etux	360083	June 1968		4:00	i	246	Pt: N NE Sec. 1 T8N R3E. All of Lot 8, and South 40 feet of Lot 9, Block
THE RESIDENCE OF THE PERSON OF	HARTMAN N HAWLEY	Clifford W. Alice R.		Bank of Prairie du Sac	Mortgage 360466	June 1968		11:00		246_	ll, Original Plat, Village of Prairie du Sac.
and the second s	HASELWANDER	Frances	. "	Farmers & Citizens Bank Leona Frey	Mortgage	July 1968	l . I	3:30 8:30	- 1	327 344	Lot 3, Blk 4, Schwarz's Add to Village of Sauk City
., ., ,	HARBISON	David S.	Marjorie R.	George G. Hofmann, etux	W.Deed 360692 W.Deed	July 1968 July	1	11:35	- 1	1,21# 344 585	Part SE No Sec. 12, T9 R6E; (Except lands sold to Miller in Vol. 299 P. 85;)  Wase Sec. 24; Wane Sec. 25; All T13N, R5E
	HASKINS .	Carol J. Jack E.		State of Wisconsin, Department of Vet. Affairs	36078 <b>7</b> Mortgage	1968				246_	Pt. SE' NE Sec. 34, T 12 N, R 6 E.
	HAYNES		Yvonne C. William C.	Lake Redstone Dev. Corp.	360870 Mortgage	July	23	4:00 4:10	PM	651	Lot 5, Certified Survey No. 49; etc
	HATFIELD,	· · · · · · · · · · · · · · · · · · ·	Virginia Virgil	The Baraboo National Bank			25	3:25	PM	246 708	Pt: NW4 Sec. 2, TilN R6E.
a page of the control	HARTMAN	Florence L. Aaron Paul	·	The First National <sup>B</sup> ank and <sup>T</sup> rust Company of <sup>B</sup> arab	361155ooMortgage	1968 Aug.	7	11:45	AM		Baraboo.  Lot 5 & 6, Blk 2, Thomas' Second Add to City of/
	HASLOW .	Erma M. Harold		Goplin Agency Inc.	361427 W.Deed	1968 Aug.	23	1:10	РM	_345 _435	W 35 ft Lots 5 & 6 Blk 11, Vil. of Spring Green.
· · · · · · · · · · · · · · · · · · ·	HARMON,	Clarence Flora	into gényer e e g	Alvin Stebler, etux	W.Deed	1968 Sept.		11:0	5 A	√ 607	(part abandoned plat of 1st Add. to LaRue.) Lots 6, 7, 8, 9, 10 &11 of Blk.3, LaRue Town Site
	HARDER	Janice C.	William J.	The First National Bank and Trust Company of Barab			13	11:00	ΑМ		Lot 11 Blk 2, Victoria W. Wheeler's Add to City of Baraboo. Pt. SP Mr. Sec. 16, TISN RTH.
· · · · · · · · · · · · · · · · · · ·	HARDING, Etal	Carolyn	Millard Jr.	The Baraboo National Bank	361851 Mortgage 361929	1968 Sept 1988	17	1:15	PM		Lot 19, Hitz Corners Sub. in NW4 NE4 & SW4 NE4
· · · · · · · · · · · · · · · · · · ·	HARDING	Carolyn	Millard Jr.	Warner E. Nagel, etal State of Wisconsin, Dept.	W.Deed		23	1:25	PM		N 111 ft Lot 9 Blk 3 W H Jacobs SubCity Baraboo
	HARDING		Millard G. Sr	State of Wisconsin, Dept. of Natural Resources	I OD GTOT	0ct. 1968	7	10:45	AM	1,00	Part NW SE Sec. 32; Part SW SE Sec. 32; T13N R6E.
	HAUGH, Estate		Will W.	Elizabeth Haugh	362543 Jdmmt.Sum.Se 362549			11:55	AM	346 696 346	Lot 2 Blk 5 Mott's First Add City of Reedsburg etc.
		Carolyn .	Millard Jr.	Warner E. Nagel, etal	₩•Deed 362636	0ct.	22	3:10	PΜ	705	N 111, ft Lot 10 Blk 3 W.H. Jacob's Sub. City of Bara-
	HAWKINS	Audrey	Ruth Hazeltin		Mortgage 362762	0ct. 1968 Nov.			.	677 · 249	Pt: NEA NWA Sec. 1, Tlln R6E.  Prairie du Sac. Pt: SW4 Sec. 29, NW4 NW4 Sec. 32, TlON R6E Tn/
	HART	Goldie		ne Weston <sup>L</sup> . Haseltine, etu Nationwide Dewelopment Cor	Mortgage   362802	1968		11:10		249	Sec. 1, TllN, R4E; S 15 rods of W 8 rods 8 West
	HARIMAN, Etal	John		Lake Redstone Development	362810	Nov. 1968		8:30		249	1/4 fraction NE 4.
	, ,,	John II	rajorios rajores especialista dissilado e colonidade de co	Corp.	Mortgage 362920	Nov. 1968		11:45		76 347	Hot I dull had to lake dasone sus.
	HART	Hedwig	AM CONTRACTOR CONTRACT	George_Classert, etux	W.Deed	Nov.	15.	_8 <b>:</b> .30	AM!	305	Pt: -SE4-N 44 Sec12, T9N-R6E.

LOCATE NAME BY REFERENCE TO KEYTABLE IN FRONT OF THIS SECTION

GRANTOR воок NO. OF INSTRUMENT DESCRIPTION OF LANDS GRANTEE KIND OF INSTRUMENT GIVEN NAMES L TO Z GIVEN NAMES A TO K HOUR 2. PAGE SURNAME Thelma E. 363001 1968 347 Jerry Coughlin HARTJE Marvin A. W.Deed Nov. 19 11:30 AM SE4 NE%; Pt: 🌿 NE% SE%; Pt: E½ E½ SE% all Sec. 22 T13N R3E. Village of Lake Delton 347 .363009. 1968 HARDING K.Parry Harding Q.C.Deed Nov. 19 2:00 PM 384 Lots 5 through 16 Blk 14 both inc. Vil.of Delton/ Carolyn araboo <sup>f</sup>ederal Savings 1968 249 Lots 5 through 16, Blk-14, both-inc.-Village-of-\_363010 nd Loan Association 21,2 347 490 HARDING K.Parry Delton, now Village of Lake Delton. Mortgage 363140 Nov. 1968 19|2:00 PM Part NW SE4; Part SW4 SE4; all in Sec. 32, Tl3N, R6E; State of Wisconsin, Dept. Millard HARDING of Natural Resources 27 11:45 AM W.Deed Nov. W 45 ft Lot 7 Blk 5 & E 7 ft Lot 8, Blk 5 of the 363 293. 1968 347 Keith D. Steinmetz, etux HATCHER, Etal Lillian nd Cont. Original Plat of Village of La Valle, Dec 348 363411 1968 Lots 14 & 15 Blk 1, Friede's Add to City of Reedsburg South 30 acres of E2, E2 SE4 Sec. 22, Township\_\_\_\_ Wilbur B. HATCH Viola F. Hatch W.Deed 23 11:30AM . 19 Dec. 1968 348 363464 Thelma t Dec 13N R3E, see record 30 11:49 HARTJE Frederick D. MCNamer . L. Contra Marvin 1969 363527 1:05 W.Deed 6 PM 118 Part W2 NM4 Sec. 2, TllN, R6E; HATFIELD Virginia Albert A. Walter Jan. 348 1969 363583 Jan. 10 4:15 PM 162 HARNISH, Est. by Ex. Bessie M. Hazel I. Kinney Ex.Deed Lot 2. Block 4. Warren's Add, City of Baraboo. 363620 W.Deed 1969 348 Marvin A. Hartje, etuz 16 189 HARTJE Reuben W. 2:35 Part SE NW4 Sec. 22, Tl3N, R3E; Jan. 363678 1969 250 Volume 238 of Mortgages on page 461 John Beinvogl, etux 21 4:00 PM HATZ, Estate By Exec. Jacob A. Satn. Jan. <u> 363752</u> 1969 \_348 ert. Term . 330 348 Pt:Lots 1 & 2 Blk 1 Dwinnell's Add to Reedsburg City of Baraboo. Mary Hart \_28 4:00 PM Jan. HART, Estate Marvin ... 363874 1969 N 111 ft of Lot 11, Blk 3, W.H.Jacob's Sub./ 3:15 PM 7 454 W.Deed Feb. Millard Jr. Carolyn. Marner E. Nagel, etal .. HARDING .... 348 Chelma E. 363978 1969 SWi NE Sec. 22, T13N R3E. (Notice of Land Contract Interest) Feb - 18 HARTJE Marvin A. Manfred Haehnel, etux and Cont. 2:15 PM 534 348 364066 Notice 1 969 Marcia M. Harrington **HARRINGTON** Feb. 26 8:30 AM 616 Lot 1 Cert. Survey 8, being Part NWNW 17-8-3; John T. 364067 1969 348 (Notice of Land Contract Interest) HARRINGTON John T. Catherine E. Ahern 617 Lot 2, Cert. Survey 8, being Part NWNW 17-8-3; 26 8:30 AM Feb. Notice 364218 1969 Cleone J. Harpold Herbert A. Mar. 11 10:35 AM ert.Term. Pt SELW Sec. 36, Tl2N, R6E; HARPOID, Estate 43 1969 250 511 364247 S' SE'4; NW SE'4; S' SVE'5E'4; SE'NW'4; All in Sec. 25 Allan S. Wilma A. 13 10:45 AM Tlln, R5E; HAUKOM, Etal Walter Steinhorst, etux Mortgage Mar. Sla; NE SE All Sec. 32; Pt: SW SW, Sec. 33, all Cora E. he Federal Land Bank 364355 1969 250 Herbert G., 580 21 3:00 PM Howard C. Shirley Mortgage Mar. TION R5E. HASHEIDER 364368 1969 349 All Int. in L.C. in Vol. 346 of Deeds Page 575; HARTJE Reuben Herman Hartje, etux 190 Mar. 24 3:45 PM Part Lots 3 &4, Block 6, Vil. of LaValle: Q.C.Deed Village of Sauk City, Electric & Water Dept. 969 Vil. Sauk City. Part Lots 3 & 4, Block 22, Turner & Grubb's Add. 364644 16 8:30 AM HARMAN Donna Paul Easement Apr. Lots 40 & 41, Blk 2, Replat of Blk 1 & 2 Keysar's 364683 1969 349 Helen Sub. Village of Prairie du Sac. 8:30 AM HASHEIDER, Etal W.Deed 17 493 James H. Pings, etux Apr. Baraboo <sup>F</sup>ederal Savings & 1969 251 364763 Clara R. 148 Pt: Not Swa Sec. 36, Tl2N R6E. Loan Association 21 3:25 PM Mortgage Apr. Clarence E. HARMEL 1969 251 364789 Satn. 23 168 HASHEIDER, Etal 8:30 AM Volume 214 of Mortgages on Page 242 Helen Apr. Valentine Accola, etux 364790 1969 251 HASHEIDER, Etal Valentine Accola, etux 23 8:30 Helen Satn.  $\mathtt{Apr}_ullet$ Volume 196 of Mortgages on Page 346. Saint Paul ME' ME', Pt: MV N E' & of NE' MV Sec. 6, Tlln R6 364 820. 1969 190 251 The Federal Land Bank of Pt: S Sec. 31, Sec. 31, Tl2N R6E. Paul W. 24 1:15 Apr. 1969 PM HARMAN Mortgage City of Baraboo. 364921 HARDING 30 PM274 Pt Lots 5 & 6, Blk 2. Mrs. V. Wheeler's Add. Bernard E. Mary K. Baraboo National Bank 2:25 Mortgage  $\mathtt{Apr}_ullet$ 365060 1969 350 Frank E. Sr. Louise Harmeyer Land in Sections 26, 25, 23, All Tlln R5E; and 15-9-6; 9-9-6; 20-9-6; See Record. May 1969 2:50 PM. 67 HARMEYER, Estate Cert.Term 365435 -CP-F.Jdt. 365599 350 407 AM 9:30 HATZ, Estate Elva Hatz June Jacob A. Lot 19, Ritz Corners Sub., in the NWANE and the SW4 NE Sec. 34, T12N, ROE; 350 542 1969 Millard Jr. HARDING Carolyn Robert J. Grossenbacher, W.Deed June 12 PM. 3:35 1969 252 365967 Volume 196 of Mortgages on Page 554 July 1969 8200 AM 388 HAYMAKER Norma Robert Degner, etux Satn. 366208 Gertrude SESE Sec. 16-10-4; Town Franklin. Adam Esmt. 366222 22 | 8:30 AM 345 HAUSNER. Gen. Telephone Co. of Wis. July 1969 351 Katherine Anthony J. Gen. Telephone Co. of Wis. Elanela Sec. 21, Wa NWa Sec. 22, TlON, RLE/ HAUSNER 22 8:30 AM 359 Esmt. July 366313 1969 351 HARTMANN Forrest D. Henrietta Fredericke Woerth Affidavi July 25 8:20 AM 448 Pt: Fraction 7, Section 6-9-7, Village of Sauk City 366405 W.Deed Evelyn S. 351 1969 HARDIN Robert D. Utley, etux Arlet A. 532 Aug. 8:30 Land in City of Reedsburg, see record. NSKSX XXXXX. XX X366LVXX AXXXXXXXXXXXXXXXX XXXX HAXXEREXX XXXXX XXXXX XXXXXX DECOXIO DE CONTROL XeXX Kokiloènaka katang katang katang katang katang katang katang katang katang katang katang katang katang katang k XXXXXXXXXX XXXXXX 12X5X2X HACKEXIX EXITATORY X TO TO CONTROL X SECRETARIAN XXXXX XXXXXXX XXXXXX XXXXXXXXX XX9X6X9X TRACE X TAKES X SYNCE X SEX X SYNCE X XXXXXXXX CONTRACON X STERCES AND X SERVING 366523 1969 Florence L. 627 Es Lot 5 & Es Lot 6 Blk 2 Thomas' 2nd Add City-Baraboo W.Deed. 2:15 PM Aug. HARTMAN Aaron Paul Charles E. Green, etux 366610 1969 351 Irma M. Jake May, etux HAUSER 689 ot 1 Blk 6 Woodruff's Add to Village of Sauk City W.Deed Aug 2:30 PM Fred 253 195 253 366790 1969 Pt: NWA NWA, NEA NWA Sec. 13, TllN R6E, Tn. of Baraboon No Lot 2 except 31 ft off E side of Na Lot 2, HARDING 29 10:2dam Martha J. Mortgage 366944 Edward David H. Slinger Aug. 1969 Blk 21, Reedsburg. Land in Gruber's Grove Plat. Undivided 1/11 Int. 305 352 11 8:30 AM HARDY Richard D. The Reedsburg Bank lortgage · Sept Ponnie J. Helmae M. Harold H. 367256 1969 R. H. Bing, etux 544 352 HAYSSEN 29 4:55 in Part Fract Lot 8 Sec. 19-10-7 & E SE 24-10-6; PM W.Deed Sept. 1969 367401 HARTMANN Lot 12, Block 2, Cumming's Add-Vil. pr. du Sac. Agnes Tabor 4:50 674 Forrest D. Affdt. Oct. 口口 ΡM Reedsburg 367479 1969 253. t: Nul Sec. 24, 112N MgE, El NEL SEL Pt: SEL NEL Pt: NEL SEL N HARDER Kenneth H Farmers & Merchants Bank/ 602. 367480\_\_\_\_ gmt.Sub.Mt 253 Reedsburg 1969 Irma HARDER Rupert .Oct. 8:45 12-4. Subordinates Volume 253 of Mtgs. on page 602 Kenneth H. 16 AM .605. 1969 \_367476\_ 253 Thelma E. Mortgage 8:30 AM Pt: SE'4 NW4 Sec. 22, T13N R3E. HARTJE Roger Craker Oct. ...597.. My vin A.

L-B

DE LOCATE NAME BY REFERENCE TO KEYTABLE IN FRONT OF THIS SECTION

	FAULTLESS RECORD INDEX										H. C. MILLER CO., MILWAUKEE, Y-88757
	G SURNAME	RANTOR GIVEN NAMES A TO K	GIVEN NAMES L TO Z	GRANTEE	1. NO. OF INSTRUMENT 2. KIND OF INSTRUMENT	DATE	OF RE	HOUR	PART OF DAY	1. BOOK 2. PAGE	DESCRIPTION OF LANDS
	HART		Warren C.	Warren C. Hart, etux	367532 Q.C.Deed	1969 Oct.	1	8:30 A	M	353 69	Lot 5, Blk 3, Cumming's Add to Village Prairie du Sac
	HAUGE	Ellen James		Robert Litscher, etux	367599 W.Deed	1969 Oct.	27	9:15 A		353 112	S 132 ft. Sw NW Sec. 20, Tl2N R7E.
	HART.	Donald W.	Ursula M.	Chalyce M. Wilcox	367604 Q.C.Deed	1969 Oct.		4:00	M.	353 115 353	Lot 18 Oriole Add to Lake Redstone & Lot 14 Chickadee Add to Lake Redstone Sub. etc.
The second of th	HASKINS		Nancy Lee William Walte	Paul L. Sinnard, etux	367673	Oct.		3:15		195	Part SW4 Sec. 35, Tl2N, R6E;
	HAWKINS, Etal		Marjorie G.	Noreen I. Schilling,	367730			11:00	AM	353 255	Lot 10, Blk 25, Village of Delton, formerly Norris
	HAWKINS, Etal	<b></b>	Marjorie G.	Robert R. Sarrington	367728 W.Deed	1969 Nov. 1969		11:00	АМ	353 253	Lot 9, Blk 25, Village of Delton, formerly Norris
	HARBERS	Edna S. Helga	Theodore R.	Robert F. Osborne, etux Farmers & Citizens Bank	367987 W.Deed 367990			9:55	AM	353 469 254	Lot 34, Ritz Corner Sub., Vil. of West Baraboo.
	HARDTKE.	Erwin		Sauk_City	Mortgage	Nov.		11,35	AM	208	Village of Prairie du Sac Pt: Lots 9 & 10 Blk l William T.Kelsey's Add to/
The state of the s	HATCH, Estate	and a second of the second box of	Viola	Thomas Irving Hatch	368007 Fin.Jdgmt. 368420	1969 Nov. 1970	25	11:10	AM	353 497	Lots 14 & 15 Blk 1 Friede's Add to City of Reedsburg.
	P HARBERS	Edna S.	Theodore R.	Robert F. Osborne, etux	W. Deed	Jan	5	1:50	PM	118	Pt: Lot 34, Ritz Corner Subdivision, Vil. West /
and the same of the commence with the proof of the commence of	натсн	emite metal ele el como el la la tomponio de	Thomas Irving	Walter K. Luepke, etux	368478	1970 Jan	8 .	8:30	am	354 180	Lots 14 & 15 Blk 1 Friede's Add to City of Reedsburg.
49. miller et de transcon i en sel como como la julia com describir de compresa i establishes de la como como co	HARTJE	Emma	Norman	Universal Textiles Corp.	L.Cont.	T I	13	8:30	AM	216	N's NWa Sec. 5, T13N, R3E; subject to Easement.—Sauk Part S's SWa Sec. 32, T14N, R3E; Juneau County
*	HAMBURG, Etal	Emeline		Richard D. Endicott, etux	368939 W.Deed	) [	25	8:30	.AM	354	Village of La Valle Lot 4 & Pt Lot 5 & N Lots 10 & 11 Blk 7 Orig Plat
·	HAWKINS	F (1) (1) (2) (3) (4) (4) (4) (4) (4) (4) (4) (4) (4) (4	Velna E.	Village of Ironton	368982 W.Deed	1970 Mar.	2 .	8:30	AM		E 20 ft N 60 ft.Lot 8,Blk 4,Orig.Plat,Vil.of Ironton
	HAUGNER	C. A.	T	Urban Cleigh Richgels, etc			10	8:30	AM	255 219	Volume 220 of Mortgages on page 559.
	HASHEIDER			Howard C. <sup>H</sup> asheider, etux	369280 W.Deed	1970 Mar.	19	10:00	AM		Pt:NE3 Frac NW3 4-9-5;Pt: SE3 Frac NW3 4-9-5;Pt: NE3 SW3 4-9-5; NW3Fract NE3 5-9-5;etc.
	HASHEIDER	Cora E. Howard ,C.		The Federal Land Bank of Saint Paul	369281 Mortgage	1970 Maro 1970	19	10:00	AM	255 _ 277	Pt: NE' SWA; Pt: E NWA; Sec. 4, Pt: SWANE'; NWA NE' Pt: SWANE' Sec. 32, TION, REE Lots 5 to 16 inclusive, Block 14, Village of
and the same of th	HARDING	K. Parry		Rolf Smerling, etal	W.Deed	Mar.	27	11:00	AM		Lots 5 to 16 inclusive, Block 14, Village of Lake Delton.
	HARTJE .	Edith R.	Virgil P.	State Bank of Cazenovia	369811 Mtg•	• - 1	24	8:30	AM	255 562	Part NW SW Pt NW NW & SW NW Sec. 36-13-3;
4.9-4.0-4.0-4.0-4.0-4.0-4.0-4.0-4.0-4.0-4.0	HASHE IDER		Lucy Merle	General Telephone Company of Wisconsin	370073 Easement		13	8: 30	AM		Pt: Sec.5, T9N R6E, town of Prairie du Sac.
	IARBACH, Etal	Barbara	Willard .	General Telephone Company of Wisconsin	370276 Easement	. • 1	26	8:30	AM		Pt: N N N N R R Pt: NW N E 2 2-8-3, town of Spring Green
	HART	<b></b>	Mary Mabel	John J. Lathrop, etux	370689 W.Deed	1970 June	25	.8:30	AM	357 69	Pt: Lots 1 & 2, Blk 1, Dwinnell's Add to Reedsburg
	HARBACH, Etal		Lawrence	Fred Peck, etal	370754 Q.C.Deed	1970 June	30	11:30	AM		SE NE Sec. 29, T9N R3E.
	HARPOLD	Ella J.	Marlene A.	Alan T. Lien, etux	370787 L. Cont.		2 _8	8. <b>:</b> 30. A	М	357 129	Lot 4 and the East 48! of Lot 5, Simon's Addition to the Village of Prairie du Sac.
	HASER		Robert E.	Robert T. Lynch, etux	370978 W.Deed		7/1	1:25	PM	357 309	Lot 1 Blk 9 Case's Sub to City of Baraboo.
and the second s	HARDING, Etal	K. Parry	· · · · · · · · · · · · · · · · · · ·	The First National Bank & Trust Company of Baraboo,	371202 Mortgage		29	2:05	РМ		Pt: SE4 NW4 Sec. 16, Tl3N, R6E.
	HASLOW	Harold		Alan Luther, etal	371220 Satn.	1970 July	31	11:1	5 A	257 M 1	Volume 241 of Mortgages on page 554.
	HARDING	Carolyn M.	Millard Jr.	James L. Bothell, etux	371252 Satn.	1970 Aug.	3	3:05	M	257 18	Volume 243 of Mortgages on page 495 Was NW4 NE4 Sec. 9; Pt: SW4NE4 Sec. 9; Wase4NW4 Sec.
	HAUSLADEN	George		Vincent Kraemer, etux	371437 W. Deed 371605	1970 Aug. 1970	12	1:15	Pl	358. 13 358.	10; Walkaswa Sec. 10 with exceptions, etc.
	HAEFER	Josephine	Leda	Charles I. Geffert, etux	Easement	Aug. 1970	25	8:30	AM	11.1 358	Pt: SW/SELSec. 9, Tl2N R5E Town of Excelsior.
	HARTJE	Kenneth	T	Charles J. Gasser, etux United States of America	W. Deed 372067	Sept. 1970	10	11:25	AM	n	ot 5 Goldfinch Addition to Lake Redstone Sub.
	HAWKINS		Mary J. Ronald G.	Farmers Home Administrat			23	11:2	A C		Lot 4 of Certified Survey 61. Undivided 1/3 int. in and to: State NW SE 4; State
where we see the second contract to the second contract to	НАИКОМ	Allan S.	Wilma A.	Willard A. Schenkat, etal	W. Deed	Sept.	25	1:55	PM	533 XXX	SE 4; SE 4 NW 4 all Sec. 25, Tlln, R5E.
10 March 1770 11 March 1880 18 March 1880 18 March 1880 18 March 1880 1880 1880 1880 1880 1880 1880 188	RAERER	XXXX		nakezaka anakere, Nakezaka anakere,	XXXXXXXXX.	XXXXX XXXXX	XE8X	QXXXX	XXXX II		REXWEXXERXED .
	MXXXXXXXXXXXXXXXXXXX	XXXXXXXXXXXXX	Kwakk.	ANE.	XXXXXXXXXXXXXXXXXXXXXXXXXXXXXXXXXXXXXX	XXXXXX XXXXX XXXX		8xx8	K <b>MA</b> X	XXXXX	Prxxxxxxxxxxxxxxxxxxxxxxxxxxxxxxxxxxxx
and the second s	XIXXIXXIXX	XXXXXXXXXXXXXXXXXXXXXXXXXXXXXXXXXXXXXX	. ,	XXXXXXXXXXXXXXXXXXXXXXXXXXXXXXXXXXXXXX	372907	1970	1	XXXXX	CXXX		XXXXXXXXXXXXXXXXXXXXXXXXXXXXXXXXXXXXXX
	HART	Helen G.	Warren C.	Charles <sup>F</sup> . Wilhelm, etux The Federal Land Bank	W.Deed 372938	Nov. 1970	24	10:45	MA		Lot 5, Blk 3 Cumming's Add Vil. of Prairie du Sac NEANEA, Pt: NWANEA NEANWA lying N & E Baraboo River
	HARMAN		Paul W.	of Saint Paul	Mortgage 373011	Nov. 1970	25	2:40	РМ	461 359_	Sec.6,TllN R6E.Pt: S Sec.31, Tl2N R6E.
	HAUSSEN, Estate	Edward A.		Emily Bertha Haussen	Jdgmt.S.Set. 373107	Dec.	1	2:00	РМ	501 359	Pt:NE SW4 Sec. 23, T12N GE.
	HARI, Estate	Helen M. Ellen		John H. Hari, etal Baraboo Federal Savings	Final Jdgmt		8	2:35	PM		Pt: St Frac 1, Pt: Nt Frac 2 all Sec.36, TION R6E.
	HAUŒ	James		and Loan Association	Mortgage 373361	Dec. 1970	.23	2:00	PM	721	Pt: Who NW & Sec. 20, Tl2N, R7E. Lots 7 & 8 Block 4, w/exceptions Vil. of West.
· · · · · · · · · · · · · · · · · · ·	HAWKINS	,	Rose M.	The Reedsburg Bank Reedsburg	Mortgage 373491	Dec. 1971		4:20	PM		araboo for Lyons; Lots 9 & 10 Blk 4 w/exceptions
. The state of the	HARTMANN	Gordon L.	Mary Ann	Farmers & Merchants Bank	Mortgage 373510		12	8:30	A1	140 360	Pt: NE SW Sec. 16, T12N R6E Town of Delton
	HARTIAN	Florence J. George A.,		erkholtz Drilling Company,	Inc. Q.C.Dee 373550	d Jan.	_13	_8 <b>:</b> 30	_A	133	Pt: NW-SE' Sec. 16, T13N, R6E. Pt: Lots 9 and 10 said Block 4, Village of
	HAWKINS .	Gertrude	Rose M.	The Reedsburg Bank	Mortgage 373661	Jan. 1971		11:50		180 360	West Baraboo, formerly known as Lyons, etc.  SW SW Sec. 15, TION, RhE & SE Sec. 16, TION, RhE. Pt: SE SE Sec. 16, TION, RhE.
	HAUSNER .	Adam M.	. Net videoles videos video en aldeda didinas presidendamenten en est	Leon J, Hausner	L. Contra	ct Jar 1971		· · · · · ]	PM	236 259	RLE. Pt: SE Sec. 16, TION, RLE.
	HAUDER, by Conserva	tor Anna .		Marion E. Pfaff, etux	Satn.			9:55	AM	516	Volume 223 of Mortgages on page 216.
		5 .					!		11		

LOCATE NAME BY REFERENCE TO KEYTABLE IN FRONT OF THIS SECTION.

	( 4-0 )	- LOCATE NAME BY	REFERENCE TO KEYT	ABLE IN FRONT OF THIS SECTION.							N. A. MULED CO. MUMAURER V. COTET
	FAULTLESS RECORD INDEX G	RANTOR		GRANTEE	I. NO. OF INSTRUMENT .	DATE	OF R	ECEPTIO	N	1. BOOK	DESCRIPTION OF LANDS
	SURNAME	GIVEN NAMES A TO K	GIVEN NAMES L TO Z	GRANTEE	2. KIND OF INSTRUMENT	MONTH	DAY	HOUR	PART OF DAY	2. PAGE	BESCHII HON G. ZANGS
. ===					374051	1971				_360	Second Mortgage of Howard Hasheider, etal, Vol.
	HASHEIDER, Estate	Herbert	Margaret	Cora E. Hasheider	Fin.Jdgmt. 374064	Mar. 1971		11:00		360	232 of Mortgages on page 230. Star SW4 Sec. 3; Nta NW4 NE4; Star NE4 & SE4 NW4
-	HAUSER, Trustees		Ralph F.	Geraldine L. Erickson	Q.C.Deed 374203	Mar. 1971		8:30	AM	569 259	Sec. 10, all Tl3N, R5E.  Pt: NW4 SW4 Sec. 20, Tl3N, R6E, lying North of
	HAWES .	Barbara S	<b>\$.</b>	The Reedsburg bank	Mortgage	Mar.	17	8:30	AM	696	Hwy. & W-s NW-a except 30 acres Sec. 20, Tl3N, R6E.
	HAWKINS		Rose	Mortgage Associates, Inc.	374243 Mortgage	1971 Mar.	19	3:15	PM	259 723	Lot 7 & 8, Blk 4, except N 1 rod Village of West_ Baraboo formerly Lyons.
	HARBACH, Etal		Rose Mabel V. Lawrence	River Valley Farms, Inc.	374327 Assign.L.C.	1971				360 727	
		<del>}</del>	Mabel V.		374328	1971				360	
	HARBACH, Etal	· · · · · ·	Lawrence	River Valley Tarms, Inc.	Assign.L.C. 374620	Mar. 1971	29	8:00	M	.260	Volume 351 of Deeds on page 603.
	HAWKINS .	Audrey	Tuest	The Baraboo NationalBank	Mortgage 374703	Apr. 1971	19	1:25	РМ	267 260	Pt: NE NW Sec. 1, Till R6E
	HASHEIDER		Lucy Merle	Farmers & Citizens Bank	Mortgage	Apr.	21	1:05	PM		Pt: SE4 SE4 Sec. 5, T9N, R6E.
	HARTMANN	Forrest D.		Norma Wilcox, etal	_374806 Affidavit	1971 Apr.	-28	9:15	AM	-361 350	Lot 12, Blk 2, Cumming's Add Vil. of Prairie du Sac.
	HASKINS, Incomp. by	Flossie Gen. Gdn.		Harry Hoskins	375005 G <b>dn.</b> Deed	1971 May	10	9:30	AM	361	Lot 14, 15, and 16, Block 11, Original Plat Village of Rock Springs.
	HAUGE	Ellen James		Harold J. Gavin, etal	375033 W. Deed	1971 May		11:55		361	Pt: W1 NW4 Sec. 20, Tl2N, R7E
•	· · · · · · · · · · · · · · · · · · ·		1	State of Wisconsin Departme	nt 375147_	1971				361	
	HATZ	. Iva E.	Obert J. Minnie A.	Natural Resources	Option 375330	May 1971		2:40	1 1	362	Land in Sec. 13, See Record.
	HASKINS		Roy	Arlene Mary Snyder, etal	375330 W.Deed	1971 May	28	2:50	PM		Lot 10 Blk 7 Village of West Baraboo formerly Lyons.
	HARDTKE	Helga Erwin		Farmers & Citizens Bank	375522 Mortgage	1971 June	8.	1:30	РМ	261 199	Pt: Lots 9 & 10 Block 1, William T. Kelsey's Addition/
	HATCH		Wilbur "Chub"	Bank of Spring Green	375643	1971			1 1	_362	Volume 337 of Deeds on page 696
					376316	1971		•		363	Pt: NE% SE% Sec.26-12-6
:	HASELTINE, Estate		Weston L.	Alice S. Haseltine State of Wisconsin	Abridement	July 1971	19	2:35	P	1 132 363	Lot 6 Blk 21 City of Baraboo, formerly Adams.
	HATZ	Iva E.	Obert J.	Dept. of Natural Resources		Júly 1971	22	2:50	PM	~/~	Pt. SWANEA, Sec.13 & pt. SEANEA, Sec.13, Tlln, R6E.
ř.	HARDY	Edith A	. •	Virgil C. Parsons, etal	376459 W.Deed	July	26	2:45	PM	363	Lot 11 Blk 24 City of Baraboo formerly Adams.
	HASKING, Etal	Flossie		Harry L. Haskins, etux	376460 W.Deed	1971 July	26	2:55	PM	363 242	Lots 14,15, & 16 Blk 11 Village of Rock Springs, formerly Ableman
	. HASKINS, Etal	Harry L.	Mildred .	Harry L. Haskins, etux	376460 W.Deed	1971	26	2:55	PM	363 21,2	Lots 14.15 & 16. Blk 11 Village of Rock Springs, formerly Ableman.
***				United States of America	376683	197	1			262	Lot 8, Block 1, Junge's Rodneydale Subdivision,
ı .	HATCHER	Frank	Violet C.	Farmers Home Administration Branigar Lake Properties	Mortgage 376686	Aug.		1:55	P	. 371 262	Village of Sauk City.
	HASELTINE	James E.		of Wisconsin, Inc.	Mortgage 376710	Aug. 1971	1 1	8:00	AM		Lot 29 Dutch Hollow Add Branigar's Dutch Hollow Lake Sub.
	HARI	John H.	Iillian M.	Lonny D. Lauver, etux	W.Deed	Aug.	9	3:00	PM	428	
	HARTJE	Josephine M.		Kenneth L. Hartje	376785 Q.C.Deed	1971 Aug.	12	9:45	AM	363 476	Pt: SE Sec. 11, T13N R3E.  Lot 1 Goldfinch Add Lake Redstone Sub.
	HARTJE	Kenneth L.		Josephine M. Hartje	376786 O.C.Deed	1971 Aug				363	Lot 2 Goldfinch Add Lake Redstone Sub.
-					377030	1971				262	of Baraboo.
	HARDING	Bernard E.	Mary K.	The Baraboo National Bank	377307	Aug. 1971				36Ц	Pt: Lots 5 & 6 Blk. 2, Mrs. V. Wheeler's Add. City / of Plats P. 35.
	HARDYNS, Etal	David G.		Myron D. Steinberg, etal	Res. Cov. 377516	Sept.	10	8:15	AM	155 364	Restrictive Covenants on Beau Riverain North-Vol. 111/
i a de	HAWKINS		Marjorie G.	Richard G. Jackson, etux	W.Deed	Sept	21	4:10	PM	314	Lot 9 Blk 8 City of Baraboo, formerly Adams w/except.
	HARTMANN	Gordon	Mary Ann	Paul Sprecher, etux	W.Deed	1971 Oct.	4	1:25	PM	364 527 364	NEW NEW Sec.4; NW NW Sec.3, T9N R5E; SEW SEW 33-10-5 EN NW NEW Sec.4, T9N R5E. Pt: Lots 1, 2, 10, 11 af Block 9, Mott's First
**** ****	HARDIN	Evelyn S. Arlet A.		Ronald W. Bentley, etux	377771 W. Deed	1971 Oct.		8:30	Am		Pt: Lots 1, 2, 10, 11 af Block 9, Mott's First Addition to City of Reedsburg.
			Lillian J.	United States of America Farmers Home Administration	37.7823	1971	4	2:30	ъм	263 537	Lot 2, Block 41, City of Baraboo form. Adams.
7.6	HAUSE				377922	1971				364	N 111 feet of Lot 12, Block 3, W. H. Jacob's Subdivision
. j.	HARDING	<b>Carolyn</b> Jeanne Elizab		H. Edward Powell, etux,	W. Deed 378172	0ct. 1971	1 1	4:00	P	1 679 264	City of Baraboo.
	1' '	Dale Stanley	Susan I.	Farmers & Citizens Bank Branigar Lake Properties	Mortgage 378285	0ct. 1971		10:4	\$ A		Lots 3 & 4 Blk 4 W.H.Jacobs Sub Vil of Prairie du Sac. Lot 454 Summit Addition of Branigar's Dutch
	HARA CZ	·	Michael F.	of Wisconsin, Inc.	Mortgage	Nov.	1	9:00	AM	.98	Hollow Lake Sub.
, ,	HARDY, Estate		Richard D.	Bonnie J. Hardy	378336 Order Sum Se	1971 t Nov	2	10:3	A14		No Lot 2 Blk 21 except 31 ft off E side Blk 21 City Reedsburg.
				•	378420	1971				365	
,	HAYNES	and a second section of the second section of the second section secti	William C.	Yvonne C. Haynes	Q.C.Deed	Nov.	2.	0:30	MM	399 346x9x	Lct 5 Certified Survey No. 49, etc.
	HWXXXXX	XXXXXXXXXXXXXXXXXXXXXXXXXXXXXXXXXXXXXX			XXXXXXXXXXXXX	XXXXXXX	x <del>e</del> xx	X8XX3XXX	XXXX	xxixexx .	AXXXXXXXXXXXXXXXXXXXXXXXXXXXXXXXXXXXXX
) 1,	HARALSON .	Howard L.		Bank of Spring Green	378514 Mortgage	1971 Nov.	10	8:30	AM	26h 236	Lot 1 Plat of Monument Plantation, Tn of Spring Green.
<i>ii</i> .	HASHEIDER	Cora E. Howard C.	Shirley E.	The Federal Land Bank of Saint Paul	378542 Reamortizat Agreement	ion Nov	.10	2:20	PM	266 266	Volume 255 of Mortgages on page 277.
8	. HAWKINS		Rose M.	Mortgage Associates	.378551 Mortgage	1971		8:30	1 1	264	formerly known as Lyons. Lot 7 & 8 Blk 4 except N 1 rod Village of West Baraboo/
	.'	<b>.</b>		State of Wisconsin, Depart	378642	1971				365	
	· • •		Margaret A.	ment of Transportation . United States of America	Access Cov. 378688	Nov. 1971		1:40		264	Pt: Swissel Nwis Seisec. 18, T8N RLE
33) 8	HARPER	George W.	Shirley A.	Farmers Home Administration	n Mortgage 378757	Nov. 1971	18	11:10	AM	374 264	Lot 14, First Add. Regenberg Sub., Vil. Prairie du Sac.
	HARDYNS, Etal	David G.	Margaret /	Bank of Spring Green	Nortgage	Nov.	23	8:30		цин	Pt: Lots 2 & 3 Blk. 1, Vil. Spring Green.
	HARDY, Estate		Richard D.	Bonnie J. Hardy	378776 mend.Order um.Settleme	1971 Nov	24	11:50	AM	365 713	N <sub>2</sub> Lot 2 Blk 21 except 31 ft off E side.City of Reedsburg etc
3	HATZ	Iva E.	·	Paul G.Heimlich, etux.	378900 Satn	1971 Dec.		8:55	1 1	. 26h. I	Volume 200 of Mortgages on page 620.
$U_{\chi_0}$	ната	Iva E.		State of Wisconsin-Department of Natural Resources	378931 W. Deed	1971			1 1	366	Land in sec. 13, TllN, R6E - See Record.
	hawk Ins	∓ AG 13.0 " "	Rose M	National Bank of 🚨	379119		74	1.400	DW	132 265	Lot 7 & 8 Block 4, w/except, Vil. West Baraboo
	AACTANITY THE TANK		MOSE II	Melbourne & Trust Company	Mortgage	Dec.	TO	4:00	LM	ΤΛ	form. Lyons, etc.

()<sub>i=E</sub>

	FAULTLESS RECORD INDEX	E NAME BY REFEREN	CE TO KEYTABLE IN F	RONT OF THIS SECTION.							H. C. MILLER CO., MILWAUKEE Y-88757
	G	RANTOR		00447	I. NO. OF INSTRUMENT	DATE	OF R	ECEPTION	1	1. BOOK	DESCRIPTION OF LANDS
	SURNAME	GIVEN NAMES A TO K	GIVEN NAMES L TO Z	GRANTEE	2. KIND OF INSTRUMENT	монтн	DAY	HOUR	PART OF DAY	2. PAGE	DESCRIPTION OF LANDS
		Joyce I.		Wisconsin Assembly of	2707.00	2.027				266	
	HARTZELL	Donald L.		the Church of God .	379198 W.Deed	1971 D <sub>ec</sub> .	2 3	2:45	PM	366 332	Pt: NE SE NW SE Sec.6, TllN R5E Tn of Freedom.
		Kathryn A.		Wisconsin Power	379288	1972				366_	Lot 1, 2, h, 11, 12, & 13 in the Plat of Monument
, the same of the	HARALSON, Etal	Howard L. Clara R.		and Light Company Baraboo Federal Savings	Easement 379358	Jan. 1972	3.	8:30	AM	419 265	Plantation Town of Spring Green.
'	HARMEL	Clarence E.		and Loan Association	Mortgage	Jan.	6	10:45	AM	***************************************	Pt: NW Sw Sec. 36, Tl2N R6E
				Inited States of America	48063	1972		1		FILED	Crops, livestock, supplies, farm products, etc. on
e e e	HASHEIDER	Gene M.		Farmers Home Administration		Feb. 1972	1	2:35	PM		Pt: SW4 NW4 Sec. 21, SEANE4 Sec. 20, Pt: NE4 NE4 20-9- etc
	HARPER			United States of America Farmers Home, Administration	_379837 		11	11:35	AM	265 569	Lot 15 First Add Regenberg Sub. Village of Pr.du Sac.
	1				37.9927	1972				265	NAMES OF TAXABLE PARTY OF THE P
er ten al-homelakondessa aansalan taan alam a as a ayaasin ii ten	HARDYNS, ETAL	David G.	Margaret A.	Bank of Spring Green	Mortgage 379971	Feb. 1972	18.	8:30	AM	629 367	Lot 4, Beau Riverain North Sub. Tn. Spring Green. 45 ft Lot 7 Blk 5; E 7 ft of Lot 8 Blk 5, Orig.
	HATCHER, Etal		Lillian	Charlotte Steinmetz	W.Deed		23	10:50	AM		Plat Village of LaValle/
	III DD THE	Judy K.		Baraboo Federal Savings	379975_	1972			- 1	265	Pt. Val. Ord. Ord. O. Of Prov. D. O.
T MARKET OF THE STANDARD OF THE STANDARD STREET, THE STANDARD STREET, THE STANDARD STREET, STANDARD STREET, STANDARD STREET, STANDARD STREET, STANDARD STREET, STANDARD STREET, STANDARD STREET, STANDARD STREET, STANDARD STREET, STANDARD STREET, STANDARD STANDARD STREET, STANDARD STREET, STANDARD STREET, STANDARD STANDARD STREET, STANDARD STANDA	HARDING	Donald E.		and Loan Association	Mortgage 380266	Feb. 1972	23	11:25	AM	266	Pt: NEA SW4 MW4 SW4 Sec.35, Tl2N R6E City Baraboo.
the state of the s	HARMON	Barbara	Richard	Miles Homes, Inc. State of Wisconsin(Depart-	Mortgage	Mar.	.20	8:30	.AM	155	Pt: SEANE Sec. 25, T12N R5E Town of Excelsion Sec. 18
In .	HAUGAARD		Mary K. Robert E.	state of Wisconsin(Depart- ment of Natural Resources)	380504 Option	1972	7	8:30	ΔМ		Fractional Lot 2/T8N R3E.
	: •	•		MONTO DI MACHILLI MODOLI OCSO	380718	1972	•	0.70		368	Pt: Lots 5 & 6 Blk 2 Mrs.V. Wheeler's Add CityBarapoo
Militar taken kir yan ila akir ya neg 11 ili sele kanga ilan akinga kang aki ya yang dakah take	HARDING		Mary K.	Bernard Harding	Q.C.Deed		.20	9:10	M.	140	Lot 13,Blk 16,Moore & Drown's Add City Baraboo w/exc.
	HARMON ,		Ruby Mason	Howard Harmon	380836 W. Deed	1972 Apr.	26	2:25 F	м	368_ 232	N₂ Lot 9, Blk. 13, Village of Lyons.
					380841	1972	?		- 1	368	•
THE THE PARTY OF THE THE PARTY OF THE PARTY	HART			Matthew Hart, etux General Telephone Company	W. Deed 380922	Apr.   1972	2 (	9:30	MA	368	Pt: SEANE Sec. 14, Tiln, RoE, Town Baraboo
an emperaturally born and the part to be seen about the comparison of the comparison	HARBACH		Laurence		Easement	May	2	8:30	AM		Pt: SW4 SW4Sec. 35 T9N R3E
	HART	Bruce		Claude M. Box, etux	380970	1972		9.30	436	_368_	Dt. Mil con Sec. OR MITH POR
		Joyce I.		General Telephone Company	Land Cont. 381105	May 1972		8:30	AM	323 368	Pt: NW cor Sec. 28, TllN R3E.
the Committee of page of the first of the foreign address and the control of the first and the control of the c	HARTZELL	Donald L.			Easement	May	9	.8:30	AM	417	Pt: N SE Sec.6, TIIN R5E
	HARTJE		Thelma Marvin	William Krueger, etux	381540 W.Deed	1972 May	26	1:45	РΜ	368 709	Pt: SE NW Sec. 22, T13N R3E Town of LaValle
A CONTRACT OF A SECURITION OF THE PERSON OF		Florence M.		Richland Center Federal	381765	1972			- 1	267	Parcel_33 Cert. Survey recorded in Volume 1, Page
err mag manager og dag, rystrodister i rollder flyskelder og unbander i er sjolde de det de note til sydkelen	HARVESTINE .	John W.		Savings and Loan Association	n Mortgage	June	7	8:00	AM		24 being Pt: SW 7-8-3)
	HARDING	Caroline	Millard Jr.	Lowell C. Haugen, etux	382047 W.Deed	1972 June	19	4:00	РM	369 - 286	Lot 5, Blk 19, Peck's Add City of Baraboo
· · · · · · · · · · · · · · · · · · ·			Shirley	Baraboo Federal Savings	382048	1972	1			268	A STATE OF THE PROPERTY OF THE
	HAUGEN		Lowell C.	and Loan Association	Mortgage	June 1972	19	71:00	PM	70 369	ot 5, Blk 19, Peck's Add City of Baraboo
	HASHEIDER	Elizabeth		Lois Hasheider	Q.C.Deed		14	8:30	AM		Pt: SE SW Sec. 8, T9N R5.
,	HARTMANN	ona Jean		Bank of Prairie du Sac	382831 Mortgage	1971	2	3:25	- 1	268	Lot 8 and S 40 ft Lot 9, Block 14, Original Plat Village of Prairie du Sac.
		Clifford W.		Rock Springs & Loganville	3828և1	1972 July			1	370	,
and the second s	HAUGH, Etal	Fred	- · · · · ·	Consolidated Co-op	W. Deed	1 1		8:00	AM	1	Pt: NW Sec. 33, T12N, R5E.
· .	HATCH		Wilbur B.	William Rieman, etal	382902 Assign.L.C.	1972 Ju <b>ly</b>	27	8:30	AM	_370  124	Volume 337 of Deeds on page 696.
		Ellen		Baraboo Federal Savings	383028	1972	- 1			269	
	HAUGE	James	Mary K.	and Loan Association State of "isconsin(Departm	Mortgage			11:55	AM		No Nw Sec. 20, Tl2N R7E w/ exceptions
the manage was to the part of the desired from the second department on the first department of	HAUGAARD, Etal	and the second of the second o		of Natural Resources)	W. Deed	1972 Aug.	14	11:50	) A	370 1_360	Fractional Lot 2, Sec. 18, T8N, R3E.
	TIA PRACON	:	Nancy L:		383441	1972	- 0			269	Pt. SWaNES. Sec. 2. TION. R7E. Village of Merrimack
a - manage applicate at the first and the section of the section of the section of a few and the section of the	HARMON	· · · · · · · · · · · · · · · · · · ·	Roger J. Thelma	The Paraboo National Bank Commodity Credit Corporati	Mortgage on 52474	1972	TO.	3:30	PM.		pt.SEWE4, Sec. 2, TION, R7E, Vil. Merrimac Moutlot 8 Harvestor Silo, auger, side? Lisses Plat, Vil. Merrimac etc. SE4 SW4 Sec. 33, T13N R3E, etc.
As a superior of the state of t	HARTJE		Marvin	Sauk County ASCS Office	Fin.Stmt. 383579	Aug.	25	10:55	MA	FILED	etc. SE' SW Sec. 33, T13N R3E, etc.
	HART	Donald W.	Ursula M.	Donald E. Percy, etux	W. Deed	1972 Aug.	25	2:05	PM	370 . 573	Lot 18, Oriole Addition to Lake Redstone, etc.
	HART	Jane	Robert H.	Montana Associatos Tro	<b>3</b> 83 <b>589</b>	1972	00	9.20		370 578	Lot 8 & S 2/5 Lot 9 Blk 4.
	115164	Jane .	Marilyn J.	Mortgage Associates, Inc. Branigar Lake Properties	Assign.L.C. 383907	1972	20	0630	MM	. 570 270	Volume 352 of Deeds on page 441  Lot 358 Sioux Trails Add Branigar's Dutch Hollow
CANADA SAN SAN SAN SAN SAN SAN SAN	HARTERT		Norman L.	of Wisconsin, Inc.	Mortgage	Sept	8.	10:40	MAC	_ 102	Lake Sub.
	HATZ,Etal		Robert	Commodity Credit Corporati Sauk County ASCS Office	on 52050 Fin. St.	1972 Sept.	12	1:25	PM	FIED	One Propane Portable Dryer, etc. Security Interest
· · · · · · · · · · · · · · · · · ·		Erma		Spring Green American Legi	n 384121	1972				. 371	
and the second s	HASLOW	Harold		Post #253, Inc.	W.Deed	Sept.	18	1:20	AM	182	Lot 10 Blk 11 Orig Plat Village of Spring Green
and the same of th	HART	Bruce		Claude M. Box, etux	384329— W•Deed		27	11:00	AM	37 <b>1</b> 346	Land in Sec.28, TllN R3E all Town of Washington
	HAUGH	Elizabeth A.		Donald F. Carrig, etux	384657_	1972				371	France at the control of the control
		ne ne		Dougla - CallEs Conv.	W.Deed 381788	0ct. 1972		0.110	WIAT	371	Lot 2 Blk 5 Mott's First Add City of Reedsburg.
و المعالم المع	HARDING	Bernard	• .	Millard Harding Jr. etux	Q.C.Deed	Oct.		11:25	AM	617	Pt: Lot 13 Blk 16, Moore and Drown's Add City Baraboo
	HAWES	Barbara S.		Peter Fiedorczyk, etux	384915 W. Deed	1972 Oct.	19	10:40	ΛM	37 <b>1</b> 717	N≥ Lots 4 & 5 Blk 7 Original Plat City of Reedsburg
					385067_	1972				271	Lot 13, Blk 16 Moore & Drown's Add. City Baraboo
	HARDING	Carolyn M.	Millard Jr	The Reedsburg Bank	Mortgage385144		1 ° 1	10:25	AM	305 271	w/except. Pt: SE4NE4 Sec. 32, Tl2N, R6E,
· <u>-</u>	HASLER, Etal	James B.		Farmers & Merchants Bank	Mortgage	I	30	11:20	AM		Pt: NWAWA Sec. 10, Tl2N, RAE.
•	HASKINS	Andrew P.	Sandra R.	The Baraboo National Bank	385798	1972	, $ $	8:55		271	Pt: SE NE Sec. 35, Tl2N R6E
			Rose R.	Branigar Lake Properties	385254	Nov. 1972		לליט	API		Lot 409 Summit Add Branigar's Dutch Hollow Lake
	HARACZ		Theodore M.	of Wisconsin, Inc.	Mortgage	Nov.	3	10:74	AM		Sub. Lot D First Add Ritz Corners Sub. Village of West Bara
	HASKINS	Jack E.		Jack E. Haskins	385280 Affidavit	1972 Nov.		3:25	$ _{PM} $	. 183	t:SENE Sec. 34, Tl2N R6E
		Carol J.			_385281	1972				372	t: SELNE' Sec. 34, Tl2N R6E described as Lot D First
and the second of the second o	HASKINS	Jack E. Helga		Lester Thomas, etal	W.Deed 385522	Nov. 1972	.3.	3:25	PM		Add Ritz Corners Sub. Village of West Baraboo S. 35 ft Lot 10; N.41 ft 5 in. Lot 9 Blk 1, William
* *** *** *** *** *** *** *** *** ***	HARDTKE	Erwin		James F. Kirch, etux	W. Deed	Nov.		10:00	AM.	330	T. Kelsey's Add. to Village of Prairie du Sac.
	HASHEIDER	Mrs. Cora E.		Howard C Usahatdan star	385699	1972 Nov.				272 M 125	Volume 232 of Mortgages on page 230.
				Howard C. Hasheider, etu The Mutual Life Insurance	385700	1972				272	Swaswa; Seaswa; Neasea; Seasea Sec. 32; Swaswa Sec. 38
The state of the s	HASHEIDER .	_Howard C	Shirley	Company of New York	Mortgage	Nov.	24	_11:U	5 A	1 126	w/except all TlON, R5E, etc.
	HASHEIDER		,	Sauk City Farmers & Citizens Bank,	385733 Mortgage	1972 Nov.	27	10:10	AM	157	Pt: SE% SE% Sec.5, T9N R6E Lot 9 Blk 2 Junge's Rodneydale Sub Wilson Care
			,		-6-60		- '				Lot 9 Blk 2 Junge's Rodneydale Sub. Vil-Sauk City (Being Pt: SE SW Sec. 1-9-6)

LOCATE NAME BY REFERENCE TO KEYTABLE IN FRONT OF THIS SECTION.

4-F

GRANTOR воок NO. OF INSTRUMENT DESCRIPTION OF LANDS GRANTEE KIND OF INSTRUMEN GIVEN NAMES A TO K HOUR 2. PAGE he Production Credit SW4 SW4; SE4 SW4; NE4SE4; SW4 SE4; SE4SE4 Sec.32; 385800 1972 HASHEIDER Howard ssociation of Baraboo 2:35 PM SW SW Sec. 33 w/except TlON R5E, etc. Shirley Mortgage 29 211 lov. 1974 Baraboo Federal Savings 272 250 385851 1 2:45 PM and Loan Association Mortgage Pt: SEAE Sec. 25, Tl2N, R5E. HARMON Barbara A. Richard E. Dec. 272 SISWIA Sec. 3; NIZWIA; NWIANEIA; SIZNEIA and SEIAWIA Margaret 385977\_ Carol 1972 Mortgage Sec. 10, all T13N, R5E, Ralph F. 7 8:30 AM 333 HAUSER, Etal Christine Hauser Ernest J. Dec. 386115 372 Irma M. 1972 Larry A. Zautke, etux . W.Deed Dec. 13 11:20 AM 732 Lot 6 Blk 3 Orig Plat Village of Sauk City HAUSER Fred 373 95 386246 W. Deed 1972 David R. Gray, etux 8:30 HAYNES Durene Mary K. Dec. Lot 38, Plat of Pineland, North Lake Add., Tn. Spri 386650 273 1973 15 3:50 93 273 PM Donald N. Lamberty, et al Volume 1041 of Mortgages on page 35 - Dane County HAUSLADEN George Satn. Jan. 386840 1973 Baraboo Federal Savings 25 214 Pt: NE SW4 Sec. 27, Tl2N, R6E. HAUSE Richard A. 11:00 Kitty R. and Loan Association Mortgage Jan. 1973 273 State of Wisconsin, De- 386841 1973 partment of Veterans Affairs Mortgage Jan. 386841 25 Pt: NE Swa Sec. 27, Tl2N, R6E, Town of Baraboo. HAUSE Richard A. 11:00 AM Kitty R. 217 Undivided int. in: Pt: SWINE Sec. 2, TION, R7E 387359\_ 28 h1:15 AM 257 Pt: SEANE Sec. 2, TION, R7E, etc. Lot 1 in Goldfinch Addition to Lake Redstone Roger J. Harmon Q.C.Deed Feb. IARMON Nancy L 387440 1973 374 HARTJE 5 10:35 AM Kenneth L. Gordon H. Beer, etux W. Deed Subdivision. Mar. Parcel 33 of Cert. Survey recorded in Vol. 1, page Richland Center Federal 387888 1973 Florence M. HARVESTINE John W. 218 Mar. 30 9:35 AM 24. Pt. Swa, Sec. 7, T8N, R3E. Savings & Loan Assin. Mortgage Lillian V. State of Wisconsin Depart 374 625 387904 1973 HATZ 1:30 PM Lyman Mar. 30 NEINE Sec. 31, TllN, R7E, Town Merrimac. ment of Natural Resources Option 388020 1973 374 Lot #28, Unit #2 Lake Delton HAYNES, Estate Stuart P. Villa Haynes Cert, term. Apr.6 8:30 AM 693 388590\_\_\_| Q.C. Deed 375 297 1973 HARMON Howard Ruby Mason(Harmon) 4 3:55 PM Lot 9, Block 13, Village of Lyons. May W 524 ft. Lot 1, Block 1, Clark's First Addition First National Bank and 388648 1973 Madelyn A. Trust Company Burlington HASTINGS 9 8:30 77 to the City of Reedsburg. Wallace J. .E.Sec.Agmt May 388659 1973 Pt: NWANE Sec. 5, T12N, RoE, Town Delton. W. Deed 12:05 PM HARDING 9 348 Millard. r. Audrey Hutchinson May Anchor Savings 388694 1973 275. Carol 108 275 Pt: NWWE Sec. 34, Tl2N, R6E, Vil. West Baraboo HASKINS Jack E. and Loan Association May 11 9:50 AM Mortgage 388784 Satn. 1973 May Deanna David Caflisch, etal 8:30 AM Volume 260 of Mortgages on page 63. 173 HASEIWANDER Frank H., Jr. 388798 1973 9:55 AM Lot 11, Blk. 11, Moore & Drown's Add. City Baraboo W. Deed 464 HAWKINS Ella C. George A. Greenwood, etux May 388855 W. Deed 1973 18 8:30 AM HARTJE Edith R Virgil P. May Pt: NW SW Sec. 36, Tl3N, R3E Gregory J. Lehn, etux 58393 Mabel Production Credit Assoc. of All crops of potatoes, snap beans, & corn, etc. Ez, NE, NE, 1973 FILED Baraboo, Richland Center, Wis. Fin. St. Production Credit Assoc. of 58394 Sec. 30, T9N, R3E, Ez, SE4, Sec. 30, T9N, R3E, etc. See record. HARBACH, Etal 30 1:40 PM Lawrence May All crops of potatoes, snap beans, & corn.etc. Ez, NEz, NEz, Sec. 30, T9N, R3E, etc. See record Pt: NWawa Sec. 10, T12N, R4E; being Pt: Outlot 58394 1973 May Mabel FILED Blackhawk, Freeport, Illinois Fin. St. PM 30 1:40 HARBACH, Etal Lawrence 389210 1973 Elizabeth A 94 Assessor's Plat City Reedsburg. HASLER Farmers & Merchants Bank 6 10:05 AM 539 Mortgage. James B. June 276 145 Alice S. 389707\_ June 29 8:30 AM William Osborn Hart, etal HASELTINE, Est. by Per.Rep. Volume 249 of Mortgages on page 37. Pt: NE SE Sec. 26-12-6. Lot 6, Block 21, City Baraboo 389718 1973 HASELTINE, Estate Ruth H. Hart June 29 2:05 339 Alice S Fin.Jdgmt. form Adams 376 399 376 451 Darlene Dermott 1973 July 5 389828 HARTWIG 2:35 PM Pt: SE'SE' Sec. 17, TllN, R7E. Lot 17, Block 3, Stanley's Sub. City of Baraboo Harry Frederickson, etux Q.C. Deed Mary Lou 389897 19' Orland G. HARWOOD July 11 8:15 AM W. Deed Melvin Bruce Brooks, etux  $w/S^{\frac{1}{2}}$  of vacated alley, etc. 389943 1973 376 4**7**8 HARDING Millard, S Edward Kenneth Harding etux W.Deed July 11 3:05 PM Pt:  $NW_{\mu}^{1}NE_{\mu}^{1}$  sec. 5, Tl2N, R6E, Town Delton. 39090**7** 1973 277 312 12:35 PM Aug. 27 HARTMANN, etal Satn. Volume 257 of Mortgages on page 526. Ferrest D. David W. Putman 377 594 Thelma 391058 1973 W.Deed James F. Jefferies 8:30 HARTJE Pt. Swaswa, Sec. 33, Tl3N, R3E, Town of LaValle. Marvin Imogene 391271 1973 Sept.13 1:30 PM Lot 10, Blk. 2, Moore and Drown's Add. City Baraboo Mortgage Harvey Luebke, etux HASKINS Gerald G. 391567 Pt:  $SE_{\overline{\mu}}^{1}NW_{\overline{\mu}}^{1}$  Sec. 32-9-3.  $SW_{\overline{\mu}}^{1}SW_{\overline{\mu}}^{1}$ ;  $SE_{\overline{\mu}}^{1}SW_{\overline{\mu}}^{1}$ ; and  $SW_{\overline{\mu}}^{1}SE_{\overline{\mu}}^{1}$  Sec. 35, T9N, R3E;  $W_{\overline{2}}^{1}$   $NE_{\overline{\mu}}^{1}$  Sec. 2, T8N, R3E w/except.,etc Lots 9 & 10 Block 1 C. A. Langdon's Add. to Vil/ Sept. 27 8:30 AM River Valley Farms, Inc. W. Deed HARBACH, Etal Lawrence 391738 1973 River Valley Forms, Inc. W. Deed Oct. 8:30 AM 300 Willard Barbara HARBACH 392039 1973 Ord.Sum.Assignet. 378 now City of Baraboo. 9:30 AM HAUGH, Estate Winifred Boycott 23 Eva M. 392086 1973 Oct. 24 Lot 4 & Pt: Lot 5, Simon's Add. Vil. Prairie du Sa HARPOLD Alan T. Lien, etux W. Deed 10:05 AM 562 Ella J. General Telephone Lorene 392213 Easement 63<sup>78</sup> Pt: N<sup>1</sup>/<sub>2</sub>SE<sup>1</sup>/<sub>4</sub>SE<sup>1</sup>/<sub>4</sub>Sec. 19, TION, R6E, Tn. Sumpter.

Lots 13, 14 Peterson Add. Vil. Spring Green; Lot

& Outlot 1 Fairway Sub. Vil. & Tn. Spring Green, etc. 8:30 AM Company of Wisconsin Robert HATZ392285 W.Deed 378 686 Spring Green Area 1973 8:30 Development Corporation AM HARDYNS, Etal Nov. David G. 392751 1973 379 Pt:  $SW_{1}^{1}SE_{1}^{1}$  Sec. 1, T8N, R3E. 1:35 PM 318 Q.C.Deed HARBACH, Etal Dwight L. Marit, etux Nov. 29 Lawrence S. 392819 etux W. Deed 1973 379 Pt:  $VE_{4}^{1}SE_{4}^{1}$  Sec. 26, Tl2N, R6E. Lot 8 Blk 1 Junge's Rodneydale Sub. Vil Sauk City being Pt:  $SE_{4}^{1}SW_{4}^{1}$  Sec. 1-9-6 363 380 3 3:45 PM HART Ruth H. Richard L. Kirkland, Dec. 393241 1971 W. Deed 10:00 35 Jerome F. Jenkins, etuk Jan. HATCHER Frank Violet C. 380 393277 56 Pt: Lot 11 Blk 23 City Baraboo form. Adams Legal Facilities Corporation W. Deed The First National Bank 393328 PM HARTMANN, Etal Forrest D. Jan. 3:40 279 564 Darlene A. 393328 & Trust Company of Baraboo 3:45 HARDING K. Parry Mortgage Jan. Pt:  $SE_{\underline{u}}^{1}NW_{\underline{u}}^{1}$  Sec. 16, T13N, R6E 393525 197 279 Mabel Pt:  $NW_{4}^{1}NE_{4}^{1}$  Sec. 12, T8N, R3E. Bank of Spring Green 9:40 AM 696 Mortgage Jan. 25 HARBACH, Etal Lawrence S. 393684 380 1974 Dedication 8:30 380 280 Pt: NW LNE Sec. 18, T8N, R4E, Vil. Spring Green. Village of Spring Green Feb. AM HARDYNS, Etal David G. 393683 Cons.R.E. Sec. Agmt 19' Lucy E. Pt:  $SE_{4}^{1}SE_{4}^{1}$  Sec. 5, **T**9N, R6E Farmers & Citizens Bank HASHEIDER Merle C. State of Wisconsin Depart-Lots 5 & 6 Blk 2 Lake View Sub. being Pt:  $SE_{4}^{1}NW_{4}^{1}$ 380 549 393875 Option 8:00 26 ment of Natural Resources Sec. 31, T13N, R6E North of Dell Creek. HARBECK Fred Margaret 393893 Affidavit Lot 4 and N 20 ft of Lot 3, Blk 3, Cumming's 11. Ronald B. Harris, etal Feb. 26 11:02 AM Forrest D Add. Vil. Prairie du Sac. HARTMAN N

FAULTLESS RECORD INDEX		BY REFERENCE TO KI								
	RANTOR	<u> </u>	GRANTEE	1. NO. OF INSTRUMENT 2. KIND OF INSTRUMENT			CEPTIO		1. BOOK	DESCRIPTION OF LANDS
SURNAME	GIVEN NAMES A TO K	GIVEN NAMES L TO Z			MONTH	DAY	HOUR	PART OF DAY	2. PAGE	
HARBACH, Etal		Mabel Lawrence	Production Credit Association of Baraboo .	64589 Fin. St.		14	2:40	PM	FILED 280	Crops-Mach'y-Equipetc. $E_{\overline{2}}^{1}NE_{\overline{4}}^{1}NE_{\overline{4}}^{1}$ , $E_{\overline{2}}^{1}SE_{\overline{4}}^{1}NE_{\overline{4}}^{1}$ , $E_{\overline{2}}^{1}NE_{\overline{4}}^{1}$ , $E_{\overline{2}}^{1}NE_{\overline{4}}$
IRE	Josephine	Lyle W.	AVCO Financial Services,		1974 Mar.	20	8:30	AM	280 . 462 . 381	Pt: $SE_{4}^{1}SE_{4}^{1}$ Sec. 30, Tl2N, R4E.
ASELWANDER	Frank	Pearl	John P. Haselwander, etu	394386 x W. Deed 394403	1974 Mar. 1974	27	10:35	AM		Pt: Lots 10,11,12 Blk 14 Orig. Plat Vil Sauk Cit;
TTLE	Catherine L.	Johnson	Joseph F. Weber, etux	W. Deed	Mar.		3:50	PM	220	N <sup>1</sup> / <sub>2</sub> Lots 1 & 2 Blk 1, Village of Litchfield_now_ City_Baraboo
HASLOW	Erma Harold		Roger R. Ringelstetter, etu		1974 Mar.	29 8	:30	AM	280 585	Volume 245 of Mortgages on page 718.
HARTJE, Estate	Herman	anticomercianism anticol Emperorante one med control one are assumentation.	Minnie Hartje .	394592 Ord.Sum.Set 394603	1974 - Apr 1974	9	3:45	PM	381 353 280	Lots 3 & 4, lying So. of Chgo. &NW. Co. Right of way. Block 6, Vil. of LaValle, etc.
HARTUNG	and the state of t	Paul J	Bank of Spring Green	Mortgage . 394655	Apr. 1	.0 8	30	AM .	721 281	Lots 1 & 2 Blk 20 Orig. Plat, Vil. Spring Green. Pt: Lot 13, Blk 16 Moore & Drown's Add. City Bar
HARDING	Carolyn M.	Millard, Jr		Mortgage 65240		12	9:00	AM	31	Pt: SE <sup>1</sup> <sub>4</sub> NE <sup>1</sup> <sub>4</sub> Sec. 32, Tl2N, R6E. Livestock-20x27 Harvestor located on:
HAUSNER	Harrometachiadrinaryodases sanys assuminations as I tak likelis Applicate to	Leon J.	Association of Baraboo	Fin.St.	_Apr	17	2:17	. PM	FILED	$SE_{4}^{1}$ Sec. 16, Tion, R3-4E(Land owned Leon Hausne
HATCHER	Frank	Violet C. Rosalyn C.	United States of America Farmers Home Administration	394821 n Mortgage 394876	1974 Apr 1974		3:5	5_PM	281 141 281	Lot 2, Blk "A" Carlyn's Sub. Prairie du Sac. Town Spring Gr
HARTUNG	OF THE PROPERTY AND PROPERTY AND PROPERTY AND PROPERTY AND PARTY A	Paul J.	Bank of Spring Green	394076   Mortgage   395020	Apr. 1974	24	8:30	AM	189 281	l
HARDING	Carolyn M.	Millard,Jr	. Farmers & Merchants Bank	Mortgage	May 1974		10:00	AM	294	Tl2N, R4E, Tn. Reedsburg.
HARDING	Judy K. Donald E.	Machine the control of the control o	Thomas L. DeLong, etux	395304 W. Deed	May		L:47	PM	382 194	Pt: $NE_{i_{\downarrow}}^{1}$ $SW_{i_{\downarrow}}^{1}$ & $NW_{i_{\downarrow}}^{1}$ $Sec.35$ , Tl2N, R6E, City of Baraboo.
HARDING	Judy K. Donald E.	MILITARISMOSTRALISMA SERVICIONE S	Baraboo <sup>f</sup> ederal Savings and Loan Association	395341 Mortgage	1974 May 1		3:10	PM	281 502	Lot 4, Blk 3 Vil. West Baraboo form. Lyons.
HARDYNS, Etal	David G.		pring Green Investment Cor	Tarabata and the same of the s		20	8:30	AM		Pt: $NW_{4}^{1}NE_{4}^{1}$ Sec. 18, T8N, R4E Vil. Spring Green
HARTJE	Emma,	Norman	Universal Textile Corp.	395588 W. Deed	1974 May	29	8:30	AM	382 433 382	N <sup>1</sup> / <sub>2</sub> NW <sup>1</sup> / <sub>4</sub> Sec. 5, T13N, R3E
Gen.Gdn. HARTJE, Incompetent	7 7 1111 101 101 101 101 101 101 101 101	Minnie	Kenneth Hartje	395594 Gdn's.Deed	1974				382	Pt: SE <sup>1</sup> Sec.11,T13N,R3E.
ATCH	to the later and the second se	Patricia K Thomas I.	Farmers & Merchants Bank	Mortgage	May 2 1974 June	3 8	3:30	АМ	439 282 10	N <sup>1</sup> / <sub>2</sub> Lots 4 & 5 Blk 7 Orig. Plat City Reedsburg
HARTJE	Edith R.	Virgil P.	Farmers & Merchants Bank	395844 Mortgage	1974 June	<b>.</b>			28	
IARDYNS, Etal	David G.	in and in the	Wisconsin Power and Light Company	395869 Esmt.	1974 June		. 8:1º		382 729	
HARDYNS		Madge F.	Bank of Spring Green	39600		711			282	Lot 11 & 12 Blk 7 Orig. Plat Vil. Spring Green.
HARDYNS		Madge F.	Bank of Spring Green	Mortgage 396006 Cons.R.E. Sec. Agmt.	June		8:30			Pt: Outlot 1 Leeson & Parr's Add. Vil. Spring G
HARTMANN	Forrest D.		Ronald B. Harris, etux	396075 Affidavit	1974   June 2				383	Pt: Lot 6 Blk 40 Orig. Plat Vil. Sauk City
AUSNER, Etal	Gertrude		Michael S. Dischler, etux	396123 Q.C.Deed	1974 June				383 172	Land in the Village of Plain-See Record
AWKINS	,	Lyndell	Marian Astle	396278 W. Deed			2:45	PM		Lot 10 Blk 2 Peck's Add. City Baraboo
RT	Jane E.	Robert H.	Bank of Prairie du Sac	396609 Mortgage	1974 July				282 725	Lot 8 and S 2/5 of Lot 9 Blk. 4 Orig. Plat Vil. Prairie du Sac
IASLOW	Erma M. Harold		George Buringa National Savings	396731 W. Deed	1974 July 2				383 572	Pt: Lots 5,6, Blk 11, Vil. Spring Green
ARVESTINE	Florence M. John W.		National Savings & Loan Association	396786 Mortgage	1974 July	30			283 138	Parcel 33 Cert. Surv. in Vol. 1 Page 24 being Pt: $SW_{\frac{1}{4}}^{\frac{1}{4}}$ Sec. 7, T8N, R3E
RT	Karen M. (Mat	hisen)	Matthew_Hart	396926 Q.C.Deed	197	4 5			383 716	
RRINGTON, Estate		Marcia M.	John T. Harrington	397017 Abr.Fin.Jdg	1974 t.Aug.				384 34	Pt: SE <sup>1</sup> / <sub>4</sub> NE <sup>1</sup> / <sub>4</sub> Sec. 14, TllN, R6E, Tn. Baraboo Lot 1 Cert. Surv. 8 being Pt: NW <sup>1</sup> / <sub>4</sub> NW <sup>1</sup> / <sub>4</sub> Sec. 17, T R3E, etc.
ARTUNG, Etal	an Conformational Mark class or harris front conditional control and conformation and confo	Paul J.	Paul J. Hartung, etal	397208 W. Deed	1974 Aug.	21	8:30		384 161	2-00-00-00-00-00-00-00-00-00-00-00-00-00
ARTUNG, Etal		Paul J.	The state of the s	397209 Mortgage	1974 Aug.		8:30		283	Lot 6 Blk 24 Vil. Spring Green
HASER	Janice M.	Norbert C.	The Baraboo National Ban	397226	1974		10:20		283 <b>469</b>	Lot 10 Hein's Add. to City Baraboo
TOTAL TO A SEC. S. P. SEPARATE AND ADMINISTRATION OF THE PROPERTY ADMINISTRATION OF THE PROPERTY AND ADMINISTRATION OF THE PROPERTY AND ADMINISTRATION OF THE PROPERTY AND ADMINISTRATION OF TH	Casmira C. George C. Sr.		Monona Grove State Bank	68238 Fin. St.	1974		8:30		Filed	1974 Wickcraft Mobile Home, w/3 bedrooms, furni loc. Lot 24, First Add. Happy Acres, Town of De
- And it acceptations against the State - And it acceptationed the first indicators acceptated in blandar of the country	Casmira C. George C. Sr.		Monona Grove State Bank	397500 Mortgage	1974 Sep.		9:55			Lot 10, Plat Happy Acres, Lot 2h 1st Add. Plat Acres, loc. SE-NW4, Sec. 8-12-6, Town of Delton
RBECK	•	**************************************	State of Wisconsin Depart- ment of Natural Resources	397755 Option	1974 Sept.	-	1:00		. 384 . 584	Option Time Extension: Vol. 380 of Deeds on page 549
ATZINGER		Mary Ann Robert J.	Kenton A. Roberts, etux	397790 W. Deed	1974 Sept		8:35		384	Lot 11 Blk 18 Peck's Add. City Baraboo
ASHETDER	· · · · · · · · · · · · · · · · · · ·	Lucy Merle	Duane Harvey Gieck, etux	397808	1974 Sept.			1	384	Lot 9 Blk 2 Junge's Rodneydale Sub., Vil. Sauk City being Pt: SELSWL Sec. 1-9-6
WALLECK	Arthur		Jerome M. Chuchro, etal	397890	1974 Oct.		8:30		384	Lots 185, 186, 187, 188 Hiawatha at the Dells Sub. Vil. Lake Delton
RVESTINE	Florence M. John W.	A ACMINISTRATION - ROMANISTRATION of THE 1967 M 2 TH 1 FREE STORY MINES IN 1	Commercial Credit Plan. Inc	398263	1974 Oct.				284 522	Parcel 33, Certified Survey, Vol. 1, Page 24, being pt. Swa, Sec. 7-8-3.
RDYNS, etal	David G.		Village of Spring Green	398289 W.Deed	1974 Oct.				385 285	Pt. NWANEA, Sec. 18-8-4, Village of Spring Gree
RDYNS, etal	David G.		Inc. River Valley Lumber & Tie/	398290	1974 Oct.				385 287	Pt. NWANEA, Sec. 18-8-4, Village of Spring Gree
RDYNS, etal	David G.		Sauk County Farmeo Coopera	398291	1974				385 288	Pt. SWASEA, Sec. 7-8-4, Village of Spring Green Pt. NWANEA, Sec. 18-8-4, Village of Spring Green
HATFIELD	Beatrice I Harlan K.	<b>M</b> .	Farmers & Citizens Bank	398423 Mortgage	1974 Nov.		L:20	PM	284	Assessor's Lot 52 Vil. Prairie du Sac w/except.
ARMON	nar tan R.	Roger J.	Joint School District. No.3 Vil. of Prairie du Sac etc.	2398608 W. Deed	1974 Nov					Pt:SWLNEL Sec.2, TION, R7E; Pt:SELNEL Sec.2-10-7.
S PS IVIL 717	1	TYORCT O.	II		IL TACA .	╙┸╀		471,1	1-250-	
ARMEL, Estate		Pearl E.	Dale Campbell	398633 Fin. Jdgmt.	1974	ן אַר	] <b>7 •</b> }.≓	A.M.	385 562	Lot 2, Blk. 1, Moore & Drown's Add., City Barab



HARTUNG

Paul J.

Bank of Spring Green

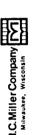
E.S.Agt

Feb.

Pt:/NE Sec. 5, T8N, R4E. Pt: NE Sec. 5, T8N, R4E

_			
	١.	т	

G	RANTOR		GRANTEE	1. NO. OF INSTRUMENT	DATE OF	T	<del></del>	1. BOOK	DESCRIPTION OF LANDS
SURNAME	GIVEN NAMES A TO K	GIVEN NAMES L TO Z		2. KIND OF INSTRUMENT	MONTH DAY	HOUR	PART OF DAY	2. PAGE	
AROLDSON	Jeanne Elizabe Dale Stanl	th ey	Dorothy Hughart	405799 W. Deed	1976 Feb. 16	8:30	AM	100 73 <sup>4</sup>	Lots 3 & 4 Blk 4 W.H.Jacob's Sub. of Pt: $NW_{\frac{1}{4}}SE_{\frac{1}{4}}^{1}$ Sec. 1, T9N, R6E, Vil. Prairie du Sac
AROLDSON	Jeanne E. Dale		_Farmers & Citizens Bank	405806 Mortgage	1976	11:25		100	Lot 13 Junge's Golden Sunset Acres(NE <sup>1</sup> SE <sup>1</sup> 2-9-6)
HASELWANDER	Ann K. John P.		Terry J. Ramaker	405865 W. Deed	1976	9:50		100	Pt: Lots 11 & 12 & 10 Blk 14 Orig. Plat Vil. Sav
*			The First National Bank &	405997	1976 Mar. 2			101	$W_{2}^{1}SW_{4}^{1}$ ; Pt: $E_{2}^{1}SW_{4}^{1}$ Sec. 30, Tl2N, R6E. Lot 18 w/6 Blk. 3 A.G.Tuttle's <b>S</b> ub. City Baraboo
IASHEIDER	Crystal A.	Rose Ann	Trust Company of Baraboo	Mortgage 406156	1976	1:36		101	
<u>IARRINGTON</u>		Richard A.	Edwin Manning, etux	Assign.L.C 406398	1976			311	Volume 359 of Deeds on page 144  Pt: SW\(\frac{1}{4}\)SE\(\frac{1}{4}\); S\(\frac{1}{2}\)SE\(\frac{1}{4}\)SE\(\frac{1}{4}\); Sec. 11; NE\(\frac{1}{4}\)NE\(\frac{1}{4}\); NW\(\frac{1}{4}\)NE\(\frac{1}{4}\); Pt: SW\(\frac{1}{4}\)NE\(\frac{1}{4}\) Sec. 14, T9N, R\(\frac{1}{4}\)E, etc.
ASHEIDER	Gene M.	Marjorie G.	Bank of Prairie du Sac	Mortgage 406611	1976	9:00	1 1	664 10 <b>2</b>	
IAWKINS	Attachment dus de l'Authonosymmetric (Amerikalite) (Amerik	Robert T.  Marjorie G.	Edwin R. Burson, etux	W. Deed 406796 C.R.E.Sec.	Apr. 12	1:37	PM		Pt: Lots 3 & 4 Blk. 2 W.H. Jacob's Sub., etc. Lot 13 Lakeway Acres located in SE <sup>1</sup> / <sub>4</sub> NE <sup>1</sup> / <sub>4</sub> Sec. 11 & S <sup>2</sup> / <sub>2</sub> NW <sup>1</sup> / <sub>4</sub> Sec. 12, TllN, R6E
IAWKINS	Irma M.	Robert T.	The Baraboo National Bank General Telephone	406901	1976		]	102	Pt: SELNWL Sec. 24; Pt: SWLNWL Sec. 24; and Sas
IARDER	Kenneth		Company of Wisconsin	Esmt. 406981	Ápr. 26	·	"	102	$SE_{\mu}^{1}NE_{\mu}^{1}$ Sec. 23;, Ti2N, R4E Vil. Lake Delton.
HAWALLECK	Arthur	and the second and are a second and a second and a second and a second and a second and a second and a second	Michael O. Brandt, etux	W.Deed 407292	Apr. 28			103	Lot 7 Blk 76 E2 Vacated Dodge St. Blk. 7 Plat/
HASKINS	Andrew P.	Sandra R. Lorene	Bonnie L. Anstett	W. Deed 407542	May 11	4:17	7 PM	31	Pt: $SE_{\mu}^{1}NE_{\mu}^{1}$ Sec. 35, Tl2N, R6E
HATZ	Florence	Robert	Harvey O. Accola, etu			10:1	MA CH		Lot 2 Cert. Surv. No. 353 Vol. 2 Cert. Surv. P.: Lot 33 Cert. Surv. Map Vol. 1 page 24 being Pt:
ARVESTINE	John	Myrtie E.	Affiliated Bank of Madison		May 25	8:30	AM	103 485 103	Sec. 7,8,3
ATZ		Wayne H.	The Baraboo National Bank	C.R.E.S.Agt	May 26	2:40	PM	558	Lot 6 Blk 4 City Baraboo form. Adams
AWKINS	·	Mary J.	Richard L. Brey	408239 W. Deed		8:30	MA	1	Pt: Assessor's Lot 5A Assessors Plat City Reedsh Pt: Assessors Lot 5B Assessor's Plat City Reedsh
ATZ, Etal		Myrtie E.	Forrest M. Zantow, etux		1976 July_1	3 8:30	AM_		Land in Sec. 27, TllN, R6E, See Record
HARDING	Darlene A. K. Parry		The First National Bank & Trust Company of Baraboo	408684 Mortgage 408685	1976 July 1	2:06	PM.	105 139	Lot 21 Lake Virginia Sub. in T12N, R5E, Tn.Exce
IARDING	Darlene A. K. Parry	- No. 1000 100 10 10 1000 1000 100 1000 100	The First National Bank & Trust Company of Baraboo	C.R.E.S.Agt	1976 July 14			105	Pt: $SE_{4}^{1}NW_{4}^{1}$ Sec. 16, T13N, R6E
<b>HAUGE</b>	Ellen James		Kenneth E. Rathman, etux	408752 W. Deed	1976   July 16	4:00	PM	232	5 Pt: SW <del>U</del> NWU Sec. 20, Tl2N, R7E
IAUGE	Ellen James		John C. Alvin, etux	409026 W. Deed	1976 July 30	11:22	AM	105 647	Pt:Wanwa Sec. 20, Tl2N, R7E
AUGE	Ellen I. James E.		Baraboo Federal Savings and Loan Association	409042 Mortgage	1976 July 30			105	Pt: E <sup>1</sup> / <sub>2</sub> SW <sup>1</sup> / <sub>4</sub> SW <sup>1</sup> / <sub>4</sub> Sec. 16, Tl2N, R6E
ARDING	Judy K. Donald E.	Bit Angramyoregaloshisabinganisabinahisabinahisabinahisabinahisabi	Barbara Cone	409271 W.Deed	1976 Aug. 10			106	Lot 9 Blk. 3 Vill. West Baraboo form. Lyons.
AWES	Harold S.	Sandra A.	Sam R. Ruma, etux	409273 W.Deed	1976			106	Lot 23 Rolling Meadows Sub. City of Baraboo.
HARMON	Barbara A.	Richard E.	Baraboo Federal Savings and Ioan Association	409475 Mortgage	Aug. 10 1976 Aug. 19	1.55	рм	106	Pt. SETNET, Sec. 25-12-5.
ARDING	Edward K.			409609	1976 Aug. 2			106	Pt: NW NW Sec. 13, TllN, R6E, Tn. Baraboo
		An base Value	State Bank of Fox Lake	Mortgage 409891	1976			106	
AWES	Charles W.		The Baraboo National Bank	409922	1976			107	Block 32 Orig. Plat Sauk City Lot 9 and Pt: Lot 10 Block 3 Turner and Grubb'
HASELWANDER	Kim J. Gretchen S.	, , , , , , , , , , , , , , , , , , ,	Farmers & Citizens Bank	Mortgage 409927	Sep. 10	}		107	Add. Vil. Sauk City
HAWES	Charles W.	Mildred L	Charles W. Hawes, etal	W. Deed 409973	Sep. 1		AM. O	43 107	Pt: NINE Sec. 10, TILN, R6E.Pt:SWLSE Sec.3-11  WINE Lot 9 all Lots 10,11,12,13,14, Blk. 42 Vil.  Delton(Norris).Lots 15 & 16 Blk 42 Vil.Delton
HAYNES	It was senite to a state tangent supported to a se	Russell F. Shirley	The Baraboo National Ban Production Credit	84006	1976		1	13TT 13D	Delton(Norris).Lots 15 & 16 Blk 42 Vil.Delton All potatoe machinery and equipment, etc. NWHNEH Sec. 12, T8N, R3E
HARBACH, Etal	Judy K.	Lawrence	Association of Baraboo	Fin/St. 410106	Sep 17 1976			107	AND THE PROPERTY OF THE PROPER
HARDING	Donald E.	~~~	Marie_CMcCaffer	W. Deed 410383	Sep. 20			TO.	ll
AUSHALTER	Carl	Violet	Affiliated Bank of Madison	C.R.E.S.Ag 410476	t.0ct. 5	8:30	AM.	107	Pt: $SW_{\frac{1}{4}}^{\frac{1}{4}}NW_{\frac{1}{4}}^{\frac{1}{4}}$ Sec. 8, TION, R7E
ARDYNS, Etal	David G.	Margaret A.	Frances A. Wilson	W. Deed 410477		9:30	AM.		Lot 4 Beau Riverain North Sub. Tn. Spring Green
ARDYNS,_Etal	David_G	· · · · · · · · · · · · · · · · · · ·	Frances A. Wilson	W. Deed 410744	0ct. 7	9:_3	BO AM	781 108	Lot 5 Beau Riverain North Sub. Tn. Spring Green
HARDYNS	David G.	Margaret A	Bank of Spring Green	Mortgage 410745	0ct 2:	8:30	MA		Lot 12 Beau Riverain North Sub., Tn. Spring Gre
IARDYNS, Etal .	David G.		George J. Lackowski, etu	W. Deed	Oct.	<b>2</b> 11:	35 A	и 217	Lot 14 Beau Riverain North Sub., Tn. Spring Gre
HARDYNS, etal	David G.	*	David G. Hardyns, etux	410766 W.Deed	1976 Oct. 25	8:30	MA	II " "	Lot 12 Beau Riverain North Sub. Tn. Spring Gree
HARDYNS, Etal	David G.	as a managemental representation and the second sec	Village of Spring Green	410785 W. Deed	1976 Oct. 26	8:30	AM	108 273 108	Lots 1 and 2 Cert. Surv. 461 Vol. 3 Page 461 in NEHNEH Sec. 18, T8N, R4E, Vil. Spring Green
HASHEIDER	Howard C.	Shirley E.	R.S.& L.Consolidated	410813 Mortgage	1976 Oct. 26	3:45	5 PM	312	SWLSWL,SELSWL,NELSEL,SWLSEL,SELSELSELSELSEC. 32; Pt: SWLSELSELSEC. 33-10-5 & Pt: SWLNELSEC. 5, TON, R5E
ARPER	George W.	Shirley A.	Bank of Prairie du Sac	410878 Mortgage	1976 Oct. 29	8:30	AM	108 408	Lot 2 Plat of the Windings in Gov. Lot 2 Sec. TION, R6E, Tn. Prairie du Sac
HARPER	George W.	Shirley A.	Daryl L. Fredine, etux	410908 W. Deed	1976 Oct. 29	2:10	PM	108 460	Lot 14 First Add. Regenberg Sub. Vil. Prairie d
HAUSHALTER	Carl Edward	Violet M.	McKy-Ellis Realty, Co., Inc	410915 W. Deed	1976 Nov. 1		1	108 471	Pt: $SW_{\frac{1}{4}}^{\frac{1}{4}}NW_{\frac{1}{4}}^{\frac{1}{4}}$ Sec. 8, TLON, R7E
HARDYNS, Etal	David		Myron D. Steinberg, etux	411028 W. Deed	1976 Nov. 4	1	1	108 653	Lot 19 Beau Riverain North Sub., Tn. Spring Gree
HARTMANN	Forrest D.		Bruce M. Koch	411126 Affidavit	1976	1	AA OC	108	Lot 24 First Add. Luck's Sub. Vil. Prairie du Sa
or the second second second second second second second second second second second second second second second	Gloria E.	A STATE OF THE STA		411333	1976		C AM	109	Lot 2 J.A. Verthein First Add. City Baraboo in SELNWL Sec. 36, Tl2N, R6E, City Baraboo
HARTER	Eugene R.	Shimler A	The Baraboo National Ban Etal Durlin Construction, Inc.	k Mortgage 411430 Well Agmt	1976			109	Lots 1,2, 3, of the Windings in Gov. Lot 2 Sec.
HARPER, Etal	George W.	Shirley A.	Daram Construction, Inc.	411470	Nov. 24	:	- AM	331 109	TION, ROE, Tn. Prairie du Sac



LOCATE NAME BY REFERENCE TO KEYTABLE IN FRONT OF THIS SECTION.

FAULTLESS RECORD INDEX	RANTOR				DATE	OF R	ECEPTI	ON		
SURNAME	GIVEN NAMES A TO K	GIVEN NAMES L TO Z	GRANTEE	1. NO. OF INSTRUMENT 2. KIND OF INSTRUMENT		DAY	HOUR	T	1. BOOK 2. PAGE	DESCRIPTION OF LANDS
HARDING	Judy K. Donald E.			411678 Land Contrac		8	3:47	PM	109 670	Lot 4 Block 3 Vil. West Baraboo form. Lyons
HARDING	Judy K. Donald E.	,	Baraboo Federal Savings and Loan Association	411694 Mortgage 411803		9	11:40	O AM	109 691	Lot 2 Plat of Northdayl, Vil. West Baraboo
ARDYNS, Etal	David G.	Patricia M.	David Lackowski, etux : Western Federal Savings	Land Contr.	1976 Dec. 197		8:30	O AM	109 849 111	Lot 13 Beau Riverain North Sub., Tn. Spring Green Lot 8 Blk 3 Ellinwood and Stone's Add. in SW 1 NE 1
AUGH		Lewis E.	and Loan Association	Mortgage 412646	Jan. 197	24	10:	15 AM		Sec. 9, Tl2N, R4E, City Reedsburg Tn.of Delton.
AWALLECK	Arthur Helga M.		Town of Delton	Q.C.Deed 412836	Jan. 197	27 7			_160 111	Pt.Lot 11, Block 76, Vil. of Delton, Sec. 20, T13N, R6F
HARDTKE	Erwin G.	Lucy	Farmers & Citizens Bank	Mortgage 412929	Feb.	9	11:00		111	Lot 1 Blk 41 Orig. Plat Vil. Sauk City
ASHEIDER	** ** *** *** *** *** *** *** *** ***	Merle	Farmers & Citizens Bank	Mortgage 413212	Feb.	14	1:45		112	Pt: $SE_{\overline{4}}^{1}SE_{\overline{4}}^{1}Sec.$ 5, T9N, R6E NW $_{\overline{4}}^{1}NE_{\overline{4}}^{1}$ Sec. 5, T13N, R6E w/except. and Pt: $SW_{\overline{4}}^{1}SE_{\overline{4}}^{1}$
ARDING, Est., by Pe	AND AND AND AND AND AND AND AND AND AND	Millard, Sr.	Harold J. Gavin	Per.Rep.Dee	1977				112	
HARTMANN	Forrest D.		Fred Nessler, etal	Affidavit 413623	1977		10:00		112	Surv. 520 Vol. 3 Cert. Surv. Page 520
HARTJE	Edith R.	Virgil P.	Evan Ritzer, etux	W. Deed 413652 W. Deed	Mar. 197 Mer.	7		30. AM	727 112 764	$NW_{\frac{1}{4}}^{\frac{1}{4}}NW_{\frac{1}{4}}^{\frac{1}{4}}$ Sec. 36, T13N, R3E  Pt: $NE_{\frac{1}{4}}^{\frac{1}{4}}SE_{\frac{1}{4}}^{\frac{1}{4}}$ Sec. 12, T11N, R7E
HARTMAN		Mertis (	Carl L. Kuntz, etux	413688	1977 Mar.				112	Lots 1 & 2 Cert. Surv. 501 in Volume 3 Cert. Surv
HARDING, Etal	Carolyn M.	Millard Jr.	The Reedsburg Bank	Mortgage	1977		10:20		113	Page 501 in $NE_{\frac{1}{4}}^{1}SW_{\frac{1}{4}}^{1}$ & $NW_{\frac{1}{4}}^{1}SE_{\frac{1}{4}}^{1}$ Sec. 16, T12N, R6E $SE_{\frac{1}{4}}^{1}$ , Sec. 32-9-3.
HARBACH, etal		Lawrence esentative	Fred Peck, etal Harold J. Gavin	Lease 413750 P.R.Deed	Apr. 1977 Apr.			O PM	113	Pt. $NW_{\overline{4}NE_{\overline{4}}}^{1}$ , Sec. 5-12-6; pt. $SW_{\overline{4}SE_{\overline{4}}}^{1}$ , Sec. 32-13-6
HARDING, Estate by	Forrest D.	Millard, Sr.	Edward L. Stettin Estate	413824 Affidavit	1977 Apr.	5		, ,	113 178	Volume 285 of Mortgages on page 68.  Pt. NEUSWE, Sec. 35-12-6, City of Baraboo.
HARVESTINE	Florence John W.	•	Farmers & Merchants Bank	414001 C.R.E.S.Agt	1977				113 435	Parcel 33 Cert. Surv. Vol. 1 Cert. Surv. Page 24 being Pt: SWH Sec. 7, T8N, R3E
		· · · · · · · · · · · · · · · · · · ·	Delores R. Williams	414017 W. Deed	1977 Apr.				113	
HASKINS HARDEN	Imogene_ Donna	Roosevelt	Western Federal Savings and Loan Association	414565 Mortgage	1977 May		10:40		114	Lot 15 Swan Add. Lake Virginia in NW4SE4 Sec. 8, T12N, R5E, Tn. Excelsion
iarden Iartje	Kenneth	TOOSE VETO	Marvin Hatje, etux	414554 W. Deed.	197' May	7	_		114	Lot 1 Cert.Surv. 427 in Cert Surv. Vol. 2 Page 427 in $SW_{\mu}^{1}SE_{\mu}^{1}$ Sec. 11, T13N, R3E, Tn. LaValle
HAWES	Harold S.	. Sandra	Ernest H. Haefer, etux	414599 W. Deed	1977		9:1	O AM	114 . 355	Lot 22 Rolling Meadows Sub. City Baraboo
AWES	Harold S.		Sandra Hawes	414724 Q.C.Deed	1977		-		114 546	
HARDING .	Bernard_E.	Rena	The Baraboo National Bank		197 May	17	4:00	o PM		Pt: Lot 5 Blk 6 City Baraboo form. Adams
HARDYNS, Etal	David		Village of Spring Green,	414768 etal Option		18	8:30	MA		Pt: NEHNEH Sec.18, T8N, R4E, etc.
ARDING	Bernard Katherine M	Rena D.	Wallace J. Comte	414866 W. Deed 414973	1977 May 1977		2:3	O PM	114 757 114	Pt: Lots 5 & 6 Block 2 Mrs. V. Wheeler's Add. City Baraboo SE <sup>1</sup> / <sub>4</sub> SW <sup>1</sup> / <sub>4</sub> Sec. 15; E <sup>1</sup> / <sub>2</sub> NE <sup>1</sup> / <sub>4</sub> Sec. 21; N <sup>1</sup> / <sub>2</sub> NW <sup>1</sup> / <sub>4</sub> & SW <sup>1</sup> / <sub>4</sub> NW <sup>1</sup> / <sub>4</sub>
AUSNER	Anthony J.		Anthony J. Hausner	W. Deed 415479	May 1977	25	11:	ID AM	115	& $NW_{+}^{1}SW_{+}^{1}$ Sec. 22, T1ON, R4E
HAWLEY	Alice R. (For	merly Mueller	William R. Gerlach, etux.	W.Deed 415533	June 197	7			745	Lot 9, pt. lot 10 Blk. 12 Turner & Grubb's Add. Vill. Sauk Ci Pt: SE <sup>1</sup> / <sub>4</sub> Sec. 11, T13N, R3E, Tn. LaValle
IARTJE	Kenneth	, , , , , , , , , , , , , , , , , , ,	Farmers & Merchants Bank	Mortgage 89670	June 1977	{		30 AI AM	TITT TIT	All potatoes on Waswit Sec. 33 & SEt Sec. 32. T9N.
IARBACH, Etal	e e e e e e e e e e e e e e e e e e e	Lawrence	State Wide Brokerage Co.  Baraboo Federal Savings	Fin. St. 415788	June 1977 June	-			116	R3E, etc.  Lot 32 First Add. Lubec Meadows Vil. Prairie du Sac
AUGE, Etal	David G.	Thomas M.	and Loan Association	Mortgage 415829 Land Contr	1977				116	Lot 17 Beau Riversin North Sub. Tn. Spring Green
ARDYNS, Etal	David G.		Michael A. Cole, etux.	415830 Land Contr	1977 June				116 341	Lot 15 Beau Riverain North Sub. Tn. Spring Green
MARDYNS, Etal	David G.	*	Theodore Menheer	415838	1977		9:50	1	116 351	Lot 10 Beau Riverain North Sub. Tn. Spring Green
IARDING	Judy K. Donald E.		The Baraboo National Bank	415903 R.E.Sec.Agt.	1977 June	28	3:00	PM	116 446	Lot 2 Plat of Northdayl Vill. West Baraboo.
ARBACH, Etal		Lawrence	Production Credit Association of Baraboo	416199 Mortgage	1977 July				116 887	Lot 2 Plat of Northdayl Vill, West Baraboo.  NWLNEL;SWLNEL;EZNELNWL; EZSELNWL Sec. 12, T8N,  R3E. SWLSEL Pt: SELSWL Sec. 1, T8N, R3E
ASKINS, Est.	Claud		Viola Haskins	416218 Cert Term	1977			1	116 925	S <sup>1</sup> / <sub>2</sub> Lots 1 & 2 Blk 7 Village of West Baraboo form. Lyons
ARDTKE .	Helga M. Erwin G.		Nicholas James Heniadis, e	416223 tux W.Deed	1977 July	13	8:30	AM.	116 934	Pt: Lot 1 Blk. 41 Orig. Plat Vil. Sauk City
AWES, Etal	Barbara S.	- W. MITTLE ( 24 )   1 MINISTRATOR PROTESTED FOR THE WALLEST CHARGES AND A RE-	Bank of Wisconsin Dells	416255 C.R.E.S.Agt	1977 July	14	8:30	MA.	1	t: $NW_{\frac{1}{4}}^{\frac{1}{4}}SW_{\frac{1}{4}}^{\frac{1}{4}}$ Sec. 20, T13N, R6E
ARDING		Millard Jr.	Gary A. Fry, etal	416320 Satn.	1977 July	18	8:30	MA C	117	Reel 115, Image 891.  Crops on Pt: SELSWL & Pt: SWLSEL Sec. 1. T8N. R3E; NWLNEL,
ARBACH, Etal		Lawrence S.	Sauk County Farmeo Coopers			18.	8:30	MA C	FILED	SWINE ENERNY & ESSETNWI Sec. 2. T8N, R3E
ARBACH, Etal	Darlene A.	lawrence S.	Sauk County Farmco Cooperat The First National Bank	90406 ive Fin. St. 416654	1977 July 1977	18	8:30	AM_	FILED	Crops growing in 1979 on Pt: $SE_{\overline{4}}^{1}SW_{\overline{4}}^{1}$ & Pt: $SW_{\overline{4}}^{1}SE_{\overline{4}}^{1}$ Sec. 1, T8N, R3E, etc.
IARDING .	K. Parry		and Trust Company of Baral			29	1:45	PM	649 117	Lot 21 Lake Virginia Sub. in Tl2N, R5E, Tn. Excelsion
ARDING	me or me to the secondary of	Millard, Jr.	Robert Seamans, etux .	W. Deed 416867			8:30	MA	723	Lot 13 Williams Est. Tn. Reedsburg
ARDYNS, etal	David G.		Theodore Menheer	W.Deed 416971	Aug. 1977		11:12		117 - 947 118	Lot 9 Beau Riverain North Sub. Town Spring Green. $SW_{\psi}^{1}SW_{\psi}^{1}$ , $SE_{\psi}^{1}SW_{\psi}^{1}$ , $NE_{\psi}^{1}SE_{\psi}^{1}$ , $SW_{\psi}^{1}SE_{\psi}^{1}$ , Sec. 32; Pt:
IASHEIDER	Howard C.	Shirley E.	Farmers & Citizens Bank Commodity Credit Corp.	mortgage , 91056	Aug. 1977	11	8:30	MA		$SW_{+}^{1}SW_{+}^{1}$ Sec. 33, TiON, R5E etc. 1 bin unloader, roof auger, etc. on $SE_{+}^{1}SW_{+}^{1}$ Sec.
ATZ		Robert Mary Ann	Sauk County ASCS	Fin. St. 417253	Aug. 1977				118	19 TlON, R6E, Tn. Sumpter
ATZINGER	- William Colonia Colo	.Robert J.	3 The Baraboo National Ban	k C.R.E.S.Ag 417439	1977				118	Lots 6 & 7 Blk 15 Moore & Drown's Add. City Baraboo Lot 8 Cert. Surv. 98 in SE <sup>1</sup> <sub>4</sub> NE <sup>1</sup> <sub>4</sub> Sec. 32-12-6
IARDING	Caroline M.	Millard, Jr.	The Reedsburg Bank	Mortgage			8:30	MA C	789	Tn. Baraboo

	4			
LOCATE NAME B	Y REFERENCE TO	KEYTABLE IN F	RONT OF THIS S	ECTION.

	RANTOR	,	GRANTEE	1. NO. OF INSTRUMENT	· · · · · · · · · · · · · · · · · · ·		CEPTION		1. BOOK	DESCRIPTION OF LANDS
SURNAME	GIVEN NAMES A TO K	GIVEN NAMES L TO Z	GRANTEE .	2. KIND OF INSTRUMENT	нтиом	DAY	HOUR	PART OF DAY		DESCRIPTION OF LANDS
ATTLE	Cecilia		Fred W. Marquardt, etux	417479 W.Deed	1977 Aug.	31 1	.0:15	AM	118 851	Lot 9 Blk 18 Peck's Add. City Baraboo form.
** ** ** ** ** ** ** ** ** ** ** ** **		Thelma E.	Frederick D. McNamer	417517 · W. Deed	1977	7	0:15		118	Pt: E <sub>2</sub> E <sub>2</sub> SE <sub>4</sub> Sec. 22, Tl3N, R3E, etc.
ARTJE		***************************************		417754	1977		ŀ		119	
ARDING		Millard Jr.	Robert C. Seamans, etux	W. Deed 417724	Sep. 1	2 3:	20	PM	287 119	Lot 13 Williams Est. Tn. Reedsburg
ARDYNS,_Etal	David_G.		George A. Sykes	Land Cont.	Sep.	12	8:30	AM	250	Lot 18 Beau Riverain North Sub. Tn. Spring Gree
ARTMAN	Elaine A. Carl C.		James F. Gavin, etal	417862 W.Deed	1977 Sep. 1	.5 8	3:30 A	M_	119 440	Lot 1 Certified Survey No. 330 rec. Vol. 2, pag 330 loc. SE WWW, Sec. 12-12-4 Town of Reedsburg
ARTMAN	John H. Goldie Mae		Wisconsin Finance Corp.	417865 Mortgage	1977 _Sep.	15 9	9:30 A	м	119 444	Pt. SW1NE1, Sec. 1-11-4.
ATCHER	Frank	Violet C.	Gerald L. Riskowski, etux	417938 W. Deed	1977 Sep. 1		- 1	AN	119 555	Lot 2 Blk "A" Carlyn's Sub. Prairie du Sac
	, and read of Art.		The First National Bank	418056	] 1977			- 1	119 738	Lot 11 Blk. 2 Victoris W. Wheeler's Add. City B
IARDER	Janice C.	William J.	and Trust Company of Barab	418074	1977		İ		119	
IARDING, Etal		Martha J. Thelma E.	Helen L. Niles	Q.C.Deed 418262	Sep. 1977	_22 ]	LO: 50	AM	767 120	Pt: $E_2^1 NW_{4}^{1} NW_{4}^{1}$ Sec. 13, TllN, R6E
ARTJE		Marvin A.	Frederick D. McNamer	W.Deed	Sep. 3	30 1	L:45	M	77	Pt. E12E1SE1, Sec. 22-13-3, etc.
HART	Jane E.	Robert H.	Richard J. Frey	418313 Land_Cont.		3 1	0:35	AM.	120 151	Lot 8, pt. lot 9 Blk. 4 Orig. Plat Vill. Prairie
IART, Est.		Monique j J.	Charles W. Hart	418519 Amend. Ord.	1977 Oct. 1	12   8	3:30	АМ	120 438	Amended and Supp. Ord. of Sum. Set. Pt: $SE_{+}^{1}SW_{+}^{1}$ ; $S_{-}^{1}NE_{+}^{1}SW_{+}^{1}$ ; Pt: $SW_{+}^{1}SE_{+}^{1}$ Sec. 33, T9N, R4E
•		Lois E.		418635	1977	ı			120	Lots 22,23,24,25, Block 1 Schafer's Add. Vil.
AVLIK		Mary Ann .	Olga Gurski	W. Deed 418765	0ct. 1977				120	LaValle Barabo
[ATZINGER		Robert J.	Jerry A. Ward, etux	W. Deed 418844	0ct.	21	10:1	5 AN	787 120	Pt: Lots 7 & 6 Blk 15 Moore & Drown's Add. City
RRINGTON		Mary Eileen	Henry Jeszke, etux	W. Deed	Oct. 2	25 8	3:30	AM	899	Lot 19 Plat of Pineland Unit 1 Tn. Spring Green
ASHEIDER	Howard C.	Shirley E.	Farmers & Citizens Bank	418872 Mortgage	1977 Oct.	26	8:30	AM	120 937	$SW_{\mu}^{1}SW_{\mu}^{1}$ , $SE_{\mu}^{1}SW_{\mu}^{1}$ , $NE_{\mu}^{1}SE_{\mu}^{1}$ , $SW_{\mu}^{1}SE_{\mu}^{1}$ , $SE_{\mu}^{1}SE_{\mu}^{1}$ , $Sec. 32$ Pt. $SW_{\mu}^{1}SW_{\mu}^{1}$ , $Sec. 33-10-5$ , etc.
IATZ 4		Robert	Commodity Credit Corp. Sauk Co. ASCS Office	93191 Fin. St.	1977 Oct. 3				<b>7.7.7</b>	One GSI bin, etc. SW4NW4, 30-10-6 Prairie du Sa
	Format D	_ Rober o	Robert Becker	419223 Affidavit	1977 Nov.			1	121	Affidavit - See Record
IARTMANN	Forrest D.			419795	1977				122	
HARDYNS, Etal	David G,	Margaret Thelma	Bank of Spring Green	Mortgage 419840	Dec. 1977	6_ 8	3:30	AM	355 122	Lots 2 & 3 Blk 1 Vil. Spring Green, w/except
HARTJE	<u> </u>	Marvin	Herbert C. Rabuck, etux	W. Deed 419890	Dec.	7	8:00	AM	426 122	Lot 1 Cert. Surv. 661 Vol. 3 Cert. Surv. Page 6
HARDYNS, Etal	David G.		Theodore Menheer	W. Deed	Dec. B	3 _ 3	ro:30	AM	493	Lot 8 Beau Riverain North Sub. Tn. Spring Gree
IARDYNS	David G.		Bank of Spring Green	_420503 Mortgage		11	8:30	АМ	123 442	Gre Lots 15,16,17 Beau Riverain North Sub. In. Spr
HARDYNS	David G.	Margaret A.	_	420504 R.E.Sec.Agt.	1978 Jan.	11	8:30	AM	123 444	Lot 12 Beau Riverain North Sub. Town Spring Gr
		The state of the s		420499	1978				_123_ 438	Lot 17 Beau Riverain North Sub. Town Spring Gr
AUBRICH, etal		_Robin_J	Myron D. Steinberg, etal	Q.C.Deed_ 420500	1978		8:30		123	
HAUBRICH, etal	e de la companya del companya de la companya de la companya del companya de la co	Robin J.	Myron D. Steinberg, etal	Q.C.Deed 420501	Jan. 1	11	8:30	AM	439 123	Lot 16 Beau Riverain North Sub. Town Spring Gr
HAUBRICH, etal	er automotivativat este este de manifestation de manifest	Robin J.	Myron_DSteinberg,_etal	Q.C.Deed	Jan.		8:30	AM.	740	Lot 15 Beau Riverain North Sub. Town Spring Gr
AUSE .	Kitty R.	Richard A	George F. Baker, Jr.,e	420676 tux Esmt.	1978 Jan.		3:05	PM	123 682	Pt: NE <sup>1</sup> <sub>4</sub> SW <sup>1</sup> <sub>4</sub> Sec. 27, Tl2N, R6E. Lot 1 Pine Acres Sub. SE <sup>1</sup> <sub>4</sub> SW <sup>1</sup> <sub>4</sub> ; S <sup>1</sup> <sub>2</sub> NE <sup>1</sup> <sub>4</sub> SW <sup>1</sup> <sub>4</sub> ; Pt: SW <sup>1</sup> <sub>4</sub> SE <sup>1</sup> <sub>4</sub> Sec. 33, T9N, R4I
HART, Est. by Anc.P	er.Rep. Charle	s William Mer	on Eugene H. Neuheisel, e	120810 Deed tux Per. Rep.	1978 Jan.	30 8	3:30	AM	123 875	SEGSWG; SENEGSWG; Pt. SWGSEG Sec. 33, T9N, R41
iarter	Gloria E. Eugene R.		Kirk J. Dempsey, etal	420854 W. Deed	1978 Jan.			AM	123 939	Lot 2 J.A. Verthein First Add. City of Barabo in $SE_{\mu}^{1}NW_{\mu}^{1}$ Sec. 36, Tl2N, R6E, City Baraboo
19 M. A OC STROOM LEE OF AMERICAN TO STROOM TOURNAMENT P. P. D. CONTRACTOR COMME	a delication of the second of	D1 N	Baraboo Federal Savings	421450	1978				124	
HARDING	Colleen R.	Paul N.	and Loan Association	Mortgage 421433	Mar. 1978	<u></u>	10:27		124	Lot 5 Blk 3 Tuttle's Add. City Baraboo Lots 9, 10, 11, 12, 13 Block 45 Vil. Lake Del
1AWALLECK	Arthur F		Richard J. Zamzow, etal	W. Deed 421501	Mar.	1	8:30	AM	869 125	being Pt: NW LSW Sec. 21, T13N, R6E  Lot 44, Plat of Fox Hill Heights Tn. Delton
IARDING .	Carolyn M.	Millard, Jr.	The Reedsburg Bank	Mortgage	Mar	. 3	8:30	am	20	in E2NE4 Sec./Q-12-6
HARDING	Carolyn M.	Millard, Jr.	The Reedsburg Bank	421502 C.R.E.S.Agt.		3	8:30	АМ	125 22	Pt: SE <sup>1</sup> <sub>4</sub> NE <sup>1</sup> <sub>4</sub> Sec.32,Tl2N, R6E
HARDYNS	David G.		Myron D. Steinberg	421553 Q.C.Deed	1978 Mar	6	8:30	AM	125 97	Lot 20 Beau Riverain North Sub. Tn. Spring Gre
IARDYNS	David G.	-	Myron D. Steinberg	421554 Q.C.Deed	1978		8:30	-	125	Lot 28 Beau Riverain North Sub. Tn. Spring Gre
-	Iris			421790	1978				125	Lot 12 Cottontail Est. in SELSWL, SWLSEL Sec. 11
<u>IARTJE</u>	Kenneth Iri <b>s</b>		Kenneth Hartje, etux	W. Deed 421791	Mar	15	· [		410 125	$NE_{\overline{u}}^{1}NE_{\overline{u}}^{1}$ Sec. 14, T13N, R3E, Tn. Lavalle Lot 12 Cottontail Est. in $SE_{\overline{u}}^{1}SW_{\overline{u}}^{1}$ , $SW_{\overline{u}}^{1}SE_{\overline{u}}^{1}$ Sec. 11
RTJE	Kenneth	Robert E.	State Bank of Wonewoo State of Wisconsin Depart-	421791 Mortgage 421838	H		8:30	AM	125 411 125	Lot 12 Cottontail Est. in SETSWT, SWTSET Sec. 11 NETNET Sec. 14, T13N, R3E, Tn. Lavalle  Lot 4 Cert. Surv. 33 Sec. 18, T8N, R3E, Tn.
HAUGAARD	Market Ma	Thomas H.	ment of Natural Resources	Option	Mar.	16	8:30	AM	475	Spring Green Vol. 1 Page 33, Etc.
IARTJE	Iris Kenneth		Kenneth Hartje, etux	422072 W. Deed	1978 Mar.	28	8:30	AM		Lot 12 Cottontail Est. in $SE_{\frac{1}{4}}^{\frac{1}{4}}SE_{\frac{1}{4}}^{\frac{1}{4}}$ , $SWSE_{\frac{1}{4}}^{\frac{1}{4}}Sec.$ 2. & $NE_{\frac{1}{4}}^{\frac{1}{4}}NE_{\frac{1}{4}}^{\frac{1}{4}}Sec.$ 14, T13N, R3E, Tn. LaValle
IARDING	Bernard E.	Rena D.	The First National Bank of Chippewa Falls	422136 C.R.E.S.Ag	1978		1		125	Pt: Lot 5 Blk 6 City Baraboo form. Adams
		vena n•		422230	1978	8			126	Lots 1,7, 11, 23,25,27,29,32,33,34, Beau River
IARDYNS .	David G.		Myron D. Steinberg	Q.C.Deed 422231	Apr.	.6.	o:30	ΑM	89 126	North Sub. Tn. Spring Green
iardyns	David G.		Myron D. Steinberg	Assign.L.C.	Apr 1978	. 6	8:30	AM	90	Reel 109 Image 849
ardyns	David G.		Lonnie G. Yapp, etal .	Land Contr	Apr.			AM		Lot 22 Beau Riverain North Sub. Tn. Spring Gre
ASTINGS, Est.	Betty J.(Eliz	abeth)	Ralph E. Hastings	422464 Appl. Tran.	11		8:35	AM		Volume 323 Page 182
HARDING	Judy K. Donald E.	AND ASSESSMENT AND ASSESSMENT AND ASSESSMENT	Lorraine J. Lauder	422540 W. Deed	1978		ŀ		126	
-	Beatrice M.			422516	1978				126	
HATFIELD	Harlan K.		Thomas A. Shubat, etux	W. Deed 422875	Apr.	8			127	Pt: Assessor's Lot 52 Vil. Prairie du Sac
IARDYNS, Etal	David G.	1	Theodore L. Menheer	Land Contr.	II Moss	2	8:30	AM	181	Pt: NE Sec. 18, T8N, RHE, Vil. Spring Green

DOCATE NAME BY REFERENCE TO KEYTABLE IN FRONT OF THIS SECTION.

FAULTLESS RECORD INDEX	GRANTOR			NO OF INSTRUMENT	DATE	OF F	RECEPTIO	N	1. BOOK		
SURNAME	GIVEN NAMES A TO K	GIVEN NAMES L TO Z	GRANTEE	1. NO. OF INSTRUMENT 2. KIND OF INSTRUMENT	MONTH	DAY	HOUR	PART OF DAY	2. PAGE	DESCRIPTION OF LANDS	
HARDYNS, Etal	David G.		Village of Spring Green	423177 W. Deed 423330	1976 May 1978	12	8:30	AM	127 639 127	Pt: SE <sup>1</sup> <sub>4</sub> SE <sup>1</sup> <sub>4</sub> Sec. 7, T8N, R4E, etc.	
HARDING	Bernard E.	Rena D.	Jeffrey A. Oelke, etux	W. Deed	May	18	1:00	PM	848	Pt: Lot 5 Blk 6 City Baraboo form. Adams	
HASKINS	Andrew .	Sandra	The Baraboo National Bank		1978 May	26	3:32	PM:		Reel 103, Image 58.	
HATZ, Etal	David W.	Myrtie E. Wayne H.	Campco	423873 W. Deed	1978 June	8	11:20	AM	128 781	Pt: $NE_{\overline{\mu}}^{1}NE_{\overline{\mu}}^{1}$ Sec. 32, TllN, R7E and Pt: $NW_{\overline{\mu}}^{1}NW_{\overline{\mu}}^{1}$ Sec. 33, TllN, R7E	
HARDYNS, Etal	David G.		George A. Sykes, etux	424101 W. Deed	1978 June	19_	8:30	AM	129 186	Lot 18 Beau Riverain North Sub. Tn. Spring Green	
HARKXURŽXERKX		<b>R</b> WYXXXXX	<u>x</u>	X	.X	X	<b>X</b>		x x	x x x x	
HARDYNS	David G.	THE PRODUCTION AND ADMINISTRAÇÃO AND ADMINISTRAÇ	James W. Townsend, etux	424350 W. Deed 424382	1978 June		8:30	AM		Lot 2 Beau Riverain North Sub. Tn. SpringGreen	
HARMAN	Dawneen E. Donald R.	en . Mila si e se se he he e e e e e se hall commencementalisme	Baraboo Federal Savings and Loan Association	Mortgage		28	11:42		129 568	Pt. $NW_{4}^{1}SW_{4}^{1}$ Sec. 36,T12N, R6E	
HARMAN	Dawneen E. Donald R.		Scott A. Lane, etux	424390 W. Deed 424402	June 1978	28	2:15	PM		Lot 4 Blk 12 Moore & Drown's Add. City Baraboo Lot 21 Beau Riverain North Sub. Tn. of	
HARDYNS .	David G.		Elmer W. Rehr, etux	W. Deed	June		8:30			Spring Green	•
HARDYNS	David G.	типе по постанения него места. Петереновностичности инстипентенно	Aaron King, etux	424780 W. Deed			8:30	AM,		Lot 3 Beau Riverain North Sub. Tn. Spring Green	
HARDING, Etal		Millard Jr.	K.G. Johnson Livestock Equipment, U.S.A., Inc.	424863 W. Deed	1978 July	18	1:20	PM		Lot 2 Cert. Surv. 501 Vol. 3 Cert. Surv. Page 501 in $NW_{\frac{1}{4}}^{\frac{1}{2}}Sec.$ 16-12-6, Tn. Delton	
HARDING, Etal		Millard, Jr.	K.G. Johnson Livestock Equipment U.S.A., Inc.,eta	11 ., ., ,	1 m		1:20			Lots 1 & 2 Cert. Surv. 501 Vol. 3 Page 501, being in NELSW. & NW. SE. Sec. 16, Tl2N, RoE, Tn. Delton	
HARTJE		Thelma E. Marvin A.	State Bank of Cazenovia	424890 Mortgage	1978 July		8:30	AM		Pt: $SE_{\frac{1}{4}}^{1}NW_{\frac{1}{4}}^{1}$ Sec. 22, T13N, R3E	
HASTINGS .	age on and 48 MeV beginners and 40 MeV block for the deep will pay the best maximum species with 18 MeV	MadelynA. Wallace J.	Farmers and Merchants Bank		~ <del></del>	2	Carlot Camerine The Control of the C	***************************************	CONTRACTOR CONTRACTOR	Lot 3 Cert. Surv. 364 Vol. 2 Cert. Surv. Page 364 in $SE_{\frac{1}{4}}NE_{\frac{1}{4}}$ Sec. 7-12-5, Tn. Excelsion, etc.	
HASENBALG,	Elizabeth L.	Russell P.	The Baraboo National Bank		1978 L. Aug.	• 9	12:5	5_ <b>P</b> M	131 190	Pt: $NE_{4}^{1}SE_{4}^{1}$ Sec. 2, TllN, R6E	
HARDING	Carolyn_M	Millard, Jr.	Dale E. Harding, etux	425563 W. Deed	1978 Aug.	14	9:30	AM	131 33 <sup>1</sup> 4	Lot 8 Cert. Surv. 98 Vol. 1 Cert, Surv. Page 98 w/e	xcept.
HARDING	Dale E.	Vicky L.	illard Harding, Jr., etux	425564 W. Deed	1978 Aug.	14			131 335	Pt: Lot 8 Cert. Surv. 98 Vol. 1 Page 98	
HARDING	Dale E.	Vicky L.	Western Federal Savings and Loan Association	425565 Mortgage		1,4	9:30	AM		Lot 8 Cert. Surv. 98 Vol. 1 Page 98 w/except.	
HARDING	Dale E.	Vicky L.	Millard Harding, Jr., etux			14	9:30	AM		Pt: Lot 8 Cert. Surv. 98 Vol. 1 Page 98	
HARDING	Dale_E.	Vicky L.	Western Federal Savings and Loan Association	425567 Assign.Rent		14	9:30	AM.		Pt: Lot 8 Cert. Surv. 98 Vol. 1 Page 98	
HARMON	Janice L. Eugene J.	A ALLE MARINE MA	State of Wisconsin Depart- ment of Veterans Affairs	Mortgage		22	1:15	PM		Lot 4 Fox Meadows North Tn. of Baraboo in NW1SE1 Sec. 27-12-6	
HASHEIDER	ONE O MET THE MENTAL CHILDREN AND CHILDREN AND CHILD AND CHILDREN AND CHILDREN AND CHILDREN AND CHILDREN AND CHILDREN	Marvin	Sauk County	425993 Hwy Conv.	197 Aug.	31	1:10	PM		Pt: Wanw Sec. 5, TON, R5E, Tn. Troy	
HASKINS	Harry L.	Mildred	Eugene F. Deniger, etux	426055 W. Deed		510	: 00 A	М	1	Lot 14, 15, 16 Blk 11 Vil. Rock Springs form. Ableman	n
HARTJE	Iris Kenneth		State Bank of Wonewoc	426550 Mortgage		22	8:30	AM	835		
HARTMANN	Forrest D.	THE THE REST OF SHARE AND ASSOCIATED PROPERTY AND ADMINISTRATION OF THE PARTY ADMINISTRATION OF THE PARTY AND ADMINISTRATION OF THE PARTY AND ADMINISTRATION OF THE PARTY AND ADMINISTRATION OF THE PARTY AND ADMINISTRATION OF THE PARTY AND ADMINISTRATION OF THE PARTY AND ADMINISTRATION OF THE PARTY AND ADMINISTRATION OF THE PARTY AND ADMINISTRATION OF THE PARTY AND ADMINISTRATION OF THE PARTY AND ADMINISTRATION OF THE PARTY AND ADMINISTRATION OF THE PARTY AND ADMINISTRATION OF THE PARTY AND ADMINISTRATION O	Ruth C. Russell	426702 Affidavit	1978 Sep.	29	8:30	AM	133	Reel 131, Image 776. Lots 1 & 2 Blk. 22 Vill. Sauk City.	
HASHEIDER	Crystal A.	Paul D.	The First National Bank and Trust Co. of Baraboo	426881 Mortgage	1978 Oct	6	3:15	PM	133 333	$W_{2}^{1}SW_{4}^{1}$ ; $E_{2}^{1}SW_{4}^{1}$ Sec. 30, Tl2N, R6E, pt.	
HAWES	and the state of t	Sandra A.	Boardwalk Realty, Inc.	426927 W. Deed 426938	1978 Oct. 1978	10	10:3	O AM	133 426 133	Lots 25 & 26 Rolling Meadows Sub. Lot 11 Conttontail Est. in SEuSEu, SWusElu Sec. 11 an	Ja
HARTJE	Iris Kenneth	THE CONTRACTOR OF SECURITIES ACCORDANCE AND SECURITIES AS	Thorp Finance Corporation	Mortgage	0ct.		8:30	AM.	. 441	NE <sub>4</sub> NE <sub>4</sub> Sec. 14, Tl3N, R3E, Tn. LaValle	i.u.
HARDYNS	David G.	Patricia A.	Robert A. Gleason, etux First Federal Savings	427229 Land Cont. 427484	Oct.	24	10:00	AM	133 898	Lot 16 pt. lot 15 Beau Riverain North Sub. In. Sprin	ng Green.
HASELWANDER .	A CONTRACTOR OF THE PARTY OF TH	Scot T.	and Loan Association of M	adison Mtg.	1978 Nov. 1978	2.	10:20	MA		Pt: NELSEL Sec. 10, TON, ROE In. Prairie du Sac	
HARRINGTON, Etal	John T.		Walter C. Timm, etux	427509 W. Deed	Nov.	.3	8:30	AM		Lot 1 Gull Add. Lake Redstone Sub.	
HARDING	Carolyn M.	Millard Jr.	David P. Sellnow	427673 W.Deed	1978 Nov.	8	2:50	PM	134 592	Lot 44 Fox Hill Heights Sub. Delton Twp.	
HASKINS	Carol Jack E.		Peter A. Vrabec, etux	427734 W. Deed 427812	1978 Nov. 197	<u>1</u> 3	10:30	AM	134 668 134	Lot 4, Krueger's Sub., Vil. of West Baraboo.	
HARRINGTON	John T.		Josef Fiedorowicz, etux	W. Deed	Nov.	<u>14</u>	8:30	AM	812	Lot 1 Cert. Surv. 8 being Pt: $NW_{\downarrow\downarrow}^{1}NW_{\downarrow\downarrow}^{1}$ Sec. 17, T8N, R3E; Pt: $NW_{\downarrow\downarrow}^{1}NW_{\downarrow\downarrow}^{1}$ Sec. 17, T8N, R3E, etc.	
HARNED,			<b>                                      </b>	428291 1 Ord.Chg.Name		5	2:00	PM	664	Chnage Name from Harned to Kaney - See Record	
HARTJE -		Thelma Marvin	Small Business Administration by Admin.	428343 Mortgage 428496	1978 Dec. 1978	7	8:30	AM		Pt: SE <sup>1</sup> <sub>4</sub> NW <sup>1</sup> <sub>4</sub> Sec. 22, Tl3N, R3E	
HARMEL .	Herman G.	LaVeta	Duane Harmel, etal	W. Deed	Dec.	I			82	Lot 16 Blk 1 Litchfield's Add. City Baraboo	
HARTMAN	John H. Goldie Mae		Wisconsin Finance Corporati	μ –	и і	19	2:30	PM ,	136 297	Pt: ŞW <sup>1</sup> HNE <sup>1</sup> Sec. 1, TllN, R4E	
HASKINS, Estate	Iva O.		Ernest S. Haskins	428675 Cert.Term.			2:25	PM	136 372	Pt: NE1SW1 Sec.1,TllN,R6E, City of Baraboo.	
HASELWANDER_	Frank H., Jr		Ivan Wartzok, Jr.,etux	Land Contr	1979 Jan	- 8 I	1:15	PM	136 782	Pt: Frac. 4 Vil. Sauk City in Sec. 12-9-6	
HARTJE	Edith R.	Virgil	LaValle Telephone Cooperati	429167 ve Esmt.		17	8:30	AM	137 149	Land in Sec. 36, Tl3N, R3E	
HARTJE	Helen J.		LaValle Telephone Cooperati	ve Esmt.		17.	8:30	AM	137 151	Land in Sec. 35, Tl3N, R3E	
HAUSER, Etal	Harlan L.		The First National Bank of Portage	429227 Mortgage		19	8:30	MA	137 246	Lot 6 Blk 22 City Baraboo	
HARDING	- ,	Millard Jr.	The Reedsburg Bank	429233 Mortgage 429342	1979 - 1979	_19	8:30	_AM	137 _256,	Lot 42 Plat of Fox Hill Heights	
HARTZ		Wartha (Griffin	Mark Morton, etux	W. Deed	Jan.	26	9:30	AM	417	Pt: Lots 1 & 2 Block 3 Kingsley's Sub. Tn. now	
HASTINGS		Madelyn A. Wallace J.	Gregory A. Georgeson, etux	429332 W. Deed	1979 Jan.	26	8:05	AM	137 395	Pt: Lots 1 Blk. 1. Clark's First Add. City Reedsburg	g,etc.
-		<del></del>									

FAULTLESS RECORD INDEX									
	RANTOR	GIVEN NAMES	GRANTEE	1. NO. OF INSTRUMENT 2. KIND OF INSTRUMENT	DATE O	1		1. BOOK	DESCRIPTION OF LANDS
SURNAME	GIVEN NAMES A TO K	GIVEN NAMES L TO Z				PAY H	HOUR PART OF DAY	2. PAGE	
ART	Gayle I. Jon M.	** ***********************************	Baraboo Federal Savings and Loan Association	429376 Mortgage	1979 Jan.	29 1	1:50 AM		Pt: $SW_{\mu}^{1}NE_{\mu}^{1}$ Sec. 8, Tl2N, R5E
HARTMANN	Dona Jean Clifford W.	**************************************	Bank of Prairie du Sac	429500 Mortgage		5   1	:40 PM	137 648	Pt: SW1 Sec. 36, TION, R6E, Vil. Prairie du Sa
HASELWANDER	Frank H., Jr.		Ivan Wartzok, Jr.,etux	429551 Land Contr	1979 • Feb	7   8	:30 AM	137 711	Pt: Frac. 4 Sec. 12, T9N, R6E, Vil. Bauk City
	George C.		Casmira C. Hatzinger	429565 Cert.Term.	1979 Feb. 8		:30 AM	137	Lot 10 Plat of Happy Acres and Lot 24 First Add to Happy Acres
HARDING		Millard Jr.	The Reedsburg Bank	429625 Mortgage			50 AM		Lot 42 Fox Hill Heights Tn. Delton(SE 1NE 1 Sec. 1
		Marjorie A. Verlyn C.	The Baraboo National Bank	429686 Mortgage	1979		3:20 PM	137 893	Lot 3 Belterra Heights in N2NW4 Sec. 36,
HARR	D13 G		Richland Center Federal	429959	1979			138	T12N, R5E  Lot 12 Beau Riverain North Sub. Tn. Spring Gre
HARDYNS	David G.	Margaret A. Lorene	Savings and Loan Associati General Telephone	430135	1979		3:30 AM	138	Pt: $NW_{\frac{1}{4}}^{\frac{1}{4}}SE_{\frac{1}{4}}^{\frac{1}{4}}$ & $N_{\frac{1}{2}}^{\frac{1}{2}}SW_{\frac{1}{4}}^{\frac{1}{4}}SE_{\frac{1}{4}}^{\frac{1}{4}}$ Sec. 19, T10N, R6E
HATZ	and the state of t	Robert	Company of Wisconsin Helen C. Hasheider	Esmt. 430289	1979		2:40 PM	138	Tn. Sumpter Undivided ½ int. in: NE¼NW¼ Sec. 5; NW¼NW¼ Sec.
ASHEIDER			Revocable Trust, by Truste Marvin A. Hasheider Revocat	e Q.C.Deed le 430290	Mar. 2 1979 Mar.			857 138 858	SW\(\frac{1}{4}\)NW\(\frac{1}{4}\) Sec. 5; Pt: SE\(\frac{1}{4}\)NW\(\frac{1}{4}\) Sec. 5-9-5, etc. Undivided \(\frac{1}{2}\) int. in: NE\(\frac{1}{4}\)NW\(\frac{1}{4}\); NW\(\frac{1}{4}\)NW\(\frac{1}{4}\); SW\(\frac{1}{4}\)NW\(\frac{1}{4}\); SW\(\frac{1}{4}\)NW\(\frac{1}{4}\); Pt:
ASHEIDER	Helen	Marvin A.	Trust by Trustee Central Valley Association	Q.C.Deed 430573	Mar. 1979		8:30 AM	858 139	Sec. 5; $NE_{\mu}^{1}SW_{\mu}^{1}$ ; $NW_{\mu}^{1}SW_{\mu}^{1}$ Sec. 6-9-5, etc.
IASER	Janice M.	Norbert C.	for Retarded Citizens, Inc		Apr. 3		50 PM	269	Lot 10_Hein's AddCity_Baraboo
HASELWANDER	Frank		Joseph Bernhard	Lease 430670	Apr. 5	5 8	3:30 AM	139 334 139	Pt: Lots 4 & 5 Blk 25 Orig. Plat Vil. Sauk City
HARTJE	Edith R.	Virgil P.	The Reedsburg Bank	Mortgage	Apr.	9:	MA OL:	412	Pt. NW Sec. 36-13-3, etc. Pt. SW NW, Sec. 36-13-3.
HASKINS	Carol J. Jack E.		State of Wisconsin, Dept. of Veterans Affairs	430692 Mortgage		و اه	9:52 AM	139 443	Lot 31 Pine Acres Town Baraboo loc. NE亞SW亞, Sec. 27-12-6.
HASKINS, etal	Andrew	Sandra	Arthur S. Koenig, etal	430694 Ext.Agmt.	1979 Apr. 1	0 10	):15 AM	139 449	Pt. lots 7 & 8 Blk. 1 City Baraboo, form. Adams
HASKINS, etal	Carol Jack		Gary Kozel, etal	430708 Well Agmt.	1979		:45 AM	139	Lots 29,30,31,32 & 33 Pine Acres Sub. Town Baraboo pt. NEuSWu, Sec. 27-12-6.
•	nonderstaller 10 N - australistallistallista status tali maint in e	Lorene Robert	General Telephone Company of Wisconsin	430719 Easement	1979		2:20 PM	139 477	Pt. NZSEUSEU, Sec. 19-10-6 Town Sumpter.
HATZ	Dona Jean	vonetr		430897	1979			139	Pt: SW Sec. 36, TION, R6E, Vil. Prairie du Sac.
HARTMANN	_Clifford W		ITT Diversified Credit	Mortgage430915	Apr. 1		2:22 PM	139	
iaskins	Katherine M.	Robert L.	Ella Genevieve Haskins	Q.C.Deed 430984	1979		2:22 PM	139	Lot 6 Blk. 15 Lyons. SE $_{\overline{4}}^{1}$ SW $_{\overline{4}}^{1}$ , Sec. 15; E $_{\overline{2}}^{1}$ NE $_{\overline{4}}^{1}$ , Sec. 21; N $_{\overline{2}}^{1}$ NW $_{\overline{4}}^{1}$ & SW $_{\overline{4}}^{1}$ NW $_{\overline{4}}^{1}$
<del>I</del> AUSNER	Anthony J.		Donald H. Yanke, etux	Land Cont. 431215	1979		:45 PM	140	NW\(\frac{1}{4}\)Sec. 22-10-4.  Lot 1 Cert. Survey No. 907 rec. Vol. 4. page 90
ARDYNS,_etal	_ David G	e neme (en paparagentalentelestelesteleste ( er nem no. de , en pelatura de , en demande e	Leo_Ellefson, etal	W.Deed 431221	May 1979		:30 PM	140	pt. NWHNEH, Sec. 18-8-4 Vill. Spring Green. Lot 1 Cert. Survey No. 869, rec. Vol. 4, page 8
ARDYNS, etal	David G.	Thelma E.	David G. Hardyns	W.Deed 431312	May 1979		:30 AM	266 140	loc. $NW_{\frac{1}{4}}^{\frac{1}{4}}NE_{\frac{1}{4}}^{\frac{1}{4}}$ , Sec. 18-8-4 Vill. Spring Green.
ARTJE		_Marvin_A	Jerry Coughlin	Satn. 431334	May 1979	7_ 10:	:45 AM	403 140	Volume 249 of Mortgages on page 240.
ARTJE, etal	commence was the constraining that the state state of the	Marvin	Robert A. DeVilbiss, etal	LeaseAgmt.	May 1	8 . 8:	:30 AM		$S_{2}^{1}NE_{4}^{1} & S_{2}^{1}NW_{4}^{1}, Sec. 33-10-3.$
ARTUNG, etal	Trust by Trus	Paul J.	Bank of Spring Green	Mortgage 431602	May 1979	9 8:	:30 AM		Wallots 7,8,9 Blk. 8 Vill. Spring Green. An undivided a int. in: Pt. NWt, Sec. 5-9-5; N
ASHEIDER, Revocable	/ Helen		John D. Hasheider	Land Cont.	May 1	8 8	30 AM	815	NW TSW T; NE TSET; NW TSET & SETSET, Sec. 6-9-5 In.
ASHEIDER, Revocable	Trust by Trus	stee Marvin A.	John D. Hasheider	431603 Land Cont.	1979 May 1 1979	.8 8	30 AM	140_ 817	An undivided $\frac{1}{2}$ int. in: Pt. $NW_{\overline{4}}^{\frac{1}{4}}$ , Sec. 5-9-5; NI $NW_{\overline{4}}^{\frac{1}{4}}SW_{\overline{4}}^{\frac{1}{4}}$ ; $NE_{\overline{4}}^{\frac{1}{4}}SE_{\overline{4}}^{\frac{1}{4}}$ ; $SEC.$ 6-9-5 In.
AUSLADEN	Bernice Charles		Bank of Spring Green	431937 R.E.Sec.Agt	.June	1 8	3:30 AM	141 448	Pt.Assess. lot 30 Vill. Plain & N2NW 1 NW 1. Sec.
HASER	Janice M.	Norbert C.	The Baraboo National Bank	432012 Mortgage	1979 June	4 2	2:25 PM	141 550 141	Lot 15 Crestview Heights loc. NWLNEL, Sec. 34-12-6 Vill. West Baraboo.
HARDYNS	David G.		George J. Reitter, etux	432152 W.Deed	1979   June 1		3:30 AM	_753	Lot 17 Beau Riverain North Sub. Town Spring Gre
HARTJE, Etal	Helen J.	Wilbert N.	Virgil P. Hatje, etux	432308 W. Deed	1979		:55 PM	142	Pt. NELSEL Sec. 35, Tl3N, R3E Tn. LaValle
HARDING	Colleen R.	Paul N.	Jennette E. Fish	432506 W.Deed	1979		.:10 AM	142 292	Lot 5 Blk. 3 Tuttle's Add. City Baraboo.
HARTMANN		and the second of the second o	Lloyd Mueller	432550 Affidavit	1979		2:10 PM	142	Volume 251 of Deeds on page 42. Pt. WZNWW, Sec. 18, TION, R6E, Town Sumpter.
THE COLUMN THE PART OF THE PROPERTY OF THE PART OF THE	Forrest D. Kila A.		Western Federal Savings	432665	1979			142	
HAU	Douglas J.	Rosalyn	& Loan Association	Mortgage 433066	1979		.:15 AM	550 143	Lot 2 Blk 2 A. G. Tuttle's Sub., City of Barabo
ARTUNG		Paul J.	Bank of Spring Green	Mortgage 433067	1979		:30 AM	143	Pt. $SE_{+}^{1}NE_{+}^{1}$ & Pt. $NE_{+}^{1}SE_{+}^{1}$ Sec. 5-8-4
IARTUNG	Hazel M.	Paul J.	Bank of Spring Green	Mortgage 433359	July 2		30 AM	225 143	Lots 1 & 2 Blk 20 Orig. Plat Vil. Spring Green
ı	John J.	ar ar cannon en en annonce en	John J. Harder, etux	W. Deed 433362	Aug. 1979	1 2	2:55 PM	761 143	Pt. $SE_{\overline{4}NW}^{\frac{1}{4}}$ , Sec. 36, Tl2N, R6E, City Baraboo.
ARDER		1	Douglas J. Hau, etux	W. Deed		1 . 4	4:00 PM		Lot 2 Blk. 2 A.G. Tuttle's Sub. City Baraboo. Pt. NELWWL & Pt. NWLNWL; & Pt. SWLNWL; Pt. SELW
	John J.	Rose		433452	/ /	l۵	:50 AM		a company of many of the
ARDER, etal	A SERVICE AND A	Rose Lowell W.	Gary L. Hasheider, etux	433452 LandContr	Aug. 6				Sec. 6, TllN, R6E, etc.
ARDER, etal	John J. Florence M. John W.			433452 LandContr 433540 Mortgage	Aug. 6 1979 Aug.	1 "''	1:00 AM	144 97	
ARDER, etal  ASHEIDER  ARVESTINE	Florence M.		Gary L. Hasheider, etux Knutson Mortgage	433452 LandContr. 433540 Mortgage 433667 W. Deed	Aug. 6 1979 Aug. 1979 Aug. 1	8 1:		144 97 144	Lot 33 Cert. Surv. Vol. 1 Cert. Surv. Page 24in SW Sw Sec. 7, T8N, R3E, Tn. Spring Green
HASHEIDER HARVESTINE HARDYNS	Florence M. John W.		Gary L. Hasheider, etux Knutson Mortgage and Financial Corporation	433452 LandContra 433540 Mortgage 433667	Aug. 6 1979 Aug. 1979 Aug. 1 1979 Aug. 1	8 1: L4 8	1:00 AM	144 97 144 290 144	Lot 33 Cert. Surv. Vol. 1 Cert. Surv. Page 24ir SW1 Sec. 7, T8N, R3E, Tn. Spring Green  Lot 6 Beau Riverain North Sub. Town Spring Green  Lot 1 Beau Riverain North Sub. Tn. Spring Green
HASHEIDER HARVESTINE HARDYNS HARDYNS	Florence M. John W.  David G.  David G.	Lowell W.	Gary L. Hasheider, etux Knutson Mortgage and Financial Corporation Michael G. Hardyns Ann M. Sheehan The Federal Land	433452 LandContr. 433540 Mortgage 433667 W.Deed 433701 W. Deed 433809	Aug. 6 1979 Aug. 1 1979 Aug. 1 1979 Aug. 1	8 1 L4 8 5 8	1:00 AM 3:30 AM	144 97 144 290 144 343 144	Lot 33 Cert. Surv. Vol. 1 Cert. Surv. Page 24in SW1 Sec. 7, T8N, R3E, Tn. Spring Green  Lot 6 Beau Riverain North Sub. Town Spring Green  Lot 1 Beau Riverain North Sub. Tn. Spring Green  Pt. N2N2, Sec. 6, T11N, R6E.  Pt. S2SE1. Sec. 31. T12N. R6E.
HASHEIDER HARVESTINE HARDYNS HARDYNS	Florence M. John W.  David G.  David G.		Gary L. Hasheider, etux Knutson Mortgage and Financial Corporation  Michael G. Hardyns  Ann M. Sheehan  The Federal Land Bank of Saint Paul First Federal Savings	433452 LandContr. 433540 Mortgage 433667 W.Deed 433701 W.Deed 433809 Mortgage 434173	Aug. 6 1979 Aug. 1 1979 Aug. 1 1979 Aug. 1 1979 Aug. 2	8 1: 14 8 5 8	1:00 AM 3:30 AM 3:30 AM	144 97 144 290 144 343 144 502 145	Lot 33 Cert. Surv. Vol. 1 Cert. Surv. Page 24in SW1 Sec. 7, T8N, R3E, Tn. Spring Green  Lot 6 Beau Riverain North Sub. Town Spring Green  Lot 1 Beau Riverain North Sub. Tn. Spring Green  Pt. N2N2, Sec. 6, TllN, R6E.  Pt. S2SE4, Sec. 31, Tl2N, R6E.  Lot 8 School View Sub. Village of Sauk City in
ARDER, etal HASHEIDER HARVESTINE HARDYNS HARDYNS HARMAN HARDTKE	Florence M. John W.  David G.  David G.  Christine A.	Lowell W.	Gary L. Hasheider, etux Knutson Mortgage and Financial Corporation  Michael G. Hardyns Ann M. Sheehan  The Federal Land Bank of Saint Paul First Federal Savings and Loan Assoc. of Madiso	433452 LandContr. 433540 Mortgage 433667 W.Deed 433701 W.Deed 433809 Mortgage 434173 n Mortgage 434338	Aug. 6 1979 Aug. 1 1979 Aug. 1 1979 Aug. 1 1979 Aug. 2 1979 Sep 1979	8 1 14 8 5 8 9 1	1:00 AM 3:30 AM 3:30 AM 3:30 AM 3:45 PM	144 97 144 290 144 343 144 502 145 111 145	Lot 33 Cert. Surv. Vol. 1 Cert. Surv. Page 24in SW SQUE Sec. 7, T8N, R3E, Tn. Spring Green  Lot 6 Beau Riverain North Sub. Town Spring Green  Lot 1 Beau Riverain North Sub. Tn. Spring Green  Pt. N2N2, Sec. 6, T11N, R6E.  Pt. S2SE4, Sec. 31, T12N, R6E.  Lot 8 School View Sub. Village of Sauk City in W2E2SE4SW4 Sec. 1-9-6
HARVESTINE HARDYNS	Florence M. John W.  David G.  David G.	Lowell W.	Gary L. Hasheider, etux Knutson Mortgage and Financial Corporation  Michael G. Hardyns  Ann M. Sheehan  The Federal Land Bank of Saint Paul First Federal Savings	433452 LandContr. 433540 Mortgage 433667 W.Deed 433701 W.Deed 433809 Mortgage 434173 n Mortgage	Aug. 6 1979 Aug. 1 1979 Aug. 1 1979 Aug. 2 1979 Sep. 1979 Sep. 1979	8 1. 14 8 5 8 0 1 5 9	1:00 AM 3:30 AM 3:30 AM	144 97 144 290 144 343 144 502 145 111 145	Lot 33 Cert. Surv. Vol. 1 Cert. Surv. Page 24in SW1 Sec. 7, T8N, R3E, Tn. Spring Green  Lot 6 Beau Riverain North Sub. Town Spring Green  Lot 1 Beau Riverain North Sub. Tn. Spring Green  Pt. N2N2, Sec. 6, TllN, R6E.  Pt. S2SET, Sec. 31, Tl2N, R6E.  Lot 8 School View Sub. Village of Sauk City in

H.C.Miller Company

DO LOCATE NAME BY REFERENCE TO KEYTABLE IN FRONT OF THIS SECTION.

SURNAME	GRANTOR  GIVEN NAMES A TO K	GIVEN NAMES L TO Z	GRANTEE	1. NO. OF INSTRUMENT 2. KIND OF INSTRUMENT	MONTH	DAY	HOUR	PART OF DAY	1. BOOK 2. PAGE	DESCRIPTION OF LANDS
JOHNAME	A TO K	L TO Z		lightelig				UF DAY		
HARTUNG, Etal		Paul J.	Bank of Spring Green	434543 Mortgage		21_	8:30	AM	145 662	Lot 6,Block 24, Vil. Spring Green.
HASHEIDER		Lois	Lowell Hasheider, etal	434559 Q.C.Deed	1979 Sep.	24_	8:30		145	An undivided int. in: Pt. SE SW, Sec. 8, T9N, R5E a/k/a Assessor's lot 37 Blackhawk Assessor's Pla
HAWES, Estate	Charles W.		Gretchen S. Hawes	434776 Fin.Jdgmt.	1979 Oct.	)	8:30		146	Pt. Nanet, Sec. 10, Tiln, Roe Town Baraboo.  Pt. Sec. 3, Tiln, Roe Town Baraboo, etc.
	ONE (** AMA / ANY ANY ANY , III (MANAGERY III , MANA / ANIMA	)	First Federal Savingssand	434898	1979	1			146 216	
HATZ	David W.	Margaret E.	Loan Association of Madiso	435541	0ct. 1979	1	9:00	l i	147	Lot 9 Hickory Hills Sub. Tn. Merrimac Reel 140 Image 434
HARTJE, Etal, by To	Joyce	Marvin	Robert A. DeVilbiss, etal/	435682	1979	-	8:30		147	$S_{2}^{\frac{1}{2}NE_{4}^{\frac{1}{4}}} \& S_{2}^{\frac{1}{2}NW_{4}^{\frac{1}{4}}} Sec. 33, T13N, R3E$ Pt: $NE_{4}^{\frac{1}{4}SE_{4}^{\frac{1}{4}}} Sec. 6$ ; $Pt: NW_{4}^{\frac{1}{4}SE_{4}^{\frac{1}{4}}} Sec. 6$ ; $SW_{4}^{\frac{1}{4}NE_{4}^{\frac{1}{4}}} Sec. 6$ ;
HARTZELL	Donald_L	A. And there are the tree failure to been well delibered to in health subdifficultions.	The Baraboo National Bank	C.R.E.S.Agt 435718	.Nov. 1979	14	8:30	AM	463 147	$SW_{\frac{1}{4}}^{\frac{1}{4}}NW_{\frac{1}{4}}^{\frac{1}{4}}Sec.5$ , Tlln, R5E. Lots 185, 186, 187, 188 Hiawatha at
HAWALLECK	Arthur		Jerome M. Chuchro, etal Richland Center Federal	W. Deed 436157	Nov 1979	15	8:30	MA	518 148	the Dells Sub. Vil. Lake Delton
HARDYNS		Michael G.	Savings and Loan Associat	ion Mtg	Dec	6	8:30	_AM	299	Lot 6 Beau Riverain North Sub Tn Spring Green
HARDYNS, Etal	David G	T	John C Rasmussen .	436500 W Deed	1979 Dec	31	10:00	AM	779	Lot 1 Cert Surv 1020 Vol. 4 Page 1020 in NEHNEH Sec & NWHNWH Sec 17 T8N R4E In Spring Green
IARTJE	_	Thelma E Marvin A	Farmers and Merchants Bank		1979 Dec	31	1:40	PM		Lot 1 Cert Suv. 1015 Vol. 4 Page 1015 in SE4NW4 Sec 15 T13N R3E
HARDYNS , Etal	David G		Frances A Wilson	436571 W Deed	197 Jan	9  4	8:30	AM	148 894	Pt $NE_{\frac{1}{4}}^{\frac{1}{4}}SE_{\frac{1}{4}}^{\frac{1}{4}}$ Sec 18 & Pt $NW_{\frac{1}{4}}^{\frac{1}{4}}SW_{\frac{1}{4}}^{\frac{1}{4}}$ Sec 17 T8N R4E
HARDING	Caroline M	Millard Jr	Patrick B Dougherty, etux	436577 Land Contr	1980 Jan		1:55		148	Lot 1 Cert Surv 501 Vol 3 Page 501 in NWHSEH Sec 16 T12N R6E
the r washington to the real state of the real s		Thelma	State of Wis. Dept. Ag.,	436595	1980	d			148	Pt. $S_{2NW}^{\frac{1}{4}}$ ; pt. $NW_{\overline{4}NE}^{\frac{1}{4}}$ ; pt. $SW_{\overline{4}NE}^{\frac{1}{4}}$ , Sec. 4, Tl2N,
HARTJE, etal		Marvin	Trade & Con. Prot., etal	Farm. Pres. 436728	Jan 198 Jan				149	R3E. $E_{\overline{2}}^{1}SW_{\overline{4}}^{1}$ ; pt. $SW_{\overline{4}}^{1}SW_{\overline{4}}^{1}$ , Sec. 33, T13N, R3E etc.
HARDING	Carolyn M	Millard Jr	Michael James Orvis, etux	Land Contr 436716	Jan   198		4:25	PM	166 149	Lots 42 Fox Hills HeightsSub Tn Delton
HARDYNS, Etal	David G		Ann M Sheehan	W Deed 436908	Jan 1980	11	.8:30	AM		Pt NE <sup>1</sup> <sub>4</sub> SE <sup>1</sup> <sub>4</sub> Sec 18 T8N R4E Tn Spring Green
HARDYNS	David G		George J Lackowski, etux	W Deed	Jan	22	11:40	AM	422	Pt Lot 15 Beau Riverain North Sub Tn Spring Green
HARDYNS, Etal	David G.		John C. Rasmussen	436955 Land Contr.	1980 Jan.	24	9:30	AM	149 604	Pt.NWLSEL, Pt.NELSEL, Pt. SWLNEL, Pt. SELNEL, Pt.NELNEL Sec.18; Pt.SWLNWL, NWLNWL, NWLSWL 17-8-4, et Lot 44 Fox Hill Heights in NELNEL SELNEL Sec 10
HARDING		Millard Jr	Adams Marquette Electric Cooperative	437004 Esmt	1980 Jan	)		-	149 673	Lot 44 Fox Hill Heights in NE L SE SE SE SEC 10 T12N R6E Tn Delton
HARDING	L	Millard	Adams Marquette Electric Cooperative	437005 Esmt	1980 Jan				149	Lot 42 Fox Hill Sub in NE $\frac{1}{4}$ Sec 10 tl2N R6E Tn Delton
viantamentologia i artiferente el m. e. em. e. e. e parece en nor e decentrologica el como en em. em. em. em. em. em. em. em. em. em.	Effie	Reginald	The Reedsburg Bank	437351 Mortgage	1980 Feb	20			150	
ASKINS		veginara		437402	1980		2:50		150	Pt Lot 3 Blk 37 City Baraboo form Adams
HARPOLD	Ella J	Thelma	Alan T Lien, etux	W Deed 437660	1980 Mar		1:00			Lot 4 & Pt Lot 5 Simon's Add Vil Prairie du Sac
HARTJE	made - monament and at a	Marvin	Town of Ironton	Q C Deed 437695	Mar   198		1:00	PM	758 150	Pt $N_2^1 N E_4^1$ Sec 4 Tl2N R3E
HARDING	Task	Millard Jr	Elton J Harvey, etal	Land Contr	Mar 1980		3:00	PM	798	Pt $SW_{\overline{4}}^{1}NW_{\overline{4}}^{1}$ Sec 33 Tl2N R6E (Cert Surv 226)
HARTJE	Iris Kenneth	Stephen T	Robert Dudgeon The Federal Land	Land Contr	Mar	18	8:30	AM		Pt SE <sup>1</sup> Sec 11 T13N R3E, etc
HARTUNG, Etal	Donald J, Dani Galen C	elJ Stephen J Randy L Robert J.	Bank of Saint Paul	437909 Mortgage			2:10	PM	151 152	Sastine; Swinei; Pt NWi Sec 25; Swi; Naneisei;
HARTUNG, Etal	Daniel J		Spring Green Farms	437910 Mortgage	1980 Mar	24	2:10	PM	151 156	$E_{2}^{1}NE_{4}^{1}$ Sec 26 & $N_{2}^{1}NW_{4}^{1}$ & $W_{2}^{1}NW_{4}^{1}NE_{4}^{1}$ Sec 36 T9N R3E of 4th Prin Meridain, etc.
HATZ, Etal	3	Robert	Hatz Farms, Inc	437959 Assgn L C	1980 Mar	26	8:30	ΛM	151	Volume 367 of Deeds on page 417
		Robert	1	437960	1980	1 .			230 151	
HATZ, Etal		Lorene	Hatz Farms, Inc	Assgn L C 437961	Mar 1980	26			231 151	Volume 389 of Deeds on page 116 S2SW4, pt NW4SW4, S2NE4SW4 Sec 19,TION,R6E, SE4
HATZ		Robert Lorene	Robert Hatz, etux	Q C Deed 437962	Mar 1980	26	8:30	AM	232 151	NE Sec 18, TION, R6E, pt NE SE Sec 24, TION, R5E, etc NW LWE Sec 18, pt W SW SE Sec 18, NE SE Sec 19,
HATZ		Robert	Robert Hatz, etux The Federal Land Bank	Q C Deed 438070	Mar	26	_8:30	AM	233_	pt wise sec 19, Nise ise , Nine swit Sec 19-10-6, et
IARMAN .		Paul W	of Saint Paul	Mortgage 438141			2:05	PM		Pt $N_{2}^{1}N_{2}^{1}$ Sec 6 Tlln R6E & Pt: $S_{2}^{1}SE_{4}^{1}$ Sec 31-12-6
HASHEIDER, Est	Howard C	- , ,,,,,	Shirley E. Hasheider	Abr FinJdg	1980 Apr	13	4:15	PM	151 508	$SW_{+}^{1}SW_{+}^{1}$ Sec 32; $SE_{+}^{1}SW_{+}^{1}$ Sec 32; $NE_{+}^{1}SE_{+}^{1}$ Sec 32; $SW_{+}^{1}SE_{+}^{1}$ Sec 32; $SE_{+}^{1}SE_{+}^{1}$ _{+}^{1}$ Sec 32; $SE_{+}^{1}SE_{+}^{1}SE_{+}^{1}$ Sec 32; $SE_{+}^{1}SE_{+}^{1$
ARDYNS, Etal	David G		Liberty Realty Group	438147 Assign.L.C	1980 Apr	4	8:30	AM	151 524	Reel 149 Image 604
ARTUNG	Galen	Lorna	First National Bank of Omaha, etal Co-trustees	108167 Fin. St.	1980 May	12	8:30	AM	FILED	Valley corner system, etc S2SW4 & NW4SW4 Sec 33-93
ARDER, Est.	Janice C.	TO THE PERSON AS THE CONTROL THE BOOM HELD THE THE PERSON HELD TO THE THE THE THE THE THE THE THE THE THE	William J. Harder	438739 Cert.Term.	1980	)	- 1		152 538	Lot 11 Blk. 2 Victoria W. Wheeler's Add. City Barab No lots 1 & 2 Blk. 13 City Baraboo form. Adams, etc
	oantee o			438770	1980		2:15		152	
IART		Ursula M.	Richard J. Radzak, etal	W.Deed 438961 W. Deed	May 1980 May	15	11:00	·	593 152 885	Lot 14 Chickadee Add. Lake Redstone Sub.
ARRINGTON	Earl J.	Thelma	Denyse Harrington Mantzura	438989	1980	1 1	3:10		152	Lots 9, 10, 45, 46 Dells Manor Unit 2 in Tn.Delton
ARTJE	A AND AND AND AND AND AND AND AND AND AN	Marvin	Louren L. Lewis, etux	Land Contr			8:30	AM	921 152	Lot 1 Cert. Surv. 1056 Vol. 4 Page 1056
AUSE		Lillian J. William A.	Sauk County Housing Auth.	439000 Mortgage		29	1:25	PM	153 19	Lot 2 Blk 41 City Baraboo form Adams
ART		William S.	Edna M. Hart	439138 Q C Deed	1980 June	5	2:15	PM	153 219	Lots 2 & 3,Blk 16, Orig Plat, Vil Prairie du Sac
ART	Edna M.		William S. Hart	439139 Mortgage	1980 June	5	2:15	PM	153 220	Lots 2 & 3,Blk 16, Orig Plat, Vil Prairie du Sac
ARDER	, , ,	William J.	William O. Harder, etal	439176 Land Cont.	1980 June		1:25		153	
	Donald J., Dan		J. Production Credit y L. Assoc. of Madison	439409 Mortgage	1980 June	)	8:30		153 585	Na lots 1 & 2, Blk. 13, City Baraboo form. Adams.  Saswii; Nwiiswii Sec 33, T9N, R3E Tn. Spring Green.
ARTUNG, Etal	Iris	Robert J., Rand	,	439721	1980	1 1		İ	154	Lot 11 Cottontail Estates loc SELSEL, SWLSEL
ARTJE	Kenneth Dawneen E.		Thorp Finance Corporation	Mortgage 439750	1980	d 1	8:30		117 154 147	Sec 11 & NE <sup>1</sup> / <sub>4</sub> NE <sup>1</sup> / <sub>4</sub> Sec 14,T13N,R3E, Tn laValle Lot 12 Blk l Peck's Add. City Baraboo in NW <sup>1</sup> / <sub>4</sub> SW <sup>1</sup> / <sub>4</sub>
ARMAN	Donald R.		Thorp Finance Corporation	Mortgage 439851	1980		8:30	· optionals/Millioneche ()	154	Sec. 36-12-6
ARTJE, Etal	Irma	Thelma E.	Lloyd E. Denman, etux General Telephone	W. Deed 440221	July 1980	18	9:30	AM	297 154	Lots 10 & 11 Blk 7 Vil. Ironton
ARDER	Kenneth H.	.	General Telephone   Company of Wisconsin	Esmt.	Aug	1.1	10:20	) AM		Pt. NW Sec 24, Tl2N, RhE In Reedsburg

LOCATE N	IAME BY	REFERENCE	TO	KEYTABLE	IN	FRONT	OF	THIS	SECTION.

### AND PRINTED   PRINTED	FAULTLESS RECORD INDEX	RANTOR				DATE	OF P	ECEPTIO	N		
March		GIVEN NAMES	GIVEN NAMES	GRANTEE	11					1. BOOK 2. PAGE	DESCRIPTION OF LANDS
Month   Company   Compan	SURNAME	A TO K	L TO Z			MONTH	DA1	HOUR	OF DAY		
Month   Company   Compan	TA DOTTIC	C	Willows Tu	Bearingly Construction Its		1980		77.).		154	7 - 12 Pil 26 Manual Providence P
Months   M	IARDING	Carolyn M.	Millard Jr.	Boardwalk Construction, Ltd			0	11.47	AM.	155	Pt. Lot 13 Blk 10 Moore & Drown's Add. City Bara
March   Marc	ARDING, etal	Edward K.	A rea con progress anniversal resolution and the contract of the second contract of the sec	Boris Sherstiuk, etal		Aug	14	9:45	AM		, , , , , , , , , , , , , , , , , , , ,
Martin   Love						II -	,,	30.00			Tal Ol Tale Windsig Col Many David at an
Commonwealth   Comm	IARDING	K. Parry		and_Loan_Association						155	
Michael D.	IASHEIDER		Marvin	Lois Hasheider	Q.C.Deed	Aug.	20	2:10	PM	314	Assessor's Lot 37 Blackhawk Assessor's Plat
### Strate   Britis of Wissonstall Superiors   Michael D.   Of Extract Newtons   Of Extract N	SHETDER		Lowell	Lois Hasheider	440499 Q.C.Deed		20	2:10	PM	315	Assessor's Lot 37 Blackhawk Assessor;s Plat
Michael D.   History C.   Household S.   Househol		Darlene			ent 440614	1980	<b>5</b>			. 155	
Michael   December   State	ARTWIG	Dermott		of Natural Resources		Aug.		11:45	5 AM		
Michael C.   Savings and Lean Association Notinges   Sep 13   Sep 13   Sep 13   Sep 14   Sep 15   Se	IARTJE	Paramothema continue p as as a sac as as as as as as as as as as as as as	Michael D.		Mortgage	Sep.	11	8:30	AM		Surv. 873 in SE <sub>4</sub> SW <sub>4</sub> Sec 2-12-4, City Reedsburg
March	DUALG		Michael G.			11		8.30	ΔΜ		Lot 6 Beau Riversin North Sub. Tn. Spring Gree
Serric A   Permera & Serrichata   Serricha	11110	en constitui librari deprilate à l'errore constituent en encontre con reconstituent de l'estre de l		bavings_and_boan_habociav.			-7.	_0.50	1111	156	Lot 2 The Windings in Gov. Lot 2 Sec. 25,
March   Service   Servic	RPER	George W.	Shirley A.	Wisconsin Finance Corporat:			19	9:30	AM		TION, R6E, Tn. Prairie du Sac
Description   Description	ASLER, etal		Sarah A.	Farmers & Merchants Bank			22	2:15	PM	448	Pt. lots 6 & 7 Blk. 6 Orig. Plat City Reedsburg
Millard   Mill		TI G	and the second section of the second			1980				156	
Serings and John Assoc	RKENSEE, ETAL	Henry C.					20	0:30	AM		
No.	RKENSEE, Etal	Henry C.	The state of the s		Mortgage	Sep	26	8:30	AM		Pt. $SW_{+}^{1}NE_{+}^{1}$ Sec 18, T13N, R2E
The lane	DDTMC	Camalim M	Millord Tm	The Poodshung Ponk			20	8.30	ΔМ	156	Pt. SENE Sec 32. TION. ROE (Lot. 8 Cert. Surv.
Mary   Service	INTING	Carorau W.		Trie veersnm.R paur	11						
ARBMAN   Personal Rep. 6   Lawrence   Trustee   Trustee   Contries W. 1   Charles W. 1   Charles W. 2   Charles	RTJE			Town of Ironton	Cert.Comp.	Oct.	3	8:30	AM	759	1
ARBMAN   Personal Rep. 6   Lawrence   Trustee   Trustee   Contries W. 1   Charles W. 1   Charles W. 2   Charles	RTMANN. Estate		Lvdia T.	Leonard R. Hartmann	441362 Abr. Fin. Jdom		3	3:20	PM	786	
Performant Rop. & Trustee   Circtions S. Hawes, Tr., etal	CONTRACTOR OF THE CONTRACTOR O	***************************************			441425	1980				156	
Orechoem S.   Bawes, Pr., et al.   Q.C., Deer of the Intelland Center Prederal   Margaret A.   Service   Recommendation   R		sonel Ren &		Phillip Harbach				8:30	AM		Pt. SEդnwդ, Sec. 32-9-3.
ARDURE   David G   Margaret A   Sevings & Come Association beforegoe   Sevings & Come Association beforegoe   Sevings & Come Association beforegoe   Sevings & Come Association before   Sevings & Come Association   Sevings & Come Association   Sevings & Come Association   Sevings & Come Association   Sevings & Come Association   Sevings & Sevings & Come Association   Sevings & Sevings & Come Association   Sevings & Sevings & Come Association   Sevings & Sevings & Come Association   Sevings & Sevings & Come Association   Sevings & Sevings & Come Association   Sevings & Sevings		_	11 45 666	Gretchen S. Hawes, Tr., et				8:30	AM		Pt. lots 8 thru 12 Blk. 32 Vill. Sauk City, et
William J.   William O. Barder, etux   Nily   Nove   100		A AND A COMMISSION	The continuous are the commissional continuous in management and an	Richland Center Federal	441673	1980				157	a , a 100 mm s , , a 10 mm s , , a 10 mm s , s , a 10 mm s , s , a 10 mm s , s , a 10 mm s , s , a 10 mm s , s
Militan J.   Militan O.   Harder, etux	ARDYNS	David G.	Margaret A.	Savings_&_Loan_Associatio			20	, o.:30	AM		Lots II & 12 Bik. / Orig. Plat vii. Spring Gre
MUNICAL   Cord	ARDER		William J.		W.Deed	Dct.	22	3:10	PM		Pt. lot 1 & 2 Blk. 13 City Baraboo form. Adams
ARTMANN Gordon Taelma E. Maryin A. Manfred Hachnel, etux Meryin  ARDER	Cail M.	William O.				22	3.10	PM	157 հ8և	Pt. lot 1 & 2 Rlk 13 City Raraboo form. Adams	
### The line S.   Maryin A.   Manfred Hachnel, etux   M.   Med   M.   M.   M.   M.   M.   M.   M.   M			William O.		442223	1980				COMMONWEAL THREE PARTICULAR PROPERTY.	
ARTVIE Naryin A. Manfred Hachnel, etux W. Deed higyff high high high high high high high hi	ARTMANN	Gordon	Mhelme F	Gordon Hartmann	H -	7	.17	2:20	PM.		Pt. SETSET, Sec. 16, Tl2N, R6E. Reel 117, Imag
	ARTJE			Manfred Haehnel, etux			28_	8:30	AM		SW TNE T, Sec. 22, T13N, R3E etc.
Note											
	HA1Z	. ACCEPTATION OF THE MATERIAL PROPERTY AND ANALYSIS AND A	Myrtie E.	Robert J. Campbell, etux						XXXXXXX	
ARTMANN Porrest D. of Wisconsin, Inc. w, Deed Dee, 22 2:30 PM 168 Frac, lot 3 Sec, 2, TGN, RME.  Barlene State of Wisconsin (1,1207) (Dept. of Natural Resources) W.Deed Dee, 22 39:15 AM 5:06 Pt. SISSR, Sec. 17, Tilm, NTE.	<b>XPAXXX</b> 2	e e me e no ne no ma estre de l'alle destror de distance de l'alle destroy	IXXXXXXXXX		XXXXXXXXXXXXXXXXXXXXXXXXXXXXXXXXXXXXXXX		XX.	83330	XAMAX		CABACCERD \$1000 \$1
Darlene   State of Wisconsin   1,46270   1,980   23   9,15   AM   1,50	ARTMANN	Forrest D.					22	2:30	PM	468	Frac. lot 3 Sec. 2. T8N. R4E.
						1980				159	
	RTWIG	Dermott		(Dept. of Natural Resource	B) W.Deed	Dec.	23	.9 <b>:</b> 12	AM	506	Pt. SETSET, Sec. 17, TLIN, R/E.
		F. N. ANGEL B. OF PROCEEDINGS OF AN ARE S ARE S ARE S	F MART MART HIS HOME AND AND AND AND AND AND AND AND AND AND								
			·								
	THE II PROPERTY OF A SAFETHER AND PROPERTY AND THE MOOFERS AND AS ADDRESS OF THE ASSESSMENT OF A STATE OF	AND AND THE CHROCOMOGRAPHIC COMP. FIRST CONTINUE AND ALL HE CO. P.									
	MARINE MANY PROCESS STANDARD FOR STANDARD CO. OC. OC. OS. OS. OS. OS. OS. OS. OS. OS. OS. OS	S MARINE STANDARD PROPORTION PROGRAMMENT AND AND AND AND AND AND AND AND AND AND	N - 10 PROTESTATION NA NO PROPER SUPERVISION DE . DE .CE E .CO SERVICIO ANNOTAN DE			and a strong-toning of the st					
					Allowed Property and the second of the secon					y pagaganan makadann amin'ny distrikatanaka ata	
	AND THE PROPERTY OF THE PROPER	and administrations are received for the administrational content at the experimental section of the content of	THE CHANGE OF PRODUCTION AND ASSESSMENT OF PRODUCTION ASSESSMENT OF PROPERTY.								
	III / All-Antiquenter/antiquenter concernité des contractes de seu aux Authorites concernités					,				AL MILES SAMESTER STORY ASSESSMENT STORY	
	ANTIGOTORIO ATTORI CONSOCIALISMO DELL'ARRA CONTRACTORIO DELL'ARRA		. IN CHILDREN AND MAN								**************************************
	maddissin registers in last of the title substitute dissess on that the first of response on				1	. 1 000000 00000				CANADA TO P 20 P 7 PRES AND AND AND AND	
		1100 F 100 010 010 010 0100 110 000 0000 F	a control of the control of			li		l		- militare memorale inche della constitution o	NO NEW CONTROL OF THE PROPERTY
									<u> </u>		
						-				271.007	
								-			
								-			



LOCATE NAME BY REFERENCE TO KEYTABLE IN FRONT OF THIS SECTION.

	FAULTLESS RECORD INDEX				II				π	H. C. MILLER CO., MILWAUKER Y-88384
<u> /</u>	SURNAME	GRANTOR  GIVEN NAMES  A TO K	GIVEN NAMES L TO Z	GRANTEE	1. NO. OF INSTRUMENT 2. KIND OF INSTRUMENT	DATE	OF RE	HOUR OF DE	1. BOOK 2. PAGE	DESCRIPTION OF LANDS
_		June James D.	Mary L.	Frank H. Haselwander-etux	   348193	1966			327	Part: Lot 2, Block 25, Original Plat of Sauk
	HENN	Emma J.	Wayne D.	Franz Wyttenbach	348274	Jan. 1966		8:30 AI	327	Part: $E_{2}^{1} NW_{4}^{1} NW_{4}^{1}$ , S21, T9N, R6E, Pt: $NW_{4}^{1} NE_{4}^{1}$
,	HENKE, ESTATE	Bernard T.  Alphonse Cha	m] ee		L.Contrac 348355	1966			327	S16, T9Ñ, RốE, EŤC.
	HENN, Etal	George	Laura M.	Julia O. Wiese	Sum-Set-Jdt. 348540	1966			327	See Record Part: NE4 SE4 SE4 of Sec. 11, T9N, R6E.
3	промус		Pearl Claridg Theodore	9	Q.C.Deed 348738	1966	i ı	10:35 A	ii •	Sauk_County
	HENR IKSEN	Arlene M.		Tom Claridge, Trustee Baraboo Federal Savings &	Agreement 349629	1966		3:30 PM	234	See Record $S^{\frac{1}{2}}$ of Lot 20, $E^{\frac{1}{2}}$ $S^{\frac{1}{2}}$ Lot 21, Block 3, W. H. Jacob's
	HERWIG	Elmer A.	Pearl Theodore E.	Loan Association Lloyd Stackman	Mortgage 349646 Asgmt Mtg.	1966		3:30 PM	221.	Subdivision, City of Baraboo, Except alley.  Assignment of Mortgage recorded in Volume 217 of Mortgages on Page 12.
	HEMMING	Edith V. Arthur P.	THOOGOLG IN	Bank of Prairie du Sac	349696 Mortgage	1966 May			234	Part Lot 1, Block 1, Village of Prairie du Sac
	HELLAND	Hans O.	Stanton P.	Edward W. Johnson etux	349722 Satn.	1966		.8:30 AM	234	
	HESSELGRAVE	Claude B.	ADD 186 1 CO 12 M W W AD 186 1 W	Alta I. Hesselgrave	349870 Rel.Tax Lie	∥1966 n May	13	ĺ	329 M 532	Pt: NE SW Sec. 36 Tl2N R6E City of Baraboo (S Interest) Release of Gift Tax Lien
• · ·	HETZEL		Marie A. Robert	Gene K. Hinze, etux	350142 W.Deed	1966   June	2	8:30 AM	330 56	Lot 15, Block 7, Dwinnell's Addition to the City of Reedsburg.
	HENTHORN	Geraldine J. Bobby G.	:	Farmers & Merchants State Bank, Wis. Dells	350170 Mortgage	73		8:30 AM	- 11	Lot No. 224, Second Addition to Hiawatha Sub., Lake Delton.
	HENTHORN	Geraldine J. Bobby G.		Farmers & Merchants State Bank, Wis. Dells	350228 Mortgage		9_	8:30_A		Lot 224, Second Addition to Hiawatha Subdivision according_to_recorded_plat,_Lake_Delton.
	HENRIKSEN	Arlene _Elmer_A		George_J. Wedekind, etux_	350552 W.Deed.	1966   June		1:30 PM	330 494_	Lot 3 Blk. 2. Peck's Addition to the City of Baraboo
•	HEIDRICH		William	Lake Redstone Dev. Corp.	350563 Q.C.Deed		30	10:00 A	III	NWA NEW NEW NEW SEC.13. SWA SEW Pt. SEW SEW SEW SEC. 12 T13N R3E. Pt: SWA SEW SEW SEW SEC.12 T13N R3E Pavalle
	HELLEM		Margarete Milford	Jack L. Hipke, etux	350628	1966 July	_5_	2:15 P	330 M. 564	Pt:_NW4_SW4_Sec11,_T9N_R6E
	HEXXX	X.K.M.S	X£R£Q	**************************************	WXXXXXX	XXXXX	8_	XXXXXXX	XXXX	ZK¥XXW¥XXXXXXXXXXXXXXXXXXXXXXXXXXXXXXXXX
	HESHIN, By Ex.	Aldes M	Mary J.	Pearson A. Spencer etal	350751 _ExDeed_ 351150	July	12	_1:45 P	330 M 653	Lot 7, Block 37, City of Baraboo, Formerly Adams.
	HEAD	Alice M. James R. Bernice		Northern Natural Gas	Easement	1966 Aug. 1966	4-	_8:30_AM		SE\(\frac{1}{2}\) SE\(\frac{1}{2}\) Sec. 9; SW\(\frac{1}{2}\)SW\(\frac{1}{2}\) Sec. 10; NW\(\frac{1}{2}\)NW\(\frac{1}\)NW\(\frac{1}{2}\)NW\(\frac{1}\)NW\(\frac{1}\)NW\(\frac{1}\)NW\(\frac{1}\)NW\(\frac{1}\)NW\(\frac{1}\)NW\(\frac{1}\)NW\(
	HEARN	Harry P.	Mark	Francis Baker Jr. etux	351227 W.Deed 351308	Aug. 1966		8:30 AM		Part N one-quarter Corner of Sec. 16, Tl2N, R3E;  Lot 9, Block 24, City of Baraboo, Formerly
	HERFORT, Estate		Randall H.	Joyce Meyer	Release	Aug. 1966	12	3:20 PM	331	Adams. (Release of Gift Tax Lien) Lot 9, Block 24, City of Baraboo, Formerly Adams.
	HERFORT, Estate		Randall H. Virginia	Robert D. Meyer	Release 351339	Aug. 1966	12	3:20 PM	331 542 236	(Release of Gift Tax Lien)
	HEIMLICH		William_H	Merton Fisher, etal	Mortgage	Aug.	3 I	2:20 PM	438_ 236	Pt: St SW1 Sw1 Sec. 6 Tiln R7E. SE1NE4 Sec. 3, T13N, R2E; NE4SW1 Sec. 2, T13N, R2E;
	HERREWIG	Helen C.	Orlo A.	State Bank of Cazenovia	Mortgage	Aug. 1966	22	8:30 A	M 483 332	Part SE2NW Sec. 2, Tl3N, R2E;
	HENDRICKSON	John Jr.		John J. Henrickson Jr.etu Baraboo Closed Circuit	351529	Aug. 1966	23	3:1,5 PA	332	Pt: SW corner SE's SW's Sec. 2, Tl2, R7E, Tn. Fairfield
	HELMBRECHT	Anna L. Joan E.		Television, Inc.	W.Deed351546	Aug.	25	1:00 PM	1 29	Part NE Corner S SW4NW4SE4 Sec. 26, Tl2N, R6E.
	HEDGES	John P. Joan E.		Baraboo National Bank	Mortgage	Aug.		11:00 A		
		John P.	Same P	Harland H. Hill etux	Mortgage 351636	1966			332	Lot 11 Block 6 Moore & Drown's Add., City Baraboo.
			Sara R. icia C., Bobett		F. Jdt.	1966		8:30 Al	332	Lots 10 & 11 Block 2 Plat of Fern Dell.
	HELLAND, Etal, By Co	Stanton Peter Harry	OTTAGE L.	Riverview Boat Line Irma Smith	Ex. of Leas	1966			332	Volume 273 of Deeds on Page 303
	n commente de la commente de la proposition della proposition della proposition della proposition della proposition della proposition della proposition della proposition della proposition della proposition della proposition della proposition della proposition della proposition della proposition della proposition della proposition della proposition della proposition dell	*		Bessina Field, now	Q.C.Deed_ 351880	1966		11:25	332	Lot 5 Block 16, Village of Ironton
	HENGSTLER	Harry Edith C. F.		Bessina Newcombe	Affidavit 352000 Easement	1 1966	1 1	_11:25 8:00;Al	332	Lot 5 Block 16, Village of Ironton
	Committee on the charge programs of the committee of the	Erna Elmer	Raymond Lucy	John F. Keller, etux ,	352175 W.Deed	1966		9:20 A	333	S\frac{1}{2} SW\frac{1}{4} Sec. 26, T12, R5.  Lot 6 Block 1 Schulz's Sub. of that part of E\frac{1}{2} NE\frac{1}{4}  SW\frac{1}{4} Sec. 11, T12N, R\text{1E}, Town of Reedsburg.  Part SW\frac{1}{4} NE\frac{1}{4} Sec. 29; NW\frac{1}{4}SE\frac{1}{4} Sec. 29; Part NE\frac{1}{4}SE\frac{1}{4}
	HERWIG		Theo. Pearl	William E. Wolfe, etux	352180 W.Deed	1966		10:55 A	333	Part SW NE Sec. 29; NW SE Sec. 29; Part NE SE Sec. 29; All Tl2N, RLE.
		Edith R.	Lawrence	Elmer G. Johnson, etux	352329	1966		8:30 Al	333	
	HELMBRECHT	Ella		Donald L. Helmbrecht	352585	1966	.	4:30 PM	333	Pt: SE% NE% Sec. 28, T106N R16W Dodge Co. Minn.
	HERRIOTT		Mary R.	Baraboo National Bank	Q.C.Deed 352696 Mortgage	1966 Nov.	1 1	10:40 AM	238	Part NE-NW Sec. 36. Tl2N. R6E City Baraboo.
	HEIMLICH, Etal	Gordon, Emma,		Donald Halweg, etux	352810 W.Deed	1966 Nov.	29	1:30 P	333 M 698	$E_{2}^{1}SE_{4}^{1}$ ; $SE_{4}^{1}NE_{4}^{1}$ Sec. 31, TilN, R7E; Part SE Corner $SW_{4}^{1}NE_{4}^{1}$ Sec. 31;
	HESS	Edward L.	Marlene	Spring Green Farmers State Bank	352936 Mortgage			2:45 P	238 M 202	Part NE <sup>1</sup> / <sub>4</sub> NE <sup>1</sup> / <sub>4</sub> Sec. 8, T9N, RhE;
	HESS	Edward L.	Marlene	Wisconsin Department of Veterans Affairs.	352937 Mortgage	1966 Dec.	8	2:45 P	238 4 205	Part NEANE Sec. 8, T9N, RLE;
	HENTKE, Etal	Alice W.		Gerald W. Mlsna, etux	353348 W.Deed	**		8:30 AM	ff	Part SW4SW4 Sec. 22, Tl3N, R3E.
	HENGSTLER, Estate	Charles F.		Gordon H., Hengstler	353402 W-CertPro.		24_	_10:30 A		Will, Cert. Pro. Fin. Jdgmt. Agreement SW4 SW4 & SEA SW4 Sec. 26 T12N R5E
	HELLEM	Adeline	Margarete Milford A.	Farmers & Citizens Bank	353404 Mortgage	1967   Jan.   1967		3:35 PM	238 611 335	Part Lots 1, 2, & 3, Block 2, Jacobs Subdivision & Replat in the Village of Prairie du Sac (Pt of Alle Part Lot 20; Lot 21 Block 3 Owen's Add. Vil. Prairi
	HENKE	Durlin P. Doris,	Raymond	David E. Osterfund, etux	353571 W.Deed 353746	Feb.	8	9:15 A	60	Part SE4NE4 Sec. 1-9-6.
	HEHE NBERGER	Erna, Howard	9	Nature Conservancy, Inc.	W.Deed.	***	20	8:30 AM	335 264	SW4SE4 Sec. 6, R5E; NW4SE4 Sec. 6, R5E; NE4SE4 Sec. 6, R5E; NW4SW4 Sec. 5 R5E; SW4SW4 Sec. 5 R5E; Pt. Lot b Blk 5 City of Barabas Old Plat
	HENDRICKSON	Bernice E. Fredolph A.		Robert J. Parrish, etux	353870 Mortgage	1967 Mar.	2	9:00 AM	239	Pt: Lot 4, Blk 5, City of Baraboo, Old Plat
		1				-	, ,		1*	

FAULTLESS RECORD IND DATE OF RECEPTION 1. BOOK . NO. OF INSTRUMENT DESCRIPTION OF LANDS GRANTEE GIVEN NAMES . KIND OF INSTRUMENT 2. PAGE SURNAME MONTH DAY HOUR а то к 354043 4:35 PM .570 Pt: NE4.SW4, NW4 SW4 Sec.21, TllN R5E In. Freedom. William ∙M. James R. Michel, etux Mar. 17 HEIKE Eleanore L W.Deed: Dorothy 354221 1967 239 Pt: Wa NEA NWA; Pt: NEA NEA NWA; Sec. 5, Tlin B6E. HEATH The First Nat'l Pk & Tr.Co  $^{
m Mortgage}$ -485 George H. Apr. 239 Lots 7,8,9,10,11, & 12, Blk 39, Village of Lake Doris J. 354266\_ 1967 1:00 PM Delton, formerly Norris \_546 HEINZELMAN\_ The Baraboo National Bank Apr. 239 354308 1967 Household Finance Corp. Mortgage | April 11 8:30 HEIKE William M. Eleanor L. AM. Part SW4SW4 Part NW4SW4 Pt E4SW4 all 21-11-5. 595 54361 1967 336 Virginia Helland Lucke, HELLAND. Estate Oliver P. Part SW4SE4 Sec. 4, Tl3N, R6E; etc.... April 13 8:30 F.Jdt. 192 210 North 99 feet of Lots 1 and 2, Block 2, Baraboo 354608 1967 Thorp Finance Corporation HERMAN Frank R. Mary A. Heights Addition, Gity of Baraboo. Mortgage May 2:30 PM 80 .354618. 1967 336 Florence M. ·W.Deed. 2\_ 8:30 AM Arthur J. Behnke, etux: 47.7 May\_ Pt: Outlot 2 Titus! Add to City\_of Reedsburg. HERRING. Andrew: .354667 ... 1967 .336 -546. **33**6 HENRY rank L. Viva E. Warren V. Beal, etux and Cont.\_\_\_\_354830\_\_\_\_ May \_2:30 Pt:\_Lot\_12,\_Blk-2,\_Warren's-2nd-Sub.-City-of-Baraboo 1967 H EHENBERGER. W.Deed \_ 16 2:40 Pm \_703 Part St SE Sec. 1-9-6 Raymond George A. Goerks, etux May Erna --35486**3**--1967 -336 HEHENBERGER Leon N. Breunig, etux Erna Raymond Pt: Sl SE Sec. 1-9-6 W.Deed 355063 737 .337 .192 E'z SE'4; SE'NE'4 Sec. 31, TllN, R7E; ETC.......
Lots 8, 9, 10, W 39 feet of Lot 11, Block 4,
Moore & Drown's Add., City of Baraboo. May 2:45 PΜ HEIMLICH, Estate Emma Heimlich, etal Herman F. Jdt: 240 1967 Bernice E. First National Bank and 8 ~587 HENDRICKSON 3:00 .PM Fredolph A. Trust Co. of Baraboo Mortgage June Colleen 337 1967 355213 HECK Eldon Town of Spring Green West 4 rods E NE Sec. 31, T9N, R3E; Q.C.Deed June 12 8:30 AM .342 Gordon 355202 1967 337 Max Heimlich, E's SW4SE4 Sec. 30, Tlln, R7E; HEIMLICH, Etal Q.C.Deed 12 8:30 AM Emma Robert June 330 240 Lots 8, 9, 10 and W 39 feet Lot 11, Block 4, Bernice E. 355220 12 2:30 PM Robert E. Judson HENDRICKSON Fredolph A. Mortgage June 620 Moore and Drown's Add. City of Baraboo 355227 Bernice 1967 354 Frank Husker, etux Mark June 13 8:30 AM Part NW4 SE4 Sec. 35, Tl2N, R3E; Town Ironton HEARN Harry L.cont. Pt: NW NW Sec. 7 T8N RLE. . 355**3**88. 1967 337 June 23 1:20 PM Pt: NW cor. NE NW Sec. 7 T8, RLE HERER Claudine M. 541.  ${ t Leonard\_C}_{ullet}$ Everett R. Wood, etux Land\_Cont. 337. --355471--1967 June 29 11:0d AM .608.. Pt: NW1 NW1 Sec. 1 TllN R6E. Sophia HEMBERGER Reinhardt Quindt, etux Land\_Cont. \_\_ 355472 . 1967 337 HEMBERGER, Estate Sophia Lillian\_Quindt,\_etal\_ Order. June 29 11:00 AM 611 Lots 7 & 8 Blk 1, Hill's Add City of Baraboo Edith V. 337 355541 1967 682 HEMMING Pt: SE NW Sec. 12 T9N R6E Sauk City. Tn Prairie o Arthur P.= <u>Phillips Petroleum Comoan</u> Lease\_ July 1967 355542. 337 Edith V. HEMMING Arthur P. 5 4:00 PM .684 Pt: Gov. Lot 4 Sec. 4, T13N R6E. Phillips Petroleum Company Lease. 355667 89 HEMBERGER, Est. by Ex. Sophia Lillian Quindt, etal . Lots 7 & 8, Blk 1. Hill's Add., City Baraboo. Ex.Deed July 14 2:35 PM .355980. 1967 .384 HENKE Melvin\_E. W.Deed. Pt: NEW SWA Sec. 2 TION R7E Village of Merrimac Dorothy Harley\_I. Hicks\_ 1.8:30.IAM 355992 W.Deed 338 HENKE George Ernest Tina M. Warren R. Schultz, etux Aug. 3 11:45 AM 397 Part NE SEC. 16-T13N, R6E; 1967 338 Land in Village of Merrimac. 356017 HENKE Etal Melvin E. Alphonse 🚱 Henke, etal 419 4 2:00 PM See Record. \ffidavit Aug. 242 1967 356511 \_11 8:30 AM .247 Pt: Wa SW4 Sec. 23, T12N R3E. Anona L. State\_Bank\_of\_Cazenovia Mortgage: Sept. SWA SEA Sec.1; Sh SEA NEA Sec. 2; What NEA Sec.12; 339 --356517--1967 \_156\_ Pt: SE4 NE4 Sec.12; Pt: SE cor NE4 Sec.12 all Tlow R5E HESS, Etal\_ Raymond, Walter Linus Schwartz, etux \_W.Deed Sept | 11 2:30 PM 242 . 356937. 1967 William HEIMLICH Melvin W. Flentje, etux 0ct. -60**1** Volume 226 of Mortgage's on page 378-\_Satn.\_ 357047 \_9 1:45 PM Vada LaRose 242 696 Lot 21, Block 2, Victory Heights Add. to Baraboo. The Reedsburg Bank Oct. 17 HENDERSON. Ralph Mortgage |8:30 | AM 357111 340 1967 Frank J. Sheahan, etux HEARN Bernice Mark 23 NW SW Sec. 31, T12N, R3E; (34 3/5 Acres) L.Cont. Oct. Colleen M. 357276 1967 HECK Eldon D. Howard Reynolds, etal 31 2:10 Part NE4; Part No SE4; Part So SE4; All Sec. 30 PΜ Mortgage Oct. E's NE'z: Part NM' NE' Sec. 31, All 340 357341 Lillian Quindt, etal Nov. 2 3:30 PM HEMBERGER, Estate Sophia: 289 Part NW4NW4 Sec. 1, TIIN, RoE; etc.... W-CP-F.Jdt. 357347 W.Deed 1967 340 Lots 13 & 14, Block 14, Dell Creek Sub. Vada R. Duane R. Washburn, etux Nov. 2 4:35 FM 300 HENDERSON, Etal 340 357370 W.Deed Part Lot 12, Black 2, Warren's Second Sub., 1967 Frank L. Viva E. Warren V. Beal, etux 6 4:10 PM 323 Nov. City\_of\_Baraboo.\_\_ 2113 237 now Vil. West Baraboo; 1967 Inez O. 357397 W≥ Lot 4; All Lot 5, Block 18, Vil. Lyons, First Nat'l. Bk. & Tr.Co. Nov. 7 3:40 PM HEAD, Etal Bert L. Mortgage 243 357456 1967 Satn. Volume 230 of Mortgages on page 475 HEBER Nov. 13 11:45 AM 293 Ray Maroney, etux. .357701 1967 340 HELLAND lans 0. Patricia C. Riverview Boat Line 30. 8:30. AM W.Deed Nov. ..638. Pt: Fraction 2, Sec. 9-13-6, etc. 357704 1967 340 Pt: Frac. 2, Sec. 9-13-6, etc. Pt: SW4 SW4, NW4 SW4; Pt: E SW4 all Sec. 21-11-30 8:30 AM HELLAND Bobette M. W.Deed 644 Stanton P. Riverview Boat Line Nov. 358173 1968 244 173 341 Household Finance Corporation Mtg. Jan. |11 | 8:30 AM Eleanor L. HEIKE\_ William M. 358174 1968 404 Pt: NE SW Sec. 2, TION R7E Village of Merrimac HENKE Dorothy Bobette(Mrs W.Deed 358192 Melvin E eter) Patricia Jan Robert R. Jaeger, etux 341 1968 HELLAND, Etal Wisconsin Power & Light Co Jan. 12 8:30 Hans 0. Stanton P. Easement Part SW4 SE4 Sec. 4, Tl3N, R6E; Pure Oil Division 358212 1968 341 Pt: NE4 NW4 Sec. 7, T8N RhE Town of Spring Green. 15 9:50 AM 443 Claudine Union Oil Co. of Calif. HERER, Etal Leonard C. Agreement Jan. NW4 SW4 Sec. 31, Tl2N R3E, being a fraction about 358226. 1968 HEARN Bernice. Mark\_ Frank J. Sheahan, etux. W.Deed 16 8:30 AM .463. 34.3/5 acres more or less. Jan. 1968 358404 .341 HEARN W.Deed Feb. 1|8:30 AM \_643\_ Lots:4,5, & 7, Blk ll, Trig.Plat, Village of Fronto Bernice. Mark. Harry Hearn 358405 1968 341 HEARN 61.5 341 701 Lot 6, Blk 10 Orig. Plat, Village of Ironton.
(Mutual Cancellation Agreement: V. 337 P. 682; Harry helma Mark Hearn Feb 8:30 / W. Deed 358462 Edith V. Arthur P. HEMMING Phillips Petroleum Co. Part SE NW Sec. 12, T9N, R6E; Town Prairie du Sac (Mutual Cancellation Agreement: V. 337 P. 684 Can Agmt. 6 10:00 ΛM Feb. Edith V. Arthur P. 358463 1968 341 HEMMING Phillips Petroleum Co. Feb. 6 10:00 AM 703 Part Gov't Lot 4, Sec. 4, Tl3N, R6E; Can. Agmt.

The second secon	FAULTLESS RECORD INDEX										H. C. MILLER CO., MILWAUKEE - Y-88757
	SURNAME	GIVEN NAMES A TO K	GIVEN NAMES L TO Z	GRANTEE	1. NO. OF INSTRUMENT 2. KIND OF INSTRUMENT	l	OF RE	ECEPTION HOUR	PART OF DAY	1. BOOK 2. PAGE	DESCRIPTION OF LANDS
	HENDRICKSON		Marion	Laura Mae Scott	358526 W.Deed	1968		8:30	A 3.6	342	parcel of land located in Block 19, Original Plat, Village of Lake Delton.
	HEAD	Inez O. Bert L.		Baraboo Federal Savings and Loan Association	358642 Mortgage	Feb 1968 Feb	Ī		1	21.1.	Lot 2, except W 40 feet thereof and all of Lot_3, Rivercrest Sub., City of Baraboo.
	HENSEL	Eva		Kenneth . Hanson, etux	358662	1968	İ	,		342	SE NWA, NEW SW Sec. 23, Tl3N R6E. Pt: SW cor SW NEW Sec. 23, Tl3N R6E.
	HENDRICKSON	Bernice E. Fredolph A.		First National Bank & Trust Company of Baraboo	W.Deed 358732 Mortgage	Feb. 1968 Feb.		8:30 1:45	il il	158 <b>51</b> 8	Part Lot 4, Block 5, City of Baraboo, Old Plat
	HENDRICK <b>S</b> ON	Bernice E. Fredolph A.		Robert J. Parrish, etux	358733	1968 Feb.	i	1:45	ii	244	Part Lot 4, Block 5, City of Baraboo, Old Plat.
	HENDRICKSON	Bernice E. Fredolph A.		First Nat'l. Bk. & Tr., Co.	358837 Mortgage	1968 Mar.	7 2	2:15	PM	244 573	Part Lot 4, Block 5, City of Baraboo, Old Plat.
	HENDRICKSON	Bernice E. Fredolph A.		Robert J. Parrish, etux	Mortgage	1968 Mar.	7 2	2:15	РМ	2111 576	Part Lot 4, Block 5, City of Baraboo, Old Plat.
	HENKE .		Dorothy Melvin E.	Erna Henke	359117 W.Deed	1968 Apr.	1[8	8:30	AM		Pt: NE SW Sec. 2, TION R73, Vil. of Merrimac.
of the will be a sound an experience of the same about the same and th	<b>K</b> BAN	XXXXXXXXXXXXXXXXXXXXXXXXXXXXXXXXXXXXXX	r monte companie agric - termine e * transmission in train	KANKXMKXKHAKHXAXHX XZAK	%%%%% %%%%	XXXX	x _ k	& XXXX	XX		**************************************
	HENRY	Frank L.	Viva E.	Baraboo National Bank	Agreement	1968 Apr.	1 2	2:10	PM		Part Block 2, Warren's Second Sub., City Baraboo.
	HERR		Wilma Leonard M.	Baraboo National Bank Baraboo Federal Savings	Mortgage	1968 Apr.	4	1:55	PM		Lot 4, Block 11, Vil. Lyons, now Vil. W. Baraboo
The second secon	HEHENBERGER	Herman G.	Lorraine R. LaNita I.	& Loan Association	359195 Mortgage 359256	1968 Apr. 1968	4 3	3:45	PM	245 80 245	Lots 8, 9, E 10 feet Lot 10, Block 1, Formerly Vil. of Bloom, now Vil. of North Freedom.
THE R. P. LEWIS CO., LANSING MICH. LANSING MICH. LANSING MICH.	HEMBERGER		Patrick L.	Farmers & Merchants Bank	Mortgage.	Apr.	9[8	8:30	АМ	132	Lot 5, Block 6, Dwinnell's Add., City Reedsburg.
	HEMBERGER		LaNita I. Patrick L.	State of Wisconsin, Dept. of Veterans Affairs	359257 Mortgage 359337	1968 Apr. 1968	9	8:30	AM	245 135 343	Lot 5, Block 6, Dwinnell's Add., City Reedsburg.
	HEIDRICH, Estate		William R. Kathleen A.	Esther A. Heidrich	Jdt-SumSet		1.6	10:50	AI	36 245	Part. SW4SE4 SE4SE4 Sec. 12, T13N, R3E; Pt lot 8 Pt lot 9, Block 2, Lachmund's Add., Vil.
	HEGERFELD, Etal		William H.	Farmers & Citizens Bank	Mortgage 359459	Apr. 1968	22	2:15	PM		Sauk City; Lot 6 Blok 26 Vil. Sauk City., etc  Lot 11, Block 10, Except west 60 feet, Original
***************************************	HEBER	Claudine M.	L. C.	Floyd W. Robson	W.Deed 359915	Apr. 1968	25	3:00	PM	169 343	Plat, Village of Spring Green.
	HERRIOTT	John M.	Mary R.	M. W. Million	W.Deed 359993	May   1	27	8:45	AM	596 343	Part NE NW Sec. 36, Tl2N, R6E, City Baraboo.
	HETZEL, Etal	Josephine		Robert V. Schweiss, etux	W.Deed 360250		3	1:25	РМ	664	Lot 6, Blk 2, Village of Plain. Lots 3 & 4, & the W2 of Lot 2, Blk 8, Orig. Plat_
	HEITKE, Estate			Max H. Heitke	Cert.of Ter 360300	n.June 1968					Village of Lyons, now Village of West Baraboo.
1, - 1, - Mar 1 1 1 1 1 1 1 1 1 1 1 1 1 1 1 1 1 1 1	HESS	John	Margaret	Louisa Hess	Q.C.Deed 360336	June 2			II.	344	Elssela Sec. 28; Wis NW as Was Sec. 27, All T9N, Rue; Lots 3 & 4, W 1/2 of Lot 2, Block 8, Original
	HEITKE HENKE	Erna	Max H.	Lewis Ganser, etux Melvin E. Henke, etal	W.Deed 360400 Affdt.	1968	i	2:35	İ	249 344 320	Plat, Vil. of Iyons, now Vil. of West Baraboo.
	HENKE	Erna		Arnold H. Schoville, etux	360401	June 1968			- 1	344	Part NE' SW Sec. 2, TION, R7E; Vil. Merrimac
	HERNDON -	Eunayne A.		- · · · · · · · · · · · · · · · · · · ·	W•Deed 360428	June   2		1		321 246	Part NE SW Sec. 2, TION, R7E; Vil. Merrimac
	HELLER .	Glenn A. Charlotte A.	Max R.	Clara Puttkamer  Howard Heller, etux	Mortgage 360474 Mortgage	June 2 1968 July		-	-   .	246	Els SW Sec. 13 & NE NW Sec. 24, T12N R6E Pt: SE Sec. 9, T12N R4E.
	HEGIEY		Sarah C.	Baraboo National Bank	360543 Mortgage	1968		10:45	- 11.	246	Part SE SW Sec. 35, Tl2N, R6E;
	HEARN	Harry P.		Harry P. Hearn, etal ,	360546 Affdt.	1968		11:55	- 11.	344	SENE; SWNE S'z NW'z NE'z Sec. 15, Tl2N, R3E;
	HEARN .	Harry P.	Mark	Harry P. Hearn, etal	360547 Affdt.	1968		1:55	- 1.	344 460 344	E Sw Sec. 10, Tl2N, R3E; Town of Ironton
	HEARN	Harry P.	Mark	Harry P. Hearn, etal	360548 Affdt.	July	8 1	1:55 A		461	E's NW Sec. 15, T12N, R3E; Town of Ironton  (Affidavit of Adverse Possession)
	HEARN	Harry P. Bernice		Harry P. Hearn, etal	360549 Af.Ad.Poss.	1968 1968	8 1	1:55	MA	344 344	SE Sec. 15, T12N, R3E; Town of Ironton
	HEARN	Harry P.	Mark S. Thelma	William R. Haley, etal	360550 L.Cont.	July	8 1	1:55	MA	463	SE Sec. 15-12-3; E SW Sec. 10-12-3; E NW 15-12-3 SE NE 3; SWE; S NE SE SEC. 15-12-3;
	HENRY, Etal		Tillie	Sumpter Hill Gemetery A <sub>c</sub> sociation	360586 Q.C.Deed	1968 July 1968	9	11:20	AM	344 497 344	Pt: SE4 SW4 Sec. 22, TllN R6E.
	HENKE	* *	Melvin E.	Donald R. Deem, etux	360684 W.Deed	July 1		4:00F	- 11	<i>579</i> .	Part SE M N Sec. 2, TION, R7E; Pt. of Lot 4 and Lot3, Block 4, Original Plat of
	HENKE, Estate		Vernon	Roger Henke, etal		July 1 1968	7 B	:55 F	M	344 638 345	Village of LaValle, Sauk County, Wis.
.··	HENKE, Etal	Anona	Roger	Justin "rug, etux -	W.Deed		12 9	9:10	AM	253 <b>346</b>	Pt: Lots 3 & 4, Blk 4 Orig Plat Village of La Valle.
	HENTZEN	Erwin A.	Marian A.	Vaughn E. Armer, etal	W.Deed	Sept. 1 1968	6	8 <b>:</b> 30 A	M	J12	Pt. W. Section 15, T 13 N, R 6 E, etc. (Being part of Lot 5h Assessor's Plat Vil. of LimeRidg
	EHENBERGER	Elmer	Lucy Norlene	La <sup>V</sup> erne <sup>M</sup> ueller, etux	W.Deed	Sept. 1968	19 4	1:25	РМ	119 _248	Pt: NE4 NE4 Sec. 5, TllN R3E, Village of ime Ridge
· • • · · · · · · · · · · · · · · · · ·	HERMANSON, Etal		Richard H.	Lake <sup>R</sup> edstone Dev. Corp. Lake Redstone Development		-	2	3:45		297 248	ots 6,7, & 10 Catbird Add to Lake Redstone Sub.etc.
		Joanne W.	homas J.	orp.	Mortgage 362319	Oct. 1968	2	3:45 F	M	301 346	Lot 51 in Cathird Add to Lake Redstone Sub. etc.
		Edwin		Ronald C. LeMoine, etux	W.Deed 362342	0ct 1968 0ct		4:50	- 11	1,80 <b>21</b> 8	Pt: NEA NWA Sec. 33, T12N R5E.
1 44	HETLINGER	John E.	Louise M.	Lake Redstone Dev. Corp.	Mortgage 362421	1968	-		1.	_5748 7476	Lot 4, Gull Add. to Lake Redstone Sub.
The state of the s	HENRY		Robert_Hjalma	· .	Satn. 362422	0ct. 1 1968			II.	513 248	Volume 206 of Mortgages on page 433
	HENRY, Etal HENRY	Hugh Axsel		Hjalmar D. Bruhn, etal	Satn. 362423	0ct. 1 1968	l		ĺ	514 248	Volume 206 of Mortgages on page 433
			Roger W.	Hjalmar D. Bruhn, etal.  Archie R. Thomas, etux	Satn. 362575 W.Deed	Oct. 1 1968 Oct.		1·35 A	Π.	347 5	Volume 206 of Mortgages on page 433  Part Assessor's Lot 239, City Reedsburg.
	HESSELGRAVE, Est.	Alta I.		Dorothy Josephine Bohannon	362790 F.Jdt.	1968		10:25	·	347 191	Part Assessor's Lot 239, City Reedsburg.  Part NE SW Sec. 36, Tl2N, R6E; City Baraboo.
Non-the-relative to the production of the second control of the second control of the second second of the second		The complete the substitution of the complete transfer to the complete transfer to the complete transfer to the complete transfer to the complete transfer t									TOLO MAY DWA DOOR DOS TIENS HOBS OTOY BATADOOR

## According 19   Printing 19		FAULTLESS RECORD INDEX										H. C. MILLER CO., MILWAUKEE - Y-88757	
### PITEST, Market ### Care No. 10   10   10   10   10   10   10   10			<del> </del>	GIVEN NAMES L TO Z	GRANTEE		1	i –		PART DF DAY		DESCRIPTION OF LANDS	
EUTIL   Little   Li		нечку	Frank L.	Viva E.	Warren V. Beal, etux	Satn.	Nov.		11:00	AM	159	Volume 243 of Mortgages on page 214.	
Transport   Commence		HETZEL, Estate.	Alois		Clara Hetzel	ert.Term.	Nov.	19	11;55	AM		Land in Village of Plain, See Record	
STRICT   Column   C		HERBERT, Estate	• • • • • • • • • • • • • • • • • • • •	Olga M.	Walter J. Herbert	ert.Survivo:	Nov.		8 <b>:3</b> 0	AM	389		
Accordance   Colored   C	-	HERRIOTT		Mary R.		W.Deed .	N <sub>ov</sub> . 1969		8:10	.AM	437 249	Pt: Lot 1, Lehman's Add to City of Baraboo.	
March   Control   Contro						363602	F1				378	Pt:NE% SE% Sec. 9-9-4 SWNE; NWNE; NENE; SENW; with exceptions, All in	
Section   Process   Proc		and the second second		William M		363683	1969	i ` '	· · · · ·			SW SW 4, Part NW 5 SW 4; Part E SW 4, All in Sec.	
According   1.   1.   1.   1.   1.   1.   1.   1					- · · · · · · · · · · · · · · · · · · ·	363783	1969	<b>†</b>	,	li	348		F.
Description   Description				hourse	,	36393.8	1969				348		
The Fight State of Lo. 0. The Company of Parish (1985)   1900			Erna	the contract of the contract o					2:15	PM	3/19	Streiner Naser, Pt. Swa New Sec. 18, Tlln, R5E	
RECORDSON   Local L.   Roger V.   Murchey J.   Murchey					The First National Bank ar	d 364500	1969						
RECORD   1.		HELMBRECHT	Donald L.		Trust Company of Baraboo	Mortgage	Apr.	2	10:00	AM	680 251	Lot 7 Blk 22 City of Baraboo, form. Adams., Pt:NW4	SE½ 26-12-6.
SHINGE   Linear   Descript   De	- 1	HE BER	Ampæ	L. C.	Ray Maroney, etux	Satn.	Apr.	9	3:00	PM		Volume 244 of Mortgages on Page 70.	
RECORD   Data		HENDERSON .			Harley J. Henderson	L. Cont.		20	9:55	AM	226	W NW Sec. 32, Tl3N, R2E;	And the second s
Self-Note:   Sel		HENKE	Anona L.	Roger W.	The Reedsburg Bank .	Mortgage	May				62 <b>1</b> 350		k
SERVICE   Lawrence   1		HERFORT, Est. By Ad.		Rodney C.	John P. Biwersi	Ad. Deed.			2:10	PM		2, H.H. Potter's Add., City of Baraboo.	
Milling		HERFORT, Etal			John P. Biwersi	W.Deed	June	6	2:10	PM	493		
STRICKY, State   Lowers St.   State   Lowers St.   State   S		HELLER	Charlotte	Max	Farmers & Merchants Bank	Mortgage	June	13	8:30	AM	92	Lot 12, Block 10, Clark's Second Add-City Reedsbur	g•
REFURENCE   Section   Decision		HERFORT, Estate			Edith R. Herfort	ert.Pro.Wil	June 1969	17,	1:30	PM		Certificate of Probate, Will - See record.	
The color of the		HEHENBERGER	Gordon, Betty	Herman G.	Household Finance Corp.	Mortgage	June				216	Bloom, now Vil. of North Freedom.	and the second s
Margare   Marg		HERFORT, Etal	Alvin L.		Harold A.Schubring, etux	W.Deed	July	1_	10: 15	АМ	52	Drown's Add to City of Baraboo.	
Description   Allon C.   Local Language   Soci		•		•		W.Deed	July 1969	1			351	Lots 3,4,5, Blk 15 & Lots 10,11 & 12, Blk 14,	
MENCE   Libert   Lowernee   Comm. Talephone Co. of Miss   Section   1969   19				Suzanne		366044	1969				351	Lots 1,2,3, & 4, Block 2, Victory Heights	
REPORT, Estate						366171	1969				351		
NETZEL   Clear   Lawrence   Cont.   Clear   Cont.   Clear   Cont.   Clear   Cont.   Clear   Cont.   Clear			Alton G.	j	11	266271.	1969		i		351	City of Baraboo.	
REFIZEL   John S.   Mary   Lorraine B.   Lorraine R.   Thomas H.   Jite., stuw   Lorraine R.   March Bohaman, etux   Lorraine R.   March Bohaman, etux   Lorraine R.   Herman G.   Lorraine R.	, ,		Albert	Lawrence		366229 Esmt.	1969 July	22			351 366		
HEMBRICKSON   Harley J.   Lovell A. Starr, etux   Montesson   Montesson   Harley J.   Lovell A. Starr, etux   Montesson   Montesson   Harley J.   Lovell A. Starr, etux   Montesson   Mo		HETZEL	John S.		Gen. Telephone Co. of Wis.	Esmt.	July	22	8:30	AM	380	NEW Sec. 3, E of Town Hwy., T9N, RLE;	Amount 12 1 1 1 1 1 1 1 1 1 1 1 1 1 1 1 1 1 1
HENDERGOEN   Harley J.   Thoras H. Vitte, claw   M. Doed   1.60   M. Doed   1.60   M. Doed   M		HELLEWELL	, •	Louis P.	Baraboo National Bank	366716 Mortgage	Aug.	25	3:00	PM	.153	W. H. Jacob's Sub.	
HETCHEROIN   Simer, Anna   Thomas H. Withe, etw   Mined Sent   2 8:00 am   116   Me Neth Sen. 22, TINN. 192.     HETCHEROINE, Stal   Byrdell   Homen G. Lorraine R.   Homen G. Lorraine R.   Household Finance Corporation 36:562   1969   196			uanlow I	1	Lowell A. Starr, etux	L. Cont.	Aug.		1:30	PM		Vil. Delton, etc See Record.	
HETCHRERGER   Herman G.   Lorreine R.	-				Thomas H. Witte, etux	W:Deed_	Sept.	2	_8:00	AM		Was NW Sec. 32, TI 3N. det.	1
HERRINGE   Herran G.   Lorraine R.   Portage   Sopt   16   330 AN   291   10   100 AN   366929   1969   1		HEMBERGER, Etal	Byrdell		Almo Bohannan, etux				2:15	PM			
HERFORT, by Exec.   Mark   Harry Hearn   Mark   Harry Hearn   Mark   Harry Hearn   Mark   Harry Hearn   Mark   Harry Hearn   Mark   Harry Hearn   Mark   Harry Hearn   Mark   Harry Hearn   Mark   Harry Hearn   Mark   Mark Sec. 2 171N, R6E, with exceptions.   Sec. 10-10-10   Mark NDE Sec. 2 171N, R6E, with exceptions.   Sec. 10-10-10   Mark NDE Sec. 2 171N, R6E, with exceptions.   Sec. 10-10-10   Mark NDE Sec. 2 171N, R6E, with exceptions.   Sec. 10-10-10   Mark NDE Sec. 2 171N, R6E, with exceptions.   Sec. 10-10-10   Mark NDE Sec. 2 171N, R6E, with exceptions.   Sec. 10-10-10   Mark NDE Sec. 2 171N, R6E, with exceptions.   Sec. 10-10-10   Mark NDE Sec. 2 171N, R6E, with exceptions.   Sec. 10-10-10   Mark NDE Sec. 2 171N, R6E, with exceptions.   Sec. 10-10-10   Mark NDE Sec. 2 171N, R6E, with exceptions.   Sec. 10-10-10   Mark NDE Sec. 2 171N, R6E, with exceptions.   Sec. 10-10-10   Mark NDE Sec. 10-10-10   Mark NDE Sec. 10-10-10   Mark NDE Sec. 10-10-10   Mark NDE Sec. 10-10-10   Mark NDE Sec. 10-10-10   Mark NDE Sec. 10-10-10   Mark NDE Sec. 10-10-10   Mark NDE Sec. 10-10   Mark NDE Sec. 10-10-10   Mar		HEHENPERGER	Herman G.	Lorraine R.		Mortgage	Sept	10	.8*3	d AN	294	of Bloom, now Village of North Freedom.	
HERRORT, by Exec.   Lawrence H.   Ralph D. Pierce, stal   367.22   1969   352   1969   367.2		HEARN	Bernice	Mark	Harry Hearn		1969 Sept	10	11:00	AM	227	Outlots 4 & 5 Orig Plat of Village of Ironton.	- *************************************
Harry		HERFORT, by Exec.		Lawrence H.	Ralph D. Pierce, etal	Exec. Deed	Sept	25	3:30	PM	<sub>:</sub> 462	see record.	
HELFREY, Btal   Eleanor Harms		HEARN	Harry	Thelma	<b>H</b>	W.Deed	Oct. 1969				607		
HETT, Estate		HELFREY, Etal	Eleanor Harm	<b>5</b>	Allen P. Gudenschwager,	W.Deed	Oct.	13	2:45	РМ	690	W는 NW  Sec. 5-11-4; SW  Sec. 32,-12-4;	· · · · · · · · · · · · · · · · · · ·
HENDRICKSON				Leo		ert.Descent	0ct. 1969	14	ļ		. 695° 35 <b>3</b>	1/5 int NW4 SW4 SW4 SW4 Sec.4-13-3 & SE4 SW4, SW4	SE'a/
HENRY   Clifford   Veva   Eank of Visconsin Dells   Mortrage   Oct. 16 8:30 Mm   1969   196						Power Atty. 367478_	1969	1			. 18 . 253	formerly Abl	
HENKE   Durlin P.   Merton Von Wald, etux   367897   1969   Nov. 17   8:50   AM   351   Pt: SW\sW\s Sec. 36, Tlon R6E.   Pt: SW\sW\sW\s Sec. 36, Tlon R6E.   Pt: SW\sW\sW\sW\sec. 36, Tlon R6E.   Pt: SW\sW\sW\sw\sw\sw\sec. 36, Tlon R6E.   Pt: SW\sW\sw\sw\sw\sw\sec. 36, Tlon R6E.   Pt: SW\sw\sw\sw\sw\sw\sw\sw\sec. 36, Tlon R6E.   Pt: SW\sw\sw\sw\sw\sw\sw\sw\sw\sw\sw\sw\sw\sw\		•	]	Veva	-						599		Springs•/
HERREWIG   Bette D. Orlo A. Bernice   Mark   Mark   Herrewig, etux   367978   1969   Q.C.Deed   Nov.   21   8:00   AM   158   SWNE & NWSE Sec. 1-13-2;   368081   1969   Nov.   21   8:00   AM   158   SWNE & NWSE Sec. 1-13-2;   368081   1969   Nov.   21   8:00   AM   158   SWNE & NWSE Sec. 1-13-2;   368081   1969   Nov.   21   8:00   AM   158   SWNE & NWSE Sec. 1-13-2;   368081   1969   Nov.   21   8:00   AM   158   SWNE & NWSE Sec. 1-13-2;   368081   1969   Nov.   21   8:00   AM   158   SWNE & NWSE Sec. 1-13-2;   Number of the sec.   1969   Nov.   1969   Nov.   21   8:00   AM   158   SWNE & NWSE Sec. 1-13-2;   Number of the sec.   1969   Nov.   1969			Adeline			367897	1969				- 353	Pt: SW4SW4 Sec. 36, TION R6E.	ac.
HEARN   Hearn   Hear			Bette D.			367978 Q.C.Deed	1969 Nov.			1 1	353 458		
HENDRICKSON   Diane M. Richard J.   and Loan Association   Mortgage   1969		HEARN		· ·	Merl Brown, etux	W.Deed	Dec.	3 .	9:45	AM	570	Lot 6, Blk 11, Orig Plat, Village of Ironton	
HETZEL   Josephine Crosby   Merl Francois, etux   368340   1969   W.Deed   Dec.   23 10:30 AM   64   S 16 rods of E 20 rods of SE% NE% Sec.35, T13N R5E   Ray Marklein, etux   Q.G.Deed   Dec.   23 2:20 PM   65   Pt: NE% NW% Sec. 34, T9N R4E		HENDRICKSON	Diane M.	Richard J.	II	Mortgage	1969 Dec.	15	4:35	PM	254 355	Pt:NE SW Sec. 21, T13N R6E.	 
HETZEL   Josephine Crosby   Merl Francois, etux   W.Deed   Dec.   23 10:30 AM   64   S 16 rods of E 20 rods of SE   NE   Sec.35, T13N R5E.   368341   1969   354		HENGSTLER	Gordon H.		Charles F. Hengstler, Est	• Affdt.	#	19	11:15	AM		SWSW, SESW Sec. 26, Tl2N, R5E;	
HETZEL Leo Ray Marklein, etux Q.G. Deed Dec. 23 2:20 PM 65 Pt: NE NW Sec. 34, T9N RLE.			Josephine Cre			W.Deed	Dec. 1969				1 64 35)		
				Leo	Ray Marklein, etux		Dec.	23.	2:20	PM	65	Pt: NE¼ N¼ Sec. 34, T9N RLE.	

	FAULTLESS RECORD INDEX	E NAME BY REFEREN	CE TO KEYTABLE IN	FRONT OF THIS SECTION.			···········			H. C. MILLER CO., MILWAUKEE -Y-88757
	G	RANTOR		GRANTEE	1. NO. OF INSTRUMENT	<del>                                     </del>		ECEPTION	1. BOOK	DESCRIPTION OF LANDS
	SURNAME	GIVEN NAMES A TO K	GIVEN NAMES L TO Z	GIANTEL	2. KIND OF INSTRUMENT	монтн	DAY	HOUR PAR	2. PAGE	DESIM HON OF ENINGS
-				16101 A	368560	1970			354 256	S 662 feet of Lots 1,2,3, Block 2, Jacobs Sub and
	HELLEM	Alice M.	Margaret I.	Milford A. Hellem	Q.C.Deed 368626	Jan.     1970	15	8:30 AM	256 254	Replat in Vil. Prairie du Sac; N 9' vacated alley.
	HEAD	James R.	Tann	Federal Land Bank	Mortgage	1 .	22	2:05 PM	11 -	Part St SEt Sec. 9: P Swaswa; Part Nwaswa, Sec. 10, Nwaswa Sec. 15; Pt Nanea Sec. 16; All Ti3N R3E;
,	HENGSTLER, Etal	Gordon Howard L.	Lillian Lois E.	The Federal Land Bank of Saint Paul	368970 Mortgage	1970 Feb.	27	9:50 AM	255 139	N <sup>1</sup> 2 NW <sup>1</sup> 4 Sec. 35, T12N R5E.
· · · · · · · · · · · · · · · · · · ·				·	XXXXXXXXXXXXXXXXXXXXXXXXXXXXXXXXXXXXXXX	1870*	I	ĺ	X 3X5X3	
	XHEYROTHX*		*X <b>£3</b> d <b>3M</b> X	Edvardx Steinkex*	XXX 194 e M * X *	X <b>MX+X</b> * 1970	*X*X	*1*19X <del>P</del> N	#	*X*X*X*X*X*X*XXXXXXXXXXXXXXXXXXXXXXXXX
	HENKE	Anona L.	Roger W.	Ronald R. Kalepp, etux	Land Cont.	Apr.	74	9:15 A		Pt: Was SWasec. 23, Tl2N R3E
	HENKE .	Anona L.	Roger W.	Ronald R. Kalepp, etux	369577 W.Deed	1970 Apr.	14	9:15 AN	355 460	Pt: W2 SW2 Sec. 23, T12N 13E.
	yy . Tayk mag, al those to a man and any sin think - had seed				369578	1970			355	., ., ., ., ., ., ., ., ., ., ., ., ., .
	HEIMLICH		_	n Jerry D. Walker, etux General Telephone Company	W.Deed 369624	1970	ł	9:15 A1	355	Pt:SW NE Sec. 2, TION R7E.
	HEARN	Bernice	Mark	of Wisconsin	Easement 369679	Apr.	17	8:00 AM	488 355	Pt: Outlot 9 Assessor's Plat Village of Lime Ridge
	HENKE	Durlin P.	· Marie and the second second second second	Durlin P. Henke, etux	W.Deed	Apr.		8 <b>:</b> 30 A	512	Part SW4 SW4 Sec. 36, TION, R6E;
	HETZEL		Muriel Leo	Gen. Telephone Co. of Wis.	369737 Easement	1970 Apr.	22	8:30 AM	-355_ 573	Part SW W Sec. 34, T9N, RIE.
		The			369779	970			355_	Part; Outlot 15 of Assessor's Plat, Village of
A STATE OF THE STA	HEARN	Bernice	Mark Thelma		369785	Apr.			355	Lime Ridge, Being in the SE SE SE Sec. 32,12-3.  Part: N SE SE Sec. 35; Pt: S SE SE Sec. 35 Tl2N, R3E
us jui la San - maaa maaaanaa kamaa ka ufuudhi waxaana ka ka	HEARN	Harry P. Bernice	Thelma Mark S.	Lawrence M. Meyer, etux	L. Contract	Apr.	23	8:30 AM	# · · · · · · · · ·	with exceptions.
	HETZEL, Estate	Maga	Louis	Josephine Hetzel	W.369861tPr Final Jagmt	Apr	28	10:40 A		Lot 8, W 5 ft Lot 9, Blk 2 Vil.Plain.Lot 3, Blk 7, Vil.Plain. Pt: SW4 Sec. 5, T9N R4E.
	•				369899	1970	- 1	8:30 A	255	A particular former of a sign control of the contro
	HEALY		Nora A.	State Bank of Cazenovia	Mortgage 369889 Mortgage			8:30 A		Pt: N NE Sec. 21, T13N, R3E.
_	HENNING		William E.	Miles Homes, Inc.		<del>                                     </del>	∪ر	A   Ut:0	356	Pt: NW SE Sec. 3, T9N, R5E.  Lot 2, Cardinal Add to LakeRedstone Sub.
	HEALY .	Angular Samuel S	Suzanne	Thomas D. Healy	369962 Q.C.Deed	1970 May	.5	8:30 AM	סלל	Pt: N Sec. 21, T13N R3E.
	HEAD	Alice M. James Raymond		Delbert L. <sup>N</sup> achreiner, etu	369992	1970	l	8:30 AM	356	Pt: SW4SE4 Sec. 9, Tl3N R3E, etc.
	The second section of the second seco	Canob Livay HOIR	Muriel	General Telephone Company	370272	May 1970			.356	Town of SpringGreen
	HETZEL	Judith A.	Leo	of Wisconsin	Easement370365	May   2   1970	26	8:30 A	4 376 256	Pt:SW4 SW1 Sec.27, Pt: NW4 NW4 Sec.34 all T9N R4E/
The second of th	HENRY	Alan D.		Capp-Homes, Inc.	Mortgage	June	ıβ	3:30 A	142	Pt: NW W NW SW NW Sec. 15, T13N, R5E.
	HEAD	Alice M. James Raymond	·	Ronald W. Newlun	370456 W.Deed	1970 June	4	10:30 A		Pt: SW4 SE4 9-13-3, etc.
	HERMAN .	Frank R.	Mamr A	Baraboo Federal Savings and Loan Association	370536 Mortgage	1970 June		ľ	256	of Baraboo. Pt: Lots 1 & 2 Blk. 2 Baraboo Heights Add. City /
		riank n.	Mary A.	, , , ,	370605	1970			356	Pt: NW NE Sec. 2. Till R6E: Pt:Sec. 2. Till R6E
	HERFORT, Estate		Lawrence H.	Edith R. Herfort	Fin.Jdgmt. 370673	June     1970	16	10:45 AI	4 715	Pt: NE cor Sec.11, T11N R6E; etc. Also land in Richland County.
	HENDERSON, Estate		Sullivan	Hazel H <sub>enderson</sub>	Will.Fin.Jd	June.	23	3:15 PI	4 44	SE SWA Pt:SWASWA, Sec.32, T13N R2E
	HEBER		Leonard C.	Gerald Alt	_370755 Lease Agmt.	1970 June	30	11:30 A	357 1 108	Pt: NE NW Sec. 7, T8N Rue, etc.
	HELM	Mrs Fathan		General Telephone Company Of Wisconsin	3708114	1970			357	Pt: NE 1/4 NW 1/4 Sec. 2, Tl3N, R5E, Town of Dellona.
		Mrs. Esther	•	.021000110111	Easement 370850	1970		8:30 A	357	
	HEHENBERGER	Erna R.	Raymond M.	Lorraine Goerks	W.Deed	July	7	8:30 AM	181	Ez SW; Wz Wz SEZ Sec. 25, TION RSE.
The second secon	HEHENBERGER	Erna	Raymond	Howard Hehenberger, etux	370851 Land Cont 370889	1970 July 1970	7	8:30 AM	357 182	N'z NW4 SW4 16-10-5; Wz SE4 SE4 16-10-5; NW4SE4 16-10-5; Wz NE4 SE4 16-10-5; Nz NE4 SW4 16-10-5; The S. 4 rdos in the SE4 NE4 in Sec. 31, T9N, R3E
	HECK, Etal	Colleen M. Eldon D.		General Telephone Company of Wisconsin	370889 Easement			8:30 AM	- 357 228	The S. 4 rdos in the SE 1 NE 1 in Sec. 31, T9N, R3E. Town of Spring Green.
	•				370928	1970	- 1	i	357	Lot 11, Block 6, Moore and Drown's Addition
	HEDGES, ETAL	John P.		John A. Young, etux-	W . Deed 371028	1970	Ĭ	4:15 PM	256	to the City of Baraboo, Pt: W NE Sec. 2, TllN, R6E, City of Baraboo.
	HERMAN	Frank R.	Mary A.	The Reedsburg Bank	Mortgage 37374	July 1970	17	11:00 A	M 610	Pt: NW NE SW NE Sec. 2, TllN, R6E.  See Financing Statement for personal property.
	HERMAN	Frank R.	Mary A.	The Reedsburg Bank	Fin.Stmt.	July	20	.3:00 F	11 .	Pt: Wa NE ec. 2, Till R6E City of Baraboo
	HEARN	Harry		Lyle Robert Bruss, etal	371369 Satn.	1970	,,	8:30 AM	257 80	Volume 238 of Mortgages on page 360
· · · · · · · · · · · · · · · · · · ·		John J. Jr.	• • • • •	,	371404_	1970	ŀ		357	
المعاول والمحادث المحادث	HENDRICKSON	Anna	, .	Sauk County	Hwy.Conv.	Aug. 1970	11.B	3:10 PM	711	Pt: NEWNEW, Sec. 11, T12N R6E, Town of Fairfield Lot 7, Block 1, Hill's Addition to the Village
* *************************************	HESS, Incompetent, 1	y Gen. Gdn.	Louisa	Michael H. Pulvermacher,	etuxGdn's De	edAug		8:30 AM		of Spring Green. Pt: Lot 27; Pt Lot 28 all Block 3, W. H. Jacobs!
	HESS	Becky Jo	Richard D.	The Baraboo National Bank	371462 Mortgage	1970 Aug.	14	1:20 PM	257 125	Subdivision, City of Baraboo.
			Richard D.	State of Wisconsin, Departm of Veterans Affairs	ent 371463_	1970			257	Pt: Lot 27; Pt: Lot 28 all Block 3, W. H. Jacobs! Subdivision, City of Baraboo.
· · · · · · · · · · · · · · · · · · ·	HESS	Becky Jo	urchard n.	or vecerans Allairs	Mortgage 371509	1970	ŀ		358	
·· ·· <sub>,</sub> · · · · · · · · · ·	HEHENBERGER	Elmer	Lucy.	Leonard Sorge, etux	W. Deed		18	4:20 PM	54	Land in Sec. 36-12-6, City of Baraboo, See Record. (Pt: SE4 SE5 Sec. 32, Tl2N R3E)
e e e e e e e e e e e e e e e e e e e	HEARN .	Bernice	Mark	General Telephone Company of Wisconsin	371756 Easement	Sept	3	8:30 M	358 267	Pt: Outlot 15 Assessors Plat Vil of Lime Ridge
	HEIKE	Eleanore L.	William M.	Edward J. Freeman, etux	371858 W. Deed	1970 Sept.		3:40 PM		SW14 SW14; Pt: SE14 SW14; NE14 SW14 and the NW14 SW14 with exceptions Sec 21 Tilly R5E.
	T.			· ·	371881 W. Deed	11970 l		1	11 358	with exceptions, Sec. 21, TllN, R5E. Homestead: Pt: Lots 6 and 7, Block 6, Original
	HELFREY, Etal	Eleanor Harm	Shirley J.	Myrtle M. Montgomery	372624	1970		8:30 AM	258	Plat, City of Reedsburg
- 1	HENKE	71, 24±1 A	Robert D.	Lloyd Stackman	Mortgage	Nov.	2	4:30 РМ		Pt: SW4 NE4 Sec. 35, Tl2N, R6E, City of Baraboo.
	HENRY	Judith A. Alan D.		Baraboo Federal Savings and Loan Association	372954 Mortgage	Nov.	27	1:50 P	M 472	Pt: NM NW SW NW Sec. 15, T13N, R5E.
	HELLER	Bessie B. Howard		Max R. Heller, etux	372969 Satn.	1970	- 1	8:00 A	258	Volume 246 of Mortgages on page 333.
	W & TO				372970	1970	7		359	Pt: SE4 Sec. 9, Tl2N, RLE.
	HELLER	Charlotte A.	Max R.	George_Ladron, etux	W.Deed373132	Nov. 1	30.	8:00 AM	258	2 1 1 1 1 1 1 1 1 1 1 1 1 1 1 1 1 1 1 1
	<b>K</b> E IKE	Eleanor L.	William M.	Farmers State Bank Rock Sp		Dec	10	4:05 P	618	Pt: SE4 SW4 Sec. 21, TllN, R5E.
	HEAD	Alice M. James Raymond		Edwin A. Maxant, etux	·W. Deed.		21	1:10 P		Pt: SW SE Sec. 9, Tl3N, R3E.
The state of the s	HERMAN	Dillie Arthur	,	Bank of Wisconsin Dells	373297 Mortgage	1970 Dec.	21.	8.30 41	258 1 730	
	ALLIA DA ITALY	ar onur		Porm OT MIDCOUDIN DATTE	Trot ogage	nec.	-64	UC.AI	_∪د،	TO THE STATE OF TH

	FAULTLESS RECORD INDEX										H H. G. MILLER CO., MILWAUKEE - Y-88757
	G	RANTOR		GRANTEE	1. NO. OF INSTRUMENT	DATE	OF R	ECEPTIO	N	1. воок	DESCRIPTION OF LANDS
	SURNAME	GIVEN NAMES A TO K	GIVEN NAMES L TO Z		2. KIND OF INSTRUMENT	монтн	DAY	HOUR	PART OF DAY	2. PAGE	
					373468	1971				360	Pt: NE14 NE14 Sec. 5, TllN, R3E.
,	HEHENBERGER	Elmer	. Lucy	Arthur Templin, etux	W. Deed	Jan.	8	10:50	AM	1 97 1	• • • • • • • • • • • • • • • • • • •
	HEARN, Ptffs.	Bernice Harry	Mark S. · Thelma	William Haley, etux, dfdt	373503 Lis Pens.	1971 Jan		1:05	PM		SE <sup>1</sup> 4 Sec. 15, T12N, R3E E <sup>1</sup> 2 SW <sup>1</sup> 4 Sec. 10, T12N, R3E E <sup>1</sup> 3 W <sup>1</sup> 4 Sec. 15, T12N, R3E. SE <sup>1</sup> 4NE <sup>1</sup> 4; SW <sup>1</sup> 4NE <sup>1</sup> 4; Sec. 15-12-3.
		_	, ,		373508	1971			1	259	
·	HEBER	Claudine	Leonard C.	Bank of Spring Green	Mortgage	Jan.   1971   Jan.   1971	12	3:15	PM	11 <sub>1</sub> 9 13	Pt: NE Sec. 12, T8N, R3E.
	Assigning Li HERZER, Partner, et al			Laabs and Associates .	373546 Am.Agmt.Am.0	Jan.	15	8:30	ΑM	447	Amended Agreement and Amended Certificate of Limited Partnership. See record.
-		, ,	· ·		1	/				, July 1	Pt: Lots 1, 2, 3, Block 2, Jacob's Subdivision &
	HELLEM		Milford A.	William Richard Hudson, e		Jan. 1971	27	1:50	PM		Replat in the Village of Prairie du Sac, etc.
	HENDERSON		Vada L. Ralph	The Baraboo National Bank	374116 Mortgage	Mar.	8	11:35	AM	626	Lot 8, Block 23, City of Baraboo, form. Adams
	TIEVDM DT 66-	Harris Barris	Marala Marala	C William Halam atom Dea	374196	1971	16	1:50	i	360	Order Dismissing Action and Dischrging Lis Pens
	HEARN, Ptffs	marry, Bernie	e,TheLma,Mark	S) William Haley, etux Dfd	374216	1971	10	1.50	11	!!	Petition for Dismissal of Action & Discharge of Lis Pens. (Being Pt: Assessor's Lot 12)
	HETZEL		Mary S.	Raymond J. Brickl, etux	W.Deed	Mar.		11:45	AM	655	Pt: SELSW Sec. 5, T9N RLE Village of Plain
	IID T M COLL	Julia L.		John R. Hastach atol	_374372	1971	27	8.05	A M	361 19	sub.to restrictions. Parcel 6 Cert. Survey Vol. 1 Cert. Survey Page 16/
	HEITSCH	Fred A.		John F. Heitsch, etal	W.Deed			8:05			
	HENDRICKS, Estate .				374452 Cert.Term.		6	11:25	AM		Lots 3 & 4 Blk 8 Orig Plat Valton Tn of Woodland.
	HENDRICKS, Estate	Cecil M.		Sauk County Department of Social Services	3741,53 Order Sum.As	1971 Apr.	6	11.00	ΔM	361	Lots 3 & 14, Blk 8, Orig Plat of Valton Tn of Woodland
	newshicks, estate	Oedii m.	. , . ,	or social services		1971	. 0.	1.1112	AL	260	
	HEFTY	Constance L	Willard C.	The Baraboo National Bank	Mortgage :	Apr.	.7	10:00	, AM	11.9.	Pt: NW4 NW4 Sec.14, TllN 46E; Pt: SW4 NW4 Sec.14, TllN R6E.
	HERFORT	Edith R.		Kevin Brooks	374547 W.Deed	1971 Apr.	13	2:10-	PM	171	Baraboo, now City of Baraboo
			_		374830_	1971				260	
	HENKE	Anona L	Roger W.	The Reedsburg, Bank	Mortgage	Apr.	29	1:15	PI	ردرا 361	Pt: Way Sec. 9, Tl2N, RuE, City of Reedsburg.
	HERREWIG	ļ	Margaret C.	Ivan Demaske, etux	375016 — W.Deed	1971 May	ונו	8:25	АМ		Lot 27 Blk 3 Ellinwood & Stone's Add to City of Reedsburg.
				-	375026	1971				361	Volume 321 of Deeds Page 674, Lease and Assignment of
	HEBER	Claudine	Leonard C.	Union Oil Company Californ							Rents. Lease Amendment - See Record.
٠,	HEMBERGER, Estate	Christine		Earl L. Hemberger	375131 Cert. Te			11:30	AM		Lot 3, Block 5, Original Plat City of Reedsburg.
,	• • .	,		State of Wisconsin-Depart	ment 375146	1971				361	NE NE Sec. 13, Tlln, R6E. Pt: NW NE Sec. 13,
	HEIMLICH	Anna L.	Paul G.	Natural Resources	Option	May 1971	18	2:40	PM	11 1	Tiln, R6E. Pt: SWigNEig Sec. 13Tlln, R6E, etc.
	HEISS, Etal.	Christina Ma	ria	Joseph J. Voelkel	375213 Q.C.Deed	May	2և	11:05	AM	361 681	Lot 7, Blk 9 Village of Plain.
	•	Anada ann T	Posino		375314_ L. Cont.	197	1			362	
	HELLPAP	Arthur E.	Regina	Allen P. Hill, etux	375456	1971	20	8:30	AP	261	E-NE ; NE SE w/ exceptions Sec. 7, T13N, R2E.
	HENKE	Eugene G.	Uschi_C.	Adam Mayer	Mortgage	June	. 4	8:30	AM		Lot 7 Heron Add to Lake RedstoneSub. etc.
	HEALY		Timothy G.	Bank of Frairie du Sac	375531 Mortgage	1971 June	8	1:30	ъм		Lot 2, Certified Survey No. 93, being Pt; NE Sec. 4, TlON, R7E, Town of Merrimac.
	IIIADI .	· · · ·	Timo dry de	Dank of Tallio du bao	375586	1971		1.00		362	<b> </b>
	HEMSHROT	Arthur Jr.	. Ruth L.	Hedge of Baraboo	W. Deed		10	3:30	PM	241	Pt: WanEla Sec. 36, Tl2N, R6E.
	HEMSHROT .	Arthur Jr.	Ruth L.	The Baraboo National Bank	375619 Mortgage	1971 June	זכ	8:35	MM.	275	Pt: No Lot 24 Pt: No Lot 23 Blk 3 W.H.Jacobs Sub.Gity-Baraboo w/except.
				'	375876	1971				362	
	HENDERSON	Hazel		Gary L. Jerrett, etux	W. Deed	June		3:20	PM		SELSWIZ & Pt: SWISWIZ Sec. 32, T13N, R2E.
	HENDRICKSON	Diane M.	Richard J.	John E. Burgeson, etux	376257 W. Deed	1971 July	16	3:20	PM	363 86	Pt: NE SW Sec. 21, T13N, R6E.
					376261	1971				262	
	HEALY		Thomas D.	State Bank of Cazenovia / State of Wisconsin(Depart-	Mortgage 376305	July 1971	19	8:00	AM		Pt: No NE Sec. 21, T13N R3E NE NE Sec. 13, T11N R6E, Pt: NW NE Sec. 13, T11NR6E
	HEIMLICH	Anna L.	Paul G.	ment of Natural Resources)	Option	July	19	1:35	PM	120 363	Pt: SW4 NE4 Sec.13, T11N R6E. Pt: SF4 NE4 13-11-6. W 62 feet of N 76 feet of Lot 2, Block 11, Clark's
. ,	HEHENEERGER	Erna	Raymond	Hilda Benseman	376517 w. Deed	1971 July				363 298	W 62 feet of N 76 feet of Lot 2, Block 11, Clark's Second Addition to City of reedsburg.
	. "		, ,		37658 <b>1</b>	1971			1 1	262	Lot 7 Block 3, Peck's Addition City of Baraboo, for. Adams.
· · ·	HEIMLICH	Anna L.	Paul G.	The Baraboo National Bank		Aug.	2	3:30	PM	11 1	Being Pt: NWaSWa 36-12-6.
* <sub>\$\frac{1}{2}\frac{1}</sub>	HEUSER	Jane Clifford		Branigar Lake Properties of Wisconsin, Inc.	376589 Mortgage	1971 Aug.	<sub>′</sub> ,	9:30	AM	262. 295	Lot 140 Black Forest Addition of Branigar's Dutch Hollow Lake Sub.
( )				Reedsbur	g376675	1971	_		Lat.	262.	
	HERUM	Barbara E.	Robert E.	Farmers & Merchants Bank	Mortgage	Aug.		1:19	P1	364	Lot 20 Ault's Add Lake Virginia Sub.
	HEBER	Claudine M.	Leonard C.	Bank ofSpring Green	376781 Mortgage	1971 Aug.	12	8:30	AM	262 465	Pt: NW NW & Pt: NE NW Sec. 7, T8N RLE.
	,	, , , , ,	Virginia J Sylvester J	Branigar Lake Properties	] 376852	1971				262	Lot 32 Dutch Hollow Addition of Branigar's Dutch
ļ.,	HEIMANN	Carole M.	Sylvester J	. of Wisconsin, Inc. Branigar Lake Properties	Mortgage 376855	Aug. 1971	TQ.	TO:172	ΑN		Hollow Lake Sub.  Lot 113 Staghorn Addition of Branigar's Dutch
	HEYEN	Donald A.		of Wisconsin, Inc.	Mortgage	Aug.	16	10:45	Aì		Hollow Lake Sub.
1	HEWSON	Ida M. Emory J.		Ernest L. Madsen, etux	377 <b>1</b> 99	1971		3:00		364 55	Assessor's Lot 116 City of Reedsburg
	HEWSON	Emory 0.		Efficación de l'indiaen, e oux	4 -	Sept. 1 <b>971</b>	3	3:00	PM		Assessor's Lot 110 City of Reedsburg
<i>i</i> 	HEBER	Claudine M.	Leonard C.	Bank of Spring Green	Mortgage	Sept.	14	10:55	Al		Pt: NE NE Sec. 7, T8N, R4E, etc.
. y . y	HEBER	Claudine M.	Leonard C.	Everett R. Wood, etux	377431 Sup. Agmt.	1971 Sept.	15	2:55	РМ	364 214	Volume 337 of Deeds on page 541. Supplemental Agreement - See Record.
	,				377432	1971				36Ц	
j	HEBER .	Claudine M.	Leonard C.	Everett R. Wood, etux	W. Deed	1 -	15	2:55	P	й 248Р	t:NWanwa & Pt: NEa Nwa all Sec. 7, T8N, Rue.
	HENEGHAN	Joanne	Thomas J.	Baraboo Federal Savings and Loan Association	377450 Mortgage	1971 Sept	16	3:55	РМ	263	Lot 56 Canary Add to Lake Redstone Sub.
				,	377579	1971				364	The second secon
<u> </u>	HEIDEN	Alma Dean L., Eva E		Alma Heiden, etal	W.Deed 377593	Sept 1971	23	8:40	AM	363 364	Lot 8 Blk 5 Clark's First Add City of Reedsburg.
	HENKE	Jessie	] <del>-</del>	Richard E. Harmon, etux	W. Deed	Sept.		9:05	AM	382	Pt: SE NE Sec. 25, Tl2N, R5E, Tn. Excelsior.
	HEMERLEY, Estate	Katherine		Leon J. Hemerley	378068 Cert. Term	1971			ĺ	365	Homotood Tot 2 Bile 13 Vil Troops
		Beverly	agaign and some a manager of the same	TOOM OF HOUSE TOY		1971	<b>47</b>	∪وة ر	1-14	365	Homestead-Lot 2 Blk. 11, Vil. Lyons.
S.	EHENBERGER, Etal	John E.		Gary Crawford, etux	W.Deed	Oct.	. 26	10:45	AM	176	Pt: NW SE Sec. 36, T12N R6E City of Baraboo
e de la companya de l		ggykxxxx xxxxxxxxxx	[ .	Houseway xysotoxoxysys	XXXXXXX XXXXXX	XXXXXX XXXXXX	XXX	OKOKSIONIS	XXXX	x364	
		Codyberency's		XXX XXXXXXXXXXXXXXXXXXXXXXXXXXXXXXXXXX	xxxxxxxxxxx	27-27-21 X				26hx	
人 (語)	XXXX	* xxxxxxxxx		Executor Branigar Lake Properties	XXXXXXXXXXX	MXXXXXX		Adam OF	kk.	xxx255   264	Lot 30 Dutch Hollow Addition of Branigar's
	HENRY	Anna Marie	William J.	of Wisconsin, Inc.	378628 Mortgage			10:30	A		Dutch Hollow Lake Sub.
		•									

	FAULTLESS_RECORD_INDEX								17		H, C, MILLER CO., MILWAUKIS -Y-88757
	GI	RANTOR		GRANTEE	1. NO. OF INSTRUMENT 2. KIND OF INSTRUMENT			CEPTION		1. BOOK	DESCRIPTION OF LANDS
	SURNAME	GIVEN NAMES A TO K	GIVEN NAMES L TO Z		RIGO OF INSTRUMENT	MONTH	DAY	HOUR	PART OF DAY	2. PAGE	
				32	X*X8X6X*X	* <b>X</b> 9 <b>X</b> *	(*	NO ROW	700	* <b>366</b> X*X*	TEANA *XOXUNAGEX±XUX *XOXUON: *SEXSXXXSJOX*XXXXXXXXXXXXXXXXXXXXXXXXXXXXXX
• ·	XHXIM, XHXHXHXXX	*X3X*X*X*	Ruth A.	X*###########	0K6X346X344X 379018	* <b>NGX</b> *1	72/A 14)	*X*X	KPLX.	*X <b>35</b> 4*X* 366	CeX+X3X+X+X+X+X+X+X+X+X+X+X+X+X+X+X+X+X+X
	HERREWIG	· · · · · · · · · · · · · · · · · · ·		William R. Jacobs, etal	W.Deed	Dec.	13	8:30	AM	200	Pt: NW4 SE4 Sec. 4, T13N R2E
	HEIMLICH	Anna L.	Paul G.	State of Wisconsin (Depart ment of Natural Resources)		19 <b>71</b> Dec.	17	3:30	РМ		NE'4 NE'4; NW4 NE'4 w/except.; Pt:SW4 NE'4; Pt: SE'4
					37.9403	1972			1	265	The state of the s
	HEBER	Claudine M.	Leonard C.	Bank of Spring Green Branigar Lake Properties	Mortgage 379602	Jan. 1972	11	8:45	MA	اسا	Pt: NE NW Sec. 7, T8N, RLE.
	hefter .	Jerome A.	Rosalyn J.	of Wisconsin, Inc.	Mortgage	Jan.	25	9:55	AM	371	Lot 1112 in Summit Addition of Branigar's Dutch
·	HEDGES	Brenda A. John P.	-	Tiles Homes, Inc. of Wiscons		1972 Jan	26	3:30.	AM	265 378	Pt: SW4 NE4 Sec. 9, Till R7E Town of Greenfield
Commence of the second				·	379757	197	2	l	- 1	265_	15! of Lot 6, Lot 7, and W. 20! of Lot 8 Block 2
	HEGERFELD, Etal	· Kathleen Bernice	Mark	Farmers & Citizens Bank	Mortgage 379772	Feb. 1972 Feb.	}	L:05 P	- 1	490 _367_ 96	Lachmund's Addition to the Village of Sauk City. ESW4 Sec. 10; ESW4 Sec. 15; SKE4 Sec. 15;
	HEARN	Harry P.	Thelma	Archie D. McPherson, etux	L. Contract 379855	Feb.	8	8:30	AM	96 367	Sawa NE Sec. 15; Pt: SE Sec. 15, T12N, R3E. Vendor Int. in L.C.: Pt: NE Swa Sec. 16, T13N, R6E.
	HERMAN, Estate	•	Mandilla	Arthur Herman	Cert. Term.		11	2:40	РМ		
The response of the second control of the se	URIDITMO PAGE		None	Serleria Cabrall	379917 Q.C.Deed	1972 Feb	7.6	h:20	DM	_367	Town of Delton(now village LakeDelton) Lot 2 Cert.Survey #1 in NE SE Sec. 16, T13NR6E,
	HELBLING, Etal	Donna F.	Nancy	Sylvia Schnoll Baraboo Federal Savings	380465_	1972	-10	71.20	FM.	_266	
in a small discours compare commence to a control of a control of the distribution of another control of the co		Duane G. Donna F.		and Loan Association	_ Mortgage	Apr. 1972	4	11:3d	AM	337 _367	Pt: NE4 NW4 Sec.7, TllN R7E
	ELMS .	Duane G.	A commonweal or control of the contr	Douglas H. Allen	380482 W.Deed	Apr.	.5	8:50	AM.	707	Lot 21 Blk 3, Victory Heights, City of Baraboo
	HENDERSON.	· · · · · · · · · · · · · · · · · · ·	Robert R.	Madison Bank & Trust Compar	38065L	1972		* *		_266	NW4_Sec.31, T9N_R5E & Eb_NE4_Sec.36, T9N_R4E Pr: Frac Sb SW4 Sec.30 T9N R5E
and the second s					380683	1972			1	368	NE' SE' & SE' SE' SE' Sec. 26; NE' NE' WE' w/except; &
and the second seco	HENKE, Estate	Alton G.	Ollie A.	Lucille E.Henke	Order Sum. As	sigh	18	9:15	AM	113	NW4 NE4 Sec.35, All Tl2N R5E.
	herbst	•	Samuel R.	The Reedsburg Bank	<del>}</del>	1972 Apr.	21	9:45	MA		Pt: SWaSE Sec. 2, T13N, RLE.
	HERREWIG	Rette Down	Orlo A.	State Bank of Cazenovia	380893	1972 May		8.20	ΔM	266	SEINE Sec. 3, T13N R2E. NE SW w/except. Sec. 2, T13N R2E. Pt: SE NW Sec. 2 T13N R2E.
and the second of the second o	· · · · · · · · · · · · · · · · · · ·	Bette Dawn				1972	<b>-</b>	المرام	พม	36	R2E. Pt: SE NW4 Sec.2, T13N R2E. Pt: SW4NW4 Sec. 2, T12N, R10E, etc.
p was the same of	HEIMLICH, Ptff.		Virginia	William H. Heimlich, Dfdt	Judgment	May	1	4:05	PM	277 368	
	HEAD	Alice M. James Raymond		Lawrence M. Hahn, etal	381156 W.Deed	1972 May	10	8:50	M	471	Pt: SW4 SE4 Sec.9,T13N R3E
White specimen and the first	HEAD	Alice M. James Raymond		Kenneth Stout, etux	381319	1972 May		l		368	Pt: NW4 NE4 Sec. 16, T13N R3E
y, y, y, which with the second of the second	e de composition de la la la la la la la la la la la la la	•	· · · / / / / · · · · · · · · · · · · ·		Land Cont.	1972	1 1	l		368[	<b>!</b>
	HENDRICKSON	Bernice E.	•	Rex R. Hendrickson .	Land Contraction 381661	t Ma 1972	r 22	3:45	PM	625 369_	Pt: Lot 4, Blk. 5, City of Baraboo, Old Plat.
	HEDBERG	Anna M.	N	James Arend, etal	W.Deed	June	1.	2:50	PM	55	NE% SW% Sec. 26, Tl2N R6E w/exception
	HENNING	•	Nora A. William E.	Bank of Prairie du Sac	381759 Mortgage	1972 June		2:50	MG	_267 573	Pt: NW SE Sec. 3, T9N R5E
		Judith A.			381779	1972				267	Pt: NW% NE% Sec. 1, T9N R6E
,	HESS	James T.		Bank of Prairie du Sac		June 1972	7	11:10	AM	- 590 l	Lot 1 Blk C Carlyn's Sub. Prairie du Sac(NW SE 1-9-6). A parcel in Camp Idle Wild which is Southerly part
	HERR	r mis m m m m m m m m m m m m m m m m m m	Lucille	Philip E. Wiegmann, etux	W. Deed	June	19	8:30	M		of Block 4 - See Record.
	HESSELBERG	Dean H.	Mary Sue	The Baraboo National Bank	382505 <u>-</u> Mortgage	1972 July	10	<u> 10:3</u> 0/	AM_	200 433	E's SW' SE' Sec. 3, TIIN R7E
					382666	1972				369	
ين من من الله الله الله الله الله الله الله الل	HENKE	Durlin		Orland Breunig	Land Cont. 383542	July 1972	17	12:10	M1		Pt: Lots 1 & 2 Blk 13 Village of Sauk City, Orig. Plat
and the second of the second of the second desired desired to the second desired desired to the second desired	HERWIG		Pearl	Kenneth Greenwood, etux	W. Deed	Aug.	24	10:00	AM II	370 269	Pt: NE SE Sec. 29, Tl2N, RLE.
and the second of the second o	HEALY	- west some to en . * .	Thomas D.	State Bank of Cazenovia	383639_ Mortgage	197 Aug.	29	8 2 30	)AM	628	Pt: Nanta Sec. 21, Tl3N, R3E.
	HENGSTLER	Howard L.	,	Kay R. Kaiser, etal	383703 W. Deed	1972 Aug.	37	8:30	AM	370 I659	Lots 1 and 2, Block 1, of J, M. Clifford's Subdivision, Village of Prairie du Sac w/except.
The same is a second of the same of the sa		Judith A.	. AU ap De		383752_	1972					Pt:NW:NE Sec.1, TON ROE Village of Prairie du Sac
	HESS	James T.	·	Jacquelyn J. Cummings	W.Deed	Sept 1972	1	8:30	AM		
Topology with the delivery will design to the second of th	HEBER		Leonard	General <sup>T</sup> elephone Company of Wisconsin	Easement	Sept.	20	8:30	AM	228	Pt:NE NW Sec.7, T8N RuE In of Spring Green
	HESS	Geraldine Edward R.		General Telephone Company of Wisconsin	384161 Easement	1972 Sept.	20	8:30	AM	371 229	Pt: Sw4 SE4 Sec.9, T9N R3E Tn Bear Creek.
And the second s			7	State of Wisconsin, (Depart	384456	1972				371	reconstruction of the control of the
	HERBERT		Walter J.	ment of Natural Resources)	Option 384540_	0ct.	1	11:30		408 270	We Lot 1 all Lot 4 Blk 1 Fern Dell, Town of Delton Lots 7 & 8 Lower Dells Vil. Sub. in NE SE Sec. 9,
	HELM	Eugene	Margaret	Bank of Wisconsin Dells	Mortgage	Oct.	.5.	8:30	AM	638	Tl3N, R6E, etc.
	HEAD	Alice M. James Raymond		Lawrence M. Hahn, etal	384854 W.Deed	1972 Oct.	18	8:30	AM	371 678	Pt: SW4 SE4 Sec.9, T13N R3E w/ except.
		Ethel M.		Branigar Lake Properties	384980	1972				271	
to the control of the	HEARON	Emmet		of Wisconsin, Inc. First Federal Savings and	Mortgage	0ct. 1972	20	11:05	AM	271	Lot 609 Rhine Add Branigar's Dutch Hollow Lake Sub.  Lot 194 Black Forest Drive, Alpine addition
and the season of the season will be season to the season of the season	HETZER	Jack J.		Loan Association of Madiso	n Mortgage	Oct.	26	9:15	ам	296	Branigar's Dutch Hollow Lake Sub. Tn. Woodland. SEINE4 Sec. 9, T13N R3E & NE4 SEI Sec. 9, T13N R3E
	HEDRICK		Patricia Neal	Donald W. Ault	0.0.Deed	1972 Oct	30	10:15	АМ	372 93	
	HELLENBRAND	Elaine		Div. of Sioux Steel Company/	• 53922	1972 Nov.	ł I	8:30	l li	FILED	D29 GFH COOP Crop Drying Bin w/loading & unloading equip.etc. on NE NE Sec. 18, TllN R5E.
The second secon		·			385564	1972				372	
	HESS		William D.	Birdie Christopherson	Q.C.Deed	Nov. 1972	16	11:15	AM	357	Pt: NW SW Sec. 36, TI2N R6E
***************************************	HESS	Edward		Birdie Christopherson	Q.C.Deed	Nov.	16	11:15	AM	372 358	Pt: NW4 SW4 Sec.36, Tl2N R6E.
,	HEINZELMAN	Doris J. Grant		Edsel H. Murray	385577 Land Cont.	1972 Nov.		8:30		372	Lots 7, 8, 9, 10, 11, 12, Block 39, Village of Delton, form. Norris
		ar all p	T-133	1	385703_	1972		ا درون		_372	form. Adams.
TO THE STATE OF TH	HERFORT		Lillian	Larry A. McNurlen, etux	385704_	Nov.	24	05: ر	PM 	425 372	Lot 12 & E 10 ft of Lot 11, Blk 32, City Baraboo/Lot 12 and E 10 ft Lot 11, Block 32, City of
;	HERFORT	Doris J.	Lillian	Larry A. McNurlen, etux	W. Deed	Nov.	24	<b>3:3</b> 0	P	427	Baraboo, formerly Adams.
	HEINZELMAN	Grant H.		The Baraboo National Bak	385712 Mortgage	1972 Nov	27	8:15	AM	272	Lot 12 Blk 1 Paddock's Add City of Baraboo
	THE CENTERAL D	Ve±1.7 -	7.72773 ***	V477 0 0**	385876	1972	1		İ	372	Pt: NE SW1, NW SE1 SE NW SW1 SW1 Sec. 12, T9N, R6E/
	HEGERFEID	Kathleen	William H.	Villageof Sauk City	Q.C. Deed 385867	Dec.	4	8:30		372	W 100 ft Frac. Lot 1 and W 100 ft W 3W A N Tn. Road
	HELLAND, Etal		Stanton P.	Louis Rollin Head Foundati			-4	_ 8:30	AM	527	all Sec. 33, Tl3N,:R7E.
			i	Ų		!!	1		, I	ļ	

		LOCATE NAME BY	REFERENCE TO KEYT	ABLE IN FRONT OF THIS SECTION.					
	FAULTLESS RECORD INDEX G	RANTOR			1. NO. OF INSTRUMENT	DATE OF RECEPTION	1. BOOK	H, C, MILLER CO, MILWAUKEE Y-88757	
	SURNAME	GIVEN NAMES A TO K	GIVEN NAMES L TO Z	GRANTEE	2. KIND OF INSTRUMENT	MONTH DAY HOUR PA	RT 2. PAGE	DESCRIPTION OF LANDS	_
====		,			385886	1972	272	Lot 8 Rolling Meadows Subdivision to the City Barabo	00
-	HEEREY	Daniel J. Alice M.	Marilyn R.	The Baraboo National Bank	Mortgage .	1972 Dec. 4 10:10	AM 273	being Pt: NW4NE4 Sec. 35-12-6.	
	HEAD	James Raymond		Alfred F. Hanko, etux	385986 W.Deed	1972 Dec. 7 10:05		Pt:SE4 SE4 Sec.9, T13N R3E Town of LaValle, etc.	
	HESLEP	Arlene M. Homer A.		First Federal Savings and Loan Association of Madisor	386130 Mortgage	1972	272 M 485	Lots 11 & 12 Blk 6 Vil of West Baraboo formerly Lyons	e .
				State of Wisconsin (Depart-		1972	-373		
	HERPERT	Alice M.	Walter J.	ment of Natural Resources)	W.Deed 386419	Dec. 15 10:00 A	M 22 3 <b>73</b>	War Lot 1, all Lot 4, Blk 1 Fern Dell Tn Delton T13	R6E•
	HEAD	James Raymon	d.	Lin Downing, etux	W. Deed	Jan. 2 2:45 P	M 200	Pt. SE <sub>4</sub> SE <sub>4</sub> , Section 9, Tl3N, R3E.	
	HECK	Colleen M. Eldon D.		Bank of Spring Green	386807 Mortgage	1973 Jan. 24 3:15 I	273 M 199	Pt: NE'4; Pt: Nase'4, etc. all Sec. 30; also E'ane'4; Pt: Nase'4 Sec. 31, T9N, R3E.	garja and the state of the stat
	HEFTY	Ćamatamaa	L. Willard C.	The Pershee National Benja	386970	1973   3 10 T	273.	Pt: NWANWA Sec. 14, Tlln, R6E; Pt: SWANWA	
		Constance			386997	Feb. 2 3:40 F	373	Sec. 14, T11N, R6E	
	HEIMLICH		William H.	Melvin W. Flentje, etux	W. Deed	Feb. 5 11:25 A	M 667	Pt: S NW Sec.2, TION, R7E.  A right of roadway across the:  SW SW : & Pt: NW SW Sec. 10. TI3N. R3E.	April or 1996 and to district resident to the first of the control of the c
	HEAD, ETAL	Alice M. James Raymon	d	Robert L. Downing, etux	387164 Q.C. Deed			1 mi de de de la come de de de de de de de de de de de de de	To a parameter of Production of the Control of the
	HEAD, Etal	Alice M. James Raymond		Donald H. Downing	387165 Q.C. Deed	1973 Feb. 15 8:30	LM - 384 -	A right of roadway across the:  NW-NW-2 Sec. 15, T13N, R3E	
	HEAD, Etal	Alice M. James Raymond		Franklin Head, etux	387166_ Q.C. Deed	1973 Feb. 15 8:30	374 M 100	A right of roadway across the:	
		Anna			387167	1973	374	Manwa Sec. 15, Tl3N, R3E. A right of roadway across the:	THE RESERVE AND PROGRAMMENTS OF THE PROPERTY O
	HEAD	Franklin		Robert L. Downing, etux	Q.C. Deed		M 102 374	Pt: NE ANE Sec. 16, T13N, R3E.	The control of the co
	HEAD	Alice M. James Raymon	d	Donald H. Downing	1	1973 Feb. 15 8:30	M 90	Swaswa; & Pt: Nwaswa Sec. 10, T13N, R3E, etc.	administratives on the sector and the sector of the sector
	HEAD	Alice M. James Raymond		Robert L. Downing, etux	387163 L.Contract	1973 Feb. 15 8:30	374 M 93	NW4NW4 Sec. 15, Tl3N, R3E, etc.	
-					387537	1973	273	Pt. lot 8, pt. lot 9, Block 2, Lachmund's Add. to Vill. Sauk City. Pt. NE SW4; SE4W4, 12-9-6, etc.	
	HEGERFELD, etal	Kathleen A.	William H.	Farmers & Citizens Bank	Mortgage 387555	Mar. 8 10:50 A	M 696	Vill. Sauk City. Pt. NEADWA; SEANWA, 12-9-6, etc.	
1	HEMBERGER, Etal	Byrdell(Tabor	<b>)</b>	James R. Kahl, etux	387555_ W. Deed	1973 Mar. 9 1:00 P	м 463	Gov. Lot 2, Sec. 25, TION, R6E, Tn. Prairie du Sac	· Name of the second se
	HEIMLICH		   William	Ella Bahr	W. Deed	1973	374 455	Pt:Fractional Lot 2.Sec.36. TllN. R7E.	
	HEMA IDAN	Anees S.	,	The Baraboo National Bank	Consumer Re Est. Mtg.	1973 1 0 0 0	274	Pt:Fractional Lot 2, Sec. 36, TllN, R7E.  Land in Block 1 English's Subdivision of a part	
	Per. Rep.	Hiees D.		THE Dat about National Dank	387805	1973	AM 114 374	of Section 35-12-6, City Baraboo	and the second s
	HERBRAND, Estate by	/ Anton Jenness Dor:		Harry C. Herbrand	Q.C. Deed 56961	Mar. 27   8:30 A	м 566	Pt: Fraction 4 in Sec. 13, T9N, R6E Livestock and Machinery. 20 x 80 Harvestore locate	
	HEHENBERGER	JamesE.Howard		Production Credit Assin.	Fin. St.	Mar. 27 2:30	PM Filed	SW4 of Sec. 16. TION, R5E, owned by Howard Hehenber	ger.
٠.	HEHENBERGER	Doris Howard	Mary Michael	Production Credit Association of Baraboo	57005 Fin. St.	1973 Mar. 30 2:30	FILED	Livestock Machinery Undivided 1/3 int. in 20x80 Harv on SW4 Sec. 16, TlON, R5E (Howard Hehenberger land)	estore
	HEHENBERGER	Doris	Randall	Production Credit	57006	1973	FILED	Livestock Machinery Undivided 1/3 int. in 20x80	
	nenewoeagea	Howard	nandarr	Association of Baraboo	Fin. St. 387905	Mar. 30 2:30	PM 374	Harvestors SW4 Sec. 16, T10N, R5E (Howard Hehenberger	'. land)
; - ;	HELLENBRAND	Elaine C.	Theodore	J. Wilbert Diske, etux	W. Deed	Mar. 30 2:05	PM 626	Pt: NW Sec. 18, TllN, R5E, Tn. Freedom.	and the second second
	HERBRAND	Harry C.		Bank of Prairie du Sac	388158 Cons. Mtg.	1973 Apr. 16 10:30		Land in Frac. 4 Seco. 13, T9N, R6E	
	HERFORT +		Oneita A. Richard B.	State of Wisconsin Depart ment of Natural Resources		1973   May 7   11:40	375 AM 304	Town Baraboo Sec. 24, R6 Lot 5, Blk. 3 Edna Park Add. to Devil's Lake/	E
	HENRY	Dale A.		Sparta Federal Savings &	388658	1973	275	Pt: NWIANE Sec. 18, T13N, R6E.	
g +		Curtis W. rsonal Repres	entative	Loan Association		May 9 9:45 A	м 84 375	1 0: Mu-Sima Dec. 10 113M3 mons	Market for the second of particles and the second of the s
·	HERBRAND, Estate/ .	Anton	<del></del>	Harry C. Herbrand	Q.C.Deed 388812	May 17 8:30 A		Pt. Frac. 4, Sec. 13, T9N, R6E.	
	HERBRAND	Harry C.		Bank of Prairie du Sac	Con. Mtg.	May 17 8:30 A	м 202	Pt. Frac. 4, Sec. 13, T9N, R6E.	the second section and section is seen to be a second of the section of the secti
2	HENRICKSON, Estate	•	Lucille B.	Lawrence L. Henrickson	389001 Fin. Jdgmt.	1973 May 25 8:30 A	375 M 568	Dells Manor Unit No. 4, Town Delton.	, =
	HERWIG, Estate		Theodore E.	Pearl Herwig	389185 Fin. Jdemi	1973 June 5 9:55 A	м 375	T12N, ROE	I
			-		389234	1973	275	NW Sec. 31; Pt: NE SW Sec. 31; Pt: NW SW Sec. 31	,
	HELLMAN	Dene	Werner F.	The Baraboo National Bank	1	June 7 10:15	11	Lot 15, Carriage Hills Estates, City Baraboo.	
	HENDERSIN	Dolores		Irene Vorndran	389371 W. Deed	1973 June 14 8:30		Lot 9, Block 6, Post & Hoxie's Add. Vil. Spring Green	n.
;;	HELLAND, Etal	Hans O.	Stanton P.	City of Wisconsin Dells	389474 Easement	1973     June   19 8:30   A	376	Pt: Frac. Gov. Lot 1, Sec. 9, T13N, R6E.	
?;; ^ ;		,	•	1	3891,75	1973	376		ing the state of t
s; =	HELLAND, Etal	Hans O. Clara R.	Stanton P.	City of Wisconsin Dells	Easement 389490	June 19 8:30 A	275	Pt: Frac. Gov. Lot 1, Sec. 9, T13N, R6E. Parcel No. 6 Certified Survey Doc. No. 34486	gradients and the second of th
	HEITSCH	John F.		Bank of Middleton	Con. Mtg.	June 19 10:25	AM 743	Volume 1 of Certified Surveys page 16.	
	HEARN	Be <b>rnice</b>	Mark	Thelma Hearn	389581 W.Deed		376 AM 232	Lot 6, Block 19, Orig. Plat Vil. Ironton.	en en en en en en en en en en en en en e
	HESS, Estate	Edward R.		Geraldine J. Hess	389637	1973 mt. June26 1:55	376	NE <sub>4</sub> SW <sub>4</sub> & Pt:SW <sub>4</sub> SE <sub>4</sub> Sec. 9, T9N, R3E with exceptions	•
					389732	1973	276		and the second of the production of the second of the production of the second of the
	HEDBERG	Anna M. Carla R., J	ılia L.	Leland E. Cratty, etal	Part.Rel.	June 29 4:00 I	. 276	Sec. 26, Tl2N, R6E, Tn. Baraboo.	
<b>.</b> .	HEITSCH .	John F., Fred	A	Bank of Middleton Branigar Lake Properties	Cons. Mtg. 390169	July 6 9:45	AM 260 376	Parcel 6 Cert. Surv. Doc. 34486 Vol. 1 Cert. Surv. Pag	e 16
	HEIMANN		Sylvester	of Wisconsin, Inc.	W. Deed	July 24 10:05	II	Lot 32 Dutch Hollow Add. Branigar's Dutch Hollow Lake	e Sub.,etc.
	THEADN	77_		Note II III - 1 - 22	390254	1973	276	Volume 268 of Mortgages on page 228.	
	HEARN	Harry	Virginia J/	Neil H. Winchell, etux Branigar Lake	Satn. 390485	July 30 8:30 A	377	Lot 32 Dutch Hollow Additionof Branigar's Dutch	
	HEIMANN	Deborah A.	Sylvester	Properties of Wisconsin, In	c.W. Deed 390529	Aug. 8 9:50 A	M 148 277	Hollow Lake Sub., etc.	and the second s
: :	HENGSTLER	Howard L.	Lois E.	Farmers & Citizens Bank	Mortgage	Aug.   10 8:30 A	M   15	$N_{2}^{1}NW_{4}^{1}$ Sec. 35, Tl2N, R5E.	The second secon
	HENGSTLER	Howard L.	Lois E.	Farmers & Citizens Bank	390739 Mortgage	1973 Aug. 20 3:30 F		N-NW4, Sec. 35, T12N, R5E.	and a second war was a second
	HENKE	Eva E. Dean L.		Baraboo Federal Savings and Loan Association	391212 Mortgage	1973 Sept. 10 3:55	277		ım.
		Dorothy	T	The First National Bank &	391262	1973	277	Lot \( \mathred{\mu}, \) Block \( \mathred{\mu}, \) Holt's Add., Village of North Freedo.  Pt: \( \mathred{\mu}_{2}^{\overline{\mu}_{\overline{\mu}}} \) NE\( \mu_{\overline{\mu}}^{\overline{\mu}_{\overline{\mu}}} \) NE\( \mu_{\overline{\mu}}^{\overline{\mu}_{\overline{\mu}}} \) Sec. 5,	****
	HEATH	George H., Diane M.	vr.,,,,,,,,,,,,,,,,,,,,,,,,,,,,,,,,,,,,	Trust Company of Baraboo Baraboo Federal Savings	Mortgage 391328	1973	• 277		
	HENKE	Clifton T.		and Loan Association	Mortgage	Sept. 17 4:10 P	M 605	Lot 1, pt.Lot2, Blk.1, Skupniewitz Sub., City Batabo	1 <b>0</b> • • • • • • • • • • • • • • • • • • •

	_HE MAN
	HEALY
	HEMING
	HEGER
	HENRI
	HEFFR
	HENRY
	HEFFF
	HENR
ı	

FAULTLESS RECORD INDEX									
	GIVEN NAMES A TO K	GIVEN NAMES L TO Z	GRANTEE	1. NO. OF INSTRUMENT 2. KIND OF INSTRUMENT	DATE OF F	т	—	1. BOOK 2. PAGE	DESCRIPTION OF LANDS
EMSHROT	Arthur_Jr	Ruth L.	_The_Baraboo_National_Bank	391414 Mortgage 391526	1973 Sept. 19	2:45	PM	277 673 378	Pt. No Lot 24; pt. No Lot 23, Block 3, W. H. Jacob's Sub., City of Baraboo.
HENKE	Eloise	Wendell LaVonne Mari William Jay		L.Contr. 391663 Mortgage	Sept. 25 1973 Oct. 2	8:30	AM	378 148 278 130	Lot 7, Bluebird Add. to Lake Redstone Sub. Assessor's Lot 79 City of Reedsburg, being Pt: NW14 Sec. 10, T12N, R4E.
HENKE	e anne copiente um das I sus mora destalente communicates trafficmentalentalentes estalentes e	· colored defendance of some the second encountry and		391938	1973			378	
HELLAND, Etal	Gordon Hans O.	Lillian Stanton P.	Howard L. Hengstler, etu Riverview Boat Line	392072 W. Deed	Oct. 17 1973 Oct. 24			457 378 556	$N_2^{\frac{1}{2}}NW_{\frac{1}{4}}^{\frac{1}{4}}$ Sec. 35, Tl2N, R5E.  Wisconsin Dells Undivided 3/4 int.: Pt: $SW_{\frac{1}{4}}^{\frac{1}{2}}SE_{\frac{1}{4}}^{\frac{1}{4}}$ Sec.4-13-6 City/
HELLAND, etal	Hans O.	Stanton P.	Riverview Boat line	392107	1973 Oct. 25			378 571	An undivided int in: Pt. NWANE, being pt. Fr. Lot 1, Sec. 9, Tl3N, R6E, City of Wis. Dells,
HEALY		Timothy G.	Timothy G. Healy, etux	392402 Q.C.Deed	1973	8:30. A		379 13 379	Lot 2 Certified Survey No. 93, being Pt: NE SE 4-10-7, Town of Merrimac.
EMINGWAY, Deceased		Luella	Luella Hemingway, Deceas		t.Nov 9	3:25	PM	59	Death Record - See Record.
HEGERFELD	Kathleen	William	Wendelin Ballweg	392572 W. Deed	1973 Nov. 16	10:00	AM	379 183	Pt: Lot s 8 & 9/Lachmund's Addition to Villa of Sauk City.
HENRIKSON	Bernadine Albert G.		General Realty, Inc.		1973 Nov. 29 1	0:40	AM	379 313	Pt: $NW_{4}^{1}SE_{4}^{1}$ Sec. 21, T13N, R6E, Vil. Lake Delt
HEFFRON, Etal	Daniel R.		Farmers & Citizens Bank	392927 Mortgage	1973 Dec. 10	1:00	PM PM	279 291	Land in Blk 1, Orig. Plat of Prairie du Sac-Se
HENRY	Gladys	William	Richland Center Federal Savings & Loan Association	392938 Mortgage	1973 Dec. 11	8:30	AM	279 300	Lot 1 of Certified Survey No. 60, loc. in lots 3, Blk. 1, Titus Add., City_of_Reedsburg
HEFFRON, Etal	Daniel R.		Tarnutzer's, Inc.	393049 W. Deed	1973 Dec. 18	1		379 543	Land in Prairie du Sac (Orig. Plat) See Record
HENRY	Gladys	William	Joseph G. Templin, etux	393084 Mortgage	1973 Dec. 19	3:52	PM	279 417	Lot 1 Certified Surv. No. 60, (located in Lot 2 & 3 Blk. 1, Titus Add. City Reedsburg)
HENKE, etal	Doris Julius A.		The Baraboo National Bank	393100 Sub.Agmt.	1973 Dec. 20	2:17 F	M	279 434	Volume 210 of Mortgages on page 546. Pt. SE, Sec. 34, T12N, R6E. Vol. 279, Page
HELLPAP	Arthur E.	Regina	Allen P. Hill, etux	393406 W. Deed	1974 Jan. 15	10:45	MA	380 151	$E_{2}^{1}NE_{4}^{1}$ ; & Pt: $NE_{4}^{1}SE_{4}^{1}$ Sec. 7, T13N, R2E
HELLAND, Etal	Hans O.	Stanton P.	Riverview Boat Line	393542 W. Deed 393695	1974 Jan 28	8:30	MA	249	Undivided ½ int. in: Pt: Frac. Gov. Lot 1 Sec. T13N, R6E. Name of Pt. No. 2 Sec. 9, T13n, R6E
HEALY		Mary L. Timothy G	Bank of Prairie du Sac	Sec. Agmt.	Feb. 8	8:30	AM.	280 82 <b>380</b>	Lot 2 Cert. Surv. 93 being Pt: NE <sup>1</sup> <sub>4</sub> SE <sup>1</sup> <sub>4</sub> 4-10-7 Tn. Merrimac
HEHENBERGER	Elmer	Lucy	John Hehenberger, etal	393825 L.Contract 393877	1974 Feb. 20 1974	8:30	AM	501 280	Pt: $NE_{+}^{1}SW_{+}^{1}$ Sec. 36, Tl2N, R6E
HEALY		Thomas D.	State Bank of Cazenovia	Mortgage	Feb. 26		AM	204	Pt: $N_2^1 N E_{11}^1$ Sec. 21, T13N, R3E.
HERING, Etal		Patsy	James Raymond Berlin	393938 Q.C.Deed 394132	1974 Feb. 28	8:30	AM	380 587 280	$NW_{\overline{4}}^{1}NE_{\overline{4}}^{1}$ Sec. 3, T8N, R5E. Pt: $NE_{\overline{4}}^{1}SW_{\overline{4}}^{1}$ ; & $SE_{\overline{4}}^{1}NW_{\overline{4}}^{1}$ Sec. 12, T9N, R6E. Pt: N
HEGERFELD, Etal	Kathleen A.	William H.	John Hammerli	Mortgage 394385	Mar. 1	3 10:15	AM	373 381	& $SE_{\frac{1}{4}}^{1}NW_{\frac{1}{4}}^{1}$ Sec. 12, T9N, R6E.Pt: $NE_{\frac{1}{4}}^{1}SW_{\frac{1}{4}}^{1}$ ; &SE $\frac{1}{4}NW_{\frac{1}{4}}^{1}$
EISZ	Dianne Carol	Thomas E.	Harold A. Smith, etux	L.Contr. 394413	Mar. 27	]		206 280	Pt: Gov. Lot 4, Sec. 4, Tl3N, R6E
HERZING	Charles	, , , , , , , , , , , , , , , , , , ,	Alfred F. Gudenschwager	etal Mtg. 394500	Mar. 28	8:30	MA MA	569 280	Pt: $SE_{\frac{1}{4}}^{\frac{1}{4}}NE_{\frac{1}{4}}^{\frac{1}{4}}$ Sec. 22, TllN, R3E Pt: Lot 6, Lot 7 and Pt: Lot 8, Block 2
HEGERFELD, Etal	Kathleen A	William H	. Clarence A. Welke, etal	Mortgage 394512	Apr. 2	1:46		280	Lachmund's Add. Vil. Sauk City. North 99 feet of Lots 1 & 2 Block 2 Baraboo
HERMAN	Frank R.	Mary A.	Thorp Finance Corporation	Mortgage 394628	Apr. 3	1	- 1	632 <b>281</b>	Heights Add. City Baraboo.  Volume 267 of Mortgages on page 502.
IEDBERG	Anna M.		Leland E. Cratty, etal	Pt.Rel. 394667	Apr. 11 1974	11:15	AM	16 381	Pt. NE SW4, Sec. 26-12-6, Town of Baraboo, et Lot 5 Block 3 Edna Park Addition to Devil's
HERFORT	Albert Dale	Oneita A.	Richard Blann Herfort State of Wisconsin(Depart	Q.C.Deed 394669	Apr. 15	1		381	in Town of Baraboo R6E, Sec. 24  Lot 5 Block 3, Edna Park Addition to Devil's
HERFORT		Richard B.	ment of Natural Resources) Baraboo Federal Savings	W.Deed 394761	Apr. 15			419 281	Sec. 24, Tiln, R6E.
ENEGHAN	Joanne Janice K.	Thomas J.	and Loan Association	Mortgage 395319	Apr. 17			281	Lot 56 Canary Add. to Lake Redstone Sub. Assessor's Lot 78 Assessor's Plat City Reeds
HENKE	James W.		The Reedsburg Bank General Telephone	Mortgage 395647	May 14		- 1	493 382	being Pt: NE <sup>1</sup> <sub>4</sub> NW <sup>1</sup> <sub>4</sub> Sec. 10-12-4
HEIMLICH	Joan L.	Max	Company of Wisconsin	Esmt. 395767	1974	8:30		282	
HESS	Gayle W. Jane R.	was the second s	Farmers & Merchants Bank The American Exchange	Mortgage 396003	June 5 1974		" <b>i</b> i	282	Rkxxkaks Land in City Reedsburg - See Record.
IENKEL	James		Bank of Madison	Mortgage 396074	1974			383	Pt: Land in Sec. 28, TlON, R3E-See Record
HERRON, Est. by Pe	Rep.	Theo	Leonard Kluge General Telephone	W. Deed 396094	June 21 1974		Martin Maria Angeles San	133 383	Pt: $NE_{\frac{1}{4}}^{1}NE_{\frac{1}{4}}^{1}$ Sec. 35, Tl2N, R6E Pt: $NE_{\frac{1}{4}}^{1}NW_{\frac{1}{4}}^{1}$ Sec. 17, T9N, R4E. Pt: $SE_{\frac{1}{4}}^{1}NW_{\frac{1}{4}}^{1}$ Sec
ETZEL	Frank J.	,,,,,	Company of Wisconsin General Telephone	Esmt. 396095	June 24 1974	8:30	. AM	. 152 383	T9N, R4E & Ptiswinei Sec. 17, T9N, R4E,
HETZEL	John S.  Daleen M.	li l	Company_of_Wisconsin	Esmt. 396144	June 2 <sup>1</sup> 1974	8:30	MA	282	Pt: NE 1 NW Sec. 3, T9N, RBE, Tn. Franklin  Lot 29 The Windings located in Gov. Lot 2 Se
HEFFRON	Daniel R		Farmers & Citizens Bank  Carolyn A. Leatherberry	Mørtgage 396178 W. Deed	June 25 1971 June 26	1:00	PM PM	383	TlON, R6E, Tn. Prairie du Sac Assessor's lot 26 Black Hawk being Pt: NEus Sec. 8, T9N, R5E.
HEHENBERGER	Floyd F.	· · · · · · · · · · · · · · · · · · ·	The Baraboo National Bank	396181	1974	5 2:17		282 376	Land in Sec. 35-12-6 City Baraboo-See Record
HEMATDAN	Anees Bessie B.			396357	1974	8:30		282	Volume 258 of Mortgages on page 542
HELLER, HEALY	Howard	Timothy G.	George A. Ladron, etu General Telephone Company of Wisconsin	396527 Esmt.	1974 July 16			383 434	Pt: Lots 2 Certified Survey #93 in NE <sub>4</sub> SE <sub>4</sub> Sec T10N, R7E, Tn. Merrimac.
A M		Timothy G.	General Telephone Company of Wisconsin	396528 Esmt.	1974 July 16	8:30	AM	383	Pt: Lot 1 Certified Survey #93 in $NE_{\frac{1}{4}}^{1}SE_{\frac{1}{4}}^{1}$ Sec. 4, TlON, R7E, Tn. Merrimac.
HEALY	Claudine	Mary L.  Leonard C.	Gerald R. Alt, etux	396855 Land Contrac		8:30	AM	383	Pt: NE 1 No. 7, T8N, R4E, etc.
	Josephine			396857 Land_Contr	1974		"	383	II '
HETZEL HENTHORN	Geraldine J.  Bobby G.		John E. Schmitz  Leslie H. Bremer, etal	W. Deed	Aug. 1- 1974 Aug. 7	10:30			$SE_{\mu}^{1}SW_{\mu}^{1}$ Sec. 16, T13N, R6E, Hiawatha at the Del Lot 224 Sec. Add. to Hiawatha Sub. Lake Delto
CORPORATION AND AND AND AND AND AND AND AND AND AN	· INCIDITY ITA			14551			C1711		nieni cem imia mula liu liimwalila ilula lake lielalili

LOCATE NAME BY REFERENCE TO KEYTABLE IN FRONT OF THIS SECTION.

FAULTLESS RECORD INDEX

FAULTLESS RECORD INDEX	RANTOR			1. NO. OF INSTRUMENT	DATE OF RECEPTIO	N 1. BOOK	
SURNAME	GIVEN NAMES A TO K	GIVEN NAMES L TO Z	GRANTEE	2. KIND OF INSTRUMEN	MONTH DAY HOUR	PART 2. PAGE OF DAY	DESCRIPTION OF LANDS
HETZER	Jack J.  Brenda A.	- "	Vernon Electric Cooperative	397246 Esmt. 397626	1974 Aug. 23 9:45	AM 189 284	Lot 194-Alpine Add. Branigar's Dutch Hollow Lake Su
HEDGES	John P.		John A. Hedges, etux	Mortgage	Sept 16   9:00	AM 77	Pt: SW HNE Greenfield R7E, Tn. Greenfield
HEALY	Geraldine	Thomas_D.	Martin H. Berning, etux	397677 W. Deed 397680	1974 Sept. 18 8:30	384 AM 510	Lot 2 Cardinal Add. to Lake Redstone Sub.
HENTHORN	Bobby G.		Bank_of_Wisconsin_Dells		Sept. 18 8:3	D AM 12 385	Pt: SELSEL Sec. 15, T13N, R6E
HEBER,		Leonard C.	Gerald R. Alt, etux	Agreement	Oct. 14 8:30	AM 129	Pt: NE <sup>1</sup> 4NW <sup>1</sup> 4 Sec. 7, T8N, R4E
HENRY, Estate	· ;	Roy M.	Hulda Henry	398321 Cert.Term.	1974 Oct. 29 10:10		Lot 33 Warran Park City Baraboo
HEHENBERGER	Doris M. Howard G.		Bank of Prairie du Sa	398674 Mortgage	1974 Nov. 20 10:00	285 AM 83	Lot 10 Blk B Carlyn Sub. Vil. Prairie du Sac.
	Doris M. Juluis A.		Max J. Hill, Jr., etux	399066 Satn.	1974 Dec. 19 10:20	285	
HENKE	Alice M.	A THE AMERICAN PROPERTY AND ADMINISTRAÇÃO ADMINISTRAÇÃO AND ADMINI	7	399160	1974	386	
HEAD	James Raymo	nd.	Lawrence M. Hahn, etal	Q.C.Deed 399256	Dec. 30 11:10	386	Pt: $SW_{\mu}^{1}SE_{\mu}^{1}$ Sec. 9-13-3
HEMBERGER	Earl L. Doris		Jerry Suchoman, etux	W.Deed	Jan. 7 8:30	AM 312 285	Lot 3 Blk 5 Orig. Plat City Reedsburg.
HENKE	Julius A.	o constitutivitation tabilities state and additionation and the money	Wendell Henke, etux	399312 Satn.	Jan.   10   10:3	5 AM 545	Volume 210 of Mortgages on page 567. Undivided 2 interest in: N2 Lots 7 & 8 Block
HERFORT.	Janice L.		Gordon R. Herfort, etux	399388 Land Contr	1975 Jan. 15 2:30	386 PM 425	14 City Baraboo form. Adams.
HEHENBERGER	Floyd		Wilferd S. Gasser	399596 W. Deed	1975 Jan. 31 2:25	386 PM 600	$NE_{4}^{1}$ Sec. 1, T9N, R4E Tn. Troy; $SE_{4}^{1}SE_{4}^{1}$ Sec. 36, T10N, R4E, Pt: $SW_{4}^{1}SW_{4}^{1}$ Sec. 31, T10N, R5E, Tn. Honey Creek
- • • Mai Section of the section of	1 10,yu	Ruth A.		O FOOOIL	1975	387	
HERREWIG		William W.	North-West Telephone Compa	n <b>y</b> Easement 400116	1975	387	NW4SE4, 4-13-2 & NE4SW4, 2-13-2, Town Woodland.
HEIMLICH .	Daleen M.	. Max .	State of Wisconsin,	Dood	Mon   11   17 - 25	AM 244 286	Pt: NE <sup>1</sup> / <sub>4</sub> SE <sup>1</sup> / <sub>4</sub> Sec. 5, TION, R7E  Lot 29 The Windingsin Gov. Lot 2 Sec. 25, TION, R6E
_HEFFRON	Daniel R.		Farmers & Citizens Bank	400296 Cons.R.E. Sec.Agmt. 400306	Mar. 27 8:30	AM 498 286	In. Prairie du Sac.Pt:Assessor's Lot 48 Vil. Prairie
HELMS, Etal		Marilyn J. Thomas J.	The Reedsburg Bank	I MAT RASE	Mar    20 0.30	AM   505	Lots 8, 9, 10,; Pt: Lot 12; Pt: L t 7, etc. all Bl
HEIMLICH		Lora	Gordon R. Heimlich	400316 W. Deed	1975 Mar. 28 11:4	387 5 AM 383	$W_{\overline{2}}^{1}NE_{\underline{1}}^{1}SE_{\underline{1}}^{1}Sec. 30, Tlln, R7E$
	Doris J.		Baraboo National Bank, eta	400465	1975	286	Vol. 284 P. 77. Pt: $SW_{\frac{1}{4}}^{\frac{1}{4}}$ Sec. 9, TllN, R7E, Tn.
HEDGES	John A. Brenda A.	/4		400466	1975	286	
HEDGES	John P. Brenda A.		The Baraboo National Bank State of Wisconsin Depart-		Apr. 8 3:45	PM 634 286	Pt: SW <sub>4</sub> NE <sub>4</sub> Sec. 9, TllN, R7E, Tn. Greenfield
HEDGES	John P.	-	ment of Veterans Affairs	Mortgage 400508		PM 636 387	Pt: SW LNE Sec. 9, TllN, R7E, Tn. Greenfield
HERWIG, Estate	Harlan		Virginia Herwig	Fin. Jdgmt	Apr. 10 4:10	PM 525	W2SW4; Pt; E2SW4 Sec. 30, T12, R6E
HENKE	Anona L.	Roger W.	The Reedsburg Bank	400531 Mortgage	1975 Apr. 11 10:50	286 AM 673	Pt: WNNEL Sec. 9, Tl2N, R4E, City Reedsburg
HELLENBRAND	Elaine C.	Theodore J.	Robert Kieffer, Jr.,et	400607 1x1 W. Deed	1975 Apr. 16 9:15	387	
	. 2 o contro himanimonimonimonimo de deciminación de de deciminación de de deciminación de de deciminación de de deciminación	A AMERICAN CONTROL OF THE STATE		400732	1975	387	Pt: $SE_{4}^{1}NE_{4}^{1}$ Sec. 18, Tlln, R5E, Tn. Freedom Pt: $W_{2}^{1}NE_{4}^{1}$ Sec. 2, Tlln, R6E, City Baraboo. Pt: $NW_{4}^{1}NE_{4}^{1}$ & $SW_{4}^{1}NE_{4}^{1}$ Sec. 2, Tlln, R6E
HERMAN .	Frank R. Eunayne A.	Mary A.	Robert A. Mael	Q.C.Deed 400756	Apr. 23 3:00	287	
HERNDON	Glenn A.	Mary L.	The Baraboo National Bank	Sec.Agmt.	Apr. 25 1:40		$E_{2}^{1}SW_{4}^{1}$ Sec. 13 & $NE_{4}^{1}NW_{4}^{1}$ Sec. 24, T12N, R6E Pt: $NE_{4}^{1}SE_{4}^{1}$ SE. 4, T10N, R7E being Pt: Lots 1 & 2
HEALY			The State of Wisconsin .	Deed . 400912	Apr. 28 2:45	PM 717	Certified Survey No. 93
HENDERSON, Etal @	Alan		John F. Barrett, etux	W. Deed	May 5   10:10	AM    88	Lot 15 Woodpecker Add. To Lake Redstone Sub., etc.
ERRON, Est. by Per.	Rep.	Theo	Leonard Kluge	400925 W. Deed	1975 May 5 11:35	388 AM 97 388	Pt: NE <sup>1</sup> <sub>4</sub> NE <sup>1</sup> <sub>4</sub> Sec. 35-12-6  Rkx W Frac. ½ NW <sup>1</sup> <sub>4</sub> ; Pt: Frac. SW <sup>1</sup> <sub>4</sub> . N <sup>1</sup> <sub>2</sub> SE <sup>1</sup> <sub>4</sub> ; S <sup>1</sup> <sub>2</sub> NE <sup>1</sup> <sub>4</sub>
HELLENBRAND.	Elaine C.	Theodore J.	Theodore J. Hellenbrand,	400955 etal 0.C.De	<del>1</del> 975	AM 119	Rkx W Frac. $\frac{1}{2}$ NW $\frac{1}{4}$ ; Pt: Frac. SW $\frac{1}{4}$ . N $\frac{1}{2}$ SE $\frac{1}{4}$ ; S $\frac{1}{2}$ NE $\frac{1}{4}$ w/except. Pt: SE $\frac{1}{4}$ NW $\frac{1}{4}$ Sec. 18 Tlln, R5E
	Carol J.		The Federal Land	400985 Mortgage	1975 May 9 11:09	AM 259	
HEGNA	Duane L. Carol J.		Bank of Saint Paul of Baraboo	401012	May   9   11.09   1975	287	$NW_{4}^{1}$ $N_{2}^{1}NE_{4}^{1}$ w/except. $N_{2}^{1}S_{2}^{1}NE_{4}^{1}$ Sec. 10, TllN, R6E, etc.
HEGNA	Duane_L.		Production Credit Associati	on Mortgas 401018	e May 12 2:50		$NW_{+}^{1}$ ; Pt: $N_{2}^{1}NE_{+}^{1}$ ; $N_{2}^{1}S_{2}^{1}NE_{+}^{1}$ ; Sec. 10, TllN, R6E
HERWIG	The statement of the particle and based and comment and the particle at	Virginia	Paul D. Hasheider, etux	W. Deed	May 12 3:25	PM 153	$W_{2}^{1}SW_{4}^{1}$ ; Pt: $E_{2}^{1}SW_{4}^{1}$ Sec. 30, T12N, R6E
HEATH, Etal	MANAGES for administrative was a many money was a selection to an experience of the	Patricia Ann	The Reedsburg Bank	401110 Mortgage	1975   May 16 10:00	287 AM 359	Lot 8 Blk 4 Vil. North Freedom
HEAD	Franklin		James Raymond Head	401237 W.Deed	1975 May 28 8:30	388	Pt: NW1 NE1 Sec. 16, T13N, R3E
	Alice M.			401238	1975 May 28 8:30	388	Pt: NW <sup>1</sup> / <sub>4</sub> NE <sup>1</sup> / <sub>4</sub> Sec. 16, T13N, R3E
HEAD	James Raymond Daleen M.	Annual materials construct to a series of the series of th	Kenneth Stout, etux	W.Deed 401353	1975	388	A THE STATE OF THE
HEFFRON	Daniel R.		Robert L. Duncan, etux	W. Deed 401510	June 3 8:30	388	Pt: Assessor's Lot 48 Vil. Prairie du Sac
HENDRICKSON	. Alamana and and an an an an an an an an an an an an an	Rex R.	Victor Long, etux General Telephone	Land Contr. 401558	June 11 4:10	PM 510 388	Land in City Baraboo, Old Plat - See Record
HEPOLA	6	Mabel Zander	Company of Wisconsin	Esmt.	Fune   16   8:30	AM 553	Pt: Lot 2 Blk 28 Orig. Plat Vil. Sauk City
HELLENBRAND		Sharon A. Thomas J.	Farmers & Citizens Bank	401604 Mortgage	1975 June 17 1:15	PM 709	Pt: $SE_{\mu}^{1}NE_{\mu}^{1}$ Sec. 2, TlON, R7E, Vil. Merrimac
HERDKLOTZ	Frances R. Alvin E.		Gene L. Scholl	401906 W.Deed	1975 July 7 8:30	389 AM 25	Lot 17, Bellevue Resort, Town of Merrimac.
The state of the s	Harry P.	Mende C		402061 W. Deed	July 7 8:30 1975 July 16 10:00	389	
HEARN	Bernice	Mark S.	Frank Husker, etux	402148	1975		To multiply pec. 37-12-3, III. IFORCOI
IEBER	Claudine M.	Leonard C. Sandra Mae	Bank of Spring Green Baraboo Federal Savings	R.E.Sec.Agmt 402203	1975	288	
HEMMER	and the second case and appropriately an experience of the second case and	Lyman J.	and Loan Association	Mortgage 402408	July 24 11:2	· + + · · ·	Land in Jackson's Sub. City Baraboo-See Record
HEAD, Estate	Anna		Franklin Head	Fin. Jdgm	. Aug. 5 9:40	11 _	Pt: $N_{2}^{\frac{1}{2}}NE_{+}^{\frac{1}{2}}$ Sec. 16, Tl3N, R3E, Undivided $\frac{1}{2}$ int. in: Pt: $N_{2}^{\frac{1}{2}}NE_{+}^{\frac{1}{2}}$ Sec. 16, Tl3N, R3E, etc.
HESS, Estate	Joseph G.	a the state that the form the control of the form of the state of the	Catherine Hess	402412 Cert, Term		PM 540	Pt: Lots 4,5,6, Blk 5 Hills Add. Vil. Spring Green
	Adeline			402584	1975	389	Pt: Elnet Sec. 25; Pt: SWisei Sec. 24, Tlan, R5E

Section   Sect	ec. 16, T13N, R3E  . 8-10-5, Town of Honey Creek.  . 8-10-5, Town of Honey Creek.  Th. Dellona  t. Surv. 259 Vol. 2 Cert. Surv. P. 2  2 Victory Heights Add. City Baraboo  e Add. to Lake Redstone Sub., etc.  Th. Freedom  Sec. 35 & NWLNWL Sec. 36, T11N, R5E,  Lot 9 Blk 2 Vill. Plain.  6 Vil. Ironton  Sec. 16, T10N, R5E  Deeds on page 587. Vol. 37 Deed P.  Sec. 16, T10N, R5E  rt. Surv. Map 283 Vol. 2 Cert. Surv. 1  5, Clark's lat. Add., City of Reeds  3, T9N, R4E.  Sec. 1-11-6  1 Lot 5 Blk 18 Vil. West Baraboo  Surv. 302 Vol. 2 Cert. Surv. Page 3  ec. 4, T12N, R6E, Tn. Delton.  Sec. 1-12-5, Town of Excelsior.  2 10, pt. lots 12 & 7, Blk. 19,  City of Reedsburg.  NELUNEL Sec. 4, T9N, R4E  Plat of Prairie du Sac-See Record  and equipment used in  Huntley Hotel.
STATE   Company   Compan	Fied Survey No. 216 located in Pt: No. 112N, R5E, Tn. Excelsion  ec. 16, T13N, R3E  . 8-10-5, Town of Honey Creek.  . 8-10-5, Town of Honey Creek.  Th. Dellona  t. Surv. 259 Vol. 2 Cert. Surv. P. 2  2 Victory Heights Add. City Baraboo  e Add. to Lake Redstone Sub., etc.  Tn. Freedom  Sec. 35 & NW. NW. Sec. 36, TllN, R5E,  Lot 9 Blk 2 Vill. Plain.  6 Vil. Ironton  Sec. 16, TlON, R5E  Deeds on page 587. Vol. 37 Deed P.  Sec. 16, TlON, R5E  rt. Surv. Map 283 Vol. 2 Cert. Surv. Page 3  sec. 1-11-6  1 Lot 5 Blk 18 Vil. West Baraboo  Surv. 302 Vol. 2 Cert. Surv. Page 3  ec. 4, T12N, R6E, Tn. Delton.  Sec. 1-12-5, Town of Excelsion.  10, pt. lots 12 & 7, Blk. 19,  City of Reedsburg.  NEL NEL OF Prairie du Sac-See Record  and equipment used in  Huntley Hotel.
Merry 1	T12N, R5E, Tn. Excelsior  ec. 16, T13N, R3E  . 8-10-5, Town of Honey Creek.  . 8-10-5, Town of Honey Creek.  Th. Dellona t. Surv. 259 Vol. 2 Cert. Surv. P. 2  2 Victory Heights Add. City Baraboo e Add. to Lake Redstone Sub., etc.  Tn. Freedom Sec. 35 & NWHNWH Sec. 36, T11N, R5E, Lot 9 Blk 2 Vill. Plain. 6 Vil. Ironton  Sec. 16, T10N, R5E  Deeds on page 587. Vol. 37 Deed P. Sec. 16, T10N, R5E  rt. Surv. Map 283 Vol. 2 Cert. Surv.  5, Clark's lat. Add., City of Reeds 3, T9N, R4E.  Sec. 1-11-6  1 Lot 5 Blk 18 Vil. West Baraboo Surv. 302 Vol. 2 Cert. Surv. Page 3 ec. 4, T12N, R6E, Tn. Delton.  Sec. 1-12-5, Town of Excelsior.  2 10, pt. lots 12 & 7, Blk. 19, City of Reedsburg.  NEHNEH Sec. 4, T9N, R4E  . Plat of Prairie du Sac-See Record and equipment used in Huntley Hotel.
Section   President   John Head, etux   1.000   1.00	ec. 16, T13N, R3E  . 8-10-5, Town of Honey Creek.  . 8-10-5, Town of Honey Creek.  Th. Dellona  t. Surv. 259 Vol. 2 Cert. Surv. P. 2  2 Victory Heights Add. City Baraboo  e Add. to Lake Redstone Sub., etc.  Th. Freedom  Sec. 35 & NWLNWL Sec. 36, T11N, R5E,  Lot 9 Blk 2 Vill. Plain.  6 Vil. Ironton  Sec. 16, T10N, R5E  Deeds on page 587. Vol. 37 Deed P.  Sec. 16, T10N, R5E  rt. Surv. Map 283 Vol. 2 Cert. Surv. 1  5, Clark's lat. Add., City of Reeds  3, T9N, R4E.  Sec. 1-11-6  1 Lot 5 Blk 18 Vil. West Baraboo  Surv. 302 Vol. 2 Cert. Surv. Page 3  ec. 4, T12N, R6E, Tn. Delton.  Sec. 1-12-5, Town of Excelsior.  2 10, pt. lots 12 & 7, Blk. 19,  City of Reedsburg.  NELUNEL Sec. 4, T9N, R4E  Plat of Prairie du Sac-See Record  and equipment used in  Huntley Hotel.
HENGERESCRIM   Baymond   Prima   Howard Hebenberger, etus   More of the primary   Mark Rumerow   More of the primary   Mark Rumerow   More of the primary   Mark Rumerow   More of the primary   Mark Rumerow   More of the primary   More of th	. 8-10-5, Town of Honey Creek.  . 8-10-5, Town of Honey Creek.  Th. Dellona t. Surv. 259 Vol. 2 Cert. Surv. P. 2 2 Victory Heights Add. City Baraboo e Add. to Lake Redstone Sub., etc.  Th. Freedom Sec. 35 & NWHNWH Sec. 36, TllN, R5E, Lot 9 Blk 2 Vill. Plain. 6 Vil. Ironton Sec. 16, TlON, R5E Deeds on page 587. Vol. 37 Deed P. Sec. 16, TlON, R5E rt. Surv. Map 283 Vol. 2 Cert. Surv. 5, Clark's lat. Add., City of Reeds 3, T9N, R4E. Sec. 1-11-6 1 Lot 5 Blk 18 Vil. West Baraboo Surv. 302 Vol. 2 Cert. Surv. Page 3 ec. 4, Tl2N, R6E, Tn. Delton.  Sec. 1-12-5, Town of Excelsion. 2 10, pt. lots 12 & 7, Blk. 19, City of Reedsburg.  NEHNEH Sec. 4, T9N, R4E  . Plat of Prairie du Sac-See Record and equipment used in Huntley Hotel.
Doris   Noward   Max Kummerow   Lend Out.   1975   8   150 AM   390   80   80   80   80   80   80   80	Th. Dellona t. Surv. 259 Vol. 2 Cert. Surv. P. 2 2 Victory Heights Add. City Baraboo e Add. to Lake Redstone Sub., etc. Th. Freedom Sec. 35 & NW NW NW Sec. 36, Tlln, R5E, Lot 9 Blk 2 Vill. Plain. 6 Vil. Ironton Sec. 16, TlON, R5E Deeds on page 587. Vol. 37 Deed P. Sec. 16, TlON, R5E rt. Surv. Map 283 Vol. 2 Cert. Surv. Sec. 16, TlON, R5E rt. Surv. Map 283 Vol. 2 Cert. Surv. Sec. 1-11-6 1 Lot 5 Blk 18 Vil. West Baraboo Surv. 302 Vol. 2 Cert. Surv. Page 3 ec. 4, Tl2N, R6E, Th. Delton.  Sec. 1-12-5, Town of Excelsior. 10, pt. lots 12 & 7, Blk. 19, City of Reedsburg.  NE NE OF Prairie du Sac-See Record and equipment used in Huntley Hotel.
Mark Numberson   Land Cont.   Sept. 8   81   30   135   35   35   35   35   35   35   3	t. Surv. 259 Vol. 2 Cert. Surv. P. 2  2 Victory Heights Add. City Baraboo e Add. to Lake Redstone Sub., etc. Tn. Freedom Sec. 35 & NW\(\frac{1}{2}\)N\(\frac{1}{2}\)N\(\frac{1}
MILLEY   Don D.   Phoche J.   Glass Nyington, etw.   Mortgage   Sept. 30 9:139 M   501   Parcel I Cert. Surv.   100 20   100 21   112   112   110 20   110 21   112   110 21   112   110 21   112   110 21   110 21   112   110 21   110 21   112   110 21   110 21   112   110 21   110 21   112   110 21   110 21   110 21   112   110 21	2 Victory Heights Add. City Baraboo e Add. to Lake Redstone Sub., etc. Th. Freedom Sec. 35 & NWW Sec. 36, TllN, R5E, Lot 9 Blk 2 Vill. Plain. 6 Vil. Ironton Sec. 16, TlON, R5E Deeds on page 587. Vol. 37 Deed P. Sec. 16, TlON, R5E rt. Surv. Map 283 Vol. 2 Cert. Surv. Sec. 16, TlON, R5E rt. Surv. Map 283 Vol. 2 Cert. Surv. Sec. 1-11-6 1 Lot 5 Blk 18 Vil. West Baraboo Surv. 302 Vol. 2 Cert. Surv. Page 3 ec. 4, Tl2N, R6E, Th. Delton. Sec. 1-12-5, Town of Excelsior. 2 10, pt. lots 12 & 7, Blk. 19, City of Reedsburg. NEUNEL Sec. 4, T9N, R4E Plat of Prairie du Sac-See Record and equipment used in Huntley Hotel.
REMEMBERGON   Raymond   Remain   Rema	The Freedom Sec. 35 & NWHNWH Sec. 36, The Freedom Sec. 35 & NWHNWH Sec. 36, The Freedom Lot 9 Blk 2 Vill. Plain.  6 Vil. Ironton Sec. 16, The Freedom Sec. 1
	Tn. Freedom Sec. 35 & NWHNWH Sec. 36, TllN, R5E, Lot 9 Blk 2 Vill. Plain.  6 Vil. Ironton Sec. 16, TlON, R5E Sec. 16, TlON, R5E Deeds on page 587. Vol. 37 Deed P. Sec. 16, TlON, R5E rt. Surv. Map 283 Vol. 2 Cert.Surv.l  5, Clark's lat. Add., City of Reeds 3, T9N, R4E. Sec. 1-11-6 1 Lot 5 Blk 18 Vil. West Baraboo Surv. 302 Vol. 2 Cert. Surv. Page 3 ec. 4, Tl2N, R6E, Tn. Delton.  Sec. 1-12-5, Town of Excelsior.  2 10, pt. lots 12 & 7, Blk. 19, City of Reedsburg.  NEHNEH Sec. 4, T9N, R4E  Plat of Prairie du Sac-See Record and equipment used in Huntley Hotel.
Description   Robert L. Berry, stux   Description   Robert L. Berry, stux   Description   Robert L. Berry, stux   Robert L.	Lot 9 Blk 2 Vill. Plain.  6 Vil. Ironton  Sec. 16, TlON, R5E  Sec. 16, TlON, R5E  Deeds on page 587. Vol. 37 Deed P.  Sec. 16, TlON, R5E  rt. Surv. Map 283 Vol. 2 Cert.Surv.  5, Clark's lst. Add., City of Reeds  3, T9N, R4E.  Sec. 1-11-6  1 Lot 5 Blk 18 Vil. West Baraboo  Surv. 302 Vol. 2 Cert. Surv. Page 3  ec. 4, Tl2N, R6E, Tn. Delton.  Sec. 1-12-5, Town of Excelsior.  10, pt. lots 12 & 7, Blk. 19,  City of Reedsburg.  NELNEL Sec. 4, T9N, R4E  Plat of Prairie du Sac-See Record and equipment used in Huntley Hotel.
######################################	Sec. 16, TION, R5E  Sec. 16, TION, R5E  Deeds on page 587. Vol. 37 Deed P. Sec. 16, TION, R5E  rt. Surv. Map 283 Vol. 2 Cert.Surv.  5, Clark's lst. Add., City of Reeds  3, T9N, R4E.  Sec. 1-11-6  1 Lot 5 Blk 18 Vil. West Baraboo Surv. 302 Vol. 2 Cert. Surv. Page 3 ec. 4, T12N, R6E, Tn. Delton.  Sec. 1-12-5, Town of Excelsion.  10, pt. lots 12 & 7, Blk. 19, City of Reedsburg.  NEUNEL Sec. 4, T9N, R4E  Plat of Prairie du Sac-See Record and equipment used in Huntley Hotel.
### Thelms M. Harry Heern   W.Deed   1975   150   M   213   Pt: Outlot 6 Vil. Inc.   110	Sec. 16, TION, R5E  Sec. 16, TION, R5E  Deeds on page 587. Vol. 37 Deed P.  Sec. 16, TION, R5E  rt. Surv. Map 283 Vol. 2 Cert.Surv.  5, Clark's lst. Add., City of Reed  3, T9N, R4E.  Sec. 1-11-6  1 Lot 5 Blk 18 Vil. West Baraboo Surv. 302 Vol. 2 Cert. Surv. Page 3 ec. 4, T12N, R6E, Tn. Delton.  Sec. 1-12-5, Town of Excelsior.  2 10, pt. lots 12 & 7, Blk. 19, City of Reedsburg.  NEUNEL Sec. 4, T9N, R4E  Plat of Prairie du Sac-See Record and equipment used in Huntley Hotel.
HEIMERGEGE   Raymond   Howard Hehenberger, ctux   No.   100.00   May   1.00   May	Sec. 16, TION, R5E  Sec. 16, TION, R5E  Deeds on page 587. Vol. 37 Deed P. Sec. 16, TION, R5E  rt. Surv. Map 283 Vol. 2 Cert.Surv.  5, Clark's lat. Add., City of Reed  3, T9N, R4E.  Sec. 1-11-6  1 Lot 5 Blk 18 Vil. West Baraboo Surv. 302 Vol. 2 Cert. Surv. Page 3 ec. 4, T12N, R6E, Tn. Delton.  Sec. 1-12-5, Town of Excelsior.  2 10, pt. lots 12 & 7, Blk. 19, City of Reedsburg.  NELNEL Sec. 4, T9N, R4E  Plat of Prairie du Sac-See Record and equipment used in Huntley Hotel.
SHENDERGER   Reymond   Howard Hehenberger, etw.   W.   Deed   Rov.   2   10:05   M.   420   Vol.   101 of Deeds on   Vol.   10:05   M.   420   Vol	Sec. 16, TION, R5E  Deeds on page 587. Vol. 37 Deed P. Sec. 16, TION, R5E  rt. Surv. Map 283 Vol. 2 Cert.Surv.  5, Clark's lat. Add., City of Reed  3, T9N, R4E.  Sec. 1-11-6  1 Lot 5 Blk 18 Vil. West Baraboo Surv. 302 Vol. 2 Cert. Surv. Page 3 ec. 4, T12N, R6E, Tn. Delton.  Sec. 1-12-5, Town of Excelsior.  10, pt. lots 12 & 7, Blk. 19, City of Reedsburg.  NEUNEL Sec. 4, T9N, R4E  Plat of Prairie du Sac-See Record and equipment used in Huntley Hotel.
HOWATCH   Howard	Deeds on page 587. Vol. 37 Deed P. Sec. 16, TION, R5E  rt. Surv. Map 283 Vol. 2 Cert.Surv.  5, Clark's lat. Add., City of Reed  3, T9N, R4E.  Sec. 1-11-6  1 Lot 5 Blk 18 Vil. West Baraboo Surv. 302 Vol. 2 Cert. Surv. Page 3 ec. 4, T12N, R6E, Tn. Delton.  Sec. 1-12-5, Town of Excelsior.  10, pt. lots 12 & 7, Blk. 19, City of Reedsburg.  NELNEL Sec. 4, T9N, R4E  Plat of Prairie du Sac-See Record and equipment used in Huntley Hotel.
EMERGERGER   Howard   Horman S. Kirmel, etux   Land Control   1975   1975   1976   1975   1976   1975   1976   1975   1976   1975   1976   1976   1977   1976   1977   1976   1977   1976   1977   1976   1977   1976   1977   1976   1977   1976   1977   1977   1976   1977   1976   1977   1976   1977   1976   1977   1976   1977   1976   1977   1976   1977   1976   1977   1976   1977   1976   1977   1976   1977   1976   1977   1976   1977   1	Tt. Surv. Map 283 Vol. 2 Cert.Surv.  5, Clark's lat. Add., City of Reed  3, T9N, R4E.  Sec. 1-11-6  1 Lot 5 Blk 18 Vil. West Baraboo Surv. 302 Vol. 2 Cert. Surv. Page 3 ec. 4, T12N, R6E, Tn. Delton.  Sec. 1-12-5, Town of Excelsior.  2 10, pt. lots 12 & 7, Blk. 19, City of Reedsburg.  NEUNE Sec. 4, T9N, R4E  Plat of Prairie du Sac-See Record and equipment used in Huntley Hotel.
HEDDEN   Alma	5, Clark's lat. Add., City of Reed. 3, T9N, R4E.  Sec. 1-11-6  1 Lot 5 Blk 18 Vil. West Baraboo Surv. 302 Vol. 2 Cert. Surv. Page 3 ec. 4, T12N, R6E, Tn. Delton.  Sec. 1-12-5, Town of Excelsior.  10, pt. lots 12 & 7, Blk. 19, City of Reedsburg.  NEUNEU Sec. 4, T9N, R4E  Plat of Prairie du Sac-See Record and equipment used in Huntley Hotel.
EEDEN   Alma	Sec. 1-11-6  1 Lot 5 Blk 18 Vil. West Baraboo Surv. 302 Vol. 2 Cert. Surv. Page 3 ec. 4, T12N, R6E, Tn. Delton.  Sec. 1-12-5, Town of Excelsior. 2 10, pt. lots 12 & 7, Blk. 19, City of Reedsburg.  NELNEL Sec. 4, T9N, R4E  Plat of Prairie du Sac-See Record and equipment used in Huntley Hotel.
Lawrence Hetzel	Sec. 1-11-6  1 Lot 5 Blk 18 Vil. West Baraboo Surv. 302 Vol. 2 Cert. Surv. Page 3 ec. 4, T12N, R6E, Tn. Delton.  Sec. 1-12-5, Town of Excelsior. 2 10, pt. lots 12 & 7, Blk. 19, City of Reedsburg.  NEUNEU Sec. 4, T9N, R4E  Plat of Prairie du Sac-See Record and equipment used in Huntley Hotel.
### BEATH	l Lot 5 Blk 18 Vil. West Baraboo Surv. 302 Vol. 2 Cert. Surv. Page 3 ec. 4, T12N, R6E, Tn. Delton.  Sec. 1-12-5, Town of Excelsior.  10, pt. lots 12 & 7, Blk. 19, City of Reedsburg.  NEUNEU Sec. 4, T9N, R4E  Plat of Prairie du Sac-See Record and equipment used in Huntley Hotel.
Inez O   Bert L   Betty L   Betty L   Betty L   Berty L   Betty L   Betty L   Betty L   Betty L   Betty L   Betty L   Betty L   Betty L   Betty L   Betty L   Betty L   Beraboo Federal Savings   Bort L   Betty L   B	l Lot 5 Blk 18 Vil. West Baraboo Surv. 302 Vol. 2 Cert. Surv. Page 3 ec. 4, T12N, R6E, Tn. Delton.  Sec. 1-12-5, Town of Excelsior.  10, pt. lots 12 & 7, Blk. 19, City of Reedsburg.  NEUNEU Sec. 4, T9N, R4E  Plat of Prairie du Sac-See Record and equipment used in Huntley Hotel.
Reform   Betty I.	Surv. 302 Vol. 2 Cert. Surv. Page 3 ec. 4, T12N, R6E, Tn. Delton.  Sec. 1-12-5, Town of Excelsior.  10, pt. lots 12 & 7, Blk. 19, City of Reedsburg.  NE4NE4 Sec. 4, T9N, R4E  Plat of Prairie du Sac-See Record and equipment used in Huntley Hotel.
EINZELMAN   Richard F.   The Reedsburg Bank   Notage   Dec.   16   8130   AM   31   76   Cots 8, 9 & 10, pt.	Sec. 1-12-5, Town of Excelsior.  10, pt. lots 12 & 7, Blk. 19, City of Reedsburg.  NELNEL Sec. 4, T9N, R4E  Plat of Prairie du Sac-See Record and equipment used in Huntley Hotel.
Marilyn J.   The Reedsburg Bank   Moltgog   Dec.   10   100   0   0   0   0   0   0   0	NEUNEL Sec. 4, TON, RAE  Plat of Prairie du Sac-See Record and equipment used in Huntley Hotel.
HEFFRON   Daniel R   Marilyn J   Thomas L   Schneller   etw   W   Deed	NEuNEu Sec. 4, T9N, R4E  • Plat of Prairie du Sac-See Record and equipment used in Huntley Hotel.
Heffron   Daniel R.   Marilyn J.   Thomas J.   Schneller, etw.   W.   Deed   1775   10:3 DAM   705   Land in Orig. Flat of All fixtures and equi operation of Hurtley   1675   1975   10:3 DAM   705   Land in Orig. Flat of All fixtures and equi operation of Hurtley   1675   1975   10:3 DAM   705   Land in Orig. Flat of All fixtures and equi operation of Hurtley   1675   1975   165   1975   165   1975   165   1975   1675   1975   1675   1675   1975   167	• Plat of Prairie du Sac-See Record and equipment used in Huntley Hotel.
ETFRON	and equipment used in Huntley Hotel.
EIMS, Etal	Huntley Hotel.
ENRY	
EENRY   Constance   Robert W.   partment of Veterans Affairs   Morotogage   Morot	neadows First Addition located in 1,T9N,R6E,Vil.of Prairie du Sac.
Carol J.   Duane L.   Edmund J. Schrang   405067   W. Deed   405115   1976   1976   291   1976   291   211	Meadows, Vil. of Prairie du Sac.
Milliam A.   Robert F. Gulbrandsen, etax   Satn.   Jan.   5   11:30   AM   586   291   Assessor's Add. Vil.   Assessor's Lot 9 Asses   105:107   Assessor's Lot 9 Asses   105:107   Assessor's Lot 9 Asses   105:107   Am.   10:30   Am.   10:	Surv. 284 Vol. 2 Page 284. Pt: SW
Effron   Eddie R.   Daniel R.   Richard E.   Sharon A.   Sharon A.   Thomas J.   Postal Service   Lease   John M. Van Deraa, etal   Hop103   John M. Van Deraa, etal   Hop360   John M.   Janes Raymond   Robert L. Downing, etux   Hop40592   John M.   Janes Raymond   Howard Hehenberger, etux   State of Wisconsin, Depart   Hop915   Lot 1 Cert. Surv. 321   John M. Van Deraa Affairs   Lot 1 Cert. Surv. 321   John M. John M	of Mortgages on page 544. Pt: Lot
Sharon A.   The United States   105173   1976   216.   216.   216.   217.   2	W/6
Betty   Gordon R.   John M. Van Deraa, etal   HoS191   1976   1976   1976   100	France: France: a control to taken and some out a so sin a co
Hence   Gordon R.   John M. Van Deraa, etal   Bldg.Restr.   Jan.   8   1:55 PM   100   Lot 1 Pt:Lot 2 Blk 1	Sec. 2, TION, R7E, VII. Merrimac
Henke   Clifton T.	NW <sup>1</sup> 4, Sec. 4-12-6.
HEAD   James Raymond   Robert L. Downing, etux   W. Deed   100	2 Blk 1 Skupniewitz Sub.City Barak
HEHENBERGER   V   Erna   Raymond   Howard Hehenberger, etux   State of Wisconsin, Depart   405915   1976   1976   1976   100   Lot 17 Lubec Meadows   1976   1976   100   101   10	15, T13N, R3E Honey Cree
ENRY Constance J. Robert W. ment of Veterans Affairs Mortgage Feb. 25 8:30 AM 919 T9N, R6E, Vil. Prairie 405939 1976  HELM, Estate Everett M. Eunice J. Erickson Fin. Jdgmt Mar. 9 8:30 AM 197 NW4 Sec. 2, T12N, R6E HENDRICKSON Anna Brian F.Krusko, etux 406174 1976  HEDBERG Anna Leland E. Cratty, etal Part.Rel. Apr. 2 4:05 PM 782 Sec. 26, T12N, R6E, timestric Mortgage Feb. 25 8:30 AM 919 T9N, R6E, Vil. Prairie 405939 1976  W. Deed Feb. 27 8:30 AM 13 Lot 1 Block C Carlyn's 406081 1976  W. Deed Mar. 9 8:30 AM 197 NW4 Sec. 2, T12N, R6E Mar. 15 10:30 AM 336 NE4NE4 Sec. 11, T12N, 406478 1976  Part.Rel. Apr. 2 4:05 PM 782 Sec. 26, T12N, R6E, timestric Mortgage Feb. 25 8:30 AM 919 T9N, R6E, Vil. Prairie 405939 1976  W. Deed Mar. 15 10:30 AM 336 NE4NE4 Sec. 11, T12N, 406478 1976  Part.Rel. Apr. 2 4:05 PM 782 Sec. 26, T12N, R6E, timestric Mortgage Feb. 25 8:30 AM 919 T9N, R6E, Vil. Prairie 405939 1976  W. Deed Mar. 15 10:30 AM 336 NE4NE4 Sec. 2, T12N, R6E, timestric Mortgage Feb. 25 8:30 AM 197 NW4 Sec. 2, T12N, R6E, timestric Mortgage Feb. 25 8:30 AM 197 NW4 Sec. 2, T12N, R6E, timestric Mortgage Feb. 25 8:30 AM 197 NW4 Sec. 2, T12N, R6E, timestric Mortgage Feb. 25 8:30 AM 197 NW4 Sec. 2, T12N, R6E, timestric Mortgage Feb. 25 8:30 AM 197 NW4 Sec. 2, T12N, R6E, timestric Mortgage Feb. 25 8:30 AM 197 NW4 Sec. 2, T12N, R6E, timestric Mortgage Feb. 25 8:30 AM 197 NW4 Sec. 2, T12N, R6E, timestric Mortgage Feb. 25 8:30 AM 197 NW4 Sec. 2, T12N, R6E, timestric Mortgage Feb. 25 8:30 AM 197 NW4 Sec. 2, T12N, R6E, timestric Mortgage Feb. 25 8:30 AM 197 NW4 Sec. 2, T12N, R6E, timestric Mortgage Feb. 25 8:30 AM 197 NW4 Sec. 2, T12N, R6E, timestric Mortgage Feb. 25 8:30 AM 197 NW4 Sec. 2, T12N, R6E, timestric Mortgage Feb. 25 8:30 AM 197 NW4 Sec. 2, T12N, R6E, timestric Mortgage Feb. 25 8:30 AM 197 NW4 Sec. 2, T12N, R6E, timestric Mortgage Feb. 27 NW4 Sec. 2, T12N, R6E, timestric Mortgage Feb. 27 NW4 Sec. 2, T12N, R6E, timestric Mortgage Feb. 27 NW4 Sec. 2, T12N, R6E, timestric Mortgage Feb. 27 NW4 Sec. 2, T12N, R6E, timestric Mortgage	Surv. 321 Vol. 2 Surv. Pg. 321 Tn./
Judith A. James T. Gerald A. Young, etux W. Deed Feb. 27 8:30 AM 13 Lot 1 Block C Carlyn's 406081 1976	Meadows First Add. in $SE_{\mu}^{1}NW_{\mu}^{1}$ Sec. 1. Prairie du Sac
HELM, Estate Everett M. Eunice J. Erickson   406081   1976   1976   101   1976   101   1976   101   1976   101   1	C Carlyn's Sub. Vil. Prairie du Sac
HENDRICKSON Anna Brian F.Krusko, etux 406174 1976   101   10:30 AM 336   NEL NEL NEL NEL NEL NEL NEL NEL NEL NEL	
HEDBERG Anna Leland E. Cratty, etal Part.Rel. Apr. 2 4:05 PM 782 Sec. 26, T12N, R6E, to	
HEDBERG Anna Leland E. Cratty, etal Part.Rel. Apr. 2 4:05 PM 782 Sec. 26, T12N, R6E, to	of Mortgages on page 502. Pt: NEuSw
	N, R6E, tn. Baraboo
HENER Janet L. Thomas H. Jean Luitgaarden W. Deed Apr. 2 10:00 AM 758 Lot 5 Meadowlark Add.  Eva E. Baraboo Federal Savings 406520 1976 101	lark Add. to Lake Redstone Sub., etc
INKE   Dean L.   and Loan Association   Mortgage   Apr. 6   2:05   PM   845   Lot 4 Blk 1 Holt's Ac	Holt's Add. Vil. North Freedom
HENKE   Clifton Thomas   Bernard N.J. Chaudoir, etux   W. Deed   Apr. 12   2:45   PM   38   Pt: SELNEL Sec. 36,	Sec. 36, Tl2N, R6E, City Baraboo
406670   1976   102     HERMANSON	Vil. Sauk City & 12 Blk 10 Turner & Grubb's Add./
HEMSHROT, Estate Alma Arthur Hemshrot App Trans. Jt. Prop. May 4 1:10 PM 738 Volume 249 of Deeds of	of Deeds on page 183.
Louise C. 407166 1976 102  HENNEBERG Werner O. Lawrence I. Barrett, etux W. Deed May 5 1:10 PM 795 E2SE4SW4 Sec. 3, Tl	
Wilma M. 407614 1976 103	
HERR Leonard M. John A. Breneman, etux W. Deed May 26 8:30 AM 529 Lot 4 Blk 11 Vill. Ly	l Vill. Lyons now Vil. West Baraboo Sec. 21, Tl3N, R6E



FAULTLESS RECORD INDEX					T					
SURNAME	GIVEN NAMES A TO K	GIVEN NAMES L TO Z	GRANTEE	1. NO. OF INSTRUMENT 2. KIND OF INSTRUMENT	DATE	OF R	HOUR	PART OF DAY	1. BOOK 2. PAGE	DESCRIPTION OF LANDS
HERMAN	Dillie Arthur		Robert A. Herman, etux	407679 Land. Cont		28	3:15	. PM	103 637	Pt: $NE_{\mu}^{1}SW_{\mu}^{1}$ Sec. 16, T13N, R6E
HEDRICH	Diane R.	Ronald D.	Western Federal Savings and Loan Association	407708 Mortgage 407764	1976 June 1976	1	9:45	MA	103 672 103	Lot 11 Plat of Meadow View Estates Village of Lake Delton in NW4SW4 Sec. 27, T13N, R6E
HERWIG, Est. by Per.1	e <b>p.</b>	  Pearl_Claridge	James Cummings	Q.C.Deed 408363	June 1976	2	2.45	PM		$NW_{\frac{1}{4}}^{\frac{1}{4}}$ Sec. 31; Pt: $N_{\frac{1}{2}}^{\frac{1}{2}}SW_{\frac{1}{4}}^{\frac{1}{4}}$ Sec. 31, Tl2N, R6E
HEARN	Harry		Percy Pearson, etux	Satn. 408641	June 1976	30	.	_MA	634 <b>105</b>	Volume 282 of Mortgages on page 48
HENKE	Anona L.	Roger W.	Kenneth H. Conway, etal	408859	1976		9:40		105	Pt: WanE Sec. 9, Tl2N, R4E, City Reedsburg
HENGSTLER	Howard L.	Lois E.	Farmers & Citizens Bank James Arend, etal	409039	1976		12:30 3:42		105	$N_2^1NW_4^1$ Sec. 35, T12N, R5E.  Volume 267 of Mortgages on page 502
HEDBERG HEHENBERGER	Anna M. Doris Howard		Alfred K. Hertler	Satn. 409246 W.Deed	1976	]	8:30		105	Lot 1 Certified Survey #321, Vol. 2, P. 321, Town Honey C
HERMAN .	Frank R.	Mary A.	Thorp Finance Corporation	409286	1976		10:07		106	Pt. lots 1 & 2 Blk. 2 Baraboo Heights Add. City Baraboo.
HELLENBRAND	Elaine K. Alvin C.	V	Baraboo Federal Savings and Loan Association	409427 Mortgage	1976	6	8:30	·	106	Lot 1 Cert. Surv. 414 Vol. 2Cert. Surv. Page 414 Pt:W2NW4 Sec. 4, T8N, R5E
HENKE	Durlin		Orland Breunig .	409480 W.Deed		19	3:10	PM	106 341	Pt. lots 1 & 2 Blk. 13 Village of Sauk City.
HEENAN	Doris J. John H.		First Federal Savings and Loan Association of Ma		19' Aug	27	2:10	PM.	_106 631	Pt: Lot 2 Blk 38 Orig. Plat Sauk City
HEARN	Harry P. Bernice	Thelma Mark S.	Lawrence M. Meyer, etal	Chronica a proportional accompany-resource rate of a contract of a super-rate and	1976 Sept	1	9:15_	ΑM		$N_{2}^{\frac{1}{2}}SE_{4}^{\frac{1}{2}}$ Sec. 35, w/except. Pt: $S_{2}^{\frac{1}{2}}SE_{4}^{\frac{1}{2}}$ Sec. 35, T12N R3E
HELM	Esther		Charles L. Helm	410484 W. Deed 410545	197 Oct.	8	8:30	АМ	107 788 107	Pt: N\frac{1}{2}\text{NE}\frac{1}{4}\text{NE}\frac{1}{4}\text{NW}\frac{1}{4}\text{ Sec. 2, Tl3N, R5E}
HEITKE, Etal	Bonita R. Gene L. Bonita R.		Cletus Jungels, etal. Baraboo Federal Savings	Agmt		12	2:10	.PM		Water rights Agmt. Lot 9 Lakeway Acres
HEITKE	Gene L. Eunayne A.		and Loan Association	Mortgage 410632	0ct.	12	2:10		897 108	Lot 9 Lakeway Acres
HERNDON	Glenn A.	Sharon A.	David J. Herndon, etux	W. Deed _410875	Óct	. 15	4:00 3:35			Lot 1 Cert. Surv. Map 455 Vol. 3 Cert. Surv. Page 455
HELLENBRAND .	,	Thomas J.	Donald R. Berk, etux	W. Deed 411418	1976				109	Pt: SEHNEH Sec. 2, TION, R7E, Vil. Merrimac
HELM	Charles_L.		Esther Helm	W. Deed 411714 Mortgage	Nov.	6	9:00		315 109 721	Pt: $N_2^1 N E_4^1$ & $N E_4^1 N W_4^1$ Sec. 2, Tl3N, R5E  Pt: $W_2^1 N E_4^1$ Sec. 9, Tl2N, R4E, City Reedsburg
HENKE	AnonaL.	Roger W Shirley Robert D.	The Reedsburg Bank Wisconsin Finance Corpora	411847	197	6	1:45		109 921	Pt: SWINE Sec. 35. Tl2N. R6E. City Baraboo
HENDERSON			First Wisconsin National Bank of Madison	411868 Mortgage	1976		10:0		110	Pt: Frac. $S_{\overline{2}}^{1}SW_{\overline{4}}^{1}$ being Pt: $SE_{\overline{4}}^{1}SW_{\overline{4}}^{1}$ Sec. 30 T9N, R5E; $NW_{\overline{4}}^{1}$ Sec. 31, T9N, R5E, etc.
TERMAN	Dillie Arthur		Robert A. Herman, etux	411895 Land Contr.	197 Dec.	б 20_8		AM	110 48	Pt: $NE_{\mu}^{1}SW_{\mu}^{1}$ Sec. 16, T13N, R6E
HERMAN	Arthur		Robert A. Herman, etux	411896 W. Deed			8:30	AM		Pt: $NE_{4}^{1}SW_{4}^{1}$ Sec. 16, T13N, R6E
HERMAN	Charlotte	Robert A.	Bank of Wisconsin Dells		<b>!</b>	<del>  </del>	8:3	MA C	110 51 110	Pt: $NE_{4}^{1}SW_{4}^{1}$ Sec. 16, T13N, R6E
HERNDON	David J.	Sharon R.	The Baraboo National Ban	412013 Mortgage 412206	1976 Dec. 197	23	3:47	PM.	214	Lot 1 Cert. Surv. 455 Vol. 3 Cert. Surv. Page 455
HESSELBERG	Dean H.	Mary S.	George Rambo, etux	W. Deed 412796	Jan. 1977	3			111	Lot 1 Cert. Surv. 504 Vol. 3 Cert. Surv. Page 504 being Pt: E2SW4SE4 Sec. 3-11-7
HERBST	Edward W.	Marie H.	Bluffview Acres, Inc	Surr.Lease 412797	Feb. 1977	7	3:10		111	Surrender of Lease = See Record
_HERBST	Edward W.	Marie H.	Bluffview Acres, Inc.	Contr.Sale	Feb. 1977		3:10	Ī	111	Apt. 13 Bldg. J Bluffview Courts, Tn. Sumpter
HESS -	Geraldine J		Harold Tennant, etux	Q.C.Deed 412967	Feb. 1977 Feb.		8:30 3:40		111	Pt: $SE_{+}^{1}SW_{+}^{1}$ & $SW_{+}^{1}SE_{+}^{1}$ Sec. 9, T9N, R3E  Pt: Assessor's Lot 20 Vil. Plain
HETZEL	John S, Colleen M.	Mary R.	Joseph M. Blau, etux	Mortgage 413418	197	7		~~~	112	Pt: $NE_{4}^{1}$ ; Pt: $N_{2}^{1}SE_{4}^{1}$ ; Pt: $S_{2}^{1}SE_{4}^{1}$ Sec. 30; $E_{2}^{1}NE_{4}^{1}$ ;
HECK . HENRICKSON, etal	Eldon D.	Lawrence Lee	Bank of Spring Green Lucille Beatrice Brown, et	C.R.E.S.Agt 413796	1977		_8:30 8:30		· 414 113 144	Pt: NWHNEH Sec. 31, T9N, R3E  Certificate of Marriage - See Record.
HEITSCH	Carla R. John F.	,	Bank of Spring Green	413814 Mortgage	1977 Apr.		1:05	-	113 162	Parcel 6 Certified Survey Doc. #344486 rec. Vol. , page
HEHENBERGER, Estate			<del>-</del> <b>\</b>		1977		· · · · ·		113	Volume 85 of Mortgages on page 328.
	by Trustees Herman	and the second second	Harold Hehenberger, etux	413825 Satn.	Apr.		3:32		-	
HENRICKSON	Herman Isabelle M.	Lawrence L.	Harold Hehenberger, etux State Bank of Cazenovia	Satn. 413938	Apr. 1977 Apr.	12	8:30		113	Lot 1 blk. 4 Dells Manor Town of Delton.
	Herman	Lawrence L.		Satn. 413938 Mortgage 414439 dt.Lis Pens	Apr. 1977 Apr. 197	12 7 3		АМ	113 348 5 274	Lot 1 blk. 4 Dells Manor Town of Delton.  Lot 1 Certified Survey Map 283 Volume 2 Cert. Surv.  Page 283 Tn. Honey Creek w/except. Vol. 391 Deeds Fage 424
HENRICKSON HEHENBERGER, Ptff.	Herman Isabelle M. Doris Howard Constance L.		State Bank of Cazenovia Norman S. Kimmel, etux,Dr	Satn. 413938 Mortgage 414439 dt.Lis Pens 414595 Land Contr.	Apr. 1977 Apr. 1977 May 1977 May	12 7 3	8:30	AM PM	113 348 5 274 114 345	Lot 1 blk. 4 Dells Manor Town of Delton.  Lot 1 Certified Survey Map 283 Volume 2 Cert. Surv.  Page 283 Tn. Honey Creek w/except. Vol. 391 Deeds Fage 424  Pt: NW\(\frac{1}{4}\)NW\(\frac{1}{4}\) Sec. 14, TllN, R6E; Pt: SW\(\frac{1}{4}\)NW\(\frac{1}{4}\)  Sec. 14, TllN, R6E
HENRICKSON HEHENBERGER, Ptff.	Herman  Isabelle M. Doris Howard		State Bank of Cazenovia Norman S. Kimmel, etux, Dr	Satn.  413938  Mortgage 414439  dt.Lis Pens 414595  Land Contr. 414679  Esmt.Agmt.	Apr. 1977 Apr. 1977 May 1977 May 1977 May	12 7 3 10	8:30 3:05 8:30	AM PM AM	113 348 5 274 114 345 114 467	Lot 1 blk. 4 Dells Manor Town of Delton.  Lot 1 Certified Survey Map 283 Volume 2 Cert. Surv.  Page 283 Tn. Honey Creek w/except. Vol. 391 Deeds Fage 424  Pt: NWuNwu Sec. 14, Tlln, R6E; Pt: Swunwu
HENRICKSON HEHENBERGER, Ptff.	Herman  Isabelle M. Doris Howard  Constance L. Daleen M.		State Bank of Cazenovia  Norman S. Kimmel, etux,Dr  John P. Meyer, etal  Duane H. Engh, etal  Eva E. Henke	Satn.  413938  Mortgage 414439 dt.Lis Pens 414595 Land Contr. 414679 Esmt.Agmt. 414757 Q.C.Deed	Apr. 1977 Apr. 1977 May 1977 May 1977 May 1977 May	12 7 3 10 13	8:30 3:05 8:30	AM PM AM AM	113 348 5 274 114 345 114 467 114 594	Lot 1 blk. 4 Dells Manor Town of Delton.  Lot 1 Certified Survey Map 283 Volume 2 Cert. Surv.  Page 283 Tn. Honey Creek w/except. Vol. 391 Deeds Fage 424  Pt: NW\(\frac{1}{4}\)NW\(\frac{1}{4}\) Sec. 14, TllN, R6E; Pt: SW\(\frac{1}{4}\)NW\(\frac{1}{4}\)  Sec. 14, TllN, R6E  Lots 27,28, 29 plat of The Windings in Gov. Lot
HENRICKSON  HEHENBERGER, Ptff.  HEFTY  EFFRON, Etal  HENKE  HENNESSY	Herman  Isabelle M. Doris Howard  Constance L. Daleen M. Daniel R.	Willard C Maureen Michael J.	State Bank of Cazenovia  Norman S. Kimmel, etux,Dr  John P. Meyer, etal  Duane H. Engh, etal  Eva E. Henke  First Financial Savings and Loan Association	Satn.  413938  Mortgage 414439  dt.Lis Pens 414595  Land Contr. 414679  Esmt.Agmt. 414757  Q.C.Deed 415002  Mortgage 415024	Apr. 1977 Apr. 1977 May 1977 May 1977 May 1977 May 1977	12 7 3 10 13 18	8:30 3:05 8:30 8:30 8:30	AM PM AM AM AM PM	113 3 <sup>48</sup> 5 27 <sup>4</sup> 114 3 <sup>45</sup> 114 467 114 59 <sup>4</sup> 115 19	Lot 1 blk. 4 Dells Manor Town of Delton.  Lot 1 Certified Survey Map 283 Volume 2 Cert. Surv.  Page 283 Tn. Honey Creek w/except. Vol. 391 Deeds Fage 424  Pt: NW\(\frac{1}{4}\)NW\(\frac{1}{4}\) Sec. 14, TllN, R6E; Pt: SW\(\frac{1}{4}\)NW\(\frac{1}{4}\)  Sec. 14, TllN, R6E  Lots 27,28, 29 plat of The Windings in Gov. Lot 2 Sec. 25, TlON, R6E, Tn. Prairiedu Sac  Lot 4 Blk 1 Holt's Add. Vil. North Freedom  Lot 13 Plat of Raven Estates Town of Baraboo.  Undivided one-half int. in: Pt: Frac. S\(\frac{1}{2}\)SW\(\frac{1}{4}\)
HENRICKSON HEHENBERGER, Ptff. HEFTY EFFRON, Etal HENKE HENNESSY HENDERSON	Herman  Isabelle M. Doris Howard  Constance L. Daleen M. Daniel R.	Willard C  Maureen Michael J.  Robert R.  LaVonne Mari	State Bank of Cazenovia  Norman S. Kimmel, etux,Dr  John P. Meyer, etal  Duane H. Engh, etal  Eva E. Henke  First Financial Savings and Loan Association  Gerald F. Schmidt	Satn.  413938  Mortgage 414439  dt.Lis Pens 414595  Land Contr. 414679  Esmt.Agmt. 414757  Q.C.Deed 415002  Mortgage 415024  Land Contr. 415168	Apr. 1977 Apr. 1977 May 1977 May 1977 May 1977 May 1977 May 1977 May 1977 1977	12 7 3 10 13 18 26	8:30 3:05 8:30 8:30 8:30 1:10	AM PM AM AM PM AM PM AM	113 348 5 274 114 345 114 467 115 115 55 115	Lot 1 blk. 4 Dells Manor Town of Delton.  Lot 1 Certified Survey Map 283 Volume 2 Cert. Surv. Page 283 Tn. Honey Creek w/except. Vol. 391 Deeds Page 424 Pt: NW\(\frac{1}{4}\)NW\(\frac{1}{4}\) Sec. 14, Tlln, R6E; Pt: SW\(\frac{1}{4}\)NW\(\frac{1}{4}\) Sec. 14, Tlln, R6E  Lots 27,28, 29 plat of The Windings in Gov. Lot 2 Sec. 25, TlON, R6E, Tn. Prairiedu Sac  Lot 4 Blk 1 Holt's Add. Vil. North Freedom  Lot 13 Plat of Raven Estates Town of Baraboo.  Undivided one-half int. in: Pt: Frac. S\(\frac{1}{2}\)SW\(\frac{1}{4}\) Sec. 30, T9N, R5E. NW\(\frac{1}{4}\) Sec. 31-9-5, etc.  Assessor's Lot 79 City Reedsburg being Pt: N\(\frac{1}{2}\)NW\(\frac{1}{4}\)
HENRICKSON HEHENBERGER, Ptff. HEFTY EFFRON, Etal HENKE HENNESSY HENDERSON ENKE	Herman  Isabelle M. Doris Howard  Constance L. Daleen M. Daniel R.  Dean L.	Willard C  Maureen Michael J.  Robert R.  LaVonne Mari William Jay	State Bank of Cazenovia  Norman S. Kimmel, etux,Dr  John P. Meyer, etal  Duane H. Engh, etal  Eva E. Henke  First Financial Savings and Loan Association  Gerald F. Schmidt  e  The Reedsburg Bank	Satn.  413938  Mortgage 414439 dt.Lis Pens 414595 Land Contr. 414679 Esmt.Agmt. 414757 Q.C.Deed 415002 Mortgage 415024 Land Contr. 415168 C.R.E.S.Agt 415268	Apr. 1977 Apr. 1977 May 1977 May 1977 May 1977 May 1977 May 1977 June 1977	12 7 3 10 13 18 26	8:30 3:05 8:30 8:30 1:10 9:10 8:30	AM AM AM AM PM AM AM AM	113 348 524 114 345 114 594 115 115 1269 115 115 115 115 116 115 116 115 116 115 116 115 116 116	Lot 1 blk. 4 Dells Manor Town of Delton.  Lot 1 Certified Survey Map 283 Volume 2 Cert. Surv. Page 283 Tn. Honey Creek w/except. Vol. 391 Deeds Page 424 Pt: NW\(\frac{1}{4}\)NW\(\frac{1}{4}\) Sec. 14, Tlln, R6E; Pt: SW\(\frac{1}{4}\)NW\(\frac{1}{4}\) Sec. 14, Tlln, R6E  Lots 27,28, 29 plat of The Windings in Gov. Lot 2 Sec. 25, TlON, R6E, Tn. Prairiedu Sac  Lot 4 Blk 1 Holt's Add. Vil. North Freedom  Lot 13 Plat of Raven Estates Town of Baraboo.  Undivided one-half int. in: Pt: Frac. S\(\frac{1}{2}\)SW\(\frac{1}{4}\) Sec. 30, T9N, R5E. NW\(\frac{1}{4}\) Sec. 31-9-5, etc.  Assessor's Lot 79 City Reedsburg being Pt: N\(\frac{1}{2}\)NW\(\frac{1}{4}\) Sec. 10, Tl2N, R4E
HENRICKSON  HEHENBERGER, Ptff.  HEFTY  EFFRON, Etal  HENKE  HENNESSY  HENDERSON  IENKE  HEARN, Est. by Per.	Isabelle M. Doris Howard  Constance L. Daleen M. Daniel R.  Dean L.	Willard C  Maureen Michael J.  Robert R.  LaVonne Mari William Jay	State Bank of Cazenovia  Norman S. Kimmel, etux,Dr  John P. Meyer, etal  Duane H. Engh, etal  Eva E. Henke  First Financial Savings and Loan Association  Gerald F. Schmidt  e  The Reedsburg Bank  Edward Kraemer & Sons, Inc.	Satn.  413938  Mortgage 414439  dt.Lis Pens 414595  Land Contr. 414679  Esmt.Agmt. 414757  Q.C.Deed 415002  Mortgage 415024  Land Contr. 415168  C.R.E.S.Agt 415268  W. Deed 415383	Apr. 1977 Apr. 1977 May 1977 May 1977 May 1977 May 1977 May 1977 June 1977 June 1977	12 7 3 10 13 18 26 7	8:30 8:30 8:30 8:30 1:10 9:10 8:30 8:30	AM AM AM PM AM AM AM AM AM	113 3 <sup>1</sup> 8 5 27 <sup>1</sup> 4 114 3 <sup>1</sup> 5 115 115 115 115 115 115 115	Lot 1 blk. 4 Dells Manor Town of Delton.  Lot 1 Certified Survey Map 283 Volume 2 Cert. Surv. Page 283 Tn. Honey Creek w/except. Vol. 391 Deeds Fage 424 Pt: NW\(\frac{1}{4}\)NW\(\frac{1}{4}\) Sec. 14, TllN, R6E; Pt: SW\(\frac{1}{4}\)NW\(\frac{1}{4}\) Sec. 14, TllN, R6E  Lots 27,28, 29 plat of The Windings in Gov. Lot 2 Sec. 25, TlON, R6E, Tn. Prairiedu Sac  Lot 4 Blk 1 Holt's Add. Vil. North Freedom  Lot 13 Plat of Raven Estates Town of Baraboo.  Undivided one-half int. in: Pt: Frac. S\(\frac{1}{2}\)SW\(\frac{1}{4}\)  Sec. 30, T9N, R5E. NW\(\frac{1}{4}\) Sec. 31-9-5, etc.  Assessor's Lot 79 City Reedsburg being Pt: N\(\frac{1}{2}\)NW\(\frac{1}{4}\)  Sec. 10, Tl2N, R4E  Pt: NE\(\frac{1}{4}\)NW\(\frac{1}{4}\) Sec. 16, Tl2N, R3E
HENRICKSON HEHENBERGER, Ptff. HEFTY EFFRON, Etal	Isabelle M. Doris Howard  Constance L. Daleen M. Daniel R.  Dean L.	Willard C  Maureen Michael J.  Robert R.  LaVonne Mari William Jay	State Bank of Cazenovia  Norman S. Kimmel, etux,Dr  John P. Meyer, etal  Duane H. Engh, etal  Eva E. Henke  First Financial Savings and Loan Association  Gerald F. Schmidt  e  The Reedsburg Bank	Satn.  413938  Mortgage 414439 dt.Lis Pens 414595 Land Contr. 414679 Esmt.Agmt. 414757 Q.C.Deed 415002 Mortgage 415024 Land Contr. 415168 C.R.E.S.Agt 415268 W. Deed	Apr. 1977 Apr. 1977 May 1977 May 1977 May 1977 May 1977 May 1977 June 1977 June 1977	12 7 3 10 13 18 26 7 2 6	8:30 3:05 8:30 8:30 1:10 9:10 8:30	AM AM AM PM AM AM AM AM AM AM	113 3 <sup>1</sup> 45 114 3 <sup>1</sup> 45 114 3 <sup>1</sup> 5 115 115 115 115 115 115 115	Lot 1 blk. 4 Dells Manor Town of Delton.  Lot 1 Certified Survey Map 283 Volume 2 Cert. Surv. Page 283 Tn. Honey Creek w/except. Vol. 391 Deeds Page 424 Pt: NW\(\frac{1}{4}\)NW\(\frac{1}{4}\) Sec. 14, Tlln, R6E; Pt: SW\(\frac{1}{4}\)NW\(\frac{1}{4}\) Sec. 14, Tlln, R6E  Lots 27,28, 29 plat of The Windings in Gov. Lot 2 Sec. 25, TlON, R6E, Tn. Prairiedu Sac  Lot 4 Blk 1 Holt's Add. Vil. North Freedom  Lot 13 Plat of Raven Estates Town of Baraboo.  Undivided one-half int. in: Pt: Frac. S\(\frac{1}{2}\)SW\(\frac{1}{4}\) Sec. 30, T9N, R5E. NW\(\frac{1}{4}\) Sec. 31-9-5, etc.  Assessor's Lot 79 City Reedsburg being Pt: N\(\frac{1}{2}\)NW\(\frac{1}{4}\) Sec. 10, Tl2N, R4E

LOCATE	NAME BY	REFERENCE	TO	KEYTABLE	IN	FRONT	OF THIS	SECTION

G	RANTOR		GRANTEE	1. NO. OF INSTRUMENT	DATE O	F REC	EPTION		1. BOOK	DESCRIPTION OF LANDS
SURNAME	GIVEN NAMES A TO K	GIVEN NAMES L TO Z	GRANTEL	2. KIND OF INSTRUMENT	MONTH D	AY	HOUR	PART F DAY	2. PAGE	DESCRIPTION OF LANDS
	Dama	Momen	Baraboo Federal Savings	415622	1977	7	0.10	771	116 16	Pt. lot 1 Blk. 3 Peck's Add. City Baraboo Form. A
HELLMAN	Dene	Werner	and Ioan Association	Mortgage 415659	June 1 1977	```  ,	2:10		116	
HELLMAN, Etal	Dene F. Brenda A.	Werner F.	John J. Roelse, etal	Sewer Agt. 415716	June   2	20	3:25	PM	67_ 116	Pt: $NW_{4}^{1}SW_{4}^{1}$ Sec. 36-12-6
HEDGES	John P,	and the second section of the section of the s	The Baraboo National Bank	C.R.E.S.Agt	. June 2	21	4:20	PM	165	Pt: SW <sup>1</sup> / <sub>4</sub> NE <sup>1</sup> / <sub>4</sub> Sec. 9, TllN, R7E, Tn. Greenfield
HENKE	Eloise	Wendell	Louis L. Trepto, etux	415755 W. Deed	1977 June 2	23 1	.:00	PM M		Lot 7 Bluebird Add. Lake Redstone Sub.
HEHENBERGER	Herman	Lorraine	Thorp Finance Corporation	415827 Mortgage	1977 June 2	27 8	30	AM	116 335	Vil. North Freed Icts 8, 9 and Pt; Lot 10 Blk 1 Vil. Bloom now/
to a constitution of the c			The Reedsburg Bank	415892	1977				116	Lot 4 Blk. 1 Holt's add. Vill. North Freedom.
HENKE	Eva E.	Linda Lea		Mortgage 415922	June 28		T.	l	116	
ENIADIS	and administrational engineering and the state of the sta	Nicholas J	Farmers & Merchants Bank	Mortgage 415993	June 2	29	8:3q	MA	472 116	Pt: Lot 1 Blk 41 Orig. Plat Vil. Sauk City
HEIDRICH	THE RESIDENCE AND ADDRESS OF THE RESIDENCE AN	_Russell	Russell Heidrich, etux	W. Deed	July :	1 8	30,	MA	584	Lot 7 Blk 2 Apker's Add. Vil. LaValle
HETZEL	0 00 miles	Lawrence A.	Bank of Spring Green	415997 Mortgage		1 8	30	АМ		Pt: Lots 4,5,6 Blk. 11 Vil. Spring Green
HETZEL		Lawrence	Bank of Spring Green	415998 Mortgage	1977 July :	1 8	3:30	AM	116 592	$S_{2}^{1}NW_{4}^{1}$ Sec. 3, T9N, R4E
HETZEL	Frank J.	The second secon	Michael P. Bindl, etux	415999 Land Contr	1977			AM	116 594	Pt: N-1NW1 Sec. 17, T9N, R4E
	Eddie R.	e aktiesentelentelente entrelentelentelentelentelentelentelente	,	416055	1977				116	Assessor's Lot 9 Assessor's Plat Vil. Prairie du
HEFFRON	Daniel R. F Edith V.	ichard E.	Raymond C. Achterberg, et al	W. Deed 416113	July	5   1	2:50	PM	677	Sac in $SE_{\mu}^{1}$ Sec. 36-10-6 w/except.
HEMMING	Arthur P.	And continued in the continued and a continued continued and a second continued to the continued and a second cont	Lyle O. Breunig, etux	Land Contr 416165	July '	7   9	00:00	AM	116 762 116	Pt: $SE_{\mu}^{1}NW_{\mu}^{1}$ Sec. 12-9-6
HENDERSON, Deceased	Harley Joe		Harley Joe Henderson, Dec'	d Death Cer		8 3	3:57	PM	834	Death Certificate - See Record
HENDERSON, Est.	Harley Joe		Anna Henderson	416166 Dom.Ltrs.	1977 July (	8 3	3:57	PM	116 836	NWHNEH &EZEZNWH&Pt:WZEZNEHNWH Sec. 33, T13N, RZE Domiciliary Letters - See Record
	narzey ooc	Linda L.		416224	1977				116	
HENIADIS		. Nicholas Jam	es Erwin G. Hardtke, etux	Mortgage 416250	July :		30.	AM		Pt: Lot 1 Blk 41 Orig. Plat Vil. Sauk City Pt: Lots 27 & 28 Block 3 W.H.Jacob's Sub. City
HESS	Becky Jo.	Richard D.	The Baraboo National Bank		July 1977	_13	2:35	PM	29 117	of Baraboo
HEGERFELD	Kathleen A.	William H.	George M. Culver, etal	Land Contr.	July 1	4 3	:20	PM	74	Pt: $NE_{\mu}^{1}SW_{\mu}^{1}$ in the $SE_{\mu}^{1}NW_{\mu}^{1}$ Sec. 12-9-6
by Pe HEARN, Estates/	rsonal Repres	entatives Mark	William B. Wagner, Sr., et	416342 ux W.Deed	1977 July 1	8 10	0:25	АМ	117 156	S2SE4 & pt. N2SE4, Sec. 15-12-3.
неатн	Josephine M.	Thomas G.	Walter A. Schultz, etal	416425 W.Deed	1977 July 2	0 11	1:35	AM	117 273	Pt. $NE_{4}^{1}W_{4}^{1}$ , Sec. 1-11-6.
			Baraboo Federal Savings	416433	1977				117 285	
HEATH	Josephine M.	Thomas G.	and Ioan Association	Mortgage 416531	July 2 1977		- 1		117	Lot 1 Cert. Survey No. 592, rec. Vol. 3, page 5
HEHENBERGER	Elmer	Lucy Robin	Pamela J. Hansen Columbus Federal Savings	W. Deed 416566	July 1	· [ ~				Lot 27 Blk 2 Victory Heights Add. City Baraboo
HETDKE		Martin	and Loan Association	Mortgage			3:10	PM	117 525	Pt: SW4SW4 Sec. 17, TON, R4E
HENDERSON, Est. by P	er. Rep. Harle	y J.	Thomas_H. Witte, etux	416729 Per.Rep.Deed		2 8	3:30	AM	117 761	$NW_{\overline{1}}^{1}NE_{\overline{1}}^{1}$ , $E_{\overline{2}}^{1}E_{\overline{2}}^{1}NE_{\overline{1}}^{1}NW_{\overline{1}}^{1}$ & Pt: $W_{\overline{2}}^{1}E_{\overline{2}}^{1}NE_{\overline{1}}^{1}NW_{\overline{1}}^{1}$ Sec. 33, T13N, R2E
HERRON, Est. by Per.	Rep. Harvey	-	Ruth A. Chapman	416825 Per.Rep.Dee	1977 1 Aug.	5   1	.0:45	AM	117 894	Pt: Lots 7 & 8 Blk. 36 City Baraboo form. Adams
				417116	1977				118	Lot 8 Blk. 2 Mrs. V. Wheeler's Add. City of
HELGELAND	Catherine H.	Rodney L.	The Baraboo National Bank	Mortgage 417126	Aug. 1	İ			345 118	Baraboo, pt. $NE_{\overline{4}}SW_{\overline{4}}$ , Sec. 36-12-6. Volume 265, page 512. Volume 386, page 312.
HEMBERGER	Gary	Patrick L.	Earl L. Hemberger	Affidavit	Aug. 1			ll ll	358	Lot 3, Blk. 5, Orig. Plat, City of Reedsburg.
HECK	Guy		Commodity Credit Corporati Sauk CountyASCS		Aug. 1	8.	2:00			Silo, etc. $SE_{4}^{1}SW_{4}^{1}$ Sec. 30-9-3 Tn. Spring Green
HENGSTLER	Howard		Commodity Credit Corporati Sauk County ASCS	rin.st.	Aug.	29 1	L: 30	PM		Crib on $NW_{\frac{1}{4}}^{\frac{1}{4}}NW_{\frac{1}{4}}^{\frac{1}{4}}$ Sec. 35, Tl2N, R5E, Tn. Excelsion
HEHENBERGER, Etal		Lorinda S.	The First National Bank and Trust Company of Barab	417428 oo Mortgage	1977 Aug. 3	o 8:	12	AM	118 774	Pt: Lot 3 Blk 3 English's Add. City Baraboo
	•			417444 Ord.Sum.Set	1977		1:30		118	Pt: SE <sup>1</sup> 4SE <sup>1</sup> 4 Sec. 15, T13N, R6E
HENTHORN, Est.	Bobby G. Dorothy		Geraldine J. Henthorn The First National Bank	417575	1977				119	
HEATH	George H.,Jr		and Trust Company of Barab	oo Mortgage 417750	Sept.	2 2	2:05	PM	43 119	Pt: W2NE4NW4 Sec.5, TllN, R6E, w/except., etc. Undivided one-half int. in: Pt: Lot 10 Blk.
HENKE, Incomp. by Gd	n. Julius A.		Glenn J. Symons	dn. Deed	Sep.	12	2:30	PM	283	33 City of Baraboo form. Adams
HENKE	Doris M.		Glenn J. Symons	417751 W. Deed	1977 Sep. 1	2 2	2:30	PM	119 285	Undivided one-half int. in: Pt: Lot 10 Blk 33 City Baraboo form. Adams
HEDGES	Doris J. John A.		John P. Hedges, etux	417921 Satn.	1977 Sep. 1	6	2:50	PM.	119	Volume 284 of Mortgages on page 77
	Joint M.			418098	1977		Marie Guarde J. Jack S.		119	
HEARN, Est.		Mark	Bernice Hearn	Fin.Jdgmt 418261	. Sep.	23	11:4	5 AI		
HENGSTLER	Howard L.	Lois	Farmers & Citizens Bank	Mortgage	Sep. 3	o to	0:00	AM	75	$N_{\frac{1}{2}}NW_{\frac{1}{4}}$ , Sec. 35-12-5.
IEBER '	Claudine	Leonard C.	Norman W. Rohda, etux	418291 W. Deed		3	8:30	AM	120 121	Pt. NE <sup>1</sup> <sub>4</sub> SE <sup>1</sup> <sub>4</sub> , Sec. 12-8-3.
HEHENBERGER, Pltfs.	Doris Howard		Norman S. Kimmel, etux Def	418387 dts. Jdgmt.	1977 Oct.	5 LC	0:20	AM	120 260	Lot 1 Cert. Survey No. 283, rec. Vol. 2, page 2
HEHENBERGER	Erna R.	Raymond M		418664 Q.C.Deed	1977		3:30		120 650	$E_{2}^{1}SW_{4}^{1};W_{2}^{1}W_{2}^{1}SE_{4}^{1}$ Sec. 25, TlON, R5E
		III		418679	1977				120	The second secon
HERRON, Est.	Harvey	Nora A.	John Turner, etal	Fin. Jdgmt 418861	1977		2:05		120	$SE_{\underline{\downarrow}}^{\underline{1}}NW_{\underline{\downarrow}}^{\underline{1}}$ , Pt: $SW_{\underline{\downarrow}}^{\underline{1}}NW_{\underline{\downarrow}}^{\underline{1}}$ , $E_{\underline{Z}}^{\underline{1}}NE_{\underline{\downarrow}}^{\underline{1}}NW_{\underline{\downarrow}}^{\underline{1}}$ Sec. 6, Tl2N, R7E
HENNING	Tone P	William_E.	Bank of Prairie du Sac	Mortgage 418869	Oct	25 3	3:48	PM	917	Pt: $NW_{\mu}^{1}SE_{\mu}^{1}$ Sec. 3, T9N, R5E
HENKEL	Jane R. James		The American Exchange Bank of Madison	Mortgage_	1977 Oct. 2				120 931	Pt. $W_{2}^{1}NE_{4}^{1}$ , pt. $E_{2}^{1}E_{2}^{1}NW_{4}^{1}$ , Sec. 28-10-3, etc.
HEBER	Charlotte Ann	Rick F.		418881 R.E.Sec.Agt	1977 Oct.	26	9:00	AM	121_	$SW_{\overline{+}}^{1}SE_{\overline{+}}^{1}$ , Sec. 6-11-8 & $NW_{\overline{+}}^{1}NE_{\overline{+}}^{1}$ , Sec. 7-11-8, etc. $SE_{\overline{+}}^{1}NE_{\overline{+}}^{1}$ ; $SW_{\overline{+}}^{1}NE_{\overline{+}}^{1}$ ; $SE_{\overline{+}}^{1}NW_{\overline{+}}^{1}$ , Sec. 6-11-8.
to by model it	i	,	United States of America	418974	1977		.		121 147	
HEMBERGER	Betty A. Kay M.	Tom L.	Farmers Home Administration United States of America	419294	0ct. 2		- 1		121	Pt. SWHNWH, Sec. 36-12-6 City of Baraboo.
HERRIOT	Floyd T.		Farmers Home Administration United Bank	Mortgage 419406	Nov. 1977	10  1	L:45	PM	609	Land in Hill's Add. City Baraboo - See Record
EISZ		Thomas E.	and Trust of Madison	Assign.L.C.	11 1	16	8:30		770	Assigns Volume 381 of Deeds on page 206

I.C.Miller Company

423753

W. Deed

Edward R. Pike, etal

HENRIKSEN

Elmer A.

1978

8:45

128

545

Pt:  $NW_{ij}^{1}SE_{ij}^{1}$  Sec. 31, T12N, R7E

D	LOCATE	NAME	BY	REFERENCE	то	KEYTABLE II	N	FRONT	OF	THIS	SECTION.
~					. •		••		٠.		52511011.

)	LOCATE NAME B	Y REFERENCE TO KE	YTABLE IN FRONT OF THIS SECTION.						(6-M)
FAULTLESS RECORD INDEX	RANTOR				DATE OF F	RECEPTION	, T		
	GIVEN NAMES	GIVEN NAMES	GRANTEE	1. NO. OF INSTRUMENT 2. KIND OF INSTRUMENT	MONTH DAY	HOUR	PART	1. BOOK 2. PAGE	DESCRIPTION OF LANDS
SURNAME	А ТО К	GIVEN NAMES L TO Z			MONTH DAT	NOUR C	OF DAY	Z. TAGE	
			m	423864	1978	9.20	276	128	North Freedom
HEHENBERGER	Herman G. Doris J.		Thorp Finance Corporation	Mortga <b>g</b> e 423919	June 8 1978	8:30	AM	768 128	Lots 8, 9 & Pt: Lot 10 Blk 1 Bloom's Add. Vil/
HEENAN	John_H		Farmers & Citizens Bank	R.E.Sec.Agt	June 12	8:30	MA	855	Pt. lot 2 Blk. 38 Orig. Plat Sauk City,
HEISZ, Est.	Edward M.		Dorothy J. Heisz	423991 Cert. Ter.	1978 June 14	8:30	AM	129 28	Land in Vacated Blk 46 Vil. Lake Delton
		Veronica F		424238	1978			129	2 - 2 - 2 - 2 - 2 - 2 - 2 - 2 - 2 - 2 -
HEDWICK		Robert V.	Roy P. Brunn, etux	W. Deed 424604	June 22 :	To: 30	AM	380 129	Lot 40 Catbird Add. Lake Redstone Sub., etc.
HEIDKE		Robin Martin	Donald C. Krom, etux	W. Deed	July 7	8:30	AM	877	Pt: SW <sup>1</sup> <sub>4</sub> SW <sup>1</sup> <sub>4</sub> Sec. 17, T9N, R4E
HEDGES	Brenda A. John P.		The Baraboo National Bank	425095 Mortgage	1978 July 2	7_3:00	DM	1 <b>30</b> 607	Pt: SW <sup>1</sup> <sub>4</sub> SW <sup>1</sup> <sub>4</sub> Sec. 24, T12N, R5E
	Gary		Commodity Credit Corporational Sauk County ASCS		1978	1		תידדים	
HECK	Guy		Sauk County ASCS	425313	978	10:23			Bin, etc. SW <sup>1</sup> <sub>4</sub> SE <sup>1</sup> <sub>4</sub> Sec. 30, T9N, R3E, Tn. Spring Gre
HELLENBRAND	Elaine	Theodore	Wilbert Diske, etux	Satn.	Aug. 3	2:15	PM	130 915	Volume 274 of Mortgages on page 231
HEDGES, Ptff.	John		william Joseph Alexander,	425343 Lis Pens.	1978 Aug.4	1:37	PM	290	Pt: SW4SW4 Sec. 24, T12N, R5E
· · · · · · · · · · · · · · · · · · ·				425532	1978			131	
HETZEL		Lawrence A.	Theodore L. Menheer	Land Cont	1978	8:30	AM		Pt: Lots 4,5,6, Blk. 11 Vil.Spring Green
HEARN	ANTONIA MATRIMENTAL MATRIMENT MIND OF DOT OF MAY AN AND MIND OF MATRIMENT MATRIMENT AND	Thelma	Ralph_W. Kraeplin, etux_	Land Contr.	Aug. 28_	8:30	AM	1 11	Pt: N2 Dutlot 6 Vil. Ironton
HELDER	Earl N., Sr.	Veronica E.	The Baraboo National Ban	425951 Mortgage	1978 Aug. 29	3:40	<sub>PM</sub>	131 876	Lot 1 Belterra Heights, Tn. Excelsior in N <sup>1</sup> / <sub>2</sub> NW <sup>1</sup> / <sub>11</sub> Sec. 36-12-5
		, CI OHICA E.		425923	1978			131	Pt: Lot 1 Blk 1Remington, Jacobs, Thomas & Prentic Resub. Remington's Add.City Baraboo, etc.
HENN, Est.	Erna		w v v v v v v v v v v v v v v v v v v v	br. Fin.Jdg		9 9:35	· ·	1 1	kesub. Remington's Add.City Baraboo, etc.
HENNINGS	Charles J.	Jr.	Commodity Credit Corporat Sauk County ASCS Office	on 99685 Fin. St.	1978 Sep 5	10:20	AM	FILED	Bin, etc. $NE_{4}^{1}SE_{4}^{1}$ Sec. 34, TlON, R6E, Tn. Prairiedus
		Sarah C.		426313	1978			132	Pt. SEuswu, Sec. 35-12-6 City Baraboo, etc.
HEGLEY ·			The Baraboo National Bank	426397	Sep. 12 1978	2:30	PM	504 132	rt. SE4SW4, Sec. 59-12-0 City Baraboo, etc.
HERNDON	Eunayne A.		Eunayne A. Puttkamer Herndo	Affdt.	Sep. 15	4:09	PM	612	$E_{2}^{1}SW_{\frac{1}{4}}$ Sec.13,& $NE_{\frac{1}{4}}^{1}NW_{\frac{1}{4}}^{1}$ Sec.24,T12N,R6E,etc.
HEFFRON, etal	Daniel R.		First Savings _Association_of_Wisconsin_	100339 Fin.St.	1978 Sep. 25	.8:30	MA	Filed	
•			Commodity Credit Corp.	100343	Sep. 25 1978	1. 1		Filed	One Chicago Eastern Bin, etc. loc.
HEISNER, etal	and the second second section of the second section and the second section of the second section of the second section of the second section s	Ralph	_Sauk_CoASCS_Office	Fin.St. 426789	Sep. 25	1:45	PM.	133	NW\(\frac{1}{4}\)Sec. 12-9-4 Troy Twp.  An undivided \(\frac{1}{2}\) int. in: Lot 1 Certified Survey
HEMBERGER, etal	Byrdell		Gary H. Schara, etux	W.Deed 426902		10:35	AM	192 133	No. 815, rec. Vol. 4, page 815.
HELWIG	Ann M. David E.		Western Federal Savings and Loan Association		1978 Oct. 9				Lot 11 Pine Acres Sub. Tn. Baraboo in NE <sup>1</sup> <sub>4</sub> SW <sup>1</sup> <sub>4</sub> Sec. 27-12-6
			Richland Center Federal	426893	1978 Oct. 9			122	
HESS	Ellen B. Bernice	LaVerne J.	Savings and Loan Association	n Mortgage 427128	1978	0.30	WIAT	133	Pt: $SW_{\overline{4}}^{1}NE_{\overline{4}}^{1}$ Sec. 17, TlON, R3E
HENTHORN	Glen		Bluffview Acres, Inc.	Surr.Lease	0ct. 19	10:32	AM	722	Surrender of Lessee to Lessor - See Record.
HENTHORN	Bernice Glen		Bluffview Acres, Inc.	427129 Con.ofSale	1978 Oct. 19	10:32	AM	133 724	Apt. 2 Bldg. D Bluffview Courts Town Sumpter.
-	MATERIAL MAT	analysis on the second of the		427287	1978			134	
HELLENBRAND, etal	Florence A.	Brechtl	George D. Oechsle, etux	W.Deed 427492	0ct. 26	10:00	AM	26 134	Iand in Vill. Plain - See Record.  Pt: NW\(\frac{1}{4}\)NW\(\frac{1}{4}\) Sec. 10; NE\(\frac{1}{4}\)NE\(\frac{1}{4}\) Sec. 9 and Pt: \(\text{NW}\(\frac{1}{4}\)NE\(\frac{1}{4}\)
HENNING, Etal	Joan	-	Marian Patterson	W. Deed	Nov. 2	1:30	PM	332	Sec. 9, Tl2N, R5E
HENKE	Erna R.		Edward L. Esch, etux	427727 Esmt.	1978 Nov. 13	10:25	AM	134	Volume 342 of Records, Page 550, Pt: NELSWL Sec.2, TION, R7E, Vil. of Merrimac.
The state of the s		Marilyn J.	-	427844	1978	1		134	Lots 8,9,10 and Pt: Lot 12 & 7 Block 19
HELMS	. Ann	Thomas J.	. The Reedsburg Bank	Mortgage 427894	Nov. 15	12:45	PM	134	Orig. Plat City of Reedsburg Lots 10. 11. 12 Pine Acres Sub. Tn. Baraboo in
HELWIG, Etal	David	Chimi a come a c	Jerald Ennis, etal	Well Agmt.	Nov. 16	1:10		936	$NE_{4}^{1}SW_{4}^{1}$ Sec. 27, Tl2N, R6E
HENKE		Shirley J. Robert D.	Wisconsin Finance Corp.	428034 Mortgage	1978 Nov. 22	9:25	AM	135 253	Pt: $SW_{\mu}^{1}NE_{\mu}^{1}$ Sec. 35, Tl2N, R6E
NOTICE TO THE PARTY AND THE PA	Door II	Togeth continues on a transmission for the same or a transmission of the same	mb n n n n n n n n n n n n n n n n n n n	428046	1978			135	- 1 N
HESSELBERG	Dean H. M	ary Sue	The Baraboo National Bank	C.R. S.Ag 428125	1978	1		135	Lots 1 & Pt: Lot 2 Blk 4 Wallace's Add. City Barab Undivided 2 int. in:
ELLAND, Etal	Hans O.	_Stanton P.	Riverview Boat Line	W. Deed	Nov. 28	8:30	AM		Frac. Lot 1 Sec. 9, T13N, R6E, City Wis. Dells
HEALY	. (	Thomas D.	State Bank of Cazenovia	428139 Mortgage	1978 Nov. 28	8:30	AM	135 408	Pt: N <sup>1</sup> / <sub>2</sub> NE <sup>1</sup> / <sub>4</sub> Sec. 21, Tl3N, R3E
. The same and an analysis of the same of		Sandra Mae	Baraboo Federal Savings	428206	1978		<i>'</i> -	135	The state of the s
HEMMER	Daleen M.	Lyman J.	and Loan Association	Mortgage 428384	Nov. 30	1:27	PM		Land in Jackson's Sub. City Baraboo - See Record Lot 29 The Windings loc. Gov. Lot 2,
HEFFRON	Daniel R.		Farmers & Citizens Bank	C.R.E.S.Agt.	Dec. 8	8:30	MA	826	Sec.25,TlON,R6E, Tn. Prairie du Sac.
HERRMANN	Joyce D. Jeffrey G.	-	Ronald E. Pierce, etux	428734 W. Deed	1978	2.55	PM	136_	Lot 27 John Hoppe Sub. City Baraboo
	oerries G.		•	428813	11978	1 1		136	
HEALY		Thomas D.	State Bank of Cazenovia	Mortgage 428902	Dec. 29	8:30	AM	556 136	Pt: $N_2^1 N_4^1 Sec. 21, T13N, R3E$
HEARN, Est. by Trust	ee, etal Harry		Vincent M. Walsh, etux	Satn.		8:30	АМ	682	Volume 288 of Mortgages on page 554
IENN			Ogoga A Honn To	429272					Lot 10 Blk 34 Orig. Plat Vil. Sauk City Baraboo
CHIN	Helen P. Bonita R.	Oscar N.	Oscar A. Henn, Jr. Baraboo Federal Savings	Q.C.Deed 429691	Jan. 22	1.			
HETTKE	Gene L.		and Loan Association	Mortgage 429790	Feb. 15	4:10	PM		Lot 9 Lakeway Acres in SW LNW Sec. 12-11-6, Tn./ Reel 114 Image 345. Pt: NW N and Pt: SW NW
HEFTY, Ptff.	Constance L.	Willard C.	John P. Meyer, etal, Dfdts		Feb. 21	2:50	PM	295	Sec. 14, TllN, R6E
		_		429925	1979	0.5		138	Lots 8, 9, & Pt: Lot 10, Block 1, Village of
HEHENBERGER	Herman G. Harry P.	Lorraine R.	Thorp Finance Corporation	Mortgage 429968	1979			138	Bloom, now Vil. of North Freedom.
HEARN Trust Est. by			Robert Reusch, etux	Land Contr.	Mar. 5	8:30	AM	401	Pt: Outlots 3,4,5,7 Vil. Ironton
HEFFRON	Daniel R.		Robert J. Applegate, etux	430034 W. Deed	1979 Mar 7	8:30	AM	138 485	Lot 23 The Windings Tn. Prairie du Sac in Gov. Lot 2 Sec. 25, TlON, R6E
HEHENBERGER		Raymond	Howard Hehenberger, etux	430277 W. Deed	Mar 7 1979 Mar. 21	1		485 138 830	Lot 2 Sec. 25, TION, R6E $N_{2}^{1}N_{4}^{1}SW_{4}^{1}$ Sec. 16, TION, R5E; $W_{2}^{1}SE_{4}^{1}SE_{4}^{1}$ Sec. 16,
	Erna Jorgen Erlin	Raymond	noward nememberger, etux	430291	1979	12.17	TI	138	TION, R5E, etc.
			Anna Sofie Herum, etal	Q.C.Deed_	Mar. 22	8.30	_AM		Lot 47 Goldfinch Add. Lake Redstone Sub.
	Anna Sofie		Anna porte derum, etar		TAGE -	1000		427	<b>1</b>
HERUM		Mary Sue		430578	1979			139	Lot 1 & Pt: Lot 2 Blk 4 Wallace's Add. City Barabo
	Dean H.  Geraldine	Mary Sue	The Baraboo National Bank Richland Center Federal Savings & Loan Association	430578 R.E.S.Agt. 430738	1979	1:50	PM		Lot 1 & Pt: Lot 2 Blk 4 Wallace's Add. City Barabo

1

FAULTLESS RECORD INDEX	RANTOR			1. NO. OF INSTRUMENT	DATE	OF R	ECEPTIO	N	1. BOOK	DESCRIPTION OF LAWS
SURNAME	GIVEN NAMES A TO K	GIVEN NAMES L TO Z	GRANTEE	1. NO. OF INSTRUMENT 2. KIND OF INSTRUMENT	MONTH	DAY	HOUR	PART OF DAY		DESCRIPTION OF LANDS
HEFFRON, etal	Daniel R.		Farmers & Citizens Bank	431471 Mortgage	1979 May	14_	8:30	AM.		Lots 1 thru 6 Blk. 14 Orig. Plat Vill. Sauk City.
HESCOTT, etal	Joan M. Gerald L.		Charles P. Blue, etux	431637 W.Deed	1979 May_	21_	8:30	AM_	140	Lot_25_Canary_Add. Lake_Redstone_Sub
HEMBERGER		LaNita Patrick	Edward F. Spencer, etux	431639 W.Deed	1979 May				140	Lot 5 Blk. 6 Dwinnell's Add. City Reedsburg.
HEIMLICH	Esther A.	Willard L.	Milton J. Laufenberg, etux	431697	1979		2:10		140	Lots 11 & 40, pt. lot 14, lot 15, pt. lot 16, Blk. 1 Replat pt. Blks. 1 & 2 Keysar's Sub. Vil. Pr.d
ÆSS		Somklieng	Robert L. Hess	432281 Q.C.Deed	197	b l	8:30		141	Pt: $SW_{\mu}^{1}NE_{\mu}^{1}SW_{\mu}^{1}$ Sec. 18, Tion, R4E
	Cecil		Pearl Cline, etal	432295 Agmt.	1979 June				142	Agreement - See Record
ESS, Etal	ede de material de material de la companya de la companya de la companya de la companya de la companya de la comp	рь - у ликолевания ла повоелия литиентиция лек оцентивном леконовиренняй оченовической повоели	<ul> <li>От политирования помощення помо</li></ul>	432296 W. Deed	1979				142	
HESS .	Cecil. E.	P INTERNATIONAL TICK THE COST AND ADDRESS COMMENTS OF THE COST AND ADDRESS COMMENTS OF THE COST AND ADDRESS COMMENTS OF THE COST ADDRESS COST ADDRESS COST ADDRESS COST ADDRESS COST ADDRESS COST ADDRESS COST ADDRESS COST	David E. Mundth, etal Western Federal Savings	432427	1979		1:20	PM	142	Pt. lot 3 blk. 7 Titus' Add. City Reedsburg Cert. Surv. 202 Vol. 2 Cert. Surv. 202 being
HELGESON	Diane M. John T. Beulah		and Loan_Association	Mortgage 432437	June 1979	21	10:4	5_AM	187	Pt. Lot 7 Blk 6 Ellinwood and Stone's Add. City Reeds
HERZING	Clarence		Larry Gher, etux Western Federal Savings	W.Deed 432533		22_	8:30	AM	202	$NE_{\mu}^{1}NE_{\mu}^{1}$ , Sec. 31-12-3.
HENKEL		Lois J.	and Loan Association	Mortgage	June	26	9:30	AM	327	Lot 10 Tanager Add. Lake Redstone Sub.
HENRY	Helen .	e Resource Resource Associations and association association and association association and association and association association and association and association and association association association and association a	Sauk County	432543 Hwy.Convey		26	1:05	PM.		Pt. SWHNEH, Sec. 24, Tl3N, R5E, Town Dellona.
HEITKE	Bonita R. Gene L.		Michael P. Beckman, etux_	432733 W. Deed	1979 July	5	9:45	AM	142 656	Lot 9, Lakeway Acres.
HEFFRON, Etal	Daniel R.	•	Swistyle, Inc., etal	432848 Lease	1979		8:30		142	E1 Lots 4,5,6 Blk 14 Orig. Plat Vil. Sauk City
.,	Beverly	T		433036	1979				143	
EHENBERGER, etal	John Elmer Diane M.	Lucy	_Albert_MStowers, etux_		1979		8:30		182	Pt. Lot 2 Blk. 5 Dells Manor Unit #4, Town Delton, et
HENKE	Clifton T.	LaVonne M.	Duane Hyer, etux	W. Deed. 433263	July 1979	23	10:50	MA	143	Lot 1 Pt. Lot 2 Blk 1 Skupniewitz Sub. City Baraboo
HENKE		William J.  LaVonne Mari	The Reedsburg Bank	Mortgage		30	10:45	AM	483 143	Pt; NW Sec. 11, Tl2N, R4E City Reedsburg
HENKE		William Jay	Mark R. Berberich, etux	W. Deed 433400	July 1979	30	10:45	AM		Assessor's Lot 79 City Reedsburg in N2NW4 Sec.10-12-4
HETZEL	Daniel		Ferdinand Nachreiner	W. Deed	Aug.	-	11:35	AM	822	Pt. SW4SE4 Sec. 4, T9N, R4E
HETZEL	Daniel	***************************************	Ferdinand Nachreiner, etux		1979 Aug.	2	11:35	AM	143 823 144	Pt. $SE_{\mu}^{1}SW_{\mu}^{1}$ & Pt. $SW_{\mu}^{1}SE_{\mu}^{1}$ Sec. 4, T9N, R4E
HEINZELMAN	• •.	Mary M. Richard F.,Jr	. Maramon R. Daly, etux	Mortgage	1979 Aug.	15	8:30		144	Pt. $NW_{\frac{1}{4}}^{\frac{1}{4}}NE_{\frac{1}{4}}^{\frac{1}{4}}$ Sec. 1, Tl2N, R5E, Tn. Excelsion
HELLMAN '	Dene F.	Werner F.	David B. Lawrence	433719 W. Deed	1979 Aug.	15	2:35	PM	144 371	Pt. NW <sup>1</sup> <sub>4</sub> SW <sup>1</sup> <sub>4</sub> Sec. 36-12-6
HENRY	Gladys M.	de mante de como como como como como como como com	United General Leasing, Inc	433710	1979		11:10		144	Lot 1 Cert. Surv. 60 City Reedsburg
V N . I N ASSU I SUSTINIA PROPERTY AND A SECOND CONTRACT OF THE PROPERTY OF TH		THE STATE OF THE PROPERTY AND THE THE TAX AND THE STATE OF THE STATE O	The state of the s	433801	1979		.,		144	A ST COMMITTION OF COME STATE OF THE STATE O
HENRICKSON	_Isabelle_M	_Lawrence_L.	Karl Schultz, etal	W.Deed 433994	1979		10:55		144	Lots 1 & 2 & 3, 4,5, 6, Block 14 Orig.
HEFFRON, Etal	Daniel_R.		Farmers & Citizens Bank	R.E.S.Agt. 434053	Aug 2	8	8:30	AM	788 144	Plat Vil. Sauk City
HEIKE, Estate	Bonita R.	William M.	Eleanor L. Heike Baraboo Federal Savings	App.Tr.Prop 434075	. Aug.	30_	2:47	PM	869 144	Volume 273, page 493.
HEITKE	Gene L.	DE ENTRE OF THESE COST I SECURIFICACION CONTRACTOR AS 3 OF DATE S AN EXPERIMENTAL PROPERTY.	and Loan Association	Mortgage	Aug.		10:25		899	Lot 19 of Replat map of Crestview Heights.
HENKE	de de Marienanium des describations des services des services des services de s const	William Jay	William J. Henke	434115 Affidavit	1979 Sep	4	8:30	AM	21	Assessor's Lot 191 Assessor's Plat City Reedsburg in SW1NW1 Sec.11-12-4. Reel 143 Image 482 & 483
HEALY	Diane S. Dennis B.	з положения жиз — к гг. гг. запажно на « колиноражностичности возмости	David M. Fillhouer, etux	434183 Land Contr.		5	2:20	PM	145 126	Lot 2 Fox Hill Heights Tn. Delton in NEuNEu & SEuNEu Sec. 19-12-6, etc.
HECK	Eldon D.	Colleen M.	General Telephone Company of Wisconsin	434335 Easement	1979 Sep.	12	3:40	PM	145 350	Pt. ENEL & pt. NEL, Sec. 31, T9N, R3E Town Spring Gr
		The state of the s	_ ,	434397	1979			i l	145	
HEGERFELD, Estate	•	William H.	Kathleen A. Hegerfeld Abr. Production Credit	434432	1979		•		145	Vendor's int. L.C. Reel 117, Image 74.
HEHENBERGER	I.van	Thonetta ·	Association of Baraboo	Asgmt.L.C. 434547	1979		2:00		<b>1</b> 45	Reel: 103, Image 859.
HETZER, Etal	Janet	Marie H.	Leonard G. Jost, etux · Richland Center Federal	W.Deed 434668	Sep.	21	1:35	PM		Lot 36 Oriole Add.Lake Redstone, etc. Lot 2, Cert. Survey No.6 rec. Vol. 1, page 6 loc.
HENKEL	Kenneth Anna L.	t or had a managemental and a statement of the angle of the statement of t	Savings & Loan Association			28	8:30	AM .	838 146	NEΨNWΨ, Sec. 9-8-3 Town Spring Green.
HELMBRECHT	Donald L.	, , , , , , , , , , , , , , , ,	Robert D. Gavin, etux	Satn.	Oct.	_3	3:50	PM	108_	Reel 115, Image 607.
HELMBRECHT	Anna L. Donald L.		Robert D. Gavin, etux .	434819 Asgmt.L.C.	1979 Oct.	_3	3:50	PM		Reel 115, Image 604.
HEINZEN	Elizabeth A.	Richard J.	Baraboo Federal Savings and Loan Association .	435244 Mortgage	1979 Oct.	23	8:30	АМ	146 753	Pt. $NE_{\frac{1}{4}}^{\frac{1}{4}}NE_{\frac{1}{4}}^{\frac{1}{4}}$ Sec. 35 & $NW_{\frac{1}{4}}^{\frac{1}{4}}NW_{\frac{1}{4}}^{\frac{1}{4}}$ Sec. 36, TllN, R5E, Tn. Fre $N_{\frac{1}{2}}^{\frac{1}{2}}NW_{\frac{1}{4}}^{\frac{1}{4}}SE_{\frac{1}{4}}^{\frac{1}{4}}$ Sec. 16, TlON,
HEHENBERGER	Doris Howard	, , , , , , , , , , , , , , , , , ,	Howard Hehenberger, etal	435375 W. Deed	1979 0ct.	30	8:30	AM	147	$N_{2}^{1}NW_{4}^{1}SW_{4}^{1}$ Sec. 16, TlON, R5E; $W_{2}^{1}SE_{4}^{1}SE_{4}^{1}$ Sec. 16, TlON, R5E; $NW_{4}^{1}SE_{4}^{1}$ Sec. 16, TlON, R5E, etc.
HEMMER	and the second s	Sandra Mae Lyman J.	Thorp Finance Corp	435502 Mortgage	1979 Nov.	1	8:30		147	Land in Jackson's Sub. City Baraboo
AMOUNTAINE THE PRODUCTION OF T	Gnogor: 9	T II MINIMAN II IN O AMMININAMANINAMAN MINIMANINA MINIMANINA		435945	1979				147	Easement Cert Surv Vol. 4 Page 1006
HENRY, Etal	Gregory S	a for thisse we differ a collect & decomposing as one of a six a homogeneous as a	Harold Gruber		1979		2:55		147	
HENRY, Etal	Gregory S	•	The Baraboo National Bank	Mortgage 435947	1979		2:55		147	Pt NE <sup>1</sup> <sub>4</sub> SE <sup>1</sup> <sub>4</sub> Sec 2 TllN R6E City Baraboo
HENRY, Etal	Gregory S Gail A	OF AL AND AND AND AND AND AND AND AND AND AND	The Baraboo National Bank	436128	Nov 1979		2:55		148	Pt NE <sup>1</sup> <sub>4</sub> SE <sup>1</sup> <sub>4</sub> Sec 2 Tlln R6E City Baraboo
HEMPFLING	James F		The Baraboo National Bank		Dec 1979		2:30		254 148	Lot 29 Carriage Hills Est City Baraboo Lots 1, 2, 3, 4, 5, 6, Block 14 Original Plat
HEFFRON, Etal	Daniel R	Linda L	Farmers & Citizens Bank	R E S Agt 436400	Dec ]	- 1	8:30	AM	479	Village of Sauk City
HENTADIS			s Village of Sauk City	Esmt Agt 436394	1979 Dec 1979	21	8:30	AM	148 637 148	Land in Block 41 Orig Plat Vil, Sauk City Cert Survey 981 Vol 4 Pages 981 & 982
TENLADIS	1			. nanaun l	/ !			. 1	ו אחרו	·
HENGSTLER.	Gordon, H		Howard L Hengstler, etux	Q C Deed	Dec	21	8:30	MA	629	$SE_{4}^{1}SW_{4}^{1}$ Sec 26 Tl2N R5E Tn Excelsion
	Gordon H Gordon H Esther A		Howard L Hengstler, etux	Q C Deed 436395 Land Contr 436493	Dec 1979	21				$SE_{\mu}^{1}SW_{\mu}^{1}$ Sec 26 Tl2N R5E Tn Excelsion $SW_{\mu}^{1}SW_{\mu}^{1}$ Sec 26 Tl2N R5E Tn Excelsion

		LOCATE	NAME	ВΥ	REFERENCE	то	KEYTABLE	IN	FRONT	OF	THIS	SECTION.
--	--	--------	------	----	-----------	----	----------	----	-------	----	------	----------

	DOCATE NAME B	Y REFERENCE TO KE	EYTABLE IN FRONT OF THIS SECTION.		,					(6-0)										
FAULTLESS RECORD INDEX  G F	RANTOR			1. NO. OF INSTRUMENT	DATE	OF R	ECEPTIO	N	1. BOOK	DEGEDIET OF LIVE										
SURNAME	GIVEN NAMES A TO K	GIVEN NAMES L TO Z	GRANTEE	1. NO. OF INSTRUMENT 2. KIND OF INSTRUMENT	MONTH	DAY	HOUR	PART OF DAY	1. BOOK 2. PAGE	DESCRIPTION OF LANDS										
HERFORT	Edith R		Barbara R Fraser	436501 W Deed	1979 Dec	31	10:30	MA C	148 780	Land in Sec 11 T11N R6E										
HESS, Etal		Ruth	Marvin J Smith, etux	436518 Q C Deed	1979 Dec		1:40		148 807	Pt Lot 1 Blk 17 City Reedsburg										
HESS, Est by Per Rep	Cecil Edgar		Marvin J Smith, etux	436520 W Deed .		31	1:40	PM	148 809	Pt Lot 1 Blk 17 City Reedsburg										
HERFORT	Edith R		Barbara R Fraser	436548 W Deed	1980 Jan	2	3:00	PM		Pt SE <sup>1</sup> <sub>4</sub> SE <sup>1</sup> <sub>4</sub> Sec 2 TllN R6E										
HEINZELMAN		Richard F	James D Wieczorek, etux	436563 W Deed	1980 Jan	3	1:10	PM		Lot 3 Huntington Park Add City Reedsburg										
HENKEL	Janet Kenneth		Thorp Finance Corporation	436760 Mortgage 436848	1980 Jan 1980	15	8:30	AM	149 211 149	Lot 2 Cert Surv 6 Volume 1 Cert Surv Page 6 in NE L NE L Sec 9-8-3 Th Spring Green w/except.										
HENKE		Shirley J Robert D	Wisconsin Finance Corp	Mortgage 437043		17	3:00	PM	reen / " " - "	Pt SW <sup>1</sup> <sub>4</sub> NE <sup>1</sup> <sub>4</sub> Sec 35 Tl2N R6E City of Baraboo										
HEHENBERGER, Est		Ruth L	Harold E Hehenberger	Appl Trans		29	8:30	AM	712 150	Volume 318 of Deeds on page 461										
HEINZELMAN	Joseph W		Brian G Magel, etux .	Assign L C 437509	Feb 1980	7	2:17	P		Reel 116 Image 108										
HERMANEK .	Bernice		George M Grissom, etux	W Deed 437547	Feb 1980	29	11:00	MA	533 150	Lot 40 Oriole Add Lake Redstone Sub. etc										
HEFTY, Ptff	Constance L	Willard C	John P Meyer, etal Dfdts	Jdgt 437648	Mar 1980		12:10			Pt NW LNW & SW NW Sec 14 T11N R6E										
HERMANN	Donald L Gail A	Vera	Bert Vaillancourt, etux	Land Contr 437721	Mar 1980		8:30		150	Pt NW HNW & NE NW Sec 32 Tl2N R4E In Reedsburg										
HEMPFLING	James F	Sarah C	The Baraboo National Bank	R E S Agt 437786	1980		1:25		150	Lot 29 Carriage Hills Est City Baraboo										
HEGLEY	, across autoria acadosas surtarion-dualitarione arios i bizato: acadesto este	Theodore S	Marion P Crownhart	Mortgage 437796	Mar 1980		8:30		150	Pt SE <sup>1</sup> <sub>4</sub> SW <sup>1</sup> <sub>4</sub> Sec 35 Tl2N R6E  Lot 9 and Pt Lot 10 Blk 34 Orig Plat Vil Sauk City										
HENN, Est	Colleen M	Oscar N	General Telephone	Abr.OrdSumSe 437826	1980		9:05 8:30		151	& $E_2^{\frac{1}{2}}SE_{\frac{1}{4}}^{\frac{1}{4}}NW_{\frac{1}{4}}^{\frac{1}{4}}$ Sec 20 T9N R6E $E_2^{\frac{1}{2}}NE_{\frac{1}{4}}^{\frac{1}{4}}$ & Pt $NW_{\frac{1}{4}}^{\frac{1}{4}}NE_{\frac{1}{4}}^{\frac{1}{4}}$ Sec 31 T9N R3E Tn Spring Green										
HECK	Eldon D		Company of Wisconsin Western Federal Savings	438134	1980				151	Lot 1 Cert Surv 1041 Vol 4 Page 1041 in $NE_{4}^{1}SW_{4}^{1}$										
HEIDRICH HEMBERGER, Etal	Carol A	Warren L Lucy Orville	and Loan Association Lloyd Karstetter, etal	Mortgage 438174 Amend. Restr. Cov.	1980				151 562	Sec 33-13-4 Tn Winfield $SE_{\frac{1}{4}}^{1}SE_{\frac{1}{4}}^{1}$ , Pt.NE $\frac{1}{4}$ SEc 35, Pt.NW $\frac{1}{4}$ SW $\frac{1}{4}$ Sec 36-13-4										
	Bernice	OI VILLE	Archie D. McPherson, etux	438296	1980	15			151	Lot 1 Cert Surv 1025 Vol 4 Page 1025 in SE <sup>1</sup> / <sub>4</sub> NE <sup>1</sup> / <sub>4</sub> & NE <sup>1</sup> / <sub>4</sub> SE <sup>1</sup> / <sub>4</sub> & Lot 1 Cert Surv 218 Sec 15-12-3										
Trustee,e	tal	Mark	Archie D. McPherson, etux	438296 :	1980 Apr		3:45		151	Lot 1 Cert Surv 1025 Vol 4 Page 1025 in $SE_{4}^{1}NE_{4}^{1}$ & $NE_{4}^{1}SE_{4}^{1}$ & Lot 1 Cer Surv 218 Sec 15-12-3										
	Evelyn		Robert Gene Doering, etux	438528 W Deed	1980				152	$\frac{1}{100} \frac{1}{100} HEHENBERGER		Lorraine R.	Thorp Finance Corporation	438534	1980	1	8:30	1 1	152	Lots 8,9 Pt. Lot 10 Blk 1 Vil. Bloom now Vil.N.Frdm
HERRIOT	Kay Floyd T.		The City of Baraboo Community Development Auth	438795	1980 May	- 1			152 640	Ptlot_2_Blk1_Hill's_Add. City_Baraboo										
HEHENB <b>K</b> RGER	Howard	with the first or the second distribution of the parameter of the	Lauren C. Raschein, etux	438906_ Land_Cont	1980 May	23	8:30	AM		Town Honey Creek.  Pt. NEuneu, Seuneu & Neuseu, Sec. 23, Tlon, R5E/										
HEGERFELD	Kathleen A.	William H.	George M. Culver, etux	438928 W.Deed	1980 May		2:20	PM	152 833	Pt. NE \$\frac{1}{4} SW \frac{1}{4} & SE \frac{1}{4} NW \frac{1}{4}, Sec. 12, T9N, R6E.										
HECK, Etal	Cheryl Guy, Gary,	- Proportional March Principles (March Mar	Production Credit Assoc. of_Baraboo	108292 Fin.St.	1980 May		1:45	PM.	FILED	Silo & Grain Bin, etc, SE <sup>1</sup> 4SW <sup>1</sup> 4Sec 30, T8-9N, R3E										
HEINZELMAN		Mary M. Richard F.Jr	Maramon R. Daly, etux	438940 W,C.Deed 439067	1980 May 1980	27	8:3	D AM		$SW_{\mu}^{1}SW_{\mu}^{1}$ Pt. $SE_{\mu}^{1}SW_{\mu}^{1}$ Sec 29, Tl2N, R4E										
HESS, Etal	Catherine A	- 10 Mar - 10 Million (Million)	Keith Clark, etux	Land Contr 439197	June 1980	3	8:30	AM	153 118 153	Pt. NW NW Sec 7, T8N, R4E,										
HEALY	Dennis B. Anna L.	THE OF THE OPERATOR OF AN AS AS AS AS AS ASSAULT MANAGEMENT AND ASSAULT ASSAUL	Beverly N. Liebe	Land Cont. 439294	June 1980	10	2:55		297 153	Lot 2 Fox Hill Heights Town Delton loc. NETNET & SETNET, Sec. 10-12-6 etc.										
HELMBRECHT	Donald L.		The Baraboo National Bank Western Federal Savings	Mortgage 439312	June 1980	7			410 153	Pt. Lot 7 Blk 22 City Baraboo form. Adams Pt. SE <sup>1</sup> / <sub>4</sub> SE <sup>1</sup> / <sub>4</sub> Sec 36, Tl2N, R6E & Lot 10 Rehbein's										
HEATH	Josephine M.	Thomas G.	and Loan Association	Mtg. & Ass:	1980				153 420	Add City Baraboo, etc. Pt. $S_{2}^{1}NE_{4}^{1}$ ; $N_{2}^{1}SE_{4}^{1}$ Sec 18, Tlln, R5E. Pt. $SE_{4}^{1}NW_{4}^{1}$										
HELLENBRAND	Elaine C. Donna	Theodore J.		439336	1980				153	& Pt. W Frac NW ; Frac SW Sec. 18, Tlln, R5E  Pt. NE NE NW Sec 7, Tlln, R7E										
HELMS	Duane G.	The state of the s	Wisconsin Finance Corporati	439479	1980		9:30		153 678	Lot 27 & 28 w/except, Block 3 W.H. Jacob's Sub.										
HETZEL	Becky Jo Frank J.	Richard D.	Lyle L. Reinfeldt, etux Michael P. Bindl, etux	W. Deed 439468 W. Deed	1980		1:45		153	pt. N2NW4 Sec 17, T9N, R4E										
HETZEL	Elizabeth A.	Richard J.		439618 Mtg.& ASsign	1980		_		153	Lot 1 Cert. Surv. 291 Vol. 2 Page 291 in NE 1 Sec										
HEBERT, Etal	Eileen B.	Ann makes for at 25 to 10 to 10 pages on the page of t	The First National Bank and Trust Co. of Baraboo	439654 Mortgage	1980 July	- 1		~	154	Baraboo Baraboo Lots 15 & 16 Blk 4 First Add. Victory Height City										
HEBERT	THE R. P. LEWIS CO., PRINCESSON AS LAND ASSESSMENT OF	Peter J.	Mario J. Cecconi, etal	439655 Mortgage	1980 July		3:30		154	Lots 15 & 16 Blk 4 First Add. Victory Heights Add. City Baraboo										
HEHENBERGER, Etal	James E.	Michael R.	Farmers & Citizens Bank	439835 Mortgage	1980 July		2:10		154	$N_{2}^{1}NW_{4}^{1}SW_{5}^{1}$ Sec 16, T10N, R5E; $W_{2}^{1}SE_{4}^{1}SE_{5}^{1}$ Sec 16, T10N, R5E; $W_{2}^{1}NE_{4}^{1}SE_{4}^{1}$ Sec 16, 10-										
HERR		AND THE PARTY OF T	John Danube, etal	439889 Satn.	1980 July	21	2:50	1 - 1	154 _366	Volume 216 on page 134 Volume 163 of Mortgages on page 456										
HERFORT	Janice L.	, , , , , , , , , , , , , , , , , , , ,	Gordon R. Herfort, etux	W. Deed	1980 July 1980		9:20	MA	_154 515 154	Undivided ½ int. in N2 Lots 7 & 8 Blk 14 City Baraboo form. Adams										
HENRY	Dale A. Curtis W.	····	Richard A. Schwanz, etux	440112 W. Deed	July		2:50		663	Pt. NW <sup>1</sup> <sub>4</sub> NE <sup>1</sup> <sub>4</sub> Sec 18, Tl3N, R6E										
HENKE, Etal	2.00 C MONT ( MONT ) 1 MONT   1 ,	Wendell	City of Reedsburg	440088 W. Deed	1980 July 1980		8:30	AM	154 633 154	Lot 6 & Pt. Lot 7 Blk 1 Mackey's Fourth Add. City/										
HENKE	Jerry J.	Penny J.	IDL Mortgage Corporation	440137 Mortgage 440170	1980 Aug. 1980		11:15	AM		Pt. Lots 2 & 3 Blk 5 Peck's Add. City Baraboo Nanwuswu Secl 6, TlON, R5E; Wassing & Nwussing &										
HEHENBERGER, Etal	James E.	Michael R.	Howard Hehenberger	Mortgage 440163	Aug. 1980	4	2:05	PM	750 154	$\frac{N_2NN_{\downarrow}SW_{\downarrow}}{W_{2}^{2}NE_{\downarrow}^{2}SE_{\downarrow}^{2}} & \frac{N_{2}^{2}NE_{\downarrow}^{2}SW_{\downarrow}^{2}}{Sec 16, T10N, R5E, etc.}$										
HELLMAN	Dene	Werner F.	The Baraboo National Bank		Aug. 1980		1:30	PM	742 154	Lot 15 Carriage Hills Est. City Baraboo E½SW¼ Sec 10; ǽNW¼ Sec. 15; S½NE¼ Sec 15; S½NW¼NE										
HEARN, Trust Est. by	tal Tr: Harry	Mark	Archie D. McPherson, etux	W. Deed	Aug.	5	2:45	PM		Sec. 15; Pt. $\overrightarrow{SE_{4}^{1}}$ Sec 15 T12N, R3E										

FAIL TI FEE BECORD MINE										
FAULTLESS RECORD INDEX	RANTOR			<u> </u>	DATE	OF P	ECEPTIO	<sub>N</sub> T		
	<del>                                     </del>	GIVEN NAMES	GRANTEE	1. NO. OF INSTRUMENT 2. KIND OF INSTRUMENT	<b></b>				1. BOOK	DESCRIPTION OF LANDS
SURNAME	GIVEN NAMES A TO K	GIVEN NAMES L TO Z		- Indinoment	MONTH	DAY	HOUR	PART OF DAY	2. PAGE	
•				440200	1980	_		$\vdash \vdash$	154	$E_{2}^{\perp}SW_{4}^{\perp}$ Sec 10; $E_{2}^{\perp}NW_{4}^{\perp}$ Sec 15; $S_{2}^{\perp}NE_{4}^{\perp}$ Sec 15; $S_{2}^{\perp}NW_{4}^{\perp}NE_{4}^{\perp}$
EARN, SEtal	Bernice		Archie D. McPherson, etux		Aug.		2:45	ΡМ		Sec. 15 Pt. $SE_{\perp}^{L}$ Sec 15, Tl2N, R3E
ontu j.or jat.	Det Wree		The state of the s	440247	1980	1	ニュュス			2000 27 200 274 200 279 222219 200
EARN		Thelma	John M. Duren	W. Deed	Aug.	7	3:30	PM	154 879	Lot 6 Blk 10 Orig. Plat Vil. Ironton
1 в пером понимениениемичением поним с нам паконализации понименания понименания				440288	1980	·			154	SHWL; Pt. NESWL; Pt. SELSEL; Pt. NWLSEL
ENNING	Charles J	Jr.	Ellen F. Henning	Q.C.Deed	Aug	11	2:25	PM		Sec. 28. TION, R6E
	,	T - Mark Transcription (Mark Mark Mark Mark Mark Mark Mark Mark		440293	1980				154	$S_{2}^{1}NW_{4}^{1}; N_{2}^{1}SW_{4}^{1} w/except. Pt. SE_{4}^{1}SE_{4}^{1}; Pt. NW_{4}^{1}SE_{4}^{1}$
ENNING	Ellen F.		Charles J. Henning, Jr.	Mortgage	Aug.	11	3:40	PM		Sec. 28, T10N, R6E
	*	•		440335	1980				155 60	$N_{2}^{1}NW_{4}^{1}SW_{4}^{1}$ Sec 16, TlON, R5E; $W_{2}^{1}SE_{4}^{1}SE_{4}^{1}$ ; $NW_{4}^{1}SE_{4}^{1}$ ; $W_{2}^{1}$ $NE_{4}^{1}SE_{4}^{1}N_{2}^{2}NE_{4}^{1}SW_{4}^{1}$ ; $SW_{4}^{1}SE_{4}^{1}$ Sec 16, TlON, R5E, $W$ /excpt., etc
HEHENBERGER	Howard		Michael Hehenberger, etal			13	2:10	PM	60	NE <sub>4</sub> SE <sub>4</sub> N <sub>2</sub> NE <sub>4</sub> SW <sub>4</sub> ;SW <sub>4</sub> SE <sub>4</sub> Sec 16, TION, R5E, w/excpt., etc
	tal		1	440331 Q.C.Deed	1980	,,	13.00		155 53	The state of the production of
HESS, Est. by Per. I	ep. Cecil E	lgar	Donald A. Towers, etux			73	11:20	AM		Pt. Lot 2 Blk 11 Mott's First Add. City Reedsburg
TTEGG Etal		Ruth	Donald A. Towers, etux	440331 Q.C.Deed	1980 Aug	12	11:20	ΔM	155 53	Pt. Lot 2 blk ll Mott's First Add. City Reedsburg
HESS, Etal		Rucii	Donata A. Towers, etax	440420	1980			[	155_	100 HOOF DIE IT WOOD BILLION WAY OF OUR WOODS
HENRY	Diane L.	Richard A.	Farmers and Merchants Bank	Mortgage	Aug	18	10:55	AM	197	Lot 35 Carriage Hill II City Reedsburg.
	AND THE PERSON NAMED AND ADDRESS OF THE PERSON NAMED AND ADDRE	THE THE PERSON NAMED TO A PROPERTY OF THE PERSON NAMED TO SERVICE ASSESSMENT OF THE PERSON NAMED TO SERVICE ASSESS	Commodity Credit Corporati		1980					
HEHENBERGER, Etal	Ivan		Sauk County ASCS	Fin.St.	Aug.	21	8:30	MA	FILED	Grain Unit, etc. NWINEL Sec 35, TlON, R5E, Tn. Honey
ny patri dia ao kaona mpi na tao dia ao ao ao ao ao ao ao ao ao ao ao ao ao		Mary M.		440537	1980				155	The second secon
HETNZELMAN		Richard F.	Mark E. Wakeland, etal	Land Contr.	Aug.	22	2:15	PM	378	pt. $NW_{\mu}^{1}NE_{\mu}^{1}$ Sec 1, Tl2N, R5E, Tn. Excelsion
				440524	1980		0		155 363	
HENNING	Ellen F.	e Annahilada kilaban 1888 (Your diskinishan kilaban kilaban 1886) ahad kilab daad kilab di as asaya abbi, asaw	Charles J. Henning, Jr.	Q.C.Deed			8:30	AM		$NW_{\mu}^{1}SE_{\mu}^{1}; NE_{\mu}^{1}SE_{\mu}^{1}; SE_{\mu}^{1}SE_{\mu}^{1} w/except, Sec, 34, TION, R6E$
*********			Western Federal Savings	440567	1980	ر	77 AA	, , ,	_155 _421	
HENRY	Curtis W.	Shirley A.	and LoanAssociation	Mortgage		25	11:30	AM		Lot 1 Blk 7 Titus Add. City Reedsburg
				440991	1980	_		<u>,                                    </u>	156	
HEFFRON, etal	Daniel R.		James Ramaker	W.Deed		<b>15</b> ⁻	10:45	AM		Lot 1 Blk. 14 Orig. Plat Vill. Sauk City.
UPDCUMBD	Tenic T	Dichard E	Condoisnis T ata	441563	1980	7=	g.20	<sub>^3</sub> ,	157	An undivided 2 int in:
HERSHNER	Janis L.	Richard F.	Condoianis J., etal	Land Cont.		<b>エフ</b>	8:30	AM		Pt. SWHNWH & NWHSWH, Sec. 24, Tl3N, R3E In. LaValle.
HENKE, Etal		Wendell	Harold Frank, etux	441914 W.Deed	1980 Oct.	31	3,50	трм	157 699	Lot 4 Blk 5 Clark's Add, City Reedsburg
HARL GAL	Daleen M.	Mennerr	marozu Frank, couk	441954	1980	<u> ر</u>	J. JU	4 1/1	157	200 1 221 / OZMIN D MAN OLOJ NEGUBDUIG
HEFFRON	Daleen M. Daniel R.		Tyrone J. Sandlin, etux	LandContr	Nov.	4	8:30	AM		Lot 22 Lubec Meadows First Add. Vil. Prairie du Sac
The state of the s	Daleen M.	. 1889 referrir in . et van een staddinkele kalkele en een een een een een een een een e	Baraboo Federal Savings	441968	1980				157	Pt. Lots 1,2,3 and vacated alley Blk 2 Jacob's
HEFFRON	Daleen M. Daniel R.		and Loan Association	Mortgage	Nov.	4	9:50	MA		Sub & Replat Vil. Prairie du Sac
	Daleen M.		Baraboo Federal Savings and Loan Association	441972	1980 Nov.	<u> </u>			157	
IEFFRON	Daniel R.		and Loan Association	Mortgage	Nov.	4	9:50	AM	782	Lot 22 Lubec Meadows First Add. Vil. Prairie du Sac
	Carol		·	442004	1980				157	
HERZING	_Charles		Richard L. Lautenbach, ett		_Nov.	5_	10:45	AM	836	Pt. SETNET, Sec. 22, Tlln, R3E etc.
·	Daleen M.		Towns C. Giti and Dank	442106	1980	,,	2.55		158	Lots 22, 30, 31, The Windings Tn. Prairie du Sac in Gov. Lot 2 Sec. 25 TlON, ROE
HEFFRON	Daniel R.		Farmers & Citizens Bank	Mortgage	Nov.	70	3:22	- F		GOV. LOU Z DEC. Z7 TION, ROE
יייייייייייייייייייייייייייייייייייייי	Brenda A.		Theodore Ramsey, etux	442360 Satn.	1980 Nov.	<u>,,  </u>	0.1.0	DM	158 622	Reel 125, Image 780.
IEDGES	John P.	THE THE STREET AND ADDRESS OF THE STREET STREET	II THEOROTE TRYINGEN & CLITY					ren		Treet tel make (Or make to make to make to make the make to make the make t
	1 '					21.	2:40			
HESS, etal	Helen			442470	1980	-			158	
HESS, etal	Helen	Laretta	Regina Nachreiner	442470 Power_Atty	1980 Dec.	-	10;00		158 772	Power of Attorney - See Record.
HESS, etal HEARN, Plaintiff	Helen	Laretta Ralph		442470 Power_Atty _442603	1980 Dec. 1980 Dec.	_1	10;00 2:35	AM PM	158 772 159 57	
HEARN, Plaintiff		1	Regina Nachreiner Richard Moldenhauer, etal, Defdts	442470 _Power_Atty _442603 _Rel.LisPens	1980 Dec. 1980 Dec.	_1	10;00 2:35	AM PM	158 772 159 57	Power of Attorney - See Record.  Volume 5 Lis Pendens on page 175.
HEARN, Plaintiff		Ralph	Regina Nachreiner Richard	_442470 Power Atty 442603 Rel.LisPens 442652 Satn.	1980 Dec. 1980 Dec. 1980 Dec	_1	10;00	AM PM	158 772 159 57 159	Power of Attorney - See Record.  Volume 5 Lis Pendens on page 175.
HEARN, Plaintiff		Ralph LaRetta	Regina Nachreiner Richard Moldenhauer, etal, Defdts Ralph Hearn, etux	442470 Power Atty _442603 Rel.LisPens _442652 _Satn. _442654	1980 Dec. 1980 Dec. 1980 Dec	1 8 10	10;00 _2:35 10:30	AM PM AM	158 772 159 57 159	Power of Attorney - See Record.  Volume 5 Lis Pendens on page 175.  Volume 183 of Mortgages on page 614  NE <sup>1</sup> <sub>4</sub> SW <sup>1</sup> <sub>4</sub> ; SE <sup>1</sup> <sub>4</sub> SW <sup>1</sup> <sub>4</sub> ; Pt. NE <sup>1</sup> <sub>4</sub> SE <sup>1</sup> <sub>4</sub> ; Pt. NW <sup>1</sup> <sub>4</sub> SE <sup>1</sup> <sub>4</sub> ; Pt. SW <sup>1</sup> <sub>4</sub> SE <sup>1</sup> <sub>4</sub>
HESS, etal HEARN, Plaintiff HEARN, Truste Est. b		Ralph LaRetta Ralph	Regina Nachreiner Richard Moldenhauer, etal, Defdts	442470 Power Atty 442603 Rel.LisPens 442652 Satn. 442654 Land Contr	1980 Dec. 1980 Dec. 1980 Dec 1980	1 8 10	10;00 _2:35 10:30	AM PM AM	158 772 159 57 159 130 159 132	Power of Attorney - See Record.  Volume 5 Lis Pendens on page 175.
HEARN, Plaintiff HEARN, Truste Est. b		Ralph  LaRetta Ralph  LaRetta	Regina Nachreiner Richard Moldenhauer, etal, Defdts Ralph Hearn, etux Paul E. Bodendein, etux	442470 _Power_Atty 442603 _Rel.LisPens _442652 _Satn. _442654 _Land_Contr _442655	1980 Dec. 1980 Dec. 1980 Dec 1980	1 8 10 10	10:00 _2:35 10:30	AM PM AM AM	158 772 159 57 159 130 159 132	Power of Attorney - See Record.  Volume 5 Lis Pendens on page 175.  Volume 183 of Mortgages on page 614  NE <sup>1</sup> <sub>4</sub> SW <sup>1</sup> <sub>4</sub> ; SE <sup>1</sup> <sub>4</sub> SW <sup>1</sup> <sub>4</sub> ; Pt. NE <sup>1</sup> <sub>4</sub> SE <sup>1</sup> <sub>4</sub> ; Pt. NW <sup>1</sup> <sub>4</sub> SE <sup>1</sup> <sub>4</sub> ; Pt. SW <sup>1</sup> <sub>4</sub> SE <sup>1</sup> <sub>4</sub> Sec. 9, Tl2N, R3E
HEARN, Plaintiff		Ralph  LaRetta Ralph  LaRetta Ralph	Regina Nachreiner Richard Moldenhauer, etal, Defdts. Ralph Hearn, etux Paul E. Bodendein, etux	442470 Power Atty 442603 Rel.LisPens 442652 Satn. 442654 Land Contr 442655 Assign.L.C.	1980 Dec. 1980 Dec. 1980 Dec 1980 Dec 1980 Dec	1 8 10 10	10;00 _2:35 10:30	AM PM AM AM	158 772 159 57 159 130 159 132 159 134	Power of Attorney - See Record.  Volume 5 Lis Pendens on page 175.  Volume 183 of Mortgages on page 614  NE <sup>1</sup> <sub>4</sub> SW <sup>1</sup> <sub>4</sub> ; SE <sup>1</sup> <sub>4</sub> SW <sup>1</sup> <sub>4</sub> ; Pt. NE <sup>1</sup> <sub>4</sub> SE <sup>1</sup> <sub>4</sub> ; Pt. NW <sup>1</sup> <sub>4</sub> SE <sup>1</sup> <sub>4</sub> ; Pt. SW <sup>1</sup> <sub>4</sub> SE <sup>1</sup> <sub>4</sub> Sec. 9, Tl2N, R3E  Reel 159 Image 132
HEARN, Plaintiff HEARN, Truste Est. b HEARN		Ralph  LaRetta Ralph  LaRetta Ralph  LaRetta	Regina Nachreiner Richard Moldenhauer, etal, Defdts. Ralph Hearn, etux Paul E. Bodendein, etux The Reedsburg Bank		1980 Dec. 1980 Dec. 1980 Dec 1980 Dec 1980	1 8 10 10 10	10:00 2:35 10:30 10:30	AM PM AM AM AM AM	158 772 159 57 130 159 132 159 134 159	Power of Attorney - See Record.  Volume 5 Lis Pendens on page 175.  Volume 183 of Mortgages on page 614  NELSUL; SELSUL; Pt. NELSEL; Pt. NWLSEL; Pt. SWLSEL; Sec. 9, Tl2N, R3E  Reel 159 Image 132  Lot 6 Sanders Sub. City Reedsburg in SELSEL;
HEARN, Plaintiff HEARN, Truste Est. b HEARN	y Tr. Harry	Ralph  LaRetta Ralph  LaRetta Ralph	Regina Nachreiner Richard Moldenhauer, etal, Defdts Ralph Hearn, etux Paul E. Bodendein, etux	442470 Power Atty 442603 Rel.LisPens 442652 Satn. 442654 Land Contr 442655 Assign.L.C. 442657 Mortgage	1980 Dec. 1980 Dec. 1980 Dec 1980 Dec 1980 Dec	1 8 10 10 10	10:00 _2:35 10:30	AM PM AM AM AM AM	158 772 159 57 159 130 159 132 159 134 159 136	Power of Attorney - See Record.  Volume 5 Lis Pendens on page 175.  Volume 183 of Mortgages on page 614  NE <sup>1</sup> <sub>4</sub> SW <sup>1</sup> <sub>4</sub> ; SE <sup>1</sup> <sub>4</sub> SW <sup>1</sup> <sub>4</sub> ; Pt. NE <sup>1</sup> <sub>4</sub> SE <sup>1</sup> <sub>4</sub> ; Pt. NW <sup>1</sup> <sub>4</sub> SE <sup>1</sup> <sub>4</sub> ; Pt. SW <sup>1</sup> <sub>4</sub> SE <sup>1</sup> <sub>4</sub> Sec. 9, Tl2N, R3E  Reel 159 Image 132
HEARN, Plaintiff HEARN, Truste Est. b HEARN HEARN	y Tr. Harry Jane R.	Ralph  LaRetta Ralph  LaRetta Ralph  LaRetta	Regina Nachreiner Richard Moldenhauer, etal, Defdts Ralph Hearn, etux Paul E. Bodendein, etux The Reedsburg Bank The Reedsburg Bank	442470 Power Atty 442603 Rel.LisPens 442652 Satn. 442654 Land Contr 442655 Assign.L.C. 442657 Mortgage 442833	1980 Dec. 1980 Dec. 1980 Dec. 1980 Dec. 1980 Dec.	_1 8 10 10	10:00 2:35 10:30 10:30 10:30	AM PM AM AM AM AM AM AM AM	158 772 159 57 159 130 159 132 159 134 159 136 159	Power of Attorney - See Record.  Volume 5 Lis Pendens on page 175.  Volume 183 of Mortgages on page 614  NELSUL; SELSUL; Pt. NELSEL; Pt. NWLSEL; Pt. SWLSEL; Sec. 9, T12N, R3E  Reel 159 Image 132  Lot 6 Sanders Sub. City Reedsburg in SELSEL; Sec. 3, T12N, R4E
HEARN, Plaintiff HEARN, Truste Est. b HEARN HEARN	y Tr. Harry	Ralph  LaRetta Ralph  LaRetta Ralph  LaRetta	Regina Nachreiner Richard Moldenhauer, etal, Defdts. Ralph Hearn, etux Paul E. Bodendein, etux The Reedsburg Bank	442470 Power Atty 442603 Rel.LisPens 442652 Satn. 442654 Land Contr 442655 Assign.L.C. 442657 Mortgage	1980 Dec. 1980 Dec. 1980 Dec. 1980 Dec. 1980 Dec.	_1 8 10 10	10:00 2:35 10:30 10:30	AM PM AM AM AM AM AM AM AM	158 772 159 57 159 130 159 132 159 134 159 136 159	Power of Attorney - See Record.  Volume 5 Lis Pendens on page 175.  Volume 183 of Mortgages on page 614  NELSUL; SELSUL; Pt. NELSEL; Pt. NWLSEL; Pt. SWLSEL; Sec. 9, Tl2N, R3E  Reel 159 Image 132  Lot 6 Sanders Sub. City Reedsburg in SELSEL;
HEARN, Plaintiff HEARN, Truste Est. b HEARN HEARN	y Tr. Harry Jane R.	Ralph  LaRetta Ralph  LaRetta Ralph  LaRetta	Regina Nachreiner Richard Moldenhauer, etal, Defdts Ralph Hearn, etux Paul E. Bodendein, etux The Reedsburg Bank The Reedsburg Bank	442470 Power Atty 442603 Rel.LisPens 442652 Satn. 442654 Land Contr 442655 Assign.L.C. 442657 Mortgage 442833	1980 Dec. 1980 Dec. 1980 Dec. 1980 Dec. 1980 Dec.	_1 8 10 10	10:00 2:35 10:30 10:30 10:30	AM PM AM AM AM AM AM AM AM	158 772 159 57 159 130 159 132 159 134 159 136 159	Power of Attorney - See Record.  Volume 5 Lis Pendens on page 175.  Volume 183 of Mortgages on page 614  NELSUL; SELSUL; Pt. NELSEL; Pt. NWLSEL; Pt. SWLSEL; Sec. 9, T12N, R3E  Reel 159 Image 132  Lot 6 Sanders Sub. City Reedsburg in SELSEL; Sec. 3, T12N, R4E
HEARN, Plaintiff HEARN, Truste Est. b	y Tr. Harry Jane R.	Ralph  LaRetta Ralph  LaRetta Ralph  LaRetta	Regina Nachreiner Richard Moldenhauer, etal, Defdts Ralph Hearn, etux Paul E. Bodendein, etux The Reedsburg Bank The Reedsburg Bank	442470 Power Atty 442603 Rel.LisPens 442652 Satn. 442654 Land Contr 442655 Assign.L.C. 442657 Mortgage 442833	1980 Dec. 1980 Dec. 1980 Dec. 1980 Dec. 1980 Dec.	_1 8 10 10	10:00 2:35 10:30 10:30 10:30	AM PM AM AM AM AM AM AM AM	158 772 159 57 159 130 159 132 159 134 159 136 159	Power of Attorney - See Record.  Volume 5 Lis Pendens on page 175.  Volume 183 of Mortgages on page 614  NELSUL; SELSUL; Pt. NELSEL; Pt. NWLSEL; Pt. SWLSEL; Sec. 9, T12N, R3E  Reel 159 Image 132  Lot 6 Sanders Sub. City Reedsburg in SELSEL; Sec. 3, T12N, R4E
HEARN, Plaintiff HEARN, Truste Est. b HEARN HEARN	y Tr. Harry Jane R.	Ralph  LaRetta Ralph  LaRetta Ralph  LaRetta	Regina Nachreiner Richard Moldenhauer, etal, Defdts Ralph Hearn, etux Paul E. Bodendein, etux The Reedsburg Bank The Reedsburg Bank	442470 Power Atty 442603 Rel.LisPens 442652 Satn. 442654 Land Contr 442655 Assign.L.C. 442657 Mortgage 442833	1980 Dec. 1980 Dec. 1980 Dec. 1980 Dec. 1980 Dec.	_1 8 10 10	10:00 2:35 10:30 10:30 10:30	AM PM AM AM AM AM AM AM AM	158 772 159 57 159 130 159 132 159 134 159 136 159	Power of Attorney - See Record.  Volume 5 Lis Pendens on page 175.  Volume 183 of Mortgages on page 614  NELSUL; SELSUL; Pt. NELSEL; Pt. NWLSEL; Pt. SWLSEL; Sec. 9, T12N, R3E  Reel 159 Image 132  Lot 6 Sanders Sub. City Reedsburg in SELSEL; Sec. 3, T12N, R4E
HEARN, Plaintiff HEARN, Truste Est. b HEARN HEARN	y Tr. Harry Jane R.	Ralph  LaRetta Ralph  LaRetta Ralph  LaRetta	Regina Nachreiner Richard Moldenhauer, etal, Defdts Ralph Hearn, etux Paul E. Bodendein, etux The Reedsburg Bank The Reedsburg Bank	442470 Power Atty 442603 Rel.LisPens 442652 Satn. 442654 Land Contr 442655 Assign.L.C. 442657 Mortgage 442833	1980 Dec. 1980 Dec. 1980 Dec. 1980 Dec. 1980 Dec.	_1 8 10 10	10:00 2:35 10:30 10:30 10:30	AM PM AM AM AM AM AM AM	158 772 159 57 159 130 159 132 159 134 159 136 159	Power of Attorney - See Record.  Volume 5 Lis Pendens on page 175.  Volume 183 of Mortgages on page 614  NELSUL; SELSUL; Pt. NELSEL; Pt. NWLSEL; Pt. SWLSEL; Sec. 9, T12N, R3E  Reel 159 Image 132  Lot 6 Sanders Sub. City Reedsburg in SELSEL; Sec. 3, T12N, R4E
HEARN, Plaintiff HEARN, Truste Est. b HEARN HEARN	y Tr. Harry Jane R.	Ralph  LaRetta Ralph  LaRetta Ralph  LaRetta	Regina Nachreiner Richard Moldenhauer, etal, Defdts Ralph Hearn, etux Paul E. Bodendein, etux The Reedsburg Bank The Reedsburg Bank	442470 Power Atty 442603 Rel.LisPens 442652 Satn. 442654 Land Contr 442655 Assign.L.C. 442657 Mortgage 442833	1980 Dec. 1980 Dec. 1980 Dec. 1980 Dec. 1980 Dec.	_1 8 10 10	10:00 2:35 10:30 10:30 10:30	AM PM AM AM AM AM AM AM	158 772 159 57 159 130 159 132 159 134 159 136 159	Power of Attorney - See Record.  Volume 5 Lis Pendens on page 175.  Volume 183 of Mortgages on page 614  NELSUL; SELSUL; Pt. NELSEL; Pt. NWLSEL; Pt. SWLSEL; Sec. 9, T12N, R3E  Reel 159 Image 132  Lot 6 Sanders Sub. City Reedsburg in SELSEL; Sec. 3, T12N, R4E
HEARN, Plaintiff HEARN, Truste Est. b HEARN HEARN	y Tr. Harry Jane R.	Ralph  LaRetta Ralph  LaRetta Ralph  LaRetta	Regina Nachreiner Richard Moldenhauer, etal, Defdts Ralph Hearn, etux Paul E. Bodendein, etux The Reedsburg Bank The Reedsburg Bank	442470 Power Atty 442603 Rel.LisPens 442652 Satn. 442654 Land Contr 442655 Assign.L.C. 442657 Mortgage 442833	1980 Dec. 1980 Dec. 1980 Dec. 1980 Dec. 1980 Dec.	_1 8 10 10	10:00 2:35 10:30 10:30 10:30	AM PM AM AM AM AM AM AM	158 772 159 57 159 130 159 132 159 134 159 136 159	Power of Attorney - See Record.  Volume 5 Lis Pendens on page 175.  Volume 183 of Mortgages on page 614  NELSUL; SELSUL; Pt. NELSEL; Pt. NWLSEL; Pt. SWLSEL; Sec. 9, T12N, R3E  Reel 159 Image 132  Lot 6 Sanders Sub. City Reedsburg in SELSEL; Sec. 3, T12N, R4E
HEARN, Plaintiff HEARN, Truste Est. b HEARN HEARN HEARN HENKEL	y Tr. Harry Jane R.	Ralph  LaRetta Ralph  LaRetta Ralph  LaRetta	Regina Nachreiner Richard Moldenhauer, etal, Defdts Ralph Hearn, etux Paul E. Bodendein, etux The Reedsburg Bank The Reedsburg Bank	442470 Power Atty 442603 Rel.LisPens 442652 Satn. 442654 Land Contr 442655 Assign.L.C. 442657 Mortgage 442833	1980 Dec. 1980 Dec. 1980 Dec. 1980 Dec. 1980 Dec.	_1 8 10 10	10:00 2:35 10:30 10:30 10:30	AM PM AM AM AM AM AM AM	158 772 159 57 159 130 159 132 159 134 159 136 159	Power of Attorney - See Record.  Volume 5 Lis Pendens on page 175.  Volume 183 of Mortgages on page 614  NELSUL; SELSUL; Pt. NELSEL; Pt. NWLSEL; Pt. SWLSEL; Sec. 9, T12N, R3E  Reel 159 Image 132  Lot 6 Sanders Sub. City Reedsburg in SELSEL; Sec. 3, T12N, R4E
HEARN, Plaintiff HEARN, Truste Est. b HEARN HEARN HEARN HENKEL	y Tr. Harry Jane R.	Ralph  LaRetta Ralph  LaRetta Ralph  LaRetta	Regina Nachreiner Richard Moldenhauer, etal, Defdts Ralph Hearn, etux Paul E. Bodendein, etux The Reedsburg Bank The Reedsburg Bank	442470 Power Atty 442603 Rel.LisPens 442652 Satn. 442654 Land Contr 442655 Assign.L.C. 442657 Mortgage 442833	1980 Dec. 1980 Dec. 1980 Dec. 1980 Dec. 1980 Dec.	_1 8 10 10	10:00 2:35 10:30 10:30 10:30	AM PM AM AM AM AM AM AM	158 772 159 57 159 130 159 132 159 134 159 136 159	Power of Attorney - See Record.  Volume 5 Lis Pendens on page 175.  Volume 183 of Mortgages on page 614  NELSUL; SELSUL; Pt. NELSEL; Pt. NWLSEL; Pt. SWLSEL; Sec. 9, T12N, R3E  Reel 159 Image 132  Lot 6 Sanders Sub. City Reedsburg in SELSEL; Sec. 3, T12N, R4E
HEARN, Plaintiff HEARN, Truste Est. b HEARN HEARN HEARN HENKEL	y Tr. Harry Jane R.	Ralph  LaRetta Ralph  LaRetta Ralph  LaRetta	Regina Nachreiner Richard Moldenhauer, etal, Defdts Ralph Hearn, etux Paul E. Bodendein, etux The Reedsburg Bank The Reedsburg Bank	442470 Power Atty 442603 Rel.LisPens 442652 Satn. 442654 Land Contr 442655 Assign.L.C. 442657 Mortgage 442833	1980 Dec. 1980 Dec. 1980 Dec. 1980 Dec. 1980 Dec.	_1 8 10 10	10:00 2:35 10:30 10:30 10:30	AM PM AM AM AM AM AM AM	158 772 159 57 159 130 159 132 159 134 159 136 159	Power of Attorney - See Record.  Volume 5 Lis Pendens on page 175.  Volume 183 of Mortgages on page 614  NELSUL; SELSUL; Pt. NELSEL; Pt. NWLSEL; Pt. SWLSEL; Sec. 9, T12N, R3E  Reel 159 Image 132  Lot 6 Sanders Sub. City Reedsburg in SELSEL; Sec. 3, T12N, R4E
HEARN, Plaintiff HEARN, Truste Est. b HEARN HEARN HEARN HENKEL	y Tr. Harry Jane R.	Ralph  LaRetta Ralph  LaRetta Ralph  LaRetta	Regina Nachreiner Richard Moldenhauer, etal, Defdts Ralph Hearn, etux Paul E. Bodendein, etux The Reedsburg Bank The Reedsburg Bank	442470 Power Atty 442603 Rel.LisPens 442652 Satn. 442654 Land Contr 442655 Assign.L.C. 442657 Mortgage 442833	1980 Dec. 1980 Dec. 1980 Dec. 1980 Dec. 1980 Dec.	_1 8 10 10	10:00 2:35 10:30 10:30 10:30	AM PM AM AM AM AM AM AM	158 772 159 57 159 130 159 132 159 134 159 136 159	Power of Attorney - See Record.  Volume 5 Lis Pendens on page 175.  Volume 183 of Mortgages on page 614  NELSUL; SELSUL; Pt. NELSEL; Pt. NWLSEL; Pt. SWLSEL; Sec. 9, T12N, R3E  Reel 159 Image 132  Lot 6 Sanders Sub. City Reedsburg in SELSEL; Sec. 3, T12N, R4E
HEARN, Plaintiff HEARN, Truste Est. b HEARN HEARN HENKEL	y Tr. Harry Jane R.	Ralph  LaRetta Ralph  LaRetta Ralph  LaRetta	Regina Nachreiner Richard Moldenhauer, etal, Defdts Ralph Hearn, etux Paul E. Bodendein, etux The Reedsburg Bank The Reedsburg Bank	442470 Power Atty 442603 Rel.LisPens 442652 Satn. 442654 Land Contr 442655 Assign.L.C. 442657 Mortgage 442833	1980 Dec. 1980 Dec. 1980 Dec. 1980 Dec. 1980 Dec.	_1 8 10 10	10:00 2:35 10:30 10:30 10:30	AM PM AM AM AM AM AM AM	158 772 159 57 159 130 159 132 159 134 159 136 159	Power of Attorney - See Record.  Volume 5 Lis Pendens on page 175.  Volume 183 of Mortgages on page 614  NELSUL; SELSUL; Pt. NELSEL; Pt. NWLSEL; Pt. SWLSEL; Sec. 9, T12N, R3E  Reel 159 Image 132  Lot 6 Sanders Sub. City Reedsburg in SELSEL; Sec. 3, T12N, R4E
HEARN, Plaintiff HEARN, Truste Est. b HEARN HEARN HEARN HENKEL	y Tr. Harry Jane R.	Ralph  LaRetta Ralph  LaRetta Ralph  LaRetta	Regina Nachreiner Richard Moldenhauer, etal, Defdts Ralph Hearn, etux Paul E. Bodendein, etux The Reedsburg Bank The Reedsburg Bank	442470 Power Atty 442603 Rel.LisPens 442652 Satn. 442654 Land Contr 442655 Assign.L.C. 442657 Mortgage 442833	1980 Dec. 1980 Dec. 1980 Dec. 1980 Dec. 1980 Dec.	_1 8 10 10	10:00 2:35 10:30 10:30 10:30	AM PM AM AM AM AM AM AM	158 772 159 57 159 130 159 132 159 134 159 136 159	Power of Attorney - See Record.  Volume 5 Lis Pendens on page 175.  Volume 183 of Mortgages on page 614  NELSUL; SELSUL; Pt. NELSEL; Pt. NWLSEL; Pt. SWLSEL; Sec. 9, T12N, R3E  Reel 159 Image 132  Lot 6 Sanders Sub. City Reedsburg in SELSEL; Sec. 3, T12N, R4E
HEARN, Plaintiff HEARN, Truste Est. b HEARN HEARN HEARN HENKEL	y Tr. Harry Jane R.	Ralph  LaRetta Ralph  LaRetta Ralph  LaRetta	Regina Nachreiner Richard Moldenhauer, etal, Defdts Ralph Hearn, etux Paul E. Bodendein, etux The Reedsburg Bank The Reedsburg Bank	442470 Power Atty 442603 Rel.LisPens 442652 Satn. 442654 Land Contr 442655 Assign.L.C. 442657 Mortgage 442833	1980 Dec. 1980 Dec. 1980 Dec. 1980 Dec. 1980 Dec.	_1 8 10 10	10:00 2:35 10:30 10:30 10:30	AM PM AM AM AM AM AM AM	158 772 159 57 159 130 159 132 159 134 159 136 159	Power of Attorney - See Record.  Volume 5 Lis Pendens on page 175.  Volume 183 of Mortgages on page 614  NELSUL; SELSUL; Pt. NELSEL; Pt. NWLSEL; Pt. SWLSEL; Sec. 9, T12N, R3E  Reel 159 Image 132  Lot 6 Sanders Sub. City Reedsburg in SELSEL; Sec. 3, T12N, R4E
HEARN, Plaintiff HEARN, Truste Est. b HEARN HEARN HEARN HENKEL	y Tr. Harry Jane R.	Ralph  LaRetta Ralph  LaRetta Ralph  LaRetta	Regina Nachreiner Richard Moldenhauer, etal, Defdts Ralph Hearn, etux Paul E. Bodendein, etux The Reedsburg Bank The Reedsburg Bank	442470 Power Atty 442603 Rel.LisPens 442652 Satn. 442654 Land Contr 442655 Assign.L.C. 442657 Mortgage 442833	1980 Dec. 1980 Dec. 1980 Dec. 1980 Dec. 1980 Dec.	_1 8 10 10	10:00 2:35 10:30 10:30 10:30	AM PM AM AM AM AM AM AM	158 772 159 57 159 130 159 132 159 134 159 136 159	Power of Attorney - See Record.  Volume 5 Lis Pendens on page 175.  Volume 183 of Mortgages on page 614  NELSUL; SELSUL; Pt. NELSEL; Pt. NWLSEL; Pt. SWLSEL; Sec. 9, T12N, R3E  Reel 159 Image 132  Lot 6 Sanders Sub. City Reedsburg in SELSEL; Sec. 3, T12N, R4E
EARN, Plaintiff EARN, Truste Est. b EARN EARN HENKEL	y Tr. Harry  Jane R. James	LaRetta Ralph  LaRetta Ralph  LaRetta Ralph  JaRetta	Regina Nachreiner Richard Moldenhauer, etal, Defdts Ralph Hearn, etux Paul E. Bodendein, etux The Reedsburg Bank The Reedsburg Bank	442470 Power Atty 442603 Rel.LisPens 442652 Satn. 442654 Land Contr 442655 Assign.L.C. 442657 Mortgage 442833 Land Cont.	1980 Dec. 1980 Dec. 1980 Dec. 1980 Dec. 1980 Dec.	10 10 10 10 22	10:00 2:35 10:30 10:30 10:30	AM PM AM AM AM AM	158 772 159 57 159 130 159 132 159 134 159 136 159	Power of Attorney - See Record.  Volume 5 Lis Pendens on page 175.  Volume 183 of Mortgages on page 614  NELSUL; SELSUL; Pt. NELSEL; Pt. NWLSEL; Pt. SWLSEL; Sec. 9, T12N, R3E  Reel 159 Image 132  Lot 6 Sanders Sub. City Reedsburg in SELSEL; Sec. 3, T12N, R4E
EARN, Plaintiff  EARN  EARN  EARN  HENKEL	y Tr. Harry  Jane R. James	LaRetta Ralph  LaRetta Ralph  LaRetta Ralph  JaRetta	Regina Nachreiner Richard Moldenhauer, etal, Defdts. Ralph Hearn, etux Paul E. Bodendein, etux The Reedsburg Bank The Reedsburg Bank Ronald Tennant, etal	442470 Power Atty 442603 Rel.LisPens 442652 Satn. 442654 Land Contr 442655 Assign.L.C. 442657 Mortgage 442833 Land Cont.	1980 Dec. 1980 Dec. 1980 Dec. 1980 Dec. 1980 Dec.	1 8 10 10 10 10 22	10:00 2:35 10:30 10:30 10:30 8:30	AM PM AM AM AM AM	158 772 159 57 159 130 159 134 159 136 159 453	Power of Attorney - See Record.  Volume 5 Lis Pendens on page 175.  Volume 183 of Mortgages on page 614  NELSUL; SELSUL; Pt. NELSEL; Pt. NWLSEL; Pt. SWLSEL; Sec. 9, T12N, R3E  Reel 159 Image 132  Lot 6 Sanders Sub. City Reedsburg in SELSEL; Sec. 3, T12N, R4E
HEARN, Plaintiff HEARN, Truste Est. b HEARN HEARN HENKEL	y Tr. Harry  Jane R. James	LaRetta Ralph  LaRetta Ralph  LaRetta Ralph  JaRetta	Regina Nachreiner Richard Moldenhauer, etal, Defdts. Ralph Hearn, etux Paul E. Bodendein, etux The Reedsburg Bank The Reedsburg Bank Ronald Tennant, etal	442470 Power Atty 442603 Rel.LisPens 442652 Satn. 442654 Land Contr 442655 Assign.L.C. 442657 Mortgage 442833 Land Cont.	1980 Dec. 1980 Dec. 1980 Dec. 1980 Dec. 1980 Dec.	1 8 10 10 10 10 22	10:00 2:35 10:30 10:30 10:30 8:30	AM PM AM AM AM AM	158 772 159 57 159 130 159 134 159 136 159 453	Power of Attorney - See Record.  Volume 5 Lis Pendens on page 175.  Volume 183 of Mortgages on page 614  NELSUL; SELSUL; Pt. NELSEL; Pt. NWLSEL; Pt. SWLSEL; Sec. 9, T12N, R3E  Reel 159 Image 132  Lot 6 Sanders Sub. City Reedsburg in SELSEL; Sec. 3, T12N, R4E
EARN, Plaintiff  EARN  EARN  EARN  HENKEL	y Tr. Harry  Jane R. James	LaRetta Ralph  LaRetta Ralph  LaRetta Ralph  JaRetta	Regina Nachreiner Richard Moldenhauer, etal, Defdts. Ralph Hearn, etux Paul E. Bodendein, etux The Reedsburg Bank The Reedsburg Bank Ronald Tennant, etal	442470 Power Atty 442603 Rel.LisPens 442652 Satn. 442654 Land Contr 442655 Assign.L.C. 442657 Mortgage 442833 Land Cont.	1980 Dec. 1980 Dec. 1980 Dec. 1980 Dec. 1980 Dec.	1 8 10 10 10 10 22	10:00 2:35 10:30 10:30 10:30 8:30	AM PM AM AM AM	158 772 159 57 159 130 159 134 159 136 159 453	Power of Attorney - See Record.  Volume 5 Lis Pendens on page 175.  Volume 183 of Mortgages on page 614  NELSUL; SELSUL; Pt. NELSEL; Pt. NWLSEL; Pt. SWLSEL; Sec. 9, T12N, R3E  Reel 159 Image 132  Lot 6 Sanders Sub. City Reedsburg in SELSEL; Sec. 3, T12N, R4E
HEARN, Plaintiff HEARN, Truste Est. b HEARN HEARN HENKEL	y Tr. Harry  Jane R. James	LaRetta Ralph  LaRetta Ralph  LaRetta Ralph  JaRetta	Regina Nachreiner Richard Moldenhauer, etal, Defdts. Ralph Hearn, etux Paul E. Bodendein, etux The Reedsburg Bank The Reedsburg Bank Ronald Tennant, etal	442470 Power Atty 442603 Rel.LisPens 442652 Satn. 442654 Land Contr 442655 Assign.L.C. 442657 Mortgage 442833 Land Cont.	1980 Dec. 1980 Dec. 1980 Dec. 1980 Dec. 1980 Dec.	1 8 10 10 10 10 22	10:00 2:35 10:30 10:30 10:30 8:30	AM PM AM AM AM	158 772 159 57 159 130 159 134 159 136 159 453	Power of Attorney - See Record.  Volume 5 Lis Pendens on page 175.  Volume 183 of Mortgages on page 614  NELSUL; SELSUL; Pt. NELSEL; Pt. NWLSEL; Pt. SWLSEL; Sec. 9, T12N, R3E  Reel 159 Image 132  Lot 6 Sanders Sub. City Reedsburg in SELSEL; Sec. 3, T12N, R4E
HEARN, Plaintiff HEARN, Truste Est. b HEARN HEARN HENKEL	y Tr. Harry  Jane R. James	LaRetta Ralph  LaRetta Ralph  LaRetta Ralph  JaRetta	Regina Nachreiner Richard Moldenhauer, etal, Defdts. Ralph Hearn, etux Paul E. Bodendein, etux The Reedsburg Bank The Reedsburg Bank Ronald Tennant, etal	442470 Power Atty 442603 Rel.LisPens 442652 Satn. 442654 Land Contr 442655 Assign.L.C. 442657 Mortgage 442833 Land Cont.	1980 Dec. 1980 Dec 1980 Dec 1980 Dec 1980 Dec.	_1 8 10 10 10 10 22	10:00 2:35 10:30 10:30 10:30 8:30	AM PM AM AM AM AM	158 772 159 57 159 130 159 134 159 136 159 453	Power of Attorney - See Record.  Volume 5 Lis Pendens on page 175.  Volume 183 of Mortgages on page 614  NELSUL; SELSUL; Pt. NELSEL; Pt. NWLSEL; Pt. SWLSEL; Sec. 9, T12N, R3E  Reel 159 Image 132  Lot 6 Sanders Sub. City Reedsburg in SELSEL; Sec. 3, T12N, R4E
EARN, Plaintiff  EARN  EARN  EARN  HENKEL	y Tr. Harry  Jane R. James	LaRetta Ralph  LaRetta Ralph  LaRetta Ralph  JaRetta	Regina Nachreiner Richard Moldenhauer, etal, Defdts. Ralph Hearn, etux Paul E. Bodendein, etux The Reedsburg Bank The Reedsburg Bank Ronald Tennant, etal	442470 Power Atty 442603 Rel.LisPens 442652 Satn. 442654 Land Contr 442655 Assign.L.C. 442657 Mortgage 442833 Land Cont.	1980 Dec. 1980 Dec. 1980 Dec. 1980 Dec. 1980 Dec.	_1 8 10 10 10 10 22	10:00 2:35 10:30 10:30 10:30 8:30	AM PM AM AM AM AM	158 772 159 57 159 130 159 134 159 136 159 453	Power of Attorney - See Record.  Volume 5 Lis Pendens on page 175.  Volume 183 of Mortgages on page 614  NELSUL; SELSUL; Pt. NELSEL; Pt. NWLSEL; Pt. SWLSEL; Sec. 9, T12N, R3E  Reel 159 Image 132  Lot 6 Sanders Sub. City Reedsburg in SELSEL; Sec. 3, T12N, R4E
EARN, Plaintiff  EARN  EARN  EARN  HENKEL	y Tr. Harry  Jane R. James	LaRetta Ralph  LaRetta Ralph  LaRetta Ralph  JaRetta	Regina Nachreiner Richard Moldenhauer, etal, Defdts. Ralph Hearn, etux Paul E. Bodendein, etux The Reedsburg Bank The Reedsburg Bank Ronald Tennant, etal	442470 Power Atty 442603 Rel.LisPens 442652 Satn. 442654 Land Contr 442655 Assign.L.C. 442657 Mortgage 442833 Land Cont.	1980 Dec. 1980 Dec 1980 Dec 1980 Dec 1980 Dec.	_1 8 10 10 10 10 22	10:00 2:35 10:30 10:30 10:30 8:30	AM PM AM AM AM AM	158 772 159 57 159 130 159 134 159 136 159 453	Power of Attorney - See Record.  Volume 5 Lis Pendens on page 175.  Volume 183 of Mortgages on page 614  NELSUL; SELSUL; Pt. NELSEL; Pt. NWLSEL; Pt. SWLSEL; Sec. 9, T12N, R3E  Reel 159 Image 132  Lot 6 Sanders Sub. City Reedsburg in SELSEL; Sec. 3, T12N, R4E
EARN, Plaintiff  EARN  EARN  EARN  HENKEL	y Tr. Harry  Jane R. James	LaRetta Ralph  LaRetta Ralph  LaRetta Ralph  JaRetta	Regina Nachreiner Richard Moldenhauer, etal, Defdts. Ralph Hearn, etux Paul E. Bodendein, etux The Reedsburg Bank The Reedsburg Bank Ronald Tennant, etal	442470 Power Atty 442603 Rel.LisPens 442652 Satn. 442654 Land Contr 442655 Assign.L.C. 442657 Mortgage 442833 Land Cont.	1980 Dec. 1980 Dec 1980 Dec 1980 Dec 1980 Dec.	_1 8 10 10 10 10 22	10:00 2:35 10:30 10:30 10:30 8:30	AM PM AM AM AM	158 772 159 57 159 130 159 134 159 136 159 453	Power of Attorney - See Record.  Volume 5 Lis Pendens on page 175.  Volume 183 of Mortgages on page 614  NELSUL; SELSUL; Pt. NELSEL; Pt. NWLSEL; Pt. SWLSEL; Sec. 9, T12N, R3E  Reel 159 Image 132  Lot 6 Sanders Sub. City Reedsburg in SELSEL; Sec. 3, T12N, R4E
EARN, Plaintiff  EARN  EARN  EARN  HENKEL	y Tr. Harry  Jane R. James	LaRetta Ralph LaRetta Ralph LaRetta Ralph J.	Regina Nachreiner Richard Moldenhauer, etal, Defdts. Ralph Hearn, etux Paul E. Bodendein, etux The Reedsburg Bank The Reedsburg Bank Ronald Tennant, etal	442470 Power Atty 442603 Rel.LisPens 442652 Satn. 442654 Land Contr 442655 Assign.L.C. 442657 Mortgage 442833 Land Cont.	1980 Dec. 1980 Dec 1980 Dec 1980 Dec 1980 Dec.	1 8 10 10 10 10 22	10:00 2:35 10:30 10:30 10:30 8:30	AM PM AM AM AM	158 772 159 57 159 130 159 134 159 136 159 453	Power of Attorney - See Record.  Volume 5 Lis Pendens on page 175.  Volume 183 of Mortgages on page 614  NELSUL; SELSUL; Pt. NELSEL; Pt. NWLSEL; Pt. SWLSEL; Sec. 9, T12N, R3E  Reel 159 Image 132  Lot 6 Sanders Sub. City Reedsburg in SELSEL; Sec. 3, T12N, R4E
HEARN, Plaintiff HEARN, Truste Est. b HEARN HEARN HENKEL	y Tr. Harry  Jane R. James	LaRetta Ralph LaRetta Ralph LaRetta Ralph J.	Regina Nachreiner Richard Moldenhauer, etal, Defdts Ralph Hearn, etux Paul E. Bodendein, etux The Reedsburg Bank The Reedsburg Bank Ronald Tennant, etal	442470 Power Atty 442603 Rel.LisPens 442652 Satn. 442654 Land Contr 442655 Assign.L.C. 442657 Mortgage 442833 Land Cont.	1980 Dec. 1980 Dec 1980 Dec 1980 Dec 1980 Dec.	1 8 10 10 10 10 22	10:00 2:35 10:30 10:30 10:30 8:30	AM PM AM AM AM	158 772 159 57 159 130 159 134 159 136 159 453	Power of Attorney - See Record.  Volume 5 Lis Pendens on page 175.  Volume 183 of Mortgages on page 614  NELSUL; SELSUL; Pt. NELSEL; Pt. NWLSEL; Pt. SWLSEL; Sec. 9, T12N, R3E  Reel 159 Image 132  Lot 6 Sanders Sub. City Reedsburg in SELSEL; Sec. 3, T12N, R4E
HEARN, Plaintiff HEARN, Truste Est. b HEARN HEARN HENKEL	y Tr. Harry  Jane R. James	LaRetta Ralph LaRetta Ralph LaRetta Ralph J.	Regina Nachreiner Richard Moldenhauer, etal, Defdts Ralph Hearn, etux Paul E. Bodendein, etux The Reedsburg Bank The Reedsburg Bank Ronald Tennant, etal	442470 Power Atty 442603 Rel.LisPens 442652 Satn. 442654 Land Contr 442655 Assign.L.C. 442657 Mortgage 442833 Land Cont.	1980 Dec. 1980 Dec 1980 Dec 1980 Dec 1980 Dec.	1 8 10 10 10 10 22	10:00 2:35 10:30 10:30 10:30 8:30	AM PM AM AM AM	158 772 159 57 159 130 159 134 159 136 159 453	Power of Attorney - See Record.  Volume 5 Lis Pendens on page 175.  Volume 183 of Mortgages on page 614  NELSUL; SELSUL; Pt. NELSEL; Pt. NWLSEL; Pt. SWLSEL; Sec. 9, T12N, R3E  Reel 159 Image 132  Lot 6 Sanders Sub. City Reedsburg in SELSEL; Sec. 3, T12N, R4E
HEARN, Plaintiff HEARN, Truste Est. b HEARN HEARN HENKEL	y Tr. Harry  Jane R. James	LaRetta Ralph LaRetta Ralph LaRetta Ralph J.	Regina Nachreiner Richard Moldenhauer, etal, Defdts Ralph Hearn, etux Paul E. Bodendein, etux The Reedsburg Bank The Reedsburg Bank Ronald Tennant, etal	442470 Power Atty 442603 Rel.LisPens 442652 Satn. 442654 Land Contr 442655 Assign.L.C. 442657 Mortgage 442833 Land Cont.	1980 Dec. 1980 Dec. 1980 Dec 1980 Dec 1980 Dec 1980 Dec	1 8 10 10 10 10 22	10:00 2:35 10:30 10:30 10:30	AM PM AM AM AM	158 772 159 57 159 130 159 134 159 136 159 453	Power of Attorney - See Record.  Volume 5 Lis Pendens on page 175.  Volume 183 of Mortgages on page 614  NELSUL; SELSUL; Pt. NELSEL; Pt. NWLSEL; Pt. SWLSEL; Sec. 9, T12N, R3E  Reel 159 Image 132  Lot 6 Sanders Sub. City Reedsburg in SELSEL; Sec. 3, T12N, R4E
HEARN, Plaintiff HEARN, Truste Est. b HEARN HEARN HENKEL	y Tr. Harry  Jane R. James	LaRetta Ralph LaRetta Ralph LaRetta Ralph J.	Regina Nachreiner Richard Moldenhauer, etal, Defdts Ralph Hearn, etux Paul E. Bodendein, etux The Reedsburg Bank The Reedsburg Bank Ronald Tennant, etal	442470 Power Atty 442603 Rel.LisPens 442652 Satn. 442654 Land Contr 442655 Assign.L.C. 442657 Mortgage 442833 Land Cont.	1980 Dec. 1980 Dec. 1980 Dec 1980 Dec 1980 Dec 1980 Dec	1 8 10 10 10 10 22	10:00 2:35 10:30 10:30 10:30	AM PM AM AM AM	158 772 159 57 159 130 159 134 159 136 159 453	Power of Attorney - See Record.  Volume 5 Lis Pendens on page 175.  Volume 183 of Mortgages on page 614  NELSUL; SELSUL; Pt. NELSEL; Pt. NWLSEL; Pt. SWLSEL; Sec. 9, T12N, R3E  Reel 159 Image 132  Lot 6 Sanders Sub. City Reedsburg in SELSEL; Sec. 3, T12N, R4E
HEARN, Plaintiff HEARN, Truste Est. b HEARN HEARN HENKEL	y Tr. Harry  Jane R. James	LaRetta Ralph LaRetta Ralph LaRetta Ralph J.	Regina Nachreiner Richard Moldenhauer, etal, Defdts Ralph Hearn, etux Paul E. Bodendein, etux The Reedsburg Bank The Reedsburg Bank Ronald Tennant, etal	442470 Power Atty 442603 Rel.LisPens 442652 Satn. 442654 Land Contr 442655 Assign.L.C. 442657 Mortgage 442833 Land Cont.	1980 Dec. 1980 Dec. 1980 Dec 1980 Dec 1980 Dec 1980 Dec	1 8 10 10 10 10 22	10:00 2:35 10:30 10:30 10:30 8:30	AM PM AM AM AM	158 772 159 57 130 139 132 159 134 159 136 159 453	Power of Attorney - See Record.  Volume 5 Lis Pendens on page 175.  Volume 183 of Mortgages on page 614  NELSUL; SELSUL; Pt. NELSEL; Pt. NWLSEL; Pt. SWLSEL; Sec. 9, T12N, R3E  Reel 159 Image 132  Lot 6 Sanders Sub. City Reedsburg in SELSEL; Sec. 3, T12N, R4E
EARN, Plaintiff  EARN  EARN  EARN  HENKEL	y Tr. Harry  Jane R. James	LaRetta Ralph LaRetta Ralph LaRetta Ralph J.	Regina Nachreiner Richard Moldenhauer, etal, Defdts Ralph Hearn, etux Paul E. Bodendein, etux The Reedsburg Bank The Reedsburg Bank Ronald Tennant, etal	442470 Power Atty 442603 Rel.LisPens 442652 Satn. 442654 Land Contr 442655 Assign.L.C. 442657 Mortgage 442833 Land Cont.	1980 Dec. 1980 Dec. 1980 Dec 1980 Dec 1980 Dec 1980 Dec	1 8 10 10 10 10 22	10:00 2:35 10:30 10:30 10:30 8:30	AM PM AM AM AM	158 772 159 57 130 139 132 159 134 159 136 159 453	Power of Attorney - See Record.  Volume 5 Lis Pendens on page 175.  Volume 183 of Mortgages on page 614  NELSUL; SELSUL; Pt. NELSEL; Pt. NWLSEL; Pt. SWLSEL; Sec. 9, T12N, R3E  Reel 159 Image 132  Lot 6 Sanders Sub. City Reedsburg in SELSEL; Sec. 3, T12N, R4E
EARN, Plaintiff EARN, Truste Est. b EARN EARN HENKEL	y Tr. Harry  Jane R. James	LaRetta Ralph LaRetta Ralph LaRetta Ralph J.	Regina Nachreiner Richard Moldenhauer, etal, Defdts Ralph Hearn, etux Paul E. Bodendein, etux The Reedsburg Bank The Reedsburg Bank Ronald Tennant, etal	442470 Power Atty 442603 Rel.LisPens 442652 Satn. 442654 Land Contr 442655 Assign.L.C. 442657 Mortgage 442833 Land Cont.	1980 Dec. 1980 Dec. 1980 Dec. 1980 Dec. 1980 Dec. 1980 Dec.	1 8 10 10 10 10 22	10:00 2:35 10:30 10:30 10:30 8:30	AM PM AM AM AM	158 772 159 57 130 139 132 159 134 159 136 159 453	Power of Attorney - See Record.  Volume 5 Lis Pendens on page 175.  Volume 183 of Mortgages on page 614  NELSUL; SELSUL; Pt. NELSEL; Pt. NWLSEL; Pt. SWLSEL; Sec. 9, T12N, R3E  Reel 159 Image 132  Lot 6 Sanders Sub. City Reedsburg in SELSEL; Sec. 3, T12N, R4E
HEARN, Plaintiff HEARN, Truste Est. b HEARN HEARN HENKEL	y Tr. Harry  Jane R. James	LaRetta Ralph LaRetta Ralph LaRetta Ralph J.	Regina Nachreiner Richard Moldenhauer, etal, Defdts. Ralph Hearn, etux  Paul E. Bodendein, etux  The Reedsburg Bank Ronald Tennant, etal	442470 Power Atty 442603 Rel.LisPens 442652 Satn. 442654 Land Contr 442655 Assign.L.C. 442657 Mortgage 442833 Land Cont.	1980 Dec. 1980 Dec. 1980 Dec. 1980 Dec. 1980 Dec. 1980 Dec.	1 8 10 10 10 10 22	10:00 2:35 10:30 10:30 10:30 8:30	AM PM AM AM AM	158 772 159 57 130 139 132 159 134 159 136 159 453	Power of Attorney - See Record.  Volume 5 Lis Pendens on page 175.  Volume 183 of Mortgages on page 614  NELSUL; SELSUL; Pt. NELSEL; Pt. NWLSEL; Pt. SWLSEL; Sec. 9, T12N, R3E  Reel 159 Image 132  Lot 6 Sanders Sub. City Reedsburg in SELSEL; Sec. 3, T12N, R4E
HEARN, Plaintiff HEARN, Truste Est. b HEARN HEARN HENKEL	y Tr. Harry  Jane R. James	LaRetta Ralph LaRetta Ralph LaRetta Ralph J.	Regina Nachreiner Richard Moldenhauer, etal, Defdts Ralph Hearn, etux Paul E. Bodendein, etux The Reedsburg Bank Ronald Tennant, etal	442470 Power Atty 442603 Rel.LisPens 442652 Satn. 442654 Land Contr 442655 Assign.L.C. 442657 Mortgage 442833 Land Cont.	1980 Dec. 1980 Dec. 1980 Dec. 1980 Dec. 1980 Dec. 1980 Dec.	1 8 10 10 10 10 22	10:00 2:35 10:30 10:30 10:30 8:30	AM PM AM AM AM	158 772 159 57 130 139 132 159 134 159 136 159 453	Power of Attorney - See Record.  Volume 5 Lis Pendens on page 175.  Volume 183 of Mortgages on page 614  NELSUL; SELSUL; Pt. NELSEL; Pt. NWLSEL; Pt. SWLSEL; Sec. 9, T12N, R3E  Reel 159 Image 132  Lot 6 Sanders Sub. City Reedsburg in SELSEL; Sec. 3, T12N, R4E
HEARN, Plaintiff HEARN, Truste Est. b HEARN HEARN HEARN HENKEL	y Tr. Harry  Jane R. James	LaRetta Ralph LaRetta Ralph LaRetta Ralph J.	Regina Nachreiner Richard Moldenhauer, etal, Defdts. Ralph Hearn, etux  Paul E. Bodendein, etux  The Reedsburg Bank Ronald Tennant, etal	442470 Power Atty 442603 Rel.LisPens 442652 Satn. 442654 Land Contr 442655 Assign.L.C. 442657 Mortgage 442833 Land Cont.	1980 Dec. 1980 Dec. 1980 Dec. 1980 Dec. 1980 Dec. 1980 Dec.	1 8 10 10 10 10 22	10:00 2:35 10:30 10:30 10:30 8:30	AM PM AM AM AM	158 772 159 57 130 139 132 159 134 159 136 159 453	Power of Attorney - See Record.  Volume 5 Lis Pendens on page 175.  Volume 183 of Mortgages on page 614  NELSUL; SELSUL; Pt. NELSEL; Pt. NWLSEL; Pt. SWLSEL; Sec. 9, T12N, R3E  Reel 159 Image 132  Lot 6 Sanders Sub. City Reedsburg in SELSEL; Sec. 3, T12N, R4E

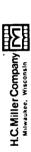
1997   1997
### CONTROL   Short   Farmer & Farmer   Farmer
### All Controls   Control
MILLIAN   Local   March   Section
Children   December   Company   Co
Million   Mill
Herman, Nat. by Ro. Ed. Corporated   1.5   Printers, 1.5   P
HITTE
BILLIE   Specific   Norman   Specific   Sp
Honorous   1. Move in
MICHARD   No. 2
HICKNOX   Ray,   Presented of heigh, state   Colored
MIRGELINES    State
### Without State
THEOREM   State   St
RDECISON   Color   Rother   Relative   Science   Scien
HISSE   Chart   State   Stat
## RILLERS   Malter   September   Speciment   Specimen
## Miller   George V. Gooldes, etc.   19   10   10   10   10   10   10   10
HICKOOK   Part
### HICHORY   Carcivin p.   Depret   Depret   Carcivin p.   Depret   Carcivin p.   Depret   Carcivin p.   Depret   Carcivin p.   Depret   Carcivin p.   Depret   Carcivin p.   Depret   Carcivin p.   Depret   Carcivin p.   Depret
### Hiller    H. S., Steal   Company   Ensement   Spirit   18 871   18 873   No. 167   Part Fig. Seq. Soc. 23, 138, BSE
### Hiller   State   Seorge   1.   Secret   Seorge   1.   Secret   Seorge   1.   Secret   Seorge   1.   Secret   Seorge   1.   Secret   Seorge   1.   Secret   Seorge   1.   Secret   S
### HILDRY   Sarche   George   1.   Geneva, Hillert, Real   McC, Ire-by-Met by Do   19,30   M   500,   Part   Bote   Facked   19,50   M   500,
### HUGGHS   Sohn E.   and Loss Association   Social Price   Sohn E.   Association   A
### HILLEGUE Oharles Ruth E
HIGGINS
HINGERS, Etal   Elsa   Fronth S. Schultz, stux   1.1 head   Sept. 1   2225 pt 65   Sept. Sec. 15, TOPR MES.
HILLER, Minor By Special Sdn.   Victoria   Lawrence Stieve, etux   Sir201   1967   Sally   S
HILER
HINTERIENGER   Esther, Estate by Tr.   Roger A. Delly, etux   Tre.Deed   Nov.   9 22hb   Nov.   136   Part NEW Ship, Sec.   21, 713N, 86E;
HILLWY
HIGGINS   Charles T.   Fred Waske, stux   Aff'davt   Nov.   27 Rijo M   581   Fillk 6 Titus Add City of Beedsburg.   1967   357631   1967   310   31
HIGGINS   Charles T.   Thomas a. Kobishop, etux   357632   1967     340     350
HIGGINS, Estate   Edith D.   Charles T. "iggins   357651   1567   ent. Term. Nov. 27 11:20 AM - 27
HINTERTERGER, Estate   By Trustees, Esther   Riverview Boat Line   Trustees   1967   1968
HISSEY, State   Plmer   Sale J. Hissey   Cert. of Term Jan   9   1.55FM   102   Pt. Lots 1 & 2 ENK 10 Pt. First Add to City of J. Sans 3637h   1968   J. Sans 30   11:30 AM   604   Pt. Lot 10 ENK 13, City of Baraboo, for. Adams.   Pt. Lot 10 ENK 14, Lot 10, E
HIRSCHINGER, Estate
HILIER   Daniel E.   Sherry   Baraboo National Bank   Mortgage   Feb.   7   1,115 FM   369   W 50 ft Lot 10 Blk 36, City Baraboo, for. Adams.
HIGGINS   Ruth E.   William   Village of Lake Delton   Basement
HIGGINS   HINEMAN   Bradford J.   Mary E.   The Reedsburg Bank   Mortgage   Hineman
HINKEL  Helen Charles B.  HIGH  Edith  Robert P.  Baraboo National Bank Mortgage Mor
HINKEL   Charles B.   The Reedsburg Bank   Mortgage   Feb. 26 8:30   M   195   Sec. 26, in T13N, R5E;     HIGH   Edith   Robert P.   Baraboo National Bank   Mortgage   Mar. 26 3:30   PM   71/2   Part SE4 NE2 Sec. 13, T12N, R6E;     HIGH   Edith   Robert P.   Baraboo National Bank   Mortgage   Mar. 26 3:30   PM   71/2   Part SE4 NE2 Sec. 13, T12N, R6E;     HIGGINS   Gene D.   First National Bank and Trust Company of Baraboo   Mortgage   Apr. 11 3:50   PM   168   Fract.
HIGH   Edith   Robert P.   Baraboo National Bank   Mortgage   Mar.   26   3:30 PM   .742   Part SE4 NE4 Sec. 13, T12N, R6E;
HIGGINS Gene D. Trust Company of Baraboo Mortgage Apr. 11 3:50 PM 168 Fract. Fig. Sec. 1 Tlln R6E; Pt SWNE 1-11 6 Pt. SWA NE'Sec. 29, T9N R3E.  HICKOX Mrs. Myra Oscar Hackl, etux Pt.Rel. May 15 8:45 AM 519 Vol. 208 of Mortgages on page 631  HIGBY, Etal Aleetha P. Myron L. C. F. Curtiss, etux W. Deed June 14 9:00 AM 140 SENE Sec. 29-9-3; Part SWNE 29-9-3; Twn Sp.Green.  360533 1968 344 City of Baraboo, formerly Adams.  HIRSCHINGER Robert C. Julia Rathman Affdt. July 8 8:30 AM 448 W. Lot 11, E 16 Ft. Lot 10, Block 36; City of Sarah E. etux 360534 1968 344 W. Lot 11, East 16 feet of Lot 10, Block 36; City of Sarah E. etux 360534 1968 344 W. Lot 11, East 16 feet of Lot 10, Block 36; City of Sarah E. etux 360534 1968 344 W. Lot 11, East 16 feet of Lot 10, Block 36; City of Sarah E.
HICKCOX    HICKCOX   Mrs. Myra   Oscar Hackl, etux   Pt.Rel.   May   15 8:45 AM   519   Vol. 208 of Mortgages on page 631     HIGBY, Etal   Aleetha P.   Myron L.   C. F. Curtiss, etux   360204   1968   344   9:00 AM   140   SENE Sec. 29-9-3; Part SWNE 29-9-3; Twn Sp.Green.   360533   1968   344   City of Baraboo, formerly Adams.   Affdt. July 8 8:30 AM   148   W. Lot 11, E 16 Ft. Lot 10, Block 36;   Sarah E.   etux   360534   1968   344   W. Lot 11, East 16 feet of Lot 10, Block 36, City   Robert C.   Sarah E.   etux   360534   1968   344   W. Lot 11, East 16 feet of Lot 10, Block 36, City   Robert C.   Sarah E.   Etux   360534   1968   Sarah E.   Etux   360534   1968   Sarah E.   Etux   360534   1968   Sarah E.   Etux   360534   1968   Sarah E.   Etux   360534   1968   Sarah E.   Etux   360534   1968   Sarah E.   Etux   360534   1968   Sarah E.   Etux   360534   1968   Sarah E.   Etux   Sarah E.   Etux   360534   1968   Sarah E.   Etux   Sarah E.   Etux   Sarah E.   Etux   Sarah E.   Etux   Sarah E.   Etux   Sarah E.   Etux   Sarah E.   Etux   Sarah E.   Etux   Sarah E.   Etux   Sarah E.   Etux   Sarah E.   Etux   Sarah E.   Etux   Sarah E.   Etux   Sarah E.   Etux   Sarah E.   Etux   Sarah E.   Etux   Sarah E.   Etux   Sarah E.   Etux   Sarah E.   Etux
HIGHY, Etal Aleetha P. Myron L. C. F. Curtiss, etux W. Deed June 11, 9:00 AM 11,0 SENE Sec. 29-9-3; Part SWNE 29-9-3; Twn Sp.Green.  360533 1968 31,44 City of Baraboo, formerly Adams.  HIRSCHINGER . Robert C. Julia Rathman . Affdt. July 8 8:30 AM 11,8 W2 Lot 11, E 16 Ft. Lot 10, Block 36;  Sarah E. etux 360534 1968 31,44 W2 Lot 11, East 16 feet of Lot 10, Block 35, City.
HIRSCHINGER . Robert C. Julia Rathman . Affdt, July 8 8:30 AM 448 W2 Lot 11, E 16 Ft. Lot 10, Block 36; Sarah E. etux 360534 1968 344 W2 Lot 11, East 16 feet of Lot 10, Block 35, City
HIRSCHINGER Robert C. Laverne C. Steinnorst, W.Deed July 8 8:30 AM 1449 of Baraboo, formerly Adams.
THE PARTY OF A PARTY AND THE PARTY OF A PARTY AND THE PARTY OF A PARTY AND THE PARTY OF A PARTY AND THE PARTY OF A PARTY
HINDES Laura Felix Schmidt, etux W.Deed Sept 18 2:35 PM 90 Lots 3 & 4 Blk 3 Rock Springs, Bender's Add to/

	~ ().	LOCATE NAME BY RE	FERENCE TO KEYTAB	GENERAL LE IN FRONT OF THIS SECTION.						
	FAULTLESS RECORD INDEX	GRANTOR				DATE	- 05 5	FCERTION		H. C. MILLER CO., MILWAUKEE Y-80364
	SURNAME	GRANTOR  GIVEN NAMES A TO K	GIVEN NAMES L TO Z	GRANTEE	1. NO. OF INSTRUMENT 2. KIND OF INSTRUMENT	MONTH	DAY	HOUR PART	1. BOOK 2. PAGE	DESCRIPTION OF LANDS
	HITEMAN, Estate	DeVere J.		Adlai F. Hiteman	Cert.Term.	i		3:30 PM		Part Lot 11 Lazy Acres Sub., Town Merrimac.
	HILLMAN	Diane J.	Robert H.	Donald G. Stoll, etux	361991 _W.Deed 	1968	25	1:50 PM	_203 248_	Pt: Lots 21, 22, 23, 24, all Blk 3, W.H.Jacob's Sub. City of Baraboo.
-	HIRST, Etal Trustees HIGGS, Etal	Etal, Donald Dorothy Baird		The Baraboo National Bank Loren K. Brown, etux	Mortage	1968		1 1	346.	Lots 6, 7 & 8, Blk 9, Case's Sub. City of Baraboo Assign. Apt 4 Bldg. I Bluffview Courts form.assigned By Ervin Hodges & Genevieve Hodges to assignors.
	HIDDESSEN, Est. by		Otto	Lester Hicks, etux		1969	l i	11:00 AM	348	E's of Lot 1, E's of Lot 2, Block 30, Original Plat, Village of Sauk City;
	HIDDESSEN	Frances N.	Robert	Lester A. Hicks, Sr. etux		1969			348	E <sup>1</sup> 2 Lots 1 and 2, Block 30, Original Plat of the Village of Sauk City.
	HIDDESSEN	Jessie	Philip	Lester A. Hicks, Sr. etux	363626 Q.C.Deed	1969	[		348 195	E½ of Lots 1 and 2, Block 30, Original Plat, Village of Sauk City.
	HICKS	Isabel	Lester A. Sr.	Farmers & Citizens Bank	Mortgage	•	17	11:00 AM		E'z of Lot 1, E'z of Lot 2, Block 30, Original Plat, Village of Sauk City.
	HIRST, Estate	Albert		Hazel Hirst	363743 Jdgmt.Sum.Se <b>363900</b>	1969 tyggg	28	11:55 AM	318 312 250	SW4 NE4 Sec. 10, T13" RLE. & Int in Pt: S& SW4 Sec. 10, T13N RLE. Pt: NW4 SE4 Sec. 10 T13N RLE
	HILLMER	•	Sharon L. Roger M.	Baraboo National Bank	Mortgage ·	Feb.	13	4:35 PM	182	Part Lots 5 & 6, Block 16, City Baraboo, for. Adams.
	HIDDESSEN, Estate	. •	Otto	Philip G. Hiddessen, etal Milwaukee	Fin.Jdgmt. 363964	1969 Feb.	113	11:45 AM	ե87	Pt: Lot 5, Sec. 12 T9N R6E.
	HINTERBERGER, Incomp		William G. Mary L.	Marshall & Ilsley_Bank /	363964 Letters of Guardianshi 363992	p-Feb.	-17	-2:45 PM	_ <b>521</b> _ 3µ8	_See_Record
	HILLER	,	LeMoine E.	James Hughes, etux .	364084	1969	1 1	3:55 PM	348	Lot 8, Block 3, Peck's Addition to City of Baraboo
	HIRST HIDDESSEN	Jessie Frances N.	Mary Philip Robert	Harold Hirst, etux  Lester J. Steinbrinck	W.Deed 364315 Q.C.Deed	Feb. 1969 Mar.	27	'_8:30 AM 8:30 AM	624 349	R4E.  Lot 5, Sec. 12, T9N, R6E; (Part of)
	HINTERPERGER, Incompe	-	William G.	•	364379	1969			3/19	Pt' N=4 Sw4 Sec. 21, T13N R6E.
i ii	HILIEBOLD, Estate	Edith		Mathew Hillebold	Gdn's Deed 361420 Cert. Term.	1969 Mar.	26	2:00 PM	349 261	Outlots 40 & 41, Assessor's Plat, Vil. Merrimac.
	HIGGINS	James W. Elizabeth J.	Nancy J.	Baraboo National Bank The State Bank of Lime				3:20 PM	251 17	Iot 16, St. Clare Acres Sub., City of Baraboo; Being Part NW NE & NE W NW Sec. 36-12-6;
	HINEMAN	Deane P.	a wald badhaaqhad an i salada v salada a salada a salada salada da sa salada da sa salada da sa salada da sa s	Ridge	364586 Mortgage 365049	1969 Apr. 1969	6T	_10:10_A	251 [25 350	S12 NW4 Sec. 32, T12N R3E, except 1 sq rod in NE corner
	HINRI <b>C</b> HS	•	Martha <u>Lynette</u>	Elda Schrank	W.Deed 365285	May 1969	8 9	9:15 AM	251	1/2 Int: Lot 4 Blk 12, Orig. Plat, City Reedsburg. Pt Lot 1 Blk 3 Clarks Add-Rdbg. (Being Pt NESE 9-12-4) Part Lot 2 Block 3, Clark's Add-City Reedsburg Etc
	HILLMAN	and the second s	Iynette Wayne F. Ruth E.	The Reedsburg Bank	Mortgage. 365411	1969		2:00 PM	350	The state of the s
mateur road	HIGGINS	,,,,,,,,,,,,,,,,,,,,,,,,,,,,,,,,,,,,,,,	William W.	Don Gill, etux  Lynette L. Hillman	W.Deed 365474 Affidavit	June 1969 June		8:30 AM	350	Part SE' Sec. 23, T13N, R6E; etc  Land in Clark's Addition to City of Baraboo.
	HILLMAN HINRICHS	Evan	Iynette L. Velma	General Telephone Company	Aiiidavit 365485 Right-of-Way	1969	<del>,</del>	8:30 AM	350	Part NE Sec. 9-12-4; Part SW Section 16, Tl2N, R4E;
	HIGLEY		Robert W. Mary Louise	Edward F. Karnafel, etux		1969 June		8:30 AM	350 58 <b>1</b>	Lot 34, First Add. to Hiawatha at the Dells.
	HILLMER	James W∙	Pauline K.	Baraboo National Bank	365929 Mortgage	1969 July	2	2:45 PM	252 367	Lot 7, Block 3, Victory Heights Add-City Baraboo.
	HIGGINS		Patricia_T	The Baraboo National Bank			11	1:50 PM		Lot 9 Blk 2 Moore & Drown's Add to City of Baraboo
	HIGGINS	Agnog M	Patricia T.	The Baraboo National Bank		Aug.	_29	10:50AM		Pt:NW SE Sec. 36, Tl2N R6E
	HIRST	Agnes M. Bernard L.		The Reedsburg Pank	367137 Mortgage 367344	1969	t 21	8:30 AM	253 431 _352	Pt: NE'4 Sec. 10, Tl2N Rue City of Reedsburg. Pt: SwanE4 Sec. 10-13-4; Pt: Sz Sw4 Sec. 10-13-4
	HIRST	Hazel		Roger Oechsel, etal	L. Contract 367408	1969	6	1	619 352	Pt; NW SE Sec. 10-13-4; Pt; NW NE 15-13-4, etc.  1/2 Int. Pt SSW 10-13-4; Pt NWW 15-13-4; Pt NWNE 15-13-4; Pt NEW 15-13-4; ETC
í	HIRST, Estate	Albert	and with principality to all a way, way or a gap assessment	Hazel Hirst	Jdt-Sum.Set. 3671:31	1%9	7	A A RANGE WAS ASSESSED. AS SESSED OF THE PERSON OF THE PER	352	Lot 10 All-Brite View Sub.in Gov Lot 5 Sec.10.
	HLAD, Estate	,	Steve	1 1 1 1 1 1 1 1 1 1 1 1 1 1 1 1 1 1 1 1		1969		9:30 AM	353	
	HINTERBERGER, Inc.By HINTERBERGER, Incomp	To the second se		Helvar, Inc. Paul H. Meyer, etux	367658	1969	t i	8:30 AM 8:30 AM	353	Part NE Sw Sec. 21, T13N, R6E; See Record for Description
J	HILLMAN	The Contraction of the Contract of the Contrac	Lynette L. Wayne F.	Emory L. Olson, etux	368104	1969 Dec	1	8:30 AM		Pt: NE% SE% Sec.9-12-4, etc.
	HINEMAN	Edna Clinton	T ( )	Gen. Telephone Co. of Wis.		1969 Dec	1 1	8:30 AM	353 660	Part SE SE Sec. 31, Tl2N, R3E; Town Ironton.
	HINEMAN	Edna Bradford M		Gen. Telephone Co. of Wis.		1969 Dec.	ונו	8:30 AM	353 663	NW ANE SWANE Wexceptions; Sec. 6-11-3;
	HIGGINS	Gene D.	Mary Louise	The First National Bank & Trust Company of Baraboo	_Mortgage_	1970 Jan. 19 <b>7</b> 0	7	2:25 PM	254 503 354	Pt: E SE SE SW NE NE Sec. 1, TllN R6E. Pt NWSE 21-13-6; Part NWSE Sec. 21-13-6; Part NWSE 21-13-6; Part NWSE 21-13-6;
.	HILLER	erald	LeMoine E.	Verl F. McNutt, etux	ALLEGE TO THE PROPERTY OF	1970 Feb. 1970	5	1:25 PM	390 355	NWSE 21-13-6; Part NWSE 21-13-6;  Part NWAWA Sec. 26; Part SWA NWA Sec. 26,
$\  \cdot \ $	HITCHCOCK, Etal	erald Kathryn Archie,		de W. L. Hitchcock	Q.C.Deed 369457	Mar. 1970		8:30 AM	29 <u>1</u> 1	E <sup>1</sup> NE <sup>1</sup> Sec. 27, All Tl2N, R4E;
	HIRST	Alice	100 mm	David Hirst	W.Deed 369458	Apr. 1970		8:30 AM	343 255	Lot 3 Blk 5 Dwinnell's Add to City of Reedsburg.
47	HIRST	David	tr T	Alice Hirst	Mortgage			8:30 AM	389	Lot 3 Blk 5 Dwinnell's Add to City of Reedsburg.  Pt: NW4 NW4 Sec. 26; Pt: SW4 NW4 Sec. 26; Pt: Ek NE4 Sec. 27-12-4
	HITCHCOCK HIPPLER, Estate	Albert G.	W. L.,	David_Klitzke, etux Agnes Hippler	Land Cont. 369774 Cert. Term.	1970		8:30 AM	355	
	HIRSCH, Ptff.	Dorothy A.		Robert E. Hirsch, Dfdt.	370085	1970 Mav			35 <b>6</b>	Lot 19 Hyer's Add to City of Baraboo.
	150	Flossie		General Telephone Company of Wisconsin	370240 Easement	1970 May	26_	9:25 AM 8:30 AM	_340	Pt: SW SE4 Sec.7, T8N RLE Vil. of Spring Green.
	ніскех	Beth	Walter	Wayne D. Luther, etux	370358	1970 June		8:30 AM	356	Pt: NW4 NW4 SW4 NW4 Sec. 20, Tl3N, R5E, Town of Deliona.
	11.LVN.C.L	peru	waiter	wayne D. Luther, etux	v.o.need	2 RTIG		U: JU AM	403	TO: NW4 NW4 DW4 NW4 Dec. 20, TI3N, RbE, Town of Deliona.

	FAULTLESS RECORD INDEX	RANTOR		OD ANTIES	1. NO. OF INSTRUMENT	DATE O	F RE	CEPTION	1. BOOK	N. G. MILLER CO., MILWAUKER - Y-66787
Date of Reception	SURNAME	GIVEN NAMES A TO K	GIVEN NAMES L TO Z	GRANTEE .	2. KIND OF INSTRUMENT		DAY	HOUR PART	2. PAGE	DESCRIPTION OF LANDS
June 2, 1970	HICKEY	John E.	•	Louis S. Laeseke, etux Loan Associati	W. Deed	1970 June   1 1970	2	8:30 AM	356 509 256	land in Juneau Co.  NWANWA SEC. 3; NEANEA Sec. 4, T13N, RAE. also
June 17, 1970	HIPPLER	Gregory A.	Mary E.	Barabo Federal Savings and	Mortgage	June	17 1	4:15 PA	329	Lot 7 Block 2 Tuttle's Sub. City of Baraboo.  Dellona.
July 13, 1970	HICKEY	Beth	Walter	Wayne D. Luther, etux	Q. C. Dee		13	9:20 A	tt 1	Pt: NM NM SW NM SE Sec. 20, Tl3N, R5E, Town of/ (Being Pt: NE SE Sec. 16-13-6)
· · · · · · · · · · · · · · · · · · ·	HIGGINS		Ruth E. William W.	Ben Dunda, etux	371576 W.Deed	1970 Aug. 2	21	8:30 AM	358 124	Lot 1 Cert. Survey #1 Village of Lake Delton
	HICKEY	John E.		Donald L. Rott, etux	371686_ W. Deed	1970 Aug. 3	31	8:00 AM	<del> </del>	Pt; SW4 NW4 NW4SW4 Sec 18, T12N, R5E.
	HIRST	And the security of the second second	Mary	James F. Gavin, etal	371964 W.Deed	1970 Sept. 1	17 .	8:30 AM		Ez NW1, NW1 NE1 Sec. 10, T13N R4E.
	HILLER	Daniel E.	Sherry	The Baraboo National Bank	372680 Mortgage	1970 Nov.	5	3:30 PM		The West 50 ft. of Lot 10, Block 36, of that part- of the City of Baraboo, formerly known as Adams.
	HIGGINBOTHAM	Harold K.	Ruby J.	_Donavon L. Nachreiner,etu	372682 W. Deed	1970 Nov.	6 8	8:30. AM	359 229	Pt: SE <sup>1</sup> 4 NE <sup>1</sup> 4 Sec. 12, T8N, R3E.
	HILLMER, Ptff.		Pauline	James W. Hillmer, dfdt.	372796 Judgment	1970 Nov. 1	2	3:05 F	359 M 325	Real Estate at 409 Rachael Road, Baraboo, Wis./
	HILDEBRAND	Elizabeth		Dennis P. Madigan, etal	373565 W.Deed	1971 Jan	18	1:15 PM	360_ 180_	Lot 3 except S 54 ft Blk 17 Orig Plat City of Reeds-
	HICKS, Estate	Harley I.		Vera Hicks	374030 Inter. Jdgmt	1971 Mar.	1	8:00 AM	360 529	Interlocutory Judgment, allow Exec. Accit & decreeing Partial Distribution. RTE SWA Sec. 2, TION, RTE
•	HILDEBRAND, Etal		Vera L. Robert J.	Otto V. Pawlisch, etux	374794 Q.C.Deed	1971	ŀ	2:50 PM	361	Pt: SE NW Sec. 32, T13N R3E
	HILDEBRAND, Etal		Vera L. Robert J.	Armond H. Hamburg, etux	374795 W.Deed	1971	- }	2:50 PM	361	Land in Sec. 32, T13N R3E - see record.
	HILDRBRAND	Elizabeth		F. Tracy Schonrock, etux	374931 Q.C.Deed_	1971 May 6		10:15 A		Reedsburg. S 54' of Lot 3, Block 17, Original Plat, City of/
	HIRST	Helen Harold	*	General Telephone Company of Wisconsin	374979 Easement	1971 May 7		8:30 AM	361	to make the control of the control o
	Ò		.,		375222	1971			361	Pt: MM-SM Sec. 10, T13N, RAE, Town of Winfield.
	HIRZEL	Alfred	Mary	Michael A. Gerike, etux The First National Bank	375422	1971		2:15 PM	261	Pt: NW4 SE4Sec.5, T12N R6E Town of Delton.
A PROPERTY OF THE PROPERTY OF	HIGGINS	Gene D.	n. sprin or consumer to the springer	& Trust Company of Barabo	375637	L <b>971</b>		3:40 PI	362_	Pt: SW4 NE4 Sec. 1-11-6 NW4 SW4 Sec. 29 & NE4 SE4 Sec. 30, all T12N R4E
and the second s	HINRICHS, Estate	Albert		Emma Hinrichs	Final Jdgmt 375828	1971		11:15 AM	362	
د او مدار دارد در در در در در در در در در در در در د	HICKEY	John		Donald L. Blachly, etux.	375996	1971		8:30 AM	362	Pt: Sw Nwa Sec. 18, Tl2N R5E Pt: Lot 2; Pt: Lot 3, all Blk. 39, Original Plat
	HICKS	George	Lorraine	Kenneth Perkins, etux	W. Deed 376155 Ord <b>er</b> Assign	July 1971	6	1:20 PM	613	Village of Sauk City.  Lot 10 All-Brite View Sub. in Gov. Lot 5, Sec. 10,
· ·	HLAD, Estate	Judith A.			Ord <b>er Assign</b> 376183 W. Deed	1971		i	363	& SW4 SE4 Sec. 3, TlON, R7E, Town of Merrimac.
·	HICKEX	John		Donald L. Rott, etux	76639	July 1		8:30 AM	_ 262	Pt: Swanwa & Nwa Swa Sec. 18, T12N, R5E.
<u> </u>	HICKCOX		Mrs. Myra	Oscar Hackl, etal The Reedsburg Bank	Satn. 376680	Aug.   1971		1:45 PM	262_	Volume 208 of Mortgages on page 631
	HINEMAN	Judith A.	Richard J. Sheila O.	Lime Ridge Branch Baraboo Federal Savings	Mortgage 377012	1971	- 1	1:15 PM	262	Pt: Wa NE Sec. 4, Tiln R3E.
	HILT			and Loan Association State of Wisconsin-Departme	nt 377013	1971		3:45 PM	262	Lot 1, Blk. 1, Brown's Add. City of Baraboo.
	HILT		Richard C.	of Veterans Affairs. General Telephone Company	Mortgage. 378142	Aug. 2		3:45 PM	365	Lot 1, Blk. 1 Brown's Add. City of Baraboo.  Town of Dellona.
too and the species should be been secured to a proper	HICKEY	Gretchen	Walter M.	of Wisconsin GeneralTelephone Company	Easement 378143	1971		.8:30 AM	]365	Pt:E'NE4 Sec.19;Pt:SW4 NW4 Sec.20 allTl3N R5E/
-	HINRICHS	Edward H.		of Wisconsin	2378305	1971			365	Pt: NEW SEW Sec.17,T13N R5E town of Dellona W.50 feet of Lot 10, Block 36, City of Baraboo
	HILLER	Daniel E. John	Sherry	Harold A. Hein, etux .  Fred N. Oreel, etux	W. Deed -378662	1971	1	2:10 PM	365	form. Adams.
		:	William E.		W.Deed 378778	1971		8:30 AM	26և	Pt: Swanwa Sec. 18, Tl2N R5E
	HIGGINS			The Baraboo National Bank State of Wisconsin, Depart ment of Veterans Affairs	1 700477	1972	"	L2:05 PM	266	Lot 9 Blk 2 Moore & Drown's Add City of Baraboo
The state of the s	-		" · · · · · · · · · · · · · · · · · · ·		380548	1972	- "	2:30 PM	266	Lot 1 Blk 1, Brown's Add City of Baraboo
		Aleetha D.		Bank of Prairie du Sac	380832	1972		3:50 PM	266	Pt: SE4 NW4 Sec.1, T9N R6E Village of Prairie du Sac.
	HIRSCHINGER		Lou Ann Ruth L.	The Baraboo National Bank	Mortgage 380952	1972	Ì	2:10 P	368	Lot 2, Blk. 1, Wallace's Add. City of Baraboo.
	HILLEBOLD		Matthew 1	Justin W. Strock, etux The First National Bank	381171_	1972		8:40 AM	306 267	Outlots 40 & 41 Assessors Plat Village of Merrimac/
	HIGGINS	Gene D.		& Trust Company of Baraboo	Mortgage 381222	May 10	.0 2	2:50 PM	109 368	Pt: SWANE Sec. 1-11-6 Lot 17 & St Lot 16 Ritz Corners Sub in SWA NE
,	HILLER	Daniel E.	Sherry	Kenneth N. Wilder, etux	- W.Deed 381354		L2	2:05 PM		& Nw4 NE4 Sec. 34, T12N R6E
	HINRICHS	Emma		Harley Judd, etux	Land Cont. 381679		18	8:30 AM	585 369	NW4 SW4 Sec. 29, & NE4 SE4 Sec. 30, all Tlan Rue
- 	HICKS	*	Vera.	Vaughn S. Conway, etal Baraboo Federal Savings	W. Deed 382294	June 1	2 ]	1:45 P	67	Pt: NE Sec. 2, TlON, R7E, Vil. Merrimac.
	HILLER	Daniel E.	Sherry M.	and Loan Association State of Wisconsin.	Mortgage 382295	June 2	29 1	O:PO VW	272 268	Pt: SENWS & NESSW Sec.28, TI2N R6E
· · · · · · · · · · · · · · · · · · ·	HILLER	Daniel.E., .	Sherry M	Department of Veterans - Affa	irs Mtg.	June	29	10:4dam		Pt: SE4NW4 & NE4 SW4 Sec. 28, Tl2N R6E
,	HINRICHS	Edward H.		Gretchen Hinrichs	Pr. Attorney	July 1972	Ī	8:30 A	369	Power of Attorney - See Record. Pt: NE SE 4; SW SE 4; Pt: NW SE 4 Sec. 17; SSW 4
	HINRICHS, by Atty in	Edward H.		Donald O. Brooks, etal	L.contract 382646	July 1972	17	8:30 AM	369 677 369	SW4 Sec. 16, all Ti3N, R5E.  Pt: NE SE4; SW4SE4; Rt: NW4SE4 Sec. 17; S4SW4
	HINRICHS, etal	Gretchen	ranan ( e an ) e . ae ae . e . a manana	Donald O. Brooks, etal Rock Springs & Loganville	L.Contract	July		8:30 AM	677	SW <sup>1</sup> 4 Sec. 16, T13N, R5E.
	HICKEY, ETAL		Walter	Consolidated Co-op	W. Deed 382976	July 2 1972	25	8:00 AM	370370	Pt: NW Sec. 33, Tl2N, R5E.
	HIGGINS	Dorothy		Loys_Higgins	Pr.Atty		_1 8	3:30_ AM		Power of Attorney - See Record.  W1 Lots 7, 8, 9, Block 4, Hill's Addition to the
	HIGGINS, by Atty.	Dorothy A		James O. Neider, etux	W. Deed		L8	30 AM		Village of Spring Green.
•	l								][	Construction of the second sec

	FAULTLESS_RECORD_INDEX										H_C_MILLER.CO., MILWAUKEE_Y-88757
		RANTOR GIVEN NAMES A TO K	GIVEN NAMES L TO Z	GRANTEE	1. NO. OF INSTRUMENT 2. KIND OF INSTRUMENT	+	1	ECEPTION HOUR	N PART DF DAY	1. BOOK 2. PAGE	DESCRIPTION OF LANDS
	HINSBERGER, Etal	•	Mary A.	Monona Grove State Bank		1972 Aug.	] 1	8:30	АМ		Lot 485 Summit Add. Branigar's Dutch Hollow Lake Sub.
	HILLIARD, Estate		Stan	Everett Leslie Hilliard, et	383078_ al Cert.Ter			8:30	AM	370 214	W SE 4; SW SW 4; N SW & NW 4 Sec. 23, T13N, R5E.
				The First National Bank &	383165	1972				- 269	
	HIGGINS, Etal	Gene D.		Trust Company of Baraboo	Mortgage383508	Aug. 1972		8:30	AM	216 370	Lot 5 Blk 20 City of Baraboo formerly Adams. Undivided 1/5 in in land in SE4 Sec.9, Tl2N RhE
	HINRICHS, Etal		Olga Lehman	Alvin W.Lehman	W.Deed	Aug.	22	2:25	PM	537	- see record
	HILGENDORF		Lorraine J.	Baraboo Federal Savings and Loan Association	383511— Mortgage	197	22	3:20	· PM	269 493	Pt: SEASWA Sec. 36, Tl2N, R6E, City of Baraboo.
	HINTERBERGER, Estate	Esther		Margaret Mary Brooks, etal	383967	1972				371	All Frac. Lot 1, Sec. 9, Ti3N, R6E; NW2 Frac. Lot 2
	niniendenden, es cace	by irustees	Mary L.	margaret mary brooks, etal	383976	1972	1	0.30	API	270	Sec. 9, Tl3N, R6E; Pt: Frac. Lot 3 Sec. 4, Tl3N, R6E, etc.
	HILLER, Etal		L. E. Hiller	The Baraboo National Bank	Mortgage			10:05	AM	.169	Lot 3 Blk 2 Crawford's Add City of Baraboo
	HILLMER		Pauline K.	Robert L.Chamberlain, etux	384135 W.Deed	1972 Sept		10:05	AM	371 196	Lot 7 Blk 3 Victory Heights Add City of Barabee
	HICKCOX, Estate by Pe	r Ren	Myra	LaVerne J. Stoddard, etux	384820 Q.C. Deed	1972		0.15	ΛM	371 644 т	1/3 Lots 1, 2, 3, Blk 13 Vil Spring Green
•		Anna M.		Branigar Lake Properties	384983	1972				271	
	HICKSON	Frank T. By Trust		of Wisconsin, Inc.	Mortgage385091	Oct. 1972	20 1	1:05	AM	211 271	Lot 464 Summit Add Branigar's Dutch Hollow Lake Sub.
	HINTERBERGER TRUST ES			Riverview Boat Line	Satn.	Oct.	30	8:30	AM	331	Volume 243 of Mortgages on page 532.
	HIPPLER	Gregory A.	Mary E.	Dale E. Ramsey, etux	385097		30	8:55	АМ	372 81 _	Lot 7 Blk 2 Tuttle's Sub. City of Baraboo.
		- 12 - 2 - 2 - 2 - 2 - 2 - 2 - 2 - 2 - 2	Walter	Farmers & Merchants Ban	W.Deed 385144_	1972	3			271	A MARKON A MARKAN WATER AND ADDRESS OF THE CONTRACT OF THE CON
-	HICKEY, Etal		Sarah E.		385587_	1972		L1:20	. 7.1	377 272	Pt: NW2NW2 Sec. 10, T12N, RLE. N2 Lots 7 & 8 Blk 3 Wallace's Add City of Baraboo
	HIRSCHINGER		Robert C.	The Baraboo National Bank	Mortgage	Nov.	17	11:50	AN C	14	Pt: Lots 7c& Pt: Lot 8 Blk 36 City of Baraboo, form. Adams. etc.
	HILLMER		Roger M.	The Baraboo National Bark	385615 Mortgage	1972 Nov.		3:50	PM	34	Pt: Lot 3 Ft: Lot 2, Block 4, City of Baraboo, Original Plat & Pt: Lot 1 Blk. 4 City Baraboo Orig. Plat.
		Ethel M. Everett Lesli	<b>A</b> .	Ralph B. Krainik, etal	386354—	1972	28	11:25	, J	373	N NW4; SW4 NW4, W4SW4; NE4 SW4 Sec.23 Tl3N R5E.
						1973				373	
	HIPPIER	Agnes		Gregory A. Hippler, etux Baraboo Federal Savings	W. Deed 386864_	Jan. 1973		4:05	PM	557 273	Lot 41 Warren Park an Add. to City of Baraboo.
	HIPPLER	Gregory A	Mary E.	and Loan Association	Mortgage	Jan.	26	4:05	PM	226	Lot 41 Warren Park an Add. to City of Baraboo.
	HIRZEL, Estate	Alfred		Mary Hirzel	387136 Cert.Term	1973 Feb.		1:40	PM	374 79	Nasta Sec. 4; Naseta Swaseta Sec. 5 Tl2N, R6E w/except.
	HIGGINS	Gene D.		The First National Bank & Trust Company of Baraboo	387175_	1973		10:05		273	Pt: Ez SEZW Fractional NEZ Sec. 1, TllN, R6E
		Ethel M.			Mortgage 387266_		3			374	The second secon
-	HILLIARD	Everett Leslie		Chester E. Bible The First National Bank &	LandContract	t Feb.		1:20	PM	183 273	SEANNA & SASEA Sec. 23, T13N, R5E.
Ì	HIGGINS, Etal	Gene D.		Trust ompany of Baraboo	Mortgage	Mar	5	11:45	AM	619	Lot 5, Block 20, City Baraboo, form. Adams.
	HIGBY	Aleetha P.	Myron L.	Farmers & Citizens Bank	387517 Mortgage	1973 Mar.		10:20	AM	674	Lot 6, Klotz Subdivision Village of Prairie du Sac
	HIRZEL		Mary	Ruth E. Gerike	387724_ W. Deed	1973 Mar	20	3:05	PMG	374	Nasa Sec. 4; Nase4, Swase4 Sec. 5, Tl2N, R6E w/except.
9 7 15	<i>_</i>	• • • • • • • • • • • • • • • • • • • •	Vera L.		388064	1973				374	
	HILDEBRAND, Etal		Robert J.	Larry L. Dyar; etux	W. Deed 388087	1973	1	10:45	AM		W14 Sec. 32; Pt: SW4SE4 Sec. 29, T13N, RLE         N45SW4; SW4SW4 Sec. 28; Pt: SE45W4/NW4W4 Sec. 33
***	HILLMAN	<del>-</del>	Sylvia	William H. Shepard, etux	L.Contract	Apr.	12	8:30	AM		Tlun, R7E, etc. Sec. 28;
,	HILLMER		Sharon L. Roger M.	The Baraboo National Bank	388206 Cons.Mtg.	1973 Apr.	17	11:45	AM	274 502	Pt: Ez Wz SE4 NE4 Sec.36, Tl2N, R6E, City of Baraboo
	HITCHCOCK		Nellie Willard	Wallace J. Hastings, etux	388211 W. Deed	1973	} `	1:30		375	City of Reedsburg. E 11 ft. W52.75 ft. Lot 1, Bl. 1, Clark's lst Add.
			Lynette L.		388225	197	<b>∄</b>			274	Pt: Lot 2, Blk. 3 & Pt: Lot 1, Blk. 3 Clark's Add.
-	HILLMAN		, Wayne. F.	_Emory L. Olson, etux	Mortgage 388738	1973	d l	8:30		275	City Reedsburg being Pt2 NE4SE4 Sec. 9-12-4, etc.
	HIEMSTRA, ETAL	Hazel C.		Bank of Madison	Mortgage	May 1973	74	10:3	A_C	275 1 140 275	Pt: Swanna Sec. 5, Tl3N, R3E Sanana Surana S
Ì	HICKEY.	John		The Reedsburg Bank	Mortgage	May	17	8:30	AM	197	Maswaw/excep.;pt.wasawa;allsec.18,Tl2N,R5E,etc.
1	by Trustees HILBERT, Trust Est./		٠.	Carl Wollin, etux	389312 Trustee Deed		7.	8.30		376 47	Pt. Lot 3, Lot 4, Block 19, Orig. Plat of the
		,, <b>-</b> - , ,	Lucinda G.		2801,72			_	- 1		Lot 12, Block 2, Litchfield Add. City Baraboo.
, (f.	HILKE		Paul E.	The Baraboo National Bank	Mortgage 389885 W. Deed	197	3	9:50		376	
	HICKEY	John		Edward A. Hinz, etux		July	10	9:45	AM	434	Pt: $SW_{\frac{1}{4}}^{\frac{1}{4}}NW_{\frac{1}{4}}^{\frac{1}{4}}$ Sec. 18, Tl2N, R5E
	HINSBERGER, etal		Mary E.	Monona Grove State Bank	390022 Mortgage		17	8:30		404	Lot 485, Summit Add., Branigar's Dutch Hollow Lake Sub.
pro	UTNIDITATIO TO LA L	Parasa II		Contains Hims -1-	_3 <del>9</del> 0106	1973	\$			376	$E_{2}^{1}SW_{+}^{1}Sec. 16, T13N, R5E. Pt: NE_{+}^{1}SE_{+}^{1}; SW_{+}^{1}SE_{+}^{1}; \& Pt: NW_{+}^{1}SE_{+}^{1}Sec. 17, S_{2}^{1}SW_{+}^{1}SW_{+}^{1}Sec. 16, T13N, R5E.$
	HINRICHS, Estate	Edward H.			Ord.Sum.Set. 390203	1973			- 1	654 376	We NET Sec. 31, Tl2N, R3E w/except.; NWT NET & NET NET Sec. See record.
i	HINEMAN, Estate	Bradford	• • • • •	Edna Hineman	Fin.Jdgmt.	July 1973		3:00	PM·	721	Swa NEa Sec.6, Tiln, R3E; Pt: Swa NEa Sec.6, Tiln, R3E letc. See record.
	HICKEY	John F+bol M		Donald L. Rott, etux	W. Deed	July	26	8:30	AM	376 726	$SW_{\overline{4}}^{1}NW_{\overline{4}}^{1}$ Sec. 18, Tl2N, R5E Part.
	HILLIARD	Ethel M. Everett Le	slie	Ralph B. Krainik, etal	390281 W. Deed		30	2:25	PM	37.7. 47	$NE_{\Psi}^{1}SW_{\Psi}^{1}$ Sec. 23, T13N, R5E.
	ITGGINS	Joyce Chester	-	The Reedsburg Bank	390430 Mortgage	197 - Aug	3	10:00		276	Lot 2 Certified Survey Vol. 1, Page. 158.
	•	Esther I.	×	_	391430	1973				277	
	HJORT	Fred N <sub>p</sub> Mary L <sub>p</sub>		Farmers State Bank, R.S.	Mortgage 391460	1973		9:00		277	Pt. lets 364, Blk.4, W.H.Jacob's Sub., City Baraboo.
2	HILLER, etal	LeMoine E.		The Baraboo National Bank	Mortgage		20	3:40	PM	<b>713</b> 379	E 1/3, Outlot 3, Vill. Litchfield, now City Baraboo.
	HICKEY	. John	to produce the second	John Hickey	Utility Cov.	Nov.	16	11:40	AA:	189	Pt: $NW_{\overline{4}}^{1}NW_{\overline{4}}^{1}$ & $SW_{\overline{4}}^{1}NW_{\overline{4}}^{1}$ Sec. 18, Tl2N, R5E, Tn. Excelsion.
<u> </u>	HICKEY, Etal	John		John Hickey, etal	392581 Restr.Cov.	Nov.	16	11:40	AM	191	Declaration of Restrictions on Burnamwood Est. Sub. in Town Excelsion - Plat Vol. 13 Page 8
	HINKEL, Estate	Floyd	No. of the second secon		392702 Ord.Sum.Set	1973				379	$W_{\frac{1}{2}}SW_{\frac{1}{4}}^{\frac{1}{2}}$ Sec. 26, T13N, R5E.
72		Ethel M.			392966 W. Deed	1973			434,1	379 1 483	
	HILLIARD	Everett Lesli	.e	Ralph B. Krainik, etal	393069	197	₿┈╽	2:55	ΗV	379	
	HIGBY	The second secon	Myron L.	James Henkel, etux	Land Contr	Dec.	19	8:30	AM	558	Land in Sec. 28, TlON, R3E-See Record.

G	RANTOR		GRANTEE	1. NO. OF INSTRUMENT	DATE C	OF RE			1. BOOK	DESCRIPTION OF LANDS
SURNAME	GIVEN NAMES A TO K	GIVEN NAMES L TO Z	GRANTEE	2. KIND OF INSTRUMENT	MONTH	DAY	HOUR	PART OF DAY	2. PAGE	DESCRIPTION OF LANDS
HINRICHS	Emma.		Harley Judd, etux	393193 W.Deed	1973 Dec.	28	4:20	PM	-379 734	NWASWA, Sec. 29, NEASEL, Sec. 30, T12N, RLE.
HIGGINS	Joyce Chester		The Reedsburg Bank	393471 Mortgage	1974 Jan.		9:30		734 279 664	Lot 2 Certified Survey Vol. 1, Page 158-etc.
HIRSCHINGER	Adele E.		Jerald H. Schultz, etux	393555 W. Deed	1974 Jan		3:05		380 266	Lot 11 Block 13, City Baraboo, form. Adams; Pt: Lot 10 Blk 13, City Baraboo form. Adams.
HILLMER		Sharon L Roger M.	The Baraboo National Ban	393644 Cons.R.E.	1974 Feb.	4	1:18	PM	280 47	Pt: $E_2^1W_2^1SE_4^1NE_4^1$ Sec. 36, T12N, R6E City Baraboo
HLAD		Ray	Jacob LaFranzo, etal	W. Deed	1974 Feb. 2			i I	380	Lot 28, First Add. to All-Brite View Sub. in Go Lot 5 Sec. 10, & SWLSEL Sec. 3, TION, R7E
HI PENBECKER	Beverly Dennis		St. Peter's Lutheran Congregation	394178 Cons.R.E. Sec.Agmt.	1974				280	
	Dennis	Myron L.	Mark A. Richards, etal	394260	Mar. 1974 Mar. 2	יו	8:30 8:30		395 381 67	Lot 3 Blk 11 Clark's Second Add. City Reedsburg. Pt: $SE_{\overline{\mu}}^{1}$ Sec. 21; $E_{\overline{2}}^{1}E_{\overline{2}}^{1}SW_{\overline{\mu}}^{1}$ Sec. 21; Pt: $SW_{\overline{\mu}}^{1}NE_{\overline{\mu}}^{1}$ Sec. 22; Pt: $W_{\overline{2}}^{1}NE_{\overline{\mu}}^{1}$ & $E_{\overline{2}}^{1}E_{\overline{2}}^{1}NW_{\overline{\mu}}^{1}$ Sec. 28-1
HIGBY	Annahuditantikan katalan katalan katalan katalan katalan katalan katalan katalan katalan katalan katalan katal			394262 L.Contract	1974		_8:30		381	
HIGBY	Carolyn D.	Myron L.	Mark A. Richards, etal	394406	1974	- 1	*	l i	280	$W_{2}^{\perp}E_{2}^{\perp}SW_{4}^{\perp}$ Sec. 21, TiON, R3E, Tn, Bear Creek Pt: $SW_{4}^{\perp}NW_{4}^{\perp}$ Sec. 27, Ti3N, R6E Town of Delton. $E_{2}^{\perp}SW_{4}^{\perp}$ Sec. 24 & $N_{2}^{\perp}NW_{4}^{\perp}$ Sec. 25, Ti3N, R5E.
HITCHCOCK	David W.  Jack L.	Marcia L.	The Baraboo National Bank Farmers & Citizens Bank	Mortgage 394457 Cons.R.E. Sec. Agmt.	1974		4:05		280	Pt: $NW_{L}^{1}SW_{L}^{1}$ Sec. 11, T9N, R6E
•		marcia ii.	Paul Montgomery, Jr.,etu	395218	1974		8:30		382	Pt: Sanwanwi; SwanEunwi; WasEunwi pt; Swa Frac.
HICKEY	John E.	ore and management animal materials and management and management of the control		395563	May 1974				382	NW <sup>1</sup> <sub>4</sub> Sec. 18-12-5
HINEMAN	Edna	- moone moone o localidadishishishishishishishishishishi darapahisasa sa	Leslie W. Willis, etux Baraboo Federal Savings	W.Deed 395667	May 28	81	L0:10	AM	4 <b>06</b> 281	Pt. Lot 64, Assessor's Plat, Vil. Lime Ridge.
HIGH	Edith M.	Robert P.	and Loan Association	_Mortgage 396002	May 1971	31   3	12:40	PM	725 383	Pt: NE <sup>1</sup> Sec. 13, Tl2N, R6E
HIGBY	estantinahantinatinantinatinatinatinatinatinatinat	Myron L.	James_Henkel, etux	W. Deed 396078	June 1		8:30	AM		Pt: Land in Sec. 28, TION, R3E-See Record.
HINEMAN		Mary	Michael J. Hineman, etux		June 2	21	10:00	AM	136 282	Lot 6, Blk 13 Mott's First Add. City Reedsburg
HINEMAN	Diane K.	Michael_J	The Reedsburg Bank	Mortgage 396107	June 1974	21	10:0	O_A		Lot 6 Blk 13 Mott's First_Add. City Reedsburg
HIGH	Edith	Robert P.	Truman R. Klipstein, et	ux W. Deed	June	24	1:15	PM	164 282	Pt: SE <sup>1</sup> / <sub>4</sub> NE <sup>1</sup> / <sub>4</sub> Sec. 13, Tl2N, R6E
HILDEBRANDT	John P.	Suzanne	Miles Homes, Inc. of Wis.	396187 Mortgage	1974 June 2	27_	8:30	AM_	384_	Pt. E-25W-4, Sec. 9-12-6.
HIRST	Donald_E	Margaret J	United States of America Farmers Home Administrat		1974 July 1	ا ۔ 6	11:35	_AM	282 665_	Pt: NE <sup>1</sup> <sub>4</sub> SE <sup>1</sup> <sub>4</sub> Sec. 17, Tl2N, R6E
HIRSCH	Dorothy A.		Robert E. Hirsch, etux	396594 Satn.	1974 July :					Volume 187 of Mortgages on page 193. Volume 25h of Mortgages on page 169.
HIRSCH	Dorothy A.	- 1 or resolutions - special particles are resolution - 2 t 2 or 2 or one page pages	Norma L. Hinz	396595 W.Deed	1974 July	18_	1:30	PM.		Lot 19, Hyer's Add., City of Baraboo.
_HIRSCHINGER	e se i ded skrikkrikklikk i se modelmondeskildebordklikkrikkrikk som han de skrikk	Sarah E. Robert C.	Baraboo Federal Savings and Loan Association	396832 Mortgage		31	3:50	PM	283 161	E1 Lot 4 Blk 40 City Baraboo form. Adams
HIGGINS	John E.	1	Phillip C. Gilbank, etux	396895 W.Deed	1974 Aug.	2	2:45		383	Pt.lots 7 & 8, Blk. 3, W.H.Jacob's Sub., City Ba
HIRSCH	AUGUSTA MINO PORTO MARIANTE MA	Robert E.	Beldona L. Hirsch	396972 Pr.Atty.	1974 Aug.	<b> </b>	2:20		384 13	Power of Attorney - See Record.
HIRSCHINGER		Sarah E.	The Baraboo National Bank	396971 Mortgage	1974	7	1:55	PM	283 264	Note 1 & 8 Blk 3 Wallace's Add. City Baraboo.
HICKS	George R.		United States of America Farmers Home Administration	397068	1974 Aug.				283	Lot 28, Har-Low Acres, Town of Prairie du Sac.
HIGBY	Aleetha P.		Farmers & Citizens Bank	397230 Mortgage	1974 Aug. 2				283	
HINSBERGER, Etal	Areeona_i •/		Vernone Electric Cooperation	397245	1974	- 1	9:45	1 1	384	Pt: NE TO SEC. 24, TI3N, ROE Lot 485 Summit Sub. Dutch Hollow Lake
HIGBY	Researce enteriors or strokke up an decreated white research and appear consistence or	Myron L.	G.	397349 Land Contr.	1974	-	3:15	54	384	Pt: SE <sup>1</sup> / <sub>4</sub> SE <sup>1</sup> / <sub>4</sub> Sec. 36, T13N, R6E
in white statement the stop-looper sym materials to provide the statement of the statement	NAMES AND ASSOCIATED ASSOCIATED AND ASSOCIATED AND ASSOCIATED ASSOCIATED AND ASSOCIATED	Sharon L.	Evan H. Burmester, etus	397862	1974 Sept				384	Pt: ElwisElune Sec. 36, Tien, R6E, City Baraboo
HILLMER	Beverly J.	Roger M.	The First National Bank &	397953	197#	.			284	Administration in the contraction of the contractio
HIGGINS	Gene D.	MINISTERNATION CONTRACTOR MANAGEMENT OF THE PROPERTY OF THE PR	Trust Company of Baraboo Baraboo Federal Savings	Mortgage 398035	1974			PM	284	Pt: SW <sup>1</sup> <sub>4</sub> NE <sup>1</sup> <sub>4</sub> Sec. 1-11-6
HIGH	Edith M,	Robert P.	_and_Loan_Association	Mortgage 399837	0ct.				286	Pt: NE <sup>1</sup> Sec. 13, T12N, R6E
HINSBERGER, Etal		Mary E.	Monona Grove State Bank	Mortgage 400079	1975		_8:30		178 286	Lot 485 Summit Add. Branigar's Dutch Hollow Lake Shwhnwh; Swhnen; Wiselnwh; Elsehnwh; Swhrac.Nwh; & Pt: NwhSwh /Sec. 18, Tl2N, R5E, etc.
HICKEY	John		The Reedsburg Bank	Mortgage 400604	1975		8:30	1 "	387	Lot 9 Burnamwood Estates located in SW#NW#
HICKEY	John E.		Clarence R. Grover, etux United States of America	W. Deed 72880	Apr. 1975	16	8:30	AM	608	Sec. 18, Tl2N, R5E, Tn. Excelsior
HILLCOAT	James M.	Ruth_E	Farmers Home Administrati	n Fin. St.	Apr. 1975	25	9:55	MA	FILED 287	Crops- Frac. $S_2^1 NE_4^1$ Sec. 3 Tl2N, R7E
HIGGINS	. W distant that they give an employer a tot was assumed, and accommodate contractions and a	Patricia T	The Baraboo National Ban		May 1975	1	1:45	PM	168 388	Pt: $NW_{4}^{1}SE_{4}^{1}$ Sec. 36, T12N, R6E
HICKEY		Walter M.	Mrs. Helen H. Dean	W.C.Deed	May	13 8	8:30	AM	165	Lot 4 Blk 6 Orig. Plat City Reedsburg
HIRSCHINGER, Estate	a allen men av a sammer om vandage det det generalendere den sentre	Philip C.	Ethel Mae Hirschinger	Appl 031 ran. Jt. Prop. 401572	1975 May 1975	13	9:15_	AM	388 168 388	Volume 248 P.44
IPKE	Jack L.	Marcia L.	Gerald F. Harris, etux	W. Deed 401642	June 1	.6	10:00	MA	564 288	Pt: NW <sup>1</sup> <sub>4</sub> SW <sup>1</sup> <sub>4</sub> Sec. 11, T9N, R6E
HILGENDORF		Lorraine J	The Baraboo National Ban		June	18	3;00	PM	4	Pt: $SE_{4}^{1}SW_{4}^{1}$ Sec. 36, Tl2N, R6E
HILKE			Baraboo Federal Savings and Loan Association	Mortgage	July	2	1:15	PM		Lot 10 Blk. 4 Peck's Add. City Baraboo
HILKE	y may nay ye	Lucinda G. Paul E.	Terence M. Wise, etux	402335 W. Deed	1975 Aug.	1, 8	8:26	AM.	389 473	Lot 12 Blk 2 Litchfield Add. City Baraboo
HIEMSTRA, etal	Hazel C.	· · · · · · · · · · · · · · · · · · ·	Ione E. Bauer	402739 Q.C.Deed	1975 Aug. 2	26	8:30	AM		Pt Sub-Nub Sec 5-12-3
HICKEY	John		Leo A. Schutz, etux	402754 W. Deed	1975 Aug.				390	Lot 8 of Burnamwood Estates in SW <sup>1</sup> <sub>4</sub> NW <sup>1</sup> <sub>4</sub> Sec. 18, T12N, R5E, Tn. Excelsior
HILLER , Etal		Mary L. L.E.	The Baraboo National Bank	403560	1975 Oct.			1	289	
and a commence of the commence	Ethel M.			404077	1975	7	. ر⊤:•ر	PM	391	N-2NW- Sec. 23, T13N, R5E



8-D FAULTLESS RECORD IND GRANTOR DATE OF RECEPTION DESCRIPTION OF LANDS GRANTEE GIVEN NAMES A TO K KIND OF INSTRUMEN PART OF DAY GIVEN NAMES L TO Z HOUR . PAGE SURNAME Pt:  $SW_{4}^{1}NE_{4}^{1}$  Sec. 9-12-4 and Pt: Lots 15 & 22 404519 1975 The Reedsburg Bank Melbourne Mott's Second Add. City Reedsburg HIRST Grace .R.E.Sec.Agt.Dec 1 8:30 AM 127 1975 404762 Lot 1 Cert. Surv. 302 in Vol. 2 Cert. Surv. Page 302 Gordon R. Herfort, etux Myron L. 15 1:10 PM 667 HIGBY, Etal W. Deed Dec. in  $SE_{\mu}^{1}NW_{\mu}^{1}$  Sec. 4, Tl2N, R6E, Tn. Delton. 405140 1976 392 HILT Richard C. Sheila Hilt \_6\_10:45 AM 221 Jan. Lot 1, Blk. 1, Brown's Add., City of Baraboo. Q.C.Deed 392 277 100 280 405194 Bldg.Restr. 1976 HIGBY, etal Myron L. John M. Van Deraa, etal \_8\_ 1:55 PM N-NW4 & SE4NW4. Sec. 4-12-6. Jan. Western Federal Savings and Loan Association 405486 1976 27 10:20 Lot 18 Blk 15 Clark's Second Add. City Reedsburg HIGHTOWER Alan Dirk Mortgage Jan. Helen R. 405842 100 1976 Mortgage 8:30 808 The Reedsburg Bank  $W_{2}^{1}SW_{4}^{1}$  Sec. 26, T13N, R5E Feb. 19 AM HINKEL Charles B. 405899 1976 Ethel M. Everett Leslie Chester E. Bible 1:45 89  $SW_{4}^{1}SE_{4}^{1}$  Sec. 23, Tl3N, R5E W. Deed Feb. 24 HILLIARD Ethel M. Everett Leslie 100 896 405900 1976 Chester E. Bible HILLIARD 24 1:45 PM  $SE_{\mu}^{1}NW_{\mu}^{1}$  Sec. 23, T13N, R5E W. Deed Feb. 405983 19|76 Mar. 8:15 Cert.Term. AM 71 E1 Lots 1 & 2 Blk. 30 Orig. Plat Vil. Sauk City Isabel Lester A. Hicks, Sr. HICKS, Estate Sharon L. 1976 406884 Pt: Lot 6 & 5 Blk 16 City Baraboo form. Adams. 102 22 The Baraboo National Bank R.E.Sec.Ag 4:05 410 HILLMER Roger M. . Apr Pt: Lot 3 & 2 Blk 4 City Baraboo Orig. Plat.etc. 407236 L976 May 10 8:30 AM 895 William D. Leo B. Newton, Jr., etux W. Deed HIBNER Eleanor M. Lot 38 Eagle Add. Lake Redstone Sub. General Telephone 1976 407386 Pt: Lot 1 Blk 14 Clarks Second Add. City Reedsburg Mildred G. Company of Wisconsin May 17 HINRICHS Edward, Jr. Esmt. 8:30 AM -167 Pt: Wanwa Sec. 29; Pt: Swanwa Sec. 29; Pt: Eanwa 407653 1976 The Beloit State Bank 3:00 PM Sec. 29; Pt: NELSWL Sec. 29, T12N, R5E, etc. HINKLE Louis E. Mortgage May Pt: Wanw Sec. 29; Pt: Swinw Sec. 29; Eanw Sec. 29; Pt: NE Swin Sec. 29; Pt: NW Sec. 29, Tlan, R5E, etc. THE Beloit State Bank Trustee W. Deed 104 46 1976 June 11 8:30 AM Louis E. HINKLE 408566 104 1976 9 10:00 AM 912 Lot 18 Blk 15 Clark's Second Add. City Reedsburg W. Deed July HIGHTOWER Alan Dirk Shirley Ann Sigafus 408580. 1976 104 State of Wisconsin Depart Beldona L. Robert E. ment of Veterans Affairs State of Wisconsin Depar Mortgage 408581 936 104 Lot 5 Blk 5 City Baraboo form. Adams HIRSCH July 9. 2:54 PM 1976 Assigns Volume 363 of Deeds on page 689-90 ssign.L.C. July 9 PM 938 ment of Veterans Affairs 2:54 Beldona L. Robert E. HIRSCH 105 Amendment to general plan of development and declaration 408662 Jaclyn A. 1976 Amend.,etc 99 105 AM of protective covenants of Reedsburg Country Club July 14 8:06 Daniel P. HILLCOAT, Etal Robert G. Miesbauer, etal 1976 108662 Lynette L. Amendment to general plan of development & declaration July 14 8:06 AM 99 Wayne F. Robert G. Miesbauer, etal Amend. Etc of protective covenants of Reedsburg Country Club HILLMAN, Etal 409490 C.R.E.S.Agt 1976 Aug. 106 358 20 8:30 AM Pt: WINEL Sec. 4, Tlln, R3E HINEMAN Judith A. Richard J. The Reedsburg Bank 409501 W.Deed 106 374 1976 Aug. 20 8:30 AM HINRICHS Evan Velma C. Brian L. Hinrichs Pt: NELSEL Sec. 20, Tl2N, R4E, Tn. Reedsburg 409539 1976 106 **HIGBY** Myron L. Perry Titus, etux 437 Pt:  $SE_{4}^{1}SE_{4}^{1}$  Sec. 36, T13N, R6E W. Deed 10:50 AM Aug. 23 409594 106 1976 Lot 10 Blk 29 Orig. Plat Vil. Sauk City 514 Mortgage 25 8:30 AM HICKS Joan L. Farmers & Citizens Bank Aug. Lester A., J 409920 1976 107 Pt:  $SE_{\overline{\mu}}^{1}NW_{\overline{\mu}}^{1}$  &  $NE_{\overline{\mu}}^{1}SW_{\overline{\mu}}^{1}$  Sec. 28, Tl2N, R6E Q.C.Deed Sep. 10 3:35 PM 34 Daniel E. Hiller HILLER Sherry M. Margaret J. 107 583 410329 1976 Sep. 30 4:05 PM Pt: SE4SW4 Sec. 35, Tl2N, R6E, City Baraboo William J. Farmers & Citizens Bank Mortgage HICKLIN 107 Lynette L. 410319 1976 Wayne F. HILLMAN 564 Mortgage Sep. 30 10:05 AM Land in Block 19 Orig. Plat City Reedsburg-See Redord Emory L. Olson, etux 1976 107 410381 657 James Michael McManamy etux W. Deet 5 8:01 AM Lot 6 Klotz Sub. Vil. Prairie du Sac Aleetha P. Oct. HIGBY Myron L. City Baraboo William E. 410448 107 1976 Lot 7 Blk 4 English Sub. Pt: Sec. 35-T12N, R6E/ 734 HIGGINS Patricia T 3:50 PM The Baraboo National Bank Mortgage 410446 Oct. 107 732 William E. 1976 C.R.E.Sec 3:50 PM Lot 9 Blk 2 Moore and Drown's Add. City Baraboo HIGGINS Patricia T The Baraboo National Bank 6 Oct. 107 410441 1976 3:50 PM Pt:  $E_{2}^{1}SW_{1}^{1}$  Sec. 9, Tl2N, R6E 725 John The Baraboo National Bank Oct. 6 HILDEBRANDT Suzanne Mortgage 1976 107 410525 1:30 PM Lot 23 Shady Lake Est. In. Delton E. Hollfelder 11 Myron L. Land Contr. Oct. HIGBY 410722 1976 Lot 3 C.S. #1 loc. NEUSEU, Sec. 16-13-6, Town of Delton. Oct. 21 | 8:30 AM 187 Lots 3-6,9-12,15-18 Blk. 6 Kingsley's Sub. Vill. Iake Delton. HIGGINS, etal William W. Manouchehr Farnoush, etux Q.C.Deed 410756 108 Lots 1 and 2 Shady Lake Est. Sub. in SEiNWi 1976 Sec. 4-12-6, Tn. Delton HIGBY, Etal Geroge D. Bak, etux W. Deed Oct. 22 2:30 PM 230 Myron L. 410876 1976 1/7th int. in Lot 4 Blk 6 Orig. Plat City Reedsburg HICKEY, Est. John Harold Frances M. Hickey etal Fin. Jdgmt. Oct. 28 4:20 PN 404 410877 108 John Harold 976 HICKEY, Trust Est. y Trustees 28 4:20 1/7th int. in Lot 4 Blk 6 Orig. Plat City Reedsburg 407 Tr. Deed Oct Frances M. Hickey 410867 1976 108 Oct. 28 1:00 PM HIGBY, Etal\_\_ W. Deed 392 Lot 5 Shady Lake Est. Sub. in SE4NW4 Sec. 4-12-6 Gordon R. Herfort, etux Myron L. Volume 355 of Deeds on page 455. Pt. ΝΨΨΝΝΨ, Sec. 26; Pt. SWΨΝΝΨ, Sec. 26; Pt. EŽNEΨ, Sec. 27-12-4. 411365 1976 109 224 HITCHCOCK, etal W. L. David Klitzke, etal Agreement Nov. 22 | 8:30 AM 411398 1976 109 Lot 24 Shady Lake Est. Tn. Delton Nov. 23 8:30 AM 274 Myron L. Land Contr. HIGBY Richard Lindstrom, etux Western Federal Savings and 411512 1976 109 HINEMAN Daniel C. Loan Association Nov. 30 10:00 AM 440 Mortgage Pt:  $NW_{4}^{\perp}SE_{4}^{\perp}$  Sec. 9, Tl2N, R4E Lot 22 Yellow Thunder Valley and Pt: Lot 1 Yellow Thunder Valley, Tn. Delton 412054 1976 11 HINRICHS Geraldine F The Baraboo National Bank Owen L Mortgage Dec. 1977 412170 110 8:30 | AM 407 Pt:  $E_2^1 SW_{4}^1$  Sec. 9, T12N, R6E Affiliated Bank of Madison C.R.E.S.Agt. Jan. 3 HILDEBRANDT John Suzanne 110 412191 Helen 1977 IO: OO AN Jan. 438 Lot 10 Blk 2 South Park Add. City Reedsburg W. Deed HINKEL Charles Edward Strubel 412448 110 197 Jan. 18 812 HILLEBOLD, Est. Bernice E. Hillebold Appl.Trans. 1:25 PM Volume 337 of Deeds on page 598 Charles 412447 110 197 W. Deed 18 1:15 . 810 HINRICHS Geraldine Owen Harold J. Gavin, etal Jan. PN Pt:  $SE_{\frac{1}{4}}^{1}$  Sec. 34, Tl2N, R6E, Vil. West Baraboo 412804 1977 Feb 111 W. Deed 8:3¢ 391 HIGBY Myron L. Mark A. Richards, etal WZEZSWZ Sec. 21, TlON, R3E, Tn. Bear Creek-1977 Feb. 412951 111 8:3d 566 16 AM Judith A. Richard J. The Reedsburg Bank Mortgage HINEMAN Pt:  $W_2^1 N E_4^1$  Sec. 4, TllN, R3E 412949 111 Richard J. 197

16 8:30 AM

562

Pt: NWLSEL Sec. 7, T8N, RAE Vil. Spring Green

Feb.

Mortgage

Bank of Spring Green

Nancy J.

HISGEN

LOCATE	NAME BY	REFERENCE	TO	KEYTABLE	IN	FRONT	OF THIS	SECTION

G	RANTOR		_	1. NO. OF INSTRUMENT	DATE OF	REC	EPTION	1. воог	
SURNAME	GIVEN NAMES A TO K	GIVEN NAMES L TO Z	GRANTEE	2. KIND OF INSTRUMENT	MONTH DA	AY H	HOUR PAR		II DESCRIPTION OF LANDS
		Mary L.		413300	1977		1.0 7	112	
ILLER, Etal	and the last set of the set of th	L.E.	Terry M. Keskey	W. Deed 413579	1977		:40 P	112	
HIGBY	Att ) concentration (all the contentration of the c	Myron L.	Perry Titus, etux	W. Deed 413580	Mar. 24			112	
HIGBY	rancommunication com and handligenchoos an announcementarionscentistic	Myron L.	William R. Turner, etux	W.Deed 413609	Mar. 24			1	12 Pt: $NW_{+}^{1}SW_{+}^{1}$ ; Pt: $NW_{+}^{1}$ Sec. 29-12-5; Pt: $E_{2}^{1}NE_{+}^{1}$ Sec.
IINKLE, Trust by Tr	Helen	_Louis_E	Ronald F. Swanson, etux	Land Cont 413965	r. Mar. 1977 Apr. 1	28 8	B: 30 A	M 700	
HINKEL	Charles B.	Patricia	Phillip W. Samuelson, etux	414341	1977			13	3
IGGINS	THE THE RESIDENCE OF LONGISHINGS SPECIFICATION OF THE STREET, THE STREET, THE STREET, THE STREET, THE STREET,	William E.	Myron A. Mickelson, etux Baraboo Federal Savings	415628	Apr. 29			116	I W I A ANNUAL HE HANDERS OF THE BANK OF THE STATE OF THE
ILIMER	James W.	Nichol A.	and Ioan Association Baraboo Federal Savings	Mortgage 415732	1977	l	3:55 P	11	6
ILLER	Daniel E.		and Loan Association	Mortgage 416258	1977		2:25 P	117	6 Pt: $SE_{\overline{4}}^{1}NW_{\overline{4}}^{1}$ & $NE_{\overline{4}}^{1}SW_{\overline{4}}^{1}$ Sec. 28, T12N, R6E Lots 3, 7, 9, 11, 13, 15,16,17,19, 21, 25, 27,2 Shady Lake Est. Tn. Delton
IGBY	Josephine C.	Myron L.	John M. Van Deraa Tomah Savings and	Q.C.Deed 416870	1977		: 30   A	117	
ILLEARY	Henry T.		Loan Association United States of America	Mortgage 416978	Aug. 8	3 11	:12 AM	950 11	8.
INRICHS	Brian L.	Matthew	Farmers Home Administratio			ᄓ	:05_P	118	
ILLEBOLD		Ruth L. (Hein)	Douglas D. Treland, etux	W. Deed 417215		18 9	:15 A	388 M	3 1 1 1 1 1 1 1 1 1 1 1 1 1 1 1 1 1 1 1
rst	Donald E.	Margaret J.	Thorp Finance Corporation	a nonemanness and a company of the contract of	Aug. 22		3:30 _ 4	м 461	Pt: $NE_{4}^{1}SE_{4}^{1}$ Sec. 17, Tl2N, R6E
ICKS	George R.	Margaret J.	Farmers & Citizens Bank	C.R.E.S.Ágt 418045	Sep. 6	5 8	:30 A		
ILLER	Edward C.	Mary Jane	Leon A. Lewis, etux	W.Deed	Sep. 2	1 10	00 AM		Pt. NWTNWT, Sec. 21-13-3 Town of LaValle.
ITCHCOCK		W. L.	David Klitzke, etux	418223 W. Deed		29	8:30 A	120 M 24	
HILKE	MATERIA DE L'ANNE ANNIQUEMENT PIUL FAMILLIPENT. SETTE ET 124 FE 154 FEB METER ANNIQUE FEB PER 155 FE	Lucinda G. Paul E.	Baraboo Federal Savings and Loan Association	419063 Mortgage	1977 Nov. ]	ılı	:27 PM		A A A A A A A A A A A A A A A A A A A
INRICHS	Gretchen	recommendation for the day do retain the blanks are retained that the	Susan M. Hineman, etal	419539 W.Deed	1977 Nov. 2	21 2	2:25 P		$SE_{\overline{4}}^{1}SW_{\overline{4}}$ , Sec. 16-13-5, etc.
INRICHS	Gretchen		Michael E. Bodendein, eta		1977 Nov. 2	21 2	2:25 P	12. M 93	
IINRICHS	Evan	Velma C.	Kenneth Koenecke, etux	419591 Q.C.Deed	1977 Nov. 23	3 8	:30 AM	122 46	Pt. N-SW- Sec. 16-12-4, etc.
TSSEY		Sadie J.	United States of America Farmers Home Administratio		1977   Dec.   9			122	w/exce Lots 1 & 2 Blk. 10 Mott's lst_Add. City_Reeds
HIGGINS	Alice M.	Ralph. A.	United States of America Farmers Home Administration	420305 n Mortgage	1977 Dec. 30	0 1	:40 PN	123 1   158	Lot 6 Blk. 31 City of Baraboo form. Adams.
INRICHS	Evan	Velma C.	Brian L. Hinrichs, etux	420715 Land Con	1978		i	12	
INKLE, Trust by Tru	ustee,Ptff.	Louis E.	Dfdts. Ronald F. Swanson, Jr., et al		1978 Jan. 2	27 3	:52 F	м 28	
ILLMER	James W.	Nichol A.	Baraboo Federal Savings and Loan Association	420990 Mortgage	1978 Feb. 6	5 1	.l:00 A	124 м 192	**************************************
HILIMAN		Lynette L. Wayne F.	Thomas H. Spencer, etux	421416 W. Deed	1978 Feb. 2			12	Pt: Lot 2 Blk 3 Clark's Add. City Reedsburg be
HIGGINS	ANY   AN ANTONOMICANA AND IN IN AN ANTIBO DESCRIBING AND AND AND	Victoria S.	George R. Gentili, etal	422010 W. Deed	1978 Mar. 2			1	25 Lot 9 and 10 Indian Heights Sub. in Gov. Lots
JORT, Est.	Fred N.	ATCOOLTA D.		422661set	1978				9 Pt: Lots 3 & 4 Rlk 4 W.H.Jacobs Sub. City Barab
ISGEN, Est.	one a management of a seaso of the first of abstract continue to	Richard J.	Nancy J. Hisgen	423046 Cert. Term	1978		:30 A	يند يا	<i>(</i>
	and an enter research are after the three belonger research research to de	Mary L.	Richard P. Wolkowski, etux	423698	1978		:40 PM	128	
ILLER, etal		LeMoine E.	The fact that the state of the	423700	1978			128	Barabo
IGGINS		Mildred	Shirley M. Schaller Baraboo Federal Savings	W.Deed 423822	June 1978 June 6		:50 PM	12	Lots 13 & 14 Blk. 13 Moore & Drown's Add. Cit B H6 Pt: SE <sup>1</sup> / <sub>4</sub> NE <sup>1</sup> / <sub>4</sub> Sec. 34, Tl2N, R6E, Vil. West Baral
TLLMER	James W.	- THE PROPERTY OF THE PARTY OF	and Loan Association	Mortgage 423891	1978			128	Lot 1 Certified Survey No. 755 loc.
HIRZEL	and constitutes advised out or facilitate distribution will appear and distribution one us	Mary	John Gerike, etux Heritage Bank Beloit form.	423979	1978		25 A	129	Reel 129, Image 2. Pt. WZNW#; pt. SW#NW#; pt.
INKLE	Mana - Amonto yo at a tao c c pong e ropat may tao tanggan atau ne pong ti e e e	Louis E.	The Beloit State Bank, Tru		11 ''		- 1		pt. NEτSWt; pt. NWtSWt; Sec. 29-12-5, etc.
INKLE	*	Louis E.	Bank, Trustee Living	Trust Agmt. 423983	June 13	3   4	1:00 PM	129	Living Trust Agreement No. P-914 - See Record.  Pt. WZNWI; pt. SWINWI; pt. EZNWI; pt. NEISWI;
INKLE, Trust by Tr	ustee	Louis E.	John R. Bell, etux Baraboo Federal Savings	Tr.Deed 424004	June 1:	3   4	1:00 PA	1 16	pt. NW章SW章; Sec. 29-12-5, etc.
ILLMER	James W.	N MINIMUM MAN A LONG MA , A LONG MA	and Loan Association	Mortgage 424121	June 1 1978		- 1	PM 129	3 Pt: SELNEL Sec. 34, Tl2N, RoE, Vil. WestBarabo
HILT	Marie Marie Marie Marie Marie Marie Marie Marie Marie Marie Marie Marie / A	Sheila	Ralph M. Walser, etal Dfdts	W. Deed 424126	June 19 1978	)   1	1:05 A	M 21 129	THE TAX PROPERTY OF THE BEST OF THE SECOND STATE OF THE SECOND STA
NKLE, TRUST BY Trus	stee, Ptff.	Louis E.	Ronald F. Swanson, Jr., eta	II .	June 19 1978	2	:00   F	M 22	4 Volume 5 of Lis Pendens on page 280
GGINS, Est.		Wendal L.	Mildred Higgins	424571 ppl.Trans. 424843	July 1978	6 8	8:30 AI	4 83	5 City Baraboo. Vol. 287 Deeds Page 589
IRSCHINGER	John	Lou Ann	The Baraboo National Bank	R.E.Sec.Agt	July 1	7 2	2:45 PI	130 1 246	Lot 2 Blk. 1 Wallace's Add. City Baraboo.
IGBY	Aleetha P.	Myron L.	Thomas G. Hagen, etux	424938 W. Deed	1978 July 2	21 8	:30 A		Sec. 4-12-6, Tn. Delton
IGBY		Myron L	William L. Dresen, etux	424967 W. Deed	1978 July 2	21   .	2:15 P	130 M   43	3   In. Delton
ILLER	Edward C.	Mary Jane	State Bank of Cazenovia	425029 Mortgage	1978   July 2			130 132 ∥ M	Lot 44 Kingfisher Add. Lake Redstone Sub.
IGGINS	Gene D.		James Evenson	425110 W. Deed	1978 July 28	3 :	1:55 P	1 <b>30</b> м 62	Lot 5 Blk 20 City Baraboo form. Adams
INEMAN	Diane K.	Michael J.	Farmers & Merchants Bank	425382 Mortgage	1978 Aug.			131	
INEMAN	Diane K.	Michael J.	Ronald K. Schulte, etux	425494 W. Deed	1978	'	3:48	13 22	

FAULTLESS RECORD INDEX			(1) (1) (1) (1) (1) (1) (1) (1) (1) (1)	,,,,,,,,,,,,,,,,,,,,,,,,,,,,,,,,,,,,,,,	,,			,4476	
G SURNAME	RANTOR  GIVEN NAMES A TO K	GIVEN NAMES L TO Z	GRANTEE	1. NO. OF INSTRUMENT 2. KIND OF INSTRUMENT	DATE OF	RECEPTION HOUR	PART OF DAY	1. BOOK 2. PAGE	DESCRIPTION OF LANDS
HINDS	Forrest F.	Oleta S.	George L. Fish, etal	425536 W. Deed	1978 Aug. 1	10:2	O AM	131 292	Lot 5 Bluebird Add. Lake Redstone Sub.
HILLIARD, Etal	Denise	A STATE OF THE STATE OF THE STATE OF THE STATE OF THE STATE OF THE STATE OF THE STATE OF THE STATE OF THE STATE OF THE STATE OF THE STATE OF THE STATE OF THE STATE OF THE STATE OF THE STATE OF THE STATE OF THE STATE OF T	Baraboo Federal Savings	425545 Mortgage	1978 Aug. 1		PM	131	Pt: SW 1 NE Sec. 34, Tl2N, R6E, Vil. West Baraboo
HILLEARY	Josephine C. Henry T.		Chester E. Busse, etux	425598 W. Deed	1978 Aug. 1			131	Should be Adams County
HIGBY .	<u>,</u>	Myron L.	Richard Lindstrom, etux	425819 W. Deed	1978	8:30		131	Lot 24 Shady Lake Est. Sub. in $N_2^1 NW_4^1$ Sec. 4-12-6, Tn. D
	Beverly Dennis	Myron L.		426811	1978			133	
HIPENBECKER	Dennis		Arnold Froehlich	Mortgage	Oct.	+ _8:30	AM	214	Lot 3 Blk. 11 Clark's 2nd Add. City Reedsburg.
HXRVHERTX	That the left is differe to discounting at all months the left to	Konxee	X XXXXXXXXXXXXXXXXXXXXXXXXXXXXXXXXXXXX	X 427237	1978		1	133	X X X
HICKISCH		Robert M.	The Kroger Co.	Canc. Agmt. 427238	0ct. 2 1978	1		915	Lots 3,4,5 Blk. 23 Orig. Plat City Reedsburg.
HICKISCH		Robert M.	Louis G. Dutel, Jr.  State of Wisconsin Depart	W.Deed 427513	0ct. 2	4:20	PM	917 134	Lots 3,4,5 Blk. 23 Orig. Plat City Reedsburg.
HICKMAN, Etal		. Robert	ment of Natural Resouces_	Option	Nov. 3_	8:30	,AM		Pt: NW <sup>1</sup> See Record
HICKS	Deloris M.	Norman V.	Farmers & Citizens Bank	Mortgage 428174	Nov. 15	1:27	PM		Pt: E2SE4 Sec. 1, T9N, R6E, Vil. Sauk City
HINKEL	Helen R. Charles B.	THE RESIDENCE ASSESSMENT ASSESSMENT OF THE PROPERTY ASSESSMENT ASS	The Reedsburg Bank	Mortgage	Nov. 29	11:00	MA		V <sup>1</sup> <sub>2</sub> SW <sup>1</sup> <sub>4</sub> Sec. 26, T13N, R5E
HINEMAN	Daniel C.	Ruth Ann	Daniel C. Hineman, etux	428242 W. Deed.		8:30	AM	135 576	Pt: $NW_{4}^{1}SE_{4}^{1}$ Sec. 9, Tl2N, R4E
HILICOAT	Jaclyn A. Daniel P.		Kenneth A. Zuehlke	428319 Assgn.L.C.	1978 Dec. 6	8:30	MA	135 706	Reel 106 Image 154.
HICKMAN, Etal		Robert C.	State of Wisconsin Depart ment of Natural Resources		1979	8:30		136	Pt: NW <sup>1</sup> / <sub>4</sub> Sec. 27, Tl3N, R5E
	A75	CO (C) (C) (C) (C) (C) (C) (C) (C) (C) (C)		428832	1979		1 1	136	
HILDEBRANDT	Alberta L.	Lynette L.	Heidelore Bollinger	429032	Jan. 2	8:30		136	Pt:Land in Sec. 19, T9N, R6E
ILLMAN .	· and a part annual light of a major and anticological departs and the entertainment of the parties of the part	Wayne F.	Emory L. Olson, etux		Jan. 11 1979	. B:30	AM	137	Lot 6 Plat of Reedsburg Country Club
HILLMER .	. Namanamanamanamanamanamanan aparama at 1880- aparama a manaman as 2	Walter	Mildred Grace Hillmer	Q.C.Deed 429591	Feb. 1	12:0	5 PM	551 137	Lot 32 Warren Park Add. City Baraboo
IIGBY,_Etal	Aleetha D.	Myron L.	Donald A. Gasser, etal	Agmt.	Feb. 9	2:00			Pt: Lot 2 Lubec Meadows Vil. Prairie du Sac
HIGBY	Aleetha D.	Myron L.	Donald A. Gasser, etux	429592 W. Deed	1979 Feb. 9	2:00	PM		Undivided ½ int. in Pt: Lot 2 Lubec Meadows Vil. Prairie du Sac
HIGBY	. Aleetha P.	.Myron L.	Paul K. Moye	429595 W. Deed		2:00	PM		Pt: Lot 2 Lubec Meadows Vil. Prairie du Sac, etc.
HIGBY		Myron L.	Fred V. Petko, etux	429672 Land Contr.		5 11:1	5 AM	137 877	Lot 4 Shady Lake Est. Tn. Delton
HINRICHS	Brian		Commodity Credit Corp. Sauk County ASCS	103464 Fin. St.	1979 Feb. 2	1 8:30	AM	FILED	Silo, etc. SE <sup>1</sup> <sub>u</sub> NE <sup>1</sup> <sub>u</sub> Sec. 20, Tl2N, R4E, Tn. Reedsburg
HIPPLER	Gregory A.	Mary E.	John F. Johnston, etux	430013 W. Deed	1979 Mar. 6	10:0	O AM	138 458	Lot 41 Warren Park Add. City Baraboo
**************************************				430594	1979	1		139	Lots 28 & 29 Har-Low Acres Tn. Prairie_du_Sac
HICKS	George R.	Margaret J.	Thomas D. Frey, etux	W. Deed _431018	Apr. 4	10;0		139	in $W_{2}^{\frac{1}{2}}SE_{4}^{\frac{1}{4}}$ Sec. 31-10-6
HITCHCOCK	Carolyn		Sauk County	Hwy.Convey. 431054	Apr. 25	2:15	PM_	_920 140	Pt. NE <sup>1</sup> <sub>4</sub> SW <sup>1</sup> <sub>4</sub> , Sec. 24-13-5 Town Dellona.
HICKLIN	. a nativativativativativa de de en e e e e e e e e e e e e e e e	Margaret J. William J.	Farmers & Citizens Bank	Sec.Agt. 431055	Apr. 27	8:30	MA.		Pt:Lot 1, Block 9, City of Baraboo, form.Adams.
HICKLIN	, w same colors assumed to the	Margaret J.	Farmers & Citizens Bank	Sec.Agt.	Apr. 27	8:30	AM	40 140	Pt: SE <sup>1</sup> / <sub>4</sub> SW <sup>1</sup> / <sub>4</sub> Sec.35,Tl2N,R6E, City of Baraboo.
HJORT	Esther I.	SOUND FRANCISCOPE IN SITE SPECIALISMAN AND AND A S. C	Timothy J. Schuebel	431152 W.Deed	May :	1:15	PM	182	Pt. lots 3 & 4 Blk. 4 W.H. Jacob's Sub. City Baraboo.
HINEMAN .	Edna	. Note attributed transmissional and control of the	Clinton H. Hineman, etux	432056 W.Deed	1979 June 6	8:30	AM	141 610	Pt. Assessor's lot 63 Lime Ridge loc. $SE_{\mu}^{1}NE_{\mu}^{1}$ , Sec. 5-1 $NW_{\mu}^{1}NE_{\mu}^{1}$ & $N_{2}^{1}N_{2}^{1}SW_{\mu}^{1}NE_{\mu}^{1}$ , Sec. 6-11-3, etc.
HIRST	Agnes M. Bernard L.		Farmers and Merchants Bank	432328 Mortgage	1979 June 18	9:45	AM		Pt. Assessor's Lot 11 & 12 City Reedsburg
HILLCOAT	James M.	Ruth E.	Richard Schoenoff, etux	432518 Land Cont.	1979 June 25	3:30	PM	142 304	Pt. SW#NW#, Sec. 3-12-7. Pt. SE#NW#, Sec. 3-12-7.
HINEMAN	Elizabeth J. Deane P.		Phillip L. Hineman, etal	432780 Land Contr	1979	8:30		142	$E_{2}^{1}SE_{4}^{1}$ Sec. 30; $SE_{4}^{1}NE_{4}^{1}$ Sec. 31; $S_{2}^{1}NW_{4}^{1}$ w/except. Sec. 32, Tl2N, R3E
				432809	1979			142	Reel 129, Images 19,20A,20B, & 21, Pt: NW 15W 1.
HINKLE, Trust by Trus	- Country of the coun	Louis E.	John R. Bell, etal	Satn. 432872	July 10			142	Pt: $W_{\frac{1}{4}}^{\frac{1}{2}}$ 29-12-5; Pt: $E_{2}^{\frac{1}{2}}NE_{4}^{\frac{1}{4}}$ Sec. 30-12-5, etc.
IGBY	Aleetha P.	Myron L.	Gordon_RHerfort, etux	Land Contr 433081	1979			143	Lot 8 Shady Lake Est. in Tn. Delton
IGBY	Aleetha P. Carolyn D.	Myron L.	John J. Costa, etux	W. Deed 433165	July 23	10:4	5 AM	71.2	Lot 22 Shady Lake Est. Tn. Delton
HITCHCOCK	David W. Cyd M.		The Baraboo National Bank United States of America	R.E.Sec.Agt.	July 26	2:20	PM	365 143	Pt. SWINWI, Sec. 27, T13N, R6E, Town Delton. SEINER & NEUSER Sec. 20, T12N, R4E. SEISER Sec. 20
INRICHS	Brian L.	I second and a second a second and a second and a second and a second and a second and a second and a second and a second and a second and a second	Farmers Home Administration	n Mortgage	July 31	8:00	AM	617	& SW $^{1}_{4}$ SW $^{1}_{4}$ Sec. 21, Tl2N, R4E, etc.
HIRST	Donald E.	Margaret J.	Thorp Finance Corporation	433728 Mortgage _435063	1979 Aug. 16	8:30	AM	144 382 146	Pt. NE4SE4, Sec. 17, T12N, R6E.
IIGBY	Aleetha P.	Myron L.		435063 l	979 Oct. 1	59:45	1 1		Lot 20 Shady Lake Est. Tn. Delton
IILLMER	AND AND THE PERSON AS AS AS AS AS AS AS AS AS AS AS AS AS	Mildred Grace	The first term of the control of the	436537 Q C Deed	1979 Dec 31	1.			Lot 32 Warren Park Add City Baraboo
IIGGINS	Beverly J Gene D		The First National Bank	436651	1980			149	
t demonstration of a series of commence of the	Carolyn D		& Trust Co of Baraboo	Mortgage 436734	Jan   8	4:00		149	Pt SWHNEL Sec 1-11-6 T13N R6E T13N R6E
ITCHCOCK	David W		Farmers and Merchants Bank Adams Marquette	437006	Jan 1 1980			149	Pt $SW_{\frac{1}{4}}^{\frac{1}{4}}NW_{\frac{1}{4}}^{\frac{1}{4}}$ Sec 27/& $E_{2}^{\frac{1}{2}}SW_{\frac{1}{4}}^{\frac{1}{4}}$ Sec 24 & $N_{2}^{\frac{1}{2}}NW_{\frac{1}{4}}^{\frac{1}{4}}$ Sec 25 T13N R5 Lot 1 Cert Surv 782 in Gov Lots 2 & 3 Sec 36
	Jack B	Marilyn L	Electric Cooperative Adams Marquette	Esmt 437007	Jan   28	1			Tl3N R6E Tn Delton
IIXSON	,	Wesley R	Electric Cooperative	Esmt 437145	Jan 28	1:00	PM	149 676 149	Pt $SE_{\mu}^{1}SW_{\mu}^{1}$ Sec 23 T13N R6E Tn Delton
HICKEY .	John		Donald L Rott, etux	W Deed	Feb 5	8:30	_AM	904	Pt $S_{2}^{1}NW_{4}^{1}$ & $N_{2}^{1}SW_{4}^{1}$ Sec 18 T12N R5E
HIRST	Agnes M Bernard L	N. At the Confession and Confession	Joe G Prell, etux	437227 Land Contr 437697	1980 Feb 1: 1980	8:30	AM.		Pt Lot 17 City Reedsburg(Assessor's Lot)
						_	. (1	150	,

٠	**	***************************************	******	~	***	*
_	_		_			
3	-		~			

	GRANTOR		CDANTEE	1. NO. OF INSTRUMENT	DATE	OF R	ECEPTIO	N	1. BOOK	DESCRIPTION OF LANDS
SURNAME	GIVEN NAMES A TO K	GIVEN NAMES L TO Z	GRANTEE	2. KIND OF INSTRUMENT	MONTH	DAY	HOUR	PART OF DAY	2. PAGE	DESCRIPTION OF LANDS
				437863	1980				151	
IGBY	Aleetha P Helen	Myron L	Carol E Jeffers	W Deed 437885	Mar 1980				85 151 117	Lot 20 Shady Lake Estates, In of Delton Lot 1 Cert Surv 958 Vol 4 Page 958 in SE1
INKEL.	Charles B Helen		Richard L. Frawley	W Deed 437886	1980		4:10	l I	151	NE <sup>+</sup> Sec 26 Tl3N R5E Lot 2 Cert Surv 958 Vol 4 in SE <sup>+</sup> NE <sup>+</sup>
INKEL	Charles B	And Addressed Harriston Control (1987) Control (198	Kerry E. Frawley Commodity Credit Corp	W Deed 107655	Mar 1980	21	4:10	PM	118	Sec 26 T13N R5E
INEMAN		Victor	Sauk County ASCS	Fin St.	Mar 1980	24	8:30	AM	FILED	Silo, etc on $NW_{\overline{4}}^{1}NE_{\overline{4}}^{1}$ Sec 33 Tl2N R3E In Ironton
HIRSCH, Est.		Robert E.	Beldona L. White	438257 Cert. Ter.	Apr	11_	1:00	PM	678	Lot 5 Blk 5 City Baraboo form. Adams
HINRICHS, Est.	Gretchen		Edward F. Hinrichs, etal	438659 Fin. Jdgmt.	1980 May_	7	3:50	PM	152 391	Land Contr. Int. Vol 369 Page 677. Pt. $NE_{\mu}^{1}SE_{\mu}^{1}$ ; $SW_{\mu}^{1}SE_{\mu}^{1}$ & Pt. $NW_{\mu}^{1}SE_{\mu}^{1}$ Sec 17; $S_{2}^{1}SW_{\mu}^{1}SW_{\mu}^{1}$ Sec 16-13-
LGER, Est.		Richard G.	Thelma Hilger	438678 Abr.F.Jdgt.	1980 May	8	3:05	PM	152 446	Pt. Lots 2 & 3 Blk 2 Titus' Add. City Reedsburg
ILGENDORF		Lorraine	Barbara Schultz, etal	439053 W. Deed	1980 June	)	4:15	PM	153 93	Pt. SELSWL Sec 36, Tl2N, R6E, City Baraboo
e e e e e e e e e e e e e e e e e e e				439150	1980 June		11:45		153	Pt SWinEi Sec 6, Tlln, R3E
INEMAN	Edna D.		Clinton H. Hineman, etux The Federal Land Bank	W_Deed_ 439151	1980				153	
TNEMAN	Clinton H.		of Saint Paul	Mortgage 439749	June 1980		11:45		1544	$NW_{1}^{1}NE_{1}^{1}$ , pt $SW_{1}^{1}NE_{1}^{1}$ , Pt $N_{2}^{1}NE_{3}^{1}NE_{4}^{1}$ Sec 6,Tlln,R $SW_{1}^{1}$ Sec 17; $E_{2}^{1}E_{2}^{1}SE_{1}^{1}$ Sec 18; $E_{2}^{1}NE_{4}^{1}$ Sec19; $W_{2}^{1}NW_{4}^{1}$ Sec. 20 w/except Tl3N, R5E
HICKEY		Walter	The Reedsburg Bank	RES Agt 439939	July 1980	_14	8:30	AM	146   154	Sec. 20 w/except_T13N, R5E
HIGGASON	James M.	O. Lucille	The Reedsburg Bank Production Credit Associa	Mortgage	July 1980	_23	11:4	AM.	434 154	Lot 77 Plat of Burkhorn Properties
ITRSCHINGER		Sarah E. Robert C.	tion of Baraboo, etal	W. Deed	Aug.		4:00	PM	723	Lot 3 Pt. Lot 4 Blk 40 City Baraboo form. Adam
HINRICHS	Evan	Velma C.	Brian L. Hinrichs, etux	440190 W. Deed	1980 Aug	5	9:30	AM	154 788	Lot 1 Cert. Surv. 1032 Vol. 4 Page 1032 in $SE_{\overline{1}}^{1}$ Sec. 20 & $SW_{\overline{1}}^{1}SW_{\overline{1}}^{1}$ Sec 21, T12N, R4E
HINRICHS	Cyd M. Brian L.		Service Electric of Reedsburg, Inc.	440191 W. Deed	1980 Aug.	5	9:30	AM	154 789	Lot 1 Cert. Surv. 1032 Vol. 4 Page 1032 in $SE_{4}^{1}$ Sec. 20 & $SW_{4}^{1}SW_{4}^{1}$ Sec 21, T12N, R4E
HIRST	The second secon	Mary M.	JOyce Vosen, etal	440253 W. Deed	1980		8:30		154 886	Lot 13 Blk 1 South Park Add. City Reedsburg
yy y 1841 o n n n n n n n n n n n n n n n n n n				441201	1980				156	Pt. NEuSWu Sec 35, TllN, R7E, Tn. Merrimac
IGGINS	Francis R.	Loretta M. Sharon L.	Farmers and Citizens Bank Baraboo Federal Savings	Mortgage 441936	1980		3:25	1	535 157	Pt. Lots 5 & 6 Blk 16 City Baraboo form. Adams Pt. $E_{2}^{\frac{1}{2}}NE_{4}^{\frac{1}{2}}$ Sec 25, Tl2N, R6E, etc.
IILLMER		Roger M. Sharon L.	and Loan Association	Mortgage 441937	Nov. 1980	· !	1:30	1	157	Pt. Lots 5 & 6 Blk 16 City Baraboo form. Adams
ILLMER		Roger M.	The Baraboo National Bank Wisconsin Wildernest	RES Agt 442077	Nov. 1980		1:30	1	731 158 8	Pt. $E_2^1W_2^1NE_4^1$ Sec 25, Tl2N, R6E, etc.
INDS		Stephen D.	Properties, Inc.	Mortgage 442356	Nov.	10	8:30	AM		Lot 3 Beau Riverain North Sub. Tn. Spring Gree
icklin		Margaret J.	William_JHicklin	_Q.C.Deed_	Nov.	21_	11:25	AM	158 619	Pt. SELSWI, Sec. 35, Tl2N, R6E City Baraboo.
HICKLIN	, and the same and the same are same as a second	William J.	Margaret J. Hicklin	442357 Q.C.Deed	1980 Nov.	21	11:25	AM	158 620	Pt. lot 1 Blk. 9 City Baraboo form. Adams.
HILLESHEIM	Adrienne A. Conrad J.		Joseph J. Marchewka	442453 W. Deed	1980 Dec		8:30	AM	744	Lot 2 Lake Redstone Orig. Sub.
				aran ana ana ana ana ana ana ana ana ana			AAAA A		**************************************	
		The state of the s		as complete and a suppression of the complete and the com			1			
						·····	***************************************			
E NOVEL 2 T . W york 20 TO THESE AND ADMINISTRATE SHOOKS NO MALLOSHED FINE SHOOKS AND ADMINISTRATE ON AN AN AN AN AND	1							1 1		
	T T T T T T T T T T T T T T T T T T T	· · · · · · · · · · · · · · · · · · ·			C ANDRONE IN T. PROC. SAME S				00 00 00 0 0 0 0 0 0 0 0 0 0 0 0 0 0 0	
							MATRIA (47 7 7 100 7			
						2 ANDREW CASE AND A	**************************************			
						- ANNELS AND AND AND AND AND AND AND AND AND AND	100 Million 20 Million			
							**************************************	3 3000 7 7 3 30 300 300 300 300 300 300		
						, -41 AN 10 - 7	. a valenna, prav			
					Maritar to at 1000 conduction of a	, -41 AN 10 - 7				
						, , , , , , , , , , , , , , , , , , , ,				
					Maritar to at 1000 conduction of a	, , , , , , , , , , , , , , , , , , , ,				
						, , , , , , , , , , , , , , , , , , , ,				
		and the second of the second o								



GENERAL INDEX-GRANTOR LER CO., MILWAUKEE Y-80304 GRANTOR DATE OF RECEPTION 1. BOOK DESCRIPTION OF LANDS **GRANTEE** GIVEN NAMES GIVEN NAMES 2. PAGE SURNAME KIND OF INSTRUMENT HOUR 348620 1966 Part of the NET NET Sec. 21, Tl2N, RLE, ETC. HOUGH Marcella W.Deed 348734 704 David Thomas Labansky Feb. 11 8:30 AM Hazel M. 1966 328 HOFFECKER, Etal Elwood Wisconsin Telephone Co. Easement 348916 105  $NW_4^1$   $SW_4^1$  Sec. 22, T12N, R6E. Feb. 21 11:45 AM 1966 234 Dolores C. HOUGHTON Farmers & Citizens Bank 8 11:15 Lawrence L. Mortgage Mar. AM Part: NW SW Sec. 11, T9N, R6E.  $W_{\frac{1}{2}}^{\frac{1}{2}}$  NW $\frac{1}{4}$  Sec. 4, TBN, R5E, (Part of ) 1966 349326 234 HOPKINS John W. Lynn Farmers & Citizens Bank 6 10:3d 352 Mortgage Apr. 349416 329 Part: NE<sup>1</sup>/<sub>2</sub> SE<sup>1</sup>/<sub>2</sub> and Part SE<sup>1</sup>/<sub>2</sub>SE<sup>1</sup>/<sub>4</sub>. Sec. 7 - 8- h. 1966 Freda E. Lester C. Alvin H. Anderson, Jr. HOWELL L.Cont. Apr. |13 | 74 349573\_ 1966 Lot 10, Block 29, City of Baraboo formerly Adams. .329 HOHL, Estate Anthony S. Agatha Hohl Jdgmt.Sum.Set.Apr.26 9:45 AM \_231 349574 1966 234 26 1:15 PM HOWLEY Margaret E James P. Howley, etal Satn. Apr. 559 Volume 212 of Mortgages on page 133. 23<u>1</u> 662. 349715 1966 HOOD Don Paul A. Hagen, etal Satn. Volume 228 of Mortgages on Page 6頃. 3:30 PM May Part NW4NE4, SW4NE4 All Sec. 21, Tlln, R6E; Part NW Corner NE4NE4 Sec. 28, Tlln, R6E, ETC..... Barbara J. 349884 1966 235 Angelo V. Glionna, etux 16 HOYT Charles T. 8:10 AM 72 Mortgage May 329 673 Dolores 350017 1966 James D. 24 HOLLAND 3:05 PM Louis M. Schultz, etux W.Deed Part  $SW_{4}^{1}SW_{4}^{1}$  Sec. 36, Tl2N, R6E. May Lot 2, Block 4, Steidtmann's Addition, Village of 1966 .235 350137 HORNE Alice M. Kelly Mortgage 8:30 AM Sauk City. Loraine\_C. June 301 Sharon I. Baraboo Federal Savings 350206... 1966 \_235 HOMMEL William H. Jr City of Baraboo.

Lot h, Block 9, Village of Lyons, now Village of West Baraboo. June 7 2:00 PM and\_Loan\_Association\_ Mortgage\_ -357 1966 .330 393 350442 HOLLOWAY, Estate Claude. Anna Holloway June 21 3:50 PM Sum-Set. 350566. .1966 330 SEE RECORD HOLMQUIST,\_Etal Herb\_Crawford Affidavit. June 30 10:45 AM \_505. David\_K. Grace 350599 1966 330 HOEVERMAN Pt: SE NW Sec. 9 TION, R6E, town of Sumpter-Part W SW Sec. 36, T12N, R6E; . Archie Easement July 539 General Telephone Company .330 629 Marcia D. 350729. William H. Hommel Jr. etux W.Deed 1966 HOMMEL 11 | 4:45 PM July Sharon 330 Lot 7, Part Lot 8, Block 32, City of Baraboo, form 1966 350730 William H. Hommel Sr etux William H. Jr. H OMMEL 631 Adams. (Being Part SWASEA Sec. 35-12-6.) July 11 4:45 PM W.Deed 1966 330 350754

Part of Lot 10, Block 4, W. H. Jacob's Subdivision, .659 W. Deed 12 3:20 PM Lot 4, Block 9, Vil. of Lyons, now Vil. W. Barabod. HOLLOWAY Edward R. Hiller, etux. July Anna 350809 1966 330 William H. Jr HOMMEL Joseph G. Otto, et x W.Deed July 15 11:30 AM 712 Part W2 SW4 Sec. 36, T12N, R6E. Emma A. 350893 1966 331  $W_2^1$  SE $\frac{1}{4}$ ; part  $E_2^1$  SW $\frac{1}{4}$ ; , All in Section 31, TllN, Carleton W. 23 8:30 AM HOLSTLAW, Etal W.Deed July 57 James Kast, etux R3E. 350989 1966 236 HOUGH \_28 8:30 AM David Marcella The Reedsburg Bank Mortgage \_226 July All NE A NE Sec. 6, TllN, R3E, lying West of highway. 351000. 1966 .331 HOCH Q.C.Deed 351069 Edward V. 28 1:30 PM \_159 Evelyn S. Hoch July Pt: NE SW Sec. 7. T8N R4E. 331 219 1966 HOMUTH Albert No Lots 7, 8, & 9, Blk. 4, Pecks Add., City Baraboo. Melvin W. Croll, etal. Aug. 1966 2 10:35 AM W.Deed William H. Sr. and Marcia D. First National Bank & 236 351109 313 HOMMEL William H. Jr. & Sharon W. Trust Company of Baraboo Mortgage Aug. 3 1:45 PM Part Lot 3, Block 6 Moore & Drowns Add. CityBaraboo. Sharon W. William H. Jr Baraboo Federal Savings 351261 Part of Lots 5 & 6, Block 3, City of Baraboo, 1966 HOMMEL, Etal and Loan Association 10 3:45 PM Formerly Adams. Mortgage Aug. 351590 .332. NE' SE' Pt: SE' SE' Sec. 20; SE' NW & Pt: NW SW 1966 Sec. 21, all in TllN R5E. NE3SE Sec. 20; SESSE Sec. 20-Part; SESNW Sec. 21; Part NWASW Sec. 21; all TllN, R5E. HOLZMANN \_\_\_78 Herbert Lawrence Holzmann, etal W.Deed 30 10:15 AM Ruth Aug. Peter, L., Margo R. 351644. 1966 Mortgage 643 HOLZMANN Gertrude awrence Herbert Holzmann, etux Sept. 1 9:15 AM 351686 **1966** Dolores James D. HOLLAND Lillian M. Procknow Lots\_5 & 6, Block 5, Brown's Add., City Baraboo. 173 W.Deed\_ .6. 8:30 AM Sept. 351679\_ 1966 Sept. 332 163 HOLMES Lucille M. Orville O. Meistad, etux W.Deed 6 8:30 AM George N. Part S SE4 , 12-12-4. Reedsburg 1966 351767 13 | 8:30 AM HOLZMANN Ruth Farmers & Merchants Bank Herbert Lot 7, Blk. 2 Mackey's 2nd Add. City of Reedsburg. Mortgage Sept Alice C. David L. | 1966 |Sept. | 26 | 8:30 AM | 137 1966 35**1911** Farmers & Merchants Bank HOFSTAD Assessor's Lot 72, City of Reedsburg. Mortgage 351907 F. Jdt. 352174 Part NE 45W Sec. 12, T13N, R5E; (W NW 12-13-5. 1966 332 Helen Sobojinski, etal HOWLEY, Estate Daniel C. 26 8:30 AM Sept. 411 Part\_NW4SW4 Sec. 12, T13N, R5E; Eleanor 1966 333 Vella HOTTMANN, Etal Kenneth Edward V. Hoch, etux 13 8:30 W.Deed AM Part SE NE Sec. 12, T8N, R3E, Town of Sp. Green. Oct. 1966 ~333 633 352747 W.Deed Jewish Community Centers 23 3:30 PM Lot 49 First Add to Hiawatha Sub., Lake Delton. HOFFMAN Alyce G. LaVerne M. Nov. of Chicago, Illinois ~196*6* 352842 334 HOLMES Lucille M. John R. Centanni, etux 1 10:50 Part of Sec. 35, Tl2N, R6E: See Record George N. L.Cont. Dec. AM 352837 1966 334 HORNUNG 1 8:30 AM Leo Carl R. Marquardt, etux L. Cont. Lot 12 Block 22, Original Plat, Vil, Sauk City. Wane Ane A Sec. 2, Tlln, R6E; Part NE Ane A Sec. 2, Dec. 23<sup>1</sup>8 352899 Mortgage Carol F. John A. 1966 6 11:30 AM HOPPE, Etal Baraboo National Bank. Dec. 171 Taln, Roe, etc... 334 102 352943 1966 9 11:00 AM Part  $SW_{4}^{1}SE_{4}^{1}$  Sec. 15, T13N, R3E Madeline Dec. HOLBY , Etal Terry J. Mihlbauer J ohn W.Deed 353223 W.Deed Sharon W. etux 19**5**7 334 William H. Hommel Jr. HOMMEL William H. J 5 2:00 PM 345 334 346 Part Lots 5 & 6 Block 3 Baraboo formerly Adams. 1/2 Interest in the following: N 60 ft Lots 5 & 6 Jan. Sharon W. 353224 1967 HOMMEL William H. Jr. Donald K. Baxter, etux 5 W.Deed 2:00 PM Block 3 Baraboo formerly Adams except E 30 ft. Lot 5 Jan. Baraboo Federal Savings 1967 Jan. 238 638 Sharon I. 353454 Part Lot 10 Block 4 W.H. Jacob's Sub. City of HOMMEL & Loan Association 27 2:50 PM Mortgage William H. Jr↓ Baraboo. 1967  $SE_{4}^{1}SW_{4}^{1}$  Sec. 23;  $NE_{4}^{1}SW_{4}^{1}$ ;  $E_{2}^{1}NW_{4}^{1}$ ;  $S_{2}^{1}NE_{4}^{1}$  of 353506 334 Christina Audre J. 700 239 Sec. 26, Tl3N, R5E; Assessor's Lot 307 City of Reedsburg, also Lot 11 HOLVENSTOT Etal W.Deed 353741 Feb. 1967 2 9:10 AM Charles B. Hinkel HORSTMAN Arnold A. Farmers & Merchants Bank 20 8:30 AM Block 7, Dwinnell's Add., City of Reedsburg. Mortgage Feb. 113 Audre J. Wisconsin Department of 239 Assessor's Lot 307, City of Reedsburg; Also Lot 11 353742 196 HORSTMAN Veterans Affairs Arnold A. 20 8:30 AM 116 Feb. Block 7, Dwinnell's Addition, City of Reedsburg. Mortgage 353849. 1967 335 No Lots 1 & 2 Blk 5 Victory Heights City of Baraboo 66, ft. of Lot 5 Blk 6, City of Baraboo for. Adams SW SW4 Sec. 33-13-2, Sauk County SE SE4 Sec. 32 13-2; (also land in Richland County) Cert Term. 354068 Sum. Set. 354124 Harry H. Jane P. House HOUSE, Estate Feb

1967 Mar 1967

Mar.

Easement

HOLDERMAN, Estate

HOLTON

William

'Iva'

Clarence

Ina Holderman

Company

Wisconsin Power and Light

21 11:15 AM

28 8:30 AM

609

677

Part NE SE Sec. 22, T13N, R5E

	FAULTLESS_RECORD_INDEX	LOCATE NAME BY RE	EFERENCE TO KEYTAB	LE IN FRONT OF THIS SECTION.					<u> </u>		H. C. MILLER CO., MILWAUKEE Y-86384
	SURNAME	GRANTOR  GIVEN NAMES  A TO K	GIVEN NAMES L TO Z	GRANTEE	1. NO. OF INSTRUMENT 2. KIND OF INSTRUMENT		DAY	ECEPTIC HOUR	PART OF DAY		DESCRIPTION OF LANDS
	HOYDA	Elizabeth Antoinette E	•	Wisconsin Power & Light Company	354130 Easement	1967 Mar.	28	8:30	AM		Part NE SE Sec. 21, Tl3N, R5E
	HOLDERMAN	Ina .		Cyril Holderman, etux	354160 W.Deed	1967 Mar.	29	8:30	AM	731	SWASWA Sec. 33 Tl3N, R2E; SEASEA Sec. 32, Tl3N, R2E; Also land in Richland County.
	HONER, Ptff.	Helen .	,		1 354173 Lis Pend.	1967 Mar.	30	2:15	PM	215	City of Reedsburg.  Lot 2 Block 3 Young Perry & Stewarts Add.
	HOLG	Charles		Jewish Community Centers of Chicagoin	354306	1967 April	1		1 1	336	Dells Manor Lots 13, 14, 15 & 16, Block 19, Unit No. 1
	HOULE, Estate	-	Stanley W.	Adalene Houle . J	354534 dgmt.Sum.Set	1.967 Apr.	25	3:45	PM	336 • 382	Lots 6,7,8, 13, 14 & 15, Blk. 14, Kingsley's Sub.
	норре	Carol F. John A.		State of Wisconsin (Conservation_Commission)	354568 Option	1967 Apr.	_27	-2:40	PM		E 40 ft of Lot 5, Blk 4, Edna Park as platted within Devil's Lake State Park Sec. 24 TllN R6E.
	HOSIG, Ftal	Doris Ernest A.		Maude M. Wilcox	355098					1	Pt: Assessor's Lot 48 Assessor's Plat Village of Prairie du Sac (Being part of Frac.4, Sec. 36-10-6)
		Emma A. August A.		Mrs. Beryl Krueger	L.Cont.	June	16	1:00	РМ	.443	Part Block 3, Vil. of Abheman, now Rock Springs.
	HOERNEMANN	Joyce M. Carl H.		Baraboo National Bank	355408 Mortgage			1:45	PM	8 270	Lot 10, Blk 1, Remington, Jacobs, Thomas & Prentice Resubdivision, City Baraboo (Being Part NW SE 36-12-6;)
	HORSTMANN •	Emma A. August A.		Mrs. Beryl Krueger	355468 W.Deed	1967 June	29.	9:50	AM		Pt: Blk 3 Village of Rock Springs.
	HOMEWOOD		Lillian J.	,	355621 ill Sale Lea 356000	1967 se Juli	v 11	Jı:20	РM	338	Apt 3 Bldg 1, Bluffview Courts, Town of Sumpter  Description of real estate in Vol. 336 Page 447 & 449.
	HOLZHAUER	• .	Mary E. Rahsom C.	Baraboo National Bank	Mortgage	Aug.	3 2	2:00	PM	544	Lot 5, Block 6, Moore & Drown's Add. City Baraboo.
	HOPPE	Carol F. John A.	•	State of Wisconsin Conservation Commission	356063 <b>W</b> .C.Deed	1967 Aug.		8:30	AM	338 463	East 40 feet Lot 5, Block 4, Edna Park, Devils Lake State Park; Sec. 24, TllN, R6E;
	HOLDERMAN	Cyril	Ruby	Hubert V. Thompson, etux	356089 L.Cont.	1967 Aug.		8:30	AM_	338 481	Town of Woodland Part Was SwaN Pt NEAW 4; SEAW 4; Part Elaw NEA Part
	HOLMBERG	E. R.	Rosella	George C, Paulson, etal	356121 Satn•	1967 Aug.	15	8:30	AM	2l <sub>1</sub> 1 652	Volume 187 of Mortgages on page 40
	HOLMES				_ 356160 Land_Conta	1967 Aug.	17	11:30	AM	338 5 <b>68</b>	Pt: NE%_SWM Sec. 4, TION R7E.
	HONER	Helen Cork	· · · · · · · · · · · · · · · · · · ·	Kenneth_Radtke	_356179 _W.Deed	1967 _Aug.	18	2:05-	PM-	338  586 <sub>-</sub>	All Outlot 3 & Lot 12 Blk 2, Post & Hoxies Add to XXXXXXXXXXXXXXXXXXXXXXXXXXXXXXXXXX
	HOOVER.	•	Rosa Lee Myrle G.	Dewey E. Beardsley	356211 L.Cont.	1967 Aug.	21	2:55	PM	338	/Except 15 feet off north end.  Lot 1 Block 1, Thomas' Second Add., Baraboo,
	HOLLY, Estate	Henry		Esther A. Holly	356247 Fin.Jdgmt.	1967				338 - 656	N는 NWA; SWA NWA Sec. 3 TION RLE; Also S는 SWA Sec.
	HOMMEL	des standardsvellerenderer vir septem	Sharon I.	Baraboo Federal Savings at Loan Association	d 356384 Mortgage	1967 Aug.	31		l i	242 136	Pt: Lot 10, Rlk 4, W.H. Jacob's Sub. City of Daraboo
	HOFF	Helen Edward C.		Farmers & Merchants Bank	356588 Mortgage	1967 Sept.	15			242 323	(Lot 2, Certified Survey No. 39) Part Ass. Lot 283, City of Reedsburg ETC
i • II	HOFFMAN ·	Cyril J.	Velma	Lester H. Krueger, etux	356724 W.Deed	1967 Sept.				339 348	Lots 1 & 2, Blk 6; Lots 9, 10, 11, 12, Blk. 7; Dells Manor, Unit One, Village of Lake Delton.
: - ii	HOWLAND		Maxine Vern	Montello State Bank	356788 Mortgage	1967 Sept.				242 48 <b>1</b>	Part SE4SE4 Sec. 33, Tl3N, R6E;
	HOWLAND .	of the second se	Maxine Vern	Lester E. Ebsen, etux	356789 Mortgage	1967			1	242	Part SE SE Sec. 33, Tl3N, R6E
	HORN	Betty L.	·Robert E.	Administrator of Veterans' Affairs	356881 Mortgage	1967 Oct.				242 546	•
	HOL LOWAY	Bernard A.	Sylvia	Robert L. Brown, etux	357019	1967 Oct 1967				339	Part NE <sup>1</sup> Sec. 3, TllN, R6E;
	HOLZINGER	Eunice H.	Kurt K.	Marvin B. Hills, etux	357135 L.Cont.	1967 Oct.				340	Part Assessor's Lot 199, City of Reedsburg; Part Assessor's Lot 200 & 201, City of Reedsburg.
	HOW LAND	Alfred	Ruth	K. L. King	357230 W.Deed	1967 Oct.				340	SW4 Sec. 13; NaW4SE4 Sec. 13; Part Saw4SE4 Sec.
	HOLTON	Clarence H., Deborah L.		First National Bank and Trust Company of Baraboo	357340 Mortgage	1967 Nov.	2 3			2)13	13; A11 Tl3N, R2E; Pert NE SE 4 Sec. 21 -13-5; NESE; SESE; Sec. 22, Tl3N, R5E;
i	HOYDA	Elizabeth Antoinette E	THE PROPERTY OF THE PROPERTY O	Melvin E. Holton, etux	357339 W.Deed	1967 Nov.		3:20	PM	340	Real NE 4 SE 4 Sec. 21, T13N, R5E;
	OFFMAN .	Gertrude A.		Minna_Koerner	357894	1967				341	Lot 26, E 20 ft Lot 27, Lot 51, Lots 52, 53, 66, 67 & 68 First Add to Lakewood Park Sub Tn. Baraboo
i ii	HOKANSON	James	Mary	The Reedsburg Bank	Q.C.Deed 357967 Mortgage	Dec. 1967 Dec.	1 1		1 1	244	Part of Lots 7 & 8, Block 15, Original Plat, Reedsburg; Pt Lot 1 Elk 15 Orig Plat-Reedsburg.
	HOLLINGER, Etal	A.L. Jr.	Lucy H.	Lawrence Eberle, etux	358119 Agreement	1968 Jan•	1 1		1 1	37.1	Volume 271 of Deeds, On Page 3 (Land Contract) Volume 296 of Deeds, on Page 670 (Agreement)
	HOEGE	Gladys	Maurice	Arthur J. Biesek, etux		1968	"		j. i	341	Parcel of land in Sec. 11, Tl2N RLE.
	OFFECKER	Elwood		Anna Terry, etal		1968				244	Volume 196 of Mortgages on page 275
	HOTTMANN	Eleanor	-	State Bank of Spring Green	358341	1968	1 1		1 1	244 274	Part Lot 2, Block 19, Village of Spring Green Being part of SE4 SW4, Sec. 7-8-4;
	HOPWOOD	Kenneth N. Billie J. Earl E.	•	Farmers St. Bk. of Sp. Gre	358355	1968 Jan.			1 1	2111	Lot 1, Block 1, Except the W 10 feet thereof, in Leeson & Parr's Add. to Vil. of Spring Green.
	HORNE		Loraine C.	Farmers & Citizens Bank	358370 Mortgage	1968 Jan.	1 1		1 1	244	Lot 2, Block 4, Steidtmann's Add., Vil. Sauk City.
	HOLDRIDGE	Serald R.	1 to residence of assessment the all states with the Part of the P	Ronald W. Loether, etux	358807 W. Deed	1968 Mar.			11	342	Lot 7, South 39 feet Lot 8, Block 47, Original Plat, Village of Sauk City.
	Estate OFFECKER,/By Adm.	Hazel M.		Sue A. Wenz	359103	1968 Mar.	i i			245	Volume 120 of Mortgages on page 329.
	Estate HOFFECKER/By Adm.	Hazel M.		Sue A. Wenz, etvir	359104	1968 Mar.		•		21,5	Volume 142 of Mortgages on page 212
	OMMEL, Estate	.,	William H.		359519	1968		J. 12. 1		343	Lot 7 & a strip of land 6 ft wide off the W side of
	HOLMES		Margaret William M.	Stanley N. Stallard, etux	359754 W. Deed	Apr. 1968 May	15	10:10	AM	220 343 452	Part NE SW Sec. 4, TION, R7E;
	OTTMANN, Etal	Eleanor Kenneth	Vella .	Donavon L. Nachreiner, etu	359778	1968 May		8:30		343	Pt: SE4 NE4 Sec. 12-8-3
11	HORNE	verment	Loraine C.	Farmers & Citizens Bank		1968 May 2	1 1	8:30	1 1	245	Lot 2. Block h. Steidtmann's Add., Village of
	HOFFMAN, Est.		Maude	Dorothy E. Krueger .	359855	1968		9:00		343	Sauk City, (Also land in Dane County) Part Lot 8, Block 40, City of Baraboo, for. Adams; Part SW4 SE4 Sec. 35-12-6;
	IOUSE, Etal	Bonnie Albert .		Marion Coy, etux	359876 W.Deed					343 555	Lots 1,2,3,4, & 5, Blk. 5, Village of Rock Springs original plat
	The second secon			1	.,, , 2000	120	<u>                                   </u>		1 1	777	

	FAULTLESS-RECORD-INDEX										H. C. MILLER CO. MILWAUKEE Y-8875Z
		RANTOR			1. NO. OF INSTRUMENT	DATE	OF R	ECEPTION	Ι,	. воок	
,	SURNAME	GIVEN NAMES	GIVEN NAMES L TO Z	GRANTEE	2. KIND OF INSTRUMENT	MONTH	DAY	HOUR PA	n .	2. PAGE	DESCRIPTION OF LANDS
		а то к				3000					
	HOMMEL, Etal		Sharon W. Villiam H. Jr.	Baraboo Federal Savings and Loan Association	359901_ Mortgage	1968 May	ا 21	2:45 PI	w   -	245 629	Lot 6; and Lot 5, except the E 20 feet thereof;
	HOLEMAN DOCK	Alice C.	ALLICATION III OF U	and north Abboota vion .	359907	1968	24	2 445 F1	. I	245	Block 3, City of Baraboo, formerly Adams.
	HOFSTAD	David L.		Farmers & Merchants Bank	Mortgage	May	27	8:30 A	**	634	Ass's. Lot 72, City of Reedsburg.
	HODDE E+-1	Carol F.		Danahar Watt and Dank	3600114	1968	١,	ו מבר וחו		246	
	HOPPE, Etal	John A.		Baraboo National Bank	Mortgage 360072	June     1968	4	4:25 PI	1	325	Part Lots 5 & 16; Block 35, City of Baraboo, for Adams Lot 2, Block 4, Steditmann's Addition, Vil. of
	HORNE		Loraine C.	James E. Berchem, etux.	L.Cont.	June	6	8:30 AI	M .	25	Sauk County, Being part SELSEL Sec. 1-9-6:
17771 A 1 1774 1 7 4 4 4 4 4 4 4 4 4 4 4 4 4 4	HORROWED B. Late		·	77	360142	1%8 j	İ	-	Ï.	344	Sauk County, Being part SE SE Sec. 1-9-6; Lots 7 & 8, Block 5, Jacob's Sub., of Part of
	HOFFEÇKER, Estate	Hazel M. Iva		Elwood Hoffecker	F.Jdt.	June 1968	11	9:45 <i>1</i>	M	79	Sec. 36, T12N, R6E; Pt NWNE 1-11-6; E+c
	HOLTON	CLARENCE		Patricia A. Holton	36011t0 W.Deed		11	9:15 4	ιм -	344 _ 76 _	Part NE4 SE4 Sec. 22, Tl3N, R5E;
reference of the first the first service with the first					360253	1968			ij.	246	
97, 111, 1 A) de 1011, 1/4 de 1001, 1 A 1/4 / 1	HOLBY	Duane J.	Reta Mae A.	The Reedsburg Bank	Mortgage	June   1968	18	1:00 P	M	197	Pt: N SW Sec. 3, Tl2N R4E.
	HOEGE		Robert L.	The Reedsburg Bank	360719 Mortgage	July	16	9:55 A1		523	Part NELAW Sec. 11, Tl2N, RLE;
The state of the s	SAN TANDER OF THE PROPERTY OF	The second secon			360886	1968			II	246	•
g op segmenter vertrere orderer is und state order i state parte a seen en en entre describer.	HOHL	Agatha .		Francis Hohl, etux	Satn	July     1968	24	9:50		674 345	Volume 195 of Mortgages on Page 234.
	HORNUNG		Leo	Carl R. Marquardt, etux	W.Deed		30	1:45 PA			Lot 12, Blk 22, Orig Plat Village of Sauk City.
				and and a standard growth	360990	1968				-345	
	HOUSE	Jane ·		Floyd D. Allen, etux	W.Deed 361079	July 1968	30	2:30 I	PM!	83	Note 1 & 2 Blk 5, Victory Heights, City of Baraboo
	HOLZMILLER	Herman		Fred Wilhelm, etal	Surveyor'sA			8:30 AM	,   -	-345  156	Pt: NE4 NW4 Sec. 19, TION R5E Pt: NE4 NW4 Sec. 19, TION R5E
The second section of the second section of the second section of the second section of the second section of the second section of the second section of the second section of the second section of the second section of the second section of the second section of the second section of the second section of the second section of the second section of the second section of the sec	ere, unacierrati i per michania Mercera (un seconda terr				361152	1968	1	Ì	_	345	SW4_Sec13; NV4 SE4_Sec13; Pt:_S\5_NW4_SE4
	HOWLAND .		Ruth	K. L. King	Q:C.Deed	Aug. 1968	.7_	8:30 AI		206	Sec. 13, all T13N R2E.
	HOSIG	Donald L.	Rita M.	The Farmers State Bank of Spring Green	361275 Mortgage	1968 Aug.	15	3:05	_    <sub>M</sub>	247 256	Part NE   SW   Part SE   SW   Sec. 8, T9N, RSE;
Table 1						1968	-/	) • • •   E	3	345	0 1114 5114 100 0 1114 100 0 0 17119 11119
•	HOFF, Etal	Florence		William L. Bonnell, etux	W.Deed	Aug.	22	3:30 PI		433	Lot 6, Blk 5, City of Baraboo, formerly Adams
		Eleanor		Dahami I w	361560	1968				345	
W white delicate when he also for a state of the state of	HOTTMANN, Etal	Kenneth	Vella Sharon W•	Robert L. Hottmann First National Bank and	Q.C.Deed 361630	Aug. 1968	30	8:30 A	M‼ !	539 2117	Fractional Lot 3, Sec.9, T8N R4E.
•	HOMMEL		William H. Jr	Trust Company of Baraboo	Mortgage	Sept.	5	9:10 A	M	605	Part Lot 3 Blk 6 Moore & Drowns AddCity Barabod.
I referencements to a recommendation of the set of a control control of the set of a set of the set	The real of the second of the	_		Lake Redstone Development	361649	1968	i			247	
and the second s	HOFFMAN	Betty J.	Norman L.	Corp.	Mortgage 361936	Sept 1968	5	3:30 P	М 🎚 . (	617	Lot 24, Kingfisher Add to Lake Redstone Sub.etc.
	HORNUNG	,	Leo	Robert P. Walsh	Easement	Sept.	24	8:30 A	М	154	Lot 11 Block 21, Original Plat, Vil. Sauk City.
A CONTRACTOR OF THE PARTY OF TH		77 79			361950	1968	i	_	ii	346 i	
·.	HOUSE, Estate	Earl F.	•	Elva B. House	Jdt-Sum.Set	Sept.	24	11:40 A	LM	3)'Y	W 4 rods Lot 4 Block 6, City Baraboo, For. Adams.
	HODGE, Etal	Earl .	Ruth	Albert Leverenz, etux	361959 W.Deed	Sept.	24	2:55 F	M	177	Part NW4 SW4 Sec. 9, Tl2N, R6E; Town Delton.
ingangan na manang manang menanggan menanggan penanggan penanggan penanggan penanggan penanggan penanggan pen Penanggan					362230						
·	HOLLENBECK, Estate	Josephine	Pauline	Hazel Hollenbeck	Jdt-SumSet. 362381	0ct.	4	3:30   F	'IM	387 <b>248</b>	Part Lot 4, Block 29, City of Baraboo, for. Adams
	HOUGH		Louis C.	Thorp Finance Corporation	Mortgage		ᅭᅧ	.0:15 AI		488	Part NENE; SENE; SWNE; Sec. 21, Tl2N, RLE; etc
					1	1968		İ	U ~~`	346	
Commission of commission of the second commiss	HOCHMUTH, Estate	Dennis	Robert	Hulda Hochmuthors Count	Sum.Set.Jdgr	t Oct    <b>1968</b>	15	10:10A	М.∦	570   <b>346</b>	Pt: Was Swa & Swa Nwa Sec. 7, Tl3N R3E.
	HOWE	Fred, Dolores	وا	Thomas Schiesser, etux	362461 W.Deed	0ct.	17	2;30 1	M		Part Lot 11, Lazy Acres Sub., Town Merrimac.
			Ruth	Baraboo Federal Savings	362492	1968			1	248	
e to the property of the separate of the second of the sec	HOADLEY		Lawrence	andLoan Association	Mortgage		18	4:00 P			Pt: Sec. 35, Tl2N R6E, City of Baraboo
	.HORSTMANN	Carl H.	Lila	The Reedsburg Bank	3621,85 Mortgage	1968	7.8	2:10 P	м	248	W fraction half SW4, SW frac. NW4 SE4 NW4; & NE4 NW4 all Sec. 6, TllN R5E.
Collections of the Park (1989) 1989 Providing the Assessment (1881) to the same of			DITIG.	'	362509	1968	1	1		564 <b>346</b>	Éta
No. of the second of the secon	HOOD .	Don		Julia Platt	Affdt.		21	11:20 I	M	648 248	Part Lot 9, Block 4, City of Baraboo, for. Adams.
	HOR STMA NN	Carl H.	Lila	Thorp Finance Corporation	362523 Mortgage	1968	27	4:55 PI	л II		W frac 1/2 SW14 SW frac.14 NW14 SE14 NW14; NE14 NW14 6-11-5
A CONTRACTOR OF THE CONTRACTOR			Pauline		362610	1968	ı	1	Ü	347	·
	HOUGH		Louis C.	John Fred Castner, etux	W.Deed		29	8:30 A	- 11		Pt: NE NE NE SEL NE Sec. 21, Tl2N RLE Tn. of Reedsburg
	HORSTMANN	Carl H.		R.S. & L. Consolidated Co-	362708	1968 Oct.	37	8:50 AM	11	347 128	Pt: NW Sw Sec. 33, Tl2N R5E, Village Rock Springs.
		Gladys M.		·	362752	1968	الدر	JU. HI	11	347	manus a su sa sa su su su su su su su su su su su su su
	HOLLER	Donald A.		Jerome J. Carmody, etux Sauk City	W.Deed	Nov.	4	10:30 A	11	160	Pt: NW cor NE NW Sec. 3, T8N R3E.
	HORN UNG	i	Leo	Farmers & Citizens Bank/	_363063 Mortgage	1968 Nov.	22	8:30 A	,	249	Lot 11 Plk 22 Original Plat Village of Sauk City.
The second of th	, ,	-	· <del>-</del> -		. 363203	1968	22	O. JO IAI	*1	301   347	LOUIT DIE ET OFFETHAT LIAO ATTIAGE OF DANK OTTY.
	HORNUNG		Leo	Robert P, Walsh	Easement	Dec 1968		8:30 A	ш.		Lot 11, Blk 22 Orig Plat Village of Sauk City.
	HOLLOWAY, Etal	Karen Ann		Leonard H. Kurz, etux	363251 W.Deed	1 1		1:15 AM	<sub>4</sub>	347 583	Land in W. H. Jacob's Sub., City of Baraboo.
					363258	1968				347	Lots 1, 2, 6, 7, 8, 9, Block 11, Village of
The second of th	HOUSE	Agnes		Vernon F. LaMar, etal	W.Deed	Dec.	9	4:00 P	M∥	588 347	Dell Creek.
	HOUSE .	A'ano a		Vernon F. LaMar, etal	363260 Q.C.Deed	Dec.	٥	4:00 P	м	590	Lot 4 & 5, Block 14, Village of Dell Creek.
and the second of the second o	, 1000	Agnes		Construction	363261	1968		4.00	•••	347	
Min office a graph was as a graph was	HOUSE	Agnes		Agnes House .	Affidavit	Dec.		4:00 P	*1	591	Lots 4 & 5, Block 14, Village of Dell Creek.
	Wom all			D	363323	1968	,	J. 60		347	
	HODGE	Earl W. Gerda T.	Ruth E.	Francis C. McNamara, etux First National Bank and	W.Deed 363380	1968 I	ן טו	1:20 F	Mi II	61.1 249	Pt: NW4 SW4 Sec. 9, Tl2N R6E, Town of Delton.
•		George G.		Trust Company of Baraboo	Mortgage	Dec.	19	11:30 A	M	527	Part W2 Sec. 15, Tl3N, R6E; etc
	HOFMANN	Gerda T.		Manahall Hamaida atau	363385 Mort gage	1968 Dec	סר	), TO B	M .	5 <u>7</u> 19	NE 1 NW 2 Sec. 26-13-6; NE 1 NE 2 Sec. 27; NW 2 NW 2
		George G.	•	Marshall Harrison, etux Baraboo Federal Savings	Mortgage 363654	1969	ן עד	4:10 P	LI	531 249	Sec. 26, in 13-6; SE4SE4 Sec. 18, Part Sw4 Sw4 Sec. 17, TllN, R5E
	HOLVERSON	Delores D. Delmar L.		and Loan Associa tion .	Mortgage	Jan.	20	4:25 P	M	720	Also Certified Survey Lots; See Record.
			as J.,Frederi		363714	1969		_	Ĭ-	_348_	Village of Delton Now Vil.Lake
A COMMITTEE CONTRACTOR OF THE SECOND CONTRACTO	HOFFMAN, Etal Charles D.	,Francis V.,	Walter F.,	Hoffman Enterprises, Inc.	_0.C.Deed _	1 - 1	1	1:30 P	н		Lot 8 & E vacated alley on W line Blk 68/ Delton
	HORSTMAN		Marilyn D. Lester L.	Donald Jerome Gaetzke	363776 W.Deed	1969 Jan	30	-2:55 PI	_ ∥-	348 361	Pt: SW4 NE4 Sec. 8, Tl2N R6E.
The second secon		Eleanor			36386 <u>L</u>	Jan. 1969	أرر	8.30	.   -	348	vî tê de Militari
	HOTTMANN, Etal	Kenneth,	Vella	Raymond W. Koch Professional Development		Feb. 1969	1	8:30 AI	1	450	Part SE NEW Sec: 12, T8N, R3E; Pt NENE 12-8-3;
	HOMMEL, Etal		William H. Jr	• Association, Inc.	Agreement	Feb.	26	8:30 AM	1   -	348 604	Lots 21 to 38, inclusive, First Add. to St. Clare Acres Sub., Baraboo, etc
22	HOEGE		Reta Mae A.	The Reedsburg Bank	364130	1969	ĺ			250	And the state of t
	110000		Robert L.	TITE HEERDONIE DANK	Mortgage	Mar.	4	8:30	- IA	427	Part NE W Sec. 11, T12N, RLE;

10**-**B

	-FAULTLESS-RECORD-INDEX				1						H. C. MILLER CO., MILWAUKEE, Y-88757
	SURNAME	GIVEN NAMES A TO K	GIVEN NAMES L TO Z	GRANTEE	I. NO. OF INSTRUMENT 2. KIND OF INSTRUMENT	<del>[</del>	OF R	HOUR	PART DF DAY	1. BOOK 2. PAGE	DESCRIPTION OF LANDS
	HORSTMAN		Marilyn D. Lester L.	Baraboo Federal Savings and Loan Association	Mortgage	1969 Mar. 1969	10	4 <b>:</b> 25	PM		Part Sw NE Sec. 2, Tlln, R6E; City Baraboo.
	HOOKS		Zelpha Milton	Gordon C. Janney, etux	36կ277 L.Cont. 36կ4կ2	Mar.		2:55			Pt SESW; NESW, NESE, NWSE, SWSE, SESE, 23-9-5 with exceptions;
	HOPPER	Joan ₩•		William D. Hanger, etux	W.Deed 364546	1969 Mar. 1969	28	8:10	AM	349 281 349	Part NE 1/4 NE 1/4 Sec. 35-12-6;
.	HŒŒ	Arleen	Stewart	Carol V. Beckius	W.Deed 365050	Apr.		9:45	AM		Part. NE 4 NW Sec. 11, Tl2N, R7E;
	HOLBY	John G.	Madeline L.	Donavon G. Holby, etux Veterans Administration,	W.Deed. 365051	May 1969		9:30		59 251	Lot 3 Blk 1, Apker's Add., Vil. of LaValle.
		Donavon G.	Veronica A.	by Administrator	Mortgage 365123	May 1969		9:30		377 350	Lot 3, Block 1, Apker's Add., Vil. of LaValle.
	HOTTMANN, Etal		Robert	Patrick Mommaerts, etux	365118	1969		2:10	1	350	Pt: NE Sec. 6, T8N R5E, Town of Troy.  Village of West Baraboo
	HODGSON	Gordon W. : Evelyn S. Edward V.	Vesta P.	Edward G. Lybek, Sr.etux  Harold Weber, etal	W.Deed 365171 W.Deed	1969		1:40	1 1	350	Lot 10 Pt: Lot 9 Blk 14, Village of Lyons, now/ Part SE4 NE4 Sec. 12, T8N, R3E; Town Spring Green
		Dolores C.	Lawrence L.	Lyle R. Kuhnau, etux	365226 W. Deed	1969		3:55		350	Part NW4 SW4 Sec. 11, T9N, R6E;
	HOHL	Agatha		Harold L. Capener, etux	_ 365260	1969		4:45		350	Lot 10 Blk 29, City of Baraboo, formerly Adams
	HOLZMILIER	Fern I.		Robert L. Brown, etux	365470 W.Deed	1969 June	1	3:15	1 1	_350 453 251	Pt. SW4 SE4, Sec. 34, T 12 N, R 6 E.
	HOCH, Etal	Evelyn Edward V.	(	Farmers State Bank of Spring Green	365509 Mortgage	1969 June	1	4:00	1 1	.737	Part SE 1 NE 2 Sec. 12, T8N, R3E; Town Sp. Green.
	HOFMEISTER .	Jeanette:	Willis D.	Helen M. Kahler	365534 W.Deed	1969 June	9.	8:30	AM	350 500	S <sup>1</sup> 2 SW <sup>1</sup> 4 Sec. 7, Tl3N, R2E; Roadways in NVSW Sec. 7; and SENW Sec. 7 and across SWNW Sec. 7;
	HOOKER, Etal	Donald	Marie A.	Helen M. Kahler	365535 W.Deed	1969 June	9	8:00	АМ		NW Sec. 18, T13N, R2E; Part NESW Sec. 18, T13N, R2E;
	HOEGE	Gladys	Maurice	Dale Hoege	365804 W.Deed .	1969 June	. 25	3:50	PM	1 1	Pt: NE4 SE4 Sec. 11 T12N R4E.
	HOLDERMAN .	Cyril	Ruby	Hubert V. Thompson, etux	W.Deed	1969 July	1	8:30	ΛМ	110	Land in the Town of Woodland. Pt: Wa Swa NEW, Pt: NEW NWA; SEW NWA; EL NWA NEW; Etc.
	HOLES	verxxxx.	XXXXXXX	ngracionaln Kalana kadarachnakka kanaaraga	x x x x x x x x x x x x x x x x x x x	11969 1969			1 1	XXXX XXXXX 252	XXXXXXXXXXXXXXXXXXXXXXXXXXXXXXXXXXXXXX
	HOEGE, Etal .	Dale R.,		Farmers & Merchants Bank	Mortgage	July			! !!	402	Assessor's Lot 195, Ass. Plat, City Reedsburg.  Lot 12 & N 17 ft Lot 11 Blk 1, Village of Spring
	HOCKING		Pauline	State Bank of Spring Grear	Mortgage 366180	1969 July <b>1969</b>			1 1	.532 351	Green.
	HOCKING	• .	Pau <b>line</b>	Goplin Realty, Inc.	W.Deed 366289	July 1969				317 351	Part NEANWA Sec. 18, T8N, RLE;
: I	-	Albert E.	- ,	Helen Kirchstein	Q.C.Deed	July 1969 Aug.	23	9:40	AM	253	Land in the Village of Sauk City.
	,	Arlene M.		Farmers & Merchants Bank	366870	1969				352	Part SW4 NW4 Sec. 34, T13N, R5E; Town Dellona Part W2 SE4 Sec. 13, T8N, R3E; Part W2 SE4 Sec. 13, T8N, R3E;
5		H. J.		Herman J. Hovelsrud	Affidavit 366920	1969		9:50		352	
,	HOLZMILLER, Estate		Ralph W.	Golden E. Holzmiller		1969				352	Pt: Lot 1, Blk 7, Titus' Add to City of Reedsburg. Pt: NEW SEW Sec. 21, T13, R5E.
	HOLTON HOLDERMAN, Etal		Melvin Selma	Sauk County  Emil Zellmer	Hwy.Conv.	Sept 1969 Sept				352	Pt: Lot 4, Blk 7, City of Baraboo, formerly Adams.
		Catherine Ki	1	General Telephone Company of Wisconsin	-367213	1969 Sept	l		1 1	352	
	HOSIG, Etal	Doris		Denman Kramer, etux		1969 Sept.	29	4:20	PM	538	Part Assessor's Lot 30, Vil. of Prairie du Sac. Part SW4 SE4 Sec. 36, TlON, R6E.
	HOADLEY	· · · · · · · · · · · · · · · · · · ·	Ruth, Patsy f Lawrence W.	C.Doneen Vorndran	367286 W.Deed	1969 Sept.	30	3:25	PM	352 578	E 16' Lot 8 & W 34' Lot 9, Blk 12, Moore & Drown's Add to City of Baraboo.
		Juliana P. John M.		State Bank of Wonewoo	367372 Mortgage	1969 Oct.		9:15	1 1	253	N <sub>2</sub> SW <sub>4</sub> Sec. 15, Tl-3N R2E.
الم المام المام المام المام المام المام المام المام المام المام المام المام المام المام المام المام المام المام	HOFF	Betty J.	Landon E.	Farmers & Merchants Bank	367362 Mortgage	1969 0ct	. 8	8:30	AM	253 533 352	Pt: SW Sec. 35-12-6.
	HONER	Helen R.		Raymond J. Bohen, etux	367406 W.Deed	; ;	13	8:50	Ам	678	Part Lots 2 & 3, Blk. 6, Titus' Add-City Rdbg.
	HOOKER	Donald		Jesse J. Garner	367434 Affidavit 367435	1969 Oct. 1969	14	-9:40	АМ	352 · 706 253	NW4 Sec. 18, T13N R2E & Pt: NE4 SW4 Sec. 18, T13N R2E, etc. NW4 NW4 Sec. 11, T12N R7E; Pt: NE4 NW4 Sec. 11 T12N
			Stewart 0.	Wisconsin Finance Corp.	Mortgage	0ct. 1969	74	10:30	1 1	582 353	R7E
	OFF	Petty J.		Farmers & Merchants Bank	Mortgage 367732	0ct. 1969	17			. 621 353	Part SW4 Sec. 35-12-6; SW4 Sw4 Sec. 7; Pt:NE4 NW4 Sec.18; Pt:NW4NE4 Sec.18
	OLLFELDER, Etal	Gladys M.	Marie	Ernest H. Laseman, etux	W.Deed 367754	Nov. 1969		11:00		257 254	Pt: SE4 Frac.NW4 Sec.18 all T9N RLE.
	HOLLER	Donald A.		State Bank of Spring Green	367934	Nov. 1969	7	8:30		353	NE W 12 Rods off W Side NWNE; Sec. 3-8-3; NW corner Sec. 18-8-4; Lot 12 Block 8 of the Village of
	HOCKING, Estate	Esther				Nov 1969					Spring Green.  SELSE Sec. 25-9-4; Pt; SISWIA Sec. 30-9-5; NWIA SEL SEC.
		Jean Bernardi	•	Calvin J. Schneller, etux Bank of Wisconsin Dells	W. Deed 367980 Mortgage	1969 Nov.	24	1:00 8:00	AM	254 204	Sec. 13-9-4; Pt: Swa NE Sec. 13-9-4, etc.  Part Swa NE Sec. 4, T13N, R&B
A Company of the	HONER	Catherine		Michael Honer, etal .	368035 W.Deed	1969 Nov.			1 1	353	SWNE 20-10-3; NENE E's SENE 19; SENE N'SE Pt SWNW NWNW Sec. 20, All TlON, R3E; (Life Estate)
,	HOCKING		Melvin J.	Roy Radel, etux	368150	1969		8:30		353	Pt: NW corner Sec. 18-8-4.
	HOUGH	David L.	Marcella	Gen. Telephone Co. of Wis		!!	11	8:30	1 1	353	Part NE 4 NE 4 Sec. 6, TllN, R3E; Town Washington.
*	HORTON	Barbara R. Charles M.		Mrs. Myrtle Ingles	Mortgage	1970 <b>J</b> an•	6	11:30	AM	<del> </del>	Part SWSE Sec. 1-9-6;
15 (2) (2)	HOPPE		Martha M. Lee C.	The First National Bank of Portage	368575 Mortgage	1970 Jan.	.16	2:10	PM	254 585 354	Pt:NE% Sec. 35, Tl2N R6E, City of Baraboo(Pt:NW NE% 35-12-6)
		Gladys	Maurice	City of Reedsburg	368595 W•Deed	1970 Jan.		8:30	AM		Pt:NW NEL Sec. 14, T12N R4E.
	Company of the compan			•	1	ļ!					

11	_ FAULTLESS RECORD INDEX		ľ						1)		Hr Gr MILLER CO., MILWAUKEE - Y-98757
	G	RANTOR GIVEN NAMES A TO K	GIVEN NAMES L TO Z	GRANTEE	1. NO. OF INSTRUMENT 2. KIND OF INSTRUMENT	MONTH	OF RI	ECEPTION HOUR	PART OF DAY	1. BOOK 2. PAGE	DESCRIPTION OF LANDS
	HOTTMANN, Etal	Evelyn	Robert	Scotbar Enterprises, Inc.	368616 W.Deed 368665	1970 Jan. 1970	21	2:40	PM		Pt: NE <sup>1</sup> 4 Sec. 6, T8N R5E, Town of Troy.
	HOCH, Etal	Edward V.		Bank of Spring Green	Mortgage 368752		27	1:35	PM	254 652 354	Pt: SE4 NE4 Sec. 12, T8N R3E Tn of Spring Green Lots 7, & 8, Mirror Lake Park, being Part NE4 NE4
-	нох	Elsie M.	Walter C. Sharon W.	Rose M. Colvett The First National Bank &	W.Deed 368854	Feb.		1:45	PM	398	Sec. 29-13-6; Lot 7 & Pt: Lot 8 Blk 32, City of Baraboo
	HOMMEL		.William H. Jr	Trust Company of Baraboo	Mortgage	Feb.		2:10	41	67 (	Pt: SW4 SE4 Sec. 35-12-6)
	HOENINGER HOLSTLAW, Etal	Betty	William H.	Demetrios Laskaris, etux Gen. Telephone Co. of Wis.	12 Jand Cont. 369087	1970		3:35		354	Pt: NEW SEW Sec. 9, TI3N R6E, City of Wis. Dells
		Bernard		Corp	369159	Mar. 1970		8:30		68 <b>7</b> 355 65	Part SW4NE4, Part SW4NE4 Sec. 3, TlON, R3E; Pt:W2 SW4 Sec. 7, Tl3N R3E.
	HOCHMUTH HORN	Hulda Betty L.	Robert E.	Lake Redstone Development/ Ronald M. Weitzel, etux	369328 W.Deed	1970 Mar.		8:00		355	Pt: NW4 NW4 Sec. 7, T9N R4E
	HOOD, Estate	,	Robert J.	Evelyn B. Hood	369346	1970				355	Pt: Lots 1,2, & 3 Blk 21, Village of Spring Green.
	HOMMEL, Etal	Angel of the Police of the Court of the Cour	Sharon W. William H. Jr		369387 Mortgage	1970 Mar.	l i			255 338	Lots 34,35,36, First Add. St. Clare Acres Sub.,  Baraboo; Pt Lots 5,6, Blk 3, Baraboo, for. Adams.
	HOLZINGER, Etal	Eunice Kurt Karl		Howard W. Kimball, etal	35015 Fin.Stmt.	1970 Apr.	6.	.8:30	AM	FILED	Restaurant equip for Howie's Drive-In located on Pt: NW SE Sec, 9, T13N R6E-See personal prop.file. Lots 34,35,36, First Add. to St. Clare Acres Sub.
	HOMMEL, Etal		William H. J. Sharon W.	The Reedsburg Bank	369476 Mortgage	1970 April		11:35	AM	403	Pt. Lots 5,6, Blk.3 Baraboo Form. Adams, etc.
	HOLIER	Gladys M. Donald A.	MANAGEMENT OF SEPARATE FINE WINDOWS STREET, SEPARATE FINE OF SEPARATE	Gen. Telephone Co. of Wis.	369722 Easement 369733	1970 Apr. 2 1970	2	8:30	MA		t: NE WARE WARE THE NEW SEC. 3, T8N, R3E.
	HOOD	Beulah E. Harry		Gen. Telephone Co. of Wis.			22	. 8 <b>:</b> 30	AM	355 569 356	Pt: SE <sup>1</sup> 4 SW <sup>1</sup> 4 Sec. 29, T9N, R3e.
	HOEGE	Gladys	Maurice.	Raymond E. Zobel, etux		May 1		10:50	AN	246 356	Part Sec. 11, T12N, RhE. See Record
	HOLMES, Estate	George H.	Sharon W.	Myrtle T. Holmes	Jdgmt,Sum.Se 370874	t June	9	11:25	AM	633	Lot 2 Block 11 Moore & Drown's Add. City of Baraboo. Pt: Lots 5 & 6 Blk 3, ity of Baraboo, formerly Adams
	HOMMEL, Etal		William H. Jr	Martichick, Inc.=	Lease 371097	July 1970		11:10	l,	210 .357	Pt: Lots 5 & 6 Blk 3, City of Baraboo, formerly Adams SW SW SW Sec. 33, Tl3N, R2E; SE SE Sec. 32, Tl3N,
	HOLDERMAN	Cyril	Ruby	Frank Divita, etal	L. Cont.		•	.8 <b>:3</b> 0.		. 410 35 <b>7</b>	R2E, Town of Woodland, also Land in Richland Co.
	HOUGH	David	Marcella	Gerald O. Olson, etux Branigar Lake Properties	W.Deed 371321	Aug. 1970		8:30	- 1	_357_	Pt: NE NE Sec. 6, TllN R3E, Tn of Washington
*	HOCHMUTH HOLTON	Hulda	Molecia F	of Wisconsin, Inc.	W. Deed 371417	%ug. 1970		1:30		357	Pt: SW SW SW Sec. 7, Tl3N, R3E. Pt: NE SE, Sec. 21, Tl3N R5E, Town of Dellona
	HORENBERGER	Deborah Hattie		Sauk County Sauk County	Hwy.Conv. 371401 Hwy.Conv.	Aug. 1970		3:10 3:10	-	357	Pt: SW4SW4 NW4SW4 Sec.12, T12N R6E, Town of Fairfield
	HOMMEL, Etal		Ray Sr. Sharon W. William H. Jr.	_	371453 Mortgage	1970 Aug.	14		- 1	257	Lots 34,35,36 First Add to St. Clare Acres Sub. Baraboo Pt: Lots 5 & 6 Blk 3; Pt: Lots 5 & 6 Blk. 3, Baraboo (Adams
	носнмитн	Hulda		Wisconsin, Inc. Branigar Lake Properties o	371617 W.Deed	1970 Aug.	25	4:10		358_ <u> </u>	Pt: Was Swa Sec. 7, Tl3N R3E Township of La Valle.
•	HOMMEL		Marcia D.	William H. Hommel, Jr.etw		1970 Sept	3	2:50	РМ		Lot 7 & Pt: Lot 8 Blk 32 City of Baraboo, for Adams,
	HOMMEL, Etal		Sharon W. William H.Jr.	The Reedsburg Bank	- Assignment	1970 Sept	.9	8:30	AM	. 336	Pt: Lots 5 & 6 Blk 3, City of Baraboo, formerly Adams Pt: Lots 5 & 6 Blk 3, City of Baraboo formerly Adams
	HOERNEMANN	Joyce M. Carl H. Alice C.		The Baraboo National Bank	371877_ Mortgage rg _371920_	1970 Sept.	10	1:45	PM		Lot 10, Blk: 1, Remington, Jacobs, Thomas and Prentice Resub. City of Baraboo, etc.
	HOFSTAD , , ,	David L.	•	Farmers & Merchants Bank,		Sept. 1970	14	8:30	AM	358	Pt:NW% Sec. 10, Tl2N RLE. Assignment of Land Contract
•	HOLZHUTER	Dale	Yvonne		Assign.L.C. 371993	Sept.		11:15	H	424 358	Volume 355 of Deeds on page 346. South 35.2 feet of the West 5 of Lot 3, Block 1.
	HOFFMAN	Francis N. Iva Clarence	Mary B.	Robert O. Williams, etux Anita L. Watkins	372057	1970		8:30		<u>443</u> 358	Friede 's Addition to the City of Reedsburg.
	HOLTON HOOVER	ATALOHOG.	Rosa Lee Myrle G.	Dewey E. Beardsley	W.Deed 372071 W. Deed	1970	1 1	8:30 3 1:35	li li	350	Pt:NE SE Sec. 22, T13N R5E. Lot 1, Block 1, Thomas' Second Addition to Baraboo, EXCEPT 15 feet of the north end.
and the second of the second o	HOE NDER VOOGT	Jay	Shirley M	-	372178 Mortgage		1 1	1:35 ) 4:05	- 11		SE <sup>1</sup> 4 SW <sup>1</sup> 4 Sec. 31, Tl3N, R2E.
	HONE, Estate	Harold N.	_	Vivien M. Hone	372286 Cert.Term.	1970 Oct.	8	8:30	M	358 676	SWANWA Sec. 23, Tlln, R5E; Pt: NWANWA Sec. 23, Tlln, R5E; Pt: NEANWA Sec. 23, Tlln, R5E, etc.
	HOEŒ	Gladys	Maurice	David Earl Hoege, etux	372359 W. Deed	1970 Oct.	15	8:30	AM	359	Pt. NE SE Sec. 11, T12N, R/E.
	HOFFECKER	Elwood		City of Baraboo	372361 W. Deed		15	9:45		359	Pt: SW SE Sec. 36, Tl2N, R6E, W. H. Jacob's Sub City of Baraboo; Pt: NW NE Sec. 1, TllN, R6E.
	HOUCK	Bowen D.		Elgie DeVolt	372399 Affidavit		19	8:30	AM		Affidavit regarding name variance, see record.
	HOUSNER, Estate		Minnie	Richard E. Housner, in Tru Baraboo Federal Savings	li -	1		8:30	ΑM	359 61	Will, Certificate of Probate, see record.  formerly Village of Lyons
- · · · · · · · · · · · · · · · · · · ·	HOLLOWAY	Allen H.	Shirley A.	and Loan Association	372525 Mortigage 372635	1970 0ct. 1970	27	11:45	ΛM	258 138 359	g 99 Ft Lots 11 & 12 Blk 12 Village of "est Baraboo/
	HOEGE	Gladys	Maurice	Raymond E. Zobel, etux .	W.Deed 372777	Nov. 1970		8:30		192 359	Pt: NF% SE% Sec. 11, T12N RuE, Sauk County.
- · · · · · ·	HOTTMANN, Etal	• • •	Robert Sharon w.	Scotbar Enterprises, Inc. First National Bank &	W.Deed 372956	Nov. 1970	12	9:00		301Pt 258	NE' NE', SE' NE', & NU' NE' Sec.6, T8N R5E, Tn. Troy Lot 7 Pt: Lot 8, Block 32, City of Baraboo, form.
	HOMEL	,	William H.,	r. Trust Company .	Mortgage 372963	Nov. 1970		2:20		359	Adams, Being Pt: SW4SE4 Sec. 35-12-6. Pt: W2 SE4 Sec. 31, T13N, R2E; Also Pt: SE4 SE4
	HOLAK	Ethelyn Dolores P.	Robert	Thomas J. McGill, Sr., et The Baraboo National Bank	.372987	1970		4:30 3:05	. 1	464 258 495	Sec. 31, T13N, R2E.  NE NW4; SW4 NW4 with exceptions; SE4 NW4; all  Sec. 16, T11N, R7E.
	HOLLAND	James D. Gerda T. George G.		General Telephone Company of Wisconsin		1970	טע. 1	8: 30		495 359	Pt: NE Sec. 27, T13N Rose Town of Delton.
		Donald O.	S. Margaret	Farmers & Citizens Bank	373008 Mortgage	1970 Dec.	1	11:00		258 505	Lot 3 Luck's Sub. Village of Frairie du Sac.
Committee of the commit	HOPPE		Martha M.	The First National Bank of Portage	373039 Mortgage	1970 Dec.		_8:30		258 539	Pt: NE <sub>4</sub> -Sec. 35, T12N R6E (Pt: NW NE <sub>4</sub> 35-12-6)
	,										

DO LOCATE NAME BY REFERENCE TO KEYTABLE IN FRONT OF THIS SECTION

10%D GRANTOR DATE OF RECEPTION NO. OF INSTRUMENT воок DESCRIPTION OF LANDS **GRANTEE** KIND OF INSTRUMEN GIVEN NAMES GIVEN NAMES A TO K HOUR 2. PAGE Pt: NW4 SW4; Pt: SW4 SW4; W2 NE4 SW4; all Sec. 7 1970 373158 Dec. 14 8:30 AM 600 HOUSNER, EST. BY EXEC. Minnie Junas Grosenheider, etuk W. Deed T12N, R3E. 1970 .359 .373204 Robert HOTTMANN, Etal Scotbar Enterprises, Inc. 16 11:30 Pt:NE4 Sec. 6, T8N R5E Town of Troy. W.Deed Dec. AM 632 Wisconsin 373378 1970 360 31 8:30 Power & Light Company AM 34 Margaret T Easement Dec. HOWLEY James 373481 W. Deed Barbara J. 1971 360 11 9:35 AM 111 Robert F. Lipman, etux Jan. TYOH Charles T. Lot 7 & Pt: Lot 8 Blk 32 City of Baraboo form. Adams 373654 1971 William H. Hommel, Jr., HOMMEI Sharon W. Lots 21 to 39 inclusive First Add to St. Clare Acres Sub. Baraboo.e W.Deed 227 Jan. Pt: NE SW Sec. 12 & E NW Sec. 12 & NE SW Sec. 12 & NE SW S 360 in Fac General Telephone .373685. 1971 Sec. 12, T13N, R5E, Town of Dellona Easement 8:30 AM 255 HOWIEY, by Attorney Elizabeth Company of Wisconsin Jan. 360 General Telephone \_37,3683\_ 1971 253 360 HOWLEY Pt: No SE4 Sec. 11, T13N, R5E, Town of Dellona. James P. Margaret Company of "isconsin Easement Jan. 8:30 AM Pt: NW SW & NW NW NW Sec. 12, T13N, R5E, Town 1971 General Telephone .373684\_ Easement 27 . 8:3d HOWLEY Margaret Jan. AM .. 254 James P. of Dellona. Company of Wisconsin Sauk City .373690\_ 1971 259... Lot 5 Blk D Carlyn Sub Vil. of Prairie du Sac HORAK Farmers & Citizens Bank, State of Wisconsin, Depart Mortgage\_ 27 1:50 being replat Blk 6 Jacob's Sub. in NW4 SE4 Sec.1-9 John L. Rosemary 277 Jan. Lot\_5\_Blk\_D\_Carlyn\_Sub.Vil.Pr.du\_Sac\_in\_NW4.SE4\_1-\$-6. \_373691 1971 .259. John L. ment of Veterans Affairs Rosemary NELNE'S Sec. 31 T37N BIR Price County HORA K Mortgage 279 Jan 1971 373768 HOPPE John A. The Reedsburg Bank 2 3:15 PM S's SW'4 Sec. 26-12-6, etc. Mortgage Feb. 374092 1971 Ralph H. Hornbeck, etux 4 HORNBECK, Etal Edna Satn. Mar. 2:10 PM 605 Volume 231 of Mortgages on page 340. Sharon W., Marche Prirst National Bank & Lot 7 & Pt: Lot 8 Blk 32 City Barabooformerly Adams 259\_ 1971 374175. (Pt: SW SE 35-12-6) Lot 3 Blk 6 Moore & Drowns Add City Baraboo w/except William H. Jr HOMMEL Trust Company of Baraboo 16 8:15 AM 672 Mortgage Mar. Sauk City .374220\_ 1971 SW<sup>1</sup>4 Sec.3; N<sup>1</sup>5 NW<sup>1</sup>4 Sec. 10 in T9N R3E. NE<sup>1</sup>4 SE<sup>1</sup>4 Sec. 21, T13N, R5E. NE<sup>1</sup>4 SE<sup>1</sup>4; SE<sup>1</sup>4 SE<sup>1</sup>5 HOUDEN, Etal Richard A. Farmers & Citizens Bank/.. Mortgage... Mar. 17 4:05 PM 711 Dorothy Clarence H. Deborah L First National Bank \_374312\_ 260 1971 25 and Trust Company of Baraboo Mortgag Sec. 22, T13N, R5E, with exceptions Mar. 30 HOLTON Melvin E. 374526 1971 Mortgage 1:25 PM 12 Marcella The Reedsburg Bank 196 No No NE Sec. 8, TllN, R3E. HOUGH David Apr. 374643. 1971 361 John J. Wehler, etux-The Production Credit 20 8:30 W.Deed HOUGH David Marcella Apr. Gertrud \_374717\_ 1971 except.all Sec. 5. T8N R5E. SE4 SW4;; SW4SE4 32-9-5, etc  ${\tt Mortgage}$ 22 1:40 PM Association of Baraboo 331 HOOKS Cletus Apr. Elsie M. .374762 ... 1971 260 State Bank of Cazenovia Mortgage Apr. 27 8:30 AM 363 Lots 3 & 4 Blk 8 Orig Plat of Valton In of Woodland. Kenneth D. HOLLOWAY 361 511 Gen. Gdn. 375005 of Rock Springs. 1971 HOSKINS, Incom. by Gdn. Deed May 10 9:30 Flossie Harry Hoskins .375272\_ .362 1971 .W.Deed 26 8:30 AM 11 Pt: Gov Frac. Lot 3 Sec. 15, T13N R6E HOUSE Marie Terrence Dee Deringer . May Dorothy 261 Baraboo Federal Savings 375378 1971 96 1 3:55 PM Pt: NE NE Sec. 3, TllN, R6E and Loan Association HOFFMAN Arthur Mortgage June 375405 1971 HOLLOWAY, Etal W.Deed Alma A. Danny L. Remhof, etux 9:00 AM W 39 ft Lots 1 & 2 Blk 4, Village of North Freedom. June Pt: My Sec. 1, T9N, RoE, Village of Prairie du Sac. 375447 1971 HOSIG, Etal Ernest 145 Denman Kramer, etal ffidavit June 3:30 PM Vol. 353 of Deeds page 527. Vol. 360 of Deeds page 30. 1971 375449 362 149 Doris 3 PM3:30 June Pt: NW NE Sec. 1, T9N, R6E, Vill. Prairie du Sa HOSIG, Etal Ernest Carl W. Regenberg, etal W. Deed . 375450. 1971 Doris Carl W. Regenberg, etal 150 362 HOSIG, Etal Pt:, NW & NW Sec. 1, T9N, R6E, Vil. Prairie du Sac. Ernest C. Deed 3:30 PM June 3 375556 1971 216 W. Deed June 9 11:45 AM Swasanwa Sec. 18; Nwasa Sec. 19, T9N, R3E. HOLLINGER, Etal A. L., Jr. Lucy H. Lawrence Eberle, etux .375705 261 1971 Pt: SW NW Sec. 18, T12N R6E Lot 12, Blk, 5 Hill's Add. Vil.Spring Green.Pt:NW SW4 Sec. 7, T8N, R4E. Pt: Lot 4, Blk. 10, Orig.Plat Roger W. The Baraboo National Bank HOBLER Kay. 21 9:50 1971 Vil.Spring HOOK, Estate Almon H. Catherine Hook dgmt.Sum.Set.June 29 9:40 AM 466 ..375860. Undivided one-third int. in & to: Lots 14, 15 and ||1971 362. HOSKING, Estate William 6. Block 11. Vil. Rock Springs, form. Ableman. Harry L. Haskins, etal in. Jdgmt. <u>June</u> . 375900 . 1971 Pauline State of Wisconsin Pt: SWANE'4 Sec. 21, Tl2N, RLE HOUGH, Etal Louis C. Easement 30 2:25 512 June 375959 Farmers & Citizens Bank, Mortgage July 2 1:40 PM Pt: SE4 NW4 Sec. 12, T9N R6E 535 HOLMES Fred 376176... 1971 261 724 **363** Rosella K. Volume 241 of Mortgages on page 680 11:45 AM HOLMBERG George C. Paulson, etal. Satn. 376382\_\_\_ July 14 E. R. 1971 HOUSE Jane P. W. Deed 185 Dennis W. Melvin, etux, July 21 2:50 PM South 66 ft. Lot 5, Block 6, City of Baraboo, form Lots 14, 15 & 16 Blk 11 Village of Rock Springs, Harry 376460\_ 1971 HOSKING, Etal Flossie Harry L. Haskins, etux W.Deed 376468-1971 HOLDEN, Estate Ruth A. John E. Holden 253 Land in Young, Perry & Stewart's Add, City of Reedsburg
363 Lots 6,7,8,13,14 & 15, Blk 14, Kingley's Sub. rder Sum.S. 376623.... 27 10:40 AM t July 1971 HOULE Adelène Earl W. Deppe, etux Land Cont. Aug 1971 8:30 AM Village of Lake Delton. 363 559 376924 Land in the City of Reedsburg - See Record. 20 9:55 AM HOLDEN . John E. Rudolf Renken, etal W. Deed Aug. Gerda T. \_377274 1971 HOFMANN, Etal George G. Farmers & Merchants Bank 8 | 1:20|PM|| 113 Lot 37 First Add. Hiawatha Dells Sub., Vil. Lake Delton. Mortgage Sept. Helene L. Clifford P. 377324 W. Deed . 364 165 1971 HOOD Pt: Assessor's Lot 30, Village of Merrimac <u>Carl T. Noller, III, etal</u> 377408 Branigar Lake Froperties 1971 263 Sept 15 9:45 AM 201 Joyce I. Willem of Wisconsin, Inc. Mortgage Lot 49 Staghorn Add Branigar's Dutch Hollow Lake S HOFMAN Beverly Louise .377605. 1971 364 24 11 40 AM 392 Pt: NE SE Sec. 11, T12N RLE HOEGE Dale Raymond Maurice Hoege, etux W. Deed Sept. .364 .37.7606\_ 1971 Pt: NE SE Sec. 11, T12N RLE. Maurice Hoege, etux 24 11:40 AM 393 HOEGE David Earl Lois W. Sept XXXX XXXX KXXXX XXXXXX ikumaxx xekxx knuxkkx mxemxam 1971 Tl2N, RLE. 28 3:00 PM Gladys Hoege Sept. HOEGE, Estate Maurice 377713 Mortgage 263 ЦЦ8 1971 Carol Farmers & Merchants Bank HOFFMAN, Etal 30 1:25 PM Pt: SE4SE4 Sec. 15, Tlln, R3E. Harold Sept Gerda T. 377808 1971 Reedsburg Pt: SE SW4 Sec. 9, Tl?N R6E, etc. Farmers & Merchants Bank Mortgage 6 8:30 AM HOFMANN George G.

	G	RANTOR			1. NO. OF INSTRUMENT	DATE	OF R	ECEPTION	1	ок	
	SURNAME	GIVEN NAMES A TO K	GIVEN NAMES L TO Z	GRANTEE .	1. NO. OF INSTRUMENT 2. KIND OF INSTRUMENT	MONTH	DAY	HOUR PA	III		DESCRIPTION OF LANDS
	HOULE	Adalene		Earl W. Deppe, etux	377984	1971 <sup>O</sup> ft <b>7</b> 1	15	2:00 P	36		Lots 6,7,8,13,14 & 15 Blk 14 hingsley's Sub.
	HORSTMAN		Marilyn D. Lester L.	Earl W. Deppe, etux Baraboo Federal Savings and Loan As	37 <b>6</b> 032 Mortgage sociation	1971 Oct.		1	20	53 590	Pt: SWANE Sec. 2, TllN, R6E, City of Baraboo.
	HOTTMAN		Robert L.		378038	1971	19		26	53 7_	Lots 5 & 6 Blk 6 Post & Hoxie'sAdd Vil. Spring Green.
	HOLZMILLER	Fern I. Herman	·	Gary D. Peterson	:	1971 Oct.	L	11:55 A	м 1	7 365 16	Pt: NWANE Sec. 22, Tl2N, R5E.
	HONER .	James Catherine	Otto, Michael	Malcolm Gissen	378158 Land Cont. 378249	1971 Oct. 1971	26	8:30 A		59	NEW NEW Sec.19; By SEW NEW Sec.19; NWW NWW Sec.20; Pt: SWW NWW Sec.20, all Tion R3E
***************************************	HOEGE	Gladys Doris		Sauk Corporation Carl W. Regenberg d/b/a	W.Deed 378383		28	4:40 P	<b>մ</b> ∥ 2	55 55 264	Pt: NE' SE' Sec. 11; Pt: SE' Sec. 11; NE' NE' Sec. 11; NE' Sec. 14; Sec. 11; Sec. 14; Sec. 14; Sec. 11; Sec. 14; Sec. 11; Sec. 14; Sec. 11; Sec. 14; Sec. 11; Sec. 14; Sec. 11; Sec. 14; Sec. 11; Sec. 14; Sec. 11; Sec. 14; Sec. 11; Sec. 14; Sec. 11; Sec. 14; Sec. 11; Sec. 14; Sec. 11; Sec. 14; Sec. 11; Sec. 14; Sec. 11; Sec. 14
	HOSIG, Etal	Ernest He <b>len</b>		Town and Country Builders	Pt. Release 378476	Nov. 1971	3	.3:25 PI	د ۱۱	55 64	Lot 14 First Add Regenberg Sub Pt: NW NEW 1-9-6/ Pt: Assessor's Lot 283 City of Reedsburg. Lot 1
	HOFF	Edward C.	0	Farmers & Merchants Bank	Mortgage378548	Nov. 1971	8	3:30 P		1 64	Blk. 7, Clark's Add. City of Reedsburg, etc.
	HOPPER		(Leake)	Clarence Kelly, etal	Mortgage 378557	1971		2:50 P	]3	69_ 65_	Land in the City of Baraboo- see record.
	HOWLAND, Etal		Roberta L.	Otis M. Larson, etux	W.Deed 37.8605	Nov. 197	1	1:20 PN	1 2	64	Lot & Blk 1 , Old Plat, City of Baraboo
	HOFF	Howmon	Ralph E.	The Baraboo National Bank Willard Kindschi, etux	Mortgage 378689 Affidavit	1971		8:55   A		865	Lot 7, Blk. 2, Litchfield Add. City of Baraboo.  : NE W Sec. 7, Tlln, R7E, Town of Greenfield.
	HOLZMILLER	Herman		General Telephone Company of Wisconsin	378855	1971		:30_A	اكــــا	20	Pt: Sw SE Sec. 12, T12N Rue Town of Reedsburg.
	HOLMES	George N. Dolores P.	Lucille M.		• · · ·	1971			2	64	
	HOLLAND HOHL	James D. Francis	Rosemary	The Baraboo National Bank Commodity Credit Corp.	47346	Dec. 1971 Dec.		3:25 PM	FT:	ΓΕΏ 10	NE NW4; SWANWA w/except; SEANWA all Sec.16,TllN,R7E H36 8 ring S W & S Bin, ladder, gravity spreader, etc in NE SE Sec.24, Tl2-13N R7E. Security Interest.
	HOWERY, Estate	-1011010			2000(0	1971			136	66 05	In NEW Sec. 24, 112-13N R/E. Security Interest.
· · ·		John W. Jr.	Lynn	Marion V. Howery Sauk City. Farmers & Citizens Bank/	379352 Mortgage	1972		3:30 AM		55	W NW4 Sec.4, T8N R5E lying N Hwy 60 w/except.
	носнмитн	Hulda				1972		8:30 A	30	66 20 .	A CONTRACTOR OF THE CONTRACTOR CO
	HOSIG, Etal	Doris Ernest		Carl W. Regenberg, etal	379557 Part. Rel.	1972		12:25	II	265	Sec. 1 T9N, R6E, Vil. Prairie du Sac. Vol. 261 Mtg
	HOFMANN	Gerda T. George G.		Village of Lake Delton	379719 Easement 379736		2	3:15 PM		57 5 <u>1</u>	t: SE4 SW4Sec. 9, T13N R6E Village of Lake Delton Pt: SE4 SW4 Sec. 9, T13N R6E Village of Lake Delton
	HOFMANN	Gerda T. George G.		Reedsburg Farmers & Merchants Rank	Mortgage	1972 Feb.		1:05 P	11	70	Pt: SE4 SW4 9-13-6. Pt: SE4 SW4 Sec.9, T13NR6E Pt: SE4 SW4 Sec.9, T13N R6E
	HOOKER	Daunnene	William Millie	Farmers & Merchants Bank	379756 Mortgage 379804	1972 Feb. 1972	7	10:00 A	1)	7	Wa NE Sec. 8 & Sa Swa Sec. 5; Na Nwa Sec. 8; SE SE SE Sec. 6; Pt: NE NE Sec. 7, all Till K5E.
	HOPPER		William J. Martha M.	Cheryl Kittelson DeThorne		Feb. 1972	Lo	12:25 P	и .	28	Land in the City of Baraboo - See Record.
	HOPPE	<u> </u>	Lee C.	The Baraboo National Bank				1:45 P	н .	34	Pt: WanE Sec. 35,-12-6.
,	HOLSAPLE		Zelda	Lloyd D. Drescher, etux State of Wisconsin (Depart	W. Deed - 380291		15	LO:20 A		88	N <sup>1</sup> s of Lot 1, Block 47, City of Baraboo, formerly/
, , , , , , , , , , , , , , , , , , , ,	HOLTON	Deborah Alice C.	Melvin E.	ment of Natural Resources)		Mar. 1972	22	8:30 A1	54		Pt: NE SE Sec. 21, T13N R5E, etc.
	HOFSTAD	David L.		Farmers & Merchants Bank, Re		Mar. 1972	"	11:5¢A	- 3	Oγ	Pt: NW Sec. 10, T12N RuE City of Reedsburg.
	HOLMES HOOKER	Elva	Myrtle T.	Louis A. Nolan, etux	W.Deed 380501	Apr. 1972		11:55 A	3	87 67	Lot 2 Blk 11 Moore & Drown's Add to City of Baraboo
	HOOKER	Elva	·· · · · ·	LeRoy W.Hooker, etux Lawrence Hooker, etux	W.Deed 380502 W.Deed	Apr. 1972	:	8:30 A 8:30 A	. 3	25 -   67 -	No Standard Sec. 30, T13N RLE.
	HOFMANN	Gerda T. George G.		General Telephone Company of Wisconsin	380755— Easement	1972 Apr	`	8:30 A	36 1 170	8— )	St St NW4 Sec. 30, T13N-R4E. Pt: SWANE & Pt: NW4 SE4 Sec. 2, T12N, R5E, Town of Excelsior.
	HOLDERMAN	Cyril	Ruby	Frank Divita, etux	380769 W. Deed	1972 Apr.		8:30	1 3	868	SW4SW4 Sec. 33, T13N, R2E; SE4SE4 Sec. 32, T13N, R2E, Town Woodland; NE4NE4 Sec. 5, T12N, R2E, etc.
	<b>N9X4XR</b> X*X*X*X*X*X*X	X <b>÷K+E+KBX</b> X <b>÷K+E+K</b> CX++X		×XSIniexBank×afxSkring×&rae			х			X	x x x
	HOUGH	Damail	Pauline Louis C.	Dean Labansky,etal	380967 W.Deed	1972 May	3	8:30 A	M 3	68 19	Pt: NEANEA, SEA NEA, SWA NEA 21-12-4 In of Reedsburg
	HOWLAND	Dorothy J. John V.		Robert L. Meeker, etux	381050 W.Deed	1972 May		10:35 A	M 3	68. 73	Pt: NW NW Sec.1, TION R7E Tn & Vil of Merrimac, etc.
** *** ** * * * * * * * * * * * * * *	HORSTMANN	Carl H. Beverly L.	Lila	General Telephone Company f Wisconsin	381107 Easement 381256	1972 May 1972	9	8:30 AM	3 1 26	og 19 7	Pt:St Fractional NW Sec.6, Till R5E.  Lots 16 and 17, Block 14, Clark's Second Addition
e de la companya de l	HOEGE	Dale R. Beverly L.	. `	Farmers & <sup>M</sup> erchants Bank	Mortgage 381261	May 1972	15	9:45 A	м 17 36	7	to the City of Reedsburg.
N. C. C. C. C. C. C. C. C. C. C. C. C. C.	HOEGE	Dale R.		David E. Hoege, etux	W. Deed 381262	May 1972	İ	11:00 4	M 53	0 7	Assessor's Lot 195 of Assessor's Plat City of Reedsb/ Assessor's Lot 195, of Assessor's Plat, City of
	HOEGE	David E.	Lois W.	Farmers & Merchants Bank	Mortgage 381264	May 1972	1	11:00 A	267		Reedsburg.
08	HOBLER	Kay	Roger W.	The Baraboo National Bank Tomah Savings	Mortgage 381268	May 1		11:00 /	M 18	7	Pt: Swawa Sec. 18, Tl2N, R6E.
	HOOKER	Judy D.	-	nd Loan Association Sparta Federal Savings and	J	May 1972		11:00 /	26	7	Nasawa Sec. 30, Tl3N, RhE.
	HOOKER	Elizabeth A.	Lois J.	Loan Association  Baraboo Federal Savings	Mortgage	May 1972	•	9:10 A1	2	67	Pt: SwanE4 Sec. 35, Tl2N, R6E, City of Baraboo.
	HOPPE ·	Carol F. John A.	Mervin D.	and Loan Association	Mortgage 381450 Mortgage	1972		.8:30 A	26	7	N <sub>2</sub> Lots 1 & 2 Blk 4 English's Sub, City of Baraboo
	HOPPER, Etal	OOIIII A	William J.	Bank of Wisconsin Dells  Bank of Prairie du Sac		1972		1:45 F	M	267	Pt: Lot 2, Pt: Lot 5, Pt: Lot 1, Lot 4 Blk 6 Vil.
	HOPPER, Etal			Duane E. Millard, etal	381531 Mortgage	1972 May			l	267	Pt: Lot 2, Pt: Lot 5, Pt: Lot 1, Lot 4, Blk 6 Vil ofPrairie du Sac w/except. etc. Pt: Lot 2, Pt: Lot 5, Pt: Lot 1, Lot 4 Blk 6 Vil
And the second s	HOPPER, Etal		The second section of the section of the section of	James Kuehn	381532_ Mortgage	1972				67 12	Pt: Lot 2, Pt: Lot 5, Pt: Lot 1, Lot 4 Blk 6 Vil
	The state of the s					•	ıΪ				

DATE OF RECEPTION GRANTOR NO. OF INSTRUMENT BOOK GRANTEE DESCRIPTION OF LANDS GIVEN NAMES KIND OF INSTRUMEN HOUR 2. PAGE GIVEN NAMES A TO K Louise 1972 369 381810 Pt: NE4 SW4 Sec. 11, T12N R6E Town of Fairfield HORENBERGER Ray G. Jr. Sauk County Hwy Conv. 2:45 PM 151 June Reedsburg 1972 267 -381840-HOKANSON Farmers & Merchants Bank/ James R. Mary A. Lot 7 & W Lot 8 Conlin Heights Sub. City of Reedsburg. 12 Mortgage 8:30 AM. June Ailene 381863 1972 369 HOLMES Fred Harles Rethard, etux Pt: SELNWA Sec. 12, T9N R6E
Pt: NWASWA Sec. 11, T12N, RhE. Lot 1, Blk. 7, Clark's 13 179 W.Deed 8:30 AM June 381892 Cert. Term. 1972 June 11:15 AM Helen R. Hoff HOFF, Estate Edward C. dd. City of Reedsburg, etc. 268 382315 1972 Farmers & Citizens Bank Mortgage 30 11:15 ΑM 290 HORNUNG Leo June Lot 11, Blk. 22, Original Plat, Vil. Sauk City. 382510 1972 369 W.Deed July 10 2:00 PM 605 Pt: SE NEZ Sec. 33, Tlan R6E. Ruth Carolyn James W. LaFleur The Wisconsin Conference 369 382511 1972 HOSIG of Seventh Day Adventists Ruth Carolyn W.Deed July 10 2:00 PM 606 Pt: SE4 NE4 Sec. 33, Tl2N R6E Town of Baraboo 382672 1972 .369 Dorothy Helen Holdrige, etal HOLDRIDGE, Estate Gerald Raymond Will;F.J. 697 Lots 22 & 23 Gruber's Grove Township of Sumpter July 1:30 PM 382979 W. Deed \_370 158 No Lot 4; N 2 ft St Lot 4; all Lot 5, Blk. 24, Turner 1972 Ray D. Armstrong, etux. HOPPE ElsBeth Aug. 8:30 AM & Grubb's Add. Vil. Sauk City. ment of Natural Resources 383063 1972 370 Pt: NE SE' Sec. 21, T13N R5E State of Wisconsin, Depart-/ W.Deed 12:35 PM 205 Melvin E. HOLTON Deborah Aug. 4 Doris Vol. 261 Mtgs. page 145. 383160 269 9 8:30 AM Carl W. Regenberg, etal Lot 19 First Add Regenberg Sub.being Pt: NWANE 1-9-6 HOSIG, Btal Ernest Pt.Rel. 212 Aug. 383206 1972 269\_ Pt: SWISWIA Sec. 10N, T12N, R6E, Town Delton. Mortgage 248 The Baraboo National Bank 9:50 AM HOLMEN, Etal Gerald J. Norma L. Aug. Lots 3.4.5 & 6 Blk 1 Bluff View Add City of Barabo Baraboo Federal Savings 383238 269 1972 (Being Pt: NE NW4 Sec. 36-12-6) Berald J. HOLMEN Norma L.and Loan Association 11 10:10AM 265 Mortgage Aug. 383256 1972 Assessor's Lot. 35 Assessors Plat of Blackhawk Being Rose L. Hosig, etal HOSIG, Estate Alexander pAug. 14 10:05 AM Pt: SE4 SW4 8-9-50. Undivided & int in Assessor's Lot 43, etc. 359 ert.Heirsh 269 .383302 1972 HOUGH David Marcella The Reedsburg Bank 311 10:15AM Na Na NE Sec. 8, Tiln R3E Mortgage. Aug. Zelpha 269 . 383492\_ 1972 HOOKS Milton Bank of Spring Green 22. 482 11:10AM E 2/3 Lots 1,2, & 3 Blk 13 Orig Plat Vil.Spring Green. Mortgage Aug. Dolores P. 269 617 - 383616 1972 HOLLAND James D. NE NW; Pt: Swa Nwa; SE4 Nwa all Sec.16,TllN R7E The Baraboo National Bank Mortgage 383718 Aug. 1972 28 LO:20 AM .370 31 10:25 AM Pt: Lot 4, Blk. 7, Titus! Add. City of Reedsburg. W. Deed 667 HOLZMILLER Golden E Thomas J. Quinlan, etux Aug. 383925 1972 270 Lawrence Holzmann, etal 11 8:30 AM 122 HOLZMANN Ruth Martha M. Volume 236 of Mortgages on page 643. Satn. Sept. Herbert: -383935 1972 The Baraboo National Bank HOPPE Lee C. Mortgage 11 8:40 Pt:/NE% Sec.35, Tl2N R6E City of Baraboo Sept. -383988-1972 Assessor's Lot 43 Assessor's Plat of Blackhawk w/except. 116 371 178 Rose L. Ernest Hosig, etal HOSIG Q.C.Deed 384098 Sept 1972 13 8:30 AM Assessor's Lot 35 Assessor's Plat of Blackhawk 18 9:40 Ruth E. W. Deed MA HODGE Earl W. David E. Zeman, etux Pt: NW45W4 Sec. 9, Tl2N, R6E, Town of Delton. Sept. Susan L. 384459 1972 270 HOHNEKE Robert B. Bank of Prairie du Sac . 568 Land in the Orig Plat Village of Prairie du Sac - see record Mortgage Oct. 2 | 11:45 AM State of Wisconsin, Depart-Susan L. 384460\_ 1972 270 ment of Veterans Affairs HOHNEKE Land in Orig Plat Village of Prairie du Sac - see Robert B. Mortgage Oct. 2 11:45 AM 570 Madeleine M. 384468 1972 371 Pt: E SE SE Sec.7, T13N RLE. Pt: SE NE Sec.7, T13N RLE. HOFF Ole W. Ernest C.Roloff Jr. etux and\_Cont Oct Harriett M. Lot 348 in Sioux Trails Addition of Branigar's 270 384544 1972 Branigar Lake Properties HOTCHKISS Clyde M. 5 | 10:40 AM 641 Dutch Hollow Lake Sub. \_\_\_ Mortgage Oct. of Wisconsin, Inc. Ooris 384793 olume 261 Mtgs on page 145.Lot 13 First Add Regenberg 1972 Carl W. Regenberg, etal United States of America 94 271 125 HOSIG, Etal Pt.ReleaseOct. 16 1:30 PM Sub. being Pt: NW NEW Sec. 1, T9N R6E Vil Prairie du Sac Ernest 384846 1972 PM Eloise V. HOLLOWAY Farmers Home Administration Oct. 17 3:10 Pt: NE4SE4 Sec. 2-11-5, Village of North Freedom. Larry A. Mortgage Roberta L. 384926 371 725 1972 Wayne A. Richards, etux HOFF Ralph E. . Deed Oct. 19 1:45 PM Lot 7. Block 2. Litchfield Add. City of Baraboo. .384934 371 1972 HOLLINGSWORTH Ellen 0. Jerome J. Hein, etux Riley E. W.Deed 731 23 Plat of Pineland Lake Add Town of Spring Gree Roberta L. \_384946 1972 271 The Baraboo National Bank Ralph E. Lot 5 Blk 1 Hackett's Add Village of North Freedom Oct. 20 10:2\$AM 207 Mortgage 302110 19 2/1 HOFFMANN Ralph A. of Wisconsin, Inc. Lot 516 Netherlands Add Branigar's Dutch HollowLake Sub. Oct. 30 9:45 AM 348 Mortgage 385225 1972 372 Iva Pt: NE SE' Sec. 22, T13N, R5E. HOLTON Clarence \_2 |8:30 AM 157 Charles H. Holton W. Deed Nov. Iva 385226. 1972 . 372 158 Pt: NE SE Sec. 22, Tl3N, R5E. Pt: NE SE Sec. 22, Tl3N, R5E; also Pt: NE SE HOLTON Clarence Anita L. Watkins W.Deed 2 8:30 AM Nov. 385227 1972 372 HOLTON, Etal Clarence Holton Q.C. Deed Sec. 22, T13N, R5E Patricia Nov. 8:30 159 Iva 385228 1972 372 W. Deed Pt: NE SE Sec. 22, T13N, K5E. HOLTON Clarence Patricia A. Holton Nov. 8:30 AM 160 Wa SWa 30-13-4; Na NWa 31-13-4; Pt: Sa SE4 25-13-3 385284 1972 372 Elva Hooker HOOKER Elva. 6 8:30 Pt: No NEW 36-13-3; Pt: SW4 NW4 31-13-4. Affidavit Nov. AM 187 385285 ... ₩\$ S₩\$30-13-4; N\$ N₩\$ 31-13-4; Pt:S\$ SE\$ 25-13-3; 1972 372 HOOKER Elva C. Richard Garland, etux . Pt:N's NE's 36-13-3; Pt: SW's NW's 31-13-4.
Lot 7 PtL Lot 8 Block 32, City Baraboo form. Adams W.Deed 6 8:30 AM Nov. 189 Sharon W., Mardia D. The First National E ank\_385325 1972 271 William H., Jr. & Trust Company of Baraboo Mortgage Reedsburg 385329 HOMMEL being Ptl SWASE Sec. 35-12-6, etc. Nov. 6. 3:20 PM Donna 1972 Lot 11 Blk 15, Clark's Second Add City of Reedsburg 271 HOFFMANN George D. Farmers & Merchants Bank Mortgage Nov 7 532 except N 8 ft. Joan W. Branigar Lake Properties 385476... 1972 271 Lot 576 Netherlands Add Branigar's Dutch Hollow of Wisconsin, Inc. HOOD Charles N. II 14 10:45 AM 661. Lake Sub. Lot 17 First Add Regenberg Sub. being It: NWANE Lot 17 Mortgage. Nov. Doris 385567... 1972 .271 Sec. 1, T9N R6E Volume 261 of Mortgages on page 145 HOSIG, Etal Carl W. Regenberg, etal Ernest Pt.Release Nov. 16 3:30 PM -735 Branigar Lake Properties Lot 800 Remington Add Branigar's Dutch Hollow Lake \_385645\_\_ 1972 272 HOLLMANN Lillian C. Mortgage 385882 Nov. 1972 Harvey G., of Wisconsin, Inc. 21 10:35 AM Ruth Dec. 4 Duane C. Peterson, etux W. Deed 10:10 AM 538 Land in Sec. 35, Tl2N, R6E, City of Baraboo. HOADLEY Lawrence 272 337 385980 1972 NE<sup>1</sup>SE<sup>1</sup>4 Sec. 22, Tl3N, R5E Dec. HOLTON Charles H Bank of Wisconsin Dells Mortgage 8:30 Martha M 386379... 1972 272 Pt: S2NW4 Sec. 2, Tlln, R6E, City Baraboo HOPPE The Baraboo National Bank Mortgage Dec. 29 10:45 AM 673 Lee C. 386535 378 Nz Lot 4; Pt: Sz Lot 4; all Lot 5 Block 24, Turner & 1973 HOPPE, Estate ElsBeth Hoppe Wilson D. Abr.Fin.Jdgmt.Jan. 9 10:35 AM Grubb's Add. Village of Sauk City.

10-F

LOCATE NAME BY REFERENCE TO KEYTABLE IN FRONT OF THIS SECTIO	S SECTION.
--	------------

FAULTLESS RECORD INDEX										(10_4_)
G	RANTOR		GRANTEE	1. NO. OF INSTRUMENT 2. KIND OF INSTRUMENT			ECEPTIO		1. BOOK	DESCRIPTION OF LANDS
SURNAME	GIVEN NAMES A TO K	GIVEN NAMES L TO Z	`	2. KIND OF INSTROMEN	MONTH	DAY	HOUR	PART OF DAY	2. PAGE	
HOFMANN	Gerda T. George G.		First National Bank & Trust Company of Baraboo	386578 <b>Mor</b> tgage	1973 Jan.	10	2:05	PM_	273 45	Pt. Was, Sec. 15, T13N, R6E; Pt. SwanEa, Sec. 34 T12N, R6E.
HOOKS, Etal	Delores		James W. Brown	386692 W. Deed.	1973 Jan.			MA	373 423	Lot 14, Block 16, Village of Ironton.
HOOKS	Gertrud Cletus		Glen H. Forby, etux	JandContrac	1973 Jan.	22	<b>8:3</b> 0	AM	373	II - · · · · · · · · · · · · · · · · · ·
		Sharon W.	r. The Reedsburg Bank				· <b>&gt;</b>		273	Lots 34-36 incl. First Add. St. Clare Acres Sub
HOMMEL, Etal		William H., Nancy L.	r• The Reedsburg Bank Associate	Sec. Agmt. on 387179	Jan. 2	22_	8:3	D_AI	273	Pt: Lots 5 & 6 Blk. 3, Baraboo form. Adams, etc.
HOLUM	• ( '	Robert D.	Evergreen Savings & Loan/	Mortgage 387278	Feb.	15	10:30	AM	125	Lot 9, Hickory Hills Sub. Town Merrimac.
_HOFF	Helen R.	A APPARATANA JAMAN BU PRING PROMATONIA MILLOPER MALION DON FAMINA AND PROMATONIA MARIONIA MAR	Landon E. Hoff, etux	Land Cont	Feb.	23	8:30	AM		Lot 1 Certified Survey Map No. 116, Tn. Reedsbur
HOFF	Betty J.	Landon E.	Farmers & Merchants Bank	387352 Mortgage	1973 Feb.	28	9:10	AM	273	Pt: Swing Sec. 35-12-6.
HOVDE, Etal	Fola Kirchste	Ì .	Farmers & Citizens Bank	Mortgage 387475 W. Deed	1973	6	9:15		374 338	Outlot 19, Assessor's Plat, Village of Merrimac
	- Da			387512	1973				273	
HOLMA N	Irene_K	Loren D.  Marilyn D.	The Reedsburg Bank	Mortgage 387793	Mar. 1973	7-	9:15	AM	664 374	Elenwia; Swianwia; & Wissvianeia Sec. 36, Tl2N, R3E.
HORSTMAN		Lester L.	Eugene W. Ramsey, etux	W. Deed	Mar.					Pt: SWINE Sec. 8, Tl2N, R6E,
HOMMEL		William H.,	r. William H. Hommel, Jr.,		1973 Apr.	2	12:35	PM	374 634	Volume 348 of Deeds on page 604
HOMMEL, Etal		Sharon W.	Baraboo Convalescent  Care Center	387926 W. Deed	1973 Apr.	2	12:35	PM	374 635	Lots 21 to 33 inclusive, First Addition to St. C. Acres Sub., City Barabog, etc.
HOUSLEY	Clinton C.		First Wiscons in National	388149	1973	j			274	The second secon
HOOSTEST	OTTHON O.	Naomi R.	Bank of Brookfield	Cons. Mtg. 388192	1973	16			375	Pt: NW NW Sec. 36, Tl2N, R6E.  Lot 2, Block 2, Riverside Sub. of W. H. Jacobs
HOMUTH, Estate	Anna		Lilah Sprecher	Abr.Fin.Jdg 388241	1973	_17	10:45	5 AM		Add. to Village of Prairie du Sac Vol. 361 P. 63; Vol. 261 P.261; Vol. 264 P. 518;
HRUSKA	Charles J.,	Jr.	Summer Green, Inc., etal	Affidavit	Apr.	18	10:45	AM	71	Vol. 274 P. 49 & 193; Pt: NE SE Sec. 19-13-6, et
HOSKING	Donna J. John H.		Bank of Prairie du Sac	388288 Cons. Mtg.	1973 Apr.	23	3:00	PM	274 560	Land in Vil. of Prairie du Sac & Pt: SwanE
HOKA NSON	James R.		Farmers & Merchants Bank	388148 Cons. Mtg.	1973	- 1		1 1	274	
	F	- Management constants that the second secon		388645	1973	-		l i	375 340	Lots 7 & 8 Conlin Heights Sub. City Reedsburg.
HOLTON	Deborah L.	_Melvin_E	Phyllis E. Hill	W. Deed	May 1973	9	8:30_4	AM	340 275	Pt: NELSE Sec. 21, T13N, R5E, Town Dellona Volume 261 of Mtgs. on Page 105 Lot 16 First A
HOSIG, Etal	Doris Ernest	· · · · · · · · · · · · · · · · · · ·	Carl W. Regenberg, etal	Pt.Release	May	11	1:10	PM	118	Volume 261 of Mtgs. on Page 145, Lot 16 First A to Regenberg Sub.being Pt: NW NE Sec. 1, T9N, R6EV
HOFMANN	Gerda T. George G.		John R. O'Malley, etux	L.contrac		14	1:53	PM	430 <sup>5</sup>	Pt: SwanEa Sec. 34, T12N, R6E
HOLZHAUER		Mary E. Ransom C.	Robert K. Kahler, etal	388767 W. Deed	1973 May	15	10:1	5 AN	375 446	Lot 5, Block 6, Moore & Drown's Addition to
HOLIA ND	Bolores P James D.	AND AND A SECOND CO. S. C. C. C. C. C. C. C. C. C. C. C. C. C.	The Baraboo National Bank	388863 Cons. Mtg	1973	18		D5 A	275	Ptx NE ANWa; Pt: Swanwa; SE ANWa; Sec. 16-11-7.
		Pauline	Edward	388906	1973		9. m = 0 mm mi		375	,
HOUGH		Louis	Kraemer & Sons, Inc.	Mineral Lea	1973	22	0:30	AM	511 375	SWAWA Sec. 22, T12N, RHE  NWA SEA and NEW SEA, Sec. 11, T13N,
HOWLEY	James	Margaret T.	Sauk County	Hwy.Conv.	May	29	1:45	PM	613	R5E, Town of Dellona.
HOWLEY	James	Margaret T.	Sauk County	389050 Hwy . Conv	1973 May	29	1:45_	PM	375 615	NW SW Sec. 12, T13N, R5E, Town of Dellona.
HOKANSON	James	Mary	Joseph G.T. Albert, etux	389182 W. Deed	1973 June	۲	9:15	ам	375 691	Pt: Lot 8 & Pt: Lot 7 Block 15, original plat- City Reedsburg & Pt: Lot 1 Blk. 15 Orig. Plat
. / St. Ph. St. Activity as and abstractive control of strategical constitution and activities activities and activities activities activities and activities activities and activities activities and activities activities activities activities and activities activ	Administrator company of the company			389238 W. Deed	1973 June	ا ت			375	
HOLMES	George N.	Lucille M.	William Skinner, etux	3892 <b>7</b> 5	1973	(_	10:19	!	376	SWISE Sec. 12, T12N, RLE.
HOVELSRUD_	Herman J.	, as a gramma and a second and	Larry Weitzel	Affidavit 389350	June 1973	8.	2:45	_ PM	11 376	Pt: NW Sec. 19, TlON, R3E
HOOK	Catherine M.	According to the second	Randeen Prem	L.Contract 389410	June 1973	12	2:35	PM	76	Pt:Lot 4, Block 10, Original Plat in Vil. of Spring
HOPE	Carol F. John A.		Bank of Wisconsin Dells	Mortgage	June :		8:30	AM	275 680	Pt: SwanE's Sec. 35, Tl2N, R6E.
HOLLOWAY	Allen H.	Shirley A	Howard Wawrock	389421 W. Deed	1973 June 1	5	1:30	PM	376 126	S 99 ft of Lots 11 and 12, Block 12, Village o West Baraboo, form. Vil. of Lyons.
HODGSON, Etal		Paul J.	Frank E. Selden, etux	389487 W. Deed				]	376	Lots 33 & 34, Block 3, W. H. Jacob's Sub. in
A SECONDARY CONTRACTOR		### ## ## ## ## ## ## ## ## ## ## ## ##		389851	1973	1			376	Lots L. 5, & 6, Block 6, Billage of West Barab
HODGSON	Gordon W.	Vesta P	William M. Garrison, etu	380816		6	3:00	PM	409 376	form. Village of Lyons.  No Lots 1 and 2, Block 4, English's
HOPPE	John A.	, , , , , , , , , , , , , , , , , , ,	David P. Kuter, etux	W. Deed	. 11	. 6.	3:00	PM		Sub. City Baraboo, Lot 3 Blk. 4, English's Sub.
HOFF		Roberta L. Ralph E.	The Baraboo National Bank	390043 Mortgage	1973 July	17	3:10	PM	276 425	Lot 5, Blk. 1, Hackett's Add. Vil. North Freedom
HOOKER	777		Joyce E. Berndt	390161 W. Deed	1973	24	8.20		376 688	Pt: Assessors Lot 291 Assessors plat City Reed
	Elva	D-4-3-13	•	390293	1973		_		5	, , , , , , , , , , , , , , , , , , , ,
HOEHN, Etal, Ptffs.	Arnold	Reinhold	Joseph F. Czys, etux, Dfdts	390514_	1973	l			249 <b>277</b>	Pt: NEUNEU Sec. 35, Tl2N, R6E, City Baraboo. West fractional half of Swa; Sw frac. 12 Nwa; SE4
HORSTMANN	Carl H. Juliana P.	Lila	The Baraboo National Bank	Mortgage 390741	Aug   1973	9	2:70	PM	7 277	NE' NW4; all Sec.6, Tlln, R5E.
HORN	John M.	e manager anna sua se remaining su es es es es esta e manager anna es	State Bank of Wonewoc,	Mortgage	Aug. 2	20_	4:25	PM,	174	Naswa, Sec. 15, Tlan, R2E.
HOUSLEY	Clinton C.	Naomi R.	Robert T. Lindquist, etux	390734 W. Deed	1973 Aug.	20	2:00	PM	377 358	Pt. NW-NW-3, 36-12-6, City of Baraboo.
HORS TMANN	Carl H.	Lila	The Baraboo National bank	390940 Mortgage	1973 Aug.	:			277 338	W. Frac. & Swa; Sw Frac. & Nwa; SEanwa; NEanwa; all Sec. 6. Tiln. R5E.
ma manufactura policina della si como ministrativa della si como ministrativa della si		Nancy L.		390998	1973	.		ŀ	277	
HOLUM	***************************************	Robert D.	Bank of Prairie du Sac	Mortgage 391235	Aug. 1973	30	10:10	MA	379 377	Lot 1, Lubec Meadows, Vil. of Prairie du Sac.
НОРРЕ	John A.		City of Baraboo	391235 W.Dee d 391236	Sept.	ונ	10:30	AM	377 680	Pt. NWANWA, Sec. 35, Tl2N, R6E, City of Baraboo
HOPPE	John A.	e ar t to 4 . All 2 . E. Olive a final a final annual constitution of a september of the second constitution of	City of Baraboo	Q.C.Deed	1973 Sept.	11	10:30	AM	1	Pt. Wall, Sec. 35, Tl2N, R6E, City of Baraboo,
HOLZMILLER	Herman .		Lubec Meadows, Plat of	391287 Affidavit	1973 Sept	74	2:25	pm	377 _719_	Vil. of Prairie du Sac. Vol. 12 Plats P.7 Affidavit of Correction for Plat of Lubec Meadow
HOWLEY	Elizabeth	i i	James P. Howley, etux	391321 W.Deed	1973 Sept.				378 29	ElNEL, NELSWA, Sec. 12, T13N, R5E.
	A CO I ANIMATERIAL AMERICANA AND SERVICES SERVICES IN A SERVICE IN A SERVICE S			391534	1978	;			278	
HOEHN, Etal	Arnold	Reinhold	Joseph F. Czys, etal	Satn.	Sept.	25	10:30	MA	35	Volume 268 of Mortgages on page 203.

(10-H

G I	RANTOR			1. NO. OF INSTRUMENT	DATE OF	F RECE	PTION	1. BOOK		
SURNAME	GIVEN NAMES A TO K	GIVEN NAMES L TO Z	GRANTEE	2. KIND OF INSTRUMENT	MONTH D	АУ НО	UR PART OF DAY	2. PAGE	DESCRIPTION OF LANDS	
HOLTON, Ptff.		Melvin E.	Deborah L. Holton,Dfdt	H	ļ ļ	8 3:3	LO PM	378 345	$NE_{+}^{1}SE_{+}^{1}$ Sec. 21, T13N, R5E.	
HOLTON	Deborah L.		Melvin E. Holton	391993 Q.C.Deed	1973 Oct. 18	2:	15 PM	378 480	NE SEL, Sec. 21, Tl3N, R5E.	
HOFFMAN, etal	Helen		Gordon Sprecher, etux	391996 Land_Cont				378 484	NE SE 4, Sec. 21, T13N, R5E. SW 4SE 4, 29-10-5. NW 4SE 4; NE 4SW 4; SE 4NW 4; NE 4NW 4; SW 4NE 4; 32-10-5	,
HOSIG, Estate	• • • • • • • • • • • • • • • • • • • •	Rita	Donald L. Hosig .	392759 Cert. Ter		29	3:35 P		Pt: NE <sup>1</sup> <sub>4</sub> SW <sup>1</sup> <sub>4</sub> & Pt: SE <sup>1</sup> <sub>4</sub> SW <sup>1</sup> <sub>4</sub> Sec. 8, T9N, R5E, de.  Restrictive Cov., Cond. & Easements for John Hoppe Sub	
HOPPE	John		John Hoppe	392774 estr Cov Cor no Easement	a.Nov.	30 9:	50 AM	379 332	Volume 13 of Plats on page 11. See Record.	•
HOOKS	Gertrud Cletu <b>s</b>		Production Credit Association of Baraboo.	62480 .Fin.St.	1973 Dec. 3	2:3	30 PM	FILED	5000 Bu. Corn on hand in Sec. 5-12 T8N R4E	
100AB1	Billie J.	. In the second control of the second contro		392912	1973			379	Pt: Lot 1, Block 1 Leeson and Parr's Addition	
IOPWOOD	Earl E.	Roberta L.	Timothy C. Kinney, etux	W.Deed 393416	Dec. 10		30 AM	452 <b>279</b>	Village of Spring Green.	
OFF		Ralph E.	The Baraboo National Bank	Con.R.E.Sec.	Agmt. 15	1:	20 PM	626	Lot 5, Blk. 1, Hackett's Add., Vill. North Freedom.	1
HORSIMAN	Audre J. Arnold A.	, ,	Farmers & Merchants Bank	393496 Mortgage	1974 Jan.	23 8:	30 AM		Pt: Assessor's Lot 307 City Reedsburg; Also Lot 11 Block 7 Dwinnell's Add. City Reedsburg, etc.	
	Carol F.	A CONTRACTOR AND ADDRESS OF THE CONTRACTOR OF THE CONTRACTOR OF THE CONTRACTOR OF THE CONTRACTOR OF THE CONTRACTOR OF THE CONTRACTOR OF THE CONTRACTOR OF THE CONTRACTOR OF THE CONTRACTOR OF THE CONTRACTOR OF THE CONTRACT		393535 Mortgage	1071		30 AM	279 706		
HOPPE	John A.  Dolores P		The Reedsburg Bank State of Wisconsin Depart		1974	-	. 20 W	380	$S_{\overline{2}}^{1}SW_{\overline{4}}^{1}$ Sec. 26, & $NW_{\overline{4}}^{1}$ Sec. 35, T12N, R6E, City Barks	000.
HOLLAND	James D	MILLER MINISTER MINIS	ment of Natural Resources	Option	Feb. 7	4:	24 PM	395	$NE_{4}^{1}NW_{4}^{1} \& S_{2}^{1}SW_{4}^{1}NW_{4}^{1}$ , AND $SE_{4}^{1}NW_{4}^{1}$ Sec. 16, TllN, R7E	_
HORNUNG		Leo	Farmers & Citizens Bank	393805 Mortgage	1974 Feb. 1	.9 10	):55 AN	280 172	Lot.11, Block 22, Orig. Plat, Vil. of Sauk City; Lots 12	2
	Audre J.			Mortgage 393841	1974			280	& 13, Block 27, Turner & Grubb's Add. to Vil. Sauk City Assessor's Lot 307 City Reedsburg; Lot 11 Blk 7 Dwi	nnell's
HORSTMAN,, Etal	Arnold_A Dolores P.		Farmers and Merchants Bank	39/1223	Feb. 21	0::	MA O	184 280	Add. City Reedsburg. Vol. 279 of Mtgs. on page 674 V	от•539 I
HOLLAND	James D.		The Baraboo National Bank	on.R.E.Mtg.	Mar. 1	9 1:	20 PM	426	NE'ANW'A; pt. SW'ANW'A; SE'ANW'A, Sec. 16, Tlln, R7E. Lot 5 Blk 1, Bluff View Add. City Baraboo. Pt: E	
HOLMEN .	Gerald J.	Norma L	The First National Bank & Trust Company of Baraboo	Committees and American Statement St	1974 Mar. 2	25 1	53 PM	280 516	Lot 5 Blk 1, Bluff View Add. City Baraboo. Pt: Et W2E2SE4NW4 Sec. 25, T12N, R6E.	
*,	and the second s			394639	1974			381	Pt: SW1NE1 Sec.2.TION.R7E.	
HOLZMAN	ANNIMATURA ANNIVOLUSIONE (\$\oldoe\) THE THE THE THE THE THE THE THE THE THE	Martin E.,Jr		394850	Apr. ]	- 1	52 PM	397 381 556		
HOPPE	John A.		Clayton O. Tollefson,	tux L.Contr.	Apr	22 4:	15 PM		TOTAL TOTAL TOTAL AND ADDRESS OF THE PROPERTY	
HOPPE		Martha M. Lee C.	The Baraboo National Bank	395577 R.E.Sec.Agt.	1974 May 28	3   1.	35 PM	281 677	Pt. SE4NW4, 2-11-6, pt. NW4, 2-11-6, City Baraboo.	
AND THE PROPERTY OF THE PROPER	AND THE PERSON AND PROPERTY OF THE PERSON OF	Patricia A.		395664	1974					
HOY	OFFICE PROPERTY AND ADMINISTRATION ADMINISTRATION AND ADMINISTRATION ADMINISTRATION ADMINISTRATION ADMINISTRATION ADMINISTRATION ADMINISTRATION ADMINISTRATION ADMINISTRATION ADMINISTRATION ADMINISTRATION ADMINISTRATION ADMINISTRATION ADMINISTRATION ADMINISTRATION ADMINISTRATION ADMINISTRATION ADMI	Rex E.	Farmers and Merchants Bank	Mortgage XXXXXXXXXXXXXXXXXXXXXXXXXXXXXXXXXXX	May 3.	1   10 XXXXX	:30 AM	721 XX <b>28</b> XXX	Lot 2 Blk 6 Dwinnell's Add. City Reedsburg	
XEXXXXX X	XXXXXXXXXXXXXXXXXXXXXXXXXXXXXXXXXXXXXX	XE666600000	DEDOX DOES OF SECURITION OF SE	MONTEREZEXX	Mexxxxxx	XXXXXX	XXXXXXX	XXXXXXXXXXXXXXXXXXXXXXXXXXXXXXXXXXXXXX	X XDEPOXXIVE/\$XDSG6XXXIDSCXXIDSCXXIVXXXB6VXX	
HOYER, Etal		Warren_W.	Wisconsin Power and Light Company	395868 _Esmt	1974 June	11 8:	15 AM	382 727	Pt: NWHNEH Sec. 18, T8N. R4E, Vil. Spring Green	
	Donna J.			395916	1974					
HOSKING .	John H.	A DE MAN MANAGEM MANAGEM MAN MAN AND AND AND AND AND AND AND AND AND A	Bank of Prairie du Sac	395970	1974			<b>282</b> <b>177</b> 282	Pt. SwanEa, Sec. 1-9-6.	
HORN	Albin O.		1 44 1 1 1 1 1 1 1 1 1 1 1 1 1 1 1 1 1	Mortgage 396032	June 1 1974	.7  8	30 AM	228 282	Pt: $SE_{4}^{1}NE_{4}^{1}$ Sec. 16, T13N, R6E	
HOEGE		Reta Mae A. Robert L.	The Reedsburg Bank	Mortgage	June 19	8:3	BO AM		Pt: $NE_{4}^{1}NW_{4}^{1}$ Sec. 11, T12N, R4E	
	The state of the s	Manha 0 10	Sisters of St. Mary of	396089	1974			385		
HOLMEN.			l.,		1 - 1914		-	71.6	)	
•	Gerald J.	Norma L.	the Third Ord. of St.Franc	is W.Deed	June 2				Lot 5 Blk 1 Bluffview Add. to City Baraboo	
HOOD	Ellen	Norma L.	the Third Ord. of St.Franc Robert J. Churchill, etu	is W.Deed 396121 x W. Deed	June 2 1974 June 25			383	Lot 5 Blk 1 Bluffview Add. to City Baraboo  Lots 9 & 10 Pt: Lot 11 Blk 3 Vil. Spring Green	
	Ellen	Norma L.	Robert J. Churchill, etu	is W.Deed 396121 x W. Deed 396143	June 2 1974 June 25 1974	8:	30 . AM	171 383 383	Lots 9 & 10 Pt: Lot 11 Blk 3 Vil. Spring Green Tn. Apt. 11 Bldg. D. Bluffview Courts./Sumpter	
HOLOWIENKO, Estate	Ellen Gen Gærda T.	Norma I.	Robert J. Churchill, etu Frank Holowienko	is W.Deed 396121 x W. Deed 396143 Cert. Term 396210	June 2 1974 June 25 1974 June 2 1974	8:	30 . AM	383 171 383 186 282	Lots 9 & 10 Pt: Lot 11 Blk 3 Vil. Spring Green Tn.  Apt. 11 Bldg. D. Bluffview Courts,/Sumpter Pt: SELSWL Sec. 9, T13N, R6E. Pt: SELSWL 9-13-6	
HOLOWIENKO, Estate	Ellen	Norma I.	Robert J. Churchill, etu	is W.Deed 396121 x W. Deed 396143 Cert. Term	June 2 1974 June 25 1974 June 2 1974	8:	30 . AM	383 171 383 186 282 406 383	Lots 9 & 10 Pt: Lot 11 Blk 3 Vil. Spring Green Tn.  Apt. 11 Bldg. D. Bluffview Courts,/Sumpter Pt: SE\(\frac{1}{4}\SW\frac{1}{4}\) Sec. 9, T13N, R6E. Pt: SE\(\frac{1}{4}\SW\frac{1}{4}\) 9-13-6 Pt: SE\(\frac{1}{4}\SW\frac{1}{4}\) Sec. 9, T13N, R6E Lots 1 & 2 John Hoppe Sub.; and Lots 184,193,194	
HOLOWIENKO, Estate	Ellen Gen Gærda T.	Norma I.	Robert J. Churchill, etu Frank Holowienko Farmers & Merchants Bank	is W.Deed 396121 x W. Deed 396143 Cert. Term 396210 Mortgage 396617	June 2 1974 June 25 1974 June 2 1974 June 2 1974 July 1	8:: 25 11 28 9	30 . AM :55 AM :50 AM	383 171 383 186 282 406 383	Lots 9 & 10 Pt: Lot 11 Blk 3 Vil. Spring Green Tn.  Apt. 11 Bldg. D. Bluffview Courts,/Sumpter Pt: SE\(\frac{1}{4}\SW\frac{1}{4}\) Sec. 9, T13N, R6E. Pt: SE\(\frac{1}{4}\SW\frac{1}{4}\) 9-13-6 Pt: SE\(\frac{1}{4}\SW\frac{1}{4}\) Sec. 9, T13N, R6E	
HOLOWIENKO, Estate HOFMANN HOPPE	Gen Gerda T. George G.	Norma I.	Robert J. Churchill, etu Frank Holowienko Farmers & Merchants Bank Lutheran Church-Missouri	1s W.Deed 396121 x W. Deed 396143 Cert. Term 396210 Mortgage 396617 W. Deed 396614 W. Deed	June 2 1974 June 2 1974 June 2 1974 June 2 1974 July 1 1974 July 1	8:: 25 11 28 9 .9 1:1	30 . AM :55 AM :50 AM +7 PM	383 171 383 186 282 406 383 496 383 495	Lots 9 & 10 Pt: Lot 11 Blk 3 Vil. Spring Green Tn.  Apt. 11 Bldg. D. Bluffview Courts,/Sumpter Pt: SE\(\frac{1}{4}\SW\frac{1}{4}\) Sec. 9, T13N, R6E. Pt: SE\(\frac{1}{4}\SW\frac{1}{4}\) 9-13-6 Pt: SE\(\frac{1}{4}\SW\frac{1}{4}\) Sec. 9, T13N, R6E Lots 1 & 2 John Hoppe Sub.; and Lots 184,193,194	
HOLOWIENKO, Estate HOFMANN HOPPE HOUSE	Ellen Gen Gerda T. George G. John A. Agnes	Norma I.	Robert J. Churchill, etu Frank Holowienko Farmers & Merchants Bank Lutheran Church-Missouri Synod, Southern Wis. Dist. William Schoenbeck, etux	1.5 W.Deed 	June 25 1974 June 25 1974 June 21 1974 June 21 1974 July 1 1974 July 19	5 8:: 25 11 28 9 -9 1:1	30 . AM : 55 AM : 50 AM +7 PM 20 PM	383 171 383 186 282 406 383 495 383 495 383	Lots 9 & 10 Pt: Lot 11 Blk 3 Vil. Spring Green Th.  Apt. 11 Bldg. D. Bluffview Courts,/Sumpter Pt: SE <sup>1</sup> / <sub>4</sub> SW <sup>1</sup> / <sub>4</sub> Sec. 9, T13N, R6E. Pt: SE <sup>1</sup> / <sub>4</sub> SW <sup>1</sup> / <sub>4</sub> 9-13-6 Pt: SE <sup>1</sup> / <sub>4</sub> SW <sup>1</sup> / <sub>4</sub> Sec. 9, T13N, R6E Lots 1 & 2 John Hoppe Sub.; and Lots 184,193,194 Proposed "Second Add. to John Hoppe Sub.,etc.  Land in Sec. 15, T13N, R6E- See Record.	
HOLOWIENKO, Estate HOFMANN HOPPE HOUSE HOWLEY	Ellen Gen Gærda T. George G. John A.	Norma I.	Robert J. Churchill, etu Frank Holowienko Farmers & Merchants Bank Lutheran Church-Missouri Synod, Southern Wis. Dist. William Schoenbeck, etux James P. Howley, etux	is W.Deed	June 25 1974 June 25 1974 June 21 1974 July 1 1974 July 19 1974 July 19 1974 July 19	5 8:: 25 11 28 9 -9 1:1 9 1::	30 . AM : 55 AM : 50 AM : 7 PM : 20 PM	383 171 383 186 282 406 383 496 383 495 383 504 383	Lots 9 & 10 Pt: Lot 11 Blk 3 Vil. Spring Green Th.  Apt. 11 Bldg. D. Bluffview Courts,/Sumpter Pt: SEHSWH Sec. 9, T13N, R6E. Pt: SEHSWH 9-13-6 Pt: SEHSWH Sec. 9, T13N, R6E  Lots 1 & 2 John Hoppe Sub.; and Lots 184,193,194 Proposed "Second Add. to John Hoppe Sub.,etc.  Land in Sec. 15, T13N, R6E- See Record.  ENDY A NEHSWH Sec. 12, T13N, R5E	
HOLOWIENKO, Estate IOFMANN HOPPE HOUSE HOWLEY	Ellen Gen Gerda T. George G. John A. Agnes	Norma I.	Robert J. Churchill, etu Frank Holowienko Farmers & Merchants Bank Lutheran Church-Missouri Synod, Southern Wis. Dist. William Schoenbeck, etux	is W.Deed 396121 x W. Deed396143 Cert. Term396210 Mortgage396617 W. Deed396614 W. Deed396628 W.Deed396816 W. Deed	June 2 1974 June 2 1974 June 2 1974 June 2 1974 July 1 1974 July 19 1974 July 19 1974 July 19	5 8:: 25 11 28 9 -9 1:1 9 1::	30 . AM : 55 AM : 50 AM : 7 PM : 20 PM	383 171 383 186 282 406 383 495 383 495 383 504 383 631	Lots 9 & 10 Pt: Lot 11 Blk 3 Vil. Spring Green Tn.  Apt. 11 Bldg. D. Bluffview Courts,/Sumpter Pt: SELSWL Sec. 9, T13N, R6E. Pt: SELSWL 9-13-6 Pt: SELSWL Sec. 9, T13N, R6E  Lots 1 & 2 John Hoppe Sub.; and Lots 184,193,194 Proposed "Second Add. to John Hoppe Sub.,etc.  Land in Sec. 15, T13N, R6E- See Record.  ELNWL & NELSW Sec. 12, T13N, R5E  Land in Frac. Lot 3 Sec. 15, T13N, R6E	t1ot
HOLOWIENKO, Estate HOPPE HOUSE HOWLEY HOUSE	Gen Gerda T. George G. John A. Agnes Elizabeth	Norma I.	Robert J. Churchill, etu Frank Holowienko  Farmers & Merchants Bank Lutheran Church-Missouri Synod, Southern Wis. Dist.  William Schoenbeck, etux  James P. Howley, etux  William Schoenbeck, etux	1.5 W.Deed	June 2 1974 June 2 1974 June 2 1974 June 2 1974 July 1 1974 July 19 1974 July 19 1974 July 31 1974 Aug.	5 8:: 25 11 28 9 -9 1:: 0 3:: 10:	30 . AM : 55 AM : 50 AM : 7 PM : 20 PM	383 171 383 186 282 406 383 496 383 495 383 504 383 631 283 255	Lots 9 & 10 Pt: Lot 11 Blk 3 Vil. Spring Green Th.  Apt. 11 Bldg. D. Bluffview Courts,/Sumpter Pt: SELSWL Sec. 9, T13N, R6E. Pt: SELSWL 9-13-6 Pt: SELSWL Sec. 9, T13N, R6E  Lots 1 & 2 John Hoppe Sub.; and Lots 184,193,194 Proposed "Second Add. to John Hoppe Sub.,etc.  Land in Sec. 15, T13N, R6E- See Record.  ELNWL & NELSW Sec. 12, T13N, R5E	tlot
HOLOWIENKO, Estate HOFMANN HOPPE HOUSE HOWLEY HOUSE HOUSE	Ellen Gen Gerda T. George G. John A. Agnes Elizabeth Agnes Jay	Shirley	Robert J. Churchill, etu Frank Holowienko Farmers & Merchants Bank Lutheran Church-Missouri ynod, Southern Wis. Dist. William Schoenbeck, etux James P. Howley, etux William Schoenbeck, etux State Bank of Wonewoc	1.5 W.Deed	June 2 1974 June 2 1974 June 2 1974 June 2 1974 July 1 1974 July 19 1974 July 31 1974 July 31 1974	5 8: 25 11 28 9 1: 10 3: 10 7 8:	30 . AM 55 AM 7 PM 20 PM 55 PM 42 AM	383 171 383 186 282 406 383 495 383 495 383 495 381 255 384	Lots 9 & 10 Pt: Lot 11 Blk 3 Vil. Spring Green Th.  Apt. 11 Bldg. D. Bluffview Courts,/Sumpter Pt: SE\(\frac{1}{4}\text{SW}\frac{1}{4}\text{ Sec. 9, T13N, R6E. Pt: SE\(\frac{1}{4}\text{SW}\frac{1}{4}\text{ 9-13-6}\) Pt: SE\(\frac{1}{4}\text{SW}\frac{1}{4}\text{ Sec. 9, T13N, R6E}\) Lots 1 & 2 John Hoppe Sub.; and Lots 184,193,194 Proposed "Second Add. to John Hoppe Sub.,etc.  Land in Sec. 15, T13N, R6E- See Record.  E\(\frac{1}{2}\text{NW}\frac{1}{4}\text{ & NE}\frac{1}{4}\text{SW}\frac{1}{4}\text{ Sec. 12, T13N, R5E}\) Land in Frac. Lot 3 Sec. 15, T13N, R6E Lots 9,10,11 Blk 9 Orig. Plat Vil LaValle; Pt: Out 6; Pt: NE\(\frac{1}{4}\text{NW}\frac{1}{4}\text{ Sec. 27, T13N, R3E}\) SE\(\frac{1}{1}\text{SW}\frac{1}{4}\text{ Sec. 31, T13N, R2E}\)	tlot
HOLOWIENKO, Estate HOFMANN HOPPE HOUSE HOWLEY HOUSE HOENDERVOOGT	Ellen Gen Gerda T. George G. John A. Agnes Elizabeth Agnes Jay Jay	Shirley M.	Robert J. Churchill, etu Frank Holowienko  Farmers & Merchants Bank Lutheran Church-Missouri Synod, Southern Wis. Dist.  William Schoenbeck, etux  James P. Howley, etux  William Schoenbeck, etux  State Bank of Wonewoc  Donald L. Anderson, etu	1.5 W.Deed	June 2 1974 June 2 1974 June 2 1974 July 1 1974 July 19 1974 July 19 1974 July 31 1974 Aug. 1974 Aug. 1 1974	5 8: 25 11 28 9 1:14 9 1:25 3: 10 7 8: 25 8	30 . AM 55 AM 7 PM 20 PM 55 PM 42 AM 30 AM	383 171 383 186 282 4 383 4 383 4 383 5 381 2534 94 283	Lots 9 & 10 Pt: Lot 11 Blk 3 Vil. Spring Green  Th.  Apt. 11 Bldg. D. Bluffview Courts,/Sumpter Pt: SE\(\frac{1}{4}\)SW\(\frac{1}{4}\)Sec. 9, T13N, R6E. Pt: SE\(\frac{1}{4}\)SW\(\frac{1}{4}\)9-13-6 Pt: SE\(\frac{1}{4}\)SW\(\frac{1}{4}\)Sec. 9, T13N, R6E  Lots 1 & 2 John Hoppe Sub.; and Lots 184,193,194 Proposed "Second Add. to John Hoppe Sub.,etc.  Land in Sec. 15, T13N, R6E- See Record.  E\(\frac{1}{2}\)NW\(\frac{1}{4}\) & NE\(\frac{1}{4}\)SW\(\frac{1}{4}\) Sec. 12, T13N, R5E  Land in Frac. Lot 3 Sec. 15, T13N, R6E  Lots 9,10,11 Blk 9 Orig. Plat Vil LaValle; Pt: Out 6; Pt: NE\(\frac{1}{4}\)NW\(\frac{1}{4}\) Sec. 27, T13N, R3E  SE\(\frac{1}{4}\)SW\(\frac{1}{4}\) Sec. 31, T13N, R2E Pt: Lot 15 and all Lot 16 Block 12 Turner &	tlot
HOOD HOLOWIENKO, Estate HOFMANN HOPPE HOUSE HOWLEY HOUSE HOENDERVOOGT HOENDERVOOGT	Ellen Gen Gerda T. George G. John A. Agnes Elizabeth Agnes Jay	Shirley	Robert J. Churchill, etu Frank Holowienko  Farmers & Merchants Bank Lutheran Church-Missouri Synod, Southern Wis. Dist.  William Schoenbeck, etux  James P. Howley, etux  William Schoenbeck, etux  State Bank of Wonewoc  Donald L. Anderson, etu	is W.Deed	June 2 1974 June 2 1974 June 2 1974 July 1 1974 July 19 1974 July 19 1974 July 31 1974 July 31 1974 Aug. 1 1974 Aug. 1	5 8: 25 11 28 9 1:14 9 1:25 3: 10 7 8: 25 8	30 . AM 55 AM 7 PM 20 PM 55 PM 42 AM 30 AM	383 171 383 186 282 406 383 495 383 495 383 5 383 255 383 255 383 255 383 283 283 283 283 283 283 283	Lots 9 & 10 Pt: Lot 11 Blk 3 Vil. Spring Green Th.  Apt. 11 Bldg. D. Bluffview Courts,/Sumpter Pt: SELSWL Sec. 9, T13N, R6E. Pt: SELSWL 9-13-6 Pt: SELSWL Sec. 9, T13N, R6E  Lots 1 & 2 John Hoppe Sub.; and Lots 184,193,194 Proposed "Second Add. to John Hoppe Sub.,etc.  Land in Sec. 15, T13N, R6E- See Record.  END Land in Frac. Lot 3 Sec. 12, T13N, R5E  Land in Frac. Lot 3 Sec. 15, T13N, R6E  Lots 9,10,11 Blk 9 Orig. Plat Vil LaValle; Pt: Out 6; Pt: NELNWL Sec. 27, T13N, R3E  SELSWL Sec. 31, T13N, R2E Pt: Lot 15 and all Lot 16 Block 12 Turner & Grubbs Add. Village of Sauk City	tlot
HOLOWIENKO, Estate HOFMANN HOPPE HOUSE HOWLEY HOUSE HOENDERVOOGT	Ellen Gen Gerda T. George G. John A. Agnes Elizabeth Agnes Jay Jay	Shirley M.	Robert J. Churchill, etu Frank Holowienko  Farmers & Merchants Bank Lutheran Church-Missouri ynod, Southern Wis. Dist.  William Schoenbeck, etux  James P. Howley, etux  William Schoenbeck, etux  State Bank of Wonewoc  Donald L. Anderson, etu  Farmers & Citizens Bank  James E. Berchem, etux	396121  W. Deed 396143 Cert. Term 396210 Mortgage 396617 W. Deed 396628 W. Deed 396628 W. Deed 396816 W. Deed 396959 Jen.R.E.Bec. 397103  W. Deed 397128 Mortgage 397635 W.Deed	June 2 1974 June 2 1974 June 2 1974 June 2 1974 July 1 1974 July 19 1974 July 31 1974 Aug. 1 1974 Aug. 1 1974 Sep. 16	5 8:: 25 11 28 9 1:1 3:: 10: 7 8: -5 8: 6 9::	30 . AM 55 AM 7 PM 20 PM 55 PM 442 AM 30 AM 30 AM	383 171 386 186 282 4 383 483 483 5 383 255 384 283 255 384 283 255 384 283 255 384 283 255 384 283 255 384 284 285 285 285 285 285 285 285 285 285 285	Lots 9 & 10 Pt: Lot 11 Blk 3 Vil. Spring Green Th.  Apt. 11 Bldg. D. Bluffview Courts,/Sumpter Pt: SE\(\frac{1}{4}\text{SW}\frac{1}{4}\text{ Sec. 9, T13N, R6E. Pt: SE\(\frac{1}{4}\text{SW}\frac{1}{4}\text{ Sec. 9, T13N, R6E}\) Lots 1 & 2 John Hoppe Sub.; and Lots 184,193,194 Proposed "Second Add. to John Hoppe Sub.,etc.  Land in Sec. 15, T13N, R6E- See Record.  \[ \begin{align*} \text{E\(\frac{1}{2}\text{NW}\frac{1}{4}\text{ & NE}\frac{1}{4}\text{SW}\frac{1}{4}\text{ Sec. 12, T13N, R5E}} \end{align*}  Land in Frac. Lot 3 Sec. 15, T13N, R6E  Lots 9,10,11 Blk 9 Orig. Plat Vil LaValle; Pt: Out 6; Pt: NE\(\frac{1}{4}\text{NW}\frac{1}{4}\text{ Sec. 27, T13N, R3E}} \]  \[ \text{SE}\(\frac{1}{4}\text{SW}\frac{1}{4}\text{ Sec. 31, T13N, R2E}} \] Pt: Lot 15 and all Lot 16 Block 12 Turner & Grubbs Add. Village of Sauk City  Lot 2, Blk. 4, Steidtmann's Add. Vill. Sauk City. Pt. SE\(\frac{1}{4}\text{SE}\frac{1}{4}\text{, Sec. 1-9-6.} \]	tlot
HOLOWIENKO, Estate TOFMANN HOPPE HOUSE HOWLEY HOUSE TOENDERVOOGT TOENDERVOOGT TOLLY HORNE	Ellen Gen Gerda T. George G. John A. Agnes Elizabeth Agnes Jay Jay	Shirley Shirley M. Richard C	Robert J. Churchill, etu Frank Holowienko  Farmers & Merchants Bank Lutheran Church-Missouri Synod, Southern Wis. Dist.  William Schoenbeck, etux  James P. Howley, etux  William Schoenbeck, etux  State Bank of Wonewoc  Donald L. Anderson, etu  Farmers & Citizens Bank  James E. Berchem, etux  The Production Credit	396121  W. Deed 396143 Cert. Term 396210 Mortgage 396617 W. Deed 396628 W. Deed 396628 W. Deed 396959 Jen.R.E.Bec. 397103  W. Deed 397103  W. Deed 397103  W. Deed 397103  W. Deed 397103	June 2 1974 June 2 1974 June 2 1974 June 2 1974 July 1 1974 July 19 1974 July 31 1974 Aug. 1 1974 Aug. 1 1974 Sep. 16 1974	5 8: 25 11 28 9 1: 2 10:	30 . AM : 55 AM : 50 AM : 7 PM : 20 PM : 42 AM : 30 AM : 30 AM : 30 AM	383 171 386 186 282 4 383 483 483 5 383 255 384 283 255 384 283 255 384 283 255 384 283 255 384 283 255 384 284 285 285 285 285 285 285 285 285 285 285	Lots 9 & 10 Pt: Lot 11 Blk 3 Vil. Spring Green Th.  Apt. 11 Bldg. D. Bluffview Courts,/Sumpter Pt: SE\(\frac{1}{4}\text{SW}\frac{1}{4}\text{ Sec. 9, T13N, R6E. Pt: SE\(\frac{1}{4}\text{SW}\frac{1}{4}\text{ Sec. 9, T13N, R6E}\) Lots 1 & 2 John Hoppe Sub.; and Lots 184,193,194 Proposed "Second Add. to John Hoppe Sub.,etc.  Land in Sec. 15, T13N, R6E- See Record.  \[ \begin{align*} \text{E\(\frac{1}{2}\text{NW}\frac{1}{4}\text{ & NE}\frac{1}{4}\text{SW}\frac{1}{4}\text{ Sec. 12, T13N, R5E}} \end{align*}  Land in Frac. Lot 3 Sec. 15, T13N, R6E  Lots 9,10,11 Blk 9 Orig. Plat Vil LaValle; Pt: Out 6; Pt: NE\(\frac{1}{4}\text{NW}\frac{1}{4}\text{ Sec. 27, T13N, R3E}} \]  \[ \text{SE}\(\frac{1}{4}\text{SW}\frac{1}{4}\text{ Sec. 31, T13N, R2E}} \] Pt: Lot 15 and all Lot 16 Block 12 Turner & Grubbs Add. Village of Sauk City  Lot 2, Blk. 4, Steidtmann's Add. Vill. Sauk City. Pt. SE\(\frac{1}{4}\text{SE}\frac{1}{4}\text{, Sec. 1-9-6.} \]	tlot
HOLOWIENKO, Estate OFMANN HOPPE HOUSE HOWLEY HOUSE OENDERVOOGT OENDERVOOGT OLLY HORNE	Gen Gerda T. George G. John A. Agnes Elizabeth Agnes Jay Jay Judith D. Irene K.	Shirley M.  Shirley M.  Richard C  Loraine C.  Loren D.	Robert J. Churchill, etu Frank Holowienko  Farmers & Merchants Bank Lutheran Church-Missouri Synod, Southern Wis. Dist.  William Schoenbeck, etux  James P. Howley, etux  William Schoenbeck, etux  State Bank of Wonewoc  Donald L. Anderson, etu  Farmers & Citizens Bank  James E. Berchem, etux  The Production Credit Association of Baraboo The Production Credit	1.8 W.Deed  396121  X W. Deed  396143  Cert. Term 396210  Mortgage 396617  W. Deed 396628  W.Deed 396628  W.Deed 396959  Jen.R.E.Bec. 397103  X W. Deed 397128  Mortgage 397635  W.Deed 397671  Mortgage 397706	June 2 1974 June 2 1974 June 2 1974 June 2 1974 July 1 1974 July 1 1974 July 31 1974 July 31 1974 Aug. 1 1974 Aug. 1 1974 Sep. 16 1974 Sep. 16	5 8: 25 11 28 9 1: 10 3: 25 8: 6 9: 3 1: 2: 17 2:	30 . AM 55 AM 7 PM 20 PM 55 PM 30 AM 30 AM 30 AM 30 PM 30 PM	383 171 386 186 26 383 186 26 383 188 4 385 384 188 5 381 25 384 283 5 384 284 5 384 2	Lots 9 & 10 Pt: Lot 11 Blk 3 Vil. Spring Green Th.  Apt. 11 Bldg. D. Bluffview Courts,/Sumpter Pt: SELSWL Sec. 9, T13N, R6E. Pt: SELSWL 9-13-6 Pt: SELSWL Sec. 9, T13N, R6E  Lots 1 & 2 John Hoppe Sub.; and Lots 184,193,194 Proposed "Second Add. to John Hoppe Sub., etc.  Land in Sec. 15, T13N, R6E- See Record.  ELNWL & NELSWL Sec. 12, T13N, R5E  Land in Frac. Lot 3 Sec. 15, T13N, R6E  Lots 9,10,11 Blk 9 Orig. Plat Vil LaValle; Pt: Out 6; Pt: NELWW Sec. 27, T13N, R3E  SELSWL Sec. 31, T13N, R2E Pt: Lot 15 and all Lot 16 Block 12 Turner & Grubbs Add. Village of Sauk City  Lot 2, Blk. L, Steidtmann's Add. Vill. Sauk City. Pt. SELSEL, Sec. 1-9-6.  ELWL; SWL SWL SELSWL Sec. 36-12-3.	tlot
HOLOWIENKO, Estate OFMANN HOPPE HOUSE HOWLEY HOUSE OENDERVOOGT OENDERVOOGT OLLY ORNE	Ellen Gen Gerda T. George G. John A. Agnes Elizabeth Agnes Jay Jay Judith D.	Shirley M.  Shirley M.  Richard C  Loraine C.  Loren D.	Robert J. Churchill, etu Frank Holowienko  Farmers & Merchants Bank Lutheran Church-Missouri ynod, Southern Wis. Dist.  William Schoenbeck, etux  James P. Howley, etux  William Schoenbeck, etux  State Bank of Wonewoc  Donald L. Anderson, etu  Farmers & Citizens Bank  James E. Berchem, etux  The Production Credit Association of Baraboo	is W.Deed  396121  x W. Deed  396143  Cert. Term 396210  Mortgage 396617  W. Deed 396614  W. Deed 396628  W.Deed 396959  Jen.R.E.Bec. 397103  x W. Deed 397128  Mortgage 397635  W.Deed 397671  Mortgage 397671  Mortgage 397706  Mortgage	June 2 1974 June 2 1974 June 2 1974 June 2 1974 July 1 1974 July 1 1974 July 31 1974 July 31 1974 Aug. 1 1974 Aug. 1 1974 Sep. 16 1974 Sep. 16	5 8: 25 11 28 9 1: 10 3: 25 8: 6 9: 3 1: 2: 17 2:	30 . AM : 55 AM : 50 AM : 7 PM : 20 PM : 42 AM : 30 AM : 30 AM : 30 AM	383 17386 17386 1880 1880 1880 1880 1880 1880 1880 18	Lots 9 & 10 Pt: Lot 11 Blk 3 Vil. Spring Green Th.  Apt. 11 Bldg. D. Bluffview Courts,/Sumpter Pt: SE\(\frac{1}{4}\text{SW}\frac{1}{4}\text{ Sec. 9, T13N, R6E. Pt: SE\(\frac{1}{4}\text{SW}\frac{1}{4}\text{ Sec. 9, T13N, R6E}\) Lots 1 & 2 John Hoppe Sub.; and Lots 184,193,194 Proposed "Second Add. to John Hoppe Sub.,etc.  Land in Sec. 15, T13N, R6E- See Record.  \[ \begin{align*} \text{E\(\frac{1}{2}\text{NW}\frac{1}{4}\text{ & NE}\frac{1}{4}\text{SW}\frac{1}{4}\text{ Sec. 12, T13N, R5E}} \end{align*}  Land in Frac. Lot 3 Sec. 15, T13N, R6E  Lots 9,10,11 Blk 9 Orig. Plat Vil LaValle; Pt: Out 6; Pt: NE\(\frac{1}{4}\text{NW}\frac{1}{4}\text{ Sec. 27, T13N, R3E}} \]  \[ \text{SE}\(\frac{1}{4}\text{SW}\frac{1}{4}\text{ Sec. 31, T13N, R2E}} \] Pt: Lot 15 and all Lot 16 Block 12 Turner & Grubbs Add. Village of Sauk City  Lot 2, Blk. 4, Steidtmann's Add. Vill. Sauk City. Pt. SE\(\frac{1}{4}\text{SE}\frac{1}{4}\text{, Sec. 1-9-6.} \]	tlot
HOLOWIENKO, Estate OFMANN HOPPE HOUSE HOWLEY HOUSE OENDERVOOGT OLLY ORNE OLMAN	Gen Gerda T. George G. John A. Agnes Elizabeth Agnes Jay Jay Judith D. Irene K.	Shirley M.  Shirley M.  Richard C  Loraine C.  Loren D.	Robert J. Churchill, etu Frank Holowienko  Farmers & Merchants Bank Lutheran Church-Missouri Synod, Southern Wis. Dist.  William Schoenbeck, etux  James P. Howley, etux  William Schoenbeck, etux  State Bank of Wonewoc  Donald L. Anderson, etu  Farmers & Citizens Bank  James E. Berchem, etux  The Production Credit Association of Baraboo The Production Credit	is W.Deed  396121 x W. Deed  396143 Cert. Term 396210 Mortgage 396617 W. Deed 396614 W. Deed 396628 W.Deed 396959 Jen.R.E.Bect 397128 Mortgage 397671 Mortgage 397671 Mortgage 397706 Mortgage 397797 Satn.	June 2 1974 June 2 1974 June 2 1974 June 2 1974 July 1 1974 July 1 1974 July 3 1974 July 3 1974 Aug. 1 1974 Aug. 1 1974 Sep. 1 1974 Sep. 1 1974 Sep. 2	5 8:: 25 11 28 9 -9 1:: 3:: 10: 7 8:: 5 8:: 6 9:: 17 2: 19 2:	30 . AM 55 AM 7 PM 20 PM 55 PM 30 AM 30 AM 30 AM 30 PM 30 PM	383 171 386 180 06 383 180 06 385	Lots 9 & 10 Pt: Lot 11 Blk 3 Vil. Spring Green Th.  Apt. 11 Bldg. D. Bluffview Courts,/Sumpter Pt: SELSWL Sec. 9, T13N, R6E. Pt: SELSWL 9-13-6 Pt: SELSWL Sec. 9, T13N, R6E  Lots 1 & 2 John Hoppe Sub.; and Lots 184,193,194 Proposed "Second Add. to John Hoppe Sub., etc.  Land in Sec. 15, T13N, R6E- See Record.  ELNWL & NELSWL Sec. 12, T13N, R5E  Land in Frac. Lot 3 Sec. 15, T13N, R6E  Lots 9,10,11 Blk 9 Orig. Plat Vil LaValle; Pt: Out 6; Pt: NELWW Sec. 27, T13N, R3E  SELSWL Sec. 31, T13N, R2E Pt: Lot 15 and all Lot 16 Block 12 Turner & Grubbs Add. Village of Sauk City  Lot 2, Blk. L, Steidtmann's Add. Vill. Sauk City. Pt. SELSEL, Sec. 1-9-6.  ELWL; SWL SWL SELSWL Sec. 36-12-3.	tlot
HOLOWIENKO, Estate OFMANN HOPPE HOUSE HOWLEY HOUSE OENDERVOOGT OLLY ORNE OLMAN HOLMAN HOLMAN	Gen Gerda T. George G. John A. Agnes Elizabeth Agnes Jay Jay Judith D.  Irene K. Helen	Shirley Shirley M. Richard C Loraine C. Loren D. Loren D.	Robert J. Churchill, etu Frank Holowienko  Farmers & Merchants Bank Lutheran Church-Missouri Synod, Southern Wis. Dist.  William Schoenbeck, etux  James P. Howley, etux  William Schoenbeck, etux  State Bank of Wonewoc  Donald L. Anderson, etu  Farmers & Citizens Bank  James E. Berchem, etux  The Production Credit Association of Baraboo  The Production Credit Association of Baraboo	is W.Deed  396121  W. Deed  396143  Cert. Term 396210  Mortgage 396617  W. Deed 396614  W. Deed 396628  W.Deed 396959  Jen.R.E.Bec 397103  W. Deed 397128  Mortgage 397671  Mortgage 397671  Mortgage 397706  Mortgage 397797	June 2 1974 June 2 1974 June 2 1974 June 2 1974 July 1 1974 July 1 1974 July 3 1974 July 3 1974 Aug. 1 1974 Aug. 1 1974 Sep. 1 1974 Sep. 1 1974 Sep. 2	5 8: 25 11 28 9 1: 10 3: 10 1: 2: 15 8: 15	30 AM 55 AM 7 PM 60 PM 55 PM 642 AM 630 AM 630 AM 630 PM 630 PM 630 PM 630 PM 630 AM	383 171 386 186 280 633 188 4 386 28 4 385 381 28 4 385 381 28 5 381 28 5 381 28 6 28 7 8 7 8 7	Lots 9 & 10 Pt: Lot 11 Blk 3 Vil. Spring Green Th.  Apt. 11 Bldg. D. Bluffview Courts,/Sumpter Pt: SELSWL Sec. 9, T13N, R6E. Pt: SELSWL 9-13-6 Pt: SELSWL Sec. 9, T13N, R6E  Lots 1 & 2 John Hoppe Sub.; and Lots 184,193,194 Proposed "Second Add. to John Hoppe Sub.,etc.  Land in Sec. 15, T13N, R6E- See Record.  ELMWL & NELSWL Sec. 12, T13N, R5E  Land in Frac. Lot 3 Sec. 15, T13N, R6E  Lots 9,10,11 Blk 9 Orig. Plat Vil LaValle; Pt: Out 6; Pt: NELWWL Sec. 27, T13N, R3E  SELSWL Sec. 31, T13N, R2E Pt: Lot 15 and all Lot 16 Block 12 Turner & Grubbs Add. Village of Sauk City  Lot 2, Blk. 4, Steidtmann's Add. Vill. Sauk City. Pt. SELSEL, Sec. 1-9-6.  ELMWL; SWLNWL; WLSWLNEL, Sec. 36-12-3.  ELNWL; SWLNWL; WLSWLNEL Sec. 36, T12N, R3E	tlot
HOLOWIENKO, Estate OFMANN HOPPE HOUSE HOWLEY HOUSE OENDERVOOGT OLLY ORNE COLMAN HOLMAN HOLMAN HOLMAN HOLMAN HOLMAN HOLMAN HOLMAN HOLMAN	Gen Gerda T. George G. John A. Agnes Elizabeth Agnes Jay Jay Judith D.  Irene K. Helen Rep. Gladys Alice C.	Shirley Shirley M. Richard C Loraine C. Loren D. Loren D.	Robert J. Churchill, etu Frank Holowienko  Farmers & Merchants Bank Lutheran Church-Missouri ynod, Southern Wis. Dist.  William Schoenbeck, etux  James P. Howley, etux  William Schoenbeck, etux  William Schoenbeck, etux  State Bank of Wonewoc  Donald L. Anderson, etu  Farmers & Citizens Bank  James E. Berchem, etux The Production Credit Association of Baraboo The Production Credit Association of Baraboo Raymond J. Bohen, etux.  Raymond E. Zobel, etux	1.8 W.Deed  396121  X. W. Deed  396143  Cert. Term 396210  Mortgage 396617  W. Deed 396628  W.Deed 396628  W.Deed 396959  Jen.R.E.Bec. 397103  X. W. Deed 397128  Mortgage 397635  W.Deed 397671  Mortgage 397706  Mortgage 397706  Mortgage 397797  Satn.  397879  Satn.	June 2 1974 June 2 1974 June 2 1974 June 2 1974 July 1 1974 July 19 1974 July 31 1974 July 31 1974 Aug. 1 1974 Aug. 1 1974 Sep. 16 1974 Sep. 16 1974 Sep. 26 Sept. 3	5 8: 25 11 28 9 1: 2 3: 3: 3: 3: 3: 3: 3: 3: 3: 3: 3: 3: 3:	30 . AM 55 AM 7 PM 65 PM 65 PM 630 AM 630 AM 630 PM 630 PM 630 PM 630 PM 630 PM 630 PM 640 PM 650 PM	383 17386 17386 1804 1804 1805 1805 1805 1805 1805 1805 1805 1805	Lots 9 & 10 Pt: Lot 11 Blk 3 Vil. Spring Green Th.  Apt. 11 Bldg. D. Bluffview Courts,/Sumpter Pt: SE\(\frac{1}{4}\)SW\(\frac{1}{4}\) Sec. 9, T13N, R6E. Pt: SE\(\frac{1}{4}\)SW\(\frac{1}{4}\) Sec. 9, T13N, R6E  Lots 1 & 2 John Hoppe Sub.; and Lots 184,193,194 Proposed "Second Add. to John Hoppe Sub.,etc.  Land in Sec. 15, T13N, R6E- See Record.  \[ \begin{align*} \text{Land in Frac. Lot 3 Sec. 12, T13N, R5E} \]  Land in Frac. Lot 3 Sec. 15, T13N, R6E  Lots 9,10,11 Blk 9 Orig. Plat Vil LaValle; Pt: Out 6; Pt: NE\(\frac{1}{4}\)NW\(\frac{1}{4}\) Sec. 27, T13N, R3E  \[ \text{SE}\(\frac{1}{4}\)SW\(\frac{1}{4}\) Sec. 31, T13N, R2E  Pt: Lot 15 and all Lot 16 Block 12 Turner & Grubbs Add. Village of Sauk City  Lot 2, Blk. 1, Steidtmann's Add. Vill. Sauk City. Pt. SE\(\frac{1}{4}\)SE\(\frac{1}{4}\), Sec. 1-9-6.  \[ \text{E}\(\frac{1}{4}\)NW\(\frac{1}{4}\); SW\(\frac{1}{4}\)NW\(\frac{1}{4}\); Sec. 36, T12N, R3E  \[ \text{Volume 253 of Mortgages on page 568.}  \[ \text{Volume 258 of Mortgages on page 234.} \text{Pt: NW\(\frac{1}{4}\)NW\(\frac{1}{4}\) Sec. 10, T12N, R4E also described as	tlot
HOLOWIENKO, Estate OFMANN HOPPE HOUSE HOWLEY HOUSE OENDERVOOGT OLLY HORNE HOLMAN HOLMAN HOLMAN HOLMAN HOLMAN HOLMAN HOLMAN	Gen Gerda T. George G. John A. Agnes Elizabeth Agnes Jay Jay Judith D.  Irene K. Helen Rep. Gladys	Shirley Shirley M. Richard C Loraine C. Loren D. Loren D.	Robert J. Churchill, etu Frank Holowienko  Farmers & Merchants Bank Lutheran Church-Missouri ynod, Southern Wis. Dist. William Schoenbeck, etux  James P. Howley, etux  William Schoenbeck, etux  State Bank of Wonewoc  Donald L. Anderson, etu  Farmers & Citizens Bank  James E. Berchem, etux  The Production Credit Association of Baraboo The Production Credit Association of Baraboo Raymond J. Bohen, etux.	1.8 W.Deed  396121  X. W. Deed  396143  Cert. Term 396210  Mortgage 396617  W. Deed 396628  W.Deed 396628  W.Deed 396959  Jen.R.E.Bec. 397103  X. W. Deed 397128  Mortgage 397635  W.Deed 397671  Mortgage 397671  Mortgage 397797  Satn.  379898  Mortgage	June 2 1974 June 2 1974 June 2 1974 June 2 1974 July 1 1974 July 19 1974 July 31 1974 Aug. 1 1974 Aug. 1 1974 Sep. 1 1974 Sep. 1 1974 Sep. 2 1974 Sept. 3 1974 Sept. 3	5 8: 25 11 28 9 1: 10 3: 25 8: 6 9: 3 1: 10 3: 2: 6 8: 10 3: 2: 10 3: 2: 11 10 10 10 10 10 10 10 10 10 10 10 10	30 . AM 55 AM 7 PM 60 PM 65 PM 30 AM 30 AM 30 PM 27 PM 27 PM 30 AM 26 PM 240 AM	383 384 386 386 386 386 386 386 386 386	Lots 9 & 10 Pt: Lot 11 Blk 3 Vil. Spring Green Th.  Apt. 11 Bldg. D. Bluffview Courts,/Sumpter Pt: SE\(\frac{1}{4}\)SW\(\frac{1}{4}\) Sec. 9, T13N, R6E. Pt: SE\(\frac{1}{4}\)SW\(\frac{1}{4}\) Sec. 9, T13N, R6E  Lots 1 & 2 John Hoppe Sub.; and Lots 184,193,194 Proposed "Second Add. to John Hoppe Sub.,etc.  Land in Sec. 15, T13N, R6E- See Record.  \[ \begin{align*} \text{Land in Frac. Lot 3 Sec. 12, T13N, R5E} \]  Land in Frac. Lot 3 Sec. 15, T13N, R6E  Lots 9,10,11 Blk 9 Orig. Plat Vil LaValle; Pt: Out 6; Pt: NE\(\frac{1}{4}\)NW\(\frac{1}{4}\) Sec. 27, T13N, R3E  \[ \text{SE}\(\frac{1}{4}\)SW\(\frac{1}{4}\) Sec. 31, T13N, R2E  Pt: Lot 15 and all Lot 16 Block 12 Turner & Grubbs Add. Village of Sauk City  Lot 2, Blk. 1, Steidtmann's Add. Vill. Sauk City. Pt. SE\(\frac{1}{4}\)SE\(\frac{1}{4}\), Sec. 1-9-6.  \[ \text{E}\(\frac{1}{4}\)NW\(\frac{1}{4}\); SW\(\frac{1}{4}\)NW\(\frac{1}{4}\); Sec. 36, T12N, R3E  \[ \text{Volume 253 of Mortgages on page 568.}  \[ \text{Volume 258 of Mortgages on page 234.} \text{Pt: NW\(\frac{1}{4}\)NW\(\frac{1}{4}\) Sec. 10, T12N, R4E also described as	tlot
HOLOWIENKO, Estate  HOPPE HOUSE HOWLEY HOUSE HOENDERVOOGT COLLY HORNE HOLMAN HOLMAN HOLMAN HOLMAN HOLMAN HOLMAN HOLMAN HOLMAN HOLMAN	Ellen  Gen Gerda T. George G.  John A.  Agnes  Elizabeth  Agnes  Jay  Jay  Judith D.  Irene K.  Helen  Rep. Gladys  Alice C. David L.	Shirley Shirley M. Richard C Loraine C. Loren D.	Robert J. Churchill, etu Frank Holowienko  Farmers & Merchants Bank Lutheran Church-Missouri Synod, Southern Wis. Dist.  William Schoenbeck, etux  James P. Howley, etux  William Schoenbeck, etux  State Bank of Wonewoc  Donald L. Anderson, etu  Farmers & Citizens Bank  James E. Berchem, etux  The Production Credit Association of Baraboo The Production Credit Association of Baraboo Raymond J. Bohen, etux.  Raymond E. Zobel, etux  Farmers & Merchants Bank	1.8 W.Deed  396121  X. W. Deed  396143  Cert. Term 396210  Mortgage 396617  W. Deed 396628  W.Deed 396628  W.Deed 396959  Jen.R.E.Bec. 397103  X. W. Deed 397128  Mortgage 397635  W.Deed 397671  Mortgage 397706  Mortgage 397706  Mortgage 397797  Satn.  379898  Mortgage 397983  Per.Rep.Deed	June 2 1974 June 2 1974 June 2 1974 June 2 1974 July 1 1974 July 1 1974 July 31 1974 July 31 1974 Aug. 1 1974 Aug. 1 1974 Sep. 16 1974	5 8: 25 11 28 9 1: 10 3: 25 8: 6 9: 3 1: 10 3: 2: 6 8: 10 3: 2: 10 3: 2: 11 10 10 10 10 10 10 10 10 10 10 10 10	30 . AM 55 AM 7 PM 65 PM 65 PM 630 AM 630 AM 630 PM 630 PM 630 PM 630 PM 630 PM 630 PM 640 PM 650 PM	83 83 84 88 88 88 88 88 88 88 88 88 88 88 88	Lots 9 & 10 Pt: Lot 11 Blk 3 Vil. Spring Green Th.  Apt. 11 Bldg. D. Bluffview Courts,/Sumpter Pt: SELSWL Sec. 9, T13N, R6E. Pt: SELSWL 9-13-6 Pt: SELSWL Sec. 9, T13N, R6E. Pt: SELSWL 9-13-6 Pt: SELSWL Sec. 9, T13N, R6E. Lots 1 & 2 John Hoppe Sub.; and Lots 184,193,194 Proposed "Second Add. to John Hoppe Sub., etc.  Land in Sec. 15, T13N, R6E- See Record.  ENWL & NELSWL Sec. 12, T13N, R5E  Land in Frac. Lot 3 Sec. 15, T13N, R6E  Lots 9,10,11 Blk 9 Orig. Plat Vil LaValle; Pt: Out 6; Pt: NELNWL Sec. 27, T13N, R3E  SELSWL Sec. 31, T13N, R2E Pt: Lot 15 and all Lot 16 Block 12 Turner & Grubbs Add. Village of Sauk City  Lot 2, Blk. 1, Steidtmann's Add. Vill. Sauk City. Pt. SELSEL, Sec. 1-9-6.  ENWL; SWLW, WLSWLNE, Sec. 36-12-3.  ENWL; SWLW, WLSWLNE, Sec. 36, T12N, R3E  Volume 253 of Mortgages on page 568.  Volume 258 of Mortgages on page 234.	tlot
HOLOWIENKO, Estate OFMANN HOPPE HOUSE HOWLEY HOUSE OENDERVOOGT OLLY HORNE HOLMAN HOLMAN HOLMAN HOLMAN HOEGE, Estate by Pex	Ellen  Gen Gerda T. George G.  John A.  Agnes  Elizabeth  Agnes  Jay  Jay  Judith D.  Irene K.  Helen  Rep. Gladys  Alice C. David L.  er.Rep. Fern	Shirley Shirley M. Richard C Loraine C. Loren D.	Robert J. Churchill, etu Frank Holowienko  Farmers & Merchants Bank Lutheran Church-Missouri Synod, Southern Wis. Dist.  William Schoenbeck, etux  James P. Howley, etux  William Schoenbeck, etux  State Bank of Wonewoc  Donald L. Anderson, etu  Farmers & Citizens Bank  James E. Berchem, etux  The Production Credit Association of Baraboo The Production Credit Association of Baraboo Raymond J. Bohen, etux.  Raymond E. Zobel, etux  Farmers & Merchants Bank	is W.Deed  396121 x W. Deed  396143 Cert. Term 396210 Mortgage 396617 W. Deed 396614 W. Deed 396628 W.Deed 396959 Jen.R.E.Sec. 397103 x W. Deed 397128 Mortgage 397671 Mortgage 397671 Mortgage 397706 Mortgage 397797 Satn. 379898 Mortgage 397983 Per.Rep.Deed 398119 W. Deed	June 2 1974 June 2 1974 June 2 1974 June 2 1974 July 1 1974 July 1 1974 July 3 1974 Aug. 1 1974 Aug. 1 1974 Sep. 1	5 8: 25 11 28 9 1: 25 3: 10 2: 15 2: 15 2: 15 2: 16 8: 17 2: 15 3: 11 10 7 8: 17	30 . AM 55 AM 7 PM 60 PM 65 PM 642 AM 630 AM 630 AM 630 PM 630 PM 630 PM 630 PM 630 PM 630 PM 630 AM 630 AM 630 AM 630 AM 630 AM	383 17386 17386 1836 1837 1837 1837 1837 1837 1837 1837 1837	Lots 9 & 10 Pt: Lot 11 Blk 3 Vil. Spring Green  Apt. 11 Bldg. D. Bluffview Courts,/Sumpter Pt: SELSWL Sec. 9, T13N, R6E. Pt: SELSWL 9-13-6 Pt: SELSWL Sec. 9, T13N, R6E. Pt: SELSWL 9-13-6 Pt: SELSWL Sec. 9, T13N, R6E.  Lots 1 & 2 John Hoppe Sub.; and Lots 184,193,194 Proposed "Second Add. to John Hoppe Sub.,etc.  Land in Sec. 15, T13N, R6E. See Record.  ELMU & NELSWL Sec. 12, T13N, R5E  Land in Frac. Lot 3 Sec. 15, T13N, R6E  Lots 9,10,11 Blk 9 Orig. Plat Vil LaValle; Pt: Out 6; Pt: NELWWL Sec. 27, T13N, R3E  SELSWL Sec. 31, T13N, R2E Pt: Lot 15 and all Lot 16 Block 12 Turner & Grubbs Add. Village of Sauk City  Lot 2, Blk. 4, Steidtmann's Add. Vill. Sauk City. Pt. SELSEL, Sec. 1-9-6.  ELW SELSEL, SELSEL, Sec. 1-9-6.  ELW SELSEL, SELSEL, Sec. 1-9-6.  ELW SELSEL, SELSEL, Sec. 1-9-6.  ELW SELSEL, SELSEL, Sec. 1-9-6.  ELW SELSEL, SELSEL, SEC. 1-9-6.  ELW SELSEL, SELSEL, SEC. 1-9-6.  ELW SELSEL, SELSEL, SEC. 1-9-6.  ELW SELSEL, SELSEL, SEC. 1-9-6.  ELW SELSEL, SELSEL, SELSEL, SEC. 1-9-6.  ELW SELSEL, S	tlot
HOLOWIENKO, Estate  HOPPE HOUSE HOWLEY HOUSE HOENDERVOOGT HOENDERVOOGT HOLLY HORNE HOLMAN	Ellen  Gen Gerda T. George G.  John A.  Agnes  Elizabeth  Agnes  Jay  Jay  Judith D.  Irene K.  Helen  Rep. Gladys  Alice C. David L.	Shirley Shirley M. Richard C Loraine C. Loren D.  Loren D.	Robert J. Churchill, etu Frank Holowienko  Farmers & Merchants Bank Lutheran Church-Missouri ynod, Southern Wis. Dist.  William Schoenbeck, etux  James P. Howley, etux  William Schoenbeck, etux  State Bank of Wonewoc  Donald L. Anderson, etu  Farmers & Citizens Bank  James E. Berchem, etux The Production Credit Association of Baraboo The Production Credit Association of Baraboo Raymond J. Bohen, etux.  Raymond E. Zobel, etux  Farmers & Merchants Bank  Carroll H. Rabuck, etux  Charles Hall, etux	is W.Deed  396121 x W. Deed  396143 Cert. Term 396210 Mortgage 396617 W. Deed 396628 W.Deed 396816 W.Deed 396959 Jen.R.E.Bect 397103 x W.Deed 397128 Mortgage 397635 W.Deed 397671 Mortgage 397706 Mortgage 3977707 Satn.  379898 Mortgage 397797 Satn.  379898 Mortgage 397983 Per.Rep.Deed 398119 W. Deed 398323	June 2 1974 June 2 1974 June 2 1974 June 2 1974 July 1 1974 July 1 1974 July 3 1974 Aug. 1 1974 Aug. 1 1974 Sep. 1	5 8: 25 11 28 9 1: 10 3: 10 3: 10 2: 17 2: 19 2: 10 3: 10 3: 10 3: 11 2: 12 3: 13 3: 14 3: 15 8: 16 9: 17 8: 17 8: 18 8: 18 8: 19 8: 10 8:	30 AM 55 AM 57 PM 50 PM 55 PM 30 AM 30 AM 30 PM 27 PM 27 PM 30 AM 27 PM 30 AM 30 AM 30 AM 310 PM	83 17 386 4 363 17 386 4 363 18 4 363 18 5 36 83 18 25 84 18 2 86 86 87 89 55 58 18 1 88 1 88 1 88 1 88 1 88 1 88	Lots 9 & 10 Pt: Lot 11 Blk 3 Vil. Spring Green  Apt. 11 Bldg. D. Bluffview Courts,/Sumpter Pt: SELSWL Sec. 9, T13N, R6E. Pt: SELSWL 9-13-6 Pt: SELSWL Sec. 9, T13N, R6E Lots 1 & 2 John Hoppe Sub.; and Lots 184,193,194 Proposed "Second Add. to John Hoppe Sub., etc.  Land in Sec. 15, T13N, R6E- See Record.  ELMU & NELSWL Sec. 12, T13N, R5E  Land in Frac. Lot 3 Sec. 15, T13N, R6E Lots 9,10,11 Blk 9 Orig. Plat Vil LaValle; Pt: Out 6; Pt: NELWL Sec. 27, T13N, R3E  SELSWL Sec. 31, T13N, R2E Pt: Lot 15 and all Lot 16 Block 12 Turner & Grubbs Add. Village of Sauk City  Lot 2, Blk. 1, Steidtmann's Add. Vill. Sauk City. Pt. SELSEL, Sec. 1-9-6.  ELWL; SWLNWL; WLSWLNEL, Sec. 36, T12N, R3E  Volume 253 of Mortgages on page 568.  Volume 258 of Mortgages on page 234. Pt: NWLWL Sec. 10, T12N, R4E also described as Assessor's Lot No. 88. City Reedsburg Lots 5, 6, 7, 8, 9, 10, 11, Block 1 Shaefers Add. Vil. LaValle  Pt: SWLNWL Sec. 9, T12N, R6E.	tlot
HOLOWIENKO, Estate HOFMANN HOPPE HOUSE HOWLEY HOUSE HOENDERVOOGT HOENDERVOOGT HOLLY HOLMAN	Ellen  Gen Gerda T. George G.  John A.  Agnes  Elizabeth  Agnes  Jay  Jay  Judith D.  Irene K.  Helen  Rep. Gladys  Alice C. David L.  er.Rep. Fern  Earl	Shirley Shirley M. Richard C Loraine C. Loren D. Loren D.	Robert J. Churchill, etu Frank Holowienko  Farmers & Merchants Bank Lutheran Church-Missouri ynod, Southern Wis. Dist.  William Schoenbeck, etux  James P. Howley, etux  William Schoenbeck, etux  State Bank of Wonewoc  Donald L. Anderson, etu  Farmers & Citizens Bank  James E. Berchem, etux  The Production Credit Association of Baraboo The Production Credit Association of Baraboo Raymond J. Bohen, etux.  Raymond E. Zobel, etux  Farmers & Merchants Bank  Carroll H. Rabuck, etux	is W.Deed  396121  W. Deed  396143 Cert. Term 396210 Mortgage 396617 W. Deed 396628 W.Deed 396628 W.Deed 396959 Jen.R.E.Bec. 397103  x W. Deed 397128 Mortgage 397635 W.Deed 397671 Mortgage 397671 Mortgage 397797 Satn. 379898 Mortgage 397797 Satn. 379898 Mortgage 397797 Satn. 397879 Satn. 379898 Mortgage 397983 Per.Rep.Deed 398119 W. Deed 398323 Esmt.	June 2 1974 June 2 1974 June 2 1974 June 2 1974 July 1 1974 July 1 1974 July 31 1974 Aug. 1 1974 Aug. 1 1974 Sep. 1 1974 Sep. 1 1974 Sep. 1 1974 Sep. 2 1974 Sep.	5 8: 25 11 28 9 1: 2 10 3: 2 1 10 2: 15 8: 15 8: 16 8: 16 2: 16 8: 16 2: 17 8: 16 2: 19 10: 10: 10: 10: 10: 10: 10: 10: 10: 10:	30 AM 55 AM 7 PM 20 PM 55 PM 30 AM 30 AM 30 PM 30 PM 27 PM 30 AM 26 PM 30 AM 30 AM 310 PM	83 17 386 4 363 17 386 4 363 18 5 363 18 5 363 1	Lots 9 & 10 Pt: Lot 11 Blk 3 Vil. Spring Green  Apt. 11 Bldg. D. Bluffview Courts,/Sumpter Pt: SELSWL Sec. 9, T13N, R6E. Pt: SELSWL 9-13-6 Pt: SELSWL Sec. 9, T13N, R6E. Pt: SELSWL 9-13-6 Pt: SELSWL Sec. 9, T13N, R6E Lots 1 & 2 John Hoppe Sub.; and Lots 184,193,194 Proposed "Second Add. to John Hoppe Sub., etc.  Land in Sec. 15, T13N, R6E- See Record.  ENNL Sec. 15, T13N, R6E- See Record.  ENNL Sec. 15, T13N, R6E  Lots 9,10,11 Blk 9 Orig. Plat Vil LaValle; Pt: Out 6; Pt: NELWL Sec. 27, T13N, R3E  SELSWL Sec. 31, T13N, R2E Pt: Lot 15 and all Lot 16 Block 12 Turner & Grubbs Add. Village of Sauk City  Lot 2, Blk. 1, Steidtmann's Add. Vill. Sauk City. Pt. SELSEL, Sec. 1-9-6.  ELWL; SWL SELSWL SEC. 36, T12N, R3E  Volume 253 of Mortgages on page 568.  Volume 258 of Mortgages on page 234. Pt: NWL SELSWL Sec. 10, T12N, R4E also described as Assessor's Lot No. 88 City Reedsburg Lots 5, 6, 7, 8, 9, 10, 11, Block 1 Shaefers Add. Vil. LaValle Pt: SWL NWL Sec. 9, T12N, R6E.  Pt: SWL NWL Sec. 9, T12N, R6E. Pt: SWL NWL Sec. 9, T12N, R6E.	tlot
HOLOWIENKO, Estate HOFMANN HOPPE HOUSE HOWLEY HOUSE HOENDERVOOGT	Ellen  Gen Gerda T. George G.  John A.  Agnes  Elizabeth  Agnes  Jay  Jay  Judith D.  Irene K.  Helen  Rep. Gladys  Alice C. David L.  er.Rep. Fern  Earl	Shirley Shirley M. Richard C Loraine C. Loren D.  Loren D.	Robert J. Churchill, etu Frank Holowienko  Farmers & Merchants Bank Lutheran Church-Missouri ynod, Southern Wis. Dist.  William Schoenbeck, etux  James P. Howley, etux  William Schoenbeck, etux  State Bank of Wonewoc  Donald L. Anderson, etu  Farmers & Citizens Bank  James E. Berchem, etux The Production Credit Association of Baraboo The Production Credit Association of Baraboo Raymond J. Bohen, etux.  Raymond E. Zobel, etux  Farmers & Merchants Bank  Carroll H. Rabuck, etux  Charles Hall, etux	is W.Deed  396121  W. Deed  396143 Cert. Term 396210 Mortgage 396617 W. Deed 396628 W.Deed 396628 W.Deed 396959 Jen.R.E.Bec. 397103  x W. Deed 397128 Mortgage 397635 W.Deed 397671 Mortgage 397671 Mortgage 397797 Satn.  379898 Mortgage 397797 Satn.  379898 Mortgage 397797 Satn.  379898 Mortgage 397797 Satn.  379898 Mortgage 397879 Satn.  379898 Mortgage 397879 Satn.  379898 Mortgage 397879 Satn.  379898 Mortgage 397879 Satn.  379898 Mortgage 397879 Satn.  379898 Mortgage 397879 Satn.	June 2 1974 June 2 1974 June 2 1974 June 2 1974 July 1 1974 July 1 1974 July 31 1974 Aug. 1 1974 Aug. 1 1974 Sep.	5 8: 25 11 28 9 1: 2 10 3: 2 1 10 2: 15 8: 15 8: 16 8: 16 2: 16 8: 16 2: 17 8: 16 2: 19 10: 10: 10: 10: 10: 10: 10: 10: 10: 10:	30 AM 55 AM 57 PM 50 PM 55 PM 30 AM 30 AM 30 PM 27 PM 27 PM 30 AM 27 PM 30 AM 30 AM 30 AM 310 PM	83 84 85 86 86 86 86 86 86 86 86 86 86 86 86 86	Lots 9 & 10 Pt: Lot 11 Blk 3 Vil. Spring Green  Apt. 11 Bldg. D. Bluffview Courts,/Sumpter Pt: SE\(\frac{1}{4}\)SW\(\frac{1}{4}\) Sec. 9, T13N, R6E. Pt: SE\(\frac{1}{4}\)SW\(\frac{1}{4}\) Sec. 9, T13N, R6E Pt: SE\(\frac{1}{4}\)SW\(\frac{1}{4}\) Sec. 9, T13N, R6E Lots 1 & 2 John Hoppe Sub.; and Lots 18\(\frac{1}{4}\),193,19\(\frac{1}{4}\) Proposed "Second Add. to John Hoppe Sub.,etc.  Land in Sec. 15, T13N, R6E—See Record.  \[ \begin{align*} \text{Land in Frac. Lot 3 Sec. 15, T13N, R6E} \] Land in Frac. Lot 3 Sec. 15, T13N, R6E Lots 9,10,11 Blk 9 Orig. Plat Vil LaValle; Pt: Out 6; Pt: NE\(\frac{1}{4}\)SW\(\frac{1}{4}\) Sec. 27, T13N, R3E \] \[ \text{SE}\(\frac{1}{4}\)SW\(\frac{1}{4}\)Sec. 31, T13N, R2E \[ \text{Pt: Lot 15 and all Lot 16 Block 12 Turner & Grubbs Add. Village of Sauk City \] \[ \text{Lot 2, Blk. 1, Steidtmann's Add. Vill. Sauk City. Pt. SE\(\frac{1}{4}\)SW\(\frac{1}{4}\)Sec. 10, T12N, R4E also described as Assessor's Lot No. 88 City Reedsburg Lots 5, 6, 7, 8, 9, 10, 11, Block 1 Shaefers Add. Vil. LaValle  Pt: SW\(\frac{1}{4}\)NW\(\frac{1}{4}\)Sec. 29, T12N, R6E.  Pt: SW\(\frac{1}{4}\)NW\(\frac{1}{4}\)Sec. 25-13-5, Town of Dellona.	tlot
HOLOWIENKO, Estate TOFMANN HOPPE HOUSE HOWLEY HOUSE TOENDERVOOGT TOLLY HORNE HOLMAN	Ellen  Gen Gerda T. George G.  John A.  Agnes  Elizabeth  Agnes  Jay  Jay  Judith D.  Irene K.  Helen  Rep. Gladys  Alice C. David L.  er.Rep. Fern  Earl	Shirley Shirley M. Richard C Loraine C. Loren D.  Loren D.	Robert J. Churchill, etu Frank Holowienko  Farmers & Merchants Bank Lutheran Church-Missouri ynod, Southern Wis. Dist.  William Schoenbeck, etux  James P. Howley, etux  William Schoenbeck, etux  State Bank of Wonewoc  Donald L. Anderson, etu  Farmers & Citizens Bank  James E. Berchem, etux  The Production Credit Association of Baraboo  The Production Credit Association of Baraboo  Raymond J. Bohen, etux  Raymond J. Bohen, etux  Farmers & Merchants Bank  Carroll H. Rabuck, etux  Charles Hall, etux  State of Wisconsin	is W.Deed  396121  W. Deed  396143 Cert. Term 396210 Mortgage 396617  W. Deed 396614  W. Deed 396628  W.Deed 396959 Jen.R.E.Bec. 397103  x. W. Deed 397128 Mortgage 397635  W.Deed 397671 Mortgage 397706 Mortgage 397706 Mortgage 397797 Satn.  379898 Mortgage 397797 Satn.  379898 Mortgage 397983 Per.Rep.Deed 398119  W.Deed 398323 Esmt. 398541 W.Deed 398728	June 2 1974 June 2 1974 June 2 1974 June 2 1974 July 1 1974 July 1 1974 July 31 1974 July 31 1974 Aug. 1 1974 Aug. 1 1974 Sep. 16 1974	5 8: 25 11 28 9 1: 25 10 1: 25 8: 25 12 2: 25 15	30 AM 55 AM 67 PM 65 PM 642 AM 630 AM 630 AM 630 PM 630 PM 630 PM 630 AM 630 AM 630 AM 630 AM 630 AM 630 AM 630 AM	83 83 84 88 88 88 88 88 88 88 88 88 88 88 88	Lots 9 & 10 Pt: Lot 11 Blk 3 Vil. Spring Green  Apt. 11 Bldg. D. Bluffview Courts,/Sumpter Pt: SELSWL Sec. 9, T13N, R6E. Pt: SELSWL 9-13-6 Pt: SELSWL Sec. 9, T13N, R6E. Pt: SELSWL 9-13-6 Pt: SELSWL Sec. 9, T13N, R6E Lots 1 & 2 John Hoppe Sub.; and Lots 184,193,194 Proposed "Second Add. to John Hoppe Sub., etc.  Land in Sec. 15, T13N, R6E- See Record.  ENNL Sec. 15, T13N, R6E- See Record.  ENNL Sec. 15, T13N, R6E  Lots 9,10,11 Blk 9 Orig. Plat Vil LaValle; Pt: Out 6; Pt: NELWL Sec. 27, T13N, R3E  SELSWL Sec. 31, T13N, R2E Pt: Lot 15 and all Lot 16 Block 12 Turner & Grubbs Add. Village of Sauk City  Lot 2, Blk. 1, Steidtmann's Add. Vill. Sauk City. Pt. SELSEL, Sec. 1-9-6.  ELWL; SWL SELSWL SEC. 36, T12N, R3E  Volume 253 of Mortgages on page 568.  Volume 258 of Mortgages on page 234. Pt: NWL SELSWL Sec. 10, T12N, R4E also described as Assessor's Lot No. 88 City Reedsburg Lots 5, 6, 7, 8, 9, 10, 11, Block 1 Shaefers Add. Vil. LaValle Pt: SWL NWL Sec. 9, T12N, R6E.  Pt: SWL NWL Sec. 9, T12N, R6E. Pt: SWL NWL Sec. 9, T12N, R6E.	tlot

-	$\sim$	~	

FAULTLESS RECORD INDEX					1				
	RANTOR	GIVEN NAMES	GRANTEE	1. NO. OF INSTRUMENT 2. KIND OF INSTRUMENT	DATE OF F	1	PART OF DAY	1. BOOK 2. PAGE	DESCRIPTION OF LANDS
SURNAME	GIVEN NAMES A TO K	GIVEN NAMES L TO Z			MONTH DAY	HOUR	OFDAY	Z. FAGE	
HOSTO -4-3	7		Carl W. Regenberg d/b/a	398872	1974 Dec. 4	9.20	A M	285	W-1 243 243 245
HOSIG, etal	Ernest Barbara H.		Town & Country Builders	Satn. 398968	1974	8:30		285	Volume 261 of Mortgages on page 145.
HOUSTON	Joseph P.Jr.		The Reedsburg Bank	Mortgage 399021	Dec. 11	10:00	MA	· 304 386	Lot 12 Matousek's Add. City Reedsburg
HOLMEN, Etal	Gerald J.	Norma L.	John G. Kinsman, etal	W. Deed	Dec. 16	3:45	PM	98	Pt: $SW_{\mu}^{1}SW_{\mu}^{1}$ Sec. 10, T12N, R6E, Tn. Delton.
		T.3	Rock Sprin The Baraboo National Bank	gs 399043 Cons.R.E.	1974	8.20	A 3.6	285 361	The 1 Cult Cu Day Intil Cultural Ontolonal Co. 6 11
HORSTMANN	Carl H.	Lila	l'he_Baraboo_National_Bank	Sec. Agmt. 399356	Dec. 18			386	V Frac. $\frac{1}{2}$ SW $\frac{1}{4}$ ; SW Frac. $\frac{1}{4}$ NW $\frac{1}{4}$ ; SE $\frac{1}{4}$ NW $\frac{1}{4}$ ; &NE $\frac{1}{4}$ NW $\frac{1}{4}$ Sec. 6-11.
HOKANSON		Mary Werth	James Thomas Werth	Q.C.Deed 399843	Jan. 14	8:30	AM	390 387	Pt: Lot 7 Blk 7 City Reedsburg
HOLOWIENKO	Frank		Zoern J. Hansen, etux	Assign.Leas		10:25	AM	39	Assigns Vol. 378 of Deeds on page 658
HOMMEL		William H	r. James W. Clark, etux	399869 Land Contr	1975 Feb. 24	2.10	PM	387 52	Pt: Lot 3 Blk 6 Moore & Drown's Add. City Baraboo
UOMMETI		WIIII II.		399921	1975	1	1	387	
HOFFMAN.	Harold	•	Jerome Schulz	Q.C.Deed 400178	Feb. 27 1975	8:30 <u>.</u>	AM	102	Pt: $SE_{\mu}^{1}SE_{\mu}^{1}$ Sec. 15, TllN, R3E
HORN	John M.	I	orth-West Telephone Compan	Esmt.	Mar. 19	2:45	PM	278	$N_2^1SW_4^1$ Sec. 15, T13N, R2E, Tn. Woodland
HORSTMAN		Lois J.	Mervin D. Horstman	400497 Q.C.Deed	1975 Apr. 10	9:55	AM	387 510	Pt: SW1NE1 Sec. 35. T12N. R6E
				400509	1975			387	Pt: $SW_{\downarrow}^{\perp}NE_{\downarrow\downarrow}^{\perp}$ Sec. 35, Tl2N, R6E $SW_{\downarrow}^{\perp}NE_{\downarrow\downarrow}^{\perp}$ ; $SE_{\downarrow}^{\perp}NE_{\downarrow\downarrow}^{\perp}$ ; $SE_{\downarrow}^{\perp}NW_{\downarrow\downarrow}^{\perp}NE_{\downarrow\downarrow}^{\perp}$ ; $SE_{\uparrow}^{\perp}NE_{\downarrow\downarrow}^{\perp}NE_{\downarrow\downarrow}^{\perp}$ ; Sec. 21; $SW_{\downarrow\downarrow}^{\perp}NW_{\downarrow\downarrow}^{\perp}$ ;
HOUGH, Estate		Louis C. Reta Mae A.	Pauline Hough	Ord.Sum.Set 400818	Apr. 10 1975	4:10	J PM	528 287	$S_2^1NW_{\mu}^1NW_{\mu}^1$ Sec. 22, Tl2N, R4E, w/except.
HOEGE	•	Robert L.	The Reedsburg Bank	Mortgage	Apr. 29			130	Pt: $NE_{\mu}^{1}NW_{\mu}^{1}$ Sec. 11, Tl2N, $R^{4}E$ $SW_{\mu}^{1}NE_{\mu}^{1}$ ; $SE_{\mu}^{1}NE_{\mu}^{1}$ ; $S_{2}^{1}NW_{\mu}^{1}NE_{\mu}^{1}$ ; $SE_{\mu}^{1}NE_{\mu}^{1}$ Sec. 21; $SW_{\mu}^{1}NW_{\mu}^{1}$
HOUGH		Pauline	Daniel F. Hough	400845 W. Deed	1975 Apr. 30	1:30	PM	43	Sanwanwa Sec. 22. Tl2N. R4E, etc.
	Barbara J.		Western Federal Savings	400846	<u> </u> 1975	ĺ		287	Pt: NETNET Sec. 21, Tl2N, R4E; Pt: SETNET Sec. 21
_HOUGH	Daniel F.		and Loan Association	Mortgage. 400931	Apr. 30			287	Tl2N, R4E, etc.
HOKANSON	James R.	Mary A.	Farmers & Merchants Bank	Mortgage	May 6	8:30	AM	221 287	Lots 7 & 8 Conlin Heights Sub. City Reedsburg
HOLUM		Nancy L. Robert D.	Bank of Prairie du Sac	400989 Mortgage	1975 May 12	8:30	AM		Lot 1 Lubec Meadows, Vil. Prairie du Sac
	Gertrud	and the second s	United States of America	73120	1975				Farm & equip., supplies, inventory, crops, etc. Gov
HOOKS	Cletus		Farmers Home Administration	Fin.St. 401316	May 14 1975	111:50	) AM	287	Lots 1,2,3, $NE_4^{\frac{1}{4}}$ Sec. 3, T8N, R5E, etc.
HOOKER	Jacqueline	. Larry D.	Howard L. Fast, etux	Mortgage 401408		8:30	AM	_502 388	Pt: SW 1 NW 1 Sec. 1, T13N, R2E
HOPPE	John A.		Wisconsin Telephone Company		1975 June 5	8:30	) AM		Lots 3, 4, 5, 6, 7 8, 9, 10 and 32 John Hoppe Sub. Sec. 35, T12N, R6E, Pt.
HOLADAY, Estate	Frank M.		Blanche Holaday	401478 Fin.Jdgmt.	1975			388 476	States 1 & 2, Blk. 2, English's Sub., City of Baraboo. Pt. NW SW 2, Sec. 24-12-6.
			branche noraday	101817	1975			388	
HOENDERVOOGT	Jay Merci	Shirley M. B&D. Sharon W.	Clayton L. Dyer, etux The First National Bank &	Land Cont. 401947	July 1 1975	8:30	AM_	696 288	SEANWA, pt. NEANWA, New Sec. 31-13-2. Lot 7 & Pt: Lot 8 Blk 32 City Baraboo form Adams.
HOMMEL, Etal			Trust Company of Baraboo	Mortgage	July 8	3:10_	PM.	256 389	Lot 3 Blk 6 Moore & Drown's Add. City Baraboo, etc
HOFMANN	Gerda George G.		Robert L. Nenninger, etc	402014 x L.Contr.	1975 July 14	10:15	AM		Lot I Cert.Surv. Map 246 Vol. 2 Cert.Surv. Page 246
	Gerda T.			402040	1975			389_	
HOFMANN	George G.	gas amendaribus residenciens regions recome us reque principal e contra	John W. Cwiklinski, etux	W.Deed 402059	July 15	10:0	MAO.	148_ 389	Lot 1 Cept Surv. 245 Vol. 2 Cert. Surv. 245 w/except
HOCHMUTH	Hulda		Dane W. Nash, etux	W.Deed	July 16	8:30	MA		$SW_{\mu}^{1}NW_{\mu}^{1}$ Sec. 7, T13N, R4E; W3/4W $_{2}^{1}SW_{\mu}^{1}$ Sec. 7-13-3/
HOFMANN	Gerda George G.		Elizbath Romboy	402237 Land Contr	1975 July 28	8:12	AM	389	Lot 1 Cert.Surv.Map 253 Vol. 2 Cert.Surv. P.253
IOTAMI		and the same of th	General Telephone	402261	1975		1	389_	
HONER, Estate by Spl.	Adm. Helen Gerda	R	Company of Wisconsin	Esmt. 402406	July 29 1975	8:30	AM	416 380	Pt: SE <sup>1</sup> <sub>4</sub> SW <sup>1</sup> <sub>4</sub> Sec. 10, Tl2N, R4E, City Reedsburg
HOFMANN	George_G		James Rajsl, Jr., etu	Land Cont	1. Aug. 5	9:23	AM	522 289	Lot 2 Cert. Surv. Map 253 Vol. 2 Cert. Surv. P.25
HOPKINS	John W.	Lynn	Farmers & Citizens Bank	402700 Mortgage	1975 Aug. 22	10:27	AM	289	Pt: W2NW4 Sec. 4, T8N, R5E.
-				402813	1975 Aug. 28		-	390	Lot 46 John Hoppe Sub. City Baraboo
HOPPE	John A.		Thomas J. Kunkler, etux	W. Deed 402826	1975	1:42	PIVI	390_	Lot 46 John hoppe bub. City baraboo
HOLADAY	Blanche		Gary A. Gabel, etux	W. Deed	Aug. 29_	2:55	PM	98	$S_{2}^{\frac{1}{2}}$ Lot 1 & $S_{2}^{\frac{1}{2}}$ Lot 2 Blk 2 English's Sub. City Barab
HOHNEKE	Donald D.	Linda L.	Bank of Prairie du Sac	402916 Mortgage	1975 Sept. 4	9:15	AM_	289	Lot 1 Blk 8 Orig. Plat Vil. Plain, etc.
		_	State of Wisconsin Depart-	402917	1975	1		289	Lot 1 Blk 8 Orig. Plat Vil. Plain, etc.
HOHNEKE	Donald D.		ment of Veterans Affairs	Mortgage 75563	1975			214 Filed	Furnishings, tools, equipment & personal property
HORN	Albin O. Gerda T.	Shirley	P. A. Cary, etal	Fin. St. 403104	Sep. 11	8:30	MA		of Meadow Brook Lodge, River Road, Wis. Dells.
HOFMANN	George G.	,	Warren R. Schultz, etux	W.Deed	1975 Sep. 15	4:15	PM	_390_ _303_	Pt. $SW_{11}^{1}NW_{11}^{1}$ , Sec. 15-13-6, Village Lake Delton.
HOTTMANN		Robert L.	Bank of Spring Green	403145	1975	8.20	ANG	289_	Lots 13 & 14, Hills Add. Blk. 1, Vill. Spring Gree
		Zelpha		Mortgage 403305	1975	8:30		1 200	•
HOOKS		Milton	Leonard_AHooks	Land Contr 403363	Sept. 20	1:05	PM	473 390	Pt: Lots 1,2,3, Blk. 13, Vil. Spring Green
HOEGE, Estate		Stewart		Ord.Sum.Set	Sept 30	10:4	\$_AM	505	$NW_{\frac{1}{4}}^{\frac{1}{4}}NW_{\frac{1}{4}}^{\frac{1}{4}}$ Sec. 11, T12N, R7E; Pt: $NE_{\frac{1}{4}}^{\frac{1}{4}}NW_{\frac{1}{4}}^{\frac{1}{4}}$ Sec. 11-12-
HRON	Ann M.	Roger L.	Baraboo Federal Savings and Loan Association	403658 Mortgage	1975 Oct. 15	2:05	PM	290 52	Lot 6 Blk 5 Orig. Plat Vil. North Freedom
		And developed Annoted Management (Management of Management of Management (Management of Management o		403730 Appl.Trans. Jr. Prop.	1975			390	Volume 358 page 363 and Volume 277 on pagee299
HOFFMAN, Estate	-	Mary B.	Francis N. Hoffman	Jt. Prop. 403824	0ct. 20	_გ:0€	-AM	736 391	Delton
HORNIG, Est. by Per	Rep. Adolph	E• :	Donald S. Halik, etal	W. Deed	Oct. 23	10:0	DO AM	434	Lots 183 & 184 Hiawatha at the Dells Sub., Lake/
HOOK, Etal	Catherine		Bank of Spring Green	404163 Mortgage	1975 Nov. 10	8:30	AM	290 466	Pt: Lot 4 Blk 10 Orig. Plat Vil. Spring Green
		ـــــــــــــــــــــــــــــــــــــ		404491	1975			391	Lot 11 Owl Add. Lake Redstone Sub., etc.
·	Kenneth E.	Lillian B.	Wayne L. Landmeier, etux	W. Deed 404529	Nov. 28			391	,,, .
HOOVER						12.25	1 704		II Tak 30 Take Wasses Gala Galas Described
·	John A.		Clayton O. Tollefson, etu		Dec. 1	1:35	PM	11	Lot 12 John Hoppe Sub. City Barabpo
HOOVER HOPPE	AND THE RESERVE OF THE PERSON	Loraine C.	Clayton O. Tollefson, etu Bank of Prairie du Sac	404554 Mortgage	975		1	291	
HOOVER HOPPE HORNE	John A.	Loraine C.	Bank of Prairie du Sac	404554 Mortgage 404586	1975 Dec. 2	10:00	MA	291 . 149 291	Pt; Lot 4 Blk 32 Turner & Grubb's Add. Vil SaukCit EZNW4; Pt: NW4SE4; NZ Pt: NW4SE4; NZNE4SE4;
HOOVER HOPPE	AND THE RESERVE OF THE PERSON	Loraine C.		404554 Mortgage 404586 Satn. 405023	1975 Dec. 2	9:36	MA C	291 . 149 291 168 392	Pt: Lot 4 Blk 32 Turner & Grubb's Add Vil SaukCit E2NW4; Pt: NW4SE4; N2 Pt: NW4SE4; N2NE4SE4; N2NE4SE4; N2NE4SE4; N2NE4SE4; Lot 5 Blk 1 Hackett's Add. Vil. North Freedom.



(10-J

FAULTLESS RECORD INDEX

FAULTLESS RECORD INDEX G	RANTOR			1. NO. OF INSTRUMENT	DATE OF RECEPTION	1. BOOK	DESCRIPTION OF LANDS
SURNAME	GIVEN NAMES A TO K	GIVEN NAMES L TO Z	GRANTEE	2. KIND OF INSTRUMENT	MONTH DAY HOUR OF D		DESCRIPTION OF LANDS
НОРРЕ	John A.		The Reedsburg Bank	405094 Mortgage	1976 Jan. 5 8:30 A		Lot 33 John Hoppe Sub.
HOPPE	John A.		John A. Hoppe	405215 Amend.Dec.			Amendment to Restrictive Covenants, etc. Volume 379 of Deeds on page 332
HOOK, Etal	Catherine		Bank of Spring Green	405379 Mortgage	1976 Jan. 21 8:30 AM		Pt: Lot 4 Blk 10 Orig. Plat Vil. Spring Green
HONER, Estate	Helen R. Gerda T.		Anna Duhr	405410 Fin. Jdgmt 405450	1976 Jan. 22 11:45 AM	100 172 100	Land in City Reedsburg, See Record
HOFMANN	George G.		Charles Z. Hoffing, etux	Land Contr 405500	Jan. 26 8:30 AM		SWHNEH Sec. 2, Tl2N, R5E  Town of Fairfield
HORNBERGER	Hattie	Ray Sr.	Sauk County	Hwy. Conv 405564		11	Pt: $NW_{\frac{1}{4}}NW_{\frac{1}{4}}$ Sec. 25 & $SW_{\frac{1}{4}}SW_{\frac{1}{4}}$ Sec. 24, Tl2N, R6E/
HOFF	Betty J. Gerda T.	Landon E.	A. Jeffery Little, etux	W. Deed 405664	Jan. 30 2:55 PM	1 399	Pt: SW L Sec. 35-12-6
HOFMANN	George G.		James Jensen, etux	Land Contra 405785	et Feb. 6 8:00 AM	100	NWLSEL Sec. 2, Tl2N, R5E
HOFMANN	George G.	e / Mar marane e meetinee ni otto-traditional-meetineenineenineenineenineenineenineeni	Elmer Swanson, Jr.	405785 W. Deed 405953	1976 Feb. 13 8:30 A	M 717	Pt: SE <sup>1</sup> / <sub>4</sub> SW <sup>1</sup> / <sub>4</sub> Sec. 4, Tl3N, R6E, City Wis. Dells
HOPPE	John A.		James B. Smith, etux	W. Deed 405968 Mortgage	Feb. 27 1:20 PM	101	
HOPPE	John A.	or no manufacture consistence and manufacture control on the con-	The Reedsburg Bank	406034	Mar. 1 8:30 AM	101	Lot 13 John Hoppe Sub.
HOPKINS	John W.	Lynn	Farmers & Citizens Bank	Mortgage 406204	Mar. 3 3:40 PM	101	Pt: W2NW4 Sec. 4, T8N, R5E
HOPPE	John A.	, communication for annual the membership officeron the state of the s	Domenic A, DiGirolamo, et	406275	Mar. 16 11:50 A	101	
HOPPE	John A. Eunice H.		David N. Johnson	W. Deed 406463	Mar. 19 2:25 1	101	Lot 20 John Hoppe Sub. City Baraboo
HOLZINGER	Kurt K.	· -	Farmers & Merchants Bank	Assign.L.C. 406622	1976	102	Assigns Volume 340 of Deeds on page 48
HOLLEY	_Alvin_R	Maria F.	R L C Investments, Inc.	Mortgage 406762	Apr. 12 2:50 PM	102	Pt: SWHSEH Sec. 5, T13N, R6E
HODGE	Earl W.	Ruth E.	Neal Schmidtke, etux  Vernon Electric Cooperati	W. Deed 406752	1976	102	Pt: NWSW Sec. 9, Tl2N, R6E, Tn.oF Delton.
HOOKER	Jacqueline Gertrud	Larry D.		406810	Apr. 16 8:30 AM	102	Pt: $SW_{\overline{4}}^{1}NW_{\overline{4}}^{1}$ Sec. 1, T13N, R2E $NE_{\overline{4}}^{1}SE_{\overline{4}}^{1}; SE_{\overline{4}}^{1}SE_{\overline{4}}^{1} Sec. 31, T9N, R5E; Pt: SW_{\overline{4}}^{1}SW_{\overline{4}}^{1}$
HOOKS	Dolores P. James D.		Farmers & Citizens Bank State of Wisconsin Depart ment of Natural Resources	406849	t.Apr. 20 8:30 A 1976 Apr. 21 8:45 AM	102	Sec. 32, T9N, R5E; NWLNWL Sec. 5, T8N, R5E, etc.  NWLSWLNWL & NONELSWLNWL Sec. 16, T11N, R7E
HOLLEY	Alvin R.	Maria F.	Nathaniel Harris, etal	80498 Fin. St.	976 Apr. 22 8:30 AM		all furn-fixtures-equip-on Pt: SW4SE4 Sec. 5-13-6, etc.
HOLLAND	Dolores P. James D.		The First National Bank & Trust Company of Baraboo	406954	1976	102	$N_{\overline{S}}^{1}SW_{\overline{4}}^{1}NW_{\overline{4}}^{1}$ Sec. 16, Tlln, R7E
HOPPE	John A.		Baraboo Federal Savings and Loan Association	406937 Sub.Agmt.	1976	102	Reel 101 Image 607. Lot 20 John Hoppe Sub. City Baraboo
OLLOWAY	7 VIII VIII VIII VIII VIII VIII VIII VI	Sharon	Farmers State Bank, Hillsbo	406964	1976 Apr. 28 8:30 AM	102	Pt: $NW_{\frac{1}{4}}^{\frac{1}{4}}NW_{\frac{1}{4}}^{\frac{1}{4}}$ Sec. 31 Pt: $SW_{\frac{1}{4}}^{\frac{1}{4}}SW_{\frac{1}{4}}^{\frac{1}{4}}$ Sec. 30, Tl3N, R2E
HOUGH	David	Marcella		407021	1976 t. Apr. 30 8:30 AM	102	$N_{\mathbb{Z}}^{1}N_{\mathbb{Z}}^{1}NE_{\mathfrak{t}}^{1}$ Sec. 8, Tlln, R3E.
HOFFING	Carolyn L.	THE THE PARTY AND ADDRESS OF THE PARTY OF TH	Larita M. Provorse	407327 Land Contr.	1976	103	Lot 1 Cert. Surv. Map 358 Vol. 2 Cert. Surv. Page 358
HOEGE	Beverly L. Dale R.	. , , , , , , , , , , , , , , , , , , ,	General Telephone Company of Wisconsin	407387 Esmt.	1976 May <b>1</b> 7 8:30 A		Pt: Lot 16 & 17 Blk 14 Clarks Second Add. City Reeds
HOPPE	John A.		John E. Cabaj, etux	407410 W. Deed	1976    May 17 12:01   P	103	Lot 21 John Hoppe Sub. City Baraboo
HOTTMANN		. Robert L.	Bank of Spring Green	407580 Mortgage	1976 May 25 8:30 AM		Lots 13 & 14 Blk 1 Hill's Add. Vil. Spring Green
норре		Martha M. Lee C.	The Baraboo National Bank	407685 Mortgage	1976 May 28 3:20 PM	646	Pt: Lot 1 Cert. Surv. 361 Vol. 2 Cert. Surv. P.361 in Pt: $NW_{+}^{1}SE_{+}^{1}$ Sec. 25, Tl2N, R6E, Tn. Baraboo
HOUCK	a so common dissipations absorbed as company and designative distributions as	Rita	John Houck	407824 Q.C.Deed	1976 June 7 8:30 AM		Lot 20 Eagle Add. Lake Redstone Sub.
HOPPE	John A.	The second of th	Wisconsin Power and Light Company, 24	407974 Esmt.	1976 June 14 8:30 A		Pt: Lots 43,32,10 John Hoppe Sub. Plat
HRUBESKY	John P.	a managan angga panggang ni na na 2 na ni 1 l na na na	William R. Jauguet, etal		1976 June 21 8:30 AM	104	Lots 8 & 9 Wren Add. Lake Redstone Sub., etc.
HOLZEM, Etal, Ptff.	es est our or constituted due constitutiones que montanguages y man acces and a par-	Marvin	Dfdts. Phillip B. Skillings, eta	408371 Lis Pens. 408495	1976 June 30 9:25 AM	268 104	Pt: $NW_{4}^{1}SE_{4}^{1}$ & $SW_{4}^{1}SE_{4}^{1}$ Sec. 28, T13N, R6E, Tn. Delton.
НОРРЕ	John A. Gertrud		Donald C. Dallmann, etux	W. Deed	1976 July 6 2:00 PM	1 817	Lot 23 John Hoppe Sub. City Baraboo
HOOKS	Cletus		Farmers & Citizens Bank	408657 Mortgage 408640	1976 July 13 1:32 PM	105 1 91	Cert. Surv. Map VII P 379, parcel of land in NW LNW L & SW LNW LSec. 5, T8N, R5E, Tn. Troy
HORENBERGER, Est.	Barbara J.	Raymond (	.,Sr. Hattie Horenberger	0rd.Sum.s <sub>e</sub> t	1976 July 13 9:20 AM		Int. in Land Contract Vol.366 Page 502 NELSWL, S2SWL Sec. 24, N2NWL Sec. 25, Tl2N, R6E, etc.  Pt: NELNEL Sec. 21, Tl2N, R4E; Pt: SELNEL Sec. 21, Tl
HOUGH	Daniel F.	Susan L.	Western Federal Savings and Loan Association	Mortgage 408663	July 13   10:00 AM	105 1 73 105	R4E; $S_{2}^{L}NW_{4}^{L}NW_{4}^{L}$ Sec. 22, The $SW_{4}^{L}NW_{4}^{L}$ Sec. 22-12-4
HOHNEKE	· · · · · · · · · · · · · · · · · · ·	Robert B.	Louis L. Holmquist, etux First Federal Savings and	W. Deed	July 14 8:30 AM	105	Land in Village of Prairie du Sac- See Record
HOLMQUIST	Jackolyn A. Gertrud	Louis L.	Loan Association of Wiscon	sin Mortgage 408679	July 14 8:30 AM	106	Landin Village of Prairie du Sac - See Record Lot 1 Cert. Surv. 378 Vol. 2 Cert. Surv. page 378
HOOKS	Cletus	Zelpha	James M. Hamburg, etux	W. Deed 408760	July 14 11:00 A	105	in NW <sup>1</sup> Sec. 5, T8N, R5E, Tn. Troy.
HOOKS		Milton	Lawrence D. Owens, etux	W. Deed 408835	July 19 8:30 AM	105	Pt: NEuSEuSEu Sec. 23, T9N, R5E
HOLLOWAY .	Eloise V.	Larry A.	Cellus R. Biles, etux.	Esmt. 408920	July 21 2:50 PM	105	Pt: NE <sub>4</sub> SE <sub>4</sub> Sec. 2-11-5, Vil. North Freedom
HOREJSI	Frances M. Dolores P.	Robert J.	State of Wisconsin Depart-	W. Deed 408964	July 26 12:50 I	105	
HOLLAND	James D.		ment of Natural Rseources	W. Deed 408950	July 27 3:05 I	M 558 105	NWHSWHNWH & NINEHSWHNWH Sec. 16, TIIN, R7E  Lot 1 Cert. Surv. Map 226 in SWHNWH Sec. 33,
HOLLIDAY	Carolyn L.	Richard A.	Ray -Van Incorporated	408995	1976	105	T12N, R6E, Tn. Baraboo $SE_{\mu}^{1}SE_{\mu}^{1}$ Sec. 35, T11N, R7E; Pt: $NE_{\mu}^{1}NE_{\mu}^{1}$ Sec. 2, T1ON,
HOFFING	Charles Z.		Edward P. Riccardo	Land Contr.	July 29   3:15   PA		R7E, Vil. Merrimac, etc.

LOCATE	NAME	BY	REFERENCE	TO	KEYTABLE	IN	FRONT	OF THIS	SECTION.

FAULTLESS RECORD INDEX									
	RANTOR	C	GRANTEE	1. NO. OF INSTRUMENT 2. KIND OF INSTRUMENT	DATE OF		_	1. BOOK 2. PAGE	DESCRIPTION OF LANDS
SURNAME	GIVEN NAMES A TO K	GIVEN NAMES L TO Z		2. KIND OF INSTRUMENT	MONTH DAY	HOUR	PART OF DAY	2. PAGE	
HOOKER	Jacqueline	F. Larry D.	State Bank of Wonewoc	409110 Mortgage	1976 Aug. 3	2:25	PM	105 759	Pt: SW <sup>1</sup> / <sub>4</sub> NW <sup>1</sup> / <sub>4</sub> Sec. 1, T13N, R2E
akkanintanintanintanin a 🔻 k ar - / ar me mag-a memal at melantihanintah menjudi substituti menjudi substituti menjudi substituti menjudi substituti menjudi substituti menjudi substituti menjudi substituti menjudi substituti menjudi substituti menjudi substituti menjudi sebaga		Martha M.		409223	1976			105	
HOPPE		Lee C.	Deppe Lumber Co., Inc.	W.Deed 409340	1976	1:55		106	
HOLMES, Est. by Per	Rep. Bevelyn		Ronald J. Edwards, etux	Per.Rep.Dee 409397	Aug. 13	9:30	) AM	129	Add. City Baraboo
HOLMAN	Irene K.	Loren D.	Alvin W. Verthein, etal	W. Deed	Aug. 17	8:30	MA C	205	$E_{2}^{1}NW_{+}^{1};SW_{+}^{1}NW_{+}^{1}$ & $W_{2}^{1}SW_{+}^{1}NE_{+}^{1}$ Sec. 36, T12N, R3E
HOPKINS	jJohn W.	Lynn	Alvin C. Hellenbrand, etu	409426 W. Deed 409448	1976 Aug 1	8:30	AM C	245	Lot 1 Cert. Surv. 414 Vol. 2 Cert. Surv. Page 411 Pt: Wanwa Sec. 4, T8N, R5E
HOUTKAMP		Marvel A.	Bluffview Acres, Inc.	Contr.Sale	1976 Aug. 18	2:42	PM	279	Apt. 3 Bldg. J Town of Sumpter
HOUTKAMP		Marvel A.	Bluffview Acres, Inc.	409449 Surr. Lease	1976 Aug. 18	2:42	PM	106 281	Surrender of Lease by Lessee to Lessor-See Record
HODGE	Earl	Ruth	Harland Schmidtke, etal	409520 W. Deed	1976 Aug. 2		12 P	106	
		Martha M.		409580	1976			106	
HOPPE	distance and the state of the s	Lee C.	Calvin F. Kerr, etux	W. Deed 409592	Aug. 24		Pm	106	Pt: NW\(\frac{1}{4}\)NE\(\frac{1}{4}\) Sec. 35-12-6  Lots 5 & 6 Block 6 Post and Hoxie's Add.
HOTTMANN		Robert L.	Bank of Spring Green	Mortgage 409647	Aug. 25	8:30	MAC	511 106	Vil. Spring Green
HOSIG		Ruth Caroly	Miriam Barnhart	W. Deed	Aug. 26	1:22	PM	583	Pt: SE <sup>1</sup> NE Sec. 33, Tl2N, R6E
HOLFORD	Connie Arthur Ray	me e e e agua e manualmantoneren ar ar de dellación	Raymond L. Christian, Jr		1976 Aug. 31	8:30	MA.	679	Lots 1, 2, 3, Block 1 Kitchen's Add, Lone Rock being Pt: NW SW Sec. 7-8-3
HOBLER	Kay	Roger W.	The Baraboo National Bank	409889 Mortgage	1976 Sep. 8	2:55	5 PM	106 942	Pt: SW 1 NW 1 Sec. 18, Tl2N, R6E
HOUGH	Barbara J. Daniel F.	Amongopous ( ) ( ) ( ) ( ) ( ) ( ) ( ) ( ) ( ) (	Production Credit Association of Baraboo	409887 Mortgage	1976 Sep. 8		1 1	106	Pt: $NE_{\overline{L}}^{1}NE_{\overline{L}}^{1}$ Sec. 21, T12N, R4E; Pt; $SE_{\overline{L}}^{1}NE_{\overline{L}}^{1}$ Sec. 21, T12N, R4E; Sc. 22, T12N,
	Charlotte			409990	1976		!	107	
HOLMES	Carroll		The Reedsburg Bank Baraboo Federal Savings	Mortgage 410191	Sep. 15	10:3	O AM	107	
HORMAN	James A.	Susan A.	and Loan Association	Mortgage 410354	Sep. 23	3:10	PM	380 107	Lot 4 Hein's Add. City Baraboo
HOUCK	John	and the employment the same and the same of the same and	Denis P. McNamara, etux	W. Deed	0ct. 4	8:30	MA	617	Lot 20 Eagle Add. Lake Redstone Sub.
HOFFMAN	Cyril J.		The Baraboo National Bank	410620 Mortgage	1976 Oct. 1	 5_2:30	PM		Lot 9 Blk 21 Pt of City Baraboo form. Adams
HORTON	Barbara R. Charles M.		Blackhawk Columbian, Inc.	410611 Q.C.Deed	1976 Oct. 15		1 1	108	Lots 3 & 4 Cert. Surv. 454 Vol. 3 Page 454
to the second of the second se				410873	1976			108	
HORTON	Georgiana V.	William H.	Virginia L. Foulk	Land Cont 410855	r. Oct. 2 1976	8 2:20	J PM	399_	Pt: Frac. 2 Sec. 20, T9N, R6E
_HOSIG	Donald L. Betty J.	THERE IS NOTED IN COMP. INCOME.	Bank_of_Spring_Green	Mortgage_ 410932	Oct. 28	10:00	MA C	381 108	Pt: $NE_{4}^{1}SW_{4}^{1}$ & Pt: $SE_{4}^{1}SW_{4}^{1}$ Sec. 8, T9N, R5E
HOFF	Helen R.	Landon E.	Kenneth Schultz, etux	W.Deed	Nov. 1	9:45	AM	494	Pt: NW SW Sec. 15, Tl2N, R4E, Tn. Reedsburg
HOPPE		Martha M. Lee C.	The Baraboo National Bank	410990 Assign.L.C		3:00	PM	108 :590	Assigns Reel 103 Image 379
норре		Martha M. Lee C.	The Baraboo National Bank	410991 Mortgage	1976 Nov. 2	3:00	PM		Lot 1 Cert. Surv. 361 Vol. 2 Cert. Surv. Page 361 in $NW_{11}^{1}SE_{11}^{1}$ Sec. 25, T12N, R6E, Tn. Baraboo
TIOT ACTING	G13 T	No.	The First National Bank & Trust Company of Barabo	411255	1976 e Nov. 16			109 57	$E_{2}^{1}W_{2}^{1}E_{2}^{1}SE_{4}^{1}NW_{4}^{1}$ Sec. 25, Tl2N, R6E. Pt: $E_{2}^{1}W_{2}^{1}E_{2}^{1}SE_{4}^{1}$ NW <sub>4</sub> Sec. 25, Tl2N, R6E. Pt: $E_{4}^{1}SE_{4}^{1}NW_{4}^{1}$ Sec. 25-12-6
HOLMEN	Gerald J.	Norma L.		411416	1976	1.		109	$SW_{4}^{1}NW_{4}^{1}$ Sec. 7, T13N, R3E; W3/4 $W_{2}^{1}SW_{4}^{1}$ Sec. 7,
HOCHMUTH	Hulda	TO 1 I SECURE ASSESSMENT A DESIGNATION OF STREET, SECURIOR SECURIO	Dane W. Nash, etux	W. Deed . 411474	Nov. 24	1		313 109	T13N, R3E, w/except. Pt: Lot 15 and Lot 16 Block 12 Turner & Grubb's
HOLLY	. Judith D.	Richard C.	Judith D. Holly Baraboo Federal Savings	Q.C.Deed 411762	Nov. 29	8:30	AM	386 109	Add. Sauk City Prairie du Sac
HOLWAY	John .	Mary L.	and Loan Association	Mortgage 411920	Dec. 13	1:35	PN		Lot 4 & Pt: Lot 3 Blk 3 Cumming's Add. Vil./
HOMMEL	•	Marcia D.	William H. Hommel, Jr.	W. Deed	Dec. 20	2:40	PM	84	Pt: Lot 3 Blk 6 Moore & Drown's Add. City Baraboo
HOLZMILLER	Herman		Harold Crossland	411949 Affidavit	1976 Dec. 2	1 11	:23 A	110 M 127	Cert. Surv. Map 497 Vol. 3 Page 497 Cer. Surv. in $NE_{\perp}^{1}SW_{\perp}^{1}$
HOFF		Madeleine M. Ole W.	Ernest C. Roloff, Jr.,	412030	1976			110	Pt: $E_{2}^{1}SE_{4}^{1}$ & Pt: $SE_{4}^{1}NE_{4}^{1}$ Sec. 7, T13N, R4E
THE PROPERTY OF THE PROPERTY O	Celia A.		Baraboo Federal Savings	412154	1976			110	Pt: Lot 7 Blk. 28 City Baraboo form. Adams. Pt:S
HOHN	Gerald P.		and Loan Association	Mortgage 412177	Dec 30 1977	1:1	C PN	382	SET Sec. 22, TI3N, R7E Pt: Lots 21, 23 All Lot 22 Blk 2 Jacob's Sub. and
_HOSIG,_Etal	Ernest		Terry J. Maschman, etal	Land Contr. 412544	Jan. 3	B:30	MA	111	replat Vil. Prairie du Sac, etc.
HOOKER	Jacqueline F	Larry_D	State_Bank_of_Wonewoc	C.R.E.S.Agt.	Jan. 21	8:30	MA.	10	Pt: $SW_{\overline{\mu}}^{1}NW_{\overline{\mu}}^{1}$ Sec. 1, Tl3N, R2E
HOLLIS		Marlene Joyce	Marlene Joyce Jones			2:15	PN		Order for Change of Name - See Record
HOOKER	Elizabeth	Lawrence	Farmers & Merchants Bank	413185 Mortgage	1977 Mar. 2	9:10	AM	112 75	$S_{2}^{1}S_{2}^{1}NW_{L}^{1}$ Sec. 30, T13N, R4E
HORWICH	John L.		LMI Investors and United	413175 Aff.Decl.In	1977			112	$S_{2}^{1}S_{2}^{1}NW_{4}^{1}$ Sec. 30, T13N, R4E 1 & 2 Sec. 19, T8N, R4E, etc. Pt: $SE_{4}^{1}SE_{4}^{1}$ & $SW_{4}^{1}SE_{4}^{1}$ Sec. 18, & $NE_{4}^{1}$ & Gov. Lots/
	Celia	t del landingschaftschropersche in der den den den den den den de de de de de de de de de de de de de	Realty Trust	413226	1977			112	
HOHN	Gerald P.		Harold J. Machtan	Mortgage 413296	Mar. 4		MA	112	Pt: Outlot 7 Brown's Add. City Baraboo Lot 33 John Hoppe Sub. City Baraboo being in
HOPPE	John A.		Dennis F. Holtz, etux	W. Deed 413346	Mar. 9	1:40	PM	. 235 112	$N_{2}^{\frac{1}{2}}NW_{4}^{\frac{1}{4}}$ Sec. 35, Tl2N, R6E Reel 102 Image 43. Pt: $SW_{4}^{\frac{1}{4}}SE_{4}^{\frac{1}{4}}$ Sec. 5, Tl3N,
HOLLEY	Alvin R.	Maria F.	Larry A. Jung, etux	Assign.L.C.	Mat. 11	10:	3 <mark>0 AN</mark>	303	R6E, Tn. Delton
HOLZMILLER	Herman	*	Ellsworth Olson	413335 Affidavit	1977 Mar. 11	9:20	AM		Volume 3 Cert. Surv. Page526
HOLVERSON	Delores D. Delmar L.	,	Michael L. Holverson	_413360 W. Deed	1977 Mar. 11	. 3:3	5 PN	112 336	Pt: $SE_{4}^{1}SE_{4}^{1}$ Sec. 18, TllN, R5E, Tn. Freedom, etc.
HOFFLAND, Etal	JoAnne B.	THE PROPERTY OF THE PARTY OF TH	Baraboo Federal Savings	413656	1977			112	Pt: $NE_{4}^{1}SW_{4}^{1}$ Sec. 21, T13N, R6E
** The state of a second secon	Gerda T.		and Loan Association	Mortgage 413665	Mar. 2	1	3D AM	112	<b>∥</b> . • • • • • • • • • • • • • • • • • •
HOFMANN	George G.	Lorraine T	Lance A. Thermes	W. Deed 413790	Mar. 29	1		113	Pt: SW <sup>1</sup> 4NE <sup>1</sup> 4 Sec. 25, T13N, R5E
HOLMES	Cheryl A.	Samuel E.	Thomas J. Kowalski	W. Deed 413791	Apr. 5	8:30	AM	134 113	Lot 12 Blk 11 South Park Add. City Reedsburg
		1	II	・一ン・フユ	11 ・フル	1	1 1		II
HOLMES	Darrell Judy M.	nome and an are a constitution recommendation of the second second	Thomas J. Kowalski	W. Deed 413855	Apr. 5	8:30	MA  C	135 113	Lot 11 Blk 11 South Park Add, City Reedsburg



FAULTLESS RECORD INDEX	RANTOR				DATE C	F RECEPTI	ON		
SURNAME	GIVEN NAMES A TO K	GIVEN NAMES L TO Z	GRANTEE	1. NO. OF INSTRUMENT 2. KIND OF INSTRUMENT	MONTH	DAY HOUR	PART OF DAY		DESCRIPTION OF LANDS
HOWLEY	James P.		Sauk County Highway Dept.	413909 Hwy.Convey. 413989	1977 Apr.	8 10:5	AM D		Pt. $NE_{\mu}^{1}SW_{\mu}^{1}$ , Sec. 12-13-5, Town of Dellona
HOOK, etal	Catherine		Bank of Spring; Green	R.E.Sec.Agt.	. Apr. 1	4 8:30	) AM	113 416	Pt. lot.4 blk. 10 Orig. Plat Vill. Spring Green.
_HOOD	Donald W.	Mabel M. Martha M.	Ernest L. Cady, etux	414020 W. Deed 414077	1977 Apr. 1			113	Lot 46 & W1 Lot 47 Warren Park City Baraboo Lot 3 Scenic Heights Sub. to City of Baraboo,
HOPPE .	Jacqueline J	Lee C.	William S.Steinhorst, etux State of Wisconsin Depart-	W. Deed 414201	Apr. 1977		O PM	542 113 729	being Pt: NW <sup>1</sup> / <sub>4</sub> NE <sup>1</sup> / <sub>4</sub> 35-12-6.
HOEGE	James S.	Zelpha G.	ment of Veterans Affairs	Mortgage 414217	1977	8:00		113	Pt: SW <sup>1</sup> <sub>4</sub> SE <sup>1</sup> <sub>4</sub> Sec. 33, T1ON, R6E  Lot 6 w/except. and Lot 7 Block 1 Leeson and
HOOKS	Gladys M.	Milton C.	Delbert M. Meise, etux	W. Deed 414405	Apr 1977	26 8:30		114	Paar's Add. Vil. Spring Green
HOLLER	Donald_A	d deri delt deligationi monero diladishimo monera accomo decima della de	Franklin Brander .	Land Cont: 414534	1. May 1977	3 8:30	AM C	78 114	Pt: $NE_{\mu}^{1}NW_{\mu}^{1}$ Sec. 3, T8N, R3E
HOFMANN	Donna M.	Thomas J. Zelpha G.	David M. Cipra	W. Deed 414681	May 6	10:5	AM	258 114	$NE_{\mu}^{1}SE_{\mu}^{1}$ Sec. 31, T13N, R2E, Tn. Woodland
HOOKS		Milton C.	Glenn N. Williams, etux'	Land Cont 414691			O AM	473 114	Lots 8 & 9 Blk 1 Leeson & Paar's Add. Vil. SpringGreen
HOPPE	John A.		Fredrick C. Larson, etu	Land Cont	. May		25 P		Lot 58 John Hoppe Sub. City Baraboo
норре	John A.	The control of the co	Walter D. Smith, etux	414726 W. Deed	1977 May 1	6 4:20	PM		Lot 60 John Hoppe Sub. City Baraboo
HOPPE	John A.	Norm of the control of the state statement of the control of the statement of the control of the	Jeffrey G. Herrmann, etu	And the second contract of the second contrac	- I I	18 9:3	AI	11	Lot 27 John Hoppe Sub. City Baraboo
НОРРЕ	John A.		Thomas W. Shookman, etux	414967 W. Deed	1977 May 2	5 9:15	AM	114 893	Lot 44 John Hoppe Sub. City Baraboo
	Francis A.		Richard H. Gumz	415128 Q.C.Deed	1977 June			115	Pt: $SE_{u}^{1}NW_{u}^{1}$ Sec. 13, Tl2N, R7E
HOHL	Gerda T.	— Mr. of the characteristic are done of the contract an elementary of the con-	John A. Anchor	415277 W. Deed	1977	6 10:3	1	115	
HOFMANN, Etal	George G.			415262	1977		1	115	Lot 37 First Add. Hiawatha of the Dells Vil. Lake Deta
HOLDEN	James M. Betty Louise		Bank_of_Wisconsin_Dells	Mortgage 415465	1977	j	ЗФ АМ	115	Lots 1,2,3, Blk 8 Dells Manor Unit 1 Vil. Lake Delton
HOLSTLAW	Bernard .		Allen Gudenschwager, etux The South Wisconsin Distri	W.Deed	June 1	3. 1:05	PM	718 115	$N_{2}^{\frac{1}{2}}N_{2}^{\frac{1}{2}}N_{4}^{\frac{1}{4}}$ , Sec. 2-10-3. Pt. $N_{2}^{\frac{1}{4}}N_{2}^{\frac{1}{4}}$ , Sec. 3-10-3, etc.
норре	JohnA.	e offices have prop or organ experience property or species over one passively property.	of The Lutheran Church-Mo.S	ynod W. Deed 415804	June 1977	15 10:3	AM DE	824 116	Pt: SETNWT Sec. 35, Tl2N, R6E, City Baraboo
HOPKINS .	John W.	. Lynn	Farmers & Citizens Bank	Mortgage	June 2	4 2:59	PM	297	Pt: W2NW4 Sec. 4, T8N, R5E
ноу	Joseph Rex	Marcia Ann	William H. Kring, etux	415816 Mortgage	1977 June 2	3:5	O PM	116 315	Lot 50 Bluebird Add. Lake Redstone Sub., etc.
HOY	Joseph Rex	Marcia Ann	John Bodendein, etux	415817 Mortgage		24 3:50	PM		Lot 50 Bluebird Add. Lake Redstone Sub., etc.
HOLLOWAY	Allen H.	Shirley A.	Western Federal Savings and Loan Association	415843 Mortgage	1977 June	27 9:5	5 AM	116 359	Lot 1 Cert. Surv. 574 in Vol. 3 Cert. Surv. Page 574 being Pt: NELSW Sec. 11, T13N, R5E, Tn. Dellona
HOPPE	John A.		David E. Gugger	415848 W. Deed	1977 June 2	7 1:25	PM	116 366	Lot 51 John Hoppe Sub. City Baraboo
НОРРЕ	John A.	and analitication contractive department and analitic section and and an are a	David E. Gugger	415849 W. Deed	1977	27 1:2	1	116 M 367	Lot 43 John Hoppe Sub. City Baraboo
N TO F F N THE THE STATE OF ST	The state of the s	. Les administrations par et le le les des communes de les districts de la la la commune	David E. Gugger	415850 W. Deed	1977 June 2			116	
HOPPE	John A.			415851	1977		<del>                                     </del>	116	Lot 50 John Hoppe Sub. City Baraboo
HOPPE :	John A.		David E. Gugger	W. Deed 415963	June 1977	27 1:2	9 P	116	Lot 45 John Hoppe Sub. City Baraboo
HOSIG	Donald L. Gerda T.	Material and the substitute contains to the set of substitute and the	Harold M. Pape, etux	W. Deed 416235	June 1977		BO AM	117	Pt: NEuSWu & Pt: SEuSWu Sec. 8, T9N, R5E, etc. Lot 6 Country Estates Sub. Vil. Lake Delton in NEu
HOFMANN, Etal	George G. Alice C.		Charles R. Pearson	Land Contract 416236	1977	13 10:	ФОАМ	10	Sec. 16 and $NW_{\frac{1}{4}}^{\frac{1}{4}}$ Sec. 15, T13N, R6E Pt: $NW_{\frac{1}{4}}^{\frac{1}{4}}NW_{\frac{1}{4}}^{\frac{1}{4}}$ Sec. 10, T12N, R4E. Pt: Assessor's Lot 81 in
HOFSTAD	David L.	. In the second of the second	Farmers & Merchants Bank Baraboo Federal Savings	Mortgage 416252	July 1977	13 10:1	MA O		NWHNWH Sec. 10-12-4, City Reedsburg Reel 116 Image 376. Lot 51 John Hoppe Sub.
НОРРЕ	John A.	•	and Loan Association	Sub.Agmt. 416253	July 1	3 3:05	PM	31	City of Baraboo Reel 116 Image 374. Lot 50 John Hoppe Sub.
НОРРЕ	John A.	e residentificações para participações participações participações por como por distribuições de residencimos	The Reedsburg Bank .	Sub.Agmt.	July 1	3:05	PM	32	City of Baraboo
HOUGH	David	Marcella	Farmers & Merchants Bank	416420 Mortgage		20 9:30	MA C		$N_{2}^{1}N_{2}^{1}N_{2}^{1}$ , Sec. 8-11-3.
HOUGH .	David	Marcella	Farmers & Merchants Bank	416421 Mortgage	1977 July 2	20 _9:30	MA		$N_{2}^{\frac{1}{2}}N_{2}^{\frac{1}{2}}N_{2}^{\frac{1}{2}}$ , Sec. 8-11-3.
HOPPE	John A.	3	Wisconsin Power and Light Company	416573 Easement	1977 July 2	6 9:45		117	Pt. lot 59, John Hoppe Sub.
HOEGE	Arleen C.		Carol V. Beckius	416606 Land Contr	1977	27 10:5	1	117	Pt: N <sup>1</sup> / <sub>2</sub> NW <sup>1</sup> / <sub>4</sub>
HOFSTAD	Alice C. David L.		Charles Gary Putnam, etux	416659 W. Deed	1977	9 2:20		117	Assessor's Lot 72 City of Reedsburg
HOFMANN, Etal	Gerda T. George G.			416714 LandContr	1977 Aug. 1		1	117	Lot 5 Country Est. Sub. Vil. Lake Delton in NE <sup>1</sup> / <sub>4</sub> Sec. 16 & NW <sup>1</sup> / <sub>4</sub> Sec. 15, T13N, R6E
HOFMANN, Etal	Gerda T. George G.	go religionalmente per maria la serie de la constanta de la co		416715	1977 Aug	1 2:58		117 742	Lot 2 Country Est. Sub. in Vil. Lake Delton in NE
. Any general production and the control of an income and an income an income and an income and an income and an income and an income and an income and an income and an income and an income and an income and an income and an income and an income and an income an income and an income and an income and an income and an income and an income and an income and an income and an income and an income and an income and an income and an income and an income an income and an income and an income and an income and an income and an income and an income and an income and an income analysis and an income analysis and an income and an income analysis and an income analysis and an income analysis and an income analysis and an income analysis and an income analysis and an income analysis and an income analysis and an income analysis and an income analysis and an income analysis and an income analysis an	Barbara H.	the second secon	;	416693	1977			117	
HOUSTON	Joseph P.Jr. Evelyn S. Edward V.	No. operation that determining contrasts in 1 and 1 an	Wayne G. Lowery, etux	W. Deed 416749	Aug. 1		MA	117	Lot 12 Matousek's Add. City Reedsburg  Lot 9 Baker's Ad. Vil. Spring Green being Pt: SW Sec. 7, T8N, R4E and Pt: NE SW Sec. 7-8-4
HOCH	Evelyn S.		Bank of Spring Green	Mortgage 416753	Aug. 2	11:10	1	117	
HOCH	Edward V.		Bank of Spring Green General Telephone	Mortgage 416928	Aug. 2	11:10	MA	794 118	Pt: $NE_{ij}^{1}NE_{ij}^{1}$ Sec. 12, T8N, R3E
HOWLEY .	James Donna J.	Margaret T.	Company of Wisconsin	Esmt. 416972		10 8:30	AM.		Pt: NW 1 Sec. 12, T13N, R5E, Tn. Dellona,
HOSKING	John H. Gerda T.		Bank of Prairie du Sac	Mortgage	Aug. 1	1 10:0	ф ам		Pt: $SW_{\mu}^{1}NE_{\mu}^{1}$ Sec. 1-9-6
HOFMANN	George G.	TO THE PROPERTY WHEN THE PARTY OF THE PARTY WHEN TH	Charles Z. Hoffing, etux	II .	Aug. 15	4:00	PM	285	Lot 1 Cert. Surv. 358 Vol. 2 Cert. Surv. Page 358
HOKANSON		Mary Werth	James Thomas Werth	417290 W.Deed		24 8:3	MA_P	118 568_ 118	An undivided ½ int. in: pt. lots 8 & 9, Blk. 22 & Blk. 27, Orig. Plat, City of Reedsburg. Reel 116 Image 370 Lot 45 John Hoppe Sub. City
норре	John A.	a designation to the contract of the contract	The Reedsburg Bank	417518 Sub. Agmt.	1977 Sep.	1 10:2	ф Ам	908	Paraboo
HOLST	Fred	M <sup>a</sup> mie	Mitchell S. Pings	417560 W. Deed	1977 Sept.	2 9:15	AM		Pt: Assessor's Lot 39 & Pt: Assessor's Lot 38 Assessor's Plat Vil. Prairie du Sac
	•		<del></del>		· · · · · · · · · · · · · · · · · · ·				The state of the s

	LOCATE	NAME	BY	REFERENCE	то	KEYTABLE	IN	FRONT	OF THIS	SECTION

	LOCATE NAME E	BY REFERENCE TO KI	EYTABLE IN FRONT OF THIS SECTION.							<u>(10-M</u> )
FAULTLESS RECORD INDEX  G	RANTOR			1. NO. OF INSTRUMENT	DATE	OF R	ECEPTIO	N	1. BOOK	DECORPORAL OF TAXABLE
SURNAME	GIVEN NAMES A TO K	GIVEN NAMES L TO Z	GRANTEE	2. KIND OF INSTRUMENT	MONTH	DAY	HOUR	PART OF DAY	2. PAGE	DESCRIPTION OF LANDS
				417760	]077				110	Vil. Sauk City
HOSIG	Julia	Roger T.	Farmers & Citizens Bank	Mortgage	1977 Sep.	13	8:30	AM	119 293	Pt: Lots 12 & 13 Blk 3 Turner & Grubb's Add./
HOOKS	Gertrud Cletus		Farmers & Citizens Bank	417955 Mortgage	1977 Sep.		11:30	АМ	119 578	NELNEL; NWLNEL; Pt: NELNWL; Pt: NWLSEL Sec. 5, T8N, R5E; etc.
		ston)	Curl waston W. Howbook	417947 Land Contr	197	7	8:30		119 567	Lot 9 Blk 2 Hubbard's Add. Vil. Prairiedu Sacw/
HOSIG	Julia A.(We	ston)	Sylvester W. Herbeck	418024	1977	19	0:30	AM	119	Pt: Lots 1 & 2 Block 1 Young, Perry & Stewart's
HOFF	James	Lawrence J.	Renewal Unlimited, Inc.	W.Deed 418010		20	3:25	PM	694 119	Add. City Reedsburg NELNEL Sec. 19; ESELNEL Sec. 19; NWLNW Sec. 20;
HONER	Catherine	Otto	Malcolm Gissen .	W. Deed	Sep.		8:42	AM	670	Pt:SWHNWH Sec. 20, TION, R3E, etc.
HOPPE	John A.		Durlin Construction, Inc.	418264 W.Deed	1977	30	1:00	PM	120 79	Lot 47 John Hoppe Sub. City of Baraboo.
				418267	1977				120	
[OPPE	John A.	Maureen D.	Durlin Construction, Inc. The First National Bank	W.Deed 418449	Sep. 1977	30_	1:00	PM.	83          120	
HOLTON		Melvin E.	& Trust Co, of Baraboo	Mortgage	Oct.		1:45	PN		Pt: $NE_{\mu}^{1}SE_{\mu}^{1}$ Sec. 21, T13N, R5E
HOPPE	John A.		Sungate Realty, Inc.	418441 W. Deed	1977 Oct.	7	11:5	O AM	120 334	Lot 49 John Hoppe Sub. City Baraboo
HOPPE	John A.		Sungate Realty, Inc.	418443 W. Deed	1977 Oct	. 7	11:5	O AN	120 337	Lot 52 John Hoppe Sub. City Baraboo
			.:	418445	1977 Oct.				120	
HOPPE	John A.		Sungate Realty, Inc.	W. Deed 418629	1977	7	11:5	O AN	340 120	Lot 53 John Hoppe Sub. City Baraboo
HOPPE	John A.	D-40 15 A	David E. Gugger	Satn.	Oct.	14	4:17	PM	593	Reel 116, Image 376.
HOEGE .		Reta Mae A. Robert L.	The Reedsburg Bank	418648 Mortgage	1977 Oct.	17	9:45	AM	120 621	Pt: NE HNW Sec. 11, T12N, R4E, Tn. Reedsburg
TACK BY A ST W - ANY ANY ANY ANY ANY ANY ANY ANY ANY ANY	o	The second section of the section of the second section of the section of t	Wisconsin River Develop-	418711	1977	1			5	Pt: $SE_{\mu}^{1}SE_{\mu}^{1}$ & $SW_{\mu}^{1}SE_{\mu}^{1}$ Sec. 18 and $NE_{\mu}^{1}$ & Gov. Lots
HOGAN, Etal Int. Ptf	. Joseph F.	•	ment Corp., etal Dfdts. Wisconsin River Develop-	Lis Pens. 418711	Oct. 1977	[	8:30		5	1 & 2 Sec. 19, T8N, R4E, etc. Pt: $SE_{4}^{1}SE_{4}^{1}$ & $SW_{4}^{1}SE_{4}^{1}$ Sec. 18 and $NE_{4}^{1}$ & Gov. Lots
HOLTUM, Etal, Intr.	Ptf.	Willis: N.	ment Corp., etal Dfdts.	Lis Pens	Oct.	-	8:30	AM	277	1 & 2 Sec. 19, TSN, R4E, etc.
HOLZEM	Gayla A.	Robert H.	Western Federal Savings and Loan Association	418733 Mortgage		20	10:45	AM		Pt: Lot 3 Blk 41 City Baraboo form. Adams
HOEDED	David C.	Mary C.	Richland Center Federal Savings and Loan Associati	418794	1977 Oct.	24	8:30	AM	120 830	Lot 1 Block 1 Prairie View Acres being Pt: SE <sup>1</sup> <sub>4</sub> SE <sup>1</sup> <sub>4</sub> Sec. 1-8-3, Tn. Spring Green
HOEPER		The state of the s	Baraboo Federal Savings	418810	197	7-			120	Lot 5 Lake Delton Unit No. 4 Vil. Lake Delton, et
HOSKING	James T.	Nancy L.	and Loan Association .	Mortgage 418792	1977	1	9:58		120	Pt: Lot 4 Lake Delton Unit No. 4 Volume 368 of Deeds on page 720. Lot 1 Blk 1
HOVELSRUD	Herman J.		James E. Blau, etal	Affidavit	Oct.	24	8:30	AM	828	Prairie View Acres in $SE_{\mu}^{1}SE_{\mu}^{1}$ Sec. 1, T8N, R3E
HOHN .	Celia A. Gerald P.	·	Harold J. Machtan	418929 W. Deed	1977 Oct.	27	2:20	PM		Pt: Outlot 7 Brown's Add. City Baraboo
HOPPE	John A.		David E. Gugger	419025 Satn.	1977 Nov.	1 ]	10:15	AM	121 221	Reel 116, Image 374. Lot 50 John Hoppe Sub. City of Baraboo.
· · · · · · · · · · · · · · · · · · ·				419036	1977	-			121	Reel 116, Image 370.
HOPPE	John A.		David E. Gugger	Satn. 419038	Nov.		10:30		121	Lot 45, John Hoppe Sub. City of Baraboo.
HOPPE	John A.	and the control of th	Sungate Realty, Inc.	W.Deed 419041	Nov.	1_	10:30	AM	290 121	Lot 19 John Hoppe Sub. City of Baraboo.
HOPPE .	John A.		Sungate Realty, Inc.	W.Deed_	Nov.	1	10:30	AM	244	Lot 22 John Hoppe Sub. City of Baraboo.
HOPPE	John A.		Sungate Realty, Inc.	419044 W.Deed	1977 Nov.	1	10:30	AM	121 248	Lot 41 John Hoppe Sub. City of Baraboo.
				419047	1977				121	
HOPPE	John A.	and the second s	Sungate Realty, Inc.	W.Deed 419050	Nov.	+ ,	10:30	AW	252 _ 121	Lot 54 John Hoppe Sub. City of Baraboo.
HOPPE	John A.		Sungate Realty, Inc.	W.Deed 419053	Nov. 1977	1.1	10:30	AM,	256 121	Lot 55 John Hoppe Sub. City of Baraboo.
HOPPE	John A.		Sungate Realty, Inc.	W.Deed	Nov.	1	10:30	AM	260	Lot 56 John Hoppe Sub. City of Baraboo.
HOPPE	John A.		Sungate Realty, Inc.	419056_ W.Deed	1977 Nov.	,	10:30	ΔΜ	121 264	Lot 57 John Hoppe Sub. City of Baraboo.
	Material Property and Company and Company and Company and Company and Company and Company and Company and Company and Company and Company and Company and Company and Company and Company and Company and Company and Company	II a a manufactura per detautimente la mantinamenta de la mantinamenta		419059	1977	1			121	Lot 62 John Hoppe Sub. City of Baraboo.
HOPPE	John A.		Sungate Realty, Inc.	W.Deed 419120	Nov. 1977		10:30	AM	268 121	Lots_19, 20, 21 Lubec Meadows First Add.
HOLUM, Etal		Robert D.	Melvin C. Bickford, etal	Restr.Trans	. Nov.		10:25	MA	355	Vil. Prairie du Sac
HOPPE	John A.		Durlin Construction, Inc.	W. Deed		8	2:55	PM	121 530	Lot 34 John Hoppe Sub. City Baraboo
HOCH, Etal	Edward II		Farmers & Citizens Bank	419260 Mortgage	1977	٥	10:40	AM	121 557	Pt: SWuSWu Sec. 1, T9N, R6E, Vil. Sauk City
	Edward H.	. Hand yet y year with at the control of the control and control of the control o		419303	1977	1	1		íźi	
HOOKER	Jacqueline F. Gerda T.	Larry D.	Raymond Stanley, etux	W. Deed 419305	Nov.		3:20	PM		Pt: SWHNWH Sec. 1, T13N, R2E  Lots 3 & 4 Country Est. Sub. Vil. Lake Delton
HOFMANN, Etal	George G.		James E. Larsen, etux	Land Contr	. Nov	10	4:15	PM		in $E_2^1$ Sec. 16; $W_2^1$ Sec. 15, T13N, R6E
HOENDERVOOGT	Jay	Shirley M.	Clayton L. Dyer, etux	419321 W.Deed	1977 Nov.	14	8:30	AM	121 658	$\Sigma = SE_{+}^{\frac{1}{4}}NW_{+}^{\frac{1}{4}}; pt. NE_{+}^{\frac{1}{4}}NW_{+}^{\frac{1}{4}}; N_{-}^{\frac{1}{4}}SW_{+}^{\frac{1}{4}}, Sec. 31-13-2.$
HOLVERSON, Est.	Delores D.			419570 Ord.Sum.Set.	1977		12:05		122	Pt: $SE_{\mu}^{1}SE_{\mu}^{1}$ Sec. 18, TllN, R5E, etc.
TOTA ERIOOM - ERO.	DeToles D*			419608	1977	1	1		122	
HORENBERGER	Hattie		Richard H. Nelson, etux	Land Cont. 419646	Nov. 1977	23	4:29	PM	73 122	$W_{2}^{1}SW_{4}^{1}$ ; $W_{2}^{1}E_{2}^{1}SW_{4}^{1}$ , Sec. 12-12-6 w/exceptions.
HOEHN	Arnold W.	ANALOUS P. HOUSE CONTRACTOR IN THE P. P. P. PR. P. P. P.	Oleksa Chicz, etux	Satn.	Nov.		10:0	O AN	133	Volume 272 of Mortgages on page 703-704
норре	John A.		Walter D. Smith, etux	419685 Land Contr.			9:50	AM	122 192	Lot 61 John Hoppe Sub. City Baraboo
HOLVERSON	Delmar L.		Ronald Gene Burris, etal	419775 W. Deed	1977	1	3:05		122	Lots 3 & 4 Cert. Surv. 41 in $SE_{\mu}^{1}SE_{\mu}^{1}$ Sec. 18, Tlln, R5E
alais data dan dan dan dan dari da mar se service service filosofis (PPH) dan MAPA (Security con service services dans				419773	1977			1	122	
HOPPE .	John A.	<u></u>	Ronald L. Lestikow, etux	W. Deed 419826	Dec.		2:55	PM	324 122	Lot 25 John Hoppe Sub. City Baraboo
HOLMEN	Gerald J.	Norma L.	Frank W. Germain, etux	and Contr	Dec.	6	2:07	PM	408	Pt: $SE_{\mu}^{1}NW_{\mu}^{1}$ Sec. 25, Tl2N, R6E, Tn. Baraboo
HOLMEN	Gerald J.	Norma L.	The Baraboo National Bank	419898 Mortgage	1977 Dec.	8	3:35	PM	122 502	Lots 8 & 9 Blk 5 Moore & Drown's Add. City Barabo
				419968	1977		3:50		122 601	•
HOT MENT -4-3	M 24 3	In .	II HILAGOO T TT				( )	ו אוטי		The second of the contract of the cont
HOLMEN, etal	Gerald J.M.	D.	· ·	R.E.Sec.Agt. 419975	1977	7			122	Apts. 14 & 15 Bldg. C. Bluffview Courts Tn.
HOLMEN, etal	Gerald J.M. Earl J. Gerda T.	D •	Vivian W. Hogiè	419975 Cert. Ter.	1977 Dec. 1977	14	2:10		122 605 122	Lots 1 thru 11 Blk 2 Bluffview Add. City of Barabo Apts. 14 & 15 Bldg. C. Bluffview Courts Tn. Sumpter  Lot 1 Country Est. Sub. Vil. Lake Delton Sec.15-13

GENERAL INDEX-GRANTOR 10-N GRANTOR DATE OF RECEPTION NO. OF INSTRUMENT GRANTEE DESCRIPTION OF LANDS HOUR PART GIVEN NAMES A TO K . PAGE GIVEN NAMES L TO Z DAY SURNAME etal 420016 1977 Pt. Swinwi, Sec. 1-13-2 Woodland Township. 16 679 HOOKER, etal Jacqueline F Larry D. Vernon Electric Cooperative Dec. 8:30 Agreement AM 420106 1977 122 John A. Sungate Realty, Inc. 20 2:30 PM 807 Reel 120, Image 335. Satn. Dec. Pt: Assessor's Lot 81 in  $NE_{\mu}^{1}NW_{\mu}^{1}$  Sec. 10, T12N Alice C. 420140 1977 122 David L. W. Deed 420143 8:20 AM R4E, City Reedsburg 22 Milton Pearcy, etux Dec. CAlice C. 122 1977 Pt: Assessor's Lot 88 in  $NE_{\pi}^{1}NW_{\pi}^{1}$  Sec. 10, Tl2N. AM 869 David L. Farmers & Merchants Bank Mortgage Dec. 22 R4E, City Reedsburg and Lot 81 420156 122 1977 Lots 19,20,21 First Add. Lubec Meadows Vil. Prairie Robert D. Berton Crary, etal W. Deed Dec. 22 10:15 ΑM 420211 Lynda L. Michael C. State of Wisconsin, Depar 1977 123 Lot 1 Cert. Surv. 682 Vol. 3 Cert. Surv. Page 682 Dec. 28 24 ment of Veterans Affairs 8:30 AM Mortgage 123 255 420372 1978 1:30 PM John A. Lee F. Whittaker, etux W. Deed Jan. Lot 13 John Hoppe Sub. City Baraboo 123 289 420394 1978 Georgianna Hazel AM W. H. Burmester, etux 9:00 Pt: Lot 4 Blk 29 City Baraboo form. Adams Per.Rep.Deed Jan. 123 278 420387 Pr.Atty 1978 W. Roy Holzmiller 8:30 Power of Attorney - See Record Anna. Jan. 1978 AM 420388 23 8:30 MA 281 Land Contr Lot 14 and Pt: Lot 15 Blk 14 Orig. Plat City Reedsburg William G. Traeder, etux Jan. 123 283 20389 W. Deed 197B 8:30 AM S1 Lot 1 & 2 Blk 14 City Reedsburg w/except. William G. Traeder, etux Jan. 420398 1978 Reel 121 Image 531. Lot 34 John Hoppe Sub. First Federal Savings 123 10:25 AM 293 and Loan Association Sub.Agmt. Jan. John A. City of Baraboo. Reel 122 Image 308 420564 197B 123 526 Pt:  $SE_{\mu}^{1}NW_{\mu}^{1}$  Sec. 25, Tl2N, R6E, Tn. Baraboo W. Deed 2:45 PΜ Gerald J. Norma L. Frank W. Germain, etux Jan. 13 123 659 Lynda L. State of Wisconsin Departm 420660 1978 Lot 1 Cert. Surv. 682 Vol. 3 Cert. Surv. Page 682 20 8:30 AM ent of Veterans Affairs. Michael C. Mortgage Jan. 420701 1978 123 717 23 11:30 AM John A. Durlin Construction, Inc. Satn. Jan. Reel 120 Image 80 123 733 420716 197B Jan. 23 4:00 PM Esmt. Pt: NELSEL Sec. 2-11-5 Vil. North Freedom Cellus R. Biles, etux Eloise V. Larry A. 420920 1978 124 8:3q Reel 101 Image 607 David N. Johnson Satn. Feb. AM John A. Carol F. 421113 124 1978 349 John A. 14 8:30 Pt:  $SW_{1}^{1}NE_{1}^{1}$  Sec. 35, Tl2N, R6E Bank of Wisconsin Dells R.E.S.Agt Feb. 421300 1978 124 684 Mortgage Feb. 22 9:20 AM Lot 13 Ault's Add. Lake Virginia Tn. Excelsion Kathleen Ralph Farmers & Merchants Bank 124 Irene 421346 1978 Pt: Gov. Lot 2 Sec. 36, TllN, R7E, Tn. Merrimac Lots 1,2,19,20 Blk 13 Kingsley's Sub. Vil. Lake Delton being Pt: N2SW4 Sec. 16, Tl3N, R6E, Tn. Lake Delton Feb. 24 750 Richard F. Hoffman, etux W.Deed 421337 124 1978 Feb. 24 8:30 W. Deed 736 Abe Minnie Marian Kopp, etal AM Alice C. David L. 421357 1978 Pt: Assessor's Lot 81 and all Assessor's Lot 88 764 27 8:30 AM in NELNWL Sec. 10, Tl2N, R4E, City Reedsburg armers & Merchants Bank C.R.E.S.Agt Feb. 421358 1978 124 Alice C. David L 765 Farmers & Merchants Bank C.R.E.S.Agt. 27 8:30 AM Feb. Pt:  $NW_{\mu}^{1}$  Sec. 10, Tl2N, R4E 421430 1978 Martha M. 865 Feb. 28 The Baraboo National Bank Mortgage 3:20 PM Pt: NWISEI Sec. 25, Tl2N, R6E, Tn. Baraboo Lee C. 421570 1978 117 6 10:00 AM Reel 120 Image 338 John A. Sungate Realty, Inc. Satn. Mar. 125 421572 1978 Mar. 6 Reel 121 Image 249 Sub Agmt. PM 1:30 John A. The Reedsburg Bank Lot 41 John Hoppe Sub. City Baraboo 421573 Baraboo Federal Savings Reel 121 Image 241 1978 John A. and Loan Association Sub. Agt. :30 PM 120 Mar. 6 Lot 19 John Hoppe Sub. City Baraboo 125 212 Kathleen E. 421642 1978 W. Deed 8:30 ΑM Joseph E. Hohneke, etux Mar. |7 Lot 60 Cert. Surv. 28 Pt:  $SW_{\mu}^{1}SW_{\mu}^{1}$  Sec. 7, T8N, R3E Duane E. Kelly 125 421643 1978 213 Lot 60 Cert. Surv. 28 Pt: SWLSWL Sec. 7, T8N, R3E Joseph E. 8:30 AM Bank of Spring Green Mortgage Mar 421717 1978 310 Pt:  $NW_{\mu}^{1}SW_{\mu}^{1}$  Sec. 9, Tl2N, R6E, Tn. Delton 10 11:40 Ruth E. David E. Zeman, etux W. Deed Mar. AM Earl W. 421787 1978 125 Mar. 15 8:30 AM 405 Lot5 Unit 4 & Pt: Lot 4 Lake Delton-etc. Nancy L. Stephen M. Banaszak, etux W. Deed James T. 421801 1978 Pt: Lots 8,9,10 Blk 19 Reedsburg, - See Record Mar. |15 423 10:15 AM Owen L. Manville W.Deed Mary Werth 1978 421907 125 8:30 Lot 14 Plat of Pineland Unit One Tn. Spring Green Mar. 20 571 Esther L. W. Deed AM Ray Barnaveld Motors, Inc. 1978 Már. |28 Lots 9 thru 12, 14 thru 18, 26,28 thru 32, 422075 2:05 PM 807 JAHCO, Inc. W. Deed 35 thru 40, 42,59,63 John Hoppe Sub. City Baraboo John A. 1978 Reel 121, Image 253. Lot 54 John Hoppe Sub. Baraboo Federal Savings 422090 John A. 830 Mar. 30 8:00 AM and Loan Association. Sub Agmt. City of Baraboo. Lot 8 Country Side Sub. Village of Sauk City being Pt:  $NW_{4}^{1}$  Sec. 12, T9N, R6E State of Wisconsin Depart-422137 1978 ment of Veterans Affairs Mar. 31 9:25 892 Gary D. ΑM Suzanne K. Mortgage 422195 1978 126  $NW_{\mu}^{1}SW_{\mu}^{1}$  Sec. 9, Tl2N, R6E Affidavit Apr. 11:10 AN 34 Herman Earl W. Hodge 422270 1978 126 Darlene A. Charles W. 4:00 144 Lots 5 & 6 Blk 39 Orig. Plat Sauk City W. Deed 7 PM Frank H. Kirchstein, Jr. Apr. Darlene A. 422276 126

HOPPE HOFSTAD HOFSTAD HOLUM HOLTON HOPPE HOLLENBECK, Est. by Per. Rep. HOLZMILLER HOLZMILLER by Pr.Atty.Anna HOLZMILLER, BY Pr. Atty. Anna HOPPE HOLMEN HOLTON HOPPE HOLLOWAY HOPPE HOPPE HOLLY **HOFFMAN** HOLTON HOFSTAD HOFSTAD HOPPE HOPPE HOPPE HOPPE HOHNEKE HOHNEKE HODGE HOSKING HOKANSON, Etal HORNUNG HOPPE HOPPE HOOVERSON HOLZMILLER HOLL 1978 Apr Mortgage 4:00 PM Charles W. Farmers & Citizens Bank 153 Lots 7 & 8 Blk 15 Turner & Grubb's Add. Vil. Sauk City HOLL Lots 1 to 3 incl. and  $E_2^1$  vac. street and Hwy 12 422417 1978 126 Blk 8 Dells Manor Unit 1 Vil. Lake Delton 8:30 479 James M. Robert W. Steinweg Land Contr Apr. 13 HOLDEN, Etal Lot 5 Cert. Surv. 41 Vol. 1 Cert. Surv. Page 41 126 422444 1978 Q.C.Deed Apr. 13 1:55 PM 517 in  $SE_{4}^{1}SE_{4}^{1}$  Sec. 18, TllN, R5E HOLVERSON Delmar L Letha E. Holverson 126 422640 w/except. 1978 Gerda T. Pt: Wasel Sec. 24; Wanel & Selnel Sec. 25, T13N, Roe/ 20 8:30 AM 798 HOFMANN Bank of Wisconsin Dells Apr. George G. Mortgage 422663 1978 126 Pt: NEuSEu Sec. 2-11-5, Vil. North Freedom HOLLOWAY 21 10:45 AM 831 Philip G. Zimmerman, etux W. Deed Eloise V. Larry A. Apr. 422862 Delmar L. 3:50 PM HOLVERSON Letha E. Holverson Q.C.Deed May 1 160 Lot 5 Cert. Surv. 42 in  $SE_{4}^{1}SE_{4}^{1}$  Sec. 18, TllN, R5E 422836 1978 127 Reel 116 Image 372. Lot 43 John Hoppe Sub. HOPPE Sub Agmt John A. 117 City of Baraboo The Reedsburg Bank 9:40 .AM 127 422872 197 8:30 177 2 Lot 4 & Pt: Lot 3 Blk 16 Vil. Spring Green HOPKINS Donna William Bank of Spring Green C.R.E.S.Agt May AM Volume 218 of Mortgages on page 1. 1978 127 266 422924 Lots 8 & 9 Blk. 13 Orig. Plat Vill. Prairie du Sac Eleanor H. May HOLZMAN Otto P. Howard P. Holzman, etux Satn

#### DO LOCATE NAME BY REFERENCE TO KEYTABLE IN FRONT OF THIS SECTION.

FAULTLESS RECORD INDEX			EYTABLE IN FRONT OF THIS SECTION.							(10-0)
	RANTOR		GRANTEE	1. NO. OF INSTRUMENT	DATE C	OF RI	ECEPTIC		1. BOOK	DESCRIPTION OF LANDS
SURNAME	GIVEN NAMES A TO K	GIVEN NAMES L TO Z	SKARLE	2. KIND OF INSTRUMENT	MONTH	DAY	HOUR	PART OF DAY	2. PAGE	
	Charlotte L.			422925	1978				127.	
IOLZMAN	Howard P.	<u> </u>	Marlene Schiffman Skyline Development	W.Deed422909	May 1978	_3_	1:20	PM .	_267 127	Lots 8 & 9 Blk. 13 Orig. Plat Vill. Prairie du Sa
OPPE	John A.		Company, etal Skyline Development	W.Deed 422911		3.	LO:25	AM.	. 232	Pt. $SE_{\mu}^{1}SW_{\mu}^{1}$ & $SW_{\mu}^{1}SW_{\mu}^{1}$ , Sec. 26-12-6 City Baraboo.
HOPPE	John A.	e como mor managemento de como como como como como como como com	Company, etal	Land Cont.	May	_3_‡	LO:25	AM_	127 235	Pt. $SE_{\frac{1}{4}}^{1}SW_{\frac{1}{4}}^{1}$ & $SW_{\frac{1}{4}}^{1}SW_{\frac{1}{4}}^{1}$ , Sec. 26-12-6 City Baraboo.
HOPPE	John A.		Sungate Realty, Inc.	422927 Satn.	1978 May	3	4:00	PM	127 272	Reel 121, Image 249.
HORSTMANN	Carl H.		Victor J. Bauer, etux	Satn. 423059 Land Contr.	1978		10:56		272 127 464	Pt: NW\(\frac{1}{4}\)Sec. 33-12-5
	Gerda T.			423074	1978	3	***************************************		127	
HOFMANN	George G.	e consensationalities consensation consensation from the test of the test of the sequential field of the test of the sequential field of the test of the sequential field of the test of the sequential field of the test of the sequential field of the test of the test of the sequential field of the test of the sequential field of the test of the sequential field of the test of the sequential field of the sequentia	Bank of WisconsinDells	Mortgage 423070 Land Contr.	May 1978 May	9_			127 481	Pt: $NW_{\frac{1}{4}}^{\frac{1}{4}}NE_{\frac{1}{4}}^{\frac{1}{4}}$ ; $SW_{\frac{1}{4}}^{\frac{1}{4}}NE_{\frac{1}{4}}^{\frac{1}{4}}$ Sec. 25, T13N, R5E
HOPKINS	John W.	Lynn	Mac R. McDonald, etal Baraboo Federal Savings	Land Contr.	May 1978		8:30	AM	127	$W_{2}^{1}NW_{4}^{1}$ Sec. 4, T8N, R5E w/except.
HRON	Ann M.	Roger L.	and LoanAssociation First National Bank	Mortgage 423345	May 1978	11	3:35	PM	632 127	Pt: Lot 6 Blk 5 Orig. Plat Vil. North Freedom
HOPKINS	John	Lynn	of Batavia, Ill.	Assign.	May	19	8:30	MA	868	Pt: Wanw 4 Sec. 4, T8N, R5E
HOFMANN	Gerda T. George G.		Bank of Wisconsin Dells	423376 Mortgage	1978 May	22	8:30	AM	127 918	$W_{2}^{\frac{1}{2}}SE_{4}^{\frac{1}{4}}$ Sec. 24; $NW_{4}^{\frac{1}{4}}NE_{4}^{\frac{1}{4}}$ ; Pt: $SW_{4}^{\frac{1}{4}}NE_{4}^{\frac{1}{4}}$ Sec. 25, T13N, R5E
HOLMES	Charlotte Carroll		The Reedsburg Bank	423446 Mortgage	1978		10:00		128 82	Pt. $NE_{4}^{1}SE_{4}^{1}$ , Sec. 29-13-4. Lot 1 Cert.Survey No. rec. Vol. 2 P. 262 loc. $SE_{4}^{1}NE_{4}^{1}$ , 29-13-4 Town Wir
THE PROPERTY OF THE PROPERTY O	and a second sec		, , ,	423469	1978				_128	Lot 3 Peaceful Acres Plat rec. Vol. A, page 5 lo
HODGE	Echo A.	Ruth	Carol E. Jeffers	W.Deed_ 423596	1978		3:25		_128_	NW\$SW\$, Sec. 9-12-6 Town of Delton.
HOUGHTON	John H.	Nancy L.	Alfred C. Jagow, etux	Satn. 423638		30	11:32	AM	326 128	Reel 101, Image 200. Lot 1 Lubec Meadows Vill. Prairie du Sac. Lots
HOLUM		Robert D.	Bank of Prairie du Sac	Mortgage	May 3	31	1:37	PM	387	20,21 lst Add. Lubec Meadows Vill. Prairie du S
HORSTMANN	Carl H.	Lila	The Baraboo National Bank	423687 Mortgage	1978 June		3:40	PM	128 454	W. Frac. ż Swt; Sw Frac. t Nwt, SEtNwt, NETNwt, Sec. 6-11-5.
HOLLOWAY	Eloise V.	Larry A.		423765 Mortgage	1978 June			BO AM	128 561	Lot 10 E2 Lot 11 Pt: W2 Lot 11 Block 4 Bloom's Add. Vil. North Freedom
		Zelpha	Leonard A. Hooks	423767	1978				128	
HOOKS	OF COMMONDATION AND ALLEY I COMMONDATION F	Milton		W. Deed 423908	June 1	- 1			128	Pt: Lots 1,2,3 Blk 13 Vil. Spring Green Reel 101, Image 380. Lots 7 & 8
HOPPE	Eunice H.	John A.	Domenic ADiGirolamo, eta		June 1978	9.	.4:00	PM	838 128	John Hoppe Sub. City of Baraboo.
HOLZINGER	Kurt K.	· · · · · · · · · · · · · · · · · · ·	Marvin B. Hills, etux	W.Deed	June :	12	11:00	MA	876	Pt. Assessor's lot 199 City of Reedsburg.
HOEGE	Arleen C.		Carol V. Beckius	423942 Land Cont.	1978 June :	12	1:45	PM	128 891	Pt. $N_{2}^{1}NW_{4}^{1}$ , Sec. 11-12-7.
HOEGE	Arleen		Carol V. Beckius	424028 W. Deed	1978 June	15	2:55	PM	129 76	Pt: N <sup>1</sup> / <sub>2</sub> NW <sup>1</sup> / <sub>4</sub> Sec. 11, T12N, R7E
HOFFMAN	Cyril J.	The second control of the second seco		424166 W.Deed	1978 June 2	İ			129	Lots 3 & 4 Blk. 60 Vill. Lake Delton form. Norm
······································		Mondon	James A. Cole, etux	424193	1978	;			129	Parcel 55 of Cert. Surv. 148 Vol. 1 Cert. Surv Page 148 in NE Swip Sec. 23, Tl3N, R5E
HOFFMILLER	John L.	Marianne	Steven Smith .	W. Deed 424285	June 1		. ,		129	Reel 121 Image 265, Lot 57 John Hoppe Sub.
HOPPE	John A.	To the state of th	Sungate Realty, Inc.	Satn. 424288	June 1		9:00	AM		City Baraboo Reel 121 Image 261 Lot 56 John Hoppe Sub.
HOPPE	John A.		Sungate Realty, Inc.	Satn	June	26	9:00	MA	129 438 129	City Baraboo
HOOKER	Elizabeth	A. Lawrence	Farmers & Merchants Bank	Mortgage	July	3.	10:30	MA A	761	$S_{2}^{1}S_{2}^{1}NW_{4}^{1}$ Sec. 30, T13N, R4E
HOPPE	John A.		David E. Gugger	424631 Satn.	1978 July '	7	4 <b>:1</b> 5	PM	129 916	Reel 116 Image 372. Lot 43 John Hoppe Sub. City Baraboo
HOPPE, Etal	Carol F.	and the second of the second o	Carey Wm Otis, etal .	424656 LandContr	1978		, ,	1 1	130	Pt: Lots 5 & 6 Blk. 35 City Baraboo form. Adams
	John A.	H ON ANNHALI MILATER H C C M C C C C C C C C C C C C C C C C		425006	1978	70	フ・フン	AM	130	Pt: NWLSWL Sec. 11, T12N, R4E City Reedsburg
HOFF	Helen	- •	Eleanor M. Templin, etal	W. Deed 425142	July 2	; [			130	Reel 120 Image 84.
HOPPE	John A.		Durlin Construction, Inc.		July 1978		_9:30	MA	675	Lot 48 John Hoppe Sub.
HORN	Albin O.	Shirley J.	Bank of Wisconsin Dells	Assign.L.C.	July	31	8:30	MA A	1	Volume 381 of Deeds on page 266
HORN	Albin O.	Shirley J.	Bank of Wisconsin Dells	425139 Mortgage	1978 July	31	8:30	MA	130 669	Pt: $SW_{\overline{4}}^{1}NE_{\overline{4}}^{1}$ Blk. 1 Sec. 21, T13N, R6E Vil. Lake
HOPPE	John A.		Sungate Realty, Inc.	425186 Satn.	1978 Aug.	1		-7,7,5	130	Reel 120 <sup>I</sup> mage 341 Lot 53 John Hoppe Sub.
annumenteenhaliskuuteenteenja suurat oriminataenseet see fyrindron konden seennaassassassaan oo oo oo oo oo oo oo see suuramassa				425192	1978	;		-	130	Reel 121 Image 245. Lot 22 John Hoppe Sub.
HOPPE	John A.		The Reedsburg Bank	Sub. Agmt. 425221	1978	}			130 774	7 10 20 20 20 20 20 20 20 20 20 20 20 20 20
HOCH, Etal	Edward H.		Farmers & Citizens Bank	Mortgage 425261	Aug. 1978	2	8:30	am	774 130	Pt: SWHSWH Sec. 1, T9N, R6E, Vil. Sauk City Lot 12 Block 5 Hill's Add. Vil. Spring Green.
HOOK	Catherine	o pour man a constant a constant a constant a constant a constant a constant a constant a constant a constant a	Jeffrey J. Alt	W. Deed	Aug.		8:30	AM	841	Pt: NW\(\frac{1}{4}\)SW\(\frac{1}{4}\) Sec. 7, T8N, R4E  Lot 1 Cert. Surv. 698 Vol. 3 Cert. Surv. Page
HOLVERSON	Judith C. Joseph G.		United States of America Farmers Home Administration	II		15	3:40	PM	131 392	in $SE_{\mu}^{1}SE_{\mu}^{1}$ Sec. 10, Tl2N, R6E, Tn. Delton
HOLZMILLER	Herman		Darwin Wilson .	425738 Affidavit	1978 Aug.	21	12:5	O PN	131 576	Cert. Surv. Vol. 3 Page 732
and the second section of the section of the second section of the second section of the second section of the second section of the second section of the second section of the second section of the second section of the second section of the second section of the second section of the section of the second section of the second section of the second section of the sect		the site of the color and the color colors are the color and the color of the colors o		425735	1978	. 1	,	1	_131	Reel 121 Image 253. Lot 54 John Hoppe Sub. City Baraboo
)PPE	John A Juliana P.	A ANNANA ATSIMATORA MANANA MANANA NA MATURA NI MATURA NI TANTONO MATURA NA MATURA NI MATURA NA M	Sungate Realty, Inc.	Satn. 425721	1978		11:10		131	•
HORN	John M.		State Bank of Wonewoc Commodity Credit Corporat	R.E.S.Agt. on 99590	1978	}	. 8:30		556 FILED	N <sup>1</sup> / <sub>2</sub> SW <sup>1</sup> / <sub>4</sub> Sec. 15, T13N, R2E
HOWLEY	James		Sauk County ASCS	Fin. St. 426023	Aug. 2	24	10:20	MA C	132	Silo, etc. $NE_{\mu}^{1}SE_{\mu}^{1}$ Sec. 11, T13N, R5E, Tn. Dell Reel 121 Image 241
HOPPE	John A.	, , , , , , , , , , , , , , , , , , ,	Sungate Realty, Inc.	Satn.	Sep.		1:17	PM	33	Lot 19 John Hoppe Sub. City Baraboo
HOLLOWAY,_etal,_Trus	tees	Robert E.	Trustees Arthur O. Armstrong, etal/	426028 Assignment	1978 Sep.	1	3:00		132 41	Vol. 279, page 200. Vol. 279, page 435. Pt. SE $SW_{u}^{1}SE_{u}^{1}$ , Sec. 18-8-4 Tn. Spring Green, etc.
OLLOWAY, Etal, Trus	-	Robert E.	Trustees Arthur O. Armstrong, etal/	426029	1978 Sep.	ĺ	3:00		132 74	$SW_{+}^{\frac{1}{4}}SE_{+}^{\frac{1}{4}}$ , Sec. 18-8-4 Tn. Spring Green, etc. Pt: $SE_{+}^{\frac{1}{4}}SE_{+}^{\frac{1}{4}}$ & $SW_{+}^{\frac{1}{4}}SE_{+}^{\frac{1}{4}}$ Sec. 18 & $NE_{+}^{\frac{1}{4}}$ & Gov. Lots 1 Sec. 19, T8N, R4E, Tn. Spring Green, etc.
•			Trustees	426030	1978	_			132	
IOLLOWAY, Etal, Trus			Arthur O. Armstrong, etal/ Trustees,	426031	1978	긔	-	PM.	98 132 105	Assigns Volume 279 of Mortgages on page 200
OLLOWAY, Etal, Trus	tees	Robert E.	Arthur O. Armstrong, etal/	Assign. 426085	Sep.		3:00	PM		See Record. City Bar
OFFMAN, Etal	Cyril J.		Geraldine M. Reuter	426085 W• Deed	1978 Sep.		3:47	PM	_132_ 181	$N_{2}^{1}$ of Pt: $NW_{4}^{1}NE_{1}^{1}$ Sec. 1, Tlln, R6F Manchester A

10-P	LOCATE NAME	BY REFERENCE TO K	EYTABLE IN FRONT OF THIS SECTION.						
	RANTOR			1. NO. OF INSTRUMENT	DATE OF	RECEPTION	N	1. BOOK	
SURNAME	GIVEN NAMES A TO K	GIVEN NAMES L TO Z	GRANTEE	1. NO. OF INSTRUMENT 2. KIND OF INSTRUMENT	MONTH DA	HOUR	PART OF DAY		DESCRIPTION OF LANDS
HOLMES,	Carroll		Carroll Holmes	426245 Affidavit	L	1 8:30	AM	·	Volume 383 Page 454. Reel 128 Image 81
_HOLZMAN,_etal		Martin E. Jr.	Walter C. Nadolny	426312 Iand Cont.		2 2:12	PM		Iot 1 Certified Survey No. 740 rec. Vol. 3, page 740 loc. SWTNET, Sec. 2-10-7 Vill. Merrimac.
HOEHN	Arnold W.		Raymond G. Benson, etux	426351 W. Deed 426374	1978 Sep. 14 1978	1:00	PM		$N_2^1$ Lot 6 & $E_2^1$ $N_2^1$ Lot 5 Blk 6 Titus Add. City Reedsburg
HOFFING	Carolyn L. Charles Z.		Larita M. Zimmerman First Savings	W. Deed 100339	Sep. 11 1978	4:10	PM		Lot 1 Cert. Surv. 358 Vol. 2 Page 358  Equipment, articles, furniture, etc.
HOEFS, etal	Daniel R. Alice C.		Association of Wisconsin	Fin.St. 426602	Sep. 29	8:30	MA	Filed 132	Lot 14 DeForest Villa Vill. DeForest.
HOFSTAD	David_L		Ralph W. Thompson, etal	W.Deed 426658	Sep. 25	10:10	AM.		Pt. NW <sup>1</sup> / <sub>4</sub> , Sec. 10-12-4. Pt. Assessor's lot 291 Assessor's Plat City
HOOKER, etal	Elva	W MINIMIPALINE BENEFIT CONTROL CONT	The Reedsburg Bank	Mortgage426686	1978	8:45		133	Reedsburg, pt. $SE_{\mu}^{1}NE_{\mu}^{1}$ , Sec. 9-12-4.
HOPPE	John A.	er  - mattauticationikontoid nikonkoikolidikittationikoikitaitaeten kuntuutoikitaitaeten kuntuutoikitaitaeten	Walter D. Smith, etux	W.Deed426687	Sep. 28			133	Lot 61 John Hoppe Sub. City Baraboo.
HOFFMAN	Cyril J.	Tatha T	Dale Marquardt, etux Baraboo Federal Savings	W:Deed 426714	1978	3 11:00		133	Lot 12 Blk. 11 Moore & Drown's Add. City Baraboo.  Pt. $SW_{1}^{1}SW_{1}^{1}$ , Sec. 17-11-5; Pt. $SE_{1}^{1}SE_{1}^{1}$ , Sec. 18-11-5 etc
HOLVERSON .	Delmar L. Cyril J.	Letha E.	and Loan Association  Robert M. Dunn, etux	Mortgage 426739 W.Deed	Sep. 29 1978 Oct. 2	9:37		133	Unit #4 Canterbury Courts Condominium loc. Lots 25 thru 30 lst Add. Hyer's Add. City Baraboo etc.
HOFFMAN, etal HOLZMILLER	Herman	A CONTRACTOR SERVICE CONTRACTOR C		1,06907	1978	1:55		133	Lot 1 Cert. Survey No. 784, rec. Vol. 4, page 784.
HOFMANN	Gerda T. George G.		Mrs. Sidney (Margaret) Char Warren R. Schultz, etux	426882 W. Deed	t Oct. 1978 Oct.	3:20	1	133	Lot 5 Country Est. Sub. Vil. Lake Delton
HOFMANN	Gerda George G.		Elizabeth Romboy	426935 W. Deed	1978 Oct. 10		1	133	Lot 1 Cert. Surv. Map 253 Vol. 2 Page 253
HOPPE	John A.	To some the rite is deline whose a street extending the street extending	First Federal Savings and Loan Association of Ma	426954 Lison Sub	1978 Oct. 1			133	Reel 121 Image 257. Lot 55 John Hoppe Sub.
HOPPE	John A.		First Federal Savings and Loan Association of Madison	426956 Sub.Agt.	1978  Oct. 11			133 467	Reel 121 Image 269. Lot 62 John Hoppe Sub. City of Baraboo
HOOKER	Hedwig Francis		Willard R. McDonough, etu	427468 Land Contr	1978 Nov. 2	8:30	AM	134 291	$NW_{4}^{1}SW_{4}^{1}$ Sec. 30 and $S_{2}^{1}NW_{4}^{1}$ Sec. 30, Tl2N, R3E
HOLDEN, Etal	James M.	hand to the dealboard of a simulation of the sim	Robert W. Steinweg	427609 W. Deed	1978 Nov. 7	8:30	AM	134 497	Lots 1 to 3 incl. and E2 vac. street, etc. Block 8 Dells Manor Unit 1 Vil. Lake Delton
HOLTON		Melvin E.	Phyllis E. Hill	427647 Q.C.Deed		8:30	AM_		Lots 1 & 2 Cert. Survey No. 837 rec. Vol. 4, page 837loc. NEASEA, Sec. 21-13-5 Town Dellona.
HOLTON	and annual to the contract of	Pamela J. Leslie C.	Bank of Wisconsin Dells	427649 Mortgage	1978 Nov. 8	8:30	AM	134 554	Iot 2 Certified Survey No. 837 rec. Vol. 4, page 837 loc. NEUSEU, Sec. 21-13-5 Town Dellona.
IONDEL, Etal	Barbara A. Francis J.	PROPERTY AND ADDRESS OF THE PROPERTY OF THE PR	Western Federal Savings and Loan Association	427878 Mortgage 428016	1978 Nov. 16 1978	10:00	AM	135	Lot 3 Ulrich's Add. City Reedsburg Reel 121 Image 531
HOPPE	John A.		Durlin Construction, Inc. Baraboo Federal Savings	Satn.	Nov. 21 1978			221 135	Lot 34 John Hoppe sub
HOPPE	Doni J.	Mark J.	and Loan Association Baraboo Federal Savings	Mortgage 428183	Nov. 2			341 135	Lot 20 Vertein's Add. City Baraboo Lot 1 Cert. Surv. 99 Vol. 1 Cert. Surv. Page 99
HORACEK	John F.,Sr.	Rosanna M.	and Loan Association	Mortgage 428210	Nov. 2	9 2:4		4 473 135	in $NE_{\frac{1}{4}}^{\frac{1}{4}}NE_{\frac{1}{4}}^{\frac{1}{4}}$ Sec. 32-12-6
IORACEK	John F.,Sr.		F & H Homes, Inc. Baraboo Federal Savings	W.C.Deed 428260	Nov. 30			135	Lot 1 Cert. Surv. 226 Tn. Baraboo
ORSTMAN	-	Sandra K. Mervin D.	and Loan Association	Mortgage 428390	Dec. 4			135	Pt: SWLNEL Sec. 35, Tl2N, R6E
IOENINGER	Gerda T.	William H.	Demetrios Laskaris, etux	L.Contr. 428431	1978	9:55		836 135	Pt: NELSEL Sec.9, T13N, R6E, City Wis. Dells, etc. Lot 10 1st Add. Country Est. Sub. Vil. Lake Delton
OFMANN, Etal HOFMANN,	George G. Gerda T. George G.	- Mart I - Culture de commission de l'Autre (1944 - 1945 -	Ryan Construction, Inc. George G. Hofmann, etux	W. Deed 428439 1 W. Deed	Dec. 11 978 Dec. 11			135	in $NE_{ii}^{1}$ Sec. 16 and $NW_{ii}^{1}$ Sec. 15, T13N, R6E $NW_{ii}^{1}NW_{ii}^{1}$ Sec. 26, T13N, R6E; $NE_{ii}^{1}NW_{ii}^{1}$ Sec. 27 &/
HOPPE	John A.	THE RESERVE THE PROPERTY OF TH	John A. Hoppe, etux	428725 W. Deed	1978 Dec. 26		1	136	Pt: NW\(\frac{1}{4}\)NW\(\frac{1}{4}\) Sec. 3\(\frac{2}{5}\), Tl2N, R6E
НОРРЕ	John A.	-	John A. Hoppe, etux	428726 W. Deed	1978 Dec. 26			136	Pt: SW\(\frac{1}{4}\)SW\(\frac{1}{4}\) Sec. 26, Tl2N, R6E
HOPPE	John A.	THE STATE OF THE S	John A. Hoppe, etux	428727 W. Deed	1978 Dec. 26			136 444	Pt: SE <sup>1</sup> 4NW <sup>1</sup> 4 Sec. 35, Tl2N, R6E
HOPPE	John A.	and the second s	John A. Hoppe, etux	428728 W. Deed	1978 Dec. 26	10:0	ф ам	1	Pt: W2NE4NW4 Sec. 35, Tl2N, R6E
HOPPE	John A.	THE CASE OF THE PARTY OF THE PA	John A. Hoppe, etux	428729 W. Deed	1978 Dec. 26	10:00	AM	136 446	Pt: SELSWL Sec. 26, Tl2N, R6E, (John Hoppe Sub)
HOPPE .	7 - 1	Martha M. Lee C.	The Baraboo National Bank	CONTRACTOR OF THE PROPERTY OF	· · · · · · · · · · · · · · · · · · ·	6 2:55	PM	451	Pt: Lot 1 Cert. Surv. 361 Vol. 2 Cert. Surv. Page 361 in NW4SE4 Sec. 25, T12N, R6E, Tn. Baraboo
HOLVERSON		Michael L.	Ruby Cribbins	428751 Assign.L.C.		4:00	PM		Reel 106 Image 588
OFMANN	Gerda George G.		George G. Hofmann, etal	428790 W. Deed 428810	1978 Dec. 28 1978	10:2	MA	136 529 136	Pt: SE <sup>1</sup> <sub>4</sub> NE <sup>1</sup> <sub>4</sub> Sec. 17, Tl3N, R6E
ONER	Catherine		Michael K. Honer, etal	Q.C.Deed 428811	197φ Dec. 2	9 8:30	АМ	553 136	Undivided $\frac{1}{4}$ int. in: $S_{2}^{\frac{1}{2}}NE_{4}^{\frac{1}{4}}$ & $N_{2}^{\frac{1}{2}}SE_{4}^{\frac{1}{4}}$ Sec. 20-10-3
HONER	Catherine Judith C.	and the state of t	James A. Honer, etux United States of America	Q.C.Deed 428893	Dec. 29	8:30	AM	554	Undivided $\frac{1}{4}$ int. in: $S_{\overline{2}}^{1}NE_{4}^{1}$ & $N_{\overline{2}}^{1}SE_{4}^{1}$ Sec. 20-10-3 Lot 1 Cert. Surv. 698 Vol. 3 Cert. Surv. Page 698
HOLVERSON	Joseph G. Gerda T.		Farmers Home Administratio	n Mortgage 429214	Jan 3	1:00		665 137	in $SE_{\mu}^{1}SE_{\mu}^{1}$ Sec. 10-12-6 Tn. Delton Lot 1 Country Est. Sub. in Vil. Lake Delton
HOFMANN ., Etal	George G.		Edward O'Kane, etux	Land Contr. 429212	Jan. 18		1 1	137	in $NE_{\overline{\mu}}^{1}$ Sec. 16, & $NW_{\overline{\mu}}^{1}$ Sec. 15, T13N, R6E Undivided $\frac{1}{\mu}$ int. in $S_{\overline{2}}^{1}NE_{\overline{\mu}}^{1}$ & $N_{\overline{2}}^{2}SE_{\overline{\mu}}^{1}$ Sec. 20,
HONER	Catherine		Michael K. Honer, etal.	Q.C.Deed 429213	1979	8:30	1	137	TION, R3E Undivided $\frac{1}{4}$ int. in: $S\frac{1}{2}NE\frac{1}{4}$ & $N\frac{1}{2}SE\frac{1}{4}$
HOFMANN, Etal	Catherine Gerda T.		James A. Honer, etux  Ryan Construction Co., Inc.	Q.C.Deed 429290 W. Deed	Jan. 18 1979 Jan. 23		1 1	137	Sec. 20, TION, R3E  Lot 10 1st Add. Country Estates Sub. in
HOLLININ' POST	George G.	, in the second of the second state and decided decided on the second se		429450	1979		"	137	NET Sec. 16 and NWT Sec. 15, T13N, R6E, Vil.Lake Delto Lot 6 Peaceful Acres in NWTSWT
норси	Fari	Ruth	Raleigh G. Ramcour atur "	W. Deed I	Feb.   1	2.07	DM I	550 l	Sec. 9. TL2N. Rok. 'I'n. Delton "
HODGE	Earl James	Ruth Michael	Raleigh G. Ramsey, etux  Michael K. Honer, etal	W. Deed 429458 Q.C.Deed	Feb. 1 1979 Feb. 2		*************	559 137 582	Sec. 9, Tl2N, R6E, Tn. Delton $S_{2}^{\frac{1}{2}}NE_{u}^{\frac{1}{2}} \& N_{2}^{\frac{1}{2}}SE_{u}^{\frac{1}{2}} Sec. 20, Tl0N, R3E$

D LOCATE	NAME BY	REFERENCE	то	KEYTABLE IN	FRONT	OF THIS	SECTION.

Description   Company	(10-Q
### Comparison of Control of Cont	DECEDIATION
	DESCRIPTION OF LANDS
	17 Vil Dunimin de Con
DOTTO	245.
1007KTRD    100mm	idge Farm Tn. Baraboo in NWiNEi &
MONTHES    Domaid C	
Description   Description	
Ministry   Marty Action   Marty Ac	
Carl J.	4 Victory Heights Add. City Barabo
Month   Mont	SW Frac. think; SEthwet;
HOURE   Agnae   Silian Schoenbock, etux   Capable   1,579   1,579   1,500	c. 21-13-5 Town Dellona.
1909   1979   13	Sec. 15, T13N, R6E Tn. Delton
MCSTPMAN	aceful Acres Sub. in
MORGIMAN	
Morey Mark   Arnold A   Audre J   Audre J   Audre J   Audre J   Audre J   Perwers and Merchants Bank   Ago   179   25   215   Mark   Add. City Readings   Ago   25   215   Mark   Ago	TL3N, R2E
MORETIMAN	
Morting   March   Morting   Mortin	sburg.
MOLICON   Clarence   Sauk County   Ho_Convey   Apr   25   215 PM   326   Pk   Digital   Pk   Digital   Pk   Digital   Pk   Digital   Pk   Digital   Pk   Digital   Pk   Digital   Pk   Digital   D	
BOLION   Patricia A. Sauk County   Bay. Convey   Apr.   25   21.5   EM   954   Pt.   Highert, Sec.   22-13-5 from Delic   1300   Pt.	c. 22-13-5 Town Dellona.
BOLICON   Clarence   Sauk County   Hay, Convey   1979   25 2:15   PM   96   Fe. Najeki, Sec. 22-13-35 from Delic   1979   1981   1982   1979   1982	c. 22-13-5 Town Dellona.
HOPPE	c. 22-13-5 Town Dellona.
BOFFE	and the second s
BOFFMAN   Joel T.   Mary F.   Farmers and Merchants Bank   Montréage   May   1 1:00   7M   110   100   7M   110   100   7M   110   100   7M   110   100   7M   110   100   7M   110   100   7M   110   100   7M   110   100   7M   110   100   7M   110   100   7M   110   100   7M   110   100   7M   110   100   7M   110	CONTINUENTIAL TO THE STATE OF T
HOFFMan, stal	
HOFFE	
ROFFE   John A.   Martha M.   Lee C.   Martha M.	ge 257.
Martha M.   Lee C.   Arthur F. Schaefer, etux   Martha M.   Lee C.   Martha M.   M	Baraboo.
ROFF	
RORN	c. 2-11-6.
HOPFE	c. 16-13-6.
Lec C.   Martha M.   Lec C.   Libby, McNeill, Libby, Inc Eastern M.   Martha M.   Lec C.   Libby, McNeill, Libby, Inc Eastern M.   Martha M.   Lec C.   Libby, McNeill, Libby, Inc Eastern M.   Martha M.   Lec C.   Libby, McNeill, Libby, Inc Eastern M.   Lec C.   Libby, McNeill, Libby, Inc Eastern M.   Lec C.   Libby, McNeill, Libby, Inc Eastern M.   Lec C.   Libby, McNeill, Libby, Inc Eastern M.   Lec C.   Libby, McNeill, Libby, Inc Eastern M.   Lec C.   Libby, McNeill, Libby, Inc Eastern M.   Lec C.   Libby, McNeill, Libby, Inc Eastern M.   Lec C.   Libby, McNeill, Libby, Inc Eastern M.   Lec C.   Libby, McNeill, Libby, Inc Eastern M.   Lec C.   Libby, McNeill, Libby, Inc Eastern M.   Lec C.   Libby, McNeill, Libby, Inc Eastern M.   Lec C.   Libby, McNeill, Libby, Inc Eastern M.   Lec C.   Libby, McNeill, Libby, Inc Eastern M.   Lec C.   Libby, McNeill, Libby, Inc Eastern M.   Lec C.   Libby, McNeill, Libby, Inc Eastern M.   Lec C.   Libby, McNeill, Libby, Inc Eastern M.   Lec C.   Libby, McNeill, Libby, Inc Eastern M.   Lec C.   Libby, McNeill, Libby, Inc Eastern M.   Lec C.   Libby, McNeill, Libby, Inc Eastern M.   Libby, Inc Eastern M.   Lib	c. 2-11-6 City Baraboo.
HOPPE	e 13.
The Baraboo National Bank   R.E.Sec.Agt.   May   24   1:25   May   1	ified Survey No. 361, rec. Vol. 2, $NW_{\overline{4}}^{1}SE_{\overline{4}}^{1}$ , Sec. 25-12-6 Town Baraboo.
First Federal Savings and   431879   1979   1970	c. 25-12-6 Town Baraboo.
HORNUNG   Kenneth O.   Association of Baraboo   Association of Baraboo   Association of Baraboo   Association of Baraboo   Association of Baraboo   Association of Baraboo   Association of Baraboo   Association of Baraboo   Association of Baraboo   Association of Baraboo   Association of Baraboo   Association of Baraboo   Association	
HOKS   Gertrud   Cletus   Richard B. Kessenich, etal   Land Cont	en estate en en en estate en man en en en en en en en en en en en en en
HOOKS   Leonard A.   Ellen Dupuy   Western Federal Savings and Loan Association   Loan	, Sec. 31-9-5; Pt. SW耳SW耳, Sec.
Harold   Wirginia M.   Western Federal Savings and Loan Association   Harold   Harold   Wirginia M.   Horeword   Harold   Wirginia M.   Roger L. Hron   Harold   Ha	
HRON	rv. 928 Vol. 4 Page 928. (Lot 1 &
HORSTMANN, etal   Carl H.   Debra A.   Debra A.   John C.   Debra A.   Loan Association of Madison Mortgage   June   1979   22   210   PM   213   1142   1142   1142   1142   1142   1142   1142   1142   1142   1142   1142   1142   1142   1142   1142   1143   1144   1	er en en en en en en en en en en en en en
HORSTMANN, etal   Carl H.   Debra A.   Debra A.   John C.   Loan Association of Madison Mortgage   Loan Association of Madison Mortga	
HOFFMAN John C. Loan Association of Madisc n Mortgage   June   22   2:10 PM   251   Lot 7 J.A.Verthein 1st Add. City F   432583   1979   142   Volume 373 of Deeds on page 151.  HOPPE   Joyce M.   Lee C.   Libby, McNeill, Libby, Inc. Easement   432658   1979   142   Lot 10 Blk I Remington, Jacobs, Thomas Paul R. Krueger, etux   W. Deed   1979   142   Vol. 374 Page 193. Lot 1 Cert. Surv   142   Vol. 374 Page 193. Lot 1 Cert. Surv   142   Vol. 374 Page 193. Lot 1 Cert. Surv   142   Vol. 374 Page 193. Lot 1 Cert. Surv   142   Vol. 374 Page 193. Lot 1 Cert. Surv   142   Vol. 374 Page 193. Lot 1 Cert. Surv   142   Vol. 374 Page 193. Lot 1 Cert. Surv   142   Vol. 374 Page 193. Lot 1 Cert. Surv   142   Vol. 374 Page 193. Lot 1 Cert. Surv   142   Vol. 374 Page 193. Lot 1 Cert. Surv   142   Vol. 374 Page 193. Lot 1 Cert. Surv   142   Vol. 374 Page 193. Lot 1 Cert. Surv   1432717   1979   Vol. 374 Page 193. Lot 1 Cert. Surv   1442   Vol. 374 Page 193. Lot 1 Cert. Surv   1442   Vol. 374 Page 193. Lot 1 Cert. Surv   1442   Vol. 374 Page 193. Lot 1 Cert. Surv   1444   Vol. 374 Page 193. Lot 1 Cert.	5-11-5.
HOFFE Lee C. Libby, McNeill, Libby, Inc. Easement 432658 1979 HOERNEMANN Carl H. Paul R. Krueger, etux W. Deed 432676 1979 HOFF Betty Landon E. Thorp Finance Corporation Assign. July 2 1:15 PM 572 Inc. Reedsburg HOCKS Gary W. Bank of Prairie du Sac Baraboo Federal 1979 July 3 2:40 PM 626 Lot 24 First Add. Luck's Sub. Vil. Bank of Prairie du Sac Baraboo Federal 1979 July 1979 July 2 Lot 89 Lubec Meadows Second Add. in	thein 1st Add. City Baraboo.
HOERNEMANN   Carl H.   Paul R. Krueger, etux   W. Deed   July 2 9:20   AM 542   Resub-City Baraboo & Pt: NW\\(\frac{1}{4}\)SE\(\frac{1}{4}\) Second   Second Add. in   Second Ad	ec. 2, TllN, RoE.
HOFF Betty Landon E. Thorp Finance Corporation Assign. July 2 1:15 PM 572 Tn. Reedsburg  Judith M. HOOKS Gary W. Bank of Prairie du Sac Mortgage July 3 2:40 PM 626 Lot 24 First Add. Luck's Sub. Vil.  Sandra K. Baraboo Federal 432711 1979 142 Lot 89 Lubec Meadows Second Add. in	aboo & Pt: NWtSEt Sec. 36-12-6
HOOKS  Judith M.  Bank of Prairie du Sac  Bank of Prai	193. Lot 1 Cert. Surv. 116
Sandra K. Baraboo Federal 432711 1979 142 Lot 89 Lubec Meadows Second Add. in	dd. Luck's Sub. Vil. Prairie du Sac
THE THE PART OF TH	eadows Second Add. in
Kelly 432746 1979 142 Lot 60 Cert. Surv. 28 in	urv. 28 in
432769   1979      142   Pt. SW±NW± Sec. 33, T12N, R5E and	. 33, Tl2N, R5E and
State of Wisconsin Depart   432772   1979   142	¥ .
HORSTMAN Arnold A. ment of Veterans Affairs Mortgage July 6 3:25 PM 716 Pt. lot 1 Blk 9 Titus's Add. City R	ge 193. Reel 142 Image 572. Lot 1
HOFF Betty Landon E. Thorp Finance Corporation Assign.L.C. July 12 10:15 AM 918 Cert. Surv. 116 in NW 1/4 Sec. 15-1  Baraboo Federal Savings 432923 1979 143 Reel 122 Image 325. Lot 25 John Hop	
HOPPE John A. and Loan Association Sub. Agt. July 13 11:50 AM 15 Baraboo	

H.C. Miller Company

FAULTLESS RECORD INDEX

FAULTLESS RECORD INDEX	GRANTOR			1. NO. OF INSTRUMENT	DATE	OF R	ECEPTIO	N	1. воок	
SURNAME	GIVEN NAMES A TO K	GIVEN NAMES L TO Z	GRANTEE	2. KIND OF INSTRUMENT	MONTH	DAY	HOUR	PART OF DAY	2. PAGE	DESCRIPTION OF LANDS
MONTEN atal	Tomos B	Margaret T.	W. H. Daugherty, etal	433039	1979	0	10:40	AM.	143 188	A-mooment Coo Record
HOWLEY, etal	James P.	Margaret T.	w. n. Daugherty, etar	Agreement 433149	1979	20	10:40	AM.	143	Agreement - See Record.  Lot 4 Liegel's Woods Town Spring Green,
HORTON	Jeanne	Reed	Willis Cooper, etux	Mortgage	July	26_	8:30	AM	341 143	pt. SETNET, Sec. 6, T8N, R4E.
HOLMES	Darrell	· des destaces de la constant de la	Lester Large	433302 W. Deed 433303	July 1979		8:30	AM	662	Lot 11 Blk 11 South Park Add. City Reedsburg
HOLMES		Samuel E.	Lester Large	W. Deed .	July	31	8:30	AM	663	Lot 12 Blk 11 South Park Add. City Reedsburg
HOFFMAN, Etal	Cyril J.		Kenneth I. Lange	433320 W. Deed	1979 July	31	1:00	PM	143 688	Unit 4 Northridge Square Condominiums in NWHNWH Sec. 36, T12N, R6E City Baraboo
•		Sharon W.	The First National Bank and Trust Co. of Baraboo	433408	1979				143 831	Volume 357 of Deeds on page 210. Pt. Lots 5 & 6
HOMMEL", Etal		William H., Jr	The First National Bank	Assign. 433409	Aug. 1979	street telephone	1:50	PM	143	Blk 3 City Baraboo, form. Adams Pt. Lots 5 & 6 Blk 3 City Baraboo form. Adams.
HOMMEL, Etal	- according control of the control o		and Trust Co. of Baraboo	Mortgæ	Aug.	2	1:50	PM		Lots 34,35,36,37 First Add. St. Clare Acres Sub.
HOOKS	Judith M. Gary W.	And one subsubsition of construction absolute measure described	Affiliated Bank of Hilldal	I	1979 Aug.		10:30	AM		Lot 24 First Add. Luck's Sub. Vil. Prairie du Sac
HOWLEY, Etal	James P.	Margaret T.	W.H. Daugherty, etal	433513 Release 433514	1979 Aug. 1979		LO:20	AM	59 144	Mutual Release - see record
HOWLEY	James P.	Margaret T.	D.C. Van Wie	W. Deed	Aug.	7	10:20	AM	60	Pt. $NW_{\mu}^{1}SE_{\mu}^{1}$ , $NE_{\mu}^{1}SE_{\mu}^{1}$ Sec. 11, T13N, R5E
HOFFMAN	Cyril J.		The Baraboo National Bank	433821 Mortgage	1979	20	3:05	DM	144 519	Lot 9 Blk. 21 City Baraboo form. Adams.
	Evelyn S.			433890	1979				144	
HOCH	Edward V.	The same and the second substance formation resources consistent contracts.	Crestview Motel, Inc.	Land Contr.	Aug. 1979	22	3:07	PM	628 144	Pt. NEL NEL Sec. 12, T8N, R3E
HOLWAY by Atty in F	act Anna		James Holway, etal	433969 W. Deed		27	8:30	AM	759	Pt. Lot 11 Blk 17 Orig. Plat Vil. Prairie du Sac Pt. Lot 10 Blk 17 Vil. Prairie du Sac
	and an analysis of the second			434293	1979				145	
HOOKS		Milton	Stanley D. Pete, etux	W.Deed 434331	Sep. 1979	11.1	.0:45	AM.	275 145	Pt. Assessor's Lot 21 Black Hawk Town Troy.
HOPKINS	John W.	Lynn .	Mac R. McDonald	W.Deed_	Sep.	12	3:05	PM_	345	Lot 2 Cert. Survey No. 792 rec. Vol. 4, page 792.
HOOD	Beulah Harry		General Telephone Company_of_Wisconsin	434336 Easement	1979 Sep.	12	3.110	рм		Pt. S <sup>1</sup> <sub>2</sub> SW <sup>1</sup> <sub>4</sub> , Sec. 29; NE <sup>1</sup> <sub>4</sub> NW <sup>1</sup> <sub>4</sub> , Sec. 32, T9N, R3E Town Spring Green.
	JoAnne C.	u a successional accession and a succession decision of the succession decision of the succession decision of the succession decision of the succession decision of the succession decision of the succession decision of the succession decision of the succession decision of the succession decision of the succession decision of the succession decision of the succession decision of the succession decision of the succession decision of the succession decision of the succession decision of the succession decision of the succession decision of the succession deci		1,21,506	1979			! !	145	
HORN	Charles J. J.		Bank of Wisconsin Dells Baraboo Federal Savings	Mortgage 434625	Sep. 1979	20	8:30	AM	607 145	Pt. $SW_{\overline{\mu}}^{1}NE_{\overline{\mu}}^{1}$ & $SE_{\overline{\mu}}^{1}NW_{\overline{\mu}}^{1}$ , Sec. 29, Tl3N, R6E Tn. Delton.
HORSTMAN	Maries 1110 Marie (Maries) (1111 Maries) (1111 Maries) (1111 Maries) (1111 Maries) (1111 Maries) (1111 Maries)	Marilyn D. Lester L.	and Loan Association	Mortgage	Sep.	26_	LO:30	AM_	787	Pt. SWHNEH, Sec. 2, TIIN, REE City Baraboo.
HORNUNG, etal	Elaine Kenneth O.		The Federal Land Bank of Saint Paul	434716 Mortgage	1979 Oct.	.,	10:20	AM	145 909	Pt. SWHNEH, Sec. 2, TILN, R6E City Baraboo. SZNWHSWH; SWHSWH; pt. NEHSWH, Sec. 26; SZNEHSEH, Sec. 27, T9N, R5E. Pt. SWHNWH, Sec. 3, T8N, R5E.
" " , , , , , , , , , , , , , , , , , ,	nero e attivirio doctinissico e e tilbanti in in doctinoscinisti in	- COMMAN - MANAGEMENT HER COMMAN AMERICAN MARKET HER COMMAN - MARK	TO AND ADMINISTRATION OF THE PARTY OF THE PA	434746	1979				146	Lot 3 Cert. Survey No. 530 rec. Vol. 3, page 530,
HOFFMAN		Lawrence M.	Bank of Prairie du Sac	Mortgage 434771	0ct.		2:20	PM	<u>5</u> 146	pt. Lot 9 Plat Grandview Sauk City SW\$\\\\\\\\\\\\\\\\\\\\\\\\\\\\\\\\\\\\
HOLUM	mander . In this statement of the Williams when the first finds make that where takingsminds the first	Robert D.	Myrtie E. Hatz	W.Deed	Oct.	2	8:30	AM	36	Lot 27 Hickory Hills Sub. Town Merrimac.
HOLUM	*	Robert D.	Robert J. Campbell, etux	434772 W. Deed	1979 Oct.	2	8:30	AM	146 37	Lot 26 Hickory Hills Sub. Town Merrimac.
name management i mai constitución contractivado de constitución de la constitución de constit	AND AND AND THE CONTRACTOR OF THE STATE OF THE CONTRACTOR OF THE C	THE CHARLES HERE & ASSESSMENT OF THE PROPERTY		435025	1979	.			146	Lot 1 Cert. Surv. 969 Vol. 4 Page 969 in Lot 12
HOLZMILLER	Herman	en en sensentinimenterressentia assimulationi mercuoren a	Herman Holzmiller	Affidavit 435200	0ct.	12	10:55	AM	438 146	Blk 26 City Baraboo form. Adams
HOSH	Fred	William .	Ervin Paul Lentz, etux	W. Deed	Oct.		8:30	AM	688	$W_{\Xi}^{1}NE_{+}^{1}SW_{+}^{1}$ Sec. 36, TllN, R3E
HODAS, Etal	Anita A.	Roger A.	Western Federal Savings and Loan Association		1979 Nov.	5	11:30	MA (	147 231	Pt. $NE_{\overline{4}}^{1}NE_{\overline{4}}^{1}$ Sec. 17, TllN, R4E
	•		The Federal Land Bank of		1979				147	Pt. $NE_{\overline{\mu}}^{1}NE_{\overline{\mu}}^{1}$ Sec. 21; Pt. $SE_{\overline{\mu}}^{1}NE_{\overline{\mu}}^{1}$ Sec. 21, $SE_{\overline{\mu}}^{2}NW_{\overline{\mu}}^{1}NW_{\overline{\mu}}^{1}$
HOUGH	Daniel F.	NOT ATTERMEDIATE CONTRACTOR CONTRACT CO	Saint Paul	Mortgage	Nov.	8	11:10	MA.		$SW_{\mu}^{1}NW_{\mu}^{1}$ Sec. 22, Tl2N, R4E
HOUGH, Plaintiff	Barbara J.		Daniel F. Hough, Defendant	THE THE PARTY PARTY AND THE PARTY PA	1979 Nov.	л <u>ь</u> .	10:15	AM	147 480	Judgment of Divorce - See record
				435693	1979	- 1	·		147	Judgment of Divorce - See record.  SWLNEL; SELNEL; SENWLNEL; SLNELNEL; SELNEL; SWLNEL;
HOUGH	Barbara J.	y ron ann anniada ann ann an ar ann an a annan r ann ann	Daniel Hough	Q.C.Deed 435724	Nov. 1979	14	10:12	AM	484 147	$S_{\overline{2}}^{1}NW_{\overline{4}}^{1}NW_{\overline{4}}^{1}$ Sec. 22, T12N, R4E, w/except.
HOUGH	David	Marcella .	Farmers and Merchants Bank	Mortga ge	Nov	15	11:00	AM	524 147	$N_{\overline{2}}^{\frac{1}{2}}N_{\overline{2}}^{\frac{1}{2}}NE_{+}^{\frac{1}{2}}$ Sec. 8, Tlln, R3E
HOMMEL, Etal	·	William H	Exchange State Bank, etal	Mortgage	1979 Nov	21	12:22	PM	761	Lots 21 to 33 incl First Add St Clar Acres Sub, etc.
HOMMEL, Etal		William H	Exchange State Bank etal	435884 Assign Rent	1979 Nov	21	12:22	PM	147 769	Lots 21 to 33 incl First Add St Clare Acres Sub etc
· · · · · · · · · · · · · · · · · · ·	A AMERICAN FORE AMERICAN ST. TOTAL COMMENTS ST. TO ST. THOM ST. CO. CO. CO. CO. CO. CO. CO. CO. CO. CO			435906	1979				147 802	Dt Milail Co. 7 Man Dir vil Coming Cocon
HOLTON	Joseph E	Zolena	Bank of Spring Green	C R E <b>S</b> Agt 435919	Nov 2	:3 K	o: 30	AM.	802 147	Pt NW\(\frac{1}{4}\)Sw\(\frac{1}{4}\) Sec 7 T8N R4E Vil. Spring Green Volume 340 on page 623 and
HORNBECK, Est	* *************************************	Ralph H	Edna Hornbeck	Appl Trans	Nov	23	2:23	PM		Volume 325 on page 145
HORNBECK	Edna M	·	The Baraboo National Bank		1979 Nov	26	3:10	PM	868	Pt Lots 8 & 9 Blk 13 Moore & Drown's AddCity Baraboo
American and a separate service and an in the case of a separate service and a service and a service as a ser	A AND CONTRACTOR OF THE TAXABLE PROPERTY AND A SECURITION OF THE PROPERTY CONTRACTOR AND A	T. 3.7.2 TT	Baraboo Convalescent	436026	1979	)		, move so	148	Lots 21 to 33 incl First Add St Clare Acres Sub.,etc.
HOMMEL, Etal		William H	Care Center, etal	Utility Rel 436136	1979	***************************************	2:00	LM	148	HOUS ET 00 33 THET FILSE AND DE CTATE ACTES BUD., que.
HOLUM	THE RESIDENCE OF THE SECRETARY AND ADMINISTRATIVE AND ARREST ARE A RESIDENCE IN	Robert D	David W Hatz, etal	W Deed	Dec	5	9:30	MA	264	Lot 9 Hickory Hills Sub Tn Merrimac
HOFFMAN, Etal	Cyril J	_	James R Hasse	436416 Land Contr	1979 Dec	24	8:30	AM	148 667	Unit 7 Northridge Square Condominium in $NW^{1}_{4}NW^{1}_{4}$ Sec 36 Tl2N R6E City Baraboo, etc.
ноидн	Daniel F		Production Credit Association of Baraboo	436451 Mortgage	1979		1:55		148	Pt $NE_{\overline{L}}^{1}NE_{\overline{L}}^{1}$ Sec 21 Tl2N R4E; Pt; $SE_{\overline{L}}^{1}NE_{\overline{L}}^{1}$ Sec 21 Tl2N R4E; $SE_{\overline{L}}^{1}NW_{\overline{L}}^{1}NW_{\overline{L}}^{1}$ Sec 22; $SW_{\overline{L}}^{1}NW_{\overline{L}}^{1}$ Sec 22 Tl2N R4E
HORNBECK, Est		Ralph H	Edna Hornbeck	436694 Cert Term	1980 Jan	9	3:55		149	Pt lots 8 & 9 Blk 13 Moore & Drown's Add City Baratoo
		*	Gerd Hodermann	436730	1980				149	
HODERMANN		Nancy .		Q C Deed 436816	Jan 1980	14	8:30	MA	170 149	$NE_{\psi}^{1}SE_{\psi}^{1}$ & $SE_{\psi}^{1}NE_{\psi}^{1}$ Sec 4 Tl3N R4E
норре	John A.	, 41	LaMasney Construction Co.	Satn.	Jan.	16	1:40	PM	283	Reel 122 Image 325 & Reel 143, Image 14.
HOOKER	Judy	LeRoy W.	Wisconsin Finance Corp.	436957 Mortgage	1980 Jan.	24	2:00	PM	149 610	N=S=NWL Sec.30,T13N,R4E.
PRI ALBERTARIO SUO TIA CAMBIAN MININTENNA MANTANIANA NA MANTANIANA	Judith C	, Para Para Para Para Para Para Para Par	Adams Marquette	437008	1980				149	Lot 1 Cert Surv 698 Vol. 3 in $SE_{\overline{4}}^{1}SE_{\overline{4}}^{1}$ Sec 10
HOLVERSON	Joseph G		Electric Cooperative State of Wisconsin Depart	Esmt 437225	Jan 1980	28	1:00	PM	677 150	T12N R6E Lots 2,6,7 Sec 13(Pt $SE_{4}^{1}$ ) & Pt Frac Lot, 4 Sec 13-12-7
HOHL, Etal	Francis		ment Agri Trade, etc etal	Farm Pres	Feb	11	8:30	AM	71	Pt Lot 5(PtNWhNEh Sec 24); NEhNEh Sec 24; SanEh Sec 24-12-7
HOMMEL, Etal		Sharon W William H Jr	Greenbriar	437373 W Deed	1980 Feb	21	10:45	AM		Pt $NW_{\downarrow \downarrow}^{1}NE_{\downarrow \downarrow}^{1}$ & $SW_{\downarrow \downarrow}^{1}NE_{\downarrow \downarrow}^{1}$ Sec 36-12-6 City Baraboo & Pt Let 35 all Lots 36 thru 39 First Add St Clare Acres
-		***************************************		437375 Mortgage	1980				150	Pt $NW_{ij}^{1}NE_{ij}^{1}$ & $SW_{ij}^{1}NE_{ij}^{1}$ Sec 36-12-6 City Barabo & Pt 1 ot
HOMMEL, Etal	*	William H .	Exchange State Bank, etal	וו זייר הפמפה	ırep	<b>L</b>	10:45	HM		35 all Lots 36 thru 39 First Add St Clare Acres
HOMMETE, Etal		William H	Exchange State Bank, etal	437376	1980		10:4	i i 1	150	Pt NWLNEL & SWLNEL Sec 36-12-6 City Baraboo & Pt Ldt

FAULTLESS RECORD INDEX	LOCATE NAME	BY REFERENCE TO K	EYTABLE IN FRONT OF THIS SECTION.							(10-5)
	RANTOR		0000	1. NO. OF INSTRUMENT	DATE	OF F	RECEPTIO	N	1. BOOK	DESCRIPTION OF LANDS
SURNAME	GIVEN NAMES A TO K	GIVEN NAMES L TO Z	GRANTEE	2. KIND OF INSTRUMENT	MONTH	DAY	HOUR	PART OF DAY	2. PAGE	DESCRIPTION OF LANDS
DFMANN, Etal	Gerda T George G		Leo Liberio, etux	437541 W Deed	1980 Mar	3	10:0	MA 0	150 574	Lot 2 Country Est Sub Vil. Lake Delton in $NE_{\frac{1}{4}}^{\frac{1}{4}}$ Sec 16 & $NW_{\frac{1}{4}}^{\frac{1}{4}}$ Sec 15 T13N R6E
ODGE	Earl	Ruth	William/Ramsey, etux	437702 W Deed	1980 Mar	11	Month and Mr. and a	15_A	150	Lots 7 & 8 Peaceful Acres Sub in $NW_{\overline{4}}^{1}SW_{\overline{4}}^{1}$ Sec 9 Tl2N R6E Tn Delton
oggiongji së somalore oden ostantistativativa minimi tër i primativanskoshtustistativanskoshtustima od				437731	1980				150	Pt $SW_{\overline{4}}^{1}NW_{\overline{4}}^{1}$ Sec 34 Tl3N R5E Tn Dellona
DSIG	A DELLEY AND THE CONTROL OF THE CONT	Robert	Arlene Hosig Sauk County Housing	Quit Cl Dec 437915	1980		8:30		151	- Not and a little community
OLVERSON, Etal	Karen L	Michael L Sandra K	Authority	Mortgage 437898	Mar 1980		2:40	I , I	166 151 136	Pt SWinEi Sec 31 Tl2N R7E
ORSTMAN		Mervin D	Norman E Schroeder, etux Sauk County	Land Contr 437924	Mar 1980	24	10:0	AMA Y	136	Pt SWinEi Sec 35 Tl2N R6E
RON		Roger L	Housing Authority	Mortgage 438124		24	3:35	PM	178	Pt Lot 6 Blk 5 Orig Plat Vil. North Freedom
OFMANN, Etal	Gerda T George G		Dennis Drake, etux	Land Conti		3	8:30	AM	151 485 151	Lot 17 First Add Country Est Vil Lake Delton Lot 1 and Pt. Lot 2 Green Meadow Sub in SW1NW11
OVESTOL	Harold	Virginia M	Roken Properties, etal	Land Contr 438214	Apr 1980	4	9:45	MA	537 151	Sec 2-12-4 City Reedsburg
OUSE	Elva B.	A SEAS CONTRACTOR CONT	Lucille Thompson	Pr. Atty	Apr	9	2:15	PM	619	Power of Attorney - See Record
HORNUNG, etal	Elaine M Kenneth O.		General Telephone Company of Wisconsin	438397 Esmt.	1980 Apr.	2:	12:0	5 PM	151 930	Pt. $NE_{\mu}^{1}SW_{\mu}^{1}$ & $SW_{\mu}^{1}SW_{\mu}^{1}$ & $S_{2}^{1}NW_{\mu}^{1}SW_{\mu}^{1}$ Sec 26, T9N, R5
HOOKHAM		Louise A. Michael D.	Robert Kirkpatrick	438549 Assign.L.C.	1980 Apr.	30	2:15	PM	152 217	Reel 152 Image 153
HOFFMAN	Debra A. John C.	n a se su me sua me tun si el minu herindelmodelmotteriorismicologiscomicologiscomic	The Baraboo National Bank	438863	1980				152 742	Lot 7 J.A. Verthein's 1st Add. City Baraboo, pt lots 31 & 32 1st Add. Hyer's Add. City Baraboo.
		ed minus sussesse kustappankani kustrappan eurom tamusch endfistrabfiblion		438866	1980				152 746	Int. in L.C. rec. Reel 123, Image 281. Pt. lot lot 14 Blk. 14 Orig. Plat City Reedsburg.
HOLZMILLER, Estate	Anna	n me die deside deuts deuts deuts deuts deuts deuts deutscher deutschaft :	Roy Holzmiller, etal	Fin.Jdgmt. 439641	198	þ			153 940	
HOFFMAN	Joel T.	Mary F.	Katherina Van Tuyl	W. Deed 440035	July 198	þ		] [	940 19	Lot 49 Carriage Hill II City Reedsburg
OLLIER, Etal	David A.		Honey Creek Farm, etal	Ptnrshp.Ag	Jul 198		8:30	AM	223 154	Partnership Agræement - see record  Vil. Lake Del
HOFMANN,	Gerda T. George G.	E DE AND MICH MINISTER AND AND AND AND AND AND AND AND AND AND	Dennis Snyder, etal	Land Cont:	. Jul. 1980	<u>y_3</u> ]	1:00	PM	653 154	Pt. $SW_{\frac{1}{4}}^{1}NW_{\frac{1}{4}}^{1}$ & Gov. Lot 1 Sec. 15, T13N, R6E/
HOLTER, Etal	na manuscrimus manus su manus su sèc propriocetatelles lons cess ; s	Thomas R.	The Reedsburg Bank	Mortgage	Aug.	7	1:15	PM	874	Lot 75 Plat of Buckhorn Properties
HOEFT	Diane L. Glenn R.	A T I BE NOW ASSESSED IN EE CANOCEL CELLENG MANAGEMENT MANIFESTED FOR THE	Western Federal Savings and Loan Association	440286 Mortgage	Aug.	11	1:30	PM	930	Lot 28 First Add. Scenic Heights Sub. in $NW_{+}^{1}NE$ $NE_{+}^{1}NE_{+}^{1}$ , $SW_{+}^{1}NE_{+}^{1}$ & $SE_{+}^{1}NE_{+}^{1}$ Sec 35, Tl2N, R6E, Cit.
HOPPE, Etal	John A.		Paul S. Fishkin, etal	440298 W. Deed	1380		3:45	1	<b>エ</b> ク4	WNENE Wexcept. Lots 3 & 4 Blk 1 Plat of Ruh Sub. City of Baraboo Sec. 2 Tlln, R6E.
HOLMES MAL	Butters controls is always to the C constitution of the control of	Ranee N. Stephen E.	Jeffery L. Kuchenbecker, e	440422	1980	1		1 1	155	Lot 14 Carriage Hill Sub. City Reedsburg.
,	Dana 13 A			440586	1980	1 .	9:45	i 1	155	
HOFFMANN		S. Margaret	Rodney R. Roloff, etux Bruce W. Jackson	440714	Aug. 1980	Ì			155	Lot 3 Luck's Sub, Vil Prairie du Sac Reel 129, Image 436.
HOPPE	John A.	NA NA SE ESTABLISHMENT MANAGEMENT AND SE , SOME MAY MAN MOTHER COMP	Agency, Inc.	Asgmt.Mtg440715	Aug. 1980		3:30			Lot 57 John Hoppe Sub. City Baraboo. Reel 129, Image 440.
НОРРЕ	John A.	Zelpha	Durlin_Construction, Inc	440810	Aug. 1986		3:30	1 1	エフフ	Lot 56 John Hoppe Sub. City Baraboo. pt. SELSWL; NELSWL; NELSEL; NWLSEL; SWLSEL and SE
HOOKS	u — nyaareey oo aan kankususpiinkassa taansaksiinkaskaa kaasaksiinkast f	Milton Mary Jo	Gordon C. Janney, etux	W. Deed 440946	Sep. 198		2:05	PM	787 156	Sec. 23, T9N, R5E Lot 2 Cert. Surv. 677 Vol. 3 Page 677 in SW1SE
HOLMES		Thomas M.	Dieter A. Matti, etux	W. Deed 441137	Sep 1980		11:5	MA O	167 156	Sec. 33, Tl3N, R5E, Tn. Dellona
HORNUNG, Estate	Carlton R.	E - INTERNATION OF THE PROPERTY OF THE PROPERT	Athena_V. Hornung	Ord.Sum.Set			9:45	AM	431 156	No lots 11 & 12 Blk. 1 English Sub. City Barabo
HORNUNG	Athena V.	THE CONTROL AND AND AND AND AND AND AND AND AND AND	Robert E. Englebretson, etu	W. Deed	Sep	26	3;45	PM	568	$N_2^{\frac{1}{2}}$ Lots 11 & 12 Blk 1 English Sub. City Baraboo
ORTON, Est.	MAN THE POP PAR A DE SEMENHEINSTEINER IN PRODUCTIONS IN MANAGEMENT	William H.		441214 Appl. Trans		<u>≱6</u>	2:00	PM.		Volume 301 on page 627
HORNUNG	Kenneth		Commodity Credit Corporati Sauk County ASCS Office	Fin.St.		3	8:30	AM	Filed	NWISWI, Sec. 26, TON, R5E Troy Township.
HOFMANN, etal	Gerda T. George G.		James E. Larsen, etux	441431 W.Deed	1980 Oct.	8	9:45	AM	156 866	Lot 4 Country Estates Sub. Vill. Lake Delton 1 SW#NE#, Sec. 16-13-6.
HOLM	Christine A.		The First National Bank an		1980				157	Lot 20 Ritz Corners Sub. loc. NW中NE中 & SW中NE中, Sec. 34, Tl2N, R6E Vill. West Baraboo.
) your extra beautiful control of the control of the statement of the statement of the	David L.		Trust Company of Baraboo	441576	1980				157	
HOLVERSON	Gerda T.	Michael L.	Delmar L. Holverson, etux	442066	1980	l	2:00	]	147 157	Pt. SETSET, Sec. 18, Tlln, R5E In. Freedom.
HOFMANN, Etal	George G.	Anna Alfris Solve a M. a vine Ann. 24 a	Ryan Construction Company	442048	Nov. 1980				157	Lot 11 Country Est. Sub. Vil. Lake Delton Volume 315 on page 328. Vol. 326 on page 623.
HOLBY, Est.	John	n -a albacandharlanann laenn am man na - an mainne e adamh llear ann an a	Madaline Holby	Appl. Trans 442157	1980		8:3	Ф АМ	906 158	Volume 337 on page 627. Vol. 229 on page 65  Lot 1 Certified Survey #495, In. Honey Creek.
HOLLIER, etal	David A.	Monacar- A	Chandler Leasing Corporati	on Mortgage	Nov.	13	11:35	AM	117	pt. NWTNWT, Sec. 26, TION, R5E.
OTTMANN		Margery A. Robert L.	Bank of Spring Green	442174 Mortgage	1980 Nov.	14	8:30	MA.		Lot 22 Fairview Terrace Add. Vill. Spring Gree
HOLZMILLER	Herman	A NAMED A LOS DE LA LA LA LA MANAGE PROPERTY AND ANAMAGED AND A LA LA MANAGED PROPERTY AND ANAMAGED AND A LA LA LA MANAGED PROPERTY AND A LA LA LA MANAGED PROPERTY AND A LA LA LA MANAGED PROPERTY AND A LA LA LA MANAGED PROPERTY AND A LA LA LA MANAGED PROPERTY AND A LA LA LA MANAGED PROPERTY AND A LA LA LA LA LA LA LA LA LA LA LA LA L	Arthur Bretsch, etal, Tr.	442241 Affidavit		18	10:20	AM	158 396	Lot 1 Cert. Survey No. 1086, rec. Vol. 5, pag 1086 loc. lot 12 Blk. 26 City Baraboo form. A
IOLST, Estate	Fredrick		Mamie Holst	442341 Cert.Term.	1980 Nov.	20	1:30	PM	158 598	Apt. 16 Bldg. H Bluffview Courts Tn. Sumpter.
HOLVERSON	Karen L.	Michael L.	Baraboo Federal Savings and Loan Association	442436 Mortgage	1980	1	4:10		_158	Lots 7,8,9 Blk. 13 Vill. West Baraboo form. Ly
HOOKER		Maria I.	Ralph J. Hearn, etux	442656 W. Deed	1980 Dec		10:3		159	Lot 6 Sanders Sub. City Reedsurg loc. $SE_{\mu}^{1}SE_{\mu}^{1}$ Sec 3, Tl2N, R4E
	Torra		Palmer American National Ba	442677	1980	1	8:30		159	Lot 49 Staghorn Add. Branigar's Dutch Hollow Lake Sub.
HOFMAN	Joyce I.	F 7 FE W 45 F 17 3 F ARRESTON SERVICES AND IN		442743	1980	l '		1 1	159	
OWLEY	James P.	Margaret T.	Steven B. White, etux	Land Contr	l nec	TO	8:30	AM	2±2	Pt. $SE_{\mu}^{1}NW_{\mu}^{1}$ , $NE_{\mu}^{1}SW_{\mu}^{1}$ Sec 12, T13N, R5E, Tn. Dello
		A A ANNA MENNO MA MA AMAN' ANNA ANNA ANNA MA MANAN' ANNA ANNA		AND AN AL AL ALL ALL ALL ALL ALL ALL ALL AL						
	And the second resource was an early damped contract on a commence of	e gans electron mantenant colored months beautiful by Allegan Mantenant and Major Mantenant and Major Mantenant			<u> </u>				- 200 100000 / 2 1011 1 20 100 1 1011 1	
		and the state of t		are the react delicates assumed the assume			<u></u>		AND THE CONTRACT AND ADDRESS OF THE CONTRACT OF THE	
_	-		li .		.	1				AND AND ADDRESS OF THE PARTY OF



	FAULTLESS RECORD INDEX	E NAME BY REPEREN	CE TO RETTABLE IN F	RONT OF THIS SECTION.						H. C. MILLER CO., MILWAUKEE Y-88384
	SURNAME	GRANTOR  GIVEN NAMES  A TO K	GIVEN NAMES L TO Z	GRANTEE	1. NO. OF INSTRUMENT 2. KIND OF INSTRUMENT		OF REC	EPTION PART	1. BOOK 2. PAGE	DESCRIPTION OF LANDS
	THE DIRTH IS A L.L.			Eland A David atura	31,8221,	1966			327	Part: Lots 16 & 17, in Block 6, South Park Addition to the City of Reedsburg.
	HULBURT, Estate HYER	Arthur Marke	9	Floyd A. Davis, etux  Vernon E. Scott, etux	Ex.Deed	Jan. 1966		30 AM	327	
	Andrewson and the second of th	Alice B.		The state of the s	. W.Deed 348579 Mortgage	1966 Feb		::15 PM ::30 AM	233	Lots 13, 14, 15, Hyer's Addition to City of Baraboo SEA SWA Sec. 20 T13N, R6E. Part of the SWA SEA N of center line of highway Sec 20, T13N R6E
	HUDZINSKI HULBURT, By Ex.	Frank W.  Arthur Mark	) 	FARMERS & MERCHANTS ST.BK. Floyd A. Davis, etux	348858	1966			328	Part of Lots 17 and 18, Block 6, South Park Addition to City of Reedsburg.
		Iva		Rock	ExDeed	1966		30 AM 1:15 AI	23/1	Reedsburg
	HUEBBE	E.E		Farmers State Bank Springs Elliot J. Carlin, etux	349018	1966			234	Lot 8, Block 2, Mackey's 2nd Addition to City of Lot 8, Block 2, Mackey's Second Addition to the
	HUEBBE HYSLOP	E.E. Carolyn	Robert J. V.B., Reita	John S. Weisz, etal	Mortgage	1966		1:15 A	329	City_of_Reedsburg
	HYER	Ella E.		Wisconsin Telephone Co.	W.Deed 349516 Easement	1966		1:00 A)   :30 PM	329	$E_{\frac{1}{2}}^{\frac{1}{2}} E_{\frac{1}{2}}^{\frac{1}{2}} SW_{\frac{1}{4}}^{\frac{1}{4}} Sec. 34, Tiln, R6E.$
	HUEHNS	Janet M.	Wayme T.	Theodore E. Baumgarten, et	349632	1966		25 AM	329	Lots 13 and 14, Block 7, Original Plat, Village of Prairie du Sac.
	HULBURT, By Ex.	Arthur Marke		George A. Thompson Sr. etu	349653	1966		:15 AM	329	Outlot 43 & the South 15 ft. of Outlot 44, Assessor
	HYER	Ella Albert W.	•	Vernon A. Schultz, etux	349669 W.Deed	1966 May	2 ]	.0:05_A	329 337	Part: SE <sup>1</sup> / <sub>4</sub> NW <sup>1</sup> / <sub>4</sub> Section 36-12-6.
	HYMES	Helen L.	Walter L.	etal Harry Ellsworth Paulson	349676 W.Deed	1966 May	1	2:15 P	∥ 329	Lot 6, First Add. Hiawatha Sub., Lake Delton.
	HUMMEL	Ella Frank		State Bank of Lime Ridge	349690 Mortgage_	1966 May	3 1	0:05 AI	234 1 645_	Pt: SE corner Was SWa SE Sec. 32 T12N R3E also: Pt: SE corner of Sec. 32 T12N R3E.
	HYER	Ella Albert W••		Vernon A. Schultz, etux	349901 W.Deed .	1966 May	<b>1</b> 6 3	:00 PM	329 558	Part: SE <sup>1</sup> / <sub>4</sub> NW <sup>1</sup> / <sub>4</sub> Sec. 36, Tl2N, R6E, City of B araboo.
	HUSEBO .		Martha C. Raymond J.	Ronald L. Chaput, etux	350297 W.Deed	1966 June	14 8	30 AM	330 263 236	Part SW4NW4 Sec. 8-10-7, Town of Merrimac. (Said parcel know as Lot 1, Preliminary Plat Husebo's Sub)
	HULTGREN	Alan D. Sr.	Rose Irene	First National Bank & Trust Company of Baraboo	350875 Mortgage	1966 July	21 1	0:45 A		Part Lot 8, Lots 9 and 10, all in Block 3, Moore and Drown's Addition to City of Baraboo.
	HUEBING, Estate	Albert F.		Augusta Huebing .	Cert-Term.	1966 Aug.	3 8	:30 AM	255 253	Lot 3, Block 7, Mott's First Add. City Reedsburg.
	HULBURT, By Ex.	Arthur Marke	9	Norman E. Wildes, Jr. etu	x Ex.Deed		4 8	:30 AI		Part Lot 5, Block 13, Mott's First Add-City Rdbg.
	. HYER	Ella Ella	and definition of the transfer of the second section of the section of the	LeRoy J. Starks, etux	351391 Satn. 351393	1966 Aug.	17 1	:10 PM	si .	Volume 213 of Mortgages on page 365.
	HUMMEL	Frank .	`	Lawrence L. Adams, etux	W.Deed 351561	Aug. 1966	17 2	:00 PM	-331 -620 -236	Lot 6 Roloff's Add to City of Reedsburg.
	. HULTERSTRUM, Etal	Carol E.	Martha C.	_Harold_DHulterstrum,etu		Aug	29 1	1:35 AN	57.7. 3 <b>32</b>	Volume 194 of Fortgages on page 47.
	HUSEBO	AL 11 11 10 10 10 10 10 10 10 10 10 10 10	Raymond J.	Ronald L. Chaput, etux	L.Cont.	Sept. 1966	19 8	3:30 AM	304 333	Part SW4NW4 Sec. 8, TlON, R7E, Town of Merrimac.  Part Lot 3 Block 13 Mott's First Add. City Rdbg.
	HULBURT, Estate	Arthur Markee		Bonita F. Hulburt, etal	F. Jdt. 3526և0	Nov		1:30 AM	1 492 333	Part Lot 5 Block 13 Mott's First Add-ETC
	HULBURT, By Ex.	Arthur Market Frank W.	<b>)</b>	Hankscraft Company	Ex.Deed	1966		30 Al	333	
-	HUDZINSKI	Alice B.		Frank W. Hudzinski, etux	352776	1966		8:30 AI	238	Part NW <sup>1</sup> SW <sup>1</sup> Sec. 20, Tl3N, R6E  Volume 222 of Mortgages on Page 308
And the second price and arriver best of a second price of the sec	HYER	Ella	The sheet	Martin H. Berning, etal	Pt. Rel. 352841	1966		0:00 AN	334	Part Swant Sec. 36, Tl2N, R6E, City Baraboo PTNWane Sec. 32, Tl2N, R5E; Part NE NE Sec. 32,
	H UTCHENS HULTGREN	Homer Alan D. Sr.	Rose Irene	City of Reedsburg First National Bank &	W. Deed 352886	Dec. 1966	•	MA 00:0	238	T12N, R5E; ETC East 20 ft. Lot 8 & lots 9 & 10 South of Angle St
	HVAM	ATAIL D. DI.	Mar garet L. Russell G.	Trust Company of Baraboo  Baraboo National Bank	Mortgage 352942 Mortgage	1966		20 PM 0:00 AM	238	Block 3 Moore & Drowns Add, City Baraboo, ETC  Part SW4SW4 Sec. 25, Tl2N, R6E, City Baraboo.
The second section of the second section (second section secti	HULBURT, Estate	Arthur Marke	Mark Allegarity of ageing parallel lights of the determination appropriate and the		353077 A.F. Jdt.	11966	İ	1:45 PM	334	Land in Mott's First Addition to City of Reedsburg, Etc See Record.
	HYER	Ella		John D. Greene, etux	353687 W.Deed	1967		2:30 PM	335	Lot 12 Hyer's Add to City of Baraboo.
	HULTERSTRUM, Etal	Carol E.		Henry Zeman, etux	353796 Satn.	1967		:00 PM	239	Volume 177 of Mortgages on Page 616.
	HUDZINSKI	Juliann C. Anthony P.		Wisconsin Power and Light Company	354129 Easement	1967 Mar.			335 M 687	Part Naswa Nwasela Sec. 22, Tl3N, R5E;
	HUHNSTOCK, etal		Robert	Harry N. Woodbury, etux	354891 W.Deed	1967		3:45 PM	337	Baraboo.
	HUNTER -	Arnes Blake		Paul Carpenter, etux	355030 W-Deed	1967 May		1	337 162	Lots 9 & 10 Blk 1 Brown's Add to City of Baraboo.
	HUHNSTOCK	Residen	Robert	Frank A. LaBak, etux	Satn.	1967 June	1 8	3:30 AM	出し、 フェブ	
	HULL	Kenneth C.	Leona H.	John F. Filip, etux	355139 W.Deed	1967 June	6	3:05 PM		Lot 11, Ctt's Add to City of Baraboo
	HULTERSTRUM,	Tunna.	Norma L. Melvin C.	Baraboo National Bank	355527 Mortgage	1967 July	5 9	9:35 AM	AND THE STREET CO.	Part NW4 NW4 Sec. 36, T12N, R6E;
,	HYER	Ella Albert W.		Saint Paul's English Evangelical Lutheran Churc			6	3:00 P		Part SE 1/4 NW 1/4 Sec. 36, Tl2N, R6E; City Baraboo;
	HUFFMAN, Estate		Myrtle	W.Glenn Huffman	355615 Cert.of Term 355983	1967 July 1967		3:00 PM	338 13 338	Pt: E's NWs Sec. 2 TllN R5E.
	HUEBEL	Amy Ruth	The second control of the second control of	Amy Ruth Huebel, etal	Q.C.Deed	Aug.	3 8	30_AM		Pt: Ez NW Sec.6 T13N R3E; Pt: Ez SW Sec.6 T13N R3E Upon death of Virgil C. to be sold & proceeds to children.
	HUNT, Estate	Fairie E.	Maria	Virgil C. Hunt	356128 Fin-9agmt 356366		15 1	1:25 AM		Lot 13 Ott's Add to City of Baraboo children.
	HUCAL		Peter	Etal John Drohomerecky(Drohomyr	11	97	1 !	.:00   PI		Pt: NE 1 NW Sec. 16, T13N R6E Village of Lake Deltor
- 2		Kenneth O.	Leona H.	Chester V. Goetz, etux	W.Deed 356737 Satn.	Sept.		3:45 PM	31 <u>1</u> 212	Lot 15, Rolling Meadows Sub., City of Baraboo Orig. 224, Page 284, and re-recorded in Volume 224 of Mortgages on Page 373.
	HYNNES	Harriet H.	William J. Lucetta L.	Robert K. Hynnes, etux	356739 W.Deed	Sept. 1967		1:00 P	23:	Town of Delton.
	HYNNES	*	Robert K. Lucetta L.	Willard J. Murphy, etux	356740	Sept. 1967	1 1	:00 P	339 368	Part SWSE 20-13-6; Part NWNE, NENE, 29-13-6; Town of Delton Part SWSE 20-13-6; Part NENW, SENW, NWNE, SWNE,
	HYNNES	Co. No children and the second specific part is upon a children production of particular devices and the second se	Robert K.	Willard J. Murphy, etux	W.Deed	Sept.	25 4	:00 PM	358	ato DWDE 20-13-0; Fato NEINW, DEINW, INWINE, SWILE,

	FAULTLESS.RECORD_INDEX	LOCATE NAME BY RE	EFERENCE TO KEYTAL	BLE IN FRONT OF THIS SECTION.		H		AND THE RESERVE OF			H. C. MILLER CO., MILWAUKEE Y-80304	
	SURNAME	GRANTOR GIVEN NAMES A TO K	GIVEN NAMES L TO Z	GRANTEE	1. NO. OF INSTRUMENT 2. KIND OF INSTRUMENT		DAY	ECEPTIO HOUR	PART OF DAY	1. BOOK 2. PAGE	DESCRIPTION OF LANDS	.\
	HULL, Etal		Leona	Rex E. Strait, etux	356821 W.Deed	1967 Oct.	2	8:30	AM	339 456	Lots 1 and 2, Block 4, George P. Sanford's Addition to LaValle.	A CONTRACTOR OF THE PARTY OF TH
	HUBER, Est.	Chris	White the contract of the	Anna Huber, by Trustee	356954 Amend F.Jdt	1	1	2:30	PM	339 573 242	N¹₂ NW¹₅SW¹₄ Sec. 29, Tlln, R7E;	
		Ella		Thomas E. James, etux	Satn. 357068	0ct. 1967 0ct.	12!	2 <b>:</b> 45-F	M-  -	-641	Volume 210 of Mortgages on page 366.	
	HYER HUFFMAN	Ella (Mrs. A.		Wernon E. Scott, etux  Village of North Freedom	W•Deed. 35715l±	1967				340	Part SW4NE4 Sec. 36, Tl2N, R6E;	
			W. Glenn Ruth E.		357511	0ct. 1967			1.	79 243	Part SE NW Sec. 2, TllN, R5E; Vil. N. Freedom	• ,
	HUBIN HUDZINSKI:	Alice Frank W.	Theodore R.	Roman Bukolt, etux Wisconsin Power & Light Co	Satn. 357514 Easement	Nov. 1967 Nov.	1 1			340	Volume 235_of Mortgages_on_page_524	
	HYAMES	Betty J.	- extra and agent agreement of the control of the sound annihilated country for the Madely	Farmers & Merchants Bank	357665 Mortgage	1967 Nov.		1	- 11	243	City of Reedsburg. Lot 11 Block 1, Ellinwood & Stone's Addition,	
	HUNTLEY, Estate	Clifford E.		Doris E. Huntley	357771	1967 t.Dec	.5			340	Lots 15 & 16, Blk 7, Village of Ironton, orig. plat	
	HVAM	***************************************	Margaret L. Russell G.	Baraboo National Bank	358016 Mortgage	Dec.			M	244 1	Part SW4 SW4 Sec. 25, Tl2N, R6E, City Baraboo.	
	By Tr _HUBER,_Estate/	Chris		State of Wisconsin Conservation Commission	Option.		29	1:45_	РМ	341 _284	N's NW's SW's Sec. 29, TllN R7E.	
	HYER .	Ella Albert W. Ella		Orriel Philbrick	358088 W.Deed:358198	1968 Jan. 1968	2	2:00_	M.	341 323	Pt:_SE NW4_Sec36, Tl2N_R6E_City_of_Paraboo,_etc	
-	HYER	Albert W.		Burton R. Kieweg, etux	W.Deed 358525	Jan.	12 1	1:25	AM	430 342	Part SEIANW Sec. 36, Tl2N, R6E, City of Barahoo	
	HUFFMAN, Etal	Fred	Silvie	Martin Koenecke Jr. etux	W. Deed	Feb.		8:30	- 11	200 1	Part SE <sup>1</sup> <sub>4</sub> SW <sup>1</sup> <sub>4</sub> Sec. 32, Tl2N, RhE;	
	HUBER, Etal	Josephine		Edward J. Ballweg, etux	Satn	Feb. 1968	9	8:30	AM	244	Volume 197 of Mortgages on Page 400.  Volume 195 of Mortgages on Page 311.	
<del> </del>	HUTSON	Anna F.	William L.	Harlan J. Sprecher, etux Anna F. Hutson	350005	1968 Mar	}		- 11	342	Swasea, Neasea, Seasea, Sec. 4; Nea Nea Seanea,	
	Tru	stee Chris	,	State of Wisconsin (Conservation Commission)	3503/8 <b>1</b>	1968			1	343	Sec. 9, T8N, R3E; Also land in Richland County.	
	HUHNSTOCK	WOHLT TO	Robert J.	Baraboo Federal Savings and Loan Association	- 359533 Mortgage	Apr. 1968 Apr.	1 1		11 -	84 245 345	Lot 10, Block 9, Original Plat, City of Baraboo.	_
i	HYNNES	Tva	Lucetta L. Robert K.	The Reedsburg Bank	359625	1968 May 1968	1	10:35	1	245 434	Part SW4 Sw4 Sec. 20, Tl3N, R6E; Town of Delton.	-*
	HUEBBE	E. E.		Rock Springs Farmers State Bank,	Mortgage	May			- 1	245 _498	Lot 8, Block 2, Mackey's Second Add., City Rdbg.	
	HUBER, Estate By Exe		n.	Florence_Hoff,_etal	360429 — Assign L.C.	June	-28	_ <b>3:</b> 35	PM:	344 - 353	_Volume_318_of_Deeds_page_585_(William_E.Bonnell,etu	ux)
	HUDZINSKI	Alice B. Frank W.	Melvin L.	Richard E. Hudzinski, etur	360445 W. Deed 360637	July	1	1:50	РМ	344 375 344	Part SW SE Sec. 20, Tl3N, R6E;	
	HURST, Etal		Lucille	Dale F.Sorg, etux	W.Deed 361327	July_ 1968	10	<b>∔:</b> 00-1	M-  -	-544 -345	Pt: SW4 NE4-SW4 Sec. 34, T12N R6E, etc. Lots 7 & 8 & N 27 ft of Lot 6, Hyer's Add to	
		Ella		Robert W. Wareham, etux.	W.Deed. 3611,46	Aug. 1968	20	11:15	<u> </u>	335 345	City of Baraboo.	
	HUFFMAN		W. Glenn	Wallace W. Diske, etux	W.Deed 361485	Aug. 1968				1411 345	Pt: Es NW Sec. 2 TllN 5E, Village of N. Freedom.	
	HUEBING, Estate	Arthur J	Manning 7 -	Merriwell Huebing Sr.	Fin.Jdgmt. 361505	Aug. 1968	27	10:45	AM	471 345 499	Lot 8 Blk 7, Orig Plat, City of Reedsburg,	The second secon
		Ella .	LIGIT.TMGTT 2L.	Thomas C. Fix, etux  LeRoy J. Starks	W.Deed	1968		į	H	3),5	Lot 8, Blk7, Orig. Plat, City of Reedsburg.	
. 1	HULBERG	, , , , , , , , , , , , , , , , , , ,	Mildred L.	Federal Land Bank	W.Deed 362077 Mortgage	Aug. 1968 Sept.	27	2:20	AM!	2148 215	Lot 21, Hyer's Add to City of Baraboo.  Wanwa, NWSW, Sec. 27; Elenela Sec. 28; ATT TIIN RAE	and the state of t
	HUCAL		Maria Petro	John Drohomyrecky, etux	362296 W.Deed	1%8				346	Pt: NW4 NE4, NE4 NW4 & SE4 NW4 Sec. 16-13-6.	
	HUCAL .		Maria	Bank of Wisconsin Dells	362732 Mortgage	0ct 1968 Nov	4	8:30	м	249 14 249	Part NWNE NEWN Sec. 16, Tl3N, R6E;	
	HUGHES	Frances C.	William J.	American Exchange Bank of Madison	362967 Mortgage	1968 Nov.			· - i	213	SWAW Fract.4; Part NWSW Fract4: No NEWW4; Part NWWFract4; Sec. 18, TllN, R3E;	
	HUNT	MARINE L. MELLE STANCE DE REPRESENTANTE DE PRESENTANT PER LA CO	Virgil C.	Dorothea P. Hewitt	Q.C.Deed	1968 Nov. 1968	21	4:00	PM	347 420	Lot 13, Ott's Addition to City of Baraboo.	
		Fairie E.	Lucetta L.	Dorothea P. Hewitt	363094			4:00	P <b>M</b>	347 421 347	Lot 13, Ott's Addition to City of Baraboo.  (All T13N, R6E; Town of Delton.)	
	HYNNES .		Robert K.	Willard J. Murphy, etux	W. Deed - 363099	Nov. 1968	25	3:20	PM .	347 44 <b>3</b> 347	Part SWSE Sec. 20; NEW, SENW, NWNE, SWNE Sec. 29; Pt: NE NW Sec. 2 TllN RhE. N NE 2-11-4;	
	UEBNER, Etal		Mary Ann	Lydia Gall	Q.C.Deed 363216	Nov. 1968	2 <b>6</b>			l <sub>1</sub> 1 <sub>1</sub> 7 347	SE1 - SF1 - 35-12-4; N1 - W1 - NW1 - 1-11-4.	
	HUTH	a stress and in the same or an exemple of the modern of the same o	CALL PROPERTY OF BETTER PROPERTY OF CHARACTER CO. C.	Berenice J. Swartz	Affidavit	Dec.			·	2)19	Pt: Lots 7 & 8, Blk 24, City of baraboo formerly Ad Pt.Assessor's Lot 17 City-Reedsburg in N2 NE4 10-12-	lams. -lı
l ii	HUFF HYER	Howard , ,	Marion	The Reedsburg Bank  Berning-Luck Fuel Co. etal	Mortgage 363856 Satn	Dec. 1969 Feb	6	8:30   3:25	АМ РМ	503 <b>250</b> <b>106</b>	Volume 222 of Mortgages on Page 308.	e na manatan habita di Madiannia na mini nakan a man madamanda e ana asisti di na
	HUML		Laurine	ment of Natural Res State of Wisconsin, Depart	ources 36399	2 196 Feb.	9		-	348	Lot 2 Blk 2 Loch Hirror ark, being Pt: SE4 NW4 Sec.31, T13N R6E, etc.	
·	HULBERG	Ardo M.	, mari na antoni i ini pi ni pi ni pini ini ni pini ni ni ni ni ni ni ni ni ni ni ni ni	Federal Land Bank, St. Paul	363967	1969				250	Wa NWa, NWa SWa Sec/ 27, Es NEa Sec. 28 Tlln, Rue	
	HUGHES	James	Lucinda A.	and Loan  Baraboo Federal Savings/	363993 Mortgage	1969 Feb.	19		- 1	250 335	Lot 8, Block 3, Peck's Addition to City of Baraboo	•
	HUSS	,	Mildred R.	Marcella A. Norwalk	364077 W.Deed	1969 Feb.	26			348 620	(Being Pt: NW SE Sec. 36-12-6) Lot 8 Hein's Add to City of Baraboo	
	HUTCHENS	Alma H.		Farmers & Merchants Bank, Reedsburg	364377 Mortgage 364493	1969 Mar 1969	25	8:30	АМ	250 597 349	Pt: SW4 Sec. 11, T12N, R4E, being: Lot 223 Assessor's Plat, City of Reedsburg	-
1 ti	HYER	Ella Juliana	Epinion	Düäne Hyer, etux	W.Deed	Apr. 1969				349 325 349	Part Swa Swa Sec. 34, TllN, R6E;	
	HUDZ INSKI,	Anthony		Roger Cole, etux	W.Deed	Apr.	7 8	3:30	AM	357	Part SWANWA Sec. 22, Tl3N, R5E; Pt SW 22-113-5;	

	FAULTLESS-RECORD-INDEX	RANTOR		7		DATE	OF P	RECEPTION	, li		H. G. MILLER GOTT MILWAUKER - Y-88787
	SURNAME	GIVEN NAMES A TO K	GIVEN NAMES L TO Z	GRANTEE	1. NO. OF INSTRUMENT 2. KIND OF INSTRUMENT	MONTH	DAY			1. BOOK 2. PAGE	DESCRIPTION OF LANDS
	HYER	Duane	Marian	Howard V. Barden, etux	364541 W.Deed 365030	1969 Apr. 1969	7	9:50	AM	349 367 251	Part Swaswa Sec. 34, TllN, R6E;
	HULTERSTRUM, Etal	Çarol E.		Robert B. Hill, etux	Satn.	May		3:45	PM	356	Volume 176 of Mortgages on Page 110.
	HULB <b>ERT</b>	Bonita F.		Hankscraft Company	365068 W. Deed 365069	1969 May	1 1	8:45	am	350 73	Lots 1,2,3,4,5, Blk 11, South Park Add; Lots 23, 24, Blk 7 South Park Add., City of Reedsburg.
·	HULBURT, EST. By Tr	ustee Arthur	Markee	Hankscraft Company	365069 Ex.Deed	1969 May	9	8:45	AM	•. • •	Lot 284A, Ass. Plat, Blk. 10, South Park Add., City Reedsburg; Lot 22 Blk 7 South Park Add-Reedsburg.
	HULBURT	Bonita F.		Hankscraft Company	365070 Q.C.Deed	1969 May		B:45 /	AM	350   76	Lot 284 A, Ass. Plat, Blk 10 South Park Add-City Rdbg., Lot 22 Blk 7, South Park Add-City Reedsburg.
	HULBURT, Etal	Joan David A. Alice Darlen		Hankscraft Company	_365072` W.Deed	1969 May 1969	9	8:45	am		Lot 284A Ass. Plat, Blk 10 South Park Add-City Rdog.
	HUDSON	John W.	<u> </u>	Anton Bemmerl General Telephone Company	365152 V.Deed 365486	May	15	1:55	PM	350 151 350	Land in the Village of Spring Green - see record
	HYZER	Arthur	Mary	of Wisconsin General Telephone Company		1969 June 1969	5	8:30 A	AM	_350 469 350	Part Swia Swia Sec. 16, Tl2N, RuE;
	HYZER	Doris	Robert	of Wisconsin	305407 Right of Way 365722	11 -	5.	8:30 A	AM	470	Part NW W Sec. 21, Tl2N, RhE;
	HUTCHINSON, Ptff.	Jani.ce		Wesley Hutchinson, Dfdt.	Judgment 365774	June 1969		2:45 F		350	Part SW4 NW4 Sec. 24, Tl2N, R6E;
,	HUEBHE, Estate	John F.		Sophia A. Huebbe	Jdt-Su.Set.	June 1969	24	9:55	AM	679 351	Part W NE Sec. 31, Tl2N, R5E;
	нитснімѕом		Wesley	Janice Hutchinson		1 1	27.	10:55	AM		Pt: SW4 N W4 Sec. 24, T12N R6E.
	HYNNES		Robert K. Lucetta L.		Resignation 366133	July 11969		2:20 F	l li	68 252	Resignation of Registered Agent: See Record.
	HYNNES		Robert K.	The Reedsburg Bank	Mortgage	Mly 1	16	9:00	AM	502	Part SW 4 SW 5 Sec. 20, Tl3N, R6E; Town of Delton.
	HUNTLEY	Doris E.		Ronald C. Mortimer, etux	W.Deed	Aug.	<del> </del>	2:00	РM		Lots 15 & 16 Blk 7, Village of Ironton.
	HUEBING	Bessie Julianne	1	Warren Craker, etux	366803 W.Deed 367402	1969 Sept 1969		.8:00	AM	_352 _115 _352	Lot 18, Blk 14, Clark's Second Add to City-Reedsburg
	HUDZINSKI	Anthony		Wayne W. Wolter, etux	1.Cont.	Oct.	13	.8:30	ΑM	675	W SE SE Sec. 22, Tl3N, R5E;
	HUBER	Helen Ella	Ronald A.	The Reedsburg, Bank General Telephone	367861 Mortgage 368228	Nov. 1969	12	1:50 F	PM	254 135 353	Part NW NE Sec. 16, T12N, RhE; City Reedsburg.
	HUMMEL	Frank		Company of Wisconsin	Esmt. 368242			8:30	AM		Assessors Lot 69 Village of Lime Ridge.  Land in Sections 35-9-4; 26-9-4; 35-9-4;
	HUNT, Etal		Marie T. Lins	Eva M. Schwartz Lins	Q.C.Deed 368780	Dec. 1970		2:05 F	PM		See Record.
	HUEBING, Estate By A	dm., Augusta		Robert A. Norwalk, etux	Adm. Deed 368859			8:30	AM	354— 431 354—	Lot 2 Blk 7, Mott's first Add to City of Reedsburg.
	HYER, Estate By Exect	s. Ella E.		Curtis P. Jahn, etux	Execs.Deed		17.	2:15 F	PM	491 -355	Lot 23 & N 38.8 ft.Lot 24 Hyer's Add toCity-Baraboo.
	HUBER, Estate		1	John <sup>H</sup> uber	Cert.of Ter 369246	m Mar 1970	1 1	11:40A	1	21 355	Lot 5, Blk 2 Litchfield, City of Baraboo.
	HUEBBE, Etal	Juliann		Alfred Boyles, etux	Q.C. Deed _369455	1970	1 1	1:30	- 11	355	Signiz SW4 Sec. 17, Tl2N, R5E with exceptions
	HUDZINSKI	Anthony P.		Albert Hudzinski	W.Deed 369588	Apr. 1970	1 1	8:30 A	H	355	Pt: NW-SW- Sec. 22, T13" R5E
		Fredalena			Cert.Term.	Apr.	14	2:10	PM	1,65	Pt: Lot 7 Pt: Lot 8 Blk 36 Baraboo, formerly Adams.
The second of th	HULTGREN HULBERG		ii	Orrin H. Potter, etux	W.Deed 369775	Apr. 1970	21	8:50 A	AM	520 355	S 57! Lot 4, Block 18, City Baraboo, for Adams.
	HULBERG	Ardo M.	Mildred L.	Jerry R. Clark, etux	369936	1970	1 1		Ï	616 356	Wanwa; NWSW Sec. 27; Elne Sec. 28 All Tlln Rie; Undivided 1/8 int: now Baraboo
and the second s	HUFF	Donna		Mrs. Esther Newman General Telephone Company	Q.C.Deed 370222	May 1970	1.	2:50		80 356	Lots 3,4, & 5Blk 2 Brier & Maxwell's Add Mancheste
	HUGHES HUDZINSKI	Frances Alice Frank	William J.	of "isconsin Roger C. Hudzinski, etux	Easement 370474	1970		8:30 8:55		356	Sta SW1 NW1 Sec. 18, TllN R3E Town of Washington.  Pt. NW1 Swt Sec. 20 Tl3N R6E.
		, ,		Saint Paul's English	W. Deed 370893 h W. Deed	June 1970 July				357	Pt: NW SW Sec. 20, Tl3N, R6E.
	HYER	Albert W.		Evangelical Lutheran Churd	370972	July 1970		10:15	1	357	Pt: SE <sup>1</sup> 4 NW <sup>1</sup> 4 Sec. 36, T12N, R6E, City of Baraboo Mott's First Add, City of Reeds
	·	Bonita F.		Richard A. Gant, etux .	371034	July 1970	1 1	8:30		35.7	E 2 rods of W 4 rods of S 8 rods Lot 3 Blk 13/
	HULTERSTRUM	Harold D.		Monroe C. Hein Etux		July 1970		11:30	Ï	357	Pt: SE'4 NW4 Sec. 35-12-6.  Lots 1, 2, 3, Pt: lot 4; Lots 9, 10,; Lot 20 & 21;
	HYER, Estate	Ella E.	-1-1:		W-CP-FJdgmt 371082	1970				357	All Hyers Add. City of Baraboo, etc.  NEW NEW, Pt:SEW NEW, NEW, NWW, NEW all Sec.22,
· · · · · · · · · · · · · · · · · · ·		Mrs. Elmer (d Coyita	oletta)	Frederick Lins	Q.C.Deed 371257	July 1970	21			401 35 <b>7</b>	T9N R3E. Pt: NW4 NW4 Sec.23, T9N R3E.
	HUDZINSKI Trustee			Carol Rohde  Eugene M. Johnston, etux	Land Cont. 371625	Aug. 1970 Aug.	ц 26		.	534 358 1 156	W 22 rods SW NW Sec. 22, T13N R5E.  Lot 21, Hyer's Addition to the City of Baraboo
	HYER, Estate, by /	Ella E.  John			371837	1970 Sept.		i i i	Ï	358	Sauk County, Wisconsin
	HUBER HUTCHENS, Etal		Patricia	Gerald Wheeler, etal	371843	1970	i i	8:30	ij	358	Power of Attorney - See Record  Lot 11, Blk 6, Dwinnell's Add to City of Reedsburg.
			OI TOTA	Ronald C. Mortimer, etux	W.Deed . 371879	1970		8:30 8:30	1	257	
	HUNTLEY HUDZINSKI	Doris E. Juliana, Coy: Anthony, Albe			Satn. 371966	1970		1 1	ĺ	358	Volume 253 of Mortgages on page 50.  Pt: SW4 NW4 Sec. 22, T13N R5E, etc.
	HUDZINSKI HUTCHENS	Anthony, Albe	ert     Patricia	Herb Damron, etal Garvin Hinz, etux	W.Deed 371970	1970		8:30 A 8:45 A		_257	Pt: SW4 NW4 Sec. 22, T13N R5E, etc. Es SW4 NW8 & Pt: W5 SW4 NW4, Sec. 3, T12N R3E.
		Ida V. Jonald Paul	- 12 OI TCTA	Farmers & Citizens Bank	Mortgage 372012 Mortgage	Sept. 1970 Sept.		8:45_A    1:05_P		486 - 257 - 508	Es Swa Nws & Pt: Ws Swa Nwa, Sec. 3, T12N K3E.  NEa Swa Swa SEa; SEa SEa; Nwa SEa & Swa NEa 28-10-4.
	HUBER, By Attorney-i			Caroline M. Nolden	Mortgage 372037 W. Deed	1970		2 2:30		358	NEW SWA; SWA SEA; SEA; NWA SEA & SWA NEW 28-10-4.  Lot 5, Block 2, Litchfield now City of Baraboo, Wis.
•	HYNNES		Lucetta L. Robert K.	The Reedsburg Bank	372054	1970		8:30 A		_257	Pt: Wa SW4 Sec. 20, T13N R6E
	HUEBBE	Iva E.E.		Clarence E. Schulte, etw	372210	1970	1 1	1 1		_358	Lot 8, Block 2, Mackey's Second Addition
2			1	etu.	eeu			الماردي	1_{ 		to the City of Reedsburg.

DOCATE NAME BY REFERENCE TO KEYTABLE IN FRONT OF THIS SECTION

12-B GRANTOR DATE OF RECEPTION NO. OF INSTRUMENT BOOK DESCRIPTION OF LANDS GRANTEE KIND OF INSTRUMENT GIVEN NAMES A TO K GIVEN NAMES HOUR 2. PAGE 372248 1970 Lots 1 and 2 Block 5, Original Plat, Village of 5 638 258 HUBER, Estate by Exec. Bank of Prairie du Sac Exec. DeedOct. 2:00 PM. Anna Prairie du Sac. Shirley J. 372535 1970 State Bank of Wonewoc Richard E. 143 359 Pt:E's NW4 Sec. 6, Th3N R3E.
Lot 11, Block 1, City of Reedsburg, Also HUEREL 3:30 PM Mortgage Oct. 27. 1970 372951 Divorce Judgment HYAMES, Ptff. LaVerne G. Hyames, Dfdt. land in Minnesota .Betty J. 460 27 1:15 Nov. PM Alice B. General TelephoneCompany 372996 1970 359 Pt: SE' SW & SW SE' Sec. 20, T13N R6E Town Delton of Wisconsin 8:30 AM HUDZINSKI Frank W. Easement Dec. 482 .373002 1970 359 Harold J. Arlene Miller Fortner HUMBERT Mary A. Dec 1189 and Cont Pt: Lot 5 Pt: Lot 4, Blk 14 Orig Flat Vil.Loganvi 373467 Land Contra 360 95 1971 HUTCHINSON Aaron J. Acheson, etux 8 Janice 9:40 Al Pt: SW4 NW4 Sec. 24, Tl2N, R6E.
Undivided 1/2 int. in: Pt: E1/2 SE1/4 NW4 Sec. 36, Tl2N. ctJan. 373582 Order Amer Inv.&F.Jdgmt 1971 360 R6E, City of Baraboo. ½ Int. in Vendor's Int. Land Cont. etc. Duane Hyer, Co-Trustees/ 188 HYER, Estate 🔙 c. Ella E. Jan. 19 1:15 Mary L. . 373689. Lot 5 Blk "D" Carlyn Sub. Vil. Prairie du Sac (Bein 1971 360 William "ichand John L. Horak, etux W.Deed\_ .27 1:50 PM replat of Blk 6 Jacob's Sub. in NW4 SE4-Sec.1-9-6) .258 Jan. Mary L. 373694 \_\_ 1971 259 S 66% ft Lots 1,2,3,Blk 2, Jacob's Sub & replat-Vi William Richard Effie B. Bachhuber 27 1:50PM 282 Mortgage Jan. Pr.du-Sac, also N 9 ft vacated alley adjoining said Lucetta L. General Telephone Company \_360 .\_374237. 1971 Robert K. of Wisconsin Pt: SW1 SW1 Sec. 20. Tl3N R6E Town of Deltor HYNNES 19 3:15 PM 667 Mar. <u>Easement</u> Coyita . 374348.. 1971 *-*360 Anthony P. Hudzinski, etux Albert HUDZINSKI 30 8:30 AM 742 NW4 SW Sec. 22, Tl3N R5E except E 8 rods Q.C.Deed Mar. Juliann 1971 \_361 .374349 Albert Hudzinski SWANWA Sec. 22, T13N R5E except E 8 rods. HUDZINSKI Anthony P. .W.Deed 30 8:30 AM Mar. Undivided & int in & to: Lot 44 First Add to Hyer! \_374626. 1971 HYER, Estate By Trustees, Ella E. Amwood Homes, Inc. ustee'sDeed Apr 19 12:35 PM Add, City of Baraboo Undivided int in a to: Lot 43 First Add to Hyer! 374627\_\_ 1971 rustee'sDeedApr. | 19 | 2:35 PM HYER, Estate By Trustees, Ella E. Amwood Homes, Inc. Add, City of Baraboo Undivided 1/2 int in & to: Lot 44, First Add to Hyer s 374628 1971 .361. Albert W 119 Add. City of Baraboo HYER W.Deed Apr. Amwood Homes, Inc Undivided 🕏 int in 🤌 to: Lot 43, First Add toHyer! 374629 1971 Add, City of Baraboo Albert W. Apr. 19 Amwood Homes, Inc. W.Deed 2:35 PM 213 375153 1971 361 18 Lot 10, Block 9, Original Plat City of Baraboo. 3:25 PM 627 HUHNSTOCK, Estate Robert J. Victoria Holt, etal Order May 375219 Assignment of Purchaser of Land Contract Interest 1971 361 1:25 PM 685 Lena C. Ramsey (Hudspeth) 24 HUDSPETH Fred W.  ${\tt Assign.L.C.}$ May Vol. 333 of Deeds on page 523. 375649-261 1971 HUDZINSKI Judy Roger Ray Kozlowski, etux Mortgage Pt: Nw4 Sw4 Sec.20, T13N R6E Pt: Nw4 Sw4 20-13-6.
Pt: Nw4 Sw4 Sec. 20, T13N R6E. Pt: Nw4 Sw4 20-13-6
Pt: Nw4 Sw4 Sec. 20, T13N R6E June 16 8:30 AM 288 State of Wisconsin, Depart-.. 375650... 1971 261 Mortgage Pt: Nwa SwaSec. 20, T13N R6E Undivided one-half int. in & to: Lot 45, First Roger 291 362 HUDZINSKI Judy ment of Veterans Affairs June 375675. 1971 319 Addition to Hyer's Addition City of Baraboo. June 18 HYER Albert W. 8:30 AM Amwood Homes, Inc. W.Deed 375676 1971 . 362 Individed one-half int. in & to: Lot 45, First HYER, Estate by Trustees Ella E. rustees Deed June 18 8:30 AM 320 Amwood Homes, Inc. Addition to Hyer's Addition City of Baraboo. 261 375795 1971 Emily M. Mortgage 25 8:30 AM 397 Richard D. The Reedsburg Bank HUBATCH June Lot 3, Lake Virginia Subdivision Town of Excelsior 1971 375805 Juliann W. Deed Pt: NW4 SW14 Sec. 22, T13N, R5E June 25 1:15 PM 425 HUDZI NSKI Anthony Marvin W. Manweiler, etux Ida V. 375989 1971 261 Mortgage 6 55<u>3</u> Donald Paul Farmers & Citizens Bank 10:55 HUMMEL July NE SWA: SWASEA; SEASEA; NWASEA; & SWANEA Sec. 28, TION, RIE. 1971 Aug 376570 Lot 3, Block 2, Wilke's Addition to the ity of Mortgage 2 11:45 AM HYNEK Ruth Harold D. Mortgage Associates, Ind. Reedsburg, in the City of Reedsburg. Lot 77 Staghorn Addition of Branigar's Dutch 263 Branigar Lake Properties 377226 1971 Mary Z. · 71 364 276 Hollow Lake Sub. Walter G. Reita Mortgage 377470 HUNTER of Wisconsin, Inc. 7 9:40 AM Sept 1971 Sep t. 20 8:00 Q.C.Deed HYSLOP Robert J. John S. Weisz, etal Pt: NEW 18 28-13-3. Pt: NW 18 27-13-3. Lot 142 Black Forest Addition of Branigar's Dutch Branigar Lake Properties 377677 1971 263 Gertrude A. Hollow Lake Sub. HUNT Charles E. of Wisconsin. Inc. Mortgage 377818 Sept. 29 10:25 AM 414 An undivided one- half interest in and to: Lot 1 364 1971 Amwood Homes. Inc. Albert W. W. Deed Oct. First Addition to Hyer's Addition City of Baragoo 377819 1971 An undivided one-half interest in andto: Lot 17, Trustees Amwood Homes, Inc. Trustee's Deed Oct. First Addition to Hyer's Addition City of Baraboo HYER. Estate. by/. 378097 Mildred Pt: N 3/4 SE SE Sec. 19, TI2N R3E HUNTLEY Township of Ironton 8:30 AM 105 Q.C.Deed | Oct. |21 1971 365 378332 TNUH Charles Agnes Ziltner Q.C.Deed Nov. 2 9:30 AM 314 Pt: SE4 SW4 Sec. 15, TllN R6E. Leona M. Branigar Lake Properties 378453 ... 1971 264 HUPER 8 8:30 AM Lot 150 Black Forest Add Branigar's Dutch Hollow Lake Sub. Undivided 1/3 int. in & to Lots 3 & 20 Blk. 3 Undivided Robert H. of Wisconsin, Inc. Mortgage 378862 204 1971 366 1/6 int in & to Iot3 Blk. 2 & Lots 6 & 23 Blk. 8 Roch Mirron
Park. Carol E. <u>69</u> HULTERSTRUM Chester E. Bible W. Deed Dec. .:10 PM 379182 1971 265 HUNT Charles Agnes Ziltener Dec. 22 9:50 AM 66 Pt: SE SW Sec. 15, TllN R6E. Mortgage . 379468 265 1972 Lot 3 Certified Survey No. 61, being Pt: NW4 NW4 HUBBARD Michael D. iana Mortgage Associates, Inc. Jan. 14 1:00 PM Mortgage Sec. 11, T12N R4E City of Reedsburg. 379765 1972 265 HUDZINSKI Judy Ann Robert James 3:45 PM Pt: NW45W4 Sec. 22, Tl3N, R5E. Wisconsin Finance Corpora tion Mtg. Feb. 493 379981 1972 367 An undivided one-half int. in: Lot 18, First HYER, Estate by Trustees Ella E. Trustees Deed Feb 25 Amwood Homes, Inc. 8:30 AM Addition to Hyer's Add. City of Baraboo. 247 An undivided one-half int. in: Lot 18, First 379982 1972 W. Deed Albert W. Amwood Homes, Inc. Feb. 25 8:30 AM Addition to Hyer's Add. City of Paraboo. An undivided one-half int. in: Lot 16, First Addition, City of Baraboo.to Hyer's Add. An undivided one-half int. in: Lot 16 First 379983 1972 367 HYER, Estate by Trustees Ella E. Amwood Homes, Inc. rustees Deed Feb. 25 8:30 AM 379984 --1972 Feb. 25 1972 Addition to Hyer's Add. City of Baraboo. Albert W. W. Deed 8:30 AM Amwood Homes, Inc. 380007 Pt: No NE Sec. 10, Tl2N, RLE; Mortgage HUFF 28 1:10 PM Howard Marion The Reedsburg, Bank Feb. 700 Pt: Assessor's Lot 17, City of Reedsburg. 367 712 Alice B. 380489 1972 Pt: SW4SE4 Sec. 20, Tl3N, R6E. Richard F. Hudzinski, etux General Telephone Company 9:25 HUDZINSKI W. Deed 6. Frank W. Apr. 368. 380538 1972 HUDZINSKI of Wisconsin Anthony Pt: NW4 SW4 Sec. 28, T13N R5E Town of Dellona יו Easement Shirley A. 380716. Pt:SWA SEA Sec.20, Tl3N R6E. 1972 266 HUDZÍNSKI Mortgage 381122 .50L 368 Richard F. The Bank of Wisconsin Dells Apr 1972 20 8:30 AM SELSWASec.20, TI3N R6E by Trustee HULBURT, Trust Estate Arthur Markee Order for Sale Richard J. Capan, etux xxxx Lot 4 Blk. 13, Mott's First Add. City Reedsburg. 443 May 9 1:05 PM

	FAULTLESS-RECORD-INDEX-	RANTOR				DATE	OF RI	ECEPTION	,		N. G. WILLER CO., MILWAUKEE - Y-88757
	SURNAME	GIVEN NAMES A TO K	GIVEN NAMES L TO Z	GRANTEE	1. NO. OF INSTRUMENT 2. KIND OF INSTRUMENT	MONTH	DAY	HOUR	PART OF DAY	1. BOOK 2. PAGE	DESCRIPTION OF LANDS
	HYZER	,	Patricia W. Rosemarie A.	The Reedsburg Bank	381195 Mortgage 381295	1972 May 1972	וו	11:50	AM	_267 132 _267	Pt: Lot 1, Block 12, Mott's First Addition/ Baraboo
· · · · · · · · · · · · · · · · · · ·	HUGHES		Michael P. Jr	. The Baraboo National Bank			16	9:10	AM	219	N'z Lots 1 & 2 Blk 2 English's Second Add City of/
	HUBER, Estate by Per	Rep (Exec)Jo	hn	Lawrence J. Huber, etux	Satn. 381318_	May 1972	16	9:50	AM		Volume 228 of Mortgages on page 307 (Arthur C. Betzhold)
	HUNT	Charles Anna M.	- ' - "	Boyd J. Potter	Assign.L.C. 281349		16	2:20	PM	558 267	Volume 361 of Deeds on page 590
	HUEMMER .	Frank R.	· · · · · ·	Bank of Spring Green	Mortgage 381443		18	8:30	AM		Lot 11 Pleasant Acres Add to Village of Spring Green E 20 ft Lot 8; Lots 9 & 10 S of Angle St, all Blk
	HULTGREN .	Alan D. Sr. Bonita F.	_Rose Irene	Gladwyn H. Daines, etux	W.Deed 381483	May 1972	23	1:45	PM		3 Moore & Drown's Add to City of Baraboo
	HULBURT	David A.	Mary E.	Richard J. Capan, etux	W. Dee d 381537	May 1972	25	10:30	MA (		Lot 4, Blk. 13, Mott's First Add. City of Reedsburg.
Salestine description and residence space contrade. In the last complete, we will see the contrade of		Alice B.		Roland K. Gibeaut, etux	W.Deed 381952	May	26	_1:45	PM	705 369	Assessor's Lot 132 Assessor's Plat City of Reedsburg parcel of land for highway purposes
	In designation of the control of the	FrankW.		Town of Delton  Branigar Lake	W.Deed 381981		.14	11:40	AM		Pt: SE% SW% Sec.20, T13N R6E Town of Delton Lot 179 Black Forest Addition of Branigar's Dutch
	HULL	Beverly A.	Robert C. Shirley J.	Properties of Wisconsin, I	nc. Mortgage 382351 Mortgage		15	11:30		749 268	Hollow Lake Sub.
CANADA CARACTER CONTRACTOR OF STREET	HUEBEL	Anthony	Richard E. Albert	State Bank of Cazenovia	Mortgage 382554	1972	3	8:30		318 <b>268</b>	
	HUDZINSKI	Juliana	Coyita	Herb Damron	Satn. 382621	July 1972	12_	8 <b>:</b> 30. A	M		Volume 257 of Mortgages on page 483.  Lot 60 Unrecorded Plat of Highland ParkAdd City of
	and the second control of the second control	Juliann C.	Mary	The Reedsburg Bank	Mortgage	July		11:00		520	Reedsburg being Pt: NW4 NW4 Sec.11, T12N RLE.
, and a second company of the second company of the second control	HUDZINSKI	Anthony P.		LeRoy I. Hume, etux	382649 L.Contract 382814	1972		8:30		370	Pt: NE SW Sec. 22, T13N, R5E.
	HUBATCH	Emily M. Donna Lou	Richard D.	William S. Whitney, etux Baraboo Federal Savings	W. Deed 382834	July 1972	24	10:55	AM	78 268	Lot 3, Lake Virginia Sub. Town Excelsior.
	HUINKER	Donald L.	age thereto a state occupy to the same out of the	and Loan Association	Mortgage				- 11.	683 370_	Pt: SE NW Sec. 35, Tl2N, R6E, City of Baraboo.
	HURST	Juliann C.	Rita I.	Ronald C. Hurst	Q.C.Deed 383079 LandContra	Aug.	3	8:30	AM		Lot 38 of Camp Lake.
and the second s	HUDZINSKI	Anthony P.		Edwin R. Brock, etux	LandContra 383076 Q.C. Deed	f		8:30 8:30		370	Pt: NE Sw Sec. 22, Tl3N, R5E.
	HULBERG .	Ardo M. Doris M.	- Mildred L.	Earl Roberts, etux Branigar Lake Properties	Q.C. Deed 383179	1972		i		269	Pt: Lot 1, Blk. 3, Titus' Add. City Reedsburg, etc. Sub.
		Arthur N.	1	of Wisconsin, Inc.	Mortgage 383249	Aug. 1972	9	11:50	AM		Lot 13 Dutch Hollow Add. Branigar's Dutch Hollow Takes 66's ft Lots 1,2,3:Blk 2 Jacob's Sub & replat Vil
	HUDSON,	by Trustee		d Mary L. Hudson	W.Deed 383295	Aug. 1972		3:15		354 370	Prairie du Sac Pt: vacatédnAlley on South.
	HULBURT, Trust Estate			Ervin R.Cole, etux	Order for Sa 383337	leAug 1972	İ		-	370	Lots 20 & 21 Blk 7 South Park Add City of Reedsburg
	HUTCHINSON		Wesley	Aaron J. Acheson, etux	W.Deed	Aug 1972		11:05	<b>I</b> I.	269	Pt: Swa Nwa, Sec. 24, Tl2N R6E
	HULL	Kenneth C. Juliann C.	Leona H.	John F. Filip, etux	Satn. 384003	1972		11:50		371	Volume 240 of Mortgages on page 550
	HUDZINSKI	Anthony P. Juliann C.		Gary Leith Eppers, etux	LandContrac 38400B	1972	1	i	1.	371	WIO rods of E 40 rods of NE SW4 Sec. 22, T13N, R5E.
	HUDZINSKI	Anthony P. Arthur Marke		Warren Sheehan, etux	LandContrac 384178 W. Deed	1		1	- 11	371 243	W 10 rods of E 30 rods of NE SW4 Sec. 22, T13N, R5E Lots 20 and 21 Block 7, South Park Addition
	HÜLBURT,Trust by Trus HUEBEL	tee, Etal	Shirley J.		384403	1972		1	.	371	to City of Reedsburg.
The second section of the second seco	HUITZINGH	Georgia A. Kruno	Richard E.	Phillip E. Aucher, etux	Land Cont.	1972		· '	- 1	271	Pt:E NE Sec.6, T13N R3E  Lot 724 Green Knoll Add Branigar's Dutch Hollow  Lake Sub.
	HUCAL, Estate	wr mio	Petro	of Wisconsin, Inc.  Maria Hucal	Mortgage 384835 Cert. Term.			10:15 1:20		371_	Pt: MilaNEL & NELNWA Sec. 16, Tl3N, R6E.
		Juliann C.	10010		384937	1972 Oct.		8:30		371_	W 19 acres NE SW4 Sec. 22, T13N R5E.
	HUNTINGTON	Anthony P. Darrel D.	Roberta	Farmers & Merchants Bank	Land Cont. 385468 Mortgage	1972 Nov.	1	9:40	- 11	271	Lot 2 Williams Estates a subdivision located in SELW Sec. 12, T12N, RLE, Town Reedsburg.
	HUBATCH	Kenneth J.	Mary Kay	The Baraboo National Bank	385549 Mortgage	1972		9:25	Ñ	271	Lots 9 & 10, Blk. 8, Village of West Baraboo.
• /:	by	Personal Repr Konrad B.	esentative	Robert C. Hirschinger, etux	385585	1972		i	ij	372	37 ft N end Lot 7; 37 ft off N end W Lot 8 Blk 36, Baraboo, formerly Adams.
in Maria de las la la lapació puede a participada participada participada de la conferencia del la conferencia del la conferencia de la conferencia del la conferencia de la conferencia del la conferencia del la conferencia del la conferencia del la conferencia del la conferencia del la conferencia del la conferencia del la conferencia del la conferencia del la conferenc	HUNT	Alice D.	Virgil C.	Milton Scoutaris, etux	385889 W. Deed	1972 Dec.		10:1	l li	372	Lot 1, Lehman's Add. City Baraboo, w/except.
	HUNTINGTON	Darrel D.	Roberta	State of Wisconsin, Dept. of Veterans Affairs	386591	1973 Jan•				273	Lot 2, Williams Estates, a subdivision in SEANWA, Sec. 12, T12N, RuE, Town of Reedsburg.
	HUDZINSKI	Judy Ann	Robert James		386645	1973	ŀ	2:15	Ì	273	Pt: NW Sec. 22, Tl3N, R5E
	HYER	Albert W.		J. A. Verthein Construction Co., Inc.	386848	1973		8:30	I	373	Undivided one-half interest in andto: Lots 19,20, 21,22, 23, 24, First Add. to Hyer's Add. City Baraboo
	HYER, Estate by Trus			J. A. Verthein Construction		1973	ļ	_	.	373.	Undivided int. in and to: Lots 19,20,21,22,23,24, First Add. to Hyer's Add. City Baraboo.
	HYER, Etal	Albert W.	· · ·	J. A. Verthein Construction Co., Inc.	386850 L.Contract	1973		1		373	Lots 25, 26, 27, First Addition to Hyer's Addition to the City of Baraboo.
	HYER, TRUST BY Truste	Ella E.	15	J. A. Verthein Construction Co., Inc.	386850 L.Contract	1973	1			373	Lots 25, 26, 27, First Addition to Hyer's Addition to the City of Baraboo.
	HYER, Etal	Albert W.		J. A. Verthein	386851 L.Contract	1973 Jan.		8:30		373 542	Lots 28, 29, 30, First Addition to Hyer's Addition to the City of Baraboo.
	HYER, Trust by Truste	Ella E.		J. A. Verthein	386851_ L.Contract_	1973 Jan.			.   .	373 542	Lots 28, 29, 30, First Addition to Hyer's Addition to the City of Baraboo.
	HYER, Etal	Albert W.		J. A. Verthein Construction Co., Inc.	386852_ L.Gontract	1973 Jan.			.	373_	Lots_31, 32, 33, 34, 35, 36, First Add. to Hyer's Add. to the City of Baraboo.
	HYER, Trust by Truste	Ella E.	·	J. A. Verthein Contruction Co., Inc.	386852_ L. Contract	1973 Jan	- 1		.	373 544	Lots 31, 32, 33, 34, 35, 36, First Add. to Hyer's Add. to the City of Baraboo.
	HYER, Etal	Albert W.		J. A. Verthein Construction Co., Inc.	386853 L.Contract	1973 Jan.		1	- ∦.	_373 546	37, 38, 39, 40, 41, 42, First Addition to Hyer's Addition to the City of Baraboo.
	HYER, Trust by Truste	Ella E. es, etal	.	J. A. Verthein Construction Co., Inc.	386853 L.Contract	1973		i	∥.	373	37, 38, 39, 40, 41, 42, First Addition to Hyer's Addition to the City of Baraboo.
	·							<i>'</i>		r	

	- FAULTLESS - RECORD - INDEX									H. C. MILLER CO. MILWAUKEE - V-BB757
	G F	RANTOR			I. NO. OF INSTRUMENT	DATE OF	RECEPTION	N	1. BOOK	DESCRIPTION OF LANDS
	SURNAME	GIVEN NAMES A TO K	GIVEN NAMES L TO Z	GRANTEE	2. KIND OF INSTRUMENT	MONTH DAY	HOUR	PART OF DAY	2. PAGE	DESCRIPTION OF LANDS
· 11		Geraldine L.		· .	386939	1973	<del> </del>		373	Lots 1 to 16, Block 13, Turner and Grubb's
	HUISMAN	Edmond A.		William Yngsdal	W. Deed	Feb. 1	10:05	AM		Addition Village of Sauk City.
F	HYZER		Patricia W.	The Reedsburg Bank	387529	1973	10:10	A M	273 683	Pt. lot 1, Block 12, Mott's 1st Add. City of Reedsburg.
		, ,,,			Mortgage X%%%%%	Mar. 8	10:10		203 203	lot 100 1, block 12, Mott-S 18t Add, City of Reedsburg.
	HXXER*X		WHEN THEN	X+X+Th&+ReXd&bX*&+BankX+X+X			X8X3X	X3•EX	*X68*X*	X×X48474 <del>ye</del> x584x88xx88a8a8a8axx88xxx
	HULBURT	Bonita F.		Gertrude E. Holtz	387836 W. Deed	1973 Mar. 28	8.30	ΔМ	374 579	t: Lot 5, Blk. 13, Mott's First Add. City Reedsburg.
<b>├</b>	, .		٠.		388138 Trustees Dee	1973	0.50		375	
	HYER, Etal	Albert W.				1	3 4:00	PM		ots 9 & 10, Hyer's Add. City Baraboo.
E	YER, Trust, by Trus	tee's Ella E		Donald W. Rogers, etux	388138_ Trustee'sDee	d Apr. 1	4:00	PM	375	Lots 9 & 10, Hyer's Add. City Baraboo.
	-			Ronald E. Nelson, etux	388327_ W. Deed	1973 Apr. 25	8.30	hw	375	Lot 2 Williams Estates located in SE4 NW4
-	HUNTINGTON	Darrel D.	Roberta	Ronald B. Merson, etux	• • •	1 973	<b>!</b>	1	137 375	Sec. 12, T12N, R4E, Town of Reedsburg. Pt: SW4 Sec. 11, T12N, R4E being Lot 223 Assessor's
	hutchens	Alma H.	Ronald J.	George F. Laukant, etux	388360 W. Deed	Apr. 26	10:05	. AM		Plat City Reedsburg.
	HYNEK	Harold		Ruth Hynek	388368 Q.C.Deed	1973 Apr. 26	70:30	AM	375	Lot 3, Block 2, Wilke's Add. to City of Reedsburg
		, , , , , , , , , , , , , , , , , , , ,			388 995	1973		1	375	Lot 1, Block 11, Mott's First Addition to the
$\dashv$	HULBURT	Bonita F.		Harold H. Gunderson, et		May 25				City of Reedsburg.
	HUEBBE		. Sophia A.	Daniel Jon LaBansky	389144 W. Deed	1973 June 4	10:10	AM	668	Pt: W-NE Sec. 31, Tl2N, R5E.
Γij					389257_ Q.C. De ed	1973 June 8	0.00		_376_	<u></u> ∥∙
├	HYSLOP		Volney B.	John S. Weisz, etal	Q.C. De ed 389286_		8:30	AM	_376_	Pt: NE NE Sec. 28-13-3. Pt: WW 27-13-3
	HUBBARD, etal		Marie Schultz	Erhardt H. Schultz, etux	Q.C.Deed	June 11	8:30	AM	24_	Pt. NW SW Sec. 27, T13N, R6E.
	HUTCHISON	Barbara	Leland	Farmers & Citizens Bank	Cons .Mtg389461	1973 June 18	1.70	РМ	275	Lot 1, pt.lot 2, Blk. 14, Orig. Plat, Vill. Prairie du Sac.
					389666_ Ord.Sum.Set					Stat 7 and State Lot 6 Block 1, Warren's
_#	HYATT, Estate	Glenn J. Julianne		Reka M. Hyatt		11		PM		Second Sub. City Baraboo.
	HUDZINSKI	Anthony		Wayne W. Wolter, etux	390207_ W. Deed	1973 July 26	8:30	AM	376 727	$W_{2}^{1}SE_{4}^{1}$ Sec. 22, Tl3N, R5E.
		, Antonony		7	390317	1973			377	C. T. A. P. T. A. A. A. A. A. A. A. A. A. A. A. A. A.
.	HYNEK	Juliann C.	Ruth	Robert F. Leopold, etux	W. Deed 390699	Aug   1	8:30	AM	. 64 377	Lot 3, Block 2, Wilke's Add. to City of Reedsburg.
	HUDZINSKI	Anthony P.		Dean Frank Rohde, etux	L.Contr.	Aug. 20	8:30	АМ		Pt: SE <sup>1</sup> <sub>4</sub> SW <sup>1</sup> <sub>4</sub> Sec. 22, Tl3N, R5E, etc.
	HUELSMAN	Barbara Rae	Resmond M.	Farmers & Merchants Bank	390758	1973 Aug. 21	פינט	AM	277 185	Pt. Swasela, 9-12-4, a/k/a N2, Asses.Lot 256, City Reedsburg.
	UOFTOLWN	Darbara Mae	naymona m	Tarmor b & nor onar ob sens	Mortgage 390952	1973			277	
1		Howard	Marian	The Reedsburg Bank	Mortgage	Aug. 29	10:00	MA	352	Lot 1, William's Ests. SEAWN, 12-12-4, Town of Reedsburg.
		Bernice C. James A.	,	Farmers & Merchants Bank	391007 Mortgage	1973 Aug. 1973	2:00	PM	383 378	Pt. ShNE45W4, 19-12-4 & Pt. SE45W4, 19-12-4, Town of Reedsburg.
	•	Juliann C.		Educin B. Brook other	391494 W. Deed	1973 Sept. 2	8:30	AM	378 130	Pt: $NE_{\mu}^{1}SW_{\mu}^{1}$ Sec. 22, T13N, R5E.
-	HUDZINSKI	Anthony P.		Edwin R. Brock, etux						10. MB4BW# Bec. 22, 113M, N/B.
	HURLEY	Francis R.	Thelma	Thelma Hurley	391555 Q.C. Deed	Sept. 26	8:30	AM		Land in the City of Reedsburg - See Record
	IYER, Est. by Trustee	s Ella E.		St. Paul's English Evangel Lutheran Church Baraboo I	rustee's Dec	1973 d Oct. 2	9:30	AM	378 241	Undivided 1 int: Pt: SE WW Sec. 36, Tl2N, R6E, City Baraboo.
	iren, Est. by irusted	Ella	<u> </u>		391940	1973			378	
	HUMMEL.	Frank	Mary J.	Willard R. McDonough	<del></del>	Oct. 17	9:15	AM	458 378	Assessor's Lot 69 Vil. of Lime Ridge
	HUEBING			r. Farmers & Merchants Ban	392019 A <b>x</b> sign.L.C	1973 Oct. 23	8:30	AM	505	Assigns Vol. 359 of Deeds on page 151.
				G	392599 W. Deed	1973 Nov. 19	10.00		379 208	
	HULTGREEN	Corl	Nancy J.	George William Taylor		1973	10:00	AII	379	Lot 74 Wren Add. Lake Redstone Sub., etc.
	HUBBARD	Kathryn C.	Roger C., Sr		392730 L.Contract		2:40	PM	303	Lot 14 Indian Trail Parkway Sub., Tn.Delton.  SWUNEU 27-11-3; SEUNEU; NEUSEU 27-11-3 Pt: SWUNWU
	IHIDGGII	Joyce J.		Farmers & Merchants Bank	39358 Mortgage	••	2:45	- PM	279 740	
7	HUEBSCH	James E. Joyce J.	• .	Richland Center United States of America Fermers Home Administratio		1974 Jan. 29	1			SWINE 27-11-3; SEINE: NEISE 27+11-3; and Pt:SWI
-	HUEBSCH	James E.		Formers Home Administratio	n Mortgage 64110	Jan. 29	2:45	₽M, ∥	742	NWith 26-11-3
	HUEBSCH	Joyce J. James E.		Farmers Home Administration	A TALL CAMPAGEMENT	Feb. 26	8:40	MA	r.T.ED	Crops, Livestock, farm prod., etc. $S_{\overline{2}}^{1}NE_{\overline{1}}^{1}$ Sec. 27; $NE_{\overline{1}}^{1}SE_{\overline{1}}^{1}$ ; $SW_{\overline{1}}^{1}NW_{\overline{1}}^{1}$ Sec. 26 & $SE_{\overline{1}}^{1}NW_{\overline{1}}^{1}$ Sec. 26, Tlln, R3E.
	•				393962	1974	, , ,		380	
·	HULBERG	Ardo M.	Mildred L.	Jerry R. Clark, etux	W. Deed 393994	Mar. 1	1:25	MH	602 380	$W_{2}^{1}NW_{4}^{1};NW_{4}^{1}SW_{4}^{1}$ Sec. 27; $E_{2}^{1}NE_{4}^{1}$ Sec. 28, Tlln, R4E. Pt: $SW_{4}^{1}SE_{4}^{1}$ Sec. 9, Tl2N, R4E a/k/a $N_{2}^{1}$ Assessor's
	HUELSMAN	Barbara Rae	Raymond M.	Edmund H. Dargel, etu	W. Deed	Mar. 4	10:30	AM	621	Lot 256 City Reedsburg.
	HYER :	Albert W.		Co.,Inc. J.A.Verthein Construction	394741 W. Deed	1974 Apr. 16	2:42	PM	381 475	an undivided one-half interest in and to: Lots 28
		•	•	J. A. Verthein	394742	1974	1		381	an undivided one-half interest in and to: Lots 28
-	HYER, Est. by Truste	es Ella E	•	Construction Co., Inc. Baraboo Gospel Tabernacle	Trustees D	eed Apr.1	0 2:42	PM	476 381	29, 30 First Add. to Hyer's Add. City Baraboo
	HYER, Estate by Trus	tees Ella E.			Trustee'sDe	d Apr. 2	\$ 3:35	P#	611	Pt: SWHNEL & Pt: SWHNEL Sec. 36, Tl2N, R6E, City Feraboo.
			·	Man Dandalanan Dani	394983	1974	120-1-6		281	Tot 2 Plant 5 Glowite Add to Gate of Decartage
	HUMBERT, Etal		Mary Sylvia	The Reedsburg Bank	Mortgage 395134	Apr. 29 1974	10:40	AM	274 382	Lot 2, Block 5, Clark's Add. to City of Reedsburg
	HUNT		William	Marvin D. Chatten, e	al L.Contr.	May 6	10:00	AM	52	Land in Sec. 33, Town of Woodland, See Record.  Reedsturg.
	HUFF	Howard	Marian	Victor Bates, etux	395138 W. Deed	1974 May 6	10:0	b AM	382 55.	Lots 1 Williams Est. in $SE_{\frac{1}{4}NW_{\frac{1}{4}}}^{\frac{1}{4}}$ Sec. 12, T12N, R4E, Tn.
		•	, ,		395169	1974	1 ' '	l I	281	
	HUTCHENS	Alma H.	Ronald J.	Farmers & Merchants Bank	Mortgage	May 7	10:00	AM	397 382	Pt: Lot 5, Blk 1 Mackey's Add. City Reedsburg.
	HUSKER, Estate		Lydia V.	Leslie N. Husker	Abr 395327 Sum Set.	May 14	9:40	AM	217	Lots 1 & 2 Blk 2 Oak Grove Add. Vil. Prairie du Sac
		Juliann C.		Robert L. Beyer, etux	395446 Land Cont.	1974		1 1	382	Pt. SE4SW4, Sec. 22-13-5, etc.
		Inthony P. Juliann C.			395447	1974			382	
		inthony P.		Bernard L. Ziegler, etux	Land Cont.	May 21	8:30	AM.	318	Pt. SE <sub>4</sub> SW <sub>4</sub> , Sec. 22-13-5, etc.
					777440	1974	0.00	ا ۱۰۰	382	The second secon
		uliann C. Anthony P.		Bernard L. Ziegler, etux	Land Cont.	May LI	0:30 <i> </i>	AM ∥	320	Pt. SEASWA, Sec. 22-13-5, etc.
	HUDZINSKI	inthony P.			Iand Cont.	1974			282	
			Ronald A.	Bernard L. Ziegler, etux Farmers & Merchants Bank	395697 Mortgage 395741	1974 June 3	11:14	AM	282  20	Pt: NWHNEH Sec. 16, Tl2N, R4E, City Reedsburg
	HUDZINSKI	Helen Howard			395697 Mortgage 395741 W. Deed	1974 June 3 1974 June 1	11:14	AM AM	282 20 382 536	Pt: NW <sup>1</sup> / <sub>4</sub> NE <sup>1</sup> / <sub>4</sub> Sec. 16, T12N, R4E, City Reedsburg  Pt: Assessor's Lot 17 City Reedsburg in N <sup>1</sup> / <sub>2</sub> NE <sup>1</sup> / <sub>4</sub> Sec. 10, T12N, R4E.
	HUDZINSKI HUBER	Helen	Ronald A.	Farmers & Merchants Bank	395697 Mortgage 395741 W. Deed 395792	1974 June 3 1974 June 1	11:14	AM AM	282 20 382 536	Pt: NW\(\frac{1}{4}\) Sec. 16, Tl2N, R4E, City Reedsburg  Pt: Assessor's Lot 17 City Reedsburg in N\(\frac{1}{2}\)NE\(\frac{1}{4}\)

130	LOCATE	NAME	BY	REFERENCE	то	KEYTABLE	IN	FRONT	OF	THIS	SECTION.

FAULTLESS RECORD INDEX			<u> </u>						
Gi	RANTOR				DATE OF	F RFC	PTION	1.	
		GIVEN NAMES	GRANTEE	1. NO. OF INSTRUMENT 2. KIND OF INSTRUMENT			PART	1. BOOK 2. PAGE	DESCRIPTION OF LANDS
SURNAME	GIVEN NAMES A TO K	GIVEN NAMES L TO Z			MONTH D	<u></u>	OFDAY		
	Bonita F.			396295	1974		,	383	
HULBERT, Etal	David A.		Merle A. Warn , etux	W. Deed 396295	July 2	2 9:	45 AM	T 1	Lot 19 Blk 7 South Park Add. City Reedsburg
Trustee HULBURT, Trust Est.		arkee	Merle A. Warn, etux	W. Deed		2 9	:45 AM	383 269	Lot 19 Blk 7 South Park Add. City Reedsburg
		<u> </u>		396299	1974			383	
HULBURT	Bonita F.		Shirley M. Manvi	11e W. Deed 396294	July 1974	2 9:	45 AM	271	Pt: Lots 1 & 2 Blk 12 Mott's First Add. City Reed
MULBURT, Etal	Bonita F.		Merle A. Warn, etux	W. Deed	July 2	2 9:	45 AM	_ 268	Lots 16,17,18,Blk 7 South Park Add. City Reedsbur
Trustee.		nlro o	Monlo A Houn of the	396294 W. Deed	1974	1		383	g . 5
HULBURT, Trust Est. b	y Archite Ma	rkee	Merle A. Warn, etux	396427	July 1974	1	1		Lots_16,17,18,_Blk_7_South_Perk_AddCity_Reedsbu
HUDZINSKI	Judy Ann	Robert_Jame	Wisconsin Finance Corpor	ation Mtg.	July 1	10 8:	50 AM	575 282	Pt: $NW_{\mu}^{1}SW_{\mu}^{1}$ Sec. 22, T13N, R5E
HUMBERT, etal		Mary	The Reedsburg Bank	396502 Mortgage	1974 July 15	5 10	MA DO:	633	Lot 2 Blk 5 Clark's Add. City Reedsburg
,	- AND MANY TO ANY THE PROPERTY OF THE PROPERTY			396608	1974		1	383	Lot 8 and S 2/5 of Lot 9 Block 4 Orig. Plat,
HUFFORD, Etal	Erma		Robert H. Hart, etux	W. Deed	July 19 1974	9   9:	50 AM	492 384	Vil. Prairie du Sac
HUFF, Estate	Earnest E.		Esther B. Huff	396982 App1. Trans Jt. Prop. 397178 Q.C.Deed	Aug. 8	8- 9:	03 AM	21	Volume 187 of Deeds on page 313.
IIIIOITEG		Tugindo A	James Hughes	397178	1974	8 10	:30 AM	21. 384	Total C Date 2 Decision Add Office Decision
HUGHES		Lucinda A.	James nugnes	397179	1974		- SO AM	384	Lot 8 Blk. 3 Peck's Add. City Baraboo
HUGHES	James		Jeri W. Shultis, etux	W. Deed	Aug. 20	<u> </u>	:30 A1	142	Lot 8 Blk 3 Peck's Add. City Baraboo
IULBURT	Adelaide G.	Stennett C.	Stennett C. Hulburt, etal	397325 Decl.Trust	1974 Aug. 2	28 3	:45 PM		Declaration of Trust. Lot 14, 15, 16 All-Brite View Sub. Tn. Merrimac
	continues organicals plants distributed contrasts and the contrasts of			397477	1974			384	
HURST	Bermice B.	Robert J.	Edward A. Brunhoefer, etux	W.Deed_	Sep.	9 8:	MA .00	365	Lot 7, Eagle Add. Lake Redstone Sub. etc.
HUBER	Helen	Ronald A.	Farmers & Merchants Bank	397628 Mortgage	1974 Sept.	16 9	:35 AM	- 284 81	Pt: NWLNEL Sec. 16, Tl2N, R4E, City Reedsburg
	Juliann C.			397648	1974			384	
HUDZINSKI	Anthony P.		John Bassick, etux	LandContract		17 8	<u>30 AM</u>	490	Pt: $SE_{ij}^{1}SW_{ij}^{1}$ Sec. 22, T13N, R5E, etc.
HYNNES		Lucetta L Robert K.	The_Reedsburg_Bank	397687 Mortgage	1974 Sept. ]	18 10	):45 AM	284 128	Pt: W <sup>1</sup> / <sub>2</sub> SW <sup>1</sup> <sub>4</sub> Sec. 20, Tl3N, R6E
,	Juliann C.			397767	1974				
HUDZINSKI	Anthony P. Juliann C.		Ronald L. Mueller, etux	Land Contract 397768	t Sept.	24 8	:30  AM	592 384	Pt: $SE_{\frac{1}{4}}^{1}SW_{\frac{1}{4}}^{1}$ Sec. 22, Tl3N, R5E, etc.
HUDZINSKI	Anthony P		George Schultz, etux		t_Sept.	24 8	:30 AM_	594	Pt: SE <sup>1</sup> <sub>4</sub> SW <sup>1</sup> <sub>4</sub> Sec.22, T13N, R5E, etc.
,.	.	• ;		398213	1974	l.	.	385	
HUTCHINSON	Clara A. Ella		Mary Ann F. Parkevich, et	398478	0ct. 2	5   5	:00 PM	246	Assessor's Lot 23 Vil. Plain
HUMMEL	Frank		John B. Larson, etw	Land Conti	. Nov	7 8	:00 AM		Pt: Lot 29 Assessor's Plat Vil. Lime Ridge
HUDZKINSKI	Alice B.		Russell Hudzinski, etux	398866 W. Deed	1974 Dec.	ຊ   າ .	46 PM	386 1	Pt: SE <sup>1</sup> <sub>4</sub> SW <sup>1</sup> <sub>4</sub> Sec. 20, T13N, R6E
•	Ida V.			399616	1975			386	
HUMMEL	Donald Paul		Kenneth M. Heiser, etal	W.Deed 399638	Feb. 3	3_ 10	:40 AM	614	Swanea; neaswa; pt.nwasea; pt.nwaswasea, 28-10-
HUFF	Howard E.	Marian P	The Reedsburg Bank	Mortgage		4 9:	50 AM	27	Pt: $NW_{\mu}^{1}SW_{\mu}^{1}$ & $NE_{\mu}^{1}SW_{\mu}^{1}$ Sec. 35, Tl3N, R4E, Tn. Winfie
		<b>D</b> .1		399779	1975			286	
HUDZINSKI	Judy_Ann	Kopert Jame	s_Wisconsin_Finance_Corp.	Mortgage 399979	Feb. 1	T/  T:	15   PM	147 38 <b>7</b>	Pt: $NW_{4}^{1}SW_{4}^{1}$ Sec. 22, T13N, R5E
HUDZINSKI, Estate	Frank W.		Alice B. Hudzinski	Odr.Sum.Set	Mar.	4 11	:10 AM	145	Pt. SELSWa, Sec. 20-13-6 & pt. SwasEla, Sec. 20-
HUFF	Howard E.	Marian P.	Mary Ellen Derflinger	400042 Mortgage	1975 Mar 10	o   8:	MA OO	286 321	Pt: $NW_{+}^{1}SW_{+}^{1}$ & $NE_{+}^{1}SW_{+}^{1}$ Sec. 35, T13N, R4E, Tn. Winf
THOU I I THE THE PROPERTY AND AS IN MACHINE PROPERTY OF THE PR	Bonita F.			400878	1975	.		388	
HULBURT	David A.	Annual trade for the terms of t	Ralph W. Thompson	W. Deed		2   8:	30 AM		Lot 6 Blk. 7, South Park Add. City Reedsburg
HUEBEL		Richard E.	Richard E. Huebel, etux	401125	1975		:30 AM	388	Pt: $E_{2}^{1}NW_{4}^{1}$ Sec. 6, T13N, R3E.Pt: $E_{2}^{1}SW_{4}^{1}$ Sec. 6-13-3
THE CONTRACTOR INCOME.	. Amy Ruth	I UTCHALO PA	nicusta to nuebet ecax		May 1	19   8		11 <i> 1</i>	
	. Amy Ruth		•	.W. Deed 401290	1975	L9 8	ì	388	, a name to 11 of 1 magning to 12 of 1
HUSSEINI, Etal	. Amy Ruth Barbara H.	Sufian Y.	Clara Penniman, etal	.W. Deed 401290	1975	1	30 AM	388	Pt: $NE_{\mu}^{1}SE_{\mu}^{1}$ Sec. 30, TlON, R3E
HUSSEINI, Etal	,		•	.W. Deed 401290 Esmt. 401622 Mortgage	1975 May 30 1975 June	8:	ì	388 356 287 731	, a name to 11 of 1 magning to 12 of 1
HUDZINSKI	Barbara H.	Sufian Y.  Robert J.	Clara Penniman, etal Thorp Finance Corporation	W. Deed 401290 Esmt. 401622 Mortgage 401839	1975 May 30 1975 June 1975	0 8: 18 8	30 AM :30 AM	388 356 287 731 388	Pt: NE <sup>1</sup> <sub>4</sub> SE <sup>1</sup> <sub>4</sub> Sec. 30, TION, R3E Pt: NW <sup>1</sup> <sub>4</sub> SW <sup>1</sup> <sub>4</sub> Sec. 22, T13N, R5E
,	Barbara H. Judy A.	Sufian Y.	Clara Penniman, etal	W. Deed 401290 Esmt. 401622 Mortgage 401839 W. Deed	1975 May 30 1975 June 1975 July 1	0 8: 18 8	30_AM	388 356 287 731 388 710	Pt: NE <sup>1</sup> <sub>4</sub> SE <sup>1</sup> <sub>4</sub> Sec. 30, TlON, R3E
HUDZINSKI	Judy A.  Juliann C. Anthony P.	Sufian Y.  Robert J.	Clara Penniman, etal Thorp Finance Corporation	W. Deed 401290 Esmt. 401622 Mortgage 401839 W. Deed 401897 Q.C.Deed	1975 May 30 1975 June 1975 July 1 1975 July	0 8: 18 8 3:	30 AM :30 AM	388 356 287 731 388 710 389 18	Pt: NE <sup>1</sup> <sub>4</sub> SE <sup>1</sup> <sub>4</sub> Sec. 30, TION, R3E Pt: NW <sup>1</sup> <sub>4</sub> SW <sup>1</sup> <sub>4</sub> Sec. 22, T13N, R5E
UDZINSKI HULTERSTRUM, Etal	Judy A.  Juliann C. Anthony P. Anna	Sufian Y.  Robert J.	Clara Penniman, etal Thorp Finance Corporation Roy D. Bailey, etux LeRoy I. Hume, etux	W. Deed 401290 Esmt. 401622 Mortgage 401839 W. Deed 401897 Q.C.Deed 401898	1975 May 30 1975 June 1975 July 1 1975 July 1975	3: 7 8	30 AM :30 AM 00 PM :30 AM	388 356 287 731 388 710 389 18 288	Pt: NELSEL Sec. 30, TION, R3E  Pt: NWLSW Sec. 22, TI3N, R5E  Pt: Lots 1 & 2 Blk 11 City Baraboo form Adams.  Pt. NELSW, Sec. 22-13-5.
NUDZINSKI HULTERSTRUM, Etal HUDZINSKI HUME	Judy A.  Juliann C. Anthony P. Anna LeRoy I. Joanne	Sufian Y.  Robert J.	Clara Penniman, etal Thorp Finance Corporation Roy D. Bailey, etux LeRoy I. Hume, etux The Reedsburg Bank	W. Deed 401290 Esmt. 401622 Mortgage 401839 W. Deed 401897 Q.C.Deed 401898 Mortgage 402062	1975 May 30 1975 June 1975 July 1 1975 July 1975 July 1975 July	3: 7 8 7 8	30 AM :30 AM :00 PM :30 AM :30 AM	388 356 287 731 388 710 389 18 288 237 288	Pt: NE <sub>4</sub> SE <sub>4</sub> Sec. 30, TlON, R3E  Pt: NW <sub>4</sub> SW <sub>4</sub> Sec. 22, Tl3N, R5E  Pt: Lots 1 & 2 Blk 11 City Baraboo form Adams.  Pt. NE <sub>4</sub> SW <sub>4</sub> , Sec. 22-13-5.  Pt. NE <sub>4</sub> SW <sub>4</sub> , Sec. 22-13-5.
UDZINSKI HULTERSTRUM, Etal HUDZINSKI	Judy A.  Juliann C. Anthony P. Anna LeRoy I.	Sufian Y.  Robert J.	Clara Penniman, etal Thorp Finance Corporation Roy D. Bailey, etux LeRoy I. Hume, etux The Reedsburg Bank The Reedsburg Bank	W. Deed 401290 Esmt. 401622 Mortgage 401839 W. Deed 401897 Q.C.Deed 401898 Mortgage 402062 Mortgage	1975 May 30 1975 June 1975 July 1 1975 July 1975 July 1975 July 1975 July 1	3: 7 8 7 8	30 AM :30 AM 00 PM :30 AM	388 356 287 731 388 710 389 18 288 237 288 325	Pt: NELSEL Sec. 30, TION, R3E  Pt: NWLSW Sec. 22, TI3N, R5E  Pt: Lots 1 & 2 Blk 11 City Baraboo form Adams.  Pt. NELSW, Sec. 22-13-5.
NUDZINSKI HULTERSTRUM, Etal HUDZINSKI HUME	Judy A.  Juliann C. Anthony P. Anna LeRoy I. Joanne	Sufian Y.  Robert J.	Clara Penniman, etal Thorp Finance Corporation Roy D. Bailey, etux LeRoy I. Hume, etux The Reedsburg Bank	W. Deed 401290 Esmt. 401622 Mortgage 401839 W. Deed 401897 Q.C.Deed 401898 Mortgage 402062	1975 May 30 1975 June 1975 July 1 1975 July 1975 July 1 1975 July 1	3: 7 8 7 8 6 1	30 AM :30 AM :00 PM :30 AM :30 AM	388 356 287 731 388 710 389 18 288 237 288 325 389	Pt: NE <sub>4</sub> SE <sub>4</sub> Sec. 30, TlON, R3E  Pt: NW <sub>4</sub> SW <sub>4</sub> Sec. 22, Tl3N, R5E  Pt: Lots 1 & 2 Blk 11 City Baraboo form Adams.  Pt. NE <sub>4</sub> SW <sub>4</sub> , Sec. 22-13-5.  Pt. NE <sub>4</sub> SW <sub>4</sub> , Sec. 22-13-5.
UDZINSKI HULTERSTRUM, Etal HUDZINSKI HUME HUSKER HUFF	Judy A.  Juliann C. Anthony P. Anna LeRoy I. Joanne Frank  Ester	Sufian Y.  Robert J.  Norma L.	Clara Penniman, etal Thorp Finance Corporation Roy D. Bailey, etux LeRoy I. Hume, etux The Reedsburg Bank The Reedsburg Bank General Telephone Company of Wisconsin	W. Deed 401290 Esmt. 401622 Mortgage 401839 W. Deed 401897 Q.C.Deed 401898 Mortgage 402062 Mortgage 402266 Esmt. 402426	1975 May 30 1975 June 1975 July 1 1975 July 1975 July 1 1975 July 1 1975 July 2	3: 7 8 7 8 6 1	30 AM 30 AM 00 PM 30 AM 0:00 AM	388 356 287 731 388 710 389 18 288 237 288 325 389 421 389	Pt: NE <sup>1</sup> / <sub>4</sub> SE <sup>1</sup> / <sub>4</sub> Sec. 30, TlON, R3E  Pt: NW <sup>1</sup> / <sub>4</sub> SW <sup>1</sup> / <sub>4</sub> Sec. 22, Tl3N, R5E  Pt: Lots 1 & 2 Blk 11 City Baraboo form Adams.  Pt. NE <sup>1</sup> / <sub>4</sub> SW <sup>1</sup> / <sub>4</sub> , Sec. 22-13-5.  Pt. NE <sup>1</sup> / <sub>4</sub> SW <sup>1</sup> / <sub>4</sub> , Sec. 22-13-5.  Pt: NW <sup>1</sup> / <sub>4</sub> SE <sup>1</sup> / <sub>4</sub> Sec. 35, Tl2N, R3E, Tn. Ironton  Pt: SE <sup>1</sup> / <sub>4</sub> SW <sup>1</sup> / <sub>4</sub> Sec. 10, Tl2N, R4E, City Reedsburg
UDZINSKI  UULTERSTRUM, Etal  HUDZINSKI  HUME  HUSKER	Judy A.  Juliann C. Anthony P. Anna LeRoy I. Joanne Frank	Sufian Y.  Robert J.	Clara Penniman, etal Thorp Finance Corporation Roy D. Bailey, etux LeRoy I. Hume, etux The Reedsburg Bank The Reedsburg Bank General Telephone	W. Deed 401290 Esmt. 401622 Mortgage 401839 W. Deed 401897 Q.C.Deed 401898 Mortgage 402062 Mortgage 402266 Esmt. 402426 W.Deed	1975 May 30 1975 June 1975 July 1 1975 July 1975 July 1 1975 July 2 1975 Aug. 6	3: 7 8 7 8 6 1	30 AM :30 AM :30 AM :30 AM :30 AM :30 AM	388 356 287 731 388 710 389 18 288 237 288 325 389 421 389 549	Pt: NE <sup>1</sup> / <sub>4</sub> SE <sup>1</sup> / <sub>4</sub> Sec. 30, TlON, R3E  Pt: NW <sup>1</sup> / <sub>4</sub> SW <sup>1</sup> / <sub>4</sub> Sec. 22, Tl3N, R5E  Pt: Lots 1 & 2 Blk 11 City Baraboo form Adams.  Pt. NE <sup>1</sup> / <sub>4</sub> SW <sup>1</sup> / <sub>4</sub> , Sec. 22-13-5.  Pt. NE <sup>1</sup> / <sub>4</sub> SW <sup>1</sup> / <sub>4</sub> , Sec. 22-13-5.  Pt: NW <sup>1</sup> / <sub>4</sub> SE <sup>1</sup> / <sub>4</sub> Sec. 35, Tl2N, R3E, Tn. Ironton  Pt: SE <sup>1</sup> / <sub>4</sub> SW <sup>1</sup> / <sub>4</sub> Sec. 10, Tl2N, R4E, City Reedsburg  Pt: Lots 4 & 5 Blk 14 Orig. Plat Vil. Loganvill
UDZINSKI  UULTERSTRUM, Etal  HUDZINSKI  HUME  HUSKER  HUFF  HUMBERT	Judy A.  Juliann C. Anthony P. Anna LeRoy I. Joanne Frank  Ester  Harold J.	Sufian Y.  Robert J.  Norma L.  Mary A.	Clara Penniman, etal Thorp Finance Corporation Roy D. Bailey, etux LeRoy I. Hume, etux The Reedsburg Bank The Reedsburg Bank General Telephone Company of Wisconsin	.W. Deed 401290 Esmt. 401622 Mortgage 401839 W. Deed 401897 Q.C.Deed 401898 Mortgage 402062 Mortgage 402266 Esmt. 402426 W.Deed co. Tr. De	1975 May 30 1975 June 1975 July 1 1975 July 1 1975 July 1 1975 July 2 1975 Aug. 6 1975 ed Aug.	3: 7 8 7 8 6 1 29 8	30 AM :30 AM 00 PM :30 AM 0:00 AM :30 AM	388 356 287 731 388 710 389 18 288 237 288 325 389 421 389 549 389 587	Pt: NE <sup>1</sup> / <sub>4</sub> SE <sup>1</sup> / <sub>4</sub> Sec. 30, TlON, R3E  Pt: NW <sup>1</sup> / <sub>4</sub> SW <sup>1</sup> / <sub>4</sub> Sec. 22, Tl3N, R5E  Pt: Lots 1 & 2 Blk 11 City Baraboo form Adams.  Pt. NE <sup>1</sup> / <sub>4</sub> SW <sup>1</sup> / <sub>4</sub> , Sec. 22-13-5.  Pt. NE <sup>1</sup> / <sub>4</sub> SW <sup>1</sup> / <sub>4</sub> , Sec. 22-13-5.  Pt: NW <sup>1</sup> / <sub>4</sub> SE <sup>1</sup> / <sub>4</sub> Sec. 35, Tl2N, R3E, Tn. Ironton  Pt: SE <sup>1</sup> / <sub>4</sub> SW <sup>1</sup> / <sub>4</sub> Sec. 10, Tl2N, R4E, City Reedsburg  Pt: Lots 4 & 5 Blk 14 Orig. Plat Vil. Loganvill Undivided one-half int. in: Lots 25,26,27 First Add. to Hyer's Add. City Baraboo
UDZINSKI HULTERSTRUM, Etal HUDZINSKI HUME HUSKER HUFF HUMBERT HYER, Est. by Truste	Barbara H.  Judy A.  Juliann C. Anthony P. Anna LeRoy I. Joanne Frank  Ester  Harold J.	Sufian Y.  Robert J.  Norma L.  Mary A.	Clara Penniman, etal Thorp Finance Corporation Roy D. Bailey, etux LeRoy I. Hume, etux The Reedsburg Bank The Reedsburg Bank General Telephone Company of Wisconsin Arlene Miller Fortner J.A. Verthein Construction	.W. Deed 401290 Esmt. 401622 Mortgage 401839 W. Deed 401897 Q.C.Deed 401898 Mortgage 402062 Mortgage 402266 Esmt. 402426 W.Deed 402496 Co. Tr. De 402497	1975 May 30 1975 June 1975 July 1 1975 July 1 1975 July 1 1975 July 2 1975 Aug. 6 1975 ed Aug. 1 1975	3: 7 8 7 8 6 1 29 8 11 3	30 AM :30 AM :30 AM :30 AM :30 AM :30 AM :30 AM :30 AM :30 AM	388 356 287 731 388 710 389 18 288 237 288 325 389 549 389 587 389	Pt: NE <sup>1</sup> / <sub>4</sub> SE <sup>1</sup> / <sub>4</sub> Sec. 30, Tlon, R3E  Pt: NW <sup>1</sup> / <sub>4</sub> SW <sup>1</sup> / <sub>4</sub> Sec. 22, Tl3N, R5E  Pt: Lots 1 & 2 Blk 11 City Baraboo form Adams.  Pt. NE <sup>1</sup> / <sub>4</sub> SW <sup>1</sup> / <sub>4</sub> , Sec. 22-13-5.  Pt. NE <sup>1</sup> / <sub>4</sub> SW <sup>1</sup> / <sub>4</sub> , Sec. 22-13-5.  Pt: NW <sup>1</sup> / <sub>4</sub> SE <sup>1</sup> / <sub>4</sub> Sec. 35, Tl2N, R3E, Tn. Ironton  Pt: SE <sup>1</sup> / <sub>4</sub> SW <sup>1</sup> / <sub>4</sub> Sec. 10, Tl2N, R4E, City Reedsburg  Pt: Lots 4 & 5 Blk 14 Orig. Plat Vil. Loganvill Undivided one-half int. in: Lots 25,26,27 First Add. to Hyer's Add. City Baraboo Undivided one-half int. in: Lots 25,26,27 First
UDZINSKI ULTERSTRUM, Etal HUDZINSKI HUME HUSKER HUFF HUMBERT HYER, Est. by Truste	Judy A.  Juliann C. Anthony P. Anna LeRoy I. Joanne Frank  Ester  Harold J.	Sufian Y.  Robert J.  Norma L.  Mary A.	Clara Penniman, etal Thorp Finance Corporation Roy D. Bailey, etux LeRoy I. Hume, etux The Reedsburg Bank The Reedsburg Bank General Telephone Company of Wisconsin Arlene Miller Fortner	.W. Deed 401290 Esmt. 401622 Mortgage 401839 W. Deed 401897 Q.C.Deed 401898 Mortgage 402062 Mortgage 402266 Esmt. 402426 W.Deed 402496 Co. Tr. De 402497	1975 May 30 1975 June 1975 July 1 1975 July 1 1975 July 1 1975 July 2 1975 Aug. 6 1975 Aug. 1 1975 Aug. 1	3: 7 8 7 8 6 1 3: 3: 11 3:	30 AM 30 AM 00 PM 30 AM 30 AM 0:00 AM 30 AM 30 AM 30 AM 30 AM 30 AM 30 AM 30 AM 30 AM	388 356 287 731 388 710 389 18 288 237 288 325 389 421 389 549 389 589 389	Pt: NE <sup>1</sup> / <sub>4</sub> SE <sup>1</sup> / <sub>4</sub> Sec. 30, Tlon, R3E  Pt: NW <sup>1</sup> / <sub>4</sub> SW <sup>1</sup> / <sub>4</sub> Sec. 22, Tl3N, R5E  Pt: Lots 1 & 2 Blk 11 City Baraboo form Adams.  Pt. NE <sup>1</sup> / <sub>4</sub> SW <sup>1</sup> / <sub>4</sub> , Sec. 22-13-5.  Pt. NE <sup>1</sup> / <sub>4</sub> SW <sup>1</sup> / <sub>4</sub> , Sec. 22-13-5.  Pt: NW <sup>1</sup> / <sub>4</sub> SE <sup>1</sup> / <sub>4</sub> Sec. 35, Tl2N, R3E, Tn. Ironton  Pt: SE <sup>1</sup> / <sub>4</sub> SW <sup>1</sup> / <sub>4</sub> Sec. 10, Tl2N, R4E, City Reedsburg  Pt: Lots 4 & 5 Blk 14 Orig. Plat Vil. Loganvill Undivided one-half int. in: Lots 25,26,27 First Add. to Hyer's Add. City Baraboo Undivided one-half int. in: Lots 25,26,27 First Add. to Hyer's Add. City Baraboo
UDZINSKI ULTERSTRUM, Etal HUDZINSKI HUME HUSKER HUFF HUMBERT HYER, Est. by Truste	Barbara H.  Judy A.  Juliann C. Anthony P. Anna LeRoy I. Joanne Frank  Ester  Harold J.	Sufian Y.  Robert J.  Norma L.  Mary A.	Clara Penniman, etal Thorp Finance Corporation Roy D. Bailey, etux LeRoy I. Hume, etux The Reedsburg Bank The Reedsburg Bank General Telephone Company of Wisconsin Arlene Miller Fortner J.A. Verthein Construction	W. Deed 401290 Esmt. 401622 Mortgage 401839 W. Deed 401897 Q.C.Deed 401898 Mortgage 402062 Mortgage 402266 Esmt. 402426 W.Deed 402496 Co. Tr. De 402497 ,Inc.W.Deed 402502 W.C.Deed	1975 May 30 1975 June 1975 July 1 1975 July 1 1975 July 2 1975 Aug. 6 1975 Aug. 1 1975 Aug. 1	3: 7 8 7 8 6 1 3: 3: 11 3:	30 AM :30 AM :30 AM :30 AM :30 AM :30 AM :30 AM :30 AM :30 AM	388 356 287 731 388 710 389 18 288 237 288 325 389 421 389 549 389 589 389	Pt: NE <sup>1</sup> / <sub>4</sub> SE <sup>1</sup> / <sub>4</sub> Sec. 30, Tlon, R3E  Pt: NW <sup>1</sup> / <sub>4</sub> SW <sup>1</sup> / <sub>4</sub> Sec. 22, Tl3N, R5E  Pt: Lots 1 & 2 Blk 11 City Baraboo form Adams.  Pt. NE <sup>1</sup> / <sub>4</sub> SW <sup>1</sup> / <sub>4</sub> , Sec. 22-13-5.  Pt. NE <sup>1</sup> / <sub>4</sub> SW <sup>1</sup> / <sub>4</sub> , Sec. 22-13-5.  Pt: NW <sup>1</sup> / <sub>4</sub> SE <sup>1</sup> / <sub>4</sub> Sec. 35, Tl2N, R3E, Tn. Ironton  Pt: SE <sup>1</sup> / <sub>4</sub> SW <sup>1</sup> / <sub>4</sub> Sec. 10, Tl2N, R4E, City Reedsburg  Pt: Lots 4 & 5 Blk 14 Orig. Plat Vil. Loganvill Undivided one-half int. in: Lots 25,26,27 First Add. to Hyer's Add. City Baraboo Undivided one-half int. in: Lots 25,26,27 First Add. to Hyer's Add. City Baraboo
UDZINSKI ULTERSTRUM, Etal HUDZINSKI HUME HUSKER HUFF HUMBERT HYER, Est. by Truste	Barbara H.  Judy A.  Juliann C. Anthony P. Anna LeRoy I. Joanne Frank  Ester  Harold J.  es Ella E  Albert W.  Coyita	Sufian Y.  Robert J.  Norma L.  Mary A.	Clara Penniman, etal Thorp Finance Corporation Roy D. Bailey, etux LeRoy I. Hume, etux The Reedsburg Bank The Reedsburg Bank General Telephone Company of Wisconsin Arlene Miller Fortner I.J.A. Verthein Construction Co Albert Hudzinski	.W. Deed 401290 Esmt. 401622 Mortgage 401839 W. Deed 401897 Q.C.Deed 401898 Mortgage 402062 Mortgage 402266 Esmt. 402426 W.Deed 402496 Co. Tr. De 402497 ,Inc.W.Deed 402502 W.C.Deed 402503	1975 May 30 1975 June 1975 July 1 1975 July 1 1975 July 2 1975 Aug. 6 1975 Aug. 1 1975 Aug. 1 1975	3: 18 8 7 8 8 6 1 3: 12 8: 12 8:	30 AM 30 AM 00 PM 30 AM 30 AM 0:00 AM 30 AM 1:40 PM 40 PM 30 AM	388 356 287 731 388 710 389 18 288 237 288 325 389 421 389 549 389 587 389 589 589 589 589	Pt: NE Lots 1 & 2 Blk 11 City Baraboo form Adams.  Pt. NE SW Sec. 22-13-5.  Pt. NE SW Sec. 22-13-5.  Pt. NE SE SW Sec. 22-13-5.  Pt. NE SE SW Sec. 22-13-5.  Pt. NW SE SE Sec. 22-13-5.  Pt. NW SE SE Sec. 25, T12N, R3E, Tn. Ironton  Pt: SE SE SW Sec. 10, T12N, R4E, City Reedsburg  Pt. Lots 4 & 5 Blk 14 Orig. Plat Vil. Loganvill Undivided one-half int. in: Lots 25,26,27 First Add. to Hyer's Add. City Baraboo Undivided one-half int. in: Lots 25,26,27 First Add. to Hyer's Add. City Baraboo  Pt. SW SW Sec. 22, T13N, R5E.
UDZINSKI ULTERSTRUM, Etal HUDZINSKI HUME HUSKER HUFF HUMBERT HYER, Est. by Truste HYER HUDZINSKI HUDZINSKI	Judy A.  Juliann C. Anthony P. Anna IeRoy I. Joanne Frank  Ester Harold J.  es Ella E  Albert W.  Coyita  Albert	Sufian Y.  Robert J.  Norma L.  Mary A.	Clara Penniman, etal Thorp Finance Corporation Roy D. Bailey, etux LeRoy I. Hume, etux The Reedsburg Bank The Reedsburg Bank General Telephone Company of Wisconsin Arlene Miller Fortner I.A. Verthein Construction A.Verthein Construction Co Albert Hudzinski Carol Rohde Jerosch	.W. Deed 401290 Esmt. 401622 Mortgage 401839 W. Deed 401897 Q.C.Deed 401898 Mortgage 402062 Mortgage 402266 Esmt. 402426 W.Deed 402496 Co. Tr. De 402497 ,Inc.W.Deed 402502 W.C.Deed 402503 W. Deed	1975 May 30 1975 June 1975 July 1 1975 July 1 1975 July 1 1975 Aug. 6 1975 Aug. 1 1975 Aug. 1 1975 Aug. 1 1975 Aug. 1 1975 Aug. 1	3: 7 8 7 8 6 1 29 8 11 3: 12 8: 12 8:	30 AM 30 AM 30 AM 30 AM 30 AM 30 AM 40 PM 40 PM 30 AM 30 AM	388 356 287 731 388 710 389 18 288 237 288 325 389 549 389 587 389 587 389 589 589 389 593 389 594 389	Pt: NELSEL Sec. 30, TION, R3E  Pt: NWLSWL Sec. 22, TI3N, R5E  Pt: Lots 1 & 2 Blk 11 City Baraboo form Adams.  Pt. NELSWL, Sec. 22-13-5.  Pt. NELSWL, Sec. 22-13-5.  Pt: NWLSEL Sec. 35, TI2N, R3E, Tn. Ironton  Pt: SELSWL Sec. 10, TI2N, R4E, City Reedsburg  Pt: Lots 4 & 5 Blk 14 Orig. Plat Vil. Loganvill Undivided one-half int. in: Lots 25,26,27 First Add. to Hyer's Add. City Baraboo Undivided one-half int. in: Lots 25,26,27 First Add. to Hyer's Add. City Baraboo  Pt: SWL WWL Sec. 22, TI3N, R5E.  Pt: SWL WWL Sec. 22, TI3N, R5E.
UDZINSKI  ULTERSTRUM, Etal  HUDZINSKI  HUME  HUSKER  HUFF  HUMBERT  HYER, Est. by Truste  HYER  HUDZINSKI  HUDZINSKI	Judy A.  Juliann C. Anthony P. Anna LeRoy I. Joanne Frank  Ester  Harold J.  es Ella E  Albert W.  Coyita  Albert  Rep. Hazel	Sufian Y.  Robert J.  Norma L.  Mary A.	Clara Penniman, etal Thorp Finance Corporation Roy D. Bailey, etux LeRoy I. Hume, etux The Reedsburg Bank The Reedsburg Bank General Telephone Company of Wisconsin Arlene Miller Fortner I.J.A. Verthein Construction Co Albert Hudzinski	.W. Deed 401290 Esmt. 401622 Mortgage 401839 W. Deed 401897 Q.C.Deed 401898 Mortgage 402062 Mortgage 402266 Esmt. 402426 W.Deed 402497 ,Inc.W.Deed 402502 W.C.Deed 402503 W. Deed 402516 W. Deed	1975 May 30 1975 June 1975 July 1 1975 July 1 1975 July 2 1975 Aug. 6 1975 Aug. 1 1975 Aug. 1 1975 Aug. 1 1975 Aug. 1	3: 7 8 7 8 6 1 29 8 11 3: 12 8: 12 8:	30 AM 30 AM 30 AM 30 AM 30 AM 30 AM 40 PM 40 PM 30 AM 30 AM	388 356 287 731 388 710 389 18 288 237 288 325 389 549 389 549 389 589 589 589 589 594 389 594 389 594 389	Pt: NE Lots 1 & 2 Blk 11 City Baraboo form Adams.  Pt. NE SW Sec. 22-13-5.  Pt. NE SW Sec. 22-13-5.  Pt. NE SE SW Sec. 22-13-5.  Pt. NE SE SW Sec. 22-13-5.  Pt. NW SE SE Sec. 22-13-5.  Pt. NW SE SE Sec. 25, T12N, R3E, Tn. Ironton  Pt: SE SE SW Sec. 10, T12N, R4E, City Reedsburg  Pt. Lots 4 & 5 Blk 14 Orig. Plat Vil. Loganvill Undivided one-half int. in: Lots 25,26,27 First Add. to Hyer's Add. City Baraboo Undivided one-half int. in: Lots 25,26,27 First Add. to Hyer's Add. City Baraboo  Pt. SW SW Sec. 22, T13N, R5E.
UDZINSKI  UUTTERSTRUM, Etal  HUME  HUME  HUSKER  HUFF  HUMBERT  HYER, Est. by Truste  HYER  HUDZINSKI  HUDZINSKI  HUDZINSKI  HUNTLEY, Est. by Per	Judy A.  Judy A.  Juliann C. Anthony P. Anna LeRoy I. Joanne Frank  Ester  Harold J.  es Ella E  Albert W.  Coyita  Albert  Rep. Hazel Juliann C.	Sufian Y.  Robert J.  Norma L.  Mary A.	Clara Penniman, etal Thorp Finance Corporation Roy D. Bailey, etux LeRoy I. Hume, etux The Reedsburg Bank The Reedsburg Bank General Telephone Company of Wisconsin Arlene Miller Fortner I.J.A. Verthein Construction A.Verthein Construction Co Albert Hudzinski Carol Rohde Jerosch Jerome Parrish, etux	.W. Deed 401290 Esmt. 401622 Mortgage 401839 W. Deed 401897 Q.C.Deed 401898 Mortgage 402062 Mortgage 402266 Esmt. 402426 W.Deed 402496 Co. Tr. De 402497 ,Inc.W.Deed 402502 W.C.Deed 402503 W. Deed 402516 W. Deed 402637	1975 May 30 1975 June 1975 July 1 1975 July 1 1975 July 1 1975 July 2 1975 Aug. 6 1975 Aug. 1 1975 Aug. 1 1975 Aug. 1 1975 Aug. 1 1975 Aug. 1	3: 8	30 AM 30 AM 30 AM 30 AM 30 AM 30 AM 40 PM 40 PM 30 AM 30 AM	388 356 287 731 388 710 389 18 288 237 288 325 389 549 389 587 389 587 389 589 389 593 389 594 389	Pt: NELSEL Sec. 30, TION, R3E  Pt: NWLSWL Sec. 22, TI3N, R5E  Pt: Lots 1 & 2 Blk 11 City Baraboo form Adams.  Pt. NELSWL, Sec. 22-13-5.  Pt. NELSWL, Sec. 22-13-5.  Pt: NWLSEL Sec. 35, TI2N, R3E, Tn. Ironton  Pt: SELSWL Sec. 10, TI2N, R4E, City Reedsburg  Pt: Lots 4 & 5 Blk 14 Orig. Plat Vil. Loganvill Undivided one-half int. in: Lots 25,26,27 First Add. to Hyer's Add. City Baraboo Undivided one-half int. in: Lots 25,26,27 First Add. to Hyer's Add. City Baraboo  Pt: SWLNWL Sec. 22, TI3N, R5E.  Pt: SWLNWL Sec. 22, TI3N, R5E.  Lots 7 & 8 Blk. 13 Vil. Ironton
UDZINSKI  RULTERSTRUM, Etal  HUDZINSKI  HUME  HUSKER  HUFF  HUMBERT  HYER, Est. by Truste  HYER  HUDZINSKI  HUDZINSKI  HUDZINSKI  HUDZINSKI  HUDZINSKI	Judy A.  Juliann C. Anthony P. Anna LeRoy I. Joanne Frank  Ester  Harold J.  es Ella E  Albert W.  Coyita  Albert  Rep. Hazel	Sufian Y.  Robert J.  Norma L.  Mary A.  Lucetta L.	Clara Penniman, etal Thorp Finance Corporation Roy D. Bailey, etux LeRoy I. Hume, etux The Reedsburg Bank The Reedsburg Bank General Telephone Company of Wisconsin Arlene Miller Fortner I.A. Verthein Construction A.Verthein Construction Co Albert Hudzinski Carol Rohde Jerosch Jerome Parrish, etux Warren Sheehan, etux	.W. Deed 401290 Esmt. 401622 Mortgage 401839 W. Deed 401897 Q.C.Deed 401898 Mortgage 402062 Mortgage 402266 Esmt. 402426 W.Deed 402496 Co. Tr. De 402497 ,Inc.W.Deed 402502 W.C.Deed 402503 W. Deed 402516 W. Deed 402637 Q.C.Deed 402991	1975 May 30 1975 June 1975 July 1 1975 July 1 1975 July 2 1975 Aug. 1 1975 Aug. 1 1975 Aug. 1 1975 Aug. 1 1975 Aug. 1 1975 Aug. 1 1975 Aug. 1	3: 18 8 7 8 8 6 1 3: 12 8: 12 8: 2 8 19 8	30 AM 30 AM 30 AM 30 AM 30 AM 30 AM 30 AM 40 PM 40 PM 30 AM 30 AM 30 AM	388 356 287 731 388 710 389 18 288 325 389 421 389 549 389 587 389 589 589 589 389 593 389 594 389 604 389 674	Pt: NELSEL Sec. 30, TION, R3E  Pt: NWLSWL Sec. 22, TI3N, R5E  Pt: Lots 1 & 2 Blk 11 City Baraboo form Adams.  Pt. NELSWL, Sec. 22-13-5.  Pt. NELSWL, Sec. 22-13-5.  Pt. NWLSEL Sec. 35, TI2N, R3E, Tn. Ironton  Pt: SELSWL Sec. 10, TI2N, R4E, City Reedsburg  Pt: Lots 4 & 5 Blk 14 Orig. Plat Vil. Loganyill Undivided one-half int. in: Lots 25,26,27 First Add. to Hyer's Add. City Baraboo Undivided one-half int. in: Lots 25,26,27 First Add. to Hyer's Add. City Baraboo  Pt: SWLNWL Sec. 22, TI3N, R5E.  Pt: SWLNWL Sec. 22, TI3N, R5E.  Lots 7 & 8 Blk. 13 Vil. Ironton  Pt: NELSWL Sec. 22, TI3N, R5E.
NUDZINSKI HULTERSTRUM, Etal HUDZINSKI HUME HUSKER HUFF HUMBERT HYER, Est. by Truste HYER HUDZINSKI HUDZINSKI HUDZINSKI HUDZINSKI HUDZINSKI HUDZINSKI HUDZINSKI	Judy A.  Judy A.  Juliann C. Anthony P. Anna IeRoy I. Joanne Frank  Ester Harold J.  es Ella E  Albert W.  Coyita  Albert  Rep. Hazel  Juliann C. Anthony P.	Sufian Y.  Robert J.  Norma L.  Mary A.  Lucetta L.	Clara Penniman, etal Thorp Finance Corporation Roy D. Bailey, etux LeRoy I. Hume, etux The Reedsburg Bank The Reedsburg Bank General Telephone Company of Wisconsin Arlene Miller Fortner I.J.A. Verthein Construction A.Verthein Construction Co Albert Hudzinski Carol Rohde Jerosch Jerome Parrish, etux	.W. Deed 401290 Esmt. 401622 Mortgage 401839 W. Deed 401897 Q.C.Deed 401898 Mortgage 402062 Mortgage 402266 Esmt. 402426 W.Deed 402496 Co. Tr. De 402497 ,Inc.W.Deed 402502 W.C.Deed 402503 W. Deed 402516 W. Deed 402637 Q.C.Deed 402991 Mortgage	1975 May 30 1975 June 1975 July 1 1975 July 1 1975 July 2 1975 Aug. 1 1975 Aug. 1 1975 Aug. 1 1975 Aug. 1 1975 Aug. 1 1975 Aug. 1 1975 Aug. 1 1975 Aug. 1 1975 Aug. 1	3: 18 8 7 8 8 6 1 3: 12 8: 12 8: 2 8 19 8	30 AM 30 AM 30 AM 30 AM 30 AM 30 AM 40 PM 40 PM 30 AM 30 AM	388 356 287 731 388 710 389 18 288 237 288 325 389 549 389 587 389 589 589 593 389 594 389 674 289 264	Pt: NELSEL Sec. 30, Tlon, R3E  Pt: NWLSWL Sec. 22, Tl3N, R5E  Pt: Lots 1 & 2 Blk 11 City Baraboo form Adams.  Pt. NELSWL, Sec. 22-13-5.  Pt. NELSWL, Sec. 22-13-5.  Pt: NWLSEL Sec. 35, Tl2N, R3E, Tn. Ironton  Pt: SELSWL Sec. 10, Tl2N, R4E, City Reedsburg  Pt: Lots 4 & 5 Blk 14 Orig. Plat Vil. Loganvill Undivided one-half int. in: Lots 25,26,27 First Add. to Hyer's Add. City Baraboo Undivided one-half int. in: Lots 25,26,27 First Add. to Hyer's Add. City Baraboo  Pt: SWLNWL Sec. 22, Tl3N, R5E.  Pt: SWLNWL Sec. 22, Tl3N, R5E.  Lots 7 & 8 Blk. 13 Vil. Ironton
UDZINSKI HULTERSTRUM, Etal HUDZINSKI HUME HUSKER HUFF HUMBERT HYER, Est. by Truste HYER HUDZINSKI HUDZINSKI HUDZINSKI HUDZINSKI HUDZINSKI HUDZINSKI HUDZINSKI HUDZINSKI	Judy A.  Judy A.  Juliann C. Anthony P. Anna LeRoy I. Joanne Frank  Ester  Harold J.  es Ella E  Albert W.  Coyita  Albert  Rep. Hazel Juliann C.	Sufian Y.  Robert J.  Norma L.  Mary A.  Lucetta L.	Clara Penniman, etal Thorp Finance Corporation Roy D. Bailey, etux LeRoy I. Hume, etux The Reedsburg Bank The Reedsburg Bank General Telephone Company of Wisconsin Arlene Miller Fortner I.A. Verthein Construction A.Verthein Construction Co Albert Hudzinski Carol Rohde Jerosch Jerome Parrish, etux Warren Sheehan, etux	.W. Deed 401290 Esmt. 401622 Mortgage 401839 W. Deed 401897 Q.C.Deed 401898 Mortgage 402062 Mortgage 402266 Esmt. 402426 W.Deed 402496 Co. Tr. De 402497 ,Inc.W.Deed 402502 W.C.Deed 402503 W. Deed 402516 W. Deed 402637 Q.C.Deed 402991	1975 May 30 1975 June 1975 July 1 1975 July 1 1975 July 2 1975 Aug. 1 1975 Aug. 1 1975 Aug. 1 1975 Aug. 1 1975 Aug. 1 1975 Aug. 1 1975 Aug. 1 1975 Aug. 1	3: 8: 8: 7 8 6 1 3: 12 8: 12 8: 12 8: 8: 8: 8: 8: 8: 8: 8: 8: 8: 8: 8: 8:	30 AM 30 AM 30 AM 30 AM 30 AM 30 AM 30 AM 40 PM 40 PM 30 AM 30 AM 30 AM	388 356 287 731 388 710 389 18 288 237 288 325 389 421 389 549 389 587 389 589 589 589 589 589 593 389 594 389 604 389 674 289 264 390	Pt: NELSEL Sec. 30, TION, R3E  Pt: NWLSWL Sec. 22, TI3N, R5E  Pt: Lots 1 & 2 Blk 11 City Baraboo form Adams.  Pt. NELSW, Sec. 22-13-5.  Pt. NELSW, Sec. 22-13-5.  Pt: NWLSEL Sec. 35, T12N, R3E, Tn. Ironton  Pt: SELSWL Sec. 10, T12N, R4E, City Reedsburg  Pt: Lots 4 & 5 Blk 14 Orig. Plat Vil. Loganvill Undivided one-half int. in: Lots 25,26,27 First Add. to Hyer's Add. City Baraboo  Undivided one-half int. in: Lots 25,26,27 First Add. to Hyer's Add. City Baraboo  Pt: SWL NWL Sec. 22, T13N, R5E.  Pt: SWL NWL Sec. 22, T13N, R5E.  Lots 7 & 8 Blk. 13 Vil. Ironton  Pt: NELSWL Sec. 22, T13N, R5E.  Pt. SWL SWL Sec. 22, T13N, R5E.  Pt. SWL SWL Sec. 22, T13N, R5E.
UDZINSKI  RULTERSTRUM, Etal  RUDZINSKI  HUME  HUSKER  HUFF  HUMBERT  HYER, Est. by Truste  HYER  HUDZINSKI  HUDZINSKI  HUDZINSKI  HUDZINSKI  HUDZINSKI  HUDZINSKI  HYNNES  HUDZINSKI  Trus	Judy A.  Judy A.  Juliann C. Anthony P. Anna LeRoy I. Joanne Frank  Ester  Harold J.  es Ella E  Albert W.  Coyita  Albert  Rep. Hazel  Juliann C. Anthony P.  Juliann C. Anthony P.  stees	Sufian Y.  Robert J.  Norma L.  Mary A.  Lucetta L.	Clara Penniman, etal Thorp Finance Corporation Roy D. Bailey, etux LeRoy I. Hume, etux The Reedsburg Bank The Reedsburg Bank General Telephone Company of Wisconsin Arlene Miller Fortner I.J.A. Verthein Construction A.Verthein Construction Co Albert Hudzinski Carol Rohde Jerosch Jerome Parrish, etux Warren Sheehan, etux Lester L. Small, etux Gary Leith Eppers, etux	W. Deed 401290 Esmt. 401622 Mortgage 401839 W. Deed 401897 Q.C.Deed 401898 Mortgage 402062 Mortgage 402266 Esmt. 402426 W.Deed 402496 Co. Tr. De 402497 ,Inc.W.Deed 402502 W.C.Deed 402503 W. Deed 402516 W. Deed 402637 Q.C.Deed 402991 Mortgage 403029 Q.C.Deed 403097	1975 May 30 1975 June 1975 July 1 1975 July 1 1975 July 2 1975 Aug. 1 1975 Aug. 1 1975 Aug. 1 1975 Aug. 1 1975 Aug. 1 1975 Aug. 1 1975 Aug. 1 1975 Aug. 1 1975 Aug. 1 1975 Aug. 1 1975 Aug. 1 1975 Aug. 1 1975 Aug. 1 1975 Aug. 1	3: 8	30 AM 30 AM 30 AM 30 AM 30 AM 30 AM 40 PM 40 PM 30 AM 30 AM 30 AM 30 AM 30 AM 30 AM 30 AM 30 AM	388 356 287 731 388 710 389 18 288 237 288 325 389 549 389 589 589 589 589 589 589 589 5	Pt: NE <sup>1</sup> / <sub>4</sub> SE <sup>1</sup> / <sub>4</sub> Sec. 30, TION, R3E  Pt: NW <sup>1</sup> / <sub>4</sub> SW <sup>1</sup> / <sub>4</sub> Sec. 22, TI3N, R5E  Pt: Lots 1 & 2 Blk 11 City Baraboo form Adams.  Pt. NE <sup>1</sup> / <sub>4</sub> SW <sup>2</sup> / <sub>4</sub> , Sec. 22-13-5.  Pt. NE <sup>1</sup> / <sub>4</sub> SW <sup>1</sup> / <sub>4</sub> Sec. 35, TI2N, R3E, Tn. Ironton  Pt: SE <sup>1</sup> / <sub>4</sub> SW <sup>1</sup> / <sub>4</sub> Sec. 35, TI2N, R4E, City Reedsburg  Pt: Lots 4 & 5 Blk 14 Orig. Plat Vil. Loganvill Undivided one-half int. in: Lots 25,26,27 First Add. to Hyer's Add. City Baraboo Undivided one=half int. in: Lots 25,26,27 First Add. to Hyer's Add. City Baraboo  Pt: SW <sup>1</sup> / <sub>4</sub> NW <sup>1</sup> / <sub>4</sub> Sec. 22, TI3N, R5E.  Pt: SW <sup>1</sup> / <sub>4</sub> NW <sup>1</sup> / <sub>4</sub> Sec. 22, TI3N, R5E.  Lots 7 & 8 Blk. 13 Vil. Ironton  Pt: NE <sup>1</sup> / <sub>4</sub> SW <sup>1</sup> / <sub>4</sub> Sec. 22, TI3N, R5E.  Pt. SW <sup>1</sup> / <sub>4</sub> SW <sup>1</sup> / <sub>4</sub> Sec. 22, TI3N, R5E.  Pt. SW <sup>1</sup> / <sub>4</sub> SW <sup>1</sup> / <sub>4</sub> Sec. 22, TI3N, R5E.  Pt. SW <sup>1</sup> / <sub>4</sub> SW <sup>1</sup> / <sub>4</sub> Sec. 22, TI3N, R5E.
UDZINSKI  UUTTERSTRUM, Etal  HUDZINSKI  HUME  HUSKER  HUFF  HUMBERT  HYER, Est. by Truste  HYER  HUDZINSKI  HUDZINSKI  HUDZINSKI  HUDZINSKI  HUDZINSKI  HUDZINSKI  HUDZINSKI  HUDZINSKI  HUDZINSKI  HUDZINSKI	Judy A.  Juliann C. Anthony P. Anna LeRoy I. Joanne Frank  Ester  Harold J.  es Ella E  Albert W.  Coyita  Albert  Rep. Hazel  Juliann C. Anthony P.  Juliann C. Anthony P.  stees Ella E.	Sufian Y.  Robert J.  Norma L.  Mary A.  Lucetta L.	Clara Penniman, etal Thorp Finance Corporation Roy D. Bailey, etux LeRoy I. Hume, etux The Reedsburg Bank The Reedsburg Bank General Telephone Company of Wisconsin Arlene Miller Fortner J.A. Verthein Construction A.Verthein Construction Co Albert Hudzinski Carol Rohde Jerosch Jerome Parrish, etux Warren Sheehan, etux Lester L. Small, etux	W. Deed 401290 Esmt. 401622 Mortgage 401839 W. Deed 401897 Q.C.Deed 401898 Mortgage 402062 Mortgage 402266 Esmt. 402426 W.Deed 402496 Co. Tr. De 402497 ,Inc.W.Deed 402502 W.C.Deed 402503 W. Deed 402516 W. Deed 402516 W. Deed 402637 Q.C.Deed 402991 Mortgage 403029 Q.C.Deed 403097 Tr.Deed	1975 May 30 1975 June 1975 July 1 1975 July 1 1975 July 1 1975 July 2 1975 Aug. 1 1975 Aug. 1 1975 Aug. 1 1975 Aug. 1 1975 Aug. 1 1975 Sep. 1 1975 Sep. 1	3: 8	30 AM 30 AM 30 AM 30 AM 30 AM 30 AM 40 PM 40 PM 30 AM 30 AM 30 AM 30 AM 30 AM	388 356 287 731 388 710 389 18 288 325 389 421 389 587 389 587 389 589 589 589 589 589 589 589 5	Pt: NELSEL Sec. 30, TION, R3E  Pt: NWLSWL Sec. 22, TI3N, R5E  Pt: Lots 1 & 2 Blk 11 City Baraboo form Adams.  Pt. NELSW, Sec. 22-13-5.  Pt. NELSW, Sec. 22-13-5.  Pt: NWLSEL Sec. 35, T12N, R3E, Tn. Ironton  Pt: SELSWL Sec. 10, T12N, R4E, City Reedsburg  Pt: Lots 4 & 5 Blk 14 Orig. Plat Vil. Loganvill Undivided one-half int. in: Lots 25,26,27 First Add. to Hyer's Add. City Baraboo  Undivided one-half int. in: Lots 25,26,27 First Add. to Hyer's Add. City Baraboo  Pt: SWL NWL Sec. 22, T13N, R5E.  Pt: SWL NWL Sec. 22, T13N, R5E.  Lots 7 & 8 Blk. 13 Vil. Ironton  Pt: NELSWL Sec. 22, T13N, R5E.  Pt. SWL SWL Sec. 22, T13N, R5E.  Pt. SWL SWL Sec. 22, T13N, R5E.
UDZINSKI  UUTTERSTRUM, Etal  HUME  HUME  HUSKER  HUFF  HUMBERT  HYER, Est. by Truste  HYER  HUDZINSKI  HUDZINSKI  HUNTLEY, Est. by Per  HUDZINSKI  HYNNES  HUDZINSKI  Trus	Judy A.  Judy A.  Juliann C. Anthony P. Anna LeRoy I. Joanne Frank  Ester  Harold J.  es Ella E  Albert W.  Coyita  Albert  Rep. Hazel  Juliann C. Anthony P.  Juliann C. Anthony P.  stees	Sufian Y.  Robert J.  Norma L.  Mary A.  Lucetta L.	Clara Penniman, etal Thorp Finance Corporation Roy D. Bailey, etux LeRoy I. Hume, etux The Reedsburg Bank The Reedsburg Bank General Telephone Company of Wisconsin Arlene Miller Fortner I.J.A. Verthein Construction A.Verthein Construction Co Albert Hudzinski Carol Rohde Jerosch Jerome Parrish, etux Warren Sheehan, etux Lester L. Small, etux Gary Leith Eppers, etux	W. Deed 401290 Esmt. 401622 Mortgage 401839 W. Deed 401897 Q.C.Deed 401898 Mortgage 402062 Mortgage 402266 Esmt. 402426 W.Deed 402496 Co. Tr. De 402497 ,Inc.W.Deed 402502 W.C.Deed 402503 W. Deed 402516 W. Deed 402637 Q.C.Deed 402991 Mortgage 403029 Q.C.Deed 403097	1975 May 30 1975 June 1975 July 1 1975 July 1 1975 July 1 1975 July 2 1975 Aug. 1	3: 18 8 7 8 8 6 1 3: 12 8: 12 8: 12 8: 15 1 1 3: 15 1 1 1 1 1 1 1 1 1 1 1 1 1 1 1 1 1 1	30 AM 30 AM 30 AM 30 AM 30 AM 30 AM 40 PM 40 PM 30 AM 30 AM 30 AM 30 AM 30 AM 30 AM 30 AM 30 AM	388 356 287 731 388 710 389 18 288 325 389 421 389 549 389 587 389 589 589 589 589 589 589 589 5	Pt: NE <sup>1</sup> / <sub>4</sub> SE <sup>1</sup> / <sub>4</sub> Sec. 30, TION, R3E  Pt: NW <sup>1</sup> / <sub>4</sub> SW <sup>1</sup> / <sub>4</sub> Sec. 22, TI3N, R5E  Pt: Lots 1 & 2 Blk 11 City Baraboo form Adams.  Pt. NE <sup>1</sup> / <sub>4</sub> SW <sup>2</sup> / <sub>4</sub> , Sec. 22-13-5.  Pt. NE <sup>1</sup> / <sub>4</sub> SW <sup>1</sup> / <sub>4</sub> , Sec. 22-13-5.  Pt: NW <sup>1</sup> / <sub>4</sub> SE <sup>1</sup> / <sub>4</sub> Sec. 35, TI2N, R3E, Tn. Ironton  Pt: SE <sup>1</sup> / <sub>4</sub> SW <sup>1</sup> / <sub>4</sub> Sec. 10, TI2N, R4E, City Reedsburg  Pt: Lots 4 & 5 Blk 14 Orig. Plat Vil. Loganyill Undivided one-half int. in: Lots 25,26,27 First Add. to Hyer's Add. City Baraboo Undivided one-half int. in: Lots 25,26,27 First Add. to Hyer's Add. City Baraboo  Pt: SW <sup>1</sup> / <sub>4</sub> NW <sup>1</sup> / <sub>4</sub> Sec. 22, TI3N, R5E.  Pt: SW <sup>1</sup> / <sub>4</sub> NW <sup>1</sup> / <sub>4</sub> Sec. 22, TI3N, R5E.  Lots 7 & 8 Blk. 13 Vil. Ironton  Pt: NE <sup>1</sup> / <sub>4</sub> SW <sup>1</sup> / <sub>4</sub> Sec. 22, TI3N, R5E.  Pt. SW <sup>1</sup> / <sub>4</sub> SW <sup>1</sup> / <sub>4</sub> Sec. 22, TI3N, R5E.  Pt. SW <sup>1</sup> / <sub>4</sub> SW <sup>1</sup> / <sub>4</sub> Sec. 22, TI3N, R5E.  Pt. NE <sup>1</sup> / <sub>4</sub> SW <sup>1</sup> / <sub>4</sub> & NW <sup>1</sup> / <sub>4</sub> SW <sup>1</sup> / <sub>4</sub> , Sec. 20-13-6.  Pt. NE <sup>1</sup> / <sub>4</sub> SW <sup>1</sup> / <sub>4</sub> , Sec. 22-13-5.

GENERAL INDEX-GRANTOR 12-F GRANTOR DATE OF RECEPTION NO. OF INSTRUMENT DESCRIPTION OF LANDS GRANTEE GIVEN NAMES A TO K KIND OF INSTRUMENT PART OF DAY PAGE GIVEN NAMES SURNAME 396<sup>39</sup> Bonita F. W. Deed 8:30 AM Samuel E. Holmes 22 HULBURT, Etal David A. Lot 12 Blk. 11 South Park Add. City Reedsburg 403220 1975 390 8:30 AM Darrell Holmes W. Deed 22 395 Lot 11 Blk 11 South Park Add. City Reedsburg HULBURT Bonita F. Sept. 403326 1975 390 Lucy B. Lucy B. Husting, etal W. Deed 486 Pt: E2 Frac. 4 Sec. 21, T9N, R6E. 29 8:30 AM HUSTING, Etalo Sept. 390 525 403390 Mary 1975 10:05 AM Lot 14 Bob-O-Link Add. to Lake RedstoneSub., etc. W. Deed C. Lloyd Thomas, etux Oct. Prentice A. HURT Baraboo Federal Savings 403976 290 Bonita M. 1975 and Loan Association Mortgage Oct. 31 2:05 PM 312 Lot 3 Blk 1 Hill's Add. City Baraboo HUGHES Arthur R. 404358 1975 290 19 10:15 AM Mortgage 721 Lot 8 Plat of Timber Gate, Tn. Delton Marion P. The Reedsburg Bank Nov. HUFF Howard E. 29 404359 1975 Pt: NW4SW4 & NE4SW4 Sec. 35, Tl3N, R4E, Tn. Winfield 723 19 10:15 Marion P The Reedsburg Bank R.E.Sec.Ag . Nov. AM HUFF Howard E. 1975 77453 FILEDDec. 11 8:30 Martin Robert M. Dunn, etal AM HUNWARDSEN Bernice M. Fin. St. Furniture, fixtures, inventory, etc. 392 354 405279 1976 14 1:50 PM Jerrold E. Lamb Land. Cont Pt: Lot 8 Blk 23 City Baraboo form. Adams Leona H Jan. HULL Kenneth C. 1976 100 405319 49 Lot 8 Plat of Timber Gate, Tn. Delton 2:15 Richard V. Marsich, etux W. Deed PM HUFF Howard E. Marion P. Jan. 405490 W.Deed 100 1976 Clarence L. Clarence L. Huginnie, etu: HUGINNIE 283 Lots 4 & 5 Yellow Thunder Valley Sub. Tn. Delton Jan. 28 8:30 AM J. A. Verthein 05535 Tr. Deed 1976 Jan. 29 100 361 Undivided \(\frac{1}{2}\) int. in: Lots 37 & 38 First Add. Construction Co., Inc. 11:20 AM Hyer's Add. City Baraboo HYER, Est. by Trustees Ella E. 100 Undivided ½ interest in and to: Lots 37 and 38 405536 1975 J. A. Verthein Albert W. First Add. Hyer's Add. City Baraboo HYER Construction Co., Inc. W. Deed Jan. 29 11:20 AM Lots 3 & 4 Block 4 W. H. Jacob's Sub. Pt: NW14 405542 1976 3:05 PMBank of Prairie du Sac Mortgage Jan. 29 369  $SE_{\pi}^{1}$  Sec. 1, T9N, R6E Prairie du Sac Loel HUGHART Dorothy 1976 405966 101 8:30 47 Bank of Wisconsin Dells Assign.L.C. AM Martin Mar. HUNWARDSEN Bernice M Assigns Volume 391 of Deeds on page 414 Shirley A. 406093 101 1976 216 HUDZINSKI Richard F. 9 2:25 PM Pt:  $SW_{ii}^{1}SE_{ii}^{1}$  Sec. 20, T13N, R6E Alice B. Hudzinski W. Deed Mar. Lot 1 Cert. Surv. No. 330 Vol. 2 Cert. Surv. Page 101 406170 1976 330 in SETNWT Sec. 12, Tl2N, R4E, Tn. Reedsburg Mortgage Mar. HUFF Howard E. Marion P. The Reedsburg Bank 15 10:00 AM 328 407197\_ 1976 102 Juliana 841  $SW_{11}^{1}NW_{11}^{1}$  &  $NW_{11}^{1}SW_{11}^{1}$  Sec. 28, T13N, R5E, Tn. Dellona 8:30 AM HUDZINSKI Anthony P. Joseph P. Hudzinski, etal Q.C.Deed May 407499 1976 103 Lot 26, 1st. Add. Happy Acres Sub., Sec. 8-12-6, Land Cont. May 1976 346 HUTCHINSON Janice Wesley Philip G. Zimmerman, etal 20 2:45 PM Town of Delton. Ella 103 360 103 569 Pt: Lot 29 Assessor's Plat Vil. Lime Ridge Frank HUMMEL . W. Deed Kav Maxev May 8**:**30. 407638 1976 May 27 8:30 AM Mortgage Robert James Thorp Finance Corporation Pt:  $NW_{L}^{1}SW_{L}^{1}$  Sec. 22, Tl3N, R51 HUDZINSKI Judy Ann 104 by Gdn) 407917 1976 Western Federal Bavings 24 Assigns Reel 103 Image 346 Assign.L.C. June 10 10:00 AM HUTCHINSON Janice Wesley G./ and Loan Association Undivided 1/2 interest in and to: Lots 33,34,35,36 First Add. Hyer's Add. City Baraboo 408388 1976 104 J. A. Verthein Ella E. 666 HYER, Est. by Trustees Trustees Deed June 30 2:15 PMConstruction Co., Inc. 408389 104 1976 Undivided  $\frac{1}{2}$  interest in and to: Lots 33,34,35,36 J. A. Verthein W. Deed PM668 Albert W. 30 2:15 First Add. Hyer's Add. City Baraboo Construction Co., Inc. June 1976 July 104 878 408542 Kathleen D. State of Wisconsin Depart 8 ment of Veterans Affairs Mortgage 10:00 AM Pt: Lot 8 Mott's Second Add. City Reedsburg Gary R. 408948 1976 105 Jnit No. 8 Heritage Heights Cond. Vol. 376 Deeds Julý 27 10:20 AM Alice D. Hunt Cert.Term . 539 Virgil C. Page 438, etc. WHINDERSTRIKKYXXHXKHINDXXXMKK. HUNT, Est. 105 757 409108 1976 PM 3 2:06 Pt: NWSE Sec. 4-10-7. Vol. 337 Page 567 HUIZINGA, Etal Jack Alice Vosen, etal Agmt. Aug. Juliann 409255 1976 106 Pt. SEASWA & pt. Swaswa, Sec. 22-13-5.
All Lot 16 and Pt: Lots 17 & 18 and Pt: NELNWI HUDZINSKI Anthony P. George Schultz Aug. 1976 10 10:15 AM Land Cont. 409416 106 Mutual Savings and Earl A. LaVonne L 18 8:30 233 Sec. 22, T13N, R6E, Plat of Lake Delton Unit 2 HUEBNER Loan Association of Wis. Mortgage AM Aug. 1976 09630 Lot 3 Cert. Surv. 61 Pt: NW NW Sec. 11-12-4/ 26 8:30 AM 560 Michael D. Arthur Christian, etux W. Deed Áug HUBBARD Diana L. 409784 1976 106 Juliann C. 788 Pt:  $SE_{\overline{\mu}}^{1}SW_{\overline{\mu}}^{1}$  Sec. 22, T13N, R5E, etc. W. Deed Sept. l PM Dean Frank Rohde, etux 3:37 HUDZINSKI Anthony P. . 31 J. A. Verthein 409918 Undivided \frac{1}{2} int. in Lot 39 First Add. to Hyer's Sep. 10 2:38 PM HYER, Est. by Trustees Ella E. Construction Co., Inc. Trust.Deed Add. City Baraboo. Undivided one-half int. in Lot 39 First Add. Hyer's Add. City Baraboo 1976 107 J. A. Verthein 409919 Sep. 10 2:38 W. Deed 410127 33 107 Construction Co., Inc. ·PM Albert\_W. Pauline W. Deed Sep. 21 |9:55 ΑM <sup>2</sup>97 Pt: NW Sec. 4-10-7 and Pt: NW SE 4-10-7 Jacob Huizinga HUIZINGA 410285 1976 107 Lot 1 Cert. Surv. 330 Vol. 2 Cert. Surv. Page 330 Howard E. Marion P. W. Deed Sep. 29 in  $SE_{4}^{1}NW_{4}^{1}$  Sec. 12, T12N, R4E, Tn. Reedsburg HUFF Carl C. Hartman, etux 8:30 514 Shirley J. 410314 1976 107 Lot 2 Cert. Surv. 431 Volume2 page 431 in Frac. W4 Richard E. Land. Cont. Sep. 30 8:30 AM HUEBEL Thomas J. Hofmann, etux 556 Sec. 6, T13N, R3E Rosemarie 410566 1976 107 The Baraboo National BankC.R.E.S.Agt.Oct, 13 11;45 AM 932 Note 1 & 2 Blk 2 English's Sec. Add City Baraboo Michael P. Tr. HUGHES Shirley J. Lot 1 Cert. Surv. 431 Volume 2 Page 431 being 410784 1976 108 26 8:30 AM Richard E. HUEBEL Phillip E. Kucher, etux Land. Contr. Oct. Pt: Frac.  $NW_{H}^{1}$  Sec. 6, T13N, R3E 108 411036 1976 Nov. HUGHES Donald W. James L.Christensen, etux W. Deed 4 9:15 MA Pt:  $NE_{L}^{1}SW_{L}^{1}$  Sec. 8, TllN, R3E Virginia S 411149 1976 108 Lake Delton Q.C.Deed. 10 8:30 836 HUCAL Maria Maria Drohomyrecky Nov. Pt:  $NE_{\mu}^{1}NW_{\mu}^{1}, NW_{\mu}^{1}NE_{\mu}^{1}SSE_{\mu}^{1}NW_{\mu}^{1}$  Sec. 16, T13N, R9E, V11./ AM 411172 W. Deed 1976 Nov. 12 8:30 108 872 Juliann C. Pt:  $NW_{\overline{4}}^{1}SW_{\overline{4}}^{1}$  & Pt:  $SW_{\overline{4}}^{1}SW_{\overline{4}}^{1}$  Sec. 22, T13N, R5E Undivided 1/6 int. in  $NW_{\overline{4}}^{1}SW_{\overline{4}}^{1}$  Sec. 22, T13N, AM HUDZINSKI Dale E. Hudzinski Anthony I Julianna 411618 1976 109 HUDZINSKI W. Deed 6 8:30 599 R5E w/except. Anthony P. Dale E. Hudzinski Dec. AM Undivided  $\frac{1}{2}$  int. in Lots 31, 32, 40 41, 42 First Add. 411657 J. A. Verthein 1976 109 HYER Hyer's Add, City Baraboo Undivided 2 int. in Lots 31, 32, 40,41, 42 First Albert W. Construction Co., Inc. W. Deed Dec. 7 4:05 PM 411658 1976 J. A. Verthein 109 Dec. 7 4:05 PM HYER, Est. by Trustees Ella E. Construction Co., Inc. Trust. Dee Add. Hyer's Add. City Baraboo 411663 1976 Lot 173 Black Forest Add. Branigar's Dutch 109 8 8:30 HUBERTY, Etal Lee H. Arno C. Thomas, Sr. W. Deed Dec. AM 651 Hollow Lake Sub. 110 411913 197 Dec. HUSKER John R. Goodman, etux W. Deed 20 11:45 AM 70

411893

Mortgage

1976

Dec.

20

110

44

8:30 AM

Lots 1 & 2 Blk 2 Oak Grove Add. Vil. Prairie du Sac

Lot 2 Cert. Surv. 390 Vol. 2 Cert. Surv. Page 390, etc.

Leslie N.

Mary E.

Duain E.

HUNT

Knutson Mortgage and

Financial Corporation

DO LOCATE NAME BY REFERENCE TO KEYTABLE IN FRONT OF THIS SECTION.

FAULTLESS RECORD INDEX			EYTABLE IN FRONT OF THIS SECTION.				(12-G)
	RANTOR		CONTES	1. NO. OF INSTRUMENT	DATE OF RECEPTION	1. BOOK	DESCRIPTION OF LANDS
SURNAME	GIVEN NAMES A TO K	GIVEN NAMES L TO Z	GRANTEE	2. KIND OF INSTRUMENT	MONTH DAY HOUR P	ART 2. PAGE	DESCRIPTION OF LANDS
				412000	1976	110	Lots 3 & 4 Blk 4 W.H.Jacobs' Sub. (Pt: NW LSE L
HUGHART,_Etal	Dorothy L. Est. byPer.Re		Dean A. Salveson, et	x W. Deed	Dec. 23 12:45	PM 199	Sec. 1, T9N, R6E, Vil. Prairie du Sac Sauk City
HUELSEMANN	Erich R.		United States of ∧merica Farmers Home Administration		1976 Dec. 27 10:45		Lots 15 & 16 Blk 19 Turner & Grubb's Add. Vil./
Trestoremonetranous con ser un sur automateur de	Ella	And the second s		412386	1977	110	
HUMMEL_,_Etal	Frank Ella		Frank Hummel, etal	Well Agmt. 412387	Jan. 13 8:30	110	Lot 29 Assessor's Plat Vil. Lime Ridge w/except
HUMMEL	Frank		Кау Махеу	Satn	Jan. 13 8:30	AM 731	Reel 103 Image 361
HUBBARD	Kathryn C.	Roger C.,S	. Carl L. Kuntz, etux	412395 W.Deed	1977 Jan. 13 2:10	PM 745	Lot 14 Indian Trail Parkway Sub. Tn. Delton
Max	y Ellen, Mar	ry Alice, Thoma	Carl L. Kuntz, etux rick s M. Mutual Savings and y A. Loan Association of W Ellen Mutual Savings and ret C. Mutual Savings and Alice Loan Association of	412542	1977 Jan. 24 8:30	111	Lot 2 Lazy Acres Sub. Tn. Merrimac being Pt: Frac. 5 Sec. 9-10-7
HUMPAL	Timothy P., R	Patrick, Mary	Ellen Mutual Savings and	412700	Jan. 24 8:30 1977 Jan. 31 1:15	AM 2 111 PM 242	Lot 2 Lazy Acres Sub. Tn. of Merrimac being Pt:
HUMPAL	Carmen L. R	aymond P. Mar	Alice Loan Association of	Wis. Mtg. 412897	Jan. 31 1:15	PM 242	Frac. 5, Sec. 9-10-7 Lot 1 Cert. Surv. 515 Vol. 3 Cert. Surv. Page 515
HUGHES	Donald W.	Virginia S.	The Reedsburg Bank	Mortgage	Feb. 11 2:55	PM 495	in SW\(\frac{1}{4}\)SE\(\frac{1}{4}\) Sec. 26, Tl2N, R3E, Tn. Ironton
HUFF	· Howard E.	Marian P.	The Reedsburg Bank	413021 C.R.E.S.Agt	1977 Feb 21 8:30	AM 671	Pt: $NW_{\mu}^{1}SW_{\mu}^{1}$ & $NE_{\mu}^{1}SW_{\mu}^{1}$ Sec. 35, T13N, R4E, Tn. Winfield
HUNT, Est.		Walter H.	Marie T. Hunt	413083 Dom.Ltrs.	1977 Feb. 25 8:30		Domiciliary Letters - See Record
HUNT, Est. by Per.Re	p q	Walter H.	Marie T. Hunt	413084 Per.Rep.Dee	1977 d Feb. 25 8:30	AM 753	Pt: Lots 4,5,6, Blk 13 Vil. Spring Green
HUMMEL	Ella Frank	, and a second	Joseph Ladika, etux	413144 W. Deed	1977	111	Pt: Lot 29 Assessor's Plat Vil. Lime Ridge
A ATTENDED OF THE THE AMERICAN CONTRACTOR AND THE PROPERTY OF THE THE THE THE THE THE THE THE THE THE				413272	1977	112	- A DECEMBER 1 - A DE
HULBURT	Bonita_F	***************************************	Gary T. Cooper, etux	W. Deed 413273	Mar. 9 8:30	112	Pt: Lot 5 Blk 13 Mott's First Add. City Reedsburg
HULBURT	Bonita F.	. No day the advantagement can at a confinent continuen	Richard J. Capan, etux	W. Deed	Mar. 9 8:30	AM 196	Pt: Lot 4 Blk 13 Mott's FirstAdd. City Reedsburg
HULBURT	Bonita F.		Thomas J. Sullivan, etux		+		Pt: Lot 4 Blk 13 Mott's First Add. City Reedsburg
_ HULBURT	Bonita F.		Richard A. Gant, etux	413275 W. Deed	1977	112 AM 198	
HULBURT	Bonita F.		Willard W. Kleeber, etux	413276	197 7	AM 198 AM 199	Pt: Lot 4 Blk 13 Mott's First Add. City Reedsburg
70 M M 7 7 7 70 M M M 7 7 7 78 M M M M M M M M M M M M	THE THE PERSONNEL PROPERTY OF A ANGELOUSE ASSESSMENT AND AREA THE A THE ASSESSMENT AND AREA ASSESSMENT AS A THE ASSESSMENT ASSESSMEN			413277	1977	112	
HULBURT	Bonita F.		Bruce A. Karstetter, etu	413523	Mar. 9 8:30	112	Pt: Lot 5 Blk 13 Mott's First Add. City Reedsburg
HULBURT	Bonita F.		David A. Hulburt, etal	Q.C.Deed 413526	Mar. 22 8:30 A	M 583	Pt: Lot 3 Blk 13 Mott's First Add. City Reedsburg Pt: Lot 6 Blk. 13 and Pt: Lot 4 Blk. 12
HULBURT	Bonita F.		Willard R. Gant, Jr.	W. Deed	Mar. 22 9:15	AM 586	Pt: Lot 6 Blk. 13 and Pt: Lot 4 Blk. 12 Mott's First Add. City Reedsburg
HUCAL		Maria	Piotr Moszczyc, etux	413882 W.Deed	1977 Apr. 8 8:30		Pt. NEHNWH & NWHNEH, Sec. 16-13-6 Vill. Lake Delton
HULBURT	Bonita F.	NO 100 TO 100 TO 100 T STATEMENT	Daniel J. LaBansky	414259 W. Deed	1977 Apr. 27 8:30	113 AM 825	Pt:Lots 3 & 4 Blk 12 Mott's First Add. City_Reedsbur
HUNTING HOUSE		Margy A. Richard G.		414280 W. Deed	1977 Apr. 28 10:00	AM   851	Lot 59 Mourning Dove Add. Lake Redstone Sub., etc.
	Но	-		414633	1977	114	Land in Mott's First Add. City Reedsburg-See Record
HUTCHINS	Homer Kathleen D.	Rachel	Tom C. Teske, etux	Option 414734	May 11 11:05	114	
HYZER	Gary R.		Thorp Finance Corporation		May 17 8:30	AM 562 114	Pt: Lot 8 Mott's Second Add. City Reedsburg
HUDZINSKI	Imogene	Russell	Martin Homes, Inc.	Mortgage	1977 May 23 8:30	AM 771	Pt: SE <sup>1</sup> <sub>4</sub> SW <sup>1</sup> <sub>4</sub> Sec. 20, T13N, R6E
HUDZINSKI	Juliann C. Anthony P.	THE PERSON AND ADDRESS OF THE PERSON AND ADDRESS OF THE PERSON AND ADDRESS OF THE PERSON AND ADDRESS OF THE PERSON AND ADDRESS OF THE PERSON AND ADDRESS OF THE PERSON AND ADDRESS OF THE PERSON ADDRESS OF THE PERSON AND ADDRESS OF THE PERSON A	Robert L. Beyer, etux	414963 Q.C.Deed	1977 May 25 8:30		Pt: $SE_{+}^{1}SW_{+}^{1}$ & Pt: $NW_{+}^{1}SW_{+}^{1}$ & $SW_{+}^{1}SW_{+}^{1}$ Sec. 22, T13N, R5E
HUFFMAN	Fred	Silvie	The Reedsburg Bank	414977 Mortgage	1977 May 26 8:30	_ 114	Pt. $SE_{\mu}^{1}SW_{\mu}^{1}$ . Sec. 32-12-4.
	Arthur Marke	(Trust Est. b	y Trustee)	415119	1977	115	burg
	David A. Kathleen	1955172	Craig W. Ahles, etux Baraboo Federal Savings	W. Deed 415151	1977	AM 192 115	Pt: Lots 1 & 2 Blk. 13 Mott's First Add. City Reeds, Pt: Lots 16 & 15 Block 2 Victory Heights Add.
HUEBING	Gary		and Loan Association	Mortgage 415199	June 1 2:20	PM 243	City of Baraboo
HYZER, E, al	STREET OF THE STREET,	Patricia Whit	ney Nekoosa Papers, Inc,et	al Agmt.	June 3 8:30	AM 311	Pt: SWNW Sec. 10, T13N, R5E.
τ,	Ella Frank		Kay Maxey	415426 W.Deed	1977 June 10 3:55	115 PM 644	Lot 30 Assessor's Plat Vill. Lime Ridge.
E A SIL TOU I UNIQUESCASSISSEE MACROMORPHISM I PROGRESS AND AN AREA E TOPS ANY ANY AND	THE REST OF THE PROPERTY OF THE PARTY OF THE	G		415639	1977	116	
HUEBBE,		Sophia A.	Melba C. McCabe	Pr. Atty. 415640	June 20 10:30	116	Power of Attorney - See Record
HUEBBE, By Atty_in F	act	Sophia A.	Clarence G. Hanko, etux	W. Deed 415784	June 20 10:30	AM 42	$N_{2}^{1}$ Lot 4 Blk 1 Orig. Plat City Reedsburg w/except. Lot 6 Sanders Sub. City Reedsburg in $SE_{4}^{1}SE_{4}^{1}$ Sec. 3,
HUFF	Howard	Marian	The Reedsburg Bank	Mortgage	June 24 10:00	AM 263	T12N. R4E
HYER	Albert W.		J.A. Verthein Construction Co., Inc.	416217 W. Deed	1977 July 12 12:45	116	Undivided one-half interest in: Lots 33,34,35,36 First Add. Hyer's Add. City Baraboo
		Vi mai - 3	The Reedsburg Bank,	416581	1977	117	Iot 1 Cert, Survey No. 515, rec. Vol. 3, page 515, loc. Swisei, Sec. 26-12-3 Town of Ironton.
HUGHES	Donald W.	Virginia C	Lime Ridge Branch	Mortgage 416792	July 26 10:30 /	117	, , , , , , , , , , , , , , , , , , , ,
HUGHES	Donald W.		James A. Roecker	Easement 416979	Aug. 4 8:30 A	м 847 118	Pt. lot 1 Cert. Survey #515 in Sec. 26-12-3.
HULBURT	Bonita F.		Walter Calvin Meeks, etux	W. Deed	Aug. 11 1:05	PM 157	Pt: Lot 5 Blk 13 Mott's First Add. City Reedsburg
HYNNES		Lucetta L. Robert K.	Robert F. Murphy, etal	417302 W.Deed	1977 Aug. 24 10:35		Pt. $SW_{+}^{1}SW_{+}^{1}$ & $NW_{+}^{1}SW_{+}^{1}$ , Sec. 20-13-6.
HYNNES	, as an annument as to annume	Lucetta L. Robert K.	Robert F. Murphy, etal	417303 Land Cont.		118 AM 587	Pt. W12SW1, Sec. 20-13-6.
HUME	Anna	LeRoy I.	Don R. Machnik, etux	417572 W. Deed	1977 Sept. 2 1:58	PM 38	Pt: NE <sup>1</sup> <sub>4</sub> SW <sup>1</sup> <sub>4</sub> Sec. 22, T13N, R5E, Tn. Dellona
	Arthur E. Jr.		Timco Mfg., Inc.	417679 W. Deed	1977	119 PM 189	Pt: SW1SW1 Sec. 36, TlON, R6E, Vil. Prairie du Sac
•		Vincinia	Timco Mig., inc.	417654 C.R.E.S.Agt.	1977	119	Lot 1 Cert. Surv. 515 Vol. 3 Cert. Surv. Page 515 in SWuSEL Sec. 26, Tl2N, R3E, Tn. Ironton
_HUGHES	Donald W. Juliana	Virginia		418225	1977	120	
HUDZINSKI	Anthony P. Juliann C.		Joseph P. Hudziński, etal	II 418226	Sep. 29 8:30	120	$SW_{1}^{1}NW_{1}^{1}$ & $NW_{1}^{1}SE_{1}^{1}$ Sec. 28, T13N, R5E, Tn. Dellona Undivided $1/6$ int. in: Pt: $NW_{1}^{1}SW_{1}^{1}$ Sec. 22,
HUDZINSKI	Anthony P.		Dale E. Hudzinski	W. Deed 418244	Sep. 29 8:30		Undivided $1/6$ int. in: Pt: $NW_{\overline{4}}^{1}SW_{\overline{4}}^{1}$ Sec. 22, T13N, R5E; Pt: $SW_{\overline{4}}^{1}SW_{\overline{4}}^{2}$ Sec. 22, T13N, R5E
HUTCHINS	Homer	Rachel	Tom C. Teske, etux		n. Sep. 29 4:12	PM 49	Land in Mott's First Add. City Reedsburg-See Record



12-H DOCATE NAME BY REFERENCE TO KEYTABLE IN FRONT OF THIS SECTION.

FAULTLESS RECORD INDEX				I	I I	
SURNAME	GRANTOR  GIVEN NAMES A TO K	GIVEN NAMES L TO Z	GRANTEE	1. NO. OF INSTRUMENT 2. KIND OF INSTRUMENT	DATE OF RECEPTION  1. BOOK  MONTH DAY HOUR PART OF DAY  2. PAGE	DESCRIPTION OF LANDS
HUNT	, ,	Sylvia William	Marvin D. Chatten, etal	418439 W. Deed	1977 Oct. 7 10:50 AM 332	Pt: Land in Sec. 33, Tl3N, R2E, Tn. Woodland
HUBBARD	Harold D.	Marie M.	Bank of Wisconsin Dells Wisconsin River Develop-	418592 Mortgage 418711	1977   120   120   533   1977   5   5   5	Iot 58 lst. Add. Hiawatha Sub. Vill. Iake Delton. Pt: $SE_{\mu}^{1}SE_{\mu}^{1}$ & $SW_{\mu}^{1}SE_{\mu}^{1}$ Sec.18 and $NE_{\mu}^{1}$ & Gov. Lots
HUNT, Etal, Intr. P	tff.	V. Stephen	ment Corp., etal Dfdts.	Lis Pens 418833	Oct. 20 8:30 AM 277	1 & 2 Sec. 19, T8N, R4E, etc.
HUDZINSKI	Judy A.	Robert J.	Thorp Finance Corporation	Mortgage 419289	0ct. 25 8:30 AM 883	
IVAM, Est.		Russell G.	Margaret L. Hvam	Cert. Term. 419291 W. Deed	Nov. 10 1:25 PM 603 1977 Nov. 10 1:25 PM 605	
MAVH		Margaret L.	Leburn Y. Coons, etux  IaValle Telephone	W. Deed 419316	1977 121	Cert. Survey No. 631 rec. Vol. 3, page 631. Pt.
HYSLOP, etal	Blair E. Barbara Ruth		Cooperative, Inc. Baraboo Federal Savings	W.Deed 419449	Nov. 14 8:30 AM 650	lots 7,8 Blk. 1 Christian Hennenberg's Add. Vill. La
HUNT .	Harry T.		and Loan Association	Mortgage 421158	Nov. 17 10:30 AM 824 1978 124 Feb. 15 3:00 FM 415	Pt: NW <sup>1</sup> Sec. 26, TllN, R7E, Tn. Merrimac, etc
HUBATCH	Kenneth J.	Mary Kay	The Baraboo National Bank Western Federal Savings	421257	1978   124	
HUDZINSKI	Judy Ann Juliann C.	Robert James	•	Mortgage 421878 Q.C.Deed	Feb. 20 10:30 AM 622 1978 125 Mar. 17 4:15 PM 529	
HUDZINSKI	Anthony P. Juliann C.		Dean Frank Rohde, etux	421879	1978   125	
HUDZINSKI	Anthony P.  Juliann C.		Bernard L. Ziegler, etux	Q.C.Deed 421880	1978   125	
HUDZINSKI	Anthony Palianna C.		Bernard L. Ziegler, etux	Q.C.Deed 421881	Mar. 17 4:15 PM 531 1978 125 Mar. 17 4:15 PM 532	Pt: SWISWI Sec. 22, TI3N, R5E, Tn. Dellona, etc.
HUDZINSKI	Anthony P. Juliann C.		Robert L. Beyer, etux.	Q.C.Deed 421882	1978   125	
HUDZINSKI .	Anthony P.  Juliann C		Walter Schneider, Jr.,etw	421883	Mar. 17 4:15 PM 533	
HUDZINSKI .	Anthony P.  Juliann C		George Schultz, etux.	Q.C.Deed 421884	Mar. 17 4:15 PM 534	Pt: $SW_{\frac{1}{4}}^{\frac{1}{4}}SW_{\frac{1}{4}}^{\frac{1}{4}}$ Sec. 22, T13N, R5E, Tn. Dellona, etc.
HUDZINSKI	Juliann C Anthony P Juliann C.	**************************************	John Bassick, dux	Q.C.Deed 421885	Mar. 17 4:15 PM 53 1978 125 Mar. 17 4:15 PM 536	N. S. De Carrier V. C. C. Sp. T. Can common C. and Common Common C. S. De Carrier V. C. Carrier V. C. Carrier V. C. Carrier V. C. Carrier V. C. Carrier V. C. Carrier V. C. Carrier V. C. Carrier V. C. Carrier V. C. Carrier V. C. Carrier V. C. Carrier V.
HUDZINSKI	Anthony P.		George Schultz J. A. Verthein	Q.C.Deed 421934	1978 125	Pt: SWHSWH Sec. 22, Tl3N, R5E, Tn. Dellona, etc. Lots 19 thru 23 and Pt. Lot 24 First Add. Hyer's
HUNT, Etal	Alice D.		Construction Co., Inc, ets	422003	Mar. 21 11:30 AM 606 1978 Mar. 23 4:30 PM 713	Pt: $NW_{L}^{1}NE_{L}^{1}$ & $NE_{L}^{1}NW_{L}^{1}$ Sec. 16, T13N, R6E, Vil.
HUCAL, Etal	Mary Ellen, R. Patrick	Maria Margaret C; T Mary Alice; T	Joseph Zapuchlak, etal mothy P. momas M. ncy A. Wilfred E. Bowar	W. Deed 422185		Lake Delton, etc.  Lot 2 Lazy Acres Sub. in Tn. Merrimac being Pt: Frac. 5 Sec. 9-19-7
HUMPAL	B. Ruth	Raymond P. N		422429	1978         126	Lot 4 Cedar Knoll Sub. Tn. Greenfield
HUNT .	Harry T. Janice	Modlow (By. Cdn	Mark C. Turrel, etux  Philip G. Zimmerman, etu	W. Deed 422631 x W. Deed	Apr. 13 9:00 AM 496 1978 126 Apr. 19 3:00 PM 785	Lot 26 First Add. Happy Acres Sub. in
HUTCHINSON			The First National Bank an	422815	1978 127	Lot 10 Blk 4 Case's Sub. City Baraboo
HULTGRENHUBER	Alan D.,Sr. Josephine K.	Rose I.	Trust co. of Baraboo Genevieve C. Kohlman, eta	Mortgage 423174 W. Deed	Apr. 28 3:05 PM 90 1978 127 May 12 8:30 AM 636	Lots 2 & 3 Blk 1 W.H.Jacob's Sub. Vil. Prairie du Sac (Pt: $NW_{\perp}^{\parallel}SE_{\perp}^{\parallel}$ Sec. 1-9-6)
HYZER	Kathleen D. Gary R.		Thorp Finance Corporation	423291 Mortgage	1978 May 17 1:10 PM 799	
HUCAL, Est.		Petro	Maria Hucal	423310 Amend. Cert. Term. 424628	1978   127 May 18 8:30 AM 825	Pt: $NW_{4}^{1}NE_{4}^{1}$ & $NE_{4}^{1}NW_{4}^{1}$ Sec. 16, T13N, R6E
HULTGREN	Allan D.	Rose Irene	Gary C. Redlin	W. Deed	1978   129   July 7 4:00 PM 911	Lots 4 & 5 Blk. 5 Case's Sub. City Baraboo
HYLAND	and a second of the control of the c	Maude	Martin D. Horkan	424804 W.Deed 424995	1978   130 July 17 8:25 AM 202	Pt. lot 2 Blk. 2 Peck's Add. City Baraboo.
HUBBARD, Est. by Per	c. Rep.	Mae	William B. Wagner, Sr.,et	x W.C.Deed	A CONTRACTOR OF THE PROPERTY O	Pt: Lot 3 Blk 8 Titus' Add. City Reedsburg
HUDZINSKI	Albert A. Joseph P.	Raymond F.	Robert James Hudzinski	425580 Q.C.Deed	1978   131 Aug. 14 3:50 PM 357	$S_{2}^{\frac{1}{2}}SW_{\frac{1}{4}}^{\frac{1}{4}}NW_{\frac{1}{4}}^{\frac{1}{4}}$ Sec. 28, T13N, R5E, Tn. Dellona
HUDZINSKI	Juliann C. Anthony P.	Ì	Robert James Hudzinski	425581 Q.C.Deed	1978 Aug. 14 3:50 PM 358	$S_{2}^{1}SW_{4}^{1}NW_{4}^{1}$ Sec. 28, Tl3N, R5E, Tn. Dellona
HUDZINSKI	Juliann C. Anthony P.		Raymond F. Hudzinski	425582 Q.C.Deed	1978 Aug. 14 3:50 PM 359	$E_{2}^{1}NW_{4}^{1}SW_{4}^{1}$ Sec. 28, Tl3N, R5E, Tn. Dellona
HUDZINSKI '	Joseph P. Albert A.	Robert James	Raymond F. Hudzinski	425583 Q.C.Dee	1978 1 Aug. 14 3:50 PM 360	$E_{2}^{1}NW_{4}^{1}SW_{4}^{1}$ Sec. 28, Tl3N, R5E, Tn. Dellona
HUDZINSKI	Albert A.	Raymond F. Robert James	Joseph P. Hudzinski	425584 स.C.Deed	1978 Aug. 14 3:50 PM 361	$W_{\frac{1}{2}}^{\frac{1}{2}}NW_{\frac{1}{4}}^{\frac{1}{4}}SW_{\frac{1}{4}}^{\frac{1}{4}}$ Sec. 28, Tl3N, R5E, Tn. Dellona
HUDZINSKI	Juliann C. Anthony P.	A	Joseph P. Hudzinski	425585 Q.C.Deed.	1978   131 Aug. 14 3: 50 PM 362	$W_{\frac{1}{2}}^{\frac{1}{2}}NW_{\frac{1}{4}}^{\frac{1}{2}}SW_{\frac{1}{4}}^{\frac{1}{2}}$ Sec. 28, T13N, R5E, Tn. Dellona
HUDZINSKI	Joseph P.	Raymond F. Robert James	Albert A. Hudzinski	425586 Q.C.Deed	1978 Aug. 14 3:50 PM 363	$N_2^1SW_4^1NW_4^1$ Sec. 28, T13N, R5E, Tn. Dellona
HUDZINSKI	Juliann C. Anthony P.	· · · · · · · · · · · · · · · · · · ·	Albert A. Hudzinski	425587 Q.C.Deed 426155	1978 Aug. 14 3:50 PM 364 1978	N2SW1NW1 Sec. 28, T13N, R5E, Tn. Dellona Lot 6 Sanders Sub. City Reedsburg in SE1SE1 Sec.
HUFF	Howard E.	. A MARIONOGANIA (MITOROGONIA MARIO) A A FRANCIS	Maria I. Hooker .	W. Deed.	Sep. 7  8:30   AM   280	3, Tl2N, R4E
HYSLOP, etal	Kathleen D.	Thomas R	Walter C. Nadolny	426312 Land Cont. 427016	1978 132 Sep. 12 2:12 PM 502 1978 133	Iot 1 Certified Survey No. 740 rec. Vol. 3, page 740 loc. SWINE4, Sec. 2-10-7 Vill. Merrimac.
HYZER	Gary R.	Shirley J.	Thorp Finance Corporation	Mortgage 427180	Oct. 13   3:45   PM   561	Pt: Lot 8 Mott's Second Add. City Reedsburg Lot 1 Cert.Surv. 431 Vol. 2 Page 431 in Pt: Frac.
HUEBEL .	control accommunication accommunication of all distributions of a minimum or	. Richard E.	Phillip E. Kucher, etux	W. Deed 427639	1978 133 Oct. 20 3:45 PM 827 1978 134	
TUELSEMANN		Patricia	Erich Huelsemann	Mortgage. 427709	Nov. 7 4:22 PM 542	Lots 15 & 16 Blk 19 Turner & Grubb's Add Vil. Sauk
HUELSEMANN	Erich R.	Martha	Patricia A. Huelsemann	Q.C.Deed 427728	1978 Nov. 13 8:30 AM 636 1978	Add. Vill. of Sauk City.
HYSLOP	interiori astronominintere con in antimona con con conserva e con con con con con con con con con con	Dr.William T.		Q.C.Deed 428885	Nov. 13 10:30 AM 659	Christian Henneberg's Add. to Vil. LaValle.
HUFFMAN	Fred	Silvie	David L. Miller .	W. Deed 428987	Jan. 3 11:30 AM 654	Pt: $SE_{\frac{1}{4}}^{1}SW_{\frac{1}{4}}^{1}$ Sec. 32, Tl2N, R4E
HUBBARD	Harold D.	Marie M.	Ronald K. Fernald, etux	Land Contr		

aValle.

I.	> LOCATE	NAME	BY	REFERENCE	то	KEYTABLE	IN	FRONT	OF	THIS	SECTION.

FAULTLESS RECORD INDEX	GRANTOR				DATE	OF F	RECEPTIO	N		
SURNAME	GIVEN NAMES A TO K	GIVEN NAMES L TO Z	GRANTEE	1. NO. OF INSTRUMENT 2. KIND OF INSTRUMENT	MONTH	DAY	HOUR	PART OF DAY	1. BOOK 2. PAGE	DESCRIPTION OF LANDS
HYZER	Kathleen D. Gary R.			430517 Mortgage		2	9:45	АМ	139 200	Pt: Lot 8 Mott's Second Add. City Reedsburg
HYER	Duane .		General Telephone Company of Wisconsin	_430720 Easement		11	2:20	PM	139 478	Pt. W2SW4NW4, Sec. 3-10-6 Town Sumpter.
HUIZINGA, Estate			Jacqueline_RFaustAnd			20_	1:45	PM.	139 781	Pt. NW <sup>1</sup> SE <sup>1</sup> , Sec. 4-10-7, etc.
HUDSON, Estate	Eula		Theron A. Hudson	431289 Dom.Letters		_7_	8:30	AM	140 366	Domiciliary Letters - See Record.
HUEBSCH	Joyce J. James E.		United States of America, Farmers Home Administration	431326 n Mortgage	1979 May	8_	8:10	AM_	140 419	$SW_{\mu}^{1}NE_{\mu}^{1}$ ; $SE_{\mu}^{1}NE_{\mu}^{1}$ ; $NE_{\mu}^{1}SE_{\mu}^{1}$ , $Sec. 27-11-3$ ; $SW_{\mu}^{1}NW_{\mu}^{1}$ , $Sec. 26-11-3$ .
HYER		Shirley M.	Western Federal Savings and Loan Association	431341 Mortgage	1979 May	_8_	9:40	AM .	140 450	Unit No. 10 Canterbury Courts Condominium.
HUFFMAN	Darlene I. A	] 1t	Bank_of_Spring_Green	431451 Mortgage	1979 May	11.	.8:30	AM	140 598	Pt. NE <sup>1</sup> / <sub>4</sub> NW <sup>1</sup> / <sub>4</sub> , Sec. 7-8-4, etc.
HUFFMAN	Darlene I. A		Bank of Spring Green	431541 Mortgage		16.	8:30	АМ	140 714	Lot 6, pt. lot 5 Blk. 5, Post & Hoxie's Add. Vill. Spring Green.
Po HUDSON,_Estate_by/	ersonal Repres	entative	Samir_Chehade, etux	431542 P.R.Deed		16.	8:30	AM.	140 716	Land in Sec. 18-8-4 Vill. Spring Green.
HUDZINSKI	Juliann C. Anthony P.		Bernard L. Ziegler, etux	431993 Q.C.Deed	1979 June		8:30		141 521	Pt. SE4SW4, Sec. 22-13-5 etc.
HUDZINSKI	Juliann C. Anthony P.	e and the responsible of produce the same of the same	Bernard L. Ziegler, etux	431994 Q.C.Deed	1979 June	_4_	8:30	AM.	141 522	Pt. SE <sup>1</sup> <sub>4</sub> SW <sup>1</sup> <sub>4</sub> , Sec. 22-13-5 etc.
HUMBERT	Arthur	Margaret	Michael J. Gendusa	432039 W.Deed	1979 June	_5_	10:50	AM	141 588	Lot 1 Indian Heights Sub. loc. Gov!t lot 6, Sec. 10-10-7 Town Merrimac.
HURT, etal	Esther L.		James A. Zimmerman, etux	432104 Q.C.Deed		_8_	11:30	АМ	141 683	Lot 9 Blk. 1 Paddock's Add. City Baraboo.
HUTCHENS	Homer	Rachel	Statewide Housing Partners	432388 W. Deed	1979 June	19	3:45	PM	142 138	Pt. $SE_{4}^{1}NE_{4}^{1}$ & $SW_{4}^{1}NE_{4}^{1}$ Sec. 10, Tl2N, R4E
HUESTON		William J.	Sauk County	432544 Hwy.Convey	1979 June	26	1:05	PM	142 349	Pt. $SW_{\overline{4}NE_{\overline{4}}}^{1}$ , Sec. 19, T13N, R6E, Town Delton.
HUGHES		Rosemarie A. Michael P.	M C Services, Ltd.	433042 Mortgage	1979 July	20	11:00	AM	143 192	No lots 1 & 2 Blk. 2 English's Add. City Barab
HUEBEL	A management apparent pass of motors were its set of the set of th	Shirley J. Richard E.	The State Bank of Wonewoo	433966 Mortgage	1979	•	8:30		144	Pt. $E_{2}^{1}NW_{1}^{1}$ Sec. 6-13-3 and Pt. $E_{2}^{2}SW_{1}^{1}$ Sec. 6-13-3
HUSTEDT	AND A COMPANION OF THE RESERVE OF TH	William	Lawrence F. Stieve, etux	434017 W. Deed	1979 Aug.				756 144 823	Pt. NW4SW4 Sec. 36, Tl2N, R6E
HUBSCHMAN	Jorgen		Chester E. Busse	434209 W. Deed	1979 Sep	6	2:2		145	Lot 86 Plat of North Add. Yellow Thunder Valle
HULBERG	Bernice C. James A.	w - Makhamma Astrongamoglotholdarin agarinkasi sakatribidahing-process	Johnnie I. Ellegood, etux	434351 W.Deed	1979	12	11:40		145 371	Sanelswi sec.19.T12N.R4E.
HUEBSCH, etal	Joyce J. James E.		Wis. Dept. of Agriculture,	434367	1979		8:30		145 395	SWLNEL & SELNEL & NELSEL, Sec. 27, Tlln, R3E. SWLNWL, Sec. 26, Tlln, R3E. Pt. NWLNWL, Sec. 26
HULBERG	Bernice C. James A.	E DE LOUIS DE CHESTRES PRESIDENT PRESIDENT POP ARTICULAR CHESTRES VALUE	Trade & Consumer Prot., et	434484 _	1979	ĺ			145	Lot 1 Cert. Survey No. 944 rec. Vol. 4, page 9
HULTGREN	Debra M. David W.	AND M JOS PHINTERSON CONTRACTOR CONTRACTOR AND S T IN MANY AND SOME S	The Reedsburg Bank	Mortgage 434602	1979	-	10:00		571 145	pt. NWHNEH, Sec. 30-13-5 Town Dellona.
HUDZINSKI	Juliann C. Anthony P.	ne on programmental constitution and make the design broken meets as a palets	George Schultz, etux	Mortgage 434809 Q.C.Deed	1979		3:50 1:45		750 146 98	Lot 11 Blk. 3 Crawford's Add. City Baraboo.  Pt. SE \$\frac{1}{4}\$SW\$\frac{1}{4}\$, Sec. 22, T13N, R5E etc.
HUDZINSKI	Juliann C.	AND PROBLEM AND THE REAL PROPERTY OF STREET, AND ADDRESS OF THE STREET, AND		434810	1979		1:45		146	Pt. SEuswu, Sec. 22, T13N, R5E etc.
	Anthony P.	Martha C. Raymond J.	John Bassick, etux Ronald L. Chaput	Q.C.Deed 434955 W. Deed	1979		2:05	PM	99 146 328	Pt. $SE4SW4, Sec. 22, TISN, RSE etc.$ Pt. $SW_{4}^{1}NW_{4}^{1}$ Sec. 8, TION, R7E, Tn. Merrimac
USEBO	Ida V. Donald Paul	Raymond 9.		435191	1979			'	146	NEIGHI GUIGEL GELGEL MULGEL GUINEL
HUMMEL	Barbara Ruth		Farmers & Citizens Bank Farmers & Citizens Bank	C.R.E.S.Ag 435288 Mortgage	1979	Ī	2:10		673 146 820	Pt. NE <sup>1</sup> / <sub>4</sub> NW <sup>1</sup> / <sub>4</sub> Sec. 26-11-7, Tn. Merrimac
HUNT	Harry T.  Donald W.	Winninia C		435701	1979		1		147	
HUGHES HUFFMAN,	Darlene I	Virginia S.	James L.Christensen, etux Leonard C Heber	W.Deed 436046 Part Rel Esr	1979		8.30	1 1	495 148 101	Pt. NE <sup>1</sup> <sub>4</sub> SW <sup>1</sup> <sub>4</sub> Sec.8,TllN,R3E.  Volume 385 of Deeds on page 129
			State of Wisconsin Depart.	436241	1979				148	$SE_{\mu}^{1}SW_{\overline{\mu}}^{1}$ Sec 16; $NE_{\mu}^{1}NW_{\overline{\mu}}^{1}$ ; $NW_{\mu}^{1}NW_{\overline{\mu}}^{1}$ ; $SE_{\mu}^{1}NW_{\overline{\mu}}^{1}$
HYZER, EtalHUNTINGHOUSE	_Doris_N	Robert L Richard G	ment Agri Trade, etc, etal  Margy A Huntinghouse	Farm Pres 436470 Q C Deed	1979	28	8:30 8:30		416 14 <b>8</b> 737	Sec 21 T12N R4E  Lot 22 Lazy Acres Sub Tn Merrimac
UFF	Howard E	Marian P	Russell E Ihlenfeld, etu	436688	198	þ	11:30		149	1 1 1 1 1 1 1 1 1 1 1 1 1 1 1 1 1 1 1
HUBSCHMAN	Jorgen	Mar Tall I	Chester E Busse	436713 Land Cont	1980		2:15	''	149	Pt NW SW & NE SW Sec 35 T13N R4E Tn Winfield Lots 71 thru 84 incl West Add Yellow Thunder V. Sub. Lots 85 thru 95 incl North Add, etc.
UMMEL	Ida V Donald Paul	80 - 10 - 10 - 10 - 10 - 10 - 10 - 10 -	Farmers & Citizens Bank	436828 Mortgage	198	þ	8:15		149	Lot 2 Sauk City Industrial Park Vil. Sauk City Cert Surv 884 Vol 4 Page 884, etc
HUDZINSKI	Juliann C Anthony P		Dale E Hudzinski	437037 W Deed	1980	1			149	Undivided 1/6 int in $NW_{\overline{4}}^{\overline{1}}SW_{\overline{4}}^{\overline{4}}$ Sec 22 T13N R5E w/Pt $SW_{\overline{4}}^{\overline{1}}SW_{\overline{4}}^{\overline{1}}$ Sec 22 T13 R5E
MUDZINSKI	Androny F	Robert James	Anthony P Hudzinski, etal	437188	1980 Feb	7	2:30	'	150	S\frac{1}{2}SW\frac{1}{4}NW\frac{1}{4} Sec 28 T13N R5E
UDZINSKI	Julia Ann Anthony P	ROBELLO GAMES	Robert James Hudzinski	437304 Satn	1980		2:45		150	Reel 150 Image 22
dzinski	Robert James		Anthony P Hudzinski, etux	437305 Q C Deed	198 <b>0</b> Feb	1	2:45		150	$S_2^1 S_4^1 NW_4^1$ Sec 28 Tl3N R5E Tn Dellona
UDZINSKI	Juliann C Anthony P	E as an elition A scientific flow. E o . Again, and Armedical Sent state state of Compensational Sentence of the	Dale E Hudzinski	437306 W Deed	1980		3:30	† <i>'</i>	150	Undivided 1/6 int in Pt NW <sup>1</sup> <sub>4</sub> SW <sup>1</sup> <sub>4</sub> Sec 22
		V Ctombon	Wisconsin River Developmen		1980 Feb		8:30		150 201	Volume 5 of Lis Pens on page 269 and Volume 5 Lis Pens on page 277
UNT, Etal Int.Ptff	Doris N	V Stephen Robert L	Corporation, etal Dfdts State of Wisconsin Depart	437568	1980	),			150 610	$SE_{\mu}^{1}SW_{\mu}^{1}$ Sec 16; $NE_{\mu}^{1}NW_{\mu}^{1}$ ; $NW_{\mu}^{1}NW_{\mu}^{1}$ ; $SE_{\mu}^{1}NW_{\mu}^{1}$ Sec 21
YZER, Etal	DOLTS M	Reka M.	ment Agri Trace, etc_etal Elizabeth K. Strachan	Farm Pres 438064 W. Deed	1980	31	8:30		151	T12N R4E $S^{\frac{1}{2}}$ Lot 7 and $S^{\frac{1}{2}}$ W $^{\frac{1}{2}}$ Lot 6 Blk 1 Warren's Second Sub City Baraboo
THE T IN A SECOND STATE	Joyce J.	INGRA PI	State of Wisconsin Depart	438427	1980		1:25	!	152	SWINEI Sec 27, Tlln, R3E; SEINEI & NEISEI Sec.
WEBSCH , Etal	James E. Barbara Ruth		ment of Agri.Trade,etc,eta	439181	1980				153	TllN, R3E, etc.
HUNT	Harry T.		Devil's Doorway, Inc.	W. Deed 439309	June 1980				277 153	Pt. NW1, Sec. 26, TllN, R7E Town Merrimac, etc
HUTCHINSON	Audrey Debora L.		Bank of Wisconsin Dells State of Wisconsin Depart		1980	<b>)</b>	1		436 153	Pt. $NW_{\downarrow}^{1}NE_{\downarrow}^{1}$ Sec 5, Tl2N, R6E, Tn. Delton Lot 1 Cert. Surv. 464 Vol. 3 Page 464 in $NW_{\downarrow}^{1}S$
HUFFMAN	Johnny Micha	F-1	ment of Veterans Affairs	Mortgage	June	19	9:45	AM	535	Sec. 19-13-6, Tn. Delton

~	RANTOR			N	D.4	05.5	RECEPTIO	<sub>IN</sub> I		
SURNAME	GIVEN NAMES A TO K	GIVEN NAMES L TO Z	GRANTEE	1. NO. OF INSTRUMENT 2. KIND OF INSTRUMENT	II	DAY		1 -	1. BOOK 2. PAGE	DESCRIPTION OF LANDS
IYER, Est. by Co-Per	.Rep. Ella E.		Duane Hyer, etux	439486 Per.Rep.Deed	1980 June	25	2:45	PM	153 689	$W_{\overline{2}}^{1}NW_{\overline{4}}^{1}SE_{\overline{4}}^{1}$ Sec. 28; $SW_{\overline{4}}^{1}SW_{\overline{4}}^{1}$ Sec 34, Tlln, R6E; $W_{\overline{2}}^{1}S$ & $W_{\overline{2}}^{1}SW_{\overline{4}}^{1}$ Sec 3, TlON, R6E
JNT		Mary E.	Duain Hunt	439745 W. Deed	1980	1	8:30	i i	154 141	Lots 1 & 2 Cert. Surv. 390 City Reedsburg
TTCHINSON, Etal	Clara A.		Clara Hutchinson, e tal	449009 W. Deed	1980	1	2:15		154	Assessor's lot 23 Vil. Plain
	Ida V.	A summarian and a summarian an	Farmers & Citizens Bank	441516	1980	r - commentence atom			157 61	Lot 2 Sauk City Industrial Park Vill. Sauk City, pt. lot 2 CSM #884, pt Lot 1 CSM #512, Vol. 3, P
MMEL	Donald Paul	Sandra S.	The state of the s	R.E.Sec.Agt 441606	1980		8:30		157	
RLESS		Michael J.	The Reedsburg Bank	Mortgage 441622	1980		10:25	]	157	Lot 99 Plat Buckhorn Properties.
DZINSKI	Judith A.		Robert Hudzinski	Q.C.Deed 441767	1980	<b>Þ</b>	2:40		306 157	Pt. NW4SW4, Sec. 22, Tl3N, R5E. Lot 17 Meister's Sub. Town Winfield,
FF	Howard	Marian Norma L.	The Reedsburg Bank	Mortgage 441997	0ct.	23	3:15	PM	507 157	Lot 17 Meister's Sub. Town Winfield, pt. NE4SW4, Sec. 35-13-4.
LTERSTRUM	мет четомного принцента пр	Melvin C. Rosemarie A	Donald D. Corning, etux	W.Deed 442006	Nov. 1980	_5	.9:30	AM	822 157	Pt. $NW^{\frac{1}{4}}NW^{\frac{1}{4}}$ , Sec. 36-12-6.
GHES	Tuliann C	Michael P.	r. Richard L. Lautenbach,			5	10:45	AM	838 158	Pt. lots 1 & 2 Blk. 2 English's 2nd Add. City Ba
ZINSKI	Juliann C. Anthony P.		Walter Schneider, Jr., et	ux W.C.Deed	11 -	10	10:50	AM	22	Pt. $SE_{+}^{1}SW_{+}^{1}$ & $NW_{+}^{1}SW_{+}^{1}$ & $SW_{+}^{1}SW_{+}^{1}$ Sec 22, T13N, R5E.
MEL	Elizabeth	Lucetta L.	Norman Amonson	442445 PowerAtty, 442686	Nov. 1980	28	12:30	PM	158 733 159	Power of Attorney - See Record.
INES	e considerar dell'era cammanha en ensamanha ena camman della considerar accus en a cons	Robert K.	The Reedsburg Bank	Assign.L.C.	Dec	11	8:30	AM	192	Reel 118 Image 587
ZINSKI	Joseph P.		Monona Grove State Bank	442739 Mortgage	Harry Co.		8:30	АМ	159 307	$W_{2}^{\frac{1}{2}NW_{4}^{\frac{1}{2}SW_{4}^{\frac{1}{2}}}$ Sec 28, Tl3N, R5E, Tn. Dellona
SCHMAN, etal	Jorgen		Daniel G. Hovland, etux	442822 Land Cont. 442963	1980 Dec.	19	8:30	AM	159 434	Lot 51 Yellow Thunder Valley Sub. Tn. Delton.
IAN, Etal	Audrey V. Ernest S.		Elizabeth H. Evenson, Etal						1	First Amendment to Original Declaration of Northridge Square Condominium
				· ·			•			
					<u> </u>					
	THE THE THE THROUGH PART AND AN AN AND AND THE PART AND A SECOND	A WINDOWS NEW VERSONS WASHINGTON MACHINES AND MACHINES AN								
	t shifteentham bittee on many ar on one 12 year on one on commence								,, ,, ,, ,, ,, ,, ,, ,, ,, ,, ,, ,, ,,	
									•	
	- open camenage square announcement and appropriately the raw (may me no	al manu campus s com adans scorne nor no seu o re nel nel materiales communes		PARAMETER OF COMMERCIAL ST. COMMERCIAL COMMERCIAL COMMERCIAL COMMERCIAL COMMERCIAL COMMERCIAL COMMERCIAL COMMERCIAL COMMERCIAL COMMERCIAL COMMERCIAL COMMERCIAL COMMERCIAL COMMERCIAL COMMERCIAL COMMERCIAL COMMERCIAL COMME						
	and a second state of the	and Annual and also allow their result military constitutions and beautiful and beauti					···			
				matter of a row of a row of an all a selection of the sel	· · · · · · · · · · · · · · · · · · ·			~ ~ ***********	, w	
	WHEN THE COMPANY WE ARE A THE ASSESSMENT WHEN THE PROPERTY AND A THE ASSESSMENT WHEN THE PROPERTY AND A THE ASSESSMENT WHEN TH	The second decision and it was retained by a special configuration of the		**************************************						
•	en en en en en en en en en en en en en e			And the second s						
		,		November of the control of the contr						
	, , , , , , , , , , , , , , , , , , ,	,			/-				****	
		t and the second	,	- 10 0000 810 100 1					1 p. 1 00.	
THE PERSON THE THE SECOND SECO	) <u>majotarra papa quem um mateminos emanigations sud mandridan there seu en 100 feb febr (100</u>	e i nee deen e more montaneerskelderskeld stade skoolen had special skoolen stade stade stade stade stade stade	A company of the control of the cont	AND A TO ANY COLOR AND RESISTENCE AND AND A MARKETS OFFER AND AND AND AND AND AND AND AND AND AND					*	
is de diche di Colo Michiel anche contacta con acquire proprie success a real monte contacta con contacta conta									- 10-2000 1000 1000 1000 1000	
tootheensternationapus propositionistimaatiens 4004 hoosternationabuseus	AMERICANINA WHICH SPACES AND AND AND AND AND AND AND AND AND AND	. Martin chan and at these a pas settled communication depositions and at					' .		-	
		· manna saanna a / a / a / aman / / a / a / a / a						 		
d	t the integral train index forms of a way day to the to the total a	A THE LEWIS COMMUNICATION AND THE PARTY.		CONCENSION PROGRAMMENT AND ADMINISTRATION OF A STATE AND ADMINISTRATION OF A STATE AND ADMINISTRATION OF A STATE AND ADMINISTRATION OF A STATE ADMIN			• • • • •			
		19 - The silt reason accommon management and a second accommon more development between the second accommod acc		W S S S M STEE W S JANUARY TO STATE OF	· · · · · · · · · · · · · · · · · · ·			·		
nontrollande garagana y y y sa star e es estante es encentral en encentral en		Mar MAN, 100 ar y y 170 to 300 (1000) (100 to 200 t		- Manual Companies					-	
Militarian was also annotate that a see a summation when he has been proportion for the statement.	III III III y y y a la cin cu co contrationación no com e a que y y									
	Spanning in the authorities of the party fill statistics		•	AMERICAN AND AMERICAN SHOW A AREA SHEET AND AND AND AND AND AND AND AND AND AND						
allow difficultive bridge of the second seco	11900000111000 B			Management and the control of the co			,		AND COMPANION AND A ST. P.	
	A MARKAGAN WAR A PART OF THE PROPERTY OF THE PROPERTY AND ADMINISTRATION OF THE PROPERTY OF THE PROPERTY AND ADMINISTRATION OF THE PROPERTY OF	- Marke and and and and an angular of the first transfer for a				,				
							A CONTRACTOR AND A CONT	· ••••••••••••••••••••••••••••••••••••	COME OF MATCHES AND MATCHES AND THE	
								·		
_										
		<u> </u>								
							· · · · · · · · · · · · · · · · · · ·	**************************************		
						ı				
The state of the s			* Company of the Comp				er eet aanet mee aanetaat			

LER CO., MILWAUKEE Y-88384 DATE OF RECEPTION 1. BOOK NO. OF INSTRUMENT DESCRIPTION OF LANDS GRANTEE GIVEN NAMES GIVEN NAMES 2. PAGE SURNAME KIND OF INSTRUMENT HOUR L TO Z а то к Part SEASWA and SWASWA Sec. 26, and NEANER Sec. 34, 351281 Hwy.Conv. 1966 331 Hildred Chester Sauk County IHDE Aug. 11 | 10:00 AM All Tl2N, R3E; Part SW4SW4 Sec. 26, Tl2N, R3E. 495 Hildred 352011 1966 332 IHDE Chester Part  $SE_4^1SW_4^1$  Sec. 26, T12N, R3E; Wis. Power & Light Co. Easement 8:30 AM Sept. 130 1966 352368 Evelyn M. Leslie H. INMAN Millard Harding Jr. etal Part Lot 13 Block 16 Moore & Drowns Add-Baraboo. 3:50 PM 234 26  ${ t L_{ullet} Cont_{ullet}}$ Oct. The Farmers State Bank 356747. Pt: NW4 SW4 SW4 SW4 Sec. 27, T9N R3E Tn.Spring Green 1967 of Spring Green Wolfgang IAUSLY Christa Pt: SE4 SE4 Sec. 28, T9N R3E In Spring Green Mortgage\_ Sept 26 8: 30 AM XXXXXX XXX . Ish xahranarakxaxaxeana MXXXXXX INVINYXX tol YMXKKYMYX Øet. KXX 341 357802 W.Deed 1967 Kara Lee 8 9:15 NE SW Sec. 14, Tlln, R6E; ETC..... IRWIN, Etal George A. Wandrey etux Dec. 358163 1968 244 The Baraboo National Bank Jan 9 3:45 PM Pt: NW NW Sec. 36, Tl2N R6E City of Baraboo John D. Mortgage 161 [MRAY Penny A 358677 1968 244 Volume 147 of Mortgages on page 297
Part № Lot 1, Block 4, W.H. Jacob's Sub., City of Feb. INGEBRITSON Ben\_A. Myrtle\_F. Reuben T. Prothero, etux Satn. |21 | 1:45 PM | 487 359267 Kara Lee 245 Baraboo National Bank Mortgage James J. IRVIN Apr. 9 4:10 PM Baraboo, being part Sec. 36-12-6; Baraboo Federal Savings 360241 1968 246 June 17 4:00 PM INGHAM Harl E. Norma J. and Loan Association Mortgage 192 Lot 60, Warren Park, Add. to City of Baraboo. 246 1968 360695. Bank of Prairie du Sac 15 2:00 PM 502 Outlot 10, Gruber's Grove. ICE Ann Marie Ronald E. Mortgage July 248 Iot 2 in Cert. Survey #34; pt. NW2 NE2, Section 12, T 13 N, R 3 E, Town of LaValle, Sauk Co. 1968 362042 191 346 ICENOGLE Leonard Robert Lake Redstone Dev. Corp. Sept. Jeanne M. Mortgage\_ 362305 10 9:50 AM Oct. INMAN, Etal Viola L. Harold F. Leindorff, etux 472 Lots 3 & 4, Block 13, Original Plat, Vil. Pr. DuSac. Q.C.Deed 347 216 1968 362806 Lot 60, Warren Park Addition, City of Baraboo.
Lot 9, Certified Survey Number 50;
Lot 8, Cert. Survey Number 49, ETC.... INGHAM Harl E. Norma J. Virgil J. Kasper, etux W. Deed Nov. 7 9:50 AM 249 209 362963 1968 Lake Redstone Dev. Corp. IUNGERICH 18 | 8:00 Stevan Fanny B. Mortgage  $Nov_{\bullet}$ Undivided 1/6 Interest: 348 363788 W. Deed 1969 31 2:10 PM 377 Part SW | NW | Sec. 28-12-5; Helen Nature Conservancy, Inc. Jan. Parts of Lots 7, 8, 9, Block 11, South of Chicago 364912 1969 IRONMONGER City of Baraboo 685 John H. W.Deed 30 11:00 MA & NWirn Railway Track, Barabog, Old Plat; East 117 feet of N 1/2 of Lot 1, Block 4, W. H. Apr. 366567 351 658 Kara Lee 1969 IRWIN James J. Edward H. McCollow, etux W.Deed Aug. 13 9:25 AM Jacob's Subdivision, City of Baraboo. Lot 7, N 30' Lot 6; Lot 11, S Lot 12, Block 5, Original Plat, Vil. of Prairie du Sac. 353 186 1969 367666 Myrtle INGLES Frederick G. Steckelberg Oct. 31 9:30 L.Cont. 368895 Esmt• Part: Wane SE4 Sec. 4, Tlln, R3E; 1970 351 520 Gen. Telephone Co. of Wis 20 8:30 THDE Albert Virginia: AM Feb. 9 8:30 AM 677 Hildred M. 1970 369077 IHDE Chester E. Gen. Telephone Co. of Wis. Esmt. Part NE NE Sec. 34, Tl2N, R3E; Mar. 1970 37.0204 ...356 Melissa\_Jane\_ W.Deed 312. Wa Ela SW4 Sec. 18, T13N R5E Town of Dellona William P. Schmitz, etux 22 2:35 PM May\_ 375336\_\_\_\_\_ 1971 Mortgage June 261 61 Pt: NW SW 4, SW Sec. 27, T9N, R3E, Town of Spring Green. Pt: SESE Sec. 28, T9N, R3E, Town of Spring Green. 1 8:30 AM IAUSIY. Christa Wolfgang Bank of Spring Green Branigar Lake Properties Catherine K.= .378006. 1971 .263 Edwin A. Ava M. Lot 446 Summit Add Branigar's Dutch Hollow Lake Sub. IRLAND Mortgage 378664 Oct - 1971 \_9:20|-AM -669. of Wisconsin, -- nc. IRISH Deane W. 614 Mary Elizabeth Claude Chatelain, etux and Cont Nov Pt: SW Sw Sec. 36. 366 647 379564 Q.C.Deed 1972 INGRAM Linda J. Regina A. Kroener, etal 24 8:30 AM Lot 24 Robin Addition to Lake Redstone Sub., etc. Mortgage: of William P. Schmitz and Patricia A. Jan. 380280 367 1972 Ord.Sum.Assign.Mar.21 11:25 AM Schmitz Volume 256 Page 77. 536 ISON, Estate Melissa James Ison, Etal Millard Harding, Jr., etux W. Deed 1972 Oct. w/exceptions 371 537 10 3:55 PM INMAN Evelyn M. Leslie H. Lot 13, Blk. 16, Moore & Drown's Add. City Barabook atherine K. .385900. 1972 Branigar Lake Properties TRIAND dwin A. 546. of Wisconsin, Inc. W.Deed Dec. 4 10:10AM Lot 446 Summit Add Branigar's Dutch Hollow Lake Sub. 386568 W. Deed Lot 8 Certified Survey No. 49 and Lot 9 Certified 1973 IUNGERICH 10 10:30 AM Fanny B. Alvin G. Simantel, etux Survey No. 50. etc. 391261 Anchor Savings and 1973 Loan Association Sept.12 9:00AM IRWIN Mortgage .571 Lot\_9\_Clemens\_Sub., Village of Prairie du Sac Eleanore Robert M. 1974 Wisconsin Power and 395509 | Rena B. 23 10:10 AM 373 Pt:  $NE_{4}^{1}SW_{4}^{1}$  Sec. 26, Tl2N, R6E, Tn. Baraboo INGERSOLL W. R. Light Company Easement May 396448 Q.C.Deed .1974 9:40 AM Lot 15 Bunting Add. to Lake Redstone Add.
Lots 7, 8, 9, 10, Clifford's Sub. to the Village 11 Frederick J. Iezzi July IEZZI Antoinette 396944 197 W. Deed Myrtle INGLES Bartley G. Mauch, etux 11:30 AM 728 of Prairie du Sac all in Blk 2 Aug. 398279 Satn. 284 544 1974 3:45 PM ISAACSON N. E. .E. Isaacson & Associates 25 Volume 282 of Mortgages on page 431 Oct. Nancy E. Western Federal Savings 398466 1974 Mortgage 398905 6 10:38 AM 688 Spencer J. and Loan Association Land in Mott's First Add. City Reedsburg-See Record IRVINE vov. 1974 269 Lot 2 Blk 9 City Reedsburg being Pt: SELINW 1 10-12-4 6 10:00 AM Norbert E. Mortgage Dec. Blanche V. Farmers & Merchants Bank ISAACSON 398989 1974 Lot 2 Blk 9 City Reedsburg being Pt:SE 1W 10-12-4 8:30 AM 321 388 13 ISAACSON Blanche V. Norbert E. Farmers & Merchants Bank Mortgage Dec. 401231 Appl. Trans Jt. Prop. 402247 197 May 27 11:40 AM 316 Vol. 258 of Deeds on page 335. IHDE , Estate Albert F. Virginia A. Ihde 1975 July 389 401 An undivided 1/2 interest in: Pt. lots 5,6,7,8, Blk. 45, Vill. Lake Delton, etc W.Deed 28 10:30 AM IHDE Vera Charlotte M. Sarrington 403118 1975 First Financial Savings 16 9:35 AM Mortgage 331 289 N. E. and Loan Association Sept 197 Pt:SETNWT Sec.11,T12N,R4E,City of Reedsburg, etc. Blanche ISAACSON. 403284 437 25 1:00 PM Volume 254 of Mortgages on page 486 Mrs. Myrtle Charles M. Horton, etux Satn. Sept. INGLES 407814 t Amended ert.Ltd.1 408365 Alice 16 1976 602 104 J. Frank mp.June 7 8:30 AM 1st Amended Cert. Limited Partnership-See IRWIN, Etal B M K M Properties 1976 637 Utility Easement - See Record June 30 8:30 AM N. E. City of Reedsburg Esmt. ISACCSON 409411 1976 106 Volume 256 of Mortgages on page 77 William P. Schmitz, etux Satn. Aug. 17 1:40 PM Volume 367 of Deeds on page 536. ISON, Etal Ronald 409411 1976 Volume 256 of Mortgageson page 77 106 Satn. Aug. 17 1:40 PM Volume 367 of Deeds on page 536 226 ISON, Est. by Spl. Adm., Etal Donald Ava M. William P. Schmitz, etux 411321 1976 109 Claude M. Chatelain, etux 158 Pt: SW SW Sec. 36, Tl2N. R6E W. Deed Nov. 19 9:10 Mary Elizabeth IRISH Deane W. \_AM

		LOCATE NAME BY RE	FERENCE TO KEYTAB	LE IN FRONT OF THIS SECTION.						H. C. MILLER CO., MILWAUKEE Y-88384 11	
	FAULTLESS RECORD INDEX	GRANTOR			1. NO. OF INSTRUMENT	DATE OF F	RECEPTION	4	1. BOOK		
	SURNAME	GIVEN NAMES A TO K	GIVEN NAMES L TO Z	GRANTEE	2. KIND OF INSTRUMENT	MONTH DAY	HOUR	PART OF DA	2. PAGE	DESCRIPTION OF LANDS	
			**- 7.0	Deals of Continue Coops	412231 Vontage	1977 Jan. 5	8:30	ΔМ	110 496	Pt: $NW_{\overline{4}}^{1}SW_{\overline{4}}^{1}$ , $SW_{\overline{4}}^{1}SW_{\overline{4}}^{1}$ Sec. 27, T9N, R3E, Tn. Spring Green. Pt: $SE_{\overline{4}}^{1}SE_{\overline{4}}^{1}$ Sec. 28, T9N, R3E	
	IAUSLY .	Christa	Wolfgang	Bank of Spring Green .	Mortgage 412973_	1977		1	111	Pt: $NW_{\overline{\mu}}^{1}SW_{\overline{\mu}}^{1}SW_{\overline{\mu}}^{1}SW_{\overline{\mu}}^{1}Sec.$ 27, T9N, R3E, Tn. Spring Green	n
	IAUSLY	Christa	Wolfgang	Bank of Spring Green .	Mortgage413433	Feb. 17	8:30	M	_597 	Pt: SE <sup>1</sup> <sub>4</sub> SE <sup>1</sup> <sub>4</sub> Sec. 28, T9N, R3E, Tn. Spring Green	
	ISAACSON, Est.	James R.		Carol A. Isaacson	Appl.Trans. 414392		2:20	PM	433 114	Volume 373 on page 33	as the professional desiration of the state
	ISAACSON		N.E.	N. E. Isaacson	Covenant	MAY 2	3:05		55	Lot 1 CSM No. 272 City Reedsburg	
	ICE		Ann Marie Ronald E.	Haakon P. Carlson, etal	417152   W. Deed	1977 Aug. 18	9:15	11	118 385	Outlot 10 Gruber's Grove	
		Douglas D.		Knutson Mortgages and Financial Corporation	417155 Mortgage	1977 Aug. 18	9:15	ΑМ	118 389	Lot 10 and Pt: Lot 11 Blk. 2 Vil. Merrimac	•
	IRELAND	Anne Vilas			417355	1977			118		
	IRISH	Charles R.		Richland Electric Cooperati	417593	Aug. 26			119	$SW_{\frac{1}{4}}^{\frac{1}{1}}NE_{\frac{1}{4}}^{\frac{1}{2}}Sec.$ 7, TllN, R3E, Tn. Washington	- A second - A second s
	IAUSLY	Christa Elaine S.	Wolfgang	Bank of Spring Green	Mortgage	Sep. 6	8:30	MA	74 119	Pt: SE <sup>1</sup> / <sub>4</sub> SE <sup>1</sup> / <sub>4</sub> Sec. 28, T9N, R3E, Tn. Spring Green	
	IBE	Clarence H.		David F. Cramer, etux.	W. Deed	Sep. 7	8:30	AM	130	Lot 60 Plat of Pineland Unit III Tn. Spring Grean	Company of the Compan
	INGERSOLL '	• .	Rena B. W. R.	The Baraboo National Bank			2:45	PM	120 106	$E_{2}^{1}$ pt. $NE_{4}^{1}SW_{4}^{1}$ , Sec. 26-12-6.	
	ISAACSON	·Blanche	N.E	Isaason Builders, Inc	418488 W. Deed	1977 Oct. 10	2:15	PM	120 I397	Pt: SEuNWu Sec. 11, Tl2N, R4E, City Reedsburg	
	IMHOFF	Helga C.		FirstFederal Savings	419159 Mortgage	1977 Nov. 4		1.	121 409	Lot 12 and N2 Lot 11 Block 9 Village of Sauk City	
<b></b>		Judith D.			419645	1977			122	Lot 15 Oriole Add. Lake Redstone Sub.	
	INGRAHAM	_John_D		The Reedsburg Bank ·	Mortgage 419889	1977	3 10:00		122		
	ISAACSON	Blanche V.	N.E	Farmers & Merchants Bank	Mortgage 419891	1977	3 10:30	- 1	122	Pt: Blk 12 & 13 Mott's First Add. City Reedsburg	
	ISAACSON	Blanche V. Anne Vilas	N.E.	Willard R. Gant, Jr., .etu	x W. Deed	Déc. 8	10:30	MA C	122	Lot 2 Blk 9 Orig. PLat City Reedsburg	
	IRISH	Anne Vilas Charles Rober	t	National Mutual Benefit	419905 Mortgage	Dec. 9	8:30	АМ	512	Pt. $SW_{4}^{\frac{1}{4}}NE_{4}^{\frac{1}{4}}$ & $NW_{4}^{\frac{1}{4}}SE_{4}^{\frac{1}{4}}$ , Sec. 7-11-3.	
	ILKKA, Est.	Harold J.	*	Irja Ilkka	421067 Cert. Term		8:30	ΛM		Lot 13 Blk 6 Post & Hoxie's Add. Vil. Spring Green	
	ingles	, <u> </u>	Myrtle	Frederičk G. Steckelberg	421419	1978	9:45		124	Lot 7 and Pt: Lot 6; Lot 11 and Pt: Lot 12 Block 5 Orig. Plat Vil. Prairie du Sac	
					422356	1978		1.	126		
	IHDE .		Lillian	City of Reedsburg Richland Center Federal	Esmt423315	1978	2_8:30		127	Pt: Lots 5 & 6 Blk 4 Titus Add. City Reedsburg  Lot 2 Block 1 Pine Oak Acres in $NE_{\frac{1}{4}}^{1}NW_{\frac{1}{4}}^{\frac{1}{4}}$ & $SE_{\frac{1}{4}}^{1}NW_{\frac{1}{4}}^{\frac{1}{4}}$	
	ILKKA	Harry J.		Savings and Loan Assoc. State of Wisconsin Depart-	Mortgage	May 18 1978	8:30	AM	831 127	Sec. 9-8-3, Tn/ Spring Green  Lot 2 Blk 1 Pine Oak Acres Sub. in NE LiNW Lin NE Linw Linw Linw Linw Linw Linw Linw Linw	
	ILKKA	Harry J.		ment of Veterans Affairs	Mortgage	May 18	8:30	AM	832	Sec. 9, T8N, R3E, Tn. Spring Green	
	ISAACSON	Blanche_V.	N. E.	Dale W. Suemnicht, etux_	424489_ W. Deed_	July 3	] 38:30	MA	721	Land in Block 12 and 13 Mott's First Add. City of Reedsburg	
	ISAACSON	Blanche V.	N.E.	Bernard M. Isaacson, etux	424511	1978 July 3		- 1	129	Pt: Lot 4 Blk 1 Mott's First Add. City Reedsburg	
-	a man an pron, Angeles mengangganggangganggangganggangganggangga	Barbara K. Bernard M		Western Federal Sa <b>v</b> ings	424512	1978			129	Pt: Lot 4 Blk 1 Mott's First Add. City Reedsburg	,
	ISAACSON			and Loan Association Commodity Credit Corporati	bn 101237	11 - 1	1 1	- 11			
	IRWIN	James	Michael	Sauk County ASCS	Fin.St. 429532	1978 Nov. 14 1979			701	Corn Crib, etc. NW <sup>1</sup> <sub>4</sub> NE <sup>1</sup> <sub>4</sub> Sec. 35, TllN, R5E, Freedom	
3	ŢMRAY	John D.	Penny A.	The Baraboo National Bank		Feb. 6	2:55	PM		Pt: NW\(\frac{1}{4}\)NW\(\frac{1}{4}\) Sec. 36, Tl2N, R6E, City Baraboo  Lot 9 Clemens Sub. Vil. Prairie du Sac in NW\(\frac{1}{4}\)SW\(\frac{1}{4}\)	
	IRWIN	Eleanor	Robert M.	Commonwealth Credit Union	Mortgage	Feb. 23	8:30	AM	176	Sec. 1, T9N, R6E	
	ISAACSON	Blanche	N.E	N. E. Isaacson, etal	430315 Rel. Esmt.		8:30	AM		Volume 389 of Deeds on page 472. Pt: SE <sup>1</sup> 4NW <sup>1</sup> 4 Sec.11-12-4, City Reedsburg	
	INDRE, etal	Karen K.	- angle account of	Roger W. Birdsill, etux	432231 W.Deed	1979 June 12	2:00	PM	141 860	Pt. SW1, Sec. 3-12-4.	
'		The state of the s	-	Wisconsin Physicians Servi Insurance Corp. of Madison	ce 434891	1979			146	Pt. NW1 NW1 Sec. 36, Tl2N, R6E, City Baraboo	
	IMRAY	John D. Esther D.	Penny A.	•	435641	1979			147		
	IHDE	Esther D. Donald A.	an automatica i sono sur fin e e formación surcivismo mater sur us	Town of Washington Western Federal Savings	W. Deed 436423	Nov. 13			398 148	Pt. $W_2^1 S E_{ij}^1 S e c$ . $3^{ij}$ , Tl2N, R3E Lots 1 & 2 Labansky Sub Tn Reedsburg in $N E_{ij}^1 S W_{ij}^1$ Sec 12-12-4	
	IMHOFF	Deanna L	William P	and Loan Association	Mortgage 436689	Dec 24	10:00	AM	676 149	Sec 12-12-4	
	IHLENFELD	Bonnie M	Russell E	The Reedsburg Bank	Mortgage	Jan 9	11:30	AM	120	Pt NWLSWL & NELSWL Sec 35 Tl3N R4E Tn Winfield	The transfer was as you appeared that I have being the day of the second
	IRELAND, Etal		Thomas K	Growth Realty Companies, eta	436941 al QCDeed	1980 Jan 24	8:00	AM	551	Pt $SE_{ij}^{I}SE_{ij}^{I}$ & $SW_{ij}^{I}SE_{ij}^{I}$ Sec 18 & $NE_{ij}^{I}$ & Gov Lots 1 & 2 Sec 19 & Gov Lot 6 Sec 20 T8N R4E Tn Spring Green	
	ISAACSON, Etal			Farmers and Merchants Bank	436981	1980		i	149	Subordination Agreement	0
				, i	437228	1980			150		
•	ISAACSON, Etal	ng a ngawanan san di sa santa di santa ni na santa di santa ni na santa di santa ni na santa di santa ni na santa di santa ni na santa ni	NE	Marvin Hills, etux	Satn 437420	Feb 11 1980	* A (100) 1000 100	1	150	Reel 140 Image 361	and the second s
5.7	ISAACSON	Carol	T _TTJ J -	Wayne Widmer, etux	Land Cont.	Feb. 26				Pt. NWHNWH, Sec. 26, TllN, R3E, etc.	
	IRONMONGER	Andrew or procedure whether we will not the state of the	LaVida Oscar L	The Baraboo National Bank	437515 Mortgage	1980 Feb 29	1:20	PM		Lot 3 Blk 10 Vil. Lyons Now Vil. West Baraboo	
	ISERMANN		Leone M.	The Reedsburg Bank	440678 Mortgage	1980 Aug. 29	10:10	AM	155 591	Lot 135 Plat of Buckhorn Properties.	
	ISAACSON .	Barbara K. Bernard M.		Bernard R. Tourdot, etux	441556 W.Deed 442841	1980 Oct. 14 1980	12:05	PM	157 122	Pt. lot 4 Blk. 1 Mott's 1st Add. City Reedsburg.	
	IRWIN, Etal	Alice J. Frank		BMKM Properties	442841 Amend Agt.	1980 Dec. 22	10:19	5 AM	19 1452	2nd Amend. Limited Partnership Agt.	
	The second secon	Alice	A A A COMPANIE OF MATERIAL SECTION OF SECTIO		442842	1980			19	3rd Amend. Cert. Limited Partnership Agt.	A CONTROL OF THE PARTY AND ADMINISTRATION OF THE PARTY OF
	IRWIN, Etal	J. Frank		BMKM Properties	Amend.Agt	рес 22	TO: T	AM 	429	Dru Amenu. Cert. Limited rartnership Agt.	
	To select that the reposit of selection strates by bulleting a selection of the selection o		page of the management of the sales of the management of the sales of						· · · · · · · · · · · · · · · · · · ·		,
			a politica como de como politica de como como como como como como como com								
					,						
	7				ACTION STORY COLUMN 1 1 2000 No.						
		<ul> <li>To the state of the second construction and the supplication of the second construction o</li></ul>	and the state of t		and the same of the law of the la						
(÷	The second print of the second party of the se				<u> </u>	ii					

	FAULTLESS RECORD INDEX	BRANTOR			I. NO. OF INSTRUMENT	DATE	OF RE	ECEPTION		1. BOOK	N. C. MILLER CO., MILWAUKEE Y-86384
	SURNAME	GIVEN NAMES A TO K	GIVEN NAMES L TO Z	GRANTEE	2. KIND OF INSTRUMENT	MONTH	DAY	HOUR q	PART F DAY	2. PAGE	DESCRIPTION OF LANDS
	JERMIER .	*	Pearl Lyndon	Everett Voll	348216 W. Deed	1966 Jan.	6	3:30	PM.	327 255	Part: NW4 SE4, Sec. 36, T12N, R6E.
	JAECH .	Jeanette	Mervin K.	Farmers & Merchants Bank	LINE OF GEO.	1966 Jan.	24	8:30	AM		Part of Lot 15, Block 14, Original Plat, City of Reedsburg.
	JAHN	Albert H.	Margaret H.	The Baraboo National Bank	1		26	3:45	PM	233 348	Lot 7 Block 3, White Pine Subdivision
	JAHN	Albert H.	Margaret H.	Lawrence R. Siebecker-Etu	348550 * Mortgage	1966 Feb.	3	2:05·	РМ	233 _416	Lot 7, Block 3, White Pine Subdivision
	JACKIW	•	Pelagia Teodor	The Reedsburg Bank	348647 Mortgage	1966		11:15		233	Part of Blocks 7, 8, 9, Part Lots 1, 2, 3, 4, 5, 6 & 7, Blk. 10, Kingsleys Sub., ETC.
·	JENNINGS		Pearl E.	The Reedsburg Bank .	348913 Mortgage	1966 Mar.		2:00		234 3_	Part SE 4 SW 5 Sec. 3, T12N, RLE.
	JAROSEVICH, Etal		Myron	S. P. Van Dyke	349530 Mortgage		22_	_8:30_	AM	234 517	Part NW SE Sec. 9, T13N, R6E.
	JENKS .	John D.	Penelope J.	Baraboo Federal Savings _&_Loan_Association	349681 Mortgage	1966 May	2	2:45	PM	23 <u>1</u> , 640	Part of Lot 1, and all of Lot 2, Block 3, Skupniewitz's Subdivision, City of Baraboo.  Was SEA of Fractional NEA of Sec. 4, TION, R5E; SEANWA; NEASWA; SEASWA; NWASWASEA; ETC -Sec. 9-10-5.
•	JAEDIKE .		Margaret Richard	Donald E. Jaedike, etux	349948 W.Deed	1966		1:20	1	329 611	$W_{2}^{\perp}$ SE $_{4}^{\perp}$ of Fractional NE $_{4}^{\perp}$ of Sec. 4, TION, R5E; SE $_{4}^{\perp}$ NW $_{4}^{\perp}$ ; NE $_{4}^{\perp}$ SW $_{4}^{\perp}$ ; SE $_{4}^{\perp}$ SW $_{4}^{\perp}$ ; NW $_{4}^{\perp}$ SW $_{4}^{\perp}$ SE $_{4}^{\perp}$ ; ETC -Sec. 9-10-5.
	JAEDIKE	Helen M. Donald E.		Richard Jaedike, etux	349949 Mortgage	1966 Mav	19	1:20		235 121	Wasel of Fractional Net of Sec. 4, Tion, R5E; SELNW NETSWASSESSWASSWASSEL ETC Sec. 9-10-5. Etc. Sec. 5, Tion, R5E; Wase2/3 SWANWASSE. 8,
, •	J AEDIKE		Margaret RICHARD	Robert A. Jaedike, etux	349950 W.Deed	1966 May		1:20	PM	329 613	E $\frac{1}{2}$ SE $\frac{1}{4}$ SW $\frac{1}{4}$ Sec. 5, TION, R5E; W $\frac{1}{2}$ E2/3 SW $\frac{1}{4}$ NW $\frac{1}{4}$ Sec. 8, TION, R5E; Pt SW $\frac{1}{4}$ SE $\frac{1}{4}$ SE $\frac{1}{4}$ Sec 9-10-5. ETC
	JAEDIKE	Irma D.	Robert A.	Richard daedike, etux	349951 Mortgage	1966		1:20		235	$E_{2}^{1}$ SE $_{4}^{1}$ SW $_{4}^{1}$ Sec. 5, T1ON, R5E; $W_{2}^{1}$ E2/3 SW $_{4}^{1}$ NW $_{4}^{1}$ Sec. 8, T1ON, R5E; PT SW $_{4}^{1}$ SE $_{4}^{1}$ SE $_{4}^{1}$ Sec. 9-10-5. ETC
	J ASHKO		Pauline	Roman Lenczycky	350721 W.Deed	1966		9:50		330	Part Lot 1, Sugar Bowl Retreat Sub. Pt Gov. Lot 1. Part Gov't. Lot 2, Sec. 14, T13N, R6E Town Delton.
	J AKUBUW	Julia Frank	A	Farmers & Merchants State Bank, Wis. Dells	351104 Mortgage	1966	ĺ	8:30		236	Part SW4NW4 SE4NW4 Sec. 16, T13N, R6E, Town of Delton, ETC
	JAECH		Rose Norman	Northern Natural Gas	351152 Easement	1 71966 1	1. 1	8;30	- 11	331 354	$NW_4^2SW_4^2NE_4^2$ ; $NW_4^2NE_4^2$ south of highway Sec. 9 - 13-3.
	JESSE	Bertha		Alvin A. Jesse, etal	352904 Satn	1966 Dec.		2:05		238 177	Volume 210 of Mortgages on Page 424
		4	Dadman T		Mtg	1967				238	
	JELEN	Erna F. Shim	Rodney_L.	The Baraboo Mut.Fire Ins. C  James R. Price, etux	353682 Satn.	1967	l	10:50	1	239	Lot 9, Blk 3, Victory Heights, City of Baraboo  Volume 218 of Mortgages on Page 539
	TENIETNIC	Clara Archie L.		Alfred C. Clark, etux.	354604	1967	İ			336	1/2 Int:
	JEWELL	Glen	Patricia	Farmers State Bank of Spring Green	L.Cont. 354904	May 1967 May		1:20		240 341	Part: NW4 SE4 Sec. 2, TlON, R7E; Lot 12; W2 Lot 11, Block 8, Original Plat, Village of Plain.
	JACOBY				Mortgage 355106 W.Deed	1967		2:15	i	337	Part NW NE Sec. 13, TION, R5E;
		Arlan J. Arthur R.	Shirley M.	George E. Strobl	355644 Cert.Term	1967 July				338	(Sum. Set. Jdt., Cert. of Term.) Lot 11, Withingtons Add., City Baraboo
		Era D. Herbert A.		Esther Jenswold Ronald H. Jaedike	355923	1967				338	
	JAEDIKE .	norbor o ne	Ronald H.	Farmers & Citizens Bank	W.Deed 355924	1967		9:50 9:50		241	Part NE NW Sec. 29, TLON, R5E; Part NE NW Sec. 29, TLON, R5E;
	JACKIW		Pelagia Teodor	The Reedsburg Bank	Mortgage 356446 Mortgage	1967		11:50		242	Pt: Blks 7,8,89 & N 34 ft Lots 1-2-3-4-5-6-& 7 Blk
	JARDINE		Zac J.	Lake Delton Dev. Co.	356909 Affidavit	1967		4:30_		330	Lot_17, 1st Add to Hiawatha Sub.
	JAMES	Frances .	Thomas F.	Lutheran Mutual Life Ins.Co	l 356982 l	l 1967i	1	i	l II	2112	Pt: Lots 25, 26, 27 Hyer's Add City of Baraboo Pt: SW's NE's Sec.36-12-6; Pt: SW's NE's Sec.36-12-6.
	JANKE	THE RESERVE THE COMMENTS OF THE COMMENTS OF THE COMMENTS OF THE COMMENTS OF THE COMMENTS OF THE COMMENTS OF THE COMMENTS OF THE COMMENTS OF THE COMMENTS OF THE COMMENTS OF THE COMMENTS OF THE COMMENTS OF THE COMMENTS OF T	Robert L.	Baraboo First National Bank & Tr.C	356996	1967			1	242	
	JAEDIKE	Adolph	Marie	Lawrence H. Ulrich, etux	Mortgage 357278 W.Deed	1967 Oct.	27	2:30_	DM DM	340 242	Lot 27, Ritzenthaler's Add to City of Daraboo SW4 SE4 Sec. 35; Part SE4NE4 Sec. 35; All in
	JAEDIKE .	ACTION OF THE THIRD WARRENCE WAS REPORTED TO	Melinda Ronald H.		357296	1967		İ	1	2 <u>L</u> 3 .	T11N, R5E;
		Albert, Glady		Farmers & Citizens Bank Cecelia Orlove	Mortgage 357308 Q.C.Deed	1967 Nov.		9:15	[	3710	Part NE No Sec. 29, TlON, R5E;  The No of Elot 6, Block 6 of Section N of Walnut Hill Cemetery at Baraboo.
	N. S. Arraban and anti-service and service	y cray		THE PERSON OF THE PROPERTY OF THE PERSON OF	357473	1967				3710	NE SE SE SE A SE A SE A SE A SE SE SE SE SE SE SE SE SE SE SE SE SE
	JANNEY, Estate  JAMES	Frances M	_Ollie_M	Wilma_ASchwanke	FinJdgmt 357557	Nov. 1967	14	11:20	AM	_432 _340	Pt: NE Fract. NE , Sec. 3, T9N, R6E.
	JAMES	Frances M.	Thomas F.	Agatha Darrow, etal Super Valu Stores, Inc.		1967		9:30		340	See Record. Part Lots 27 & 26, Hyer's Add, City Baraboo. Part
	JAMES .	Frances M.	Thomas F.	Lutheran Mutual Life	Lease 357559 ssignment	17967		9:30 9:30	- 11	340	SW-NE-4, Sec. 36, Tl2N, R6E, City Baraboo Part Lots 27 & 26, Hyer's Add. City of Baraboo, Part Sw-NE-4 Sec. 36, Tl2N, R6E; City Baraboo.
				Insurance Company .	357625 W•Deed	1967				340	
	JARETZ, Etal	entering processes and the second second second second second second second second second second second second	Marcella	Remard 4. Dee, etal	357828	1967			. !!	341	Lot 2, Blk 3 Apker's Add to Village of LaValle, Etc
	JAHN, Etal	A TOTAL APPEARANCE THE THE CHARLE MARKET WITH THE	Lucinda Marguerite H.	Raymond H. Jahn, etux	W•Deed• 357829	Dec. 1967				.243.	Lot 4, Blk 3, Stanley's Sub. City of Baraboo
	JAHN LAIN		Raymond H. Marguerite H.	The Barahoo National Bank	Mortgage 357830	1967		2:20_	1	243	Lot 4, Blk 3, Stanley's Sub to City of Baraboo
	JAHN	•	Raymond H.	Lucinda Jahn, etal .	Mortgage	Dec. 1967		_2 <b>:</b> 20	Ü	341	Lot 4, Blk 3, Stanley's Sub to City of Baraboo
·		Herbert	Da D	Laura Jenewein	Fin.Jdgmt. 358017	Dec. 1967	1 1	2:00		244	Pt: Fraction 4 Village of Sauk City Sec.12-9-6.
	• ***	Christian F.	Rose, P.	Baraboo National Bank	Mortgage 358123	1968	-	3:45		6 <b>1.</b> 244	Lot 12, Block 11, City of Baraboo, Formerly Adams
		Ade <b>le</b>		Edward Bergman, etux	Satn 358296	Jan. 1968		1:40		341	Volume 165 of Mortgages on page 293 Lot 18, Blk 4, Lots 50,51 & 52, Blk. 16, Dellwood
		Henrietta		Clarence P. Schwarz	W.Deed358296	1968		9:20	ı	341	Subdivision. Ot 18, Blk 4, Lots 50,51, & 52, Blk 16, Dellwood
	JAUER, Etal		_Louise	Clarence P. Schwarz	W.Deed358310	11968		9:20_	l il	21.1.	Subdivision.
	JAEDIKE		Marie	Lawrence H. Ulrich, etux		Jan 1968					Vol. 243 of Mortgages on page 121. Part Lots 9 and 10, Block 47, Original Plat, Vil.
	JACOBS ·	Edna Bever		Carl E. Becker	Q.C.Deed 358464	1968				341	Sauk City, being part W KE Sec. 12-9-6; Lot 14, Hickory Hills Sub., Town of Merrimac,
	JASIN (JASINSKI) EST	• Francis F•		Rose Marie Jasin (Jasinski	) Cert Term	Feb.	6	10:30	AM	705_	except flowage rights of Wis. Po. & Light Co.

		LOCATE NAME BY RE	EFERENCE TO KEYTAE	BLE IN FRONT OF THIS SECTION.				<del></del>			U A UTTE E 7 A (I FULL VIVE U DASA)
	FAULTLESS RECORD INDEX	GRANTOR			1. NO. OF INSTRUMENT	DATE	OFR	ECEPTIO	N	1. BOOK	H. C. MILLER CO., MILWAUKEE Y-80304
	SURNAME	GIVEN NAMES A TO K	GIVEN NAMES L TO Z	GRANTEE	2. KIND OF INSTRUMENT	MONTH	DAY	HOUR	PART OF DAY	2. PAGE	DESCRIPTION OF LANDS
	JEWE LL	Adele		Robert E. Judkins, etux	358458 W.Deed 358459	1968 Feb. 1968	_6_	8:30_A	M_	341 697 341	Lot 6, Block 13, Vil. Loganville, for. Westfield.
	JEWE LL	Jeanett <b>e</b>	Richard D.	Robert E. Judkins, etux	Q.C.Deed	Feb.	6	8:30	MA	699	Lot 6, Block 13, Vil. Loganville, for Westfield
	JAQUISH	Irma S.	Theodore M. Lester	United States of America Farmers Home Administratio Farmers State Bank of	358639 nMortgage_	1968 Feb.	16	2:10	PM	2114 2145 2145	Pt: E SW Sec. 10; SW SW Sec. 10; E SE SE SE SE SE SE SE SE SE SE SE SE S
i	JACOBSON		Mary	Farmers State Bank of Spring Green.	359325 Mortgage	1968 Apr.	3  15	3:50	· PM	245	Part Lot 28, Assessor's Plat, Village of Plain.
	JAUCH	Christian F.	Rose P.	Baraboo National Bank	359349 Mortgage	1968	1 1	3:55	H	245 205	Lot 12 Block 11, City Baraboo, formerly Adams.
	JEPPESEN, Etal		R. J.	Richard A. Napier II, etux	35937)1	1968		9:15		343 76	Part_SW SW Sec. 29, Tl3N, R6E;
	JENKS .	John D	Penelope J.	John D. Jenks, etal	359377 W.Deed	1968		11:30		343 78	
	JACOBY	John	t erre Tobie To • To	Arlan John Jacoby, etux	360005 Pt.Rel.	1968 June	1 1	8:30		245 720	Lot 3, Blk 3, Skupniewitz's Sub. City of Baraboo.  Part NWNE Sec. 13; Pt S SWSE Sec. 12; All TlO-5;  Volume 144 of Mortgages on Page 272.
-	JACOBY	John	And the second s	Kate Jacoby, etal	360006 Affdt	1968 June		8:30		343 672	Part NWNE Sec. 13; Pt SlasWSE Sec. 12; All 10-5;
	Tournable control and control as a Tournable on the analysis of the angle of the control of the	But Francis Annie 1979 - Angeles Angeles Angeles Annes Français II a l	erdateestrappingsselver on de daman date magazine tradition contain	Rena Mae Townley	360286 Order	1968		8:30	i	344 210	Pt NESW 29-13-6; Pt NWSE 29-13-6; Volume 288 of Deeds Page 235;
-	JAMES	Hugh H.	•	,	360350	1968				344	
	JAMES, Estate	Ema	4	Rena_May_Townley,_etal	Cert.Term	June 1968	1 1			344	Pt: NW4 SE4 Sec. 29, T13N R6E. W2 NE4 Sec. 31-11-6; Pt: NE4SE4 26-11-5; Pt: SW4
	JAEDIKE, Estate	Adolph		Marie Jaedike	Cert.Term 360472	July_ 1968	_2_	11:55	_AM	39 <b>1</b>	Sec.25-11-5; Pt: Ez-SE 2-Sec.26-11-5, etc.
	JAEDIKE		Marie	Edward A. Hinz, etal	W.Deed	July_ 1968		4:15_	i i	_403	SW4_NW1_Sec25, TllN_R5E; StanEasec26-11-5, etc
	JESSOP, Est. by Ex.	Edward Diane A.		Eva Rollette	Ex.Deed 360971		18	9:50	AM	344 647 247	Part SE4 SW4 Sec. 22, T13N, R3E;
	.JANECHEK .	Diane A. Harold R.		Capp-Homes, Inc.	Mortgage	July	30	8:30	AM	9	Part NW SE Sec. 26, Tl3N, R3E; Town LaValle;
	JASPER, Etal	Valleton et tottomarren (1900 et 1900	Wanita	Everett Frank, etux	361126 Q.C.Deed 361394	1968	1		11	345	l '
_	JAECH, Etal		Rose Treptow	Sauk County	Hwy. Conv.	Aug.	22	10:00	AM	401 345	Part SW4NE4 SE4NW4 Sed. 2, T13N, R3E;  Lots 3 and 4, Weigand's Point, being part of SE4 NW4 Sec. 8, T10N, R7E; etc
	JENKINS, Etal	Gordon Hollis	Nancy L.	William A. Czarnecki, etu	W.Deed_	Aug. 1968	22	8:30	AM	378_ 345 380	SE'4 NW4 Sec. 8, TION, R7E; etc  Lots 3 and 4, Weigand's Point, being part of
	JENKINS	Alice		William A. Czarnecki, etu	Q.C.Deed		22	8:30	AM	380 345	SEN NWA Sec. 8, TION, R7E; etc
		Delbert L.	Phyllis M.	Clarence Wm.Geary ,etux	W.Deed_	Aug.	29	11:45	AM		Pt: NE SW Sec. 36, Tl2N R6E, City of Baraboo.
	JENEWEIN	Helen Earl	aginan destantante germannen sakantajahilajekin en sah, en adalah sakan sa	Jerry A. Ward, etux	W.Deed	1968 Aug	30_	11:45	AM		Pt SE NE Sec. 2, Tlln 45E, Village North Freedom
	JANUS	Evelyn G. Edward M.	MARGINANCIA MINISTERIA COMPANIA MINISTERIA CONTRACTOR C	Corp Lake_Redstone_Development	361663 Mortgage	Sept_	5_	3:30	PM	_635	Lot_8 in_Tanager_Add_to_Lake_Redstone_Sub.
		Bertha L. John H.		State_Bank_of_Cazenovia	_Mortgage_	1968 Sept 1968	16_	.8:30	AM.	248 <del>1</del> 58	Lot 39 in Kingfisher Addition to Lake Redstone Sub
	JAREZ CE K	Constance D. Frank J.		Lake Redstone Dev. Corp.	Mortgage	Oct.				443	Lot 2, Gull Add. to Lake Redstone Sub.
	JEFFCOTT, Etal	Janet B.		Hjalmar D. Bruhn, etal	Satn.	1968 Oct.	5	11:35	AM		Volume 206 of Mortgages on page 433
	JENEWEIN .	Gertrude V. John	a digentari dami a viligerani rilger i forskringskrings dimago, dimago, sumago i i i risusking	Earl Jenewein, etux	362563 W.Deed	1968 Oct.		2:05	PM_		Pt: SE4 SE4 Sec. 34, T12N R6E.
	JACOBSON	Delbert	Phyllis	Edward R. Miller, etux	362980 W. Deed	1968 Nov		1:15	PM	347 347	Lot 66, Second Add. to Lazy Acres Sub. Tn. Merrimac
	JAMES, Etal	reference and the finding of the property of the specific of the state of the specific of the	Ramona	Albert Meister		1968 Nov.		L:40	PM	347 417	SW4 SE4 Sec. 21, T9N, R5E;
	JEWELL		Marie Jeanett Richard D.	e Melvin F. Huth, etux	363217 W.Deed	1968 Dec.		3:35	PM	_347 560	formerly Adams. Undivided int in Lots 7 & 8 Blk 24 City of Baraboo/
	JELINEK .	Daunene .	to the second rettriphilities additional return to the second second	David M. Shaw	363382 Q.C.Deed	1968	1 1	3:10		347 727	Undivided 1/2 int in Lots 7 & 8 Blk 24 City of baraboo/ 1/20th Interest: NW4NW4; Part SW4NW4 Sec. 28; NE ANE 4 Sec. 29; W4 SE NW4 Sec. 21; All Tl2N, R7E;
	JEWELL	*	Marie Jeanett Richard D.		363388 W.Deed	1968		4:10		347	Lot 16, Warren Park, An Addition to City Baraboo.
	C C C C C C C C C C C C C C C C C C C	Julia Frank	MARTIN THE STATE OF THE MARTIN WATER OF THE MARTIN W	Bank of Wisconsin Dells	.363407	1968				249	Pt: Swa Nwa & SEa Nwa Sec. 16, T13N, R6E, Town of
1	JAHN	Geraldine Sue Curtis P.	_		Mortgage 363491	1969	1 k	-8:30	1.	249	Delton—Lots 10 & 11 Blk 3, White Pine Sub. being part of
	JAECH	Jeanette	Mervin K.	International Homes, Inc. Farmers & Merchants Bank	Mortgage 363521 Mortgage	1969	l . I	8:30 8:30	H	249	Part Lot 15, Block 14, Orig. Plat, City Reedsburg.
	JAEDIKE	Eddison	Louella	Alfred L. Deyo, etux .	363947	1969 Feb.				348	Pt Wase4; Sese Sec. 24; NWNE Sec. 25; Tl2N, R5E;
		,			364172	1969				349	
	JULSON	Don Augusta B.	Wilma	Iowa County, etal Paul G. Slotty, etux	W.Deed 364270	Mar. 1969		8:30	W.	349	Land in Sec. 31, Ton R3E, See Record  NE ANE AND ANE A, & North 20 acres of SE ANE All in
,. I		Edmund Walter Julia	I.	Selreliance Federal Credit		1969		10:30	Ī	88 250	Sec. 21-10-5; E-E-2 SE-4 Sec. 16-10-5; Pt:S-3 S-2 NW-3 Sec. 16, T13 R6E also known as Lots 1
	JAKUBIW,	Frank Geraldine Su	•	Union	Mortgage 364424	Mar. 1969				_58 <b>2</b> _	to 8 inc. Blk 20 Norris'Add to Newport, with exceptions Lot 10, Lot 11, Block 3, White Pine Sub., being
	JAHN	Curtis P. Beverly	the time and the separate receiver to the separate receivers the separate s	Baraboo National Bank	Mortgage 364560		26	3:25	PM	622 349	part SÉ ANE A Sec. 1, TIÍN, R6E;
	JENKINS	Archie		FrankC.Swanson, etux	Q.C.Deed 364638	Apr. 1969		2:30	- 1	390 349	Assessor's Lot 73, Village of Merrimac - See record
	JANECHEK, Estate	Frank W.		Julia Jamechek	Cert. Term.	Apr.	15	3:10	PM	452	NWNW Sec. 36; E-NESE, E-NE Sec. 35; All Tl3N R2E; Part Lot 14, Blk 6, Clark's Add., City Reedsburg.
; ;	JASPER, Etal	Elsie	Wanita	Everett Frank, etux	Q.C.Deed	Apr.	ķı	8:00	MM	349 526	Pt As. Lot 154, Ass. Lot 242, As. Plat, City Rdbg.
	JESSE	Dahlia	Leonard	W.R.DuBois & Son, Inc. Home Modernizer Service	164878	1969 Apr.	24	11:05	All	_595 _251	W SW Sec. 15, Tll, R7E.  Lot 12 & W Lot 11 Blk 8, Orig Plat of the Village
1	JEWELL,	TO A A A A A A A A A A A A A A A A A A A	Pat	Home Modernizer Service General Telephone Company	Mortgage	Apr. 1969		8:30	M.	247	of Plain.
	JAEDIKE	Helen Donald		of Wisconsin	365274 Lasement 365639	May	22	8:30			Sk Sk & Ek Ek Sk Sk Sw Sec.9 TloN R5E town of Honey Creek.
	JEWE LL	Glen	Patri <b>ĉia</b>	Farmers State Bank of Spring Green	Mortgage 366000	1969 June 1969		2:45	PM	252 113 252	Lot 12, W2 Lot 11, Block 8, Orig. Plat-Vil. Plain.
	jankowski		Steve	Nationwide Acceptance Corr	306000 Mortgage	July		8:30	AM		Lake Red Stone Oriole Lot 37.
		***		I .	!	lļ	!		ļ		II . II

	FAULTLESS_RECORD_INDEX	- NAME BY REPEREN	CE TO RETTABLE IN	FRONT OF THIS SECTION.						H. C. NILLER CO., NILWAUKEE, YeBB757
	G	RANTOR GIVEN NAMES A TO K	GIVEN NAMES L TO Z	GRANTEE	1. NO. OF INSTRUMENT 2. KIND OF INSTRUMENT	DATE	OF R	ECEPTION HOUR PA	1. BOOK	II DESCRIPTION OF LANDS II
	JOKKAME	Julia	L TO Z		366524	1969		- Pr	253	
	JAKUBIW	Frank .		Credit Union United States of America,	Mortgage 366615	Aug. 1969		2:45 P	18	Pt: Sk Sk NWk Sec. 16, T13N R6E.
	JANNEY	Joyce	Thomas J.	Veterans Administration	Mortgage 367287	Aug. 1969	15	3:45	M 84 352	Part SE4SE4 Sec. 15, Tlln, R3E;
	JANECHEK .	Julia		Wencil R. Rott	W.Deed 367499	Sept 1969	30	3:35		NW NW Sec. 36; E'z NE SE & E'z NE Sec. 35 all Tl3N R2E w/exceptions.
	JEWELL	Adele D.		LaVerne Koenig, etux	Option 367555	0ct.	17	1:30 PI	5	Wanwa; Nwaswa Sec. 4, Tiln, RLE;
	JENISTA, Estate By Ex	ec. Hulda		Gertrude Dueppen	Exec. Deed _368070		22	8:30 A	353 M 83	Lot 4, Blk 3, Orig Plat, City of Reedsburg.
- · · · · · · · · · · · · · · · · · · ·	JEPSEN	Elmer Julia	Rachel	Fern P. Benish	Q.C.Deed 368132	Dec. 1969	2	2:45 P		
	JAKUBIW	Frank		Selfreliance rederal	Mortgage 368133	Dec. 1969	8	8:10 A1		N S S NW Sec. 16-13-6; w/exceptions; W/exceptions.
	JESSE	Dahlia	Leonard H.	Walter M. Kindschi	Satisfact.	Dec. 1969		8:10 A		
who will have derived bandon to be wanted to be start on the Today and the start of	JESSE, Estate	Alvin	and the second comments of the second comment	Elsie Jesse, Etal	F.Jdt.	Dec.	8	8:30 A		
· •	JAQUISH	Harry		Gen. Telephone Co. of Wis Selfreliance Federal	368238 • Esmt• 368179	Dec. 1969	11	8:30 A	1 705 258	Part Lot 18, Ass. Plat, Vil. Lime Ridge.
TO A TRANSPORT AND ADDRESS OF MEMORY AND MAKE A PROGRAM AND ADDRESS AND A TO A	JAROSEWICH, Etal	Daria	Myron	Credit Union	Mortgage 368254	Dec.	11	8:30 A	353	Part NW SE Sec. 9, Tl3N, R6E; Town Delton.
THE MATERIAL CONTROL OF THE PROPERTY AND A STREET OF THE PROPERTY OF THE PROPE	JELINEK ,	Daunene		David M. Shaw:	Q.C.Deed	Dec. 1970	15	8:30 A		29; W.1/4 of SENW Sec. 21, All Tl2N, R7E;
THE THE RESERVE THE PROPERTY OF THE PROPERTY O	JACOBI	Helen Harry		Bluffview Acres, Inc.	33748 Fin.St.	Jan.		2:05 P	1	(See Ferbolat Troper & Fried)
	JAQUISH	Irma S.		United States of America Farmers Home Administration		1970 Jan.	23	4:15 P	11	Sec. 9, all Tlin R3E. Pt: Wa SE SE 9-113; NE SE 9-11-3
	JAHN	Geraldine S. Curtis P.		The Baraboo National Bank	(, 0		17	2:15 [	TI :	Lot 23 & N 38.8 ft Lot 2h, Hyer's Add City-Baraboo
	JENEWEIN	Gertrude V. John	,	Charles J. Mortensen, etu	368891 W.Deed	1970 Feb.	19	2:00 P	35L	Pt: SW4 SE4 Sec. 1, Filn R6E
	JEWELL	Adele D.		LaVerne Koenig, etux	368974 L.Cont.	Feb.	1 1	3:00 P	4 602	Wawa, Nwaswa Sec. 4, Tlln, Rie;
,	JANKOWSKI		Steve	Nationwide Acceptance Corporation	368983 Mortgage	1970 Mar.	2	.8:30 A	25! M 148	
1	JAROSEVICH	Daria	Myron Pauline	Roman Andrushko, etux	369882 W.Deed		29	1:15 PI	350	Pt: NW SE Sec. 9, T13N R6E, Town of Delton
	JENNER			Stanley Nadolny, etux	369922 W.Deed	1970 May	ı	1:55 PM		
	JANECHEK	Diane A. Harold R.		Baraboo Federal Savings and Loan Association	370375 Mortgage	1970 June	1	2:10	250 M 150	
	JACOBY, Est. By Co-E	xec. John		Arlan John Jacoby, etux	370511	1970 June	9	8:30	256 N 248	Volume 144 of Mortgages on page 272.
	JACOBY, Est. By Co-E	xec. John		John Waldinger, etux	370512 Satn.	1970 June		8:30 A	249	Volume 223 of Mortgageson page 572.
	JENKS	may an explain the same	R.S.	Elma F. Beardsley	370751 Affidavit	1970 June	30	10:35 A	357 M 106	Lot 2, Ritzenthaler's Add. Volume 305 of Deeds page 194.
	JANIAK	Harriet M Jøseph E.		Erwin Griffith, etux	370833 Mortgage	1970 July	6	8:30 AI	250 1 47	Pt: Sw NE Sec. 19, T12N, R7E.
	JESTER, Estate	Edward H.		Teona L. Jester	370975 Cert.of Ter	1970 1.July	14	9:30 A	357	burg. E 3 rods Lot 6, Blk 7 Clark's First Add City Reeds-
	JENKS	John D.		Baraboo Federal Savings and Loan Association	_371048 Mortgage	1970 July		11:50 A	25%	Sub., City of Baraboo Lot 1 except N 80 ft & all Lot 2, Blk 3 Skupniewitz'
	JANKOWSKI			Harris Mortgage Loan Corp.	371465	1970 Aug.	14	1:30 P	257 129	Lot 37 Oriole Addition to Lake Redstone Sub., etc.
	JANKOWSKI		Steve	Harris Mortgage Loan Corp.	371519 Assign.Rent	1970 s Aug	19	1:10 F	358 M 66	Lot 37 Oriole Add to Lake Redstone Sub., etc.
	JANA	Joseph J.		Lawrence J. Kinsella, etux	371597 W.Deed	1970		1:10 P	358. 4 136	Lot 5 All-Brite View Sub. Town of Merrimac.
und at the table and the advantage as a	JENKS, Etal	John D.	Penelope J.	Rickie L. Lewison, etux	372095 W.Deed	1970 Sept	2h	2:10 PM	358 523 358	Pt:Lots 3 & 4 Blk 10 Jacob's Add to City-Baraboo Sub Pt: NW4 NE 4 Sec. 35-12-6 (Outlots B & C RollingMeadow
	JANEKE, Estate	Fred Willia			372350 Cert. Heirs	1970				Lot 25 & 26 Blk. 3 Dellwood Sub. Being Pt: NE <sub>4</sub> Sec. 36, Tl3N, R5E; Pt: NE <sub>4</sub> Sec. 36, Tl3N, R5E, etc.
	JANEKE	Emma S.		Wilfred F. Janeke	372519 W.Deed	1970 Oct.	27		359	Sec. 36, T13N, R5E; Pt: NE Sec. 36, T13N, R5E, etc. Lot 25 & Lot 26 in Blk 3 Dellwood Sub. (Pt: NE Sec. 36-13-5)Lots 4,5,6 Blk 17 Dellwood Sub. (Pt: NE 36-18-18-18-18-18-18-18-18-18-18-18-18-18-
	JANEKE	Kathryn S.	Wilfred F.	Wilfred F. Janeke, etux	3.72745 W.Deed	1970 Nov.		8:30 A	359	Lot 25 & Lot 26 Blk 3 Dellwood Sub. (Pt: NE 3.36-13-#)
	JENKS, etal	John D.		Raymond Gruman, etux	.372788 W.Deed	1970		10:20M	359	Lot 8 Rolling Meadows Sub. City of Baraboo.
	JAQUISH, Estate	Fred A.		Bonnie F. Jaquish	372908_ Fin.Jdgmt	1970		10:55 A	359	
		Daunene (Shaw		David M. Shaw	373042 W. Deed	1970 Dec.		8:30 A	359	a 1/21 int: NWA NWA & Pt: SWA NWA Sec.28. NEA NEA
	JAHN		Marguerite H.	The Baraboo National Bank	373113 — Mortgage	1970 Dec.		1:15 PM	258	the second of th
	JANKOWSKI		LaVonne Steve	Mary Dickenson	373355 Q.C.Deed	1970		1:30 PM	360	
- V	JANKOWSKI		LaVonne Steve	Mary Dickenson	373357 Q.C.Deed	1970	.	1:30 F	360	
	JAHN		Lucinda	Raymond H. Jahn etux	373631 Satn.	1971		2:15 PM	259	
	JANKOWSKI		Steve, Sr.	LaVonne Jankowski	373876	1971   Feb.		11:55	360	
*	<b>i</b>	Elsie Dahlia	Leonard	W.R. DuBois & Son, Inc. Le	374001	1971	1 . 1	2:05 P	360	
The state of the s	JENNER		Pauline Wilbur	Harold Wilke, etux	374085	1971 Mar		8:30 A	360	Lot 47 Second Addition to Lazy Acres Sub., Town of Merrimac, Being Pt: SW-SE-4 Sec. 4, TION, R7E.
	JENEWEIN	George			374130 Power Attorn	1971			36	
,	JAMES	Frances M.	Thomas F.	James Refrigeration Company	374335_	1971 Mar.		10:40	36	Pt: Lots 26 & 27 Hyer's Add City Baraboo. Pt: SW4
The second control and the designation in the second secon	JENEWEIN, by Attyi			State_of_Wisconsin_Departme	374414_	1971		- 1	361_	Pt: SW <sup>1</sup> <sub>4</sub> NE <sup>1</sup> <sub>4</sub> Sec. 14, TllN, R6E, Town of Baraboo.
•		- and dent Re		of Natural Resources	ob oron	.vhr ●		4.50 P	1 -40	TOWN OI Baraboo

	- FAULTLESS-RECORD-INDEX										N-C-MILLER CO.—MILWAUKER—VARGES	
		RANTOR				DATE	OF R	ECEPTIO	N			
ŀ			GIVEN NAMES	GRANTEE	1. NO. OF INSTRUMENT 2. KIND OF INSTRUMENT	монтн	DAY	<del></del>	PART	1. BOOK 2. PAGE	DESCRIPTION OF LANDS	
	SURNAME	GIVEN NAMES A TO K	GIVEN NAMES L TO Z	·		MONTH	DAY	HOUR	OF DAY	Z. PAGE		
-					221.500	7.077				267	Tet 2 and Place Tet I. Place 2 Fundiable Cubication	
	JENKS, Etal	John D.	Penelope J.	Bernard J. Fugate, etux	374592	1971 Apr.	14	9:00	126	361 188	Lot 3 and E of Lot 4, Block 2, English's Subdivision City of Baraboo.	
		Florence	- chorope of	zornazu ot ruguos, com	W. Deed	1971	10	9:00	AM	260	Gig of Baraboo.	_
	JELINEK	Donal d		Ralph A. Bindl, etux	374638 3atn.		20	8:30	AM	. ,,	Volume 229 of Mortgages on page 33.	
	Control			Spring		1971	20	الرقيق		260		
	JINKINS	Garland	Veta	Farmers State Bank, Rock/	Mortgage	Apr.	20	1:30	PM	307	Pt: NaSElsEla Sec. 16, Tl2N, R5E.	
1	OTHETHO	Florence	VC 0a	ranker b board bank, kook	374744	1971					10. W200-401-4 000. 199 112W 1.920	•
	JELINEK	Donald ,		Ralph A. Bindl, etux	Satn.	Apr	26 l	1:15	PM	260 356	Volume 229 of Mortgages on page 33.	
.	· ·	, bornard ,				1971		>				
	JENKS	John D.	Penelope J.	Jeanette Brant	374873 W. Deed	May	3	1:20	РМ	405	Lot 27 Rolling Meadows Sub,, City of Baraboo. Pt: Not Sec. 35, Tl2N, R6E, City of Baraboo.	
	Old Tild	001111 154	10.001000	United States of America	374897	1971				· 260	Pt: Esw4 Sec. 10; Sw4Sw4 Sec. 10; E4SE4SE4 Sec. 9	
	JAQUISH	Irma S.	Theodore M.	Farmers Home Administratio	n Mortgage		4	11:25	AM	456	all TllN, R3E. Pt: WasElasEla Sec. 9, TllN, R3E, etc.	
·		•	~ .		i	1971	i 1			361		
n	JENKS, Etal	John D.	Penelope J.	Richard E. Ofstun, etux	W.Deed	May	اء ٦ ا	11:30	Δ.Λ.	563	Wa Lot 4 all Lot 5 Blk 2 English's Sub.City of Baraboo	
	DENKO E DAL	Geraldine Sue		Baraboo Federal Savings		1971	أرخا	اردعدا	<u> </u>		Lots 10 & 11 Blk 3 White Pine Sub. being Pt: SE4	•
	JAHN	Curtis P.	1	and Loan Association ank	375610 Mortgage	June	14	11:15	AM !	261 266	NE Sec.1, Til R6E.	-
		Out 015	Morer	and boan goboctavion and							Pt: Lot 28 Assessor's Plat Village of Plain & SE	
	JACOBSON		Mary Lester	Bank of Spring Green .	375745 Mortgage	1971 June	22	1:20	PM	261 359	NE14W14 Sec. 8, T9N, R4E.	
		Donna E.		United States of America	375877	1971				261		
	JERRETT .	. Gary L.		Farmers Home Administration	375877 Mortgage	1971 June	29	3:30	PM	261 464	SE SW & Pt: SW Sec. 32, T13N, R2E.	<u> </u>
		Donna E.		United States of America	375878	1971				261		
	JERRETT	Donna E. Gary L.		Farmers Home Administration		June.	29	3:30	PM	- 469	SE SW Pt: SW SW Sec. 32, Tl3N, R2E.	~
٠					376384	1971			1 1	363 186		
	JASPER	and the second of the second of the second	Norman E.	Max E. Strait, etux	W. Deed	July	21	3:00	PM	186	Pt. SE SE SE SE Sec. 29, TI3N, R2E.	
	,				376965	1971				363	Combination of the Combination o	
	JESTER		Teona E.	Frederick H. Noel, etux	W.Deed	Aug	23	2:35	PM	586	E 3 rods Lot 6 Blk 7 Clark's First Add City of Reedsburg.	
			!			1971	i			5	AND THE RESIDENCE OF A CONTROL	
	JAMES, Ptff.		Thomas F.	Martin H. Berning, etal, Dfc	ts.Lis Pens	Aug.	27.	2:35	PM	239	Pt: SWA NEW Sec. 36, Tl2N R6E City of Baraboo Lot 182 Black Forest Addition of Branigar's Dutch	
		Bernice B.		Branigar Lake Properties	377067	1971	'			262		S .
	JABON	Henry W.		of Wisconsin, Inc.	Mortgage			11:5	<u> A۱</u>		Hollow Lake sub.	
I			Mary Jane	Branigar Lake Properties	377074	1971				262	Lot 14 Dutch Hollow Addition of Branigar's Dutch	
	JESSOP		Warren H.	of Wisconsin, Inc.	Mortgage	Aug.	30	11:5	\$ AI		Hollow Lake Sub.	
	<b> </b>				377496	1971				364		
	JAHN, Estate	Albert H.		Margaret H. Jahn	Jdgmt.Sum.Se	t• –		9:30	AM	,	Lot 7, Block 3, White Pine Subdivision, etc.	
		· .			377581	1971					Pt: Lots 5 & 6, Block 1, Owens Sub. Vil. Prairie	
	JENEWEIN, Estate		Nellie		Ord.Sum.Set		.23	1:05	PM		dussac. Land Contract Int. Vol. 76 Page 84 Sawyer Co.	
				State of Wisconsin, Depart-		1971	١. ا			364		
	JENEWEIN, By Atty-inf	act_George		ment of Natural Resources		Oct.	4	1:25	PM	526	Pt: SW SE Sec. 14, TllN R6E. Blocks 7, 8, & 9 & N 34 feet of Lots 1, 2, 3, 4, 5, 6,	-
			m:	Dallanda da Jaladaa	377852 Cert. Term.	1971	,	3:55	DAG		7, Blk. 10 Kingsley's Sub. of NeSWa Sec. 16, T13N, R6E, etc.	
-	JACKIW, Estate		Teodor	<u> </u>		Oct.	-		PM		17. Bir. 10 Kingsiey's Sub. 01 MSW2 Sec. 10, 115M, 110M, etc.	
	TANGOTOR	A	, ,	Baraboo rederal Savings	378167_					264	Pt: SW4 SW4 Sec., 35, Tl2N R6E.	
٠, ٠٠٠	JANECEK	Arnold A.	Verla R.	and Loan Association	Mortgage		-26	-9:25	AM		II II	
, 1	TOWNS OF THE	7 - 1 - D				1971	ا ما	10:0	F 4	365	Lot 3 Blk 3 Skupniewitz's Sub. City of Baraboo	
	JENKS, Etal	John D.	Penelope J.	Gilbert C. Gerdman, etux	W.Deed 378328 Assignlease, ccept.Conser	Oct.	28	10,0	1 1	365	200 y bik y Okupiniewicz s. bub. Gity of Balaboo	•
	JEDLICKA, Etal .		Mildred	Bill of S Louis C. Petersen, etux A	AssignLease,	Nov	2	8:30	AM	309	Apartment 12 Bldg F Bluffview Courts Bown of Sumpter.	
1	proutour, plat		Intiarea	nours C. retersen, etux A	378334	1971	-	0.00	I	365	July on the state of the state	
;	JEPSON, Estate	Elmer		Rachel Jepson	Order Sum.Se			10:3	LAM		Pt: Lots 8 & 9 Blk 7 Orig Plat Village of LaValle.	
7			Noima E				- 2	10:5	AM	366	To: Louis o & y bix / orig Frat village of havaire.	
<i>;</i>	JENKINS .		Noima E Samuel E	Wisconsin Power and Light Company	Easement	Dec	١, ١	8:30	AM	1.0	Pt: Lot 9 Plat of Monument Plantation, Town of Spring Green	
	JENETHS .	Clara	Samuel F.	Light Jompany	379091	1971	-	-0:30	API	366	Undivided one-half int. in Pt: NW SE Sec. 2,	
,	JENKINS .	Archie L.		Alfred C. Clark, etux	W. Deed		וענו	2:35	PM	244	TION, R7E.	
					. 379146	1971			]	366	1/21 int gross value of NW4 NW4 & Pt:SW4 NW4	
e .	JELINEK	Daunene (Sha	1.	David M. Shaw		11 -, , -	20	8:30	M	-	Soc 38. NEW Soc 30. WE SEV NW Soc 31.217 TON PRE	
•	DISELINER	baunene (isna	,	David M. Siaw	W.Deed 379189	1971	20	.0.50	A.	306 366	Sec. 28; NEW NEW Sec.29; Wa SEZ NW Sec.21; all Ti2N R7E. Pt: Lots 1 & 2; Pt: Lot 3 allBlk 3 Orig Plat,	
<i>)</i>	J ENEWEIN		William (Wm)	Lyle E.Kleinert		Dec. 2	2	1:10	PM		Village of Prairie du Sac.	****
			i .	Baraboo Mutual	379660	1972				265	1	_
	JENKS	John D.	Penelope J.	Fire Insurance Company	Mortgage			8:40			Pt: NW4NW4 Sec. 36, Tl2N, R6E, City of Baraboo.	
				Martin H. Berning, etal d	379897	1972	ا ہـ ا	سـ ا		367	Lis Pendens recorded in Volume 5 of Lis Pendens	
	JAMES, Ptff.		Thomas F.			Feb.	15	4:05	P!		on Page 239 be vacated and set aside and discharged-see record.	
β: <u>]</u>		Donna E.		United States of America		1972	22	37.70	AZE	266	SEA SWA; Pt.: SWA SWA Sec. 32, T13N, R2E, also land in	
; .	JERRETT	Gàry L.	·	Farmers Home Administration	,	Mar.		~			Richland County.	
	.	Toma Diala		Walland O. Distance	380434	1972	, ,	77.00		367 673	Di ordinali di a morti DAT	
	JAMES, Etal	June Bickford		Melvin C. Bickford, etux			ן דַּנ	πт;ίζ	am	0/0	Pt: Swanwa Sec. 1, Ton, R6E.	. * **
	,	• • -		Dells Lumber	1 1 M A - 1 meet M	1972	ا ِ _ ا		_		Lots 4, 5, 6, Rolling Meadows Subdivision to	
ļa I	JENKS, Etal	John D.		Construction Corporation	W. Deed	Apr.	13	3:00	PM		City of Baraboo.	
; .	TAVITO	Turn -	T	mb - B	380657	1972	ايرا	_ '	]	266		
ļ.,	JAKUS	June	Leonard	The Reedsburg Bank	. Mortgage	Apr.	17	8:30	AM	459	NE NE Sec. 5, Tl3N RLE.	
Ţ	**********	D	'	l,	381209	1972	ا ہـ ا		ا. ل	368		
<i>-</i>	JERNANDER	Burton J.		Mrs.Inge M. Jernander	Pr.of Atty	11		10:5	7 AM		Power of Attorney - see record	
	11.00=		l. <u>.</u>	Monayanita In-	381312	1972	1 1			368	Lots 13,14,15 & 16 Blk 61 Village of Delton etc.	
	JAGGER		Marguerite E.	Marguerite Jagger	. Affidavit	May	16	2:05	PM	. 554	Lots 4 & 5 Blk 69.W Lot 3:Pt:Lots 6 & 7 Vil of Delton.etc.	
.	JACCED	•	Man	Mharra - 7 M	381314	1972	ار ,	0.00		368	Lots 13,14,15 & 16 Blk 61 Vil of Delton, etc. Lots 4 &5	
9	JAGGER	Julia	Marguerite E.		W.Deed	May 1972	TO	2:05	rM.	557	Blk 69; Wg Lot 3; Pt: Lots 6 & 7 Blk 69 Vil of Delton, etc. Pt: Sgs Wg Sec. 16, T13N, R6E also known as Lots L to	
.1 7,5	JAKUBIW	Frank		Selfreliance Federal	381374 Mortgage	May	19	8:30	AM	302	8 incl. Blk. 20 Norris' Add. to Newport.	_
*		Inge M.		Credit Union	381479	1	1 1	<i>کر</i> ڊ د ا			C INCL. DIR. 20 HOLLED ACC. DO HEMPOLO.	
	JERNA NDER	Burton J.		The Baraboo National Bank	Mortgage	1972 May	25	<b>10:</b> 0	4	267 1 386	Pt: SEANUL Sec. 36, Tl2N, R6E, Cityof Baraboo, etc.	
ij.	OTHER PARTY AND THE	Inge M.		State of Wisconsin, Depart-		1972		, <b>40</b>	"	267	To. DEPARTY DEC. DO, TIZE, MOES, OTOYOT DATADOO, EUC.	
ï.	JERNANDER	Burton J.	[	ment of Veterans Affairs	Mortgage	May	25	10:0	d A		Pt: SE NW Sec. 36. Tl2N. R6E. City of Baraboo. etc.	
<i>3</i>		Harvey 0.	i	THE STREET SAME SAME IN	381537	1972				368		
<u>;</u>	ı	CarmillaM.		Roland K. Gibeaut, etux			26	1:45	PM		Assessor's Lot 132 Assessor's Plat City of Reedsburg	ż
: I	, , , , , , , , , , , , , , , , , , , ,	<del></del>	· · · ·		W.Deed 382169	1972	ا ```ا	47	[ ' ' [	369	Volume 341 of Deeds on page 464	
	JENKS .		R. S.	Dolores M. Prange, etal	Affidavit	June	22	4:10	PM	387	Volume 341 of Deeds on page 464 Lot 9 Blk 1 Peck's Add City of Baraboo	
3		D == 1		Branigar Lake Properties	382627:	1972		,, -		268	Lot 287 Matterhorn Add Branigar's Dutch Hollow	
1	JAMESON	Dorothy S.	Sydney J.S.	Of Wisconsin, inc.	Mortgage	July	14	11:00	MA	525	Lake Sub.	-
7		Gary R.			_383206	1972				269		
<u>.</u>	JENKS, Etal	John D.	Penelope J.	The Baraboo National Bar	,	Aug.	. ld	9:50	MA	248	Pt: SW Sw Sec. 10N, Tl2N, R6E, Town Delton.	
7,	TANTO	Adeline C.			383671	1972	ایا			370.	(Being Pt: Frac.5, Sec.9-10-7)  Lot 30 Lazy Acres Sub. Town of Merrimac	
	JANIS	Arnold R.		Kenneth L. Powers Sr. etal	W.Deed	Aug.	30	8:30	AM	1	Lot 30 Lazy Acres Sub. Town of Merrimac	
¥.	JERRETT, Etal	Tena D		m - D - 1 - 1 - 1	383786	1972				- 270 -11	Die ort wet Son o min Der	•
	ommert's post	Jay R. Harriet M		The Baraboo National Bank	Mortgage	Sept		10:40	MAC	-11	Pt: Sw4 NE4 Sec.2, TllN R6E	
	JANIAK	Harriet M. Joseph E.		Thomas ToGmases atmos	384041	197	ا,, إ	3.7"	Die	371		
;:	CWHTH!	oosebu p•		Thomas LaGrassa, etux	W. Deed	g Sept.	14	3:15	PM	155	Pt: SWANE Sec. 19, Tl2N, R7E, etc.	· `
$\mathbb{V}$	,		!	·	<u> </u>	II .	<u> </u>			• •		

D LOCATE	NAME	BY	REFERENCE	то	KEYTABLE	IN	FRONT	OF THIS	SECTION
----------	------	----	-----------	----	----------	----	-------	---------	---------

EAULT COS ENGLES	LOCATE NAME E	REFERENCE TO KE	YTABLE IN FRONT OF THIS SECTION.						· <del>-</del>	(16-C)
FAULTLESS RECORD INDEX  G	RANTOR			1. NO. OF INSTRUMENT	DATE	OF R	ECEPTIO	N	1. BOOK	
SURNAME	GIVEN NAMES A TO K	GIVEN NAMES L TO Z	GRANTEE	1. NO. OF INSTRUMENT 2. KIND OF INSTRUMENT	MONTH	DAY	нопр	PART OF DAY	2. PAGE	DESCRIPTION OF LANDS
JA NKE	Audrey	Robert L.	The First National Bank & Trust Company of Baraboo	384149 Mortgage	1972 Sept	. 19	1:35	PM	270 304	Lot_27, Ritzenthaler's Addition_to City_of_Barab
	Erma B.	RodneyL.	Harold Walsh, etux	384726 W.Deed	1972 Oct.				371	Lot 9-Blk-3 Victory-Heights, Gity-of-Baraboo, etc
ESSIE	,	_	The Nature Conservancy	384855 W.Deed	1972 Oct.				371	Sig NE SEissec. 27, Tiln R6E
ELLE		Marie A.	of Wisconsin, Inc. Richland Center Federal Savings and Loan Associati	385155	1972 Oct.				271	Lot 10; S Lot 11; & N 5 ft W Lot 9, all Block
	Donna E. Gary L.		Savings and Loan Associati United States of America Farmers Home Administration		1972 Nov.		11:25		271	Original Plat, Vil. Spring Green. SE' SW & E 24 acres SW SW 32-13-2 Also land in Richland County.
JAGOW	Florence E. Alfred C.	<u> </u>	The Baraboo National Bank	385949_ Mortgage	1972 Dec.		1:50		272 308	Lots 16, 17, 18, 19, and 20. Block 44. Village of Lake Delton.
минасти и не сои соответивших принценей потпесований под под под составлений п	Florence E	The site of the si		385950	1972		,		272	Lots 16, 17, 18, 19, and 20, Block 44 Village of Lake Delton.
AGOW	Alfred C Daunene (Shaw)	PHILIDADONIANO I ELITA (MARKALINI IN MARKALININI I	Leslie E. Bestul, etux David M. Shaw	Mortgage 386029 W. Deed	Dec. 1972 Dec.	>-    רו	1:50 8:30		311 372	One twenty-oneth int. in NW NW & Pt: SW NW
-		T	Baraboo Federal Savings	386117	1972				272	Sec. 28. NE NE Sec. 29, Wast NW Sec. 21, Tl2N, Sub. City of Paraboo
	John D. Geraldine S. Curtis P.	Penelope J.	and_Loan_Association Gerald R. Johnson, etux	Mortgage 386646 W. eed	1973		2:15 3:30		476 3 <b>73</b> 381	Lot 1 except N 80 ft.all Lot 2 Blk 3 Skupniewitz Lot 23 and N 38.8 feet of Lot 24, Hyer's Addition to the City of Baraboo.
IAHN E-t-t-	ourtis r.	Too II	Dorothy V. Jasper	386905 Abridgment Cert. erm					373	Homestead - Lot 10 and N Lot 9, Block 33,
JASPER, Estate		Leo H.	The state of the s	l387178	1973		2:20		273	Original Plat, Village of Sauk City. Pt: Lot 15, Blk. 14, Orig. Plat City Reedsburg.
JAECH	Jeanette	Mervin K.	Farmers & Merchants Bank State of Wisconsin Depart-		Feb. 1973		10:30		374	Lot.7, Blk. 1, Dwinnell's Add. City Reedsburg.
JESSIE	Frantie_L <sub>\$</sub> _	Raymond C.	ment of Natural Resources	Option 387995	Mar 1973				374	SWASWA Sec. 26, TllN, R6E, Town Sumpter. Undivided 1/3 int. in Lots 1, 2, 3 and 9, Rollin
JENKS	John D.		Duaine L. Mossman	W. Dee d 389107	Apr. 1973	<b>4</b> : .	2:40		676	Meadows Sub., City of Baraboo.
JAHN	Harriet M.	Margaret H.	Dayl F. Sorg, etux	W. Deed	Marr	31	4:15	PM	375 645 376	Pt:NE3_Sw3_Sec.34,T12N,R6E.
JANIAK	Joseph E.		Thomas LaGrassa, etux	389280 W. Deed 389319	1973 June 1973	8	3:05	PM	376 19 376	Pt: SwanE Sec. 19, T12N, R7E, etc.
JA HN	Harriet M.	Margaret H.	Morse Enterprises, Inc.	1	June 1973	12				Pt. NE SW 4, 34-12-6, Village of West Baraboo.
JANIAK	Joseph E.		Gary Hill	W. Deed 389554	June 197	13	2:00	PM		Pt: Swane Sec. 19; T12N, R7E See Record
JESSE	Dean A.	- mika sandaninan anda ana ana ana ana ana ana ana ana	Deam A. Jesse	Sur.Affdt.	June		11:0	5 AM	211 <sub>1</sub> 376	Land in Block 15, Mott's First Add. City Reedsby
JENNINGS		Pearl E.	Dennis G. Knuth, etux	389753 W.Deed	1		10:45		360_	Pt. SESWA, Sec. 3, Tl2N, Rie
JESSE	Dean A. Carole R.	aper washington and an area of the second and	Triad Development Company	390017 Affidavit 390980	1973 July 1973	17	8:30	AM.	376 569 277	Pt. SEASWA, Sec. 3, Tl2N, RLE. SANEAWA, NASEAWA, NASWAWA, SANWAWA, Sec. 9.8 SEANEA, SANEANEA, Sec. 8, Tl3N, R6E, City Wis.De Sa Lot 6 & Sa Wa Lot 5, Block 24, City of
JENKINS .	James C.		Baraboo Federal Savings an Loan Association	Mortgage	Aug.	30	9:40	AM	361	Baraboo formerly known as Adams.
JENKS	Anne Clara Irene	Walter T.	Michael S. Fish, etux	391013 W.Deed 391104	1973 Aug. 1973	30_	.3:40	PM_	377 557 377	Lot 8, Block 17, City of Baraboo, formerly Adam Lots 3 and 4, Hillcrest Addition, Village of
JENKINS .	Archie Leons	rd	Archie L. Jenkins, etux	W. Deed		5	2:30			Merrimac. Lot 15, Block 15, Clarks Second Addition to
JENNINGS		Pearl E.	The Reedsburg Bank	391155 Mortgage	Sept	1 1	10:30	AM.	498	City Reedsburg
JENKS, etal	John D.	Penelope J.	Charles E. Gunderson, etu		1973 Sept.		3:50	PM	378 34	Pt. Lot 10 and pt. lot 9, Block 6, W. H. Jacob's Add., City of Baraboo, being pt. Swasek, 26-12-6
JANKOWSKI	A STATE OF THE PROPERTY AND ADDRESS OF THE STATE OF THE S	LaVonne Steve	David E. Gugger, etux	391775 W. Deed	197 Oct.	.5	10:15	[A]	378 4 334	Lot 36 Oriole Add. Lake Redstone Sub.
JANKOWSKI	s	usan M., Stev Steve, Sr.	n J., Jr. Devid E. Gugger, e	391776 tux W. Deed	1973 Oct.	l 5 l	10:15	AM	378 335 378	
JESSIE	Frantie L		prace of Misconsin(Debarc	) W. Deed	0ct.	ا 16	10:0	O_AM	378 435 378	SW <sup>1</sup> <sub>u</sub> SW <sup>1</sup> <sub>u</sub> Sec. 26, TllN, R6E. Volume 1 of Certified Surveys Page 172)(Corr. Af
JESSE	Dean A.		Walter Stebler	392012 Affidavit	1973 Oct.		11:30	AM	501	Pt: SELSEL Sec. 1, TllN, R6E, Tn. Baraboo
JESSE	Dahlia Elsie	Leonard_H.	W. R. DuBois & Son, Inc.	Jand Contr.		23	8:30	AM	378 513 378	$\frac{W_2^1SW_{11}^1}{V_2^1SW_{12}^1}$ Sec. 15, TllN, R7E with right of way on Pt: $NE_4^1SE_4^1$ & Pt: $SE_4^1NE_4^1$ Sec. 16-11-7
JAMES	- Harrison B. D. Order, Jr. Lang, page (B. Alberton (1990))	Thomas F.	James Refrigeration Co.,			23	12:45	PM	544	Pt: SW <sup>1</sup> / <sub>4</sub> NE <sup>1</sup> / <sub>4</sub> Sec. 36, Tl2N, R6E, City Baraboo
JAMES	Frances M.	Thomas F.	James Refrigeration Compa	392057 ny Assign.	1973 Oct.		12:45	PM	378 546	Assignment of Lease- See Record.
JENEWEIN	Allan E •	Nancy L.	_Ralph_Bloss, etux	392193 Q.C.Deed_	1973 Oct.	29	10:30	AM	378 622	Pt. lots 12,13,14,15,16,17,18,19,20,21 and 22,
JESSE	Dean A.		Phillips Home Center	392232 Affidavit	19   0ct	73 39	9:30	AM		Blk. 1, Vill. Rock Springs & pt. SE SE, Sec. 29. Assessor's Lot 152, 153, 154, 155, 156, 157, 150 159 in NW 18W 1 Sec. 10, Tl2N, R4E, City Reedsburg
JAMES, Etal	June Bickfor	1	Melvin C. Bickford, etux	392589 W. Deed	1973 Nov.	19	8:30	AM	379 204	$NE_{\mu}^{1}NW_{\mu}^{1}NW_{\mu}^{1}NW_{\mu}^{1}$ Sec. 1, T9N, R6E; Frac. 5 Sec. 22
JELINEK	Daunene (Sha	The second on minimum and a common of the co	David M Shaw	392851 W. Deed	197	'B I	8:30	1	379	A one twenty-oneth int. in: $NW_{\overline{\mu}}^{1}NW_{\overline{\mu}}^{1}$ and Pt: $SW_{\overline{\mu}}^{1}N$ Sec. 28. $NE_{\overline{\mu}}^{1}NE_{\overline{\mu}}^{1}$ Sec. 29. $W_{\overline{\mu}}^{1}SE_{\overline{\mu}}^{1}NW_{\overline{\mu}}^{1}$ Sec. 21, T12N,
JAMES, etal	June B.		Melvin C. Bickford	393036	1973		1:47		379	Lots 6 and 7, Block 16, Orig. Plat, Village of Prairie du Sac, w/exceptions.
JAQUISH, Estate	Clara	0 7 0 0 0 0 0 0 0 0 0 0 0 0 0 0 0 0 0 0	Harry Jaquish	W.Deed 393206 Appl. Tran Jt. Proper	1971 y Jan	+	9:00		_ 379	Vol. 288 Page 613
JENKINS.	Jerome F.	Sharon M.	Farmers & Citizens Bank	393242 Mortgage	1974 Jan	3	10:00		279	
JENKS	Gary R.		Glenn R. Quale	393840 W.Deed	1974		1:45	-	380	Undivided \(\frac{1}{4}\) interest in: Pt: $SW_{4}^{\frac{1}{4}}SW_{4}^{\frac{1}{4}}$ Sec. 10  Tl2N, R6E, Tn. Delton.
JAQUISH	eranerama meranera en Samerra en F			393906 W.Deed	1974	,			380 569	
observable contracts. The section of section of a section of a section of the sec	Harry Frantie L.	Rosmond 0	Gary L. Miller, etal Arra R. Fleming	394088	1974	H	8:30		38	Pt. Assessor's Lot No. 18, Vill. of Lime Ridge  xRx NW\(\frac{1}{4}\)NW\(\frac{1}{4}\); SW\(\frac{1}{4}\)NW\(\frac{1}{4}\); and Pt: NW\(\frac{1}{4}\)SW\(
JESSÍÉ	THE PROPERTY MANAGEMENT COME AND A 17 ST A COMMON STATE OF SHOW A 1 ST A 17 ST	ose Treptow		L.Contract 394333	Mar. 1974		8.30 3:00		'38	xPk NW\(\frac{1}{4}\)NW\(\frac{1}{4}\); SW\(\frac{1}{4}\)NW\(\frac{1}{4}\); and Pt: NW\(\frac{1}{4}\)SW\(\frac{1}{4}\) Sec. 35, T.  R6E, NF\(\frac{1}{4}\)NE\(\frac{1}{4}\); SF\(\frac{1}{4}\)NE\(\frac{1}{4}\); SE\(\frac{1}{4}\)NW\(\frac{1}{4}\) SE\(\frac{1}{4}\)NW\(\frac{1}{4}\); SW\(\frac{1}{4}\)NE\(\frac{1}{4}\); SE\(\frac{1}{4}\)NW\(\frac{1}{4}\) 1ying N& E of Co.
JAECH, Etal	Era	Norman	Dairyland Power Cooperativ General Telephone	394701	1974		8:30	"	381	
JAEDIKE	Herbert Elsie		Company of Wisconsin General Telephone	Easement 394702	Apr. 197	16_ 	_8:30	AM_	446 381	Pt: NEHNW Sec. 29, TION, R5E
JASON	John A.		Company of Wisconsin	Esmt. 394968	Apr 1971	16	8:30	MA	447 381	Pt: $SE_{+}^{1}NW_{+}^{1}$ Sec. 25, T9N, R5E Pt: Gov. Lot 4, Sec. 4, T13N, R6E, City Wiscon
JESSE	Dean A.		Dean A. Jesse	Surv.Aff.			8:30	MA C		

SURNAME JENKINS	GIVEN NAMES A TO K	GIVEN NAMES L TO Z	GRANTEE	1. NO. OF INSTRUMENT		OF RI	ECEPTIO	N	1. воок	DESCRIPTION OF LANDS
AND THE PERSON OF THE PERSON O	Beverly	1		2. KIND OF INSTRUMENT	MONTH	DAY	HOUR	PART OF DAY	2. PAGE	DESCRIPTION OF LANDS
	Archie L.		Farmers & Citizens Bank	394998 Cons. R.E. Sec. Agmt.	l Apr.		8:30	AM		Lots 3 & 4 Hillcrest Add. Vil. Merrimac
	A STATE OF THE STA	Dishard C	M. Norman Tymah otal	395006 Af <b>f</b> idavit	1974		10:2		381	Volume 211 of Deeds on page 78. Pt: $E_2^1NE_4^1SE_4^1$ Sec. 36, T12N, R6E.
	Geraldine Sue	Richard S.	W. Norman Lynch, etal	395042	1974	ا در			381	Lots 10 & 11, Block 3, White Pine Sub. being pt.
AMERICAN I AN ANTI-ORDINARY CONTROL OF TO 10 SECURIOR AND ANTI-ORDINARY CONTROL OF THE CONTROL O	Curtis P.		Arthur F. Zersen, etux	W.Deed 395161	May 1974	1_	3:45	PM_	709 281	SEANE, Sec. 1, TllN, R6E.
JARVIS	Harlow	Linda L.	LaVeta Hasz	Mortgage	May	7	8 2 30	AM	. 393	Pt. Lots 14 & 15, Blk. 11, Mott's 1st Add., City Reedsbur
JELLE		Marie A.	Richland Center Federal Savings & Loan Assin.	395453 Mortgage		2_	8 <b>±30</b> _	AM_	281 _582_	Lot 10, Pt. Lots 11 & 9, Blk. 6, Orig. Plat, Vill. Spring G
JESSE	Dean A.	monumental assessmental assessmental assessment assessm	Dean_A. Jesse	395455 Surv.Aff.	1974 May 2	21	9:12	AM		Pt: NW <sub>4</sub> SE <sub>4</sub> Sec. 36, Tl2N, R6E, City Baraboo.
JAKALSKI	ohn J. Bernar Edward	a R.	General Telephone Company_of_Wisconsin	395648 Esmt.	1974 May 3	31	8:30	AM		Pt: $NE_{4}^{1}SW_{4}^{1}$ Sec. 4, TlON, R7E, Tn. Merrimac.
JENKS	John D.	Penelope J.	Gary L. Richardson, etal	396593 W.Deed	1974 July		1:00	PM	383 482	Pt. NWANWA, Sec. 36-12-6, City of Baraboo.
JELINSKI	Anastasia S. Henry	ANTHER REPORTS WITH THE REAL PROPERTY AND THE REAL PROPERTY AND THE PROPER	David E. Gugger, etux	396814 W.Deed	1974 July 3	31	10:30	AM	383 630	Lot 59 Canary Add. to Lake Redstone Sub., etc.
JAHN ·	•	Marguerite H. Raymond H.		397352 Mortgage	197+ Aug.	29	3:30	PM	283 628	Lot 4 Blk 3 Stanleys Sub. City Baraboo
JENKS	John D.	Penelope J.	Gary L. Richardson, etux	397410 Q.C.Deed	1974 Sept.	_3	2:07	PM		Pt: SW4SW4 Sec. 10N, T12N, R6E, Tn. Delton.
JACOBS	Fabian		Baraboo Federal Savings and Loan Association	397737 Mortgage	1974		3:35	PM	284	Lots 16 & 17 Yellow Thunder Valley Sub. Tn. Delton.
JACOBS, Etal		Marian	Elda Reddeman, etal	398346 Q.C.Deed	1974 Oct.				385 337	Pt: $SW_{\frac{1}{4}}^{\frac{1}{4}}NW_{\frac{1}{4}}^{\frac{1}{4}}$ Sec. 4-10-7. Pt: $SE_{\frac{1}{4}}^{\frac{1}{4}}NE_{\frac{1}{4}}^{\frac{1}{4}}$ Sec. 5-10-7. $E_{\frac{1}{2}}^{\frac{1}{2}}NE_{\frac{1}{4}}^{\frac{1}{4}}$ Sec. 31-11-7
•	Daunene(Shaw)	A DEFENDING CONTRACT OF THE PARTY OF THE PAR	Ralph Weirich	398506 Q.C.Deed	1974 Nov.		11:10			An undivided $1/15$ th interest in & to: $E_{2}^{1}SW_{4}^{1}$ Sec.21. Pt: $SW_{4}^{1}NE_{4}^{1}$ ; $E_{2}^{1}SW_{4}^{1}$ ; Pt: $SW_{4}^{1}NW_{4}^{1}$ Sec.28,Tl2N,R7E.
			The second secon	398507	1974		· -		385	An undivided 1/15th interest in & to: E=SW+ Sec.21
`	Daunene(Shaw) Jayne L.	**************************************	Ralph Weirich Baraboo Federal Savings	Q.C.Deed . 398662	Nov. 1974		11:10		285	Pt:SWinEi; Eiwi; Pt:SWiwi Sec.28,TI2N,R7E.
JERMIER	Joseph P. Jayne J.	F FO THE MAIN OF PROPERTIES AND MAIN AND ADMINISTRATION ADMINISTRATION AND ADMINISTRATION AND ADMINISTRATION ADMINISTRATION ADMINISTRATION AND ADMINISTRATION AND ADMINISTRATION AND ADMINISTRATION AND ADMINISTRATION AND ADMINISTRATION AND ADMINISTRATION AND ADMINISTRATION AND ADMINISTRATION AND ADMINISTRATION AND ADM	and Loan Association State of Wisconsin, Depart-	Mortgage 398663	Nov. 1974				285	Pt: $NE_{4}^{1}SE_{4}^{1}$ Sec. 1, T13N, R5E
JERMIER	Joseph_P.		ment of Veterans Affairs	Mortgage 398812	Nov. 1974	19	11:50		385	Pt: $NE_{\mu}^{1}SE_{\mu}^{1}$ Sec. 1, T13N, R5E, Tn. Dellona
JANNEY	Erma B.	Rodney L.	Daniel Janney, etux Wisconsin Savings and Loan	W. Deed	Nov. 2	9	11:32	MA		Lot 3 Blk 1 Moore & Drown's Add. City Baraboo
JANNEY	Daniel R.	Mary	Association	Mortgage	Dec.	9	8:30	AM	282	Lot 3 Blk 1 Moore & Drown's add. city Baraboo
ELINEK	Daunene (Shaw	)	David M. Shaw	399116 Q.C.Deed	Dec.	24	8:30	AM	194	A one twenty-oneth int.of: $NW_{i\downarrow}^{1}NW_{i\downarrow}^{1}$ & Pt: $SW_{i\downarrow}^{1}NW_{i\downarrow}^{1}$ Sec.28; $NE_{i\downarrow}^{1}NE_{i\downarrow}^{1}$ Sec.29; Pt: $SE_{i\downarrow}^{1}NW_{i\downarrow}^{1}$ Sec.21,T12N,R7E.  An undivided1/15 interest in: $E_{2}^{1}SW_{i\downarrow}^{1}$ Sec. 21;
JELINEK	Daunene		Ralph Weirich	399291 Q.C.Deed	1975 Jan. 8	3	4:00	PM		Pt: SW <sup>1</sup> / <sub>4</sub> NE <sup>1</sup> / <sub>4</sub> , & Pt: SW <sup>1</sup> / <sub>4</sub> NW <sup>1</sup> / <sub>4</sub> Sec. 28, Tl2N, R7E, e/e.
AEDIKE, Estate .	A AND AND AND AND AND AND AND AND AND AN	Marie	Geraldine Rattmann, etal Sauk Prairie Historical	399501 Abr. Odr. of Summ. Asgmt.	1975 Jan. 2	23.1	1:40	AM	386 530	Wantanea, Sec. 31-11-6, Town of Sumpter.
JAEDIKE .	Irma D.	Robert A.	II.	399761 W. Deed 400179	1975 Feb. 1 1975	.4 8	8:30	AM	386 712 387	Pt: NWHNEH Sec. 16, TION, R5E, Tn. Honey Creek
JENNINGS		Roderick	North-West Telephone Compa	ny Esmt.	Mar.	19	2:45	PM	279	NE <sup>1</sup> <sub>4</sub> NE <sup>1</sup> <sub>4</sub> Sec. 14, T13N, R2E, Tn. Woodland Vil. Lake Delton
FACKIW		Pelagia	Stanislaw Pucek, etal	400429 Land Contr.			8:55	AM	387 455	Pt: Blk 9 Kingsley's Sub. in N2SW4 sec. 16,T13N, Ree/
JAKALSKĮ	Bernard, Edwa John	rd .	The State of Wisconsin	400868 Deed	1975 May 1		11:30	MA		Pt: $NE_{\mu}^{1}SW_{\mu}^{1}$ Sec. 4, Tlon, R7E
TAEGER .	Arlene	Otto J.,Jr.	Lorraine C. Halwax	400996 Q.C.Deed	1975 May 1	2	9:20	AM		Pt: $SE_{\frac{1}{4}}^{\frac{1}{4}}NW_{\frac{1}{4}}^{\frac{1}{4}}$ Sec. 29, T13N, R6E; Pt: $NE_{\frac{1}{4}}^{\frac{1}{4}}SW_{\frac{1}{4}}^{\frac{1}{4}}$ Sec. 29, T13N, R6E; etc.
ANNEY	Joyce A.	Thomas J	Western Federal Savings and Loan Association	401061 Mortgage 401254	1975 May	14	11:2	MA. C	287 330 388	Pt: $SE_{\frac{1}{4}}^{\frac{1}{2}}SE_{\frac{1}{4}}^{\frac{1}{2}}$ Sec. 15, TllN, R3E
JENKS	John D.	Penelope J.		x_Q.C.Deed	11	8, ,	2:40	PM	330	Pt: Lots 3 & 4 Blk 10 W.H. Jacobs Add. City Baraboo
AEGER	Frederick		Frederick Jaeger, etal	**************************************		6 :	10:00	AM		Pt: NELSW Sec. 1, TllN, R6E
JAEGER	Frederick	alia di Distributi di Sisting di Assaria di Sisting di	City of Baraboo	401423 Q.C.Deed	H - I	6 :	10:00	AM	_388 438	Land in Sec. 1, TllN, R6E - See Record
	Geraldine S.		C. W. Dyslin, etux	401498 Agreement	1975 June :	11	8:10	AM	388 501	Agreement, See Record.
JAY		Sharon I. Philip R.	**************************************	401613	1975			PM	287	Pt: $NW_{4}^{1}SE_{4}^{1}$ Sec. 36, T12N, R6E
nhai		Margaret H.		401653	1975 June				719 388 613	Lot 7 Blk. 3 White Pine Sub.
JAMESON	Dannie C	Patricia A		401796	1975 June				388 681	Pt: SW <sup>1</sup> <sub>4</sub> SW <sup>1</sup> <sub>4</sub> Sec. 20, Tl2N, R6E
•	Dennis G.		First Federal Savings and	402713	1975				289	Authorities and the second of
ANNEY	Joyce ·		Loan Association of Wiscon DeKal	403460	1975	1	8:30		47 390	Pt: SE <sup>1</sup> <sub>4</sub> SE <sup>1</sup> <sub>4</sub> Sec. 15, TllN, R3E R6E Vil. Lake Delton.
ACKIW,		•	the First National Bank in The First National Bank	Deed. 403485	1975		3:30	II.	390 559 289	Pt: N2SW2 Blk 9 Kingsley's Sub. Sec. 16, T13N/ Pt: N2SW2 Blk 9 Kingsley's Sub. in Sec. 16,
ACKIW ' :	and the state of t	Pelagia Norma I.	in De Kalb	Deed of Tru 403611	st Óct. 1975	6	3:50	PM		T13N, R6E, Vil. Lake Delton
SINSKI	Evelyn G.	Leon F.	William Sawatski, etux	W. Deed	Oct. 1 1975	3 :	l:55	PM	652	Lot 29 Hickory Hills Sub., Tn. Merrimac
JANUS	· Edward M.	Manganot	Harold J. Meyer, etux	403855 W. Deed 403893	Oct. 2	4 :	10:30	MA	391 60 290	Lot 8 Tanager Add. to Lake Redstone Sub.
AEDIKE	Be or some a part of the some state of the some	Margaret Richard W.	Donald E. Jaedike, etux	403893 Satn.	1975 Oct.	28	8:30	YA C	237	Volume 235 of Mortgages on page 121.
ACOBS	Fabian P.		John E. Lee	403988 W. Deed	4 ,		3:50	- 11	391 146	Lot 17 Yellow Thunder Valley Sub., Tn. Delton.
	Henry		David E. Gugger	404283 Satn.	Nov. 1	7 1	2:45	PM	290 657	Volume 283 of Mortgages on page 290  Lot 59 Canary Add. to Lake Redstone Tn. LaValle A onetwenty-oneth interest in: NWHW & PT: SWHNWH
ELINSKI			_ :	404601 Q.C.Deed	1975 Dec.	5 8	8:30	AM	391 560	A onetwenty-oneth interest in: NW\(\frac{1}{4}\)NV\(\frac{1}{4}\) & PI: SW\(\frac{1}{4}\)NV\(\frac{1}{4}\) Sec. 28. NE\(\frac{1}{4}\)NE\(\frac{1}{4}\) Sec. 29. W\(\frac{1}{4}\)SE\(\frac{1}{4}\)NV\(\frac{1}{4}\) Sec. 21, Tl2N, R/E
ELINSKI	Daunene		David M. Shaw		1 1	-1		. 11		
• .	•	Theodore		404642	1975		4:15	.	391	Lot 1 Certified Surv. 280 Vol. 2 Cert. Surv. P. 280
LINEK	Daunene Trma Harriet C	Theodore Stanley	David M. Shaw  William Sugden, etux Baraboo Federal Savings an Loan Association	404642 W. Deed	1975 Dec. 8 1975		İ	PM.	391 580	Lot 1 Certified Surv. 280 Vol. 2 Cert. Surv. P. 280

D LOCATE	NAME	BY	REFERENCE	то	KEYTABLE	IN	FRONT	OF THIS	SECTION

	RANTOR	1	GRANTEE	1. NO. OF INSTRUMENT	ļ	1	ECEPTIO		1. BOOK	DESCRIPTION OF LANDS
SURNAME	GIVEN NAMES A TO K	GIVEN NAMES L TO Z	GRANTEE	2. KIND OF INSTRUMENT	MONTH	DAY	HOUR	PART OF DAY	2. PAGE	DESCRIPTION OF LANDS
**************************************				404998	1975			,	291	
JESSE	Gordon L.	Ramona E.	The Baraboo National Bank	<b>Mortgage</b> 405265	197	6	3:10	Į.	49 <b>7</b> 392 340	Iand in City of Baraboo - See Record. Pt: Lots 8 & 9 & 10 Block 8 Orig. Plat Frairie
JESSIE, Estate	Clarence J.	Sharon I.	Florence M. Jessie	Ord.Sum.Se 405390	1976					du Sac. NEuSEu Sec. 18-10-5
JAY		Philip R.	Theodore L. Faul, etux	W. Deed 405517	Ján. 1976		2:35	PM	100 146 100	Pt: $NW_{4}^{1}SE_{4}^{1}$ Sec. 36, T12N, R6E Lots 13,14,15,16 Blk 61 Vil. Delton. Lots 4,5,
JAGGER		Marguerit	PR I THE REPORT FOR THE COLUMN TWO COLUMNS AND ADDRESS	oo Sub.Agmt	Jan.	28	2:30	PM	335	Blk 69 Pt: Lot 3,6,7 Blk. 69 Vil.Delton, etc.
JAMES	Ilene	Robert E.	First Federal Savings and Association of Wisconsin	oan 405629 Mortgage	Feb.	4	8:30	AM		City Reedsberg Re-plat of Motts 2nd Add. Assessors Lot 3007
JAEDIKE	Helen M. Donald E.		Robert A. Jaedike	405635 Esmt.	1976 Feb.	4	8:30	- 1	100 506	Pt: SW1SE1 Sec. 9-10-5 etc
JACKISCH	Henry Ella	p you you so nee courses and monthly conditional condi	Lloyd E. Donovan , Etux	405663 W. Deed	1976 Feb.		3:40			Lot 11 and Undivided $\frac{1}{2}$ int; in Lot 10 Bellevue Resort, etc.
JACKISCH	. Ella	o dissential extension in the self-self-self-self-self-self-self-self-	Ella Jackisch, etal	405724 Affidavit	1976 Feb.	<b>X</b>	4:25		100 630	Volume 149 of Deeds on page 258.
	Florence E.		John H. Houghton, etux	406082 Mortgage	1976		8:30		101	Lots 16 thru 20 Blk 44 Vil. Lake Delton
JAGOW .	Alfred C. Carole R.	C THEOREM THE THE THE PROPERTY CONTRACT	Baraboo Federal Savings	406328	Mar. 197				101	
ENKINS	James C. Dahlia C.		and Loan Association  Baraboo Federal Savings	Mortgage 406420	Mar. 197					S <sup>1</sup> / <sub>2</sub> Lot 6 & S <sup>1</sup> / <sub>2</sub> W <sup>1</sup> / <sub>2</sub> Lot 5 Blk 24 City Baraboo form.A Lot 2 Cert. Surv. Vol. 2 Cert. Surv. Page 176
JESSE	Arnold D.	Leonard H.	and Loan Association	Mortgage 406429	Mar. 1976	31	4:10	PM	706 101	Lot 2 Cert. Surv. Vol. 2 Cert. Surv. Page_176_ in_NW4SE4_Sec. 36-12-6,_City_Baraboo
TESŞE	Bertha		Leonard H. Jesse, etux	Satn.	Apr.	1	8:30	MA	720	Volume 178 of Mortgages on page 379
JESSEN, Etal	Carol	Richard	Eleanore C. Little	79793 Fin. St.		9	8:30	AM	FILED	Furniture, fixtrues, equipment located in Tn. Be
JACQUISH	Irma S.	Theodore M.	The Federal Land Bank of Saint Paul	406677 Mortgage	1976 Apr.	13	4:05	PN	102 123	Furniture, fixtrues, equipment located in Tn. Ba $E_{2}^{1}SE_{4}^{1}$ , $W_{2}^{1}SE_{4}^{1}SE_{4}^{1}$ Pt; $NE_{4}^{1}SE_{4}^{1}$ Sec. 9; $E_{2}^{1}SW_{4}^{1}$ Secw/except, Tiln, R3E, $A$ .
				407005	1976				102	
JENKS		R.S.	Floyd O. Dahlke, etal	Affidavit 407192	1976		10:20		102	Pt: Lots 10 & 11 Blk 15 City Baraboo form, Adam Volume 87 of Deeds on page 288. Pt: Lots 7 & 8
JENKS	Anastasia S.	R.S.	Dorothy F. Allison	Affidavit 407825	May 1976	6	3:15_	PM	833	Blk 1 City Baraboo, formerly Adams.
ELINSKI,	Henry	TO THE PROPERTY OF THE PARTY OF	James A. Turus, etux	W. Deed 409254	June 1976	7	8:30	MA		Lot 7 Oriole Add. Lake Redstone Tn. LaValle
JENKS		R. S.	Mabel McCoy	Affidavit_	Aug	10_	10:14	AM_	5	Land in Sec. 2-11-5, See Record.
ESSOP	Jeanette Wanl Gerald E.	ess ·	Western Federal Savings and Loan Association .	409363 Mortgage	1976 Aug.	16	10:00	MA C	106 165	Lots 1 and 2 Cert. Surv. 364 Vol. 2 Cert. Surv Page 364 being Pt:SE <sup>1</sup> <sub>4</sub> NE <sup>1</sup> <sub>4</sub> Sec. 7-12-5
ERRETT	Ellen Jay R.		Lola A. Griffin	409452 W. Deed	Aug.	976 18	2:45	PM	_ <b>106</b> 289	Pt: SWunEu Sec. 2, Tlln, R6E'
JAUCH	Allison A.	Robert A.	Baraboo Federal Savings and Loan Association	409614 Mortgage	1976 Aug				106	
	ALLISON A.	Marguerite I	•	409754	197	6	,,,,,,,,,,,,,,,,,,,,,,,,,,,,,,,,,,,,,,,		106	The state of the s
JAHN	ни в поличноствования на поличноствования на поличноство	Raymond H		409825	19	76	8:30		106	Lot 4 Blk 3 Stanley's Sub. City Baraboo Application for Tansfer of Joint Prop.
JANIAK, Est.	Harriet M.	Margaret	Joseph E. Janiak	Appl.Tran. 410426	Sep. 1976		2:05	PM	843 107	Volume 357 -165
JAEDIKE		Richard	Robert A. Jaedike, etux	Satn. 410777	0ct.	6	8:30	MA	707 108	Volume 235 of Mortgages on page 123
Janiak .	Joseph E.		Lynn A. Lamphiear, etux	W.Deed	Oct.	25	2:30	PM	260 108	Pt. SWINEI, Sec. 19-12-7, etc.
JESSE	Elsie Dahlia	Leonard H.	W.R.DuBois & Son, Inc.	410958 W. Deed	1976 Nov.	1	3:40	PM	534	$W_{2}^{1}SW_{4}^{1}$ Sec. 15, T11N, R7E, etc.
JAUQUET	,	William R.	Norbert E. Urban	410970 W. Deed	197 Nov.		8:30	AM	108 554	Lot_8 Wren Add. Lake Redstone Sub. etc.
JESS	Dolores C.	Robert S.	Baraboo Federal Savings and Loan Association	411103 Mortgage	1976 Nov.		11:02		108 763	Pt. SW4SE4, Sec. 3-10-7.
JESSE	Elsie Dahlia	Leonard H.		411106 W.Deed	1976		[ ]		108 770	
CONTRACTOR OF THE PROPERTY CONTRACTOR OF THE CONTRACTOR OF THE PROPERTY OF THE PART	THE A MANAGEMENT AND INTERPRETATION ORGAN MANAGEMENT AND ASSESS ACCURATE MANAGEMENT AND ASSESSMENT	MACHINER OF SAMERANI PROCESSING AND SAME A STREET SAME ASSESSMENT OF S	W.R. DuBois & Sons, Inc. Baraboo Federal Savings	411160	Nov. 1976				108	WZSW4, Sec. 15-11-7, etc.  City Baraboo
JENKS	John D.	Penelope J.	and Loan Association	Mortgage 411306	1976		10:40		851 109	Pt: Lot 1 all Lot 2 Blk 3 Skupniewitz's Sub./
JESSEN	Carole Donna E.	Richard_E.	Phillip Latorri, etux The Federal Land Bank	Assgn.L.C. 411415	Nov.	18  76	3:20	PM	139	Reel_108, Image_358
JERRETT	Gary L.		of Saint Paul	Mortgage	Nov.	23	4:20	PM	310	Rkx SELSWL Pt: SWLSWL Sec. 32, T13N, R2E
JESSE	Dahlia	Leonard_H	James_Balfanz, etux	411558 Land Contra		. 2	8:30	AM	109 514	$NW_{+}^{1}SE_{+}^{1}$ ; $SW_{+}^{1}SE_{+}^{1}$ Pt: $NE_{+}^{1}SW_{+}^{1}$ ; Pt: $SE_{+}^{1}SW_{+}^{1}$ Sec. 11, T10N, R5E
JAGOW	Florence Alfred		Ralph W. Behling, etux	411729 Mortgage	197 Dec	1	) 3:00	PM	109 737	Lots 16 thru 20 Blk 44 Vil. Lake Delton
ENEWEIN	AND A STREET, AN	Laura	Frank H. Haselwander,Jr	412080	1976 Dec.	5			110	Pt: Frac. 4 Vil. SaukCity Sec. 12, T9N, R6E
		Daura		412128	197	76			110	A 13/56 int. in $NW_{4}^{1}NW_{4}^{1}$ & Pt: $SW_{4}^{1}NW_{4}^{1}$ Sec. 28
JELINEK	Daunene		Janice Shaw	0.C.Deed 412129	Dec.	30			110	$NE_{u}^{\frac{1}{2}}NE_{u}^{\frac{1}{2}}$ Sec. 29 $W_{u}^{\frac{1}{2}}SE_{u}^{\frac{1}{2}}NW_{u}^{\frac{1}{2}}$ Sec. 21, tl2N, R7E A 11/56 int. in $NW_{u}^{\frac{1}{2}}NW_{u}^{\frac{1}{2}}$ & Pt: $SW_{u}^{\frac{1}{2}}NW_{u}^{\frac{1}{2}}$ Sec. 28 $NE_{u}^{\frac{1}{2}}NE_{u}^{\frac{1}{2}}$ Sec. 29, $W_{u}^{\frac{1}{2}}SE_{u}^{\frac{1}{2}}NW_{u}^{\frac{1}{2}}$ Sec. 21, Tl2N, R7E.
JELINEK	Daunene		David M. Shaw	Q.C.Deed 413308	Dec.		9:50	MA		NETNET Sec. 29, WISETNET Sec. 21, TI2N, R7E.
TESSIE	Frantie L.	Raymond C.	Arra R. Fleming .	W. Deed 413906	Mar.	9	4:05	Pì	112 248	NW TNW T; SW TNW TPt: NW TSW TSC. 35, Tlln, R6E. NETNET; SENE; Pt: NETSET Sec. 34, Tlln, R6E
JAEKEL	Anita A.	and the second contract contra	Sauk County Highway Dept.	Hwy. Convey			10:50	AM		Pt. $NE_{4}^{1}SE_{4}^{1}$ , Sec. 7-13-6, Town of Delton.
JAUQUET		William R.	Robert E. McIntyre	413982 W.Deed	1977 Apr.	14	8:30	AM_	113 403	Lot 9 Wren Add. Lake Redstone Sub. etc.
TAECH	Jeanette	Mervin	The Reedsburg Bank	414023 R.E.S.Agt.	1977	7	8:30		113 466	Lot 16 & W1 Lot 17 Blk 13 Orig. Plat City Reeds
AECH, etal	Donald D.		State Bank of Cazenovia	414483	∥ 1977	'			114	
от достоя не востоя об не востоя об не востоя от применения в подостоя от применения в подостоя от применения п	Carol M.			Mortgage 414680	May 197	77	8:30		190 114	Pt. E1 Geo 23 MON PEF Mp Myor
JANNEY	Gordon C.		Lawrence D. Owens, etux	Q.C.Deed 415204	May _197'	7	8:30		115	Pt: SE <sup>1</sup> / <sub>4</sub> Sec. 23, T9N, R5E, Tn. Troy Volume 361 of Deeds on page 232.
JINKINS, Est.	Garland F.	the mint any about a situation and accommission and accommission as an ex-	Veta J. Jinkins	Appl.Tran. 415445	June 1977		8:30	AM	322	Volume 376 on page 612 Lot 10, $S_{\overline{2}}^{\frac{1}{2}}$ lot 11, pt. $W_{\overline{2}}^{\frac{1}{2}}$ lot 9, Blk. 6 Orig.
JELLE	The second secon	Marie A.	Terrance L. Bindl	W. Deed 415446	June 197	<u>13</u>	8:30	_AM	115 663 115 664	Plat, Vill. Spring Green.  Lot 10, S2 lot 11, pt. W2 lot 9, Blk. 6 Orig.
		_			. ~ ~	7	. '			HIAM III WA IND II III WA IND II DIW N 1991

John E. Lee

JACOBS

Fabian P.

16-F GRANTOR DATE OF RECEPTION NO. OF INSTRUMENT DESCRIPTION OF LANDS GRANTEE KIND OF INSTRUMEN 2. PAGE GIVEN NAMES L TO Z HOUR GIVEN NAMES A TO K SURNAME Baraboo Federal Savings Mary C. 416376 Lot 2 Country Side Sub. Vill. Sauk City pt. NW中, 12-9-6. 202 and Loan Association Mortgage July 19 9:35 AM **JESBERGER** Paul E. 118 416942 Baraboo Federal Savings 1977 96 Lots 1 & 2 Blk 15 Turner & Grubb's Add. Vil. Sauk City 10 8:45 AM and Loan Association . Mortgage Aug. Sharon M. **JENKINS** Jerome F. 118 416994 1977 Lots 8 Blk. 1 Junge's Rodneydale Sub. Vil. Sauk Luvern V. Sprecher, etal W. Deed 12 8:30 AM 172 City being Pt:  $SE_{\mu}^{1}SW_{\mu}^{1}$  Sec. 1-9-6 **JENKINS** Sharon M. Aug. Jerome F. 417051 118 1977 Marguerite H. 15 10:40 AM Lot 4 Blk 3 Stanley's Sub. City Baraboo Harold Machtan 248 Raymond\_H.\_ Mortgage Aug. JAHN\_ 118 844 Pt: Lots 6 & 7 and Pt: Lots 8 & 9 Henneberg's Ad. 417474 31 8:30 The Reedsburg Bank Aug. Ellen J. Ronald A. Mortgage Vil. LaValle all in Block 3 **JERDEE** onna E. The Federal Land Bank of 417781 1977 10:30 AM 3 119  $322 \text{ SE}_{1}^{1}\text{SW}_{1}^{1} \text{ Pt: } \text{SW}_{1}^{1}\text{SW}_{1}^{1} \text{ Sec. } 32, \text{ T13N, R2E}$ JERRETT Gary L. Saint Paul Mortgage Sep. 13 417811 1977 The First National Bank 417811 and Trust Company of Baraboo Mortgage Sep. 14 8:30 AM 366 Lot 27 Ritzenthaler's Add. City Baraboo Audrey Robert L. JANKE Lot 1 Cert. Surv. 44 Vol. 1 Cert. Surv. Page 44 being Pt: SW4NW4 & NW4NW4 Sec. 12-13-3, Tn. LaValle 417845 119 W. Deed Sep. 14 PM 2:30 Roger F. Ott, etux JEPSON, Etal Chris G. 417875 1977 The First National Bank and 456 119 Betty L. Bertha L. **JENNINGS** Mortgage Lot 5 Blk. 2 Moore & Drown's Add. City of Baraboo. Trust\_Company\_of\_Baraboo 9:55 AM Sep. 15 417971 Sep. |19 600 W. Deed ΑM 11:30 **JERSCHEFSKE** John H. Joseph Ricca, etux Lot 39 Kingfisher Add. Lake Redstone Sub. Commodity Credit Corporation 92044 197 FILED 23 1:30 FERRETT Fin. St. PM Corn Crib, etc. SELSW Sec. 32, T13N, R2E, Tn. Wood and Gary Sauk County ASCS Sep/ 418170 1977 Pt: N2SW1 Sec. 16, T13N, R6E Sep. 27 8:30 MΑ 895 Q.C.Deed **JACKIW** Kornelia Nicholas Jackiw 418171 197 896 27 8:30 AM Pt: $N_{2}^{1}SW_{4}^{1}$  Sec. 16, T13N, R6E Bank of Wisconsin Dells Sep. Nicholas Mortgage JACKIW Unidivided \frac{1}{2} int. in Lot 2 Cert. Surv. Map Vol. 418514 1977 120 433 Page 176 in  $NW_{u}^{1}SE_{u}^{1}$  Sec. 36-12-6 4:15 PM Dahlia Leonard H. Jesse Cert. Term .Oct. JESSE, Est. 418571 1977 120 2:35 PM 509 Lot 4 Birnam Woods Sub John D. Kenneth J. Clary, etux W. Deed Oct. Penelope **JENKS** 1977 121 Florence 419093 Nov. 2 1:55 PM 323 Lots 16 thru 20 Blk 44 Vil. Lake Delton Ralph W. Behling, etux Mortgage Alfred JAGOW Undivided 1/6 int. in:  $NE_{\mu}^{1}SW_{\mu}^{1}; SE_{\mu}^{1}SW_{\mu}^{1}; SW_{\mu}^{1}SW_{\mu}^{1};$  Pt:  $NW_{\mu}^{1}SW_{\mu}^{1}$  Sec. 26, TllN, R3E 419154 121 1977 11:00 AM 403 Delbert Westedt, etux W. Deed Nov. JAECH Jeanette 419945 1977 122 13 8:30 562 Pt. Blk. 10 Kingsley Sub. Vill. Lake Delton. Pelagia Chester P. Kon W.Deed AM JACKIW Dec. 1977 419972 122 8:30 604 Pt:  $SW_{\overline{u}}^{1}SW_{\overline{u}}^{1}$  Sec. 33, Tl3N, R3E, Tn. LaValle 14 W.C.Deed Dec. **JEFFERIES** James F. Marvin Hartje, etux Helen 420127 1977 122 836 21 Surrender of Lease - See Record 3:05 JACOBI Harry Bluffview Acres, Inc. urr.Lease Dec. 1977 Dec. 122 838 420128 Helen 21 3:05 Contr.Sale PM Bluffview Acres, Inc. Apt. 1 Bldg. H. Bluffview Courts, Tn. Sumpter JACOBI Harry First Federal Savings and Loan Association of Madison Cindy L. Jeffrey D. 420187 122 Mortgage Dec. 931 11:25 AN JICINSKEY Lot 7 Blk 2 Stanley's Sub. City Baraboo 420415 1978 123 6 312 Pt. Kingsley's Sub. loc. N2SW4, Sec. 16-13-6. **JACKIW** Nicholas Kornelia Jackiw 8:30 AM Mortgage Jan. Julia Pt:  $NE_{\mu}^{1}NW_{\mu}^{1}$  &  $NW_{\mu}^{1}NE_{\mu}^{1}Sec.$  16, Tl3N, R6E Village 422715 1978 126 JAKUBOW, Etal Frank Piotr Moszczyc, etux Q.C.Deed Apr. 25 11:45 AM 895 of Lake Delton 127 25 422770 1978 Lot 3 Blk 1 Moore & Drown's Add. City Baraboo Apr. 27 2:16 Daniel R. Q.C.Deed Mary Lou Janney JANNEY 127 26 422771 1978 JANNEY 27 2:16 PM Daniel R. Janney Mortgage Apr. Lot 3 Blk 1 Moore & Drown's Add. City Baraboo Mary Lou 422801 1978 127 Lot 8 Blk 1 Withington's Add. City Baraboo and David Vignali Q.C.Deed 28 1:05 PW Pt: SW Frac. NW Sec. 1, TllN, R6E **JAGODINSKI** Marian Apr. 127 419 John 423027 1978 Pt:  $NE_{\pi}^{1}SW_{\pi}^{1}$  Sec. 10, T7N, R4E 3:40 PM Land Contr 5 Raymond H. Bukal, etal May JAKALSKI Edward 1978 423470 128 Lot 3 Peaceful Acres loc. NW#SW#, Sec. 9-12-6 **JEFFERS** Carol E. Myron F. The Baraboo National Bank Mortgage 24 3:25 PM Town of Delton. May. 1978 Lots 1 & 2 Cert. Survey No. 364 rec. Vol. 2, page Jeanette Wanless 423695 128 466 **JESSOP** Gerald E. Charles H. Brandt 3:40 PM 364 being pt. SETNET, Sec. 7-12-5 Town Excelsion. W.Deed June 425537 1978 \_131 Pr.Atty. Aug. 11 10:20 AN 293 **JENSWOLD** Esther Raymond Henry Jenswold Power of Attorney - See Record Florence C. The Home Savings 425973 1978 Lots 5 & 6 Blk. 19 Turner & Grubb's Add. Vill. Sauk City. Pt:  $SE_{\overline{4}}^{1}$  Sec. 32, T13N, R3E.  $E_{\overline{2}}^{1}SE_{\overline{4}}^{1}SW_{\overline{4}}^{1}$  & Pt:  $SW_{\overline{4}}^{1}SE_{\overline{4}}^{1}$  Sec. 29, T13N, R3E, etc. JANNEY Clarence G. 30 1:15 PM 905 Mortgage 426232 Aug. and Loan Association . 132 394 1978 Mary E. Russell E. 11 8:30 AM Land Contr. **JESSOP** Gerald E. Jessop, etux Sep 427251 1978 Lot 13 Hickory Hills Sub. Town Merrimac w/exceptions. JASINSKI, Estate Hillard F. Helen A. Jasinski Cert. Term. Oct. 25 10:00 AM 929 E $\frac{1}{2}$ SE $\frac{1}{4}$ SE $\frac{1}{4}$ ; pt. W $\frac{1}{2}$ SE $\frac{1}{4}$ SE $\frac{1}{4}$ ; NE $\frac{1}{4}$ SE $\frac{1}{4}$ , Sec. 9; pt. E $\frac{1}{2}$ SW $\frac{1}{4}$ , Sec. 10-11-3. 134 The Federal Land Bank 1978 427459 of Saint Paul 2:30 PM 277 JAQUISH Irma S. Theodore M. 1 Nov. Mortgage 427716 1978 134 Pt: Kingsley's Súb. of the N2SW1 Sec.16. 643 134 866 Nicholas Tadeusz Przytula, etux L.Contr. 427848 13 8:40 AM T13N, R6E, Vil. of Lake Delton. Nov. JACKIW 1978 Pt:  $NW_{\overline{u}}^{1}NE_{\overline{u}}^{1}$  Sec. 2, Tlln, R6E Wayne J. Ord.Sum.Se . Nov. 15 1:]\$ PM JESSOP, Est. Ruth J. Jessop 428528 136 127 United States of America 428528 Farmers Home Administration Mortgage 1978 Donna E. 8:01 AM Dec. 15  $SE_{\overline{u}}^{1}SW_{\overline{u}}^{1}$ ; Pt:  $SW_{\overline{u}}^{1}SW_{\overline{u}}^{1}$  Sec. 32, T13N, R2E **JERRETT** Gary L. 1979 ~136 429063 906 1/3 int. in: Pt:  $NE_{4}^{1}SW_{4}^{1}$  Sec. 4, TlON, R7E, Tn. Merrimac Jan. 12 9:15 AM Bernard R. Fin.Jdgmt. JAKALSKI, Est. John Jakalski, etal 1979 Jan. 137 497 Reel 131 Image 792. Pt:  $E_{\overline{a}}^{\frac{1}{2}}$  Frac.  $NW_{\overline{a}}^{\frac{1}{2}}$  Sec. 19, 429403 Delores D.,Daniel J. Joseph A. Thomas A. 2:12 PM 30 ssign.L.C. TllN, R6E, Tn. Baraboo Janet Smentek JAROCH 429871 1979 Feb. 138 256 Satn. Nicholas Jackiw 27 10:25 AM **JACKIW** Kornelia Reel 123 Image 312 \_430053 W. Deed 1979 138 510 3:00 PM 7 Mar. JACKIW Nicholas Tadausz, Przytula, etux Pt:  $N_2^1 SW_4^1$  Sec. 16, T13N, R6E Kingsley's Sub. 1979 430117 Thomas J. Mar. 12 1979 591 139 Pt. SELSE, Sec. 15-11-3. Lot 5 Blk 1 Vil. West Baraboo form. Vil. Lyons. Kevin J. Hammer JANNEY Joyce A. 9:45 AM W.Deed 430495 The First National Bank and Trust Co. of Baraboo 30 4:10 PM 175 Lot 8 Pine Acres Sub. Tn. Baraboo w/except. Mortgage Mar. **JAMESON** Patricia\_A. Dennis G. Lots 11,12,13,14 Certified Survey No. 89 loc. 1979 5 296 430765 Apr. 13 8:30 AM SWHNEH & SEHNEH, Sec. 6-8-5. Lis Pens JAHNS, Plaintiff Betty Gilbert, Defendant Jeffrey 430846 Noima E. 139 687 1979 18 8:30 W. Deed AM Lot 9 Plat of Monument Plantation Tn. Spring Green Roland W. Peetz Apr. **JENKIN** Samuel E. 1979 431093

30

Apr.

App.Trans.Jt.Prop.

JAKUS, Estate

Leonard

<u>June Jakus</u>

2:00

99

Volume 368 of Deeds on page 88.

DO LOCATE NAME BY	REFERENCE	TO KEYTABLE	IN FRONT	OF THIS	SECTION.

G	RANTOR		GRANTEE	1. NO. OF INSTRUMENT	DATE	OF R	ECEPTIC		1. BOOK	DESCRIPTION OF LANDS
SURNAME	GIVEN NAMES A TO K	GIVEN NAMES L TO Z	GRANIEL	2. KIND OF INSTRUMENT	MONTH	DAY	HOUR	PART OF DAY	2. PAGE	DESCRIPTION OF LANDS
	Julia			431273	1979	,			140	
AKUBUW	Frank Constance D.		Bank of Wisconsin Dells	Mortgage 432751	May_ 1979		11:10		142_	Pt. $SW_{\mu}^{1}NW_{\mu}^{1}$ & $SE_{\mu}^{1}NW_{\mu}^{1}$ , Sec. 16-13-6 Town Delton.
JARECZEK	Frank J.		Lloyd L. Persinger, etux  Etal	W. Deed 432955	_July 1979		8:30	[	687 143	Lot 2 Gull Add. Lake Redstone Sub.
JAMES, Etal	Frances M.	Thomas F.	Super Valu Development, In	c. Term	July 1979	16	2:50	PM	65	Termination of Lease - See Record
JAQUISH	Irma	Theodore M.	The Federal Land Bank of Saint Paul	433046 Mortgage	July	20_	1:35	PM.	197 143	EŻSEŻSEŻ; pt. WŻSEŻSEŻ; NEŻSEŻ; Sec. 9; pt. EŻS SWŻSWŻ, Sec. 10; pt. NWŻNEŻ, Sec. 22, Tlln, R3E
JEWELL	Glen	Patricia	Bank of Spring Green	433380 Mortgage	1979 Aug.	2	8:30	AM	782	Lot 12 & W2 Lot 11 Blk 8 Orig. Plat Vil. Plain
JACOBS	Gloria	Osie	Miriam L. Schilling	433491	1979 Aug.	7	8:30	AM	144 13	Pt. NEuswi Sec. 35, TllN, R7E, Tn. Merrimac
JENEWEIN	• • • Ann recommendation	William	Charles M. Bongard, etux	434034 W.Deed	1979		1:15		144	Pt. lots 5 & 6 Blk. 1 Owen's Sub. Vil. Prairie
at a series of the Assessment and As	Daniel J.	Marlene E.	Western Federal Savings	434081 Mortgage	1979				144	Pt: SW4SE4 Sec.9,T12N,R4E, also known as
_JACQUART	Danter 0.		and Loan Association	434084	Aug. 1979				910 144	Lot 255, Assess. Plat, City of Reedsburg.
JAQUISH	and a state of the	Patricia Cass	ti Gerald H. Weiss, etux	WDeed 434219	Aug.				917 145	Pt: $SW_{\mu}^{1}NW_{\mu}^{1}$ Sec. 8, Tl2N, R5E, Tn. of Excelsion.
JEROME	Ena C.		Joseph W. Jerome	Q.C.Deed	Sep. 1979	7	10:00	AM_	172_	Lot 13 Mourning Dove Lake Redstone etc.
JESSOP,_Estate		Russell_E	Mary_E. Jessop	434319 Fin.Jdgmt.	Sep. 1979	12.	10:05	AM	322	Lot 1 Cert. Survey No. 810 rec. Vol. 4, page 81 pt. NELWA & SELNUL, Sec. 32, T13N, R3E Tn. Lav
JAQUISH		Theodore	Theodore Jaquish, etux	434510 Q.C.Deed	Sep.	20_	8:30	AM .	615	Pt. $E_2^1SW_{\frac{1}{4}}^1$ , Sec. 10; $SW_{\frac{1}{4}}^1SW_{\frac{1}{4}}^1$ , Sec. 10; $E_2^1SE_{\frac{1}{4}}^1SE_{\frac{1}{4}}^1$ , Sec. 9 all Tlln, R3E w/exceptions.
JAQUISH	Irma	Theodore	Theodore Jaquish, etux	434511 Q.C.Deed	1979 Sep.	20_	8:30	AM	145 616	Pt. $W_{2}^{1}SE_{u}^{1}SE_{u}^{1}$ & $NE_{u}^{1}SE_{u}^{1}$ , Sec. 9-11-3.
JEROME	_Joseph W		Charles Evans, etal	434641 Land Cont.	1979 Sep.	27	8:30	AM	145 805	Lot 13 Mourning Dove Add. Lake Redstone Sub. et
JAQUISH		Reginald T.	Reginald T. Jaquish, etal	434671 Q.C.Deed	1979 Sep.				145 841	Pt. $W_2^1NW_4^1$ , Sec. 8, Tlln, R3E.
	of Attorney	Meginaru 1.		434816	1979				146	
JENSWOLD, by Power/	Esther Emma E.	- normannar ar e amidiktikonalni sehelikusushin alahik dapaktehinine-	Richard M. Putz, etal	W.Deed 434894	0ct.		3:50		146	Lot 11 Withington's Add. City Baraboo.  Blk 3 Lots 11 & 12/Post & Hoxies Add. Vil. Spring Gree
JACOBY	Kenneth J.		Bank of Spring Green	C.R.E.S.Agt 434895	. Oct.				146	* The state appropriate 1 20 CO Actions 10 CO ACTION 10 C
JACOBY		Randall L.	Bank of Spring Green	Mortgage 435507	0ct.	8	8:30	AM	210 147	Pt. $NE_{\mu}^{1}SE_{\mu}^{1}$ Sec. 12, T8N, R3E
JAMES	Ilene	Robert E.	The Reedsburg Bank	C.R.E.S.Agt. 435628	Nov.	_5_	8:3	A		Assessor's Lot 306 City Reedsburg
JANECHECK	Diane A. Harold R.		Thorp Finance Corp.	mortgage			8:30	AM	379	Pt. $NW_{\mu}^{1}SE_{\mu}^{1}$ Sec. 26, Tl3N, R3E, Tn. LaValle
JAMESON	Dennis G.	Patricia A.	James A. Cole, etux	435730 Mortgage	H	15	2:35	PM		Pt. $SW_{\frac{1}{4}}^{\frac{1}{4}}NE_{\frac{1}{4}}^{\frac{1}{4}}$ Sec. 34, Tl2N, R6E, Vil. West Barab
JENKS		Ruth E.	R. S. Jenks	435982 Power Atty	1979 Nov.	28	9:32	AM	147 941	Power of Attorney - See Record.
JASPER	Janet	and the second s	Joint School Dist. No. 1, Village of Cazenovia, etc.	435985	1979		10:00	1 1	147 _943	Pt. NW4NW4 & NE4NW4, Sec. 9-11-3.
JICINSKY	Cindy L Jeffrey D	and here decrease applicationally declarate substitutional new section on the sec	James A Sanner, etux	436138 W Deed	1979 Dec		9:30		148	Lot 7 Blk 2 Stanley's Sub City Baraboo
			General Telephone	436345	1979				148	
JESSIE	Florence M Era D.	,	Company of Wisconsin	Esmt 436597	1980		3:35		148	Pt NE <sup>1</sup> / <sub>4</sub> SE <sup>1</sup> / <sub>4</sub> Sec 18 TlON R5E Tn Honey Creek
JAEDIKE	Herbert A. Era D.		Ronald H. Jaedike, etux	Land Cont. 436598	Jan. 1980	7_	8:30	AM	934 148	NEդNWդ, Sec. 29, TlON, R5E Town Honey Creek.
JAEDIKE	Herbert A. Era D.		Ronald H. Jaedike, etux	Q.C.Deed 436599		7	8:30	AM .	936 148	NW TNW T, Sec. 29, TlON, R5E Town Honey Creek.
JAEDIKE	Herbert A.	a 4 - Ann. Mark 118 (1) - Attachmicalisticalistic benomber - Mr M. Arthonicalistic b	Ronald H. Jaedike, etux	Q.C.Deed	Jan.	7	8:30	AM_	937	Sec. 29, TlON, R5E Town Honey Creek.
JAEDIKE	Era D. Herbert		Ronald H. Jaedike, etux_,	436793 Rel.Tx.In.	1980 Jan.	16	8:30	AM.	254	Release of Gift Tax Lien - NW WWW W W W W W W W W W W W W W W W
JELINEK, Etal	Daunene		Steven R Pointon	437051 W Deed		29	11:0	5 AM		Pt SE <sup>1</sup> <sub>4</sub> NW <sup>1</sup> <sub>4</sub> Sec 36 Tl2N R6E City Baraboo
Per.Re JERNANDER,Estate,by/		Selma E.	LaMasney Brothers, etal	437169 L Contract	1980 Feb	6	2:55	PM	_149 933	Pt NW1SW1 Sec 36.Tl2N.R6E
	Irma		State of Wis.Dept.Agric., Trade & Cons.Protection, et	437281	1980		8:30		150	Pt $NW_{\downarrow\downarrow}^{1}SW_{\downarrow\downarrow}^{1}$ Sec 36,T12N,R6E Lot 1 Cert Surv 354, Pt $W_{2}^{1}SE_{\downarrow\downarrow}^{1}SE_{\downarrow\downarrow}^{1}$ , $NE_{\downarrow\downarrow}^{1}SE_{\downarrow\downarrow}^{1}$ Sec 9- $E_{2}^{1}SW_{\downarrow\downarrow}^{1}W$ /except, $SW_{\downarrow\downarrow}^{1}SW_{\downarrow\downarrow}^{1}$ Sec 10, $E_{2}^{1}SE_{\downarrow\downarrow}^{1}SE_{\downarrow\downarrow}^{1}$ 9-11-3
AQUISH, Etal	Trima		_	437352	1980				150	
JANECEK, Est		Verla R	Arnold A Janecek	437404	Feb 1980		10:25		150	
JEFFERS	Carol E	Myron	Werner O Kummerow, etux	W Deed 437552	Feb 1980		_3:30	1 1	385 150	Lot 3 Peaceful Acres in $NW_{\frac{1}{4}}^{\frac{1}{4}}SW_{\frac{1}{4}}^{\frac{1}{4}}$ Sec 9 Tl2N R6E
JEWELL	Adele D Donna E	`	LaVerne Koenig, etux The Federal Land Bank	W Deed 437678	Mar 1980	3	2:25	PM	586 150	$\frac{W_{2}^{1}NW_{4}^{1}}{W_{4}^{1}}$ & $\frac{NW_{4}^{1}SW_{4}^{1}}{W_{4}^{1}}$ Sec 4Tlln R4E
JERRETT	Gary L		of Saint Paul	Mortgage 438114	Mar 1980	10	8:30	MA.	778	$SE_{\overline{4}}^{1}SW_{\overline{4}}^{1}$ & Pt $SW_{\overline{4}}^{1}SW_{\overline{4}}^{1}$ Sec 32 T13N R2E
JAMESON	Dennis G.	Patricia A.	Frank A. Binter, etux	Land Cont. 438944	Apr. 1980	,2_	2:20	PM.	151 471 <b>1</b> 52	Lot 5 Blk. 1 Vill. West Baraboo form. Vill. Ly
ANECHECK	Diane A. Harold R.		Thorp Finance Corporation	Mortgage	May	27	8:50	AM	862	Pt. $NW_{\mu}^{1}SE_{\mu}^{1}$ Sec 26, Tl3N, R3E Tn. LaValle
JERNANDER, Est. by F	er.Rep.	Selma E.	eta LaMasney Brothers Ptnshp.	Per.Rep.D	1980 eed Ma		3:0	XO PM		Pt. NW4SW4 Sec 36, T12N, R6E
ANNEY		Mary	The Baraboo Community Development Authority	439756 Mortgage	1980 July		3:00	1 1	154	Lot 3 Blk 1 Moore & Drowns' Add. City Baraboo
JICINSKY	Cindy L. Jeffrey D.		The Baraboo National Bank	439891	1980		CAMPINGUE AND AND ADDRESS OF		154 369	Reel 148 Image 175
HARMOUT , MILET 1879 ; * A TERMINE MARTINE OF ACCUSE OF    ** * * * * * * * * * * * * * * * *	MARINERIN NE	T 33	······ · · · · · · · · · · · · · · · ·	440036	1980		· · ·	"	154	
AEDIKE	Eddison	Louella	Alfred L. Deyo, etux	Satn. 440252	July 1980			1 1	154	Volume 250 of Mortgages on page 216
JAKUS	June	.,	Jan R. Aslaksen, etuk Baraboo Federal Savings	Land Cont. 440261	Aug. 1980	8	8:30	MA	884 154	$N_{2}^{1}NE_{4}^{1}$ Sec 5, Tl3N, R4E
JENKS	John D.	Penelope J.	And Loan Association	Mortgage	Aug. 1980	8	10:15	MA	896	Pt. Lot 1 all Lot 2 Blk 3 Skupniewitz'd Sub. Ci
JACQUART	Daniel J.	Marlene E.	Roger L. Frank, etux	W. Deed	Aug.	25	11:30	AM	427	Lot 255 Assessor's Plat City Reedsburg
	Carol M.		L ,	440809	1980		2.05	DM	155	pt. $SE_{\overline{\mu}}^{1}SW_{\overline{\mu}}^{1}; NE_{\overline{\mu}}^{1}SW_{\overline{\mu}}^{1}; NE_{\overline{\mu}}^{1}SE_{\overline{\mu}}^{1}; NW_{\overline{\mu}}^{1}SE_{\overline{\mu}}^{1}; SW_{\overline{\mu}}^{1}SE_{\overline{\mu}}^{1}; SE_{\overline{\mu}}^{1}SE_{\overline{\mu}}^{1}; _{\overline{\mu}}^{1}; SE_{\overline{\mu}}^{1}SE_{\overline{\mu}}^{1}; SE_{\overline{\mu}}^{1}SE_{\overline{\mu}}^{1}; SE_{\overline{\mu}}^{$
ANNEY	Gordon C.	Marguerite	Gordon C. Janney, etux	Q.C.Deed 440843	Sep. 1980	4	2:05	LM	78 <b>6</b> 155	Bec. 23, 1911, K/E



G I	RANTOR		CDANTEE	1. NO. OF INSTRUMENT	DATE	OF F	RECEPTION	N	1. воок	DESCRIPTION OF LANDS
SURNAME	GIVEN NAMES A TO K	GIVEN NAMES L TO Z	GRANTEE	2. KIND OF INSTRUMENT	MONTH	DAY	HOUR	PART OF DAY	2. PAGE	DESCRIPTION OF LANDS
JAECH	Donald D.		Western Federal Savings and Loan Association	441232 Mortgage	1980 Sep	29	11:3	) AM	156 579	Pt. E-1NW Sec 1, T13N, R2E
JINKINS	o varr > 600 establisheden	Veta	Thomas R. Hinz, etux	441444 W.Deed	1980 Oct.	8	2:00		156	Pt. SW4NW4, Sec. 33, Tl2N, R5E Vil. Rock Springs form. Ab
AMESON	Dennis G.	Patricia A.	Baraboo Federal Savings and Loan Association	441611	1980	1	11:35		157	Lot 8 pt. lot 9 Pine Acres Sub. Tn. Baraboo.
NECEK	Carmen J.		The Reedsburg Bank	Mortgage 441852 Mortgage	1980	28	9:30	AM	157 617	Pt. SE <sup>1</sup> <sub>4</sub> SW <sup>1</sup> <sub>4</sub> Sec 18, TlON, R5E Tn. Honey Creek
	Carmen 3.	*		442166 W. Deed			2:05			Pt. SWUNWU, Sec. 33, Tl2N, R5E Vill. Rock Springs form Ab.
JINKINS		Veta	Thomas R. Hinz, etux  Respondent Verla Rose Janecek,	442382			1:20			ll
JANECEK, Petitioner	Arnold A.  Donna E.	and the state of the contract of the state o	The Federal Land Bank	Lis Penden 442840	1980	k			159	Pt SW 1 35-12-6, City of Baraboo
JERRETT	Gary L.		of Saint Paul	Mortgage	Dec.	22	10:10	AM	460	SE $\frac{1}{4}$ SW $\frac{1}{4}$ , pt. SW $\frac{1}{4}$ Sec. 32,T13N,R2E.
						-				
		·								
		· · · · · · · · · · · · · · · · · · ·				ļ				
		Andread shared authorizing confessionals decisioned resources and confessional at the				ļ		<u>.</u>		
						<b>.</b>			_	
~									a or as a superconnect super or a	
					ļ			-		
remaindende and mello. As series / contractions demonstrate state on the nine of materials are remainded on the					<b> </b>					
						<del>                                     </del>				
									· · · · · · · · · · · · · · · · · · ·	
	ANTINE AS ATMENTING OF THE PROPERTY OF THE PRO						÷· ·			
						-				
· · · ·										
			·							
,										
	gov water at an ear ear ear e e e e e e e e e e e e e e							/		
	more altrochame of a straightful and the property of the straightful and the straightf		. <u></u>				# 3000 (MT) (MT) (MT) (T # 1000			
					<u> </u>	-				ll ll
			·			-				
	# Mecidiar base has realization of a 10 10 constant man	.,								
		· com ages are a see a conditionable of a communication on the co								•
		•			nee need need enhance need at need			-		
			,,,,,,,,,,,,,,,,,,,,,,,,,,,,,,,,,,,,,,,							•
							August Supplement			
	a e a emis mismismismismismis (1) e e e e e e e e e e e e e e e e e e e	real residence of the control of the								
									- Services Sees over court of 1 of 1 o	
	77 Marco - Marco (1997-1997) Med State of the National Administration - Marco (1997-1997) E			Antonio de la compani					4 m + manufacture entre entre	

	FAULTLESS RECORD INDEX					<del></del>					H. C. MILLER CO., MILWAUREE Y-88384
		GRANTOR GIVEN NAMES A TO K	GIVEN NAMES L TO Z	GRANTEE	1. NO. OF INSTRUMENT . 2. KIND OF INSTRUMENT	DATE C	OF REC	CEPTION HOUR OF	ART F DAY	1. BOOK 2. PAGE	DESCRIPTION OF LANDS
	JONAS	Inez Irene,		William Jonas, Dfdt.	348273 Judgment	1966 Jan.	קר.	11:15	АМ	327 33L	See Record
	JORDAN, Etal	B• K•	Marie A.	Edward D. Smithback-etux	348370 W.Deed	1966 Jan.		8:30		327 _458	Lot 14, J. & J. Tall Timber Retreat in the Village of Lake Delton, Subject to Restrictions.
	JUNGERMAN	August F. Arthur G.		Town of Delton	349085 W.Deed	1966 Mar. 2	21	10:30	AM	328 _477	Part: Tl2N, R6E, Sec. 18, SE4 SW4.
	JUDSON		Robert E.	Rosamond Judson	349210 Mortgage		29	8:30	AM	234 247	Lot 8, 9, 10, & part of Lot II, in Block 4, Moore & Brown's Addition in City of Baraboo Pt: NWA NEA Sec.29 TllN R6E; Pt: NEA NWA SEA NEA
-	JONAS	Anna		William Jonas, etux	349257 W. Deed 349892	1966 Apr. 1966	1	8:1,5-	AM.		SW4 NE4 NE4 NE4 NE4 NE5 all in Sec.33 TION R6E  Part Lots 6 and 7, Block 6, Original Plat-Reedsburg.
	JOHANSEN	Charles	Joan	The Reedsburg Bank	Mortgage 350543	May ]	16_	8 <b>:</b> 30	AM	235 83 330	Assessor's Lot 251, City of Reedsburg.  She NWA SWA NEW Sec.4, T13N R3E, & NWA NEW Sec.4,
	JUDD	Kenneth P.		Bernard W. Dee, etal	-W.Deed	June 1966		ŀ	· II	_484	T13N_R3E_Pt:_NE4 NW4 Sec.4 all_in_T13-R3E.
	JUDD	Kenneth Sr.	Sue Ann	Northern Natural Gas Co.	Easement	Aug. 1966	ľ	8:30 A	- 1	331 360 236 349	$SE_{\frac{1}{4}}NW_{\frac{1}{4}}^{\frac{1}{4}}SW_{\frac{1}{4}}^{\frac{1}{4}}Sec.$ 4, T13, R3.
	JUDD		Leonard E.	Baraboo National Bank	351497	1966		10:00		236	Part Bender's Addition to Rock Springs.
	JOSLIN  JORDAN, Etal	Joanne F. B. K.	Ronald L. Marie A.	The Baraboo National Bank U. Cleigh Richgels, etux	351684	7966		2:35 8:30		517 332 169	N 128 ft. Lot 1, Rambow's Add. to City of Baraboo Lot 9, J & J Tall Timber Retreat, Vil. Lake Delton.
	JOSLIN	Joanne F.	Ronald L.	Baraboo National Bank	351901	1966 Sept.		1		237	Part Lot 1 Rambow's Addition to City of Baraboo.
	JUDD	Clifford		Wis. Power & Light Co.	352010 Easement	1966 Sept.	30	8:30	AM	332 546	Part NE <sup>1</sup> / <sub>4</sub> NE <sup>1</sup> / <sub>4</sub> Sec. 18, T8N, R3E.
	JORDAN, Estate		Oscar	William_Jordan, etal	.352071	1966	,	ا ۱۰:۱۰۰ ا	РМ ∥	332 620	See_Volume_208_Page_621
	JUDSON	·	Rosamond	Robert E. Judson	352150 Satn•	1966 Oct•	11 1	10:30	АМ	292	Volume 234 of Mortgages on Page 247.
	JORDAN		William B. JohnA.	Fred Peck, etux	152550 L.Cont.	Nov. 1	- 1		11.	408	N을 NE¼ & SE¼NE¼ Sec. 20, T9N R3E; SW¼NW¼ & N능 SW¼ Sec. 21, T9N, R3E;
,	JORDAN		William B.	Spring Green Farmers State Bank of	Asgmt Mtg.	1966 Nov. 1967	<u> </u>	10:30	AM	237 687 336	Volume 208 of Mortgages on Page 621.  Lots 1 & 2, Except the N 4 ft. of Lot 2, Block 31,
	JUST, Estate	George R.		Marie A. Just	Cert.Term.		9	11:20	AM	584 240	Turner & Grubb's Add., Vil. Sauk City.  Lot 8 Block 4; Lots 9, 10, Pt Lot 11, Block 4,
	JUDSON		R. E.	Wisconsin Marine Bank	Mortgage 354936	May 1967	10	8:30	AM	143 337	Moore & Drown's Add., City of Baraboo.  Judgment of Divorce: Lot 8, 9, 10, W 39 ft. Lot
	JUDSON, Ptff.		Robert E.	Rosamond D. Judson, dfdt. etux	Judg <b>ment</b> 355178		23	10:30	AM	337	11 Moure & Brown's Add. City of Baraboo.  Lots 8, 9, 10 & W 39 feet of Lot 11, Block 4,
Name and the second second second second second second second second second second second second second second	JUDSON	Bes <b>sie</b>	Robert E.	Fredolph A. Hendrickson,	W.Deed 355738	1967		3:00		308 338	Moore & Drowns Add., City of Baraboo.
	JUDD	Bernard	Monie 1	Edward J. Wagner, etux	_W.Deed 356752	July 1967		1:00		162 339	Lot 12 Lazy Acres Sub to Town of Merrimac.
	JORDAN, etal	B. K.	Marie A.  Marie A.	Roger L. Fish, etux Roger L. Fish, etux	W.Deed 356753	Sept. 1967				339	Lot 12, J&J Tall Timber Retreat, Vil. L. Delton.
	JORDAN, Etal	В. К.	Marie A.	Erlin A. Bergemann, etux	W.Deed 356870 Q.C.Deed	Sept. 1967 Oct.	ĺ			389 339 50 <b>9</b>	Lot 13, J. & J Tall Timber Retreat-Vil. L. Delton.  1/18 Int: Outlot A of J & J Tall Timber Retreat in Vil. Lake Delton;
	JOLITZ	Hugo		Village of North Freedom	357152 Q.C.Deed	1967 Oct. 2			.	340 75	Lot 4, Block 1, C.H. Holt's Add., Vil. N. Freedom
	JUST		Marie A.	Alwyn_C. Zamzow, etux	357818 _W.Deed	1967 Dec.				341	Lots 1 \alpha 2 EXCEPT the N 4 ft. Lot 2, Blk 31, Turner & Grubb's Add-to-Village of Sauk-City
	JORDAN, Etal	в.к.	Marie A.	R.K. Jordan, etux	358254 W•Deed	1968 Jan.	18	.8:30	- #	341 497	Lot_16 J & J Tall Timber Retreat Vil.of Lake Delton.
	JORDAN,_Etal	B.K	Marie A.	Robert J. Fausett	358393 Q.C.Deed			11:30	AM	_3l <sub>1</sub> 1 _631	Undivided 1/18 int in Outlot A of J & J Tall Timber Retreat Vil Lake Delton conveyable when title to Lot is conveyed.
	JORDAN, Etal	В.К.	Marie A. Ruth	Robert J. Fausett, etux.	358394 W.Deed	1968 Jan. 3	31	11:30	AM		Lot 8, J & J Tall Timber Retreat Vil.of Lake Delton.
* Julson	JUDKINS	And the second s	Robert E.	Richland Center Federal Savings & Loan Assin.	358460 Mortgage 358816	Feb.	6	8:30	AM	356	Lot 6, Block 13, Vil. Loganville, for. Westfield.
bon + wilmz	JORDAN	Charmaine E.	William B.	Fred Peck, etal	350016 - ₩• Deed. 359039	March 1968	6	8:30	AM		No NE SE NE Sec. 20; SW NW No SW Sec. 21; all in T9N R3E. No NW NW west of highway; NE NW , All Sec. 2, TILN
Iows, Richland . szuk County	JORGENSEN * * *********************************	John M.		Federal Land Bank	Mortgage 359270	Mar. 1968		11:40	- 11	342	R7E; ETC.
indexew on 8/15/07	JONAS JORDAN, Estate	Inez Hazel	Allender Frankling Committee (17 Volume Lake 1974 1974 1974 1974 1974 1974 1974 1974	LaVerne Preston, etux William B. Jordan	W.Deed 3593ևև	Apr. 1968	10	9:00	AM	_6% 343 51	Pt: NE Sec. 33, T10 R6E.  No NE SE SE Sec. 20; SWW No SW Sec. 21; All 9-3;
fort Daily, Rod	JOHANNES	Donald	Hariet	Ralph W. Thompson, etux	Cert. Term 359639 W.Deed	1968	=	8:30		343	Part of Lot 1, Block 3, Clark's Add., City Reedsburg
	JUST		Marie A.	Alwyn C. Zamzow, etux	359936 W.Deed	1968		10:45		343	Lot 1 & 2, except North 4 feet of Lot 2, Block 1, Turner & Grubb's Add., Vil. Sauk City.
	JUDD	Jeanette Harley	LIVE AU RO	Capp-Homes, Inc.	361257 Mtg.	1968	ĺ	8:30 A		247 243	Part SE <sup>1</sup> NW Sec. 33, Tl2N, R5E; Vil. RockSprings.
	JORDAN	В. К.	Marie A.	Roger W. Green, etux	361622 W.Deed	1968 Sept.				345 605	Lot 16, J & J Tall Timber Retreat-Vil. L. Delton.
	JORDAN, etal	B. K.	Marie A.	Roger W. Green, etux	361621 <b>Q.</b> C.Deed	1968 Sept.	ĺ			345 604	1/8 int. Outlot A of J & J Tall Timber Retreat, Vil. Lake Delton
	JUST, Estate	Emest		Rose Just	361849 Cert.Term	1968 Sept 1968	17	11:55	AM	346 78 346	Pt: Sec. 12-9-6.
	JUST	Hugo	Rose	Elgin W. Berndt, etux	362237 W.Deed 362553			8:30		346 393 248	Part SWNE Part SENW, Sec. 12, T9N, R6E;
	JOLITZ	Kenneth Est.	Py Adm.	Reuben E. Hanger, etux	Satn	Oct.	22	4:35	PM		Volume 215 of Mortgages on page 84.
	JOPP	Darrell C.		The Barahoo National Bank	362751 Mortgage 363062	1968 Nov. 1968	4	10:15	AM		S 23 rods of NW Sec. 19, T12N R7E.
	JORDAN'	Dorothy J.		Lawrence L. Adams, etal	W.Deed 363103	Nov. 1968		8:30		<u> </u>	Lot 10 Blk 5, Original Plat City of Reedsburg.
		Charmaine E.	Martin L.	Mirror Lake Inn, Inc.	Order to Se 364454 W.Deed	11 Nov	26	9:50	AM	347 455 <b>349</b> 284	See Record.
	JORGENSEN -	John M.		Lester M. Lurvey, etux	∥ M•neeq	Apr.	<u> </u>	いまいう	AM	204	Pt Fract. 4, Sec. 34, Tl2N R7E; etc

	LOCATE NAME BY REFERENCE TO KEYTABLE IN FRONT OF THIS SECTION.  H. C. WILLER CO., MILWAUKEE Y-88984										
	FAULTLESS RECORD INDEX	GRANTOR			1. NO. OF INSTRUMENT	DATE	OF RE	CEPTION	N	1. BOOK	
	SURNAME	GIVEN NAMES A TO K	GIVEN NAMES L TO Z	GRANTEE	2. KIND OF INSTRUMENT	монтн	DAY	HOUR	PART OF DA	2. PAGE	DESCRIPTION OF LANDS
	JORGENSEN	Charmaine E. John M.		Lester M. Lurvey, etal.	_364756 Easement		21 2	:15_	PM .		Pt: NE 4 SW 4 Sec. 35, T12, R7E.
	JUNGERMAN	August F Arthur G.	•	Joseph E. Shukala, etux.	364780 Land Cont	1969 1969		:20_	PM	349 565	Pt: Wa SW Sw Sec. 18, T12N R6E.
	JUDD .	Jeanette Harley		Wisconsin Finance Corp.	365216 Mortgage	1 7202			1	251 510	Part SENW 33-12-5; Vil. Rock Springs;
	JORDAN, Etal, Ptffs.	B. K.	Marie A.	John Fumusa, etux, Dfdts.	365235 Lis Pendens	1969	•	I	1	5	Lot 6, J & J Tall Timber Retreat; Vil. L. Delton.
	JUSTICE	samua vananamuu vamaamuu aanaa, saa kee	Marilyn	Leslie Tormey	365258	1969	21			251	W-7 026 0 W 1
-	JORDAN, Etal	В. К.	Marie A.	etux Urban Cleighton Richgels,		T202	11 8		- 1	551 351 184	Volume 236 of Mortgages on page 212 1/8th Interest in Outlot A of J & J Tall Timber Retreat in Vil. Lake Delton.
	JORDAN, Etal	В. К.	Marie A.	Urban Cleigh Richgels, et	366059	1969 July	ונו	i		351	Lot 9, J & J Tall Timber Retreat, Vil. Lake Delton.
		Donald L.			366280 Jdgmt.Sum.Se	1969				351	Lot 12, Blk 37, City of Baraboo, formerly Adams.
		Charmaine E. John M.		Stanley E. Skupien, etux	36771/2	1969		1	11	352	Pt: NE <sub>4</sub> Sw <sub>4</sub> Sec. 35, T12N R7E.
-	JORDAN, Etal	B. K.	Marie A.	B.K. Jordan, etux	Land Cont. 367259 W.Deed	Sept 1969 Sept			- 1	352 549	Iot 5, J & J Tall Timber Retreat. Vil. Lake Delton
	JORDAN, Etal	B. K.	Marie A.	B. K. Jordan, etux	367260	1969 Sept.				352	Lot 1, J & J Tall Timber Retreat, Vil. Lake Delton.
	JURCAZAK.		Veronica P.	Adeline A. Neuhengen .	367301 _Q.C.Deed_	1969	b	:30_		352	Lot 19, Magpie Add to Lake Redstone Sub. etc.
	JURCAZAK .		Veronica P.	Frank Slifka, etux	367302 Q.C.Deed	1969 Oct.	1		- 1	352	Lot 18, Magpie Add to Lake Redstone Sub. etc.
	JOHANNES, Estate	Harriet Ann		Donald Johannes	367527 Cert.Term	1969		- 1	- 1	353	Part SESW 3-12-4;
	JOHAN NING, Etal	Eleanora K.	Lins	Eva M. Schwartz Lins	368243	1969 Dec.	<b>}</b>	1	1	353 711	Land in Sections 35-9-4 & 26-9-4; See Record.
	•	2			368290	1969				354	Was Lot 1, J & J Tall Timber Replat & Pt: Swa Swa Swa Sec. 21, T13N R6E, Village of Lake Delton
	JORDAN, Etal JUDSON, By Trustee in	Bekenton	Marie-A. Robert F.	John Urso, etux Fredolph A. Hendrickson, etu	368663	1970		- 1	- 1	254	Vol.240 Mtgs.page 620 & 621. Add to City of Baraboo
	By Gen. Gdn. JORDAN, Incompetent.		,	Raymond J. Kepler, etux	369462 Gdns.Deed	1970		:45	1	355	Lots 8 & 9 & 10 Pt: Lot 11 Blk 4 Moore & Drown's Part Lots 4, 5, 6, Block 25, Vil. Spring Green; etc
				John A. Jordan	370607	1970		•		356	W 55 ft Lots 4,5, & 6,Blk 25,Vil.Spring Green & 10 ft.
		Agnes B.	Mi A		370764	1970		- 1		357	vacated alley between Lots 1 thru 6 said blk, etc.  Lot 6 J and J Tall Timber Retreat, Vil. Lake Delton.
	JORDAN, Etal	B• -K•	Marie A.	B. K. Jordan, e tux	W. Deed 371530	1970		1	1	. 358	
	JORDAN, Etal	В.К.	Marie A.	Leonor M. Owens	371825	1970		- 1	- 1	78 _358	Lot 6, J and J Tall Timber Retreat, in the Village of
	JORDAN	B•K•	Marie A.	Eugene W. Mueller, etux General Telephone Company		1970		i	1	315 359	Lake Delton.
2• ∴	JORGENSON, Etal	Evelyn Irene R. Kenneth_P.,Jr		of Wisconsin	Easement 373272	1970	1 1	i	- 1	258	t; Sw4 NE4 Nw4 SE4 Sec. 9, T13N, RhE, Town of Winfield
•	JUDD	Kenneth P., Jr		_State_Bank_of_Wonewoc,	373426	1971	ÌÌ	l	i	360	Sec. 20; NE <sub>4</sub> Sé <sub>4</sub> Sec. 19, TI3N, R2E.
-	JOHANSEN			Ruth Zinn Johansen .	Affidavit	1971				360	Lot 36 Mirror Lake Park Sub.
	JOHANSEN	August F.	Ruth Zinn	Herbert E. Seidel Sr., etu	374667	J <sub>an</sub> .			Ì	361	Lot 36 Mirror Lake Park Sub. in NEWE 29-13-6.
A	JU NGERMAN	Arthur G. Arthur G.		Joseph E. Shukala, etux	376709	Apr. 1971				_ 363	Pt: Was Swa & Swa Swa Sec. 18, Tl2N, R6E, Town of Delton SEanel; New Sea; Pt: Sea Sea; all Sec.23. The Swa
	JUNGERMANN	Arthur F.	,	Donald F. Ovington, etux	Land Cont. 377159	1971	li			263	NW Sec.24 w/except.all_T12N R5E.  Pt: NW NE Sec. 29, Tlln, R6E, & Pt: NE NW NE NE NE NW NE NE NE NW NE NE NE NW NE NE NE NE NW NE NE NE NW NE NE NE NE NE NE NE NE NE NE NE NE NE
		Inez I. Joan M.		Farmers & Citizens Bank	Mortgage	1971		ĺ	1	365	& SE AND, & SWA NE & NW ANE & NE AND Sec. 33, TION, REE.
	JOHA NSEN	Charles W.		William L. Gray, etux	W.Deed 379996	1972	2	1		265	Assessor's Lot 251 City of Reedsburg.
	JORDAN		Oscar	Harold Jordan, etux .		Feb. 1972				367	Volume 156 of Mortgages on page 255.
	JORDAN	Harold		Theodore J. Lins, etux	W. Deed 380788	Mar. 1972	1 1	l	H	_306 368	Lots 2 & 3 Blk. 2, Hill's Add. Vil. Spring Green. Pt: NE fractional NE Sec. 1, Tl2N R7E,
*	JUDD, Estate		Laurence R.		Cert.Term.	Apr.		1		194 368	Also land in Columbia County (Pt: Lots 7 & 8 Blk 10 Vil of Spring Green
	and the second s	Harold	Mary A.	Jerome J. Baryenbruch	Land Cont.	May		1		315 368	Pt: SE <sup>1</sup> 4 SW <sup>1</sup> 4 Sec.7-8-4-
	<u>JOHANSEN</u>	Charles W. Jeanette M.		Joan Johansen	381074	May 1972		- 1	- 1	368	Land in City of Reedsburg - See Record.
	OCCUP.	Harley J.		Dennis <sup>C</sup> . Klingenmeyer, et	381546	May 1972	8   8	30	AM	. 402	Pt: SEAW4 Sec. 33, Tl2N, R5E Village of Rock Springs.
	JOLITZ	· Hugo		Richard L. Dunse, etux		May 2	26 3	:45	PM		
	JOLITZ, Estate	d A	Minnie	Hugo Jolitz Sauk City	Cert. Term 382509	June 1972	20	9:05	MA	289 _ 268	Nanwa Sec. 34, T12N, R5E, etc. & Swanea Near Near 33-10-6.
.	, .	Inez I. Baby Ruth		Farmers & Citizens Bank, Branigar Lake Properties	Mortgage 382576	July 19 <b>72</b>		1	l	268	Pt:NWANE Sec. 29, TllN R6E & Pt:NE4 NW4 & SE4 NE4
	JOPLIN	Johnny Alvira M.		of Wisconsin, Inc.	Mortgage 383633	July 1972				, 49 <b>1</b> 370	Hollow Lake Subdivision
	JULSON	Alvin	Margery A.	James A. Mercier, etux Branigar Lake Properties	W. Deed 384346	Aug.	29 (			605	Lot 1, Block 2, Hill's Add. Village of Spring Green.  Lot 531 Netherlands Addition of Branigar's Dutch
$\mathcal{X}$	JUMP	. •	Vernon W.	of Wisconsin, Inc.	Mortgage	Sept.	27	12:45 	PM	1. 461 371	Hollow Lake Sub.
	JUNGBLUTH	Elmer	Laveta	Ronald E. Campbell, etux	W.Deed 384907	Oct.	18 1	0:55	AM	703 371	Pt: SW4 Sec. 36-12-6
	JOCHMAN		hyllis Joyce	Velson Donald R. Berk, etw Reedsburg	W. Deed 386154	0ct. 1972		1	- 1	712	Lot 27, Ferry Point Park
	JOESTGEN	Eva C. Hugo	, '	Farmers & Merchants Bank,	Mortgage 387176	Dec. 1973		- 1	- 1	_ կ96 <b>273</b>	Pt: Lot 3 Blk 7 Titus! Add City of Reedsburg.
	JOLITZ, Estate by	er. Rep.	Sue Ann	Gerald A. Belter, etal	Satn.   387686	Feb.	. 15 1		Ī	374	C
	JUDD		Leonard E.	Richard R. Zak, etux	W. Deed	Mar.	19 3	3:15	PM	374 495	Pt: SEANWA Sec. 33, Tl2N, R5E

LOCATE NAME B	Y REFERENCE	TO KEYTABLE	IN FRONT	OF THIS SECTION.

FAULTLESS RECORD INDEX G	RANTOR		GRANTEE	1. NO. OF INSTRUMENT	DATE OF F		<del></del>	1. BOOK	DESCRIPTION OF LANDS
SURNAME	GIVEN NAMES A TO K	GIVEN NAMES L TO Z	SKANIEE	2. KIND OF INSTRUMENT	MONTH DAY	HOUR	PART OF DAY	2. PAGE	DESCRIPTION OF EARLS
JORDAN, Etal	В. К.	Marie A.	Helen F. Bliss	387764 W. Dæd	1973 Mar, 23	8:30	Ам	374 538	Lot 7, J & J Tall Timber Retreat, etc.
JUDD		Sue Ann	Sue Ann Judd, etvir	387802 Affidavit	1973 Mar. 26	3:50		374	Pt: SEAWA Sec. 33, T12N, R5E. Vol. 179 Deeds p. Vol. 256 Deeds p. 233; Vol. 331 Deeds p. 410.
ORGENSEN, Etal	Evelyn		Richard F. Stalzer, etal	387868 W. Deed	1973 Mar. 29	10:00	AM	374 602	Swa Nwa; Sea Nwa; Swa Nea; Nea Sea; Pt: Nwa Sea, all Sec. 9, Tl3N, Rue.
JOACHIM		Laura A. Michael C.	The First National Bank and Trust Company of Barab	390657 oo Mortgage	1973 Aug. 16	12:05	PM	277 98	Pt: Swa Sec. 35, Tl2N, R6E.
JOACHIM		Laura A. Michael C.	State of Wisconsin, De- partment of Veterans Affai	390658 rs_Mortgage_	1973 Aug. 16	12:05	_PM		Pt:Sw4 Sec.35,T12N,R6E.
Personal Rep OLITZ, Estate by /	Hugo		Dean L. Henke, etux	391211 Deed	1973 Sept. 10	3:55	PM	377 663	Lot 4, Blk. 1, Holt's Add., Village of North Fre
OVARAUSKAS	Aldona Jonas	TERRETURNISHENSEN FRANKSISCHE	Helvar, Inc.	391906 Mortgage	1978 Oct. 10	8:30	AM	278 270	Lots 4 & 5 Sugar Bowl Retreat Sub., located in Lots 1 & 2 Sec. 14, T13N, R6E.
JUSZCZAK	Johanna	Vincent	Allan H. Harms, etux	392218 W. Deed	1973 Oct. 30	8:30	ΑM	, , , , ,	Lot 24 Pt: Lot 25 First Add. Hiawatha at the Dells, etc.
JWD	Jeanette Harley		St. Paul The Federal Land Bank of /	393194 Mortgage 393746	1973 Dec. 28	4:20	PM	279 494 380	NWASWA, Sec. 29, NEASEA, Sec. 30, Tl2N, RLE.
JUSTEN	Beverly Bli	sh	Clarence Stanley	Q.C. Deed	·	8:30	AM	429	Blocks 3 & 4 Orig. Plat Vil. Valton, T13N, R2E
JOPLIN	Johnny	Lois A.	Baby Ruth Joplin	393971 W. Deed	1974 Mar. 4 1974	8:30	AM	380	Undivided one-half int. in: Lot 220 Alpine Add. Branigar's Dutch Hollow Lake Sub.
JUERGENS	· Control of the Cont	Richard C.	Administrator of Veterans' Affairs	394299 Mortgage	Mar. 25	8:30	AM	280 501	Lot 7,Block 2,Orig.Plat of City of Reedsburg.
JOHANSEN	Charles	Marlene	Sparta Federal Savings and Loan Association	394490 Mortgage	1974 Apr. 2	10:00	AM	<b>280</b> <b>614</b> 382	Pt. Lot 3, Blk. 2, Orig. Plat, City of Reedsbur
JUDD	Jeanette Harley	errer verste som om om om en en en en en en en en en en en en en	Walter D. Kozak, etux	395108 W. Deed	1974 May 3	1:58	PM	33	$NW_{+}^{\perp}SW_{+}^{\perp}$ Sec. 29 & $NE_{+}^{\perp}SE_{+}^{\perp}$ Sec. 30, Tl2N, R4E.
JOHANSEN	Joan M.		The Reedsburg Bank	396612 Mortgage	1974 July 19	10:15	AM		
JUDD	Clara A.	, , , , s do der se s del l'hellite He 186 à hissibilites en	Elbert W. Hufendick, et		0ct. 10	10:30	AM		$NE_{4}^{1}$ Frac. $NE_{4}^{1}$ Sec. 1, Tl2N, R7E
JOHANSEN	W. C. AND AND AND AND AND AND AND AND AND AND	Ruth	Grede Foundries, Inc.	398692 W. Deed 399478	1974 Nov. 21	8:30	AM	.385 602	Lot 8 Blk 2 South Park Add. City Reedsburg.
JOHANSEN	Joan M.	a Junia lakkuutta ettoolooliseloonin maastasil austi okkiin elkin kiki sulla s	Richard H. Stevenson, Jr.,	etux W. Deed		10:0	O_AN		Land in Orig. Plat City Reedsburg-See Record.
JUDD	Irene Kenneth Jr	ACCUPATION AND THE CONTRACT MADE AND ACCUPATION AND THE CONTRACT ACCUPATION.	orth-West Telephone Compan		1975 Mar. 19	2:45	PM	_387 _280_	$S_{2}^{1}SW_{4}^{1}$ Sec. 20, T13N, R2E, Tn. Woodland
JUNGELS	Helen Cletus		John R. Kell, etux	400780 W. Deed		10:5	5_AM	715	Right to draw water on Lot 8 Plat of Lakeway Ac in SE <sup>1</sup> <sub>4</sub> NE <sup>1</sup> <sub>4</sub> Sec. 11, TllN, R6E & S <sup>1</sup> <sub>2</sub> NW <sup>1</sup> <sub>4</sub> Sec. 12-11
JOHANSEN		Martha A. Wayne A.	The_Baraboo_National_Ba			3:00	PM.		Assigns Volume 365 of Deeds on page 630
JORDAN	Harry	e ministrachies selt is the summanderstatement for 10 years and analysis with the self-	North-West Telephone Company	402388 Esmt.	1975 Aug. 4	2:50	PM		$SE_{+}^{1}SE_{+}^{1}$ Sec. 30, T13N, R2E & $NE_{+}^{1}NE_{+}^{1}$ Sec. 31-13-
JOSELLIS	Anna Horst Wr.		North-West Telephone Company	402391 Esmt.	1975 Aug. 4	2:50	PM.		$NE_{+}^{1}SE_{+}^{1}$ Sec. 6, T13N, R2E, Tn. Woodland
OHANNES	Donald L.	Mavis K.	Farmers & Merchants Bank	404132 Mortgage	1975 Nov. 7	10:15	AM	290 435	Pt; SE <sup>1</sup> <sub>4</sub> SW <sup>1</sup> <sub>4</sub> Sec. 3, Tl2N, R4E
UDD	Gertrude M	LeRoy E.		404480 Mortgage	1975 Nov. 26	1:35	PM		Lot 1 Survey Map 301 Vol. 2 Cert. Surv. Page 30
JUDD	Glen T.	Margie	Adams-Marquette Electric Cooperative	405709 Esmt.		11:5	O AN		Lot 37 Plat of Fox Hill Heights a Sub. in NELT & SELT NELT Sec. 10, Tl2N, R6E, Tn. Delton
JUDE, Etal	and administrative facilities as an an experience designates administrative care of administrative converses.	Mary Frances		405951 W. Deed	1976 Feb. 27	11:35	AM	101 26	Undivided 3/4 interest in: E1 Lot 5 & W2 Lot 4 Block 1 Peck's Sub. City Baraboo
JURACK	Barbara J. Carl F.	A THE PROPERTY OF ALL PROPERTY WHITE WASHINGTON TO THE TAX AND AND AND AND AND AND AND AND AND AND	State of Wisconsin Depart ment of Veterans Affairs	Mortgage	1976 May 11	2:30	.PM	11 M 11	Lot 42 Goldfinch Add. Lake Redstone Sub.
JURACK	Barbara J. Carl F.		Farmers & Merchants Bank Wisconsin River et al.	407295 Mortgage 408786	1976 May 12 1976	8:30	MA	103 35	Lot 42 Goldfinch Add. to Lake Redstone Tn.LaVa Vol. 279 of Mtgs. on page 200. Pt: SE4SE4 & SW
JUSTICE, Ptff.	James A.		Development Corporation,D			8:30	AM	269 105	Sec. 18, & $NE_{4}^{1}$ & Gov. Lots 1 & 2 Sec. 19-8-4,e
JUDGE	Gloria S.	Martin T.	The Reedsburg Bank	Mortgage	July 27	8:30	ΑM	524	Lot 8 Carriage Hill Sub. City Reedsburg
JORDAN	George P.	Theresa	Kenneth D. Tendick, etux	409243 W.Deed	1976 Aug. 10	8:30	AM_	105 926	Lot_5_Hummingbird_Add_Lake_Redstone_Sub
TUERGENS	d - New refinementations recovered where on a substitutional design design abbusinesses.	Lois A. Richard C.		409351 W. Deed 409703	1976 Aug. 16 1976	8:30	AM	106 151 106	Lot 7 Blk 2 Orig. Plat City Reedsburg
JOYCE	Edith	Martin_E.	Baraboo Federal Sevings and Loan Association	Mortgage 409988	Aug. 3	0 2:45	P		Lot 1 Blk 3 Camp Idle Wild
JUULL		Thomas S.	Joseph Barina, Sr., et	x W. Deed	Sep. 15	10:30	D AM	115	Lot 67 Canary Add, Lake Redstone Sub,
JUNGELS, Etal	Helen Cletus	•	Gene L. Heitke, etal	410545 Agmt. 411327	1976 Oct. 12	2:10	PM	107 896 109	Water Rights Agmt. Lot 9 Lakeway Acres
JOSLIN, Etal	and we write a service could be also selected as a service and a service	Ronald L.	The Baraboo National Bank	Assign.L.C.		9:10	AM	166	Volume 362 of Deeds on page 79
DSON	Produktion control control attached to the control of the control	Rosamond	W.R.DuBois & Sons, Inc.	412078 W. Deed	1976 Dec. 28	1:40	PM		$1/6$ int. in Pt: $SE_{\frac{1}{4}}^{\frac{1}{4}}NE_{\frac{1}{4}}^{\frac{1}{4}}$ Sec. 34, Tl2N, R6E
JOSLIN, Etal		Ronald L.	Gerald P. Hohn, etux	412153 W. Deed 412810	1976 Dec. 30 1977	1:10	PM	110 381 111	Pt: Lot 7 Blk 28 City Baraboo form. Adams
JORDAN		William B.	Robert G. Jordan	W. Deed 413210	Feb. 8	10:40	AM		Lots 4 & 5 Blk 24 Vil. Spring Green
OYCE, Est. by Per,	Rep.	Maude A.	Ruth I. Welch	W. Deed	Mar. 3	10:55	Αì	110	One third int. in Lot 10 Block 9 Form. Adams no City Baraboo
OYCE,_Etal	(Ibe and a second	Martin L.	Ruth I. Welch	413211 W. Deed		10:55	ΑM		Lot 10 Blk 9 form. Adams now City Baraboo
TORGENSEN	Charmaine E. John M.	E IS OF NO MINE AND AND AND AND AND AND AND AND AND AND	Stanley E. Skupien, etux	413685 W. Deed 414041	1977 Mar. 30	10:10	ΑM		Pt: $NE_{\frac{1}{4}}^{1}SW_{\frac{1}{4}}^{1}$ Sec. 35, T12N, R7E
UDD, Etal	Glenn I.	Margie M.	Michael A. Custer, et	al Agmt.	1977 Apr. 18	3 11:40	АМ		Lots 31,32,34,38,35,36,37,33 Fox Hill Heights in E2NE4 Sec. 10, Tl2N, R6E, Tn. Delton
JORGENSEN	Charmaine E. John M.		Stanley E. Skupien, etux	414172 W. Deed	1977 Apr. 25	9:50	AM	113 681	Pt: $NE_{4}^{1}SW_{4}^{1}$ Sec. 35, Tl2N, R7E
JUDD	Jeanette Harley		Farmers & Merchants Bank	414343 Assign.L.C		8:30	АМ	113 936	Volume 382 of Deeds on page 360
JULSON	Elmer	Margaret E.	State of Wisconsin Department of Veterans Affairs	415113 Mortgage	1977 June 1	8:00	Ам	115 180	Lot 7 Blk. 17 Orig. Plat Vil. Sauk City



FAULTLESS RECORD INDEX										
SURNAME	GIVEN NAMES	GIVEN NAMES L TO Z	GRANTEE	1. NO. OF INSTRUMENT 2. KIND OF INSTRUMENT	DATE	DAY	RECEPTIO	PART OF DAY	1. BOOK 2. PAGE	DESCRIPTION OF LANDS
	A TO K	L 10 2		415258	197'			OF DAY	115	
JOHANSEN	Joan M.		The Reedsburg Bank	C.R.E.S.Agt	. June	= 6	8:30	MA	405	Land in Orig. Plat City Reedsburg - See. Record
JORDAN, etal	в. к.	Marie A.	John Urso, etux	417259 W. Deed	197 Aug.	23	8:30	AM	118 526	Pt: Lot 1 J & J Tall Timber Replat & Pt: Blk 70 in Pt: SW1SW1 Sec. 21, T13N, R6E Vil. Lake Delton.etc.
	Anna		United States of America Farmers Home Administration	417910 n Mortgage	1977 Sep		12.2	77 PN	119 510	Pt: $SW_{4}^{1}SW_{4}^{1}$ Sec. 21, T13N, R6E Vil. Lake Delton,etc. $NE_{4}^{1}SW_{4}^{1}$ . $SE_{4}^{1}SW_{4}^{1}$ . $W_{2}^{1}SE_{4}^{1}$ . $SE_{4}^{1}SE_{4}^{1}$ . $NE_{4}^{1}SE_{4}^{1}$ Sec. 6, T13N, R2E
JOSELLIS	Hørst W.			417911	197'	7		1 1	119	11.July 14.E
JOSELLIS	Horst W.R.	•	Thomas J. Schwichtenberg,	418252	H	. 16		~	120	Pt: $SE_{\mu}^{1}SE_{\mu}^{1}$ Sec. 6, Tl3N, R2E
JULICK, Estate	Joseph Michae	<b>1</b> .	June M. Julick	Cert.Term.		30	8:30	AM	59_	Lot 65 Staghorn Add. Branigar's Dutch Hollow Lake S
JUSTICE, Nominee, Pt	off.etal James	s A	Wisconsin River Develop- ment Corp., etal Dfdts,	418711 Lis Pens	1977 Oct.	20	8:30	AM	277	Pt: $SE_{4}^{1}SE_{4}^{1}$ & $SW_{4}^{1}SE_{4}^{1}$ Sec. 18 and $NE_{4}^{1}$ & Gov. Lots 1 & 2 Sec. 19, T8N, R4E, etc.
,	Carol L.		The Baraboo National Bank	419132 C.R.E.S.Ag	1977		3:05	PN	121	Pt: NW Sec. 19, T12N, R7E
JOPP	Darrell C.		The second section of the second section of the second section of the second section s	419280	1977	1			121	
JURIS	Joseph	Helen B.	Bank of Wisconsin Dells	Mortgage 419513	Nov.	a i humanian makan pikar	B: 30	MA	584 121	Lot 11_Blk. 25 Vil. Delton
JUNGBLUTH	Carole L.	Lawrence E.	Kurtis R. Fowich, etux.	W.Deed	Nov	21	8:30	MA	902	Lot 25 Oriole Add. Lake Redstone Sub. etc.
JOYCE, Est.		Maude A.	Ruth I. Welch, etal	419583 Abr.Fin.Jdgm	197 t. No	y . 2	3:50	PM	1 <b>2</b> 2 37	$2/3$ Int. in $\frac{1}{2}$ int. in Lot 10 Blk 9 Form. Adams now City of Baraboo
JOHANSEN	Joan M.		Farmers & Merchants Bank	420060 Mortgage	1977	10	10:30	ΔM	122 734	Lot 2 Matousek's Add. City of Reedsburg.
A state of the sta	The second secon	*		420096	1977	7			122	
JOHANSEN	Joan .		Thomas A. O'Connor, etux Western Federal Savings	<b>W.Deed</b> 420423	<b>Dec.</b>		1:00	PM	<b>794</b>	Pt. lots 6 & 7, Blk. 6 Orig. Plat City Reedsburg.
JORDAN	James J.	Mary M.	and Loan Association .	Mortgage	Jan.	6	10:20	AM	323	Lot 22 Matousek's Add. City of Reedsburg.
JUDGE	Gloria S.	Martin T.	The Reedsburg Bank -	421967 Mortgage	1978 Mar.	23	8:03	AM E		Lot 8 Carriage Hill Sub. City Reedsburg
	Arthur G.			422261 Land Contr	1978	3	11:00		126	Pt: $NW_{4}^{1}SW_{4}^{1}$ Sec. 18, Tl2N, R6E and Pt: $SW_{4}^{1}SW_{4}^{1}$ Sec. 18, Tl2N, R6E, Pt: $E_{2}^{2}NE_{4}^{1}SE_{4}^{2}$ Sec. 13-12-5
JUNGERMAN	August F.		Dennis G. Jameson	422549	19'	78			126	
JORDAN, Est.	A AND MALE PARTY AND A STATE OF THE CONTROL OF THE AND ADDRESS OF THE ADDRESS OF	Marlin L.	E. Lillian Jordan Western Federal Savings	Appl.Trans.	1078	2	2:25		126	Volume 276 of Deeds on page 68
JOHANSEN	Charles_	Marlene	and Loan Association	Mortgage	Ápi	d. 21	+ 9:45	МА	874	Pt: Lot 3 Blk 2 Orig. Plat City Reedsburg
JORDAN	James J.	Mary M.	Reedsburg Country Club, In	424154 6. Mortgage	1978 June		9:25	AM	129 262	Lot 95 Plat Fairway Add. Reedsburg Country Club, etc
inistanto porteciore i consiste consiste anno se me me ce se que mante tempe permitente communicata communicat		A MANAGER COM IS TO THE PROPERTY OF THE PROPER	,	424848	1978				130	·
JOSLIN, Etal	NUMBER OF THE PROPERTY OF THE PROPERTY OF THE PROPERTY OF THE PROPERTY OF THE PROPERTY OF THE PROPERTY OF THE PROPERTY OF THE PROPERTY OF THE PROPERTY OF THE PROPERTY OF THE PROPERTY OF THE PROPERTY OF THE PROPERTY OF T	Ronald	The Baraboo National Ban The First National Bank	424920	1978		3:00	1	130	Pt: SWHNEH Sec. 36, T12N, R6E, City Baraboo Lot 37 Fox Hill Heights Tn. Deltonin NEHNEH &
JUDD	Glen I.	Margie	and Trust Co. of Baraboo	Mortgage 425617	July 197		8:45	AM	357	SELUNEL Sec. 10-12-6 Vendor's Int. Land Contr. Vol. 368 Page 315.
JORDAN, Est.		Mary A.	Harold Jordan	Ord.Sum.Set	Aug.	16	8:30	MA	401	Lot 1 Blk 5 Orig. Plat Vil. Spring Green
JORDAN	Arlene R.		Dennis A. Ertz, etux	_425665 W. Deed	1978 Aug.	17	11:50	AM		Lot 12 Blk. 37 City Baraboo form. Adams
отного дому да допримення на отпроменяющим съветственностичестичественностичественностичественностичественност	1 100 10 10 10 10 10 10 10 10 10 10 10 1	b at reason man maken app and communications and attractive and accommunication and	Trustees Arthur O. Armstrong, etal/	426028	1978		3:00	ъм	132 41	Volume 279 Mtgs. on page 200.Pt: $SE_{4}^{1}SE_{4}^{1}$ & $SW_{4}^{1}SE_{4}^{1}$ Sec. 18, & $NE_{4}^{1}$ & Gov. Lots 1& 2 Sec. 19, T8N, R4E, etc
JUSTICE, Etal, Trust		1	Truste	426029	197	7β			132 74	Pt: SELSEL & SWLSEL Sec. 18, & NEL & Gov. Lots 1 & Sec. 19, Ton, R4E, etc. Tn. Spring Green
JUSTICE, Etal, Trust	ees James A.		Arthur O. Armstrong, etal, Trustees	Q.C.Deed 426030	Sep.		3:00	PM		Sec. 19, Ton, R4E, etc. Th. Spring Green
JUSTICE, Etal, Trust	ees James A.		Arthur O. Armstrong, etal/	Assign.Mt	g.Sep.	1	3:00	PM	132 98	Volume 279 of Mortgages on page 200
JUSTICE, Etal, Trust	ees James A.		Trustees Arthur O. Armstrong, etal	426031 Assign.	1978 Sep.	1	3:00	PM	132	See Record
The second secon		2 / F N N AN F NN NOW AND AND AND AND AN AND AND AND AND AND		426189	1978 Sep.	8	8:30	ΔΜ	132	Pt: Lot 3, Block 7, Titus' Add. to
JOESTGEN	Eva C.		Farmers & Merchants Bank	_C.R.E.S.Ag 426216	1978	3			132	City of Reedsburg. An undivided 1/18 int.in Outlot A of J & J
JORDAN, Etal	B.K.	Marie A.	Roger Fish	Q.C.Deed 426278	Sep.	8	2:55	PM	371 132	Tall Timber Retreat in Vil.Lake Delton, etc.
JORDAN .	Arlene R.		The Baraboo National Bank	Mortgage	Sep	ום	3:15	PM	1	Lot 9 First Add. Ritz Corners Sub. Vil. West Barabo
JOHANNES .	Donald L.	Mavis K.	Farmers & Merchants Bank	426582 R.E.Sec.Agt	1978 Sep.	25	8:30	AM	132 _878_	Pt. SE <sup>1</sup> <sub>4</sub> SW <sup>1</sup> <sub>4</sub> , Sec. 3-12-4 being pt. Assessor's lots 58 & 59 City Reedsburg.
	James_J	Marre M	Farmers & Merchants Bank	427273	1978 Oct	4			134	Reel 127, Image 167.
JORDAN, etal	Anna	Mary M.	The Federal Land Bank	Asgmt.L.C. 427659	1978				134	/ Manager 17 / As of Manager Association (Manager A
JOSELLIS	Horst W. R.	AND I I I I I I I I I I I I I I I I I I I	of Saint Paul Production Credit	Mortgage 428666	Nov. 1978		1:40	PM:	572 136	E2SWt, SEt, Sec. 6-13-2.
JOSEPHSON, Etal		Dr.Thomas S.	Association of Baraboo		Dec.	20_	11:25	AM		Pt: SW4NW4 Sec.34,T9N,R3E,Tn. Spring Green.
JOHANNES	Donald	Mavis K.	Farmers & Merchants Bank	C.R.E.S.Agt	. Dec	22		MA (		Pt: $SE_{\mu}^{1}SW_{\mu}^{1}$ Sec. 3, Tl2N, R4E
JOHANNES	Donald L.	Mavis K.	Farmers & Merchants Bank	428707 Mortgage	197 Dec.		10:00	) AM	136	Cert. Surv. 66 Tn. Reedsburg Vol. 1 Cert. Surv. Page 66 in SE <sup>1</sup> / <sub>4</sub> SE <sup>1</sup> / <sub>4</sub> Sec. 1, T12N, R4E, Tn. Reedsburg
OOTWIATATO	DONATA II.	T. C. P. A. VAC.Y	Larmore & ricronation Data	429538	1979				137	**
JOSLIN, Etal	Annual State of the Control of the C	Ronald	Gerrard Realty Corp.	W. Deed	Feb.	6	2:55	PM		Pt: $SW_{\overline{4}}^{1}NE_{\overline{4}}^{1}$ Sec. 36, Tl2N, R6E, City Baraboo
JORDAN	Harold		Baryenbruch Enterprises, Ir	429971 c. W. Deed	1979 Mar.		8:30	AM	138 405	Pt: $SE_{4}^{1}SW_{4}^{1}$ Sec. 7, T8N, R4E
	Beverly J.	Ronald H.	Bank of Prairie du Sac	430050 Mortgage	1979 Mar.		1:45		138 505	Pt: Lot 1 Blk 3 Vil. Sauk City(Frac. 4 Sec. 12-9-6)
navo eme sim   1 may - 31 m (massimbommen massimbom) ne kladi simo soci morisari, misi momentiandrishiri	Carol L.			431103	1979	1			140	
JOPP	Darrell C.	CONTINUENCE AND AS AS AS AS AS AS AS AS AS AS AS AS AS	Anthony A. Palmer, etux Baraboo Federal Savings	W.Deed_ 431592_	Apr.	30	. 3:00	PM	114	Pt. NW <sup>1</sup> / <sub>4</sub> , Sec. 19-12-7. Lot 1 Cert. Survey No. 301, rec. Vol. 2, page 301,
JUDD	Gertrude M.	LeRoy E.	and Loan Association	Mortgage	May	17	2:05	PM	_795	pt. SW1+NW1+, Sec. 18-11-4.
JOSLIN, etal		Ronald L.	The Baraboo National Bank	431692 R.E.Sec.Agt	1979 May	22	1:15	PM	140 931	Pt. $SW_{\mu}^{1}NE_{\mu}^{1}$ , Sec. 36-12-6 City Baraboo.
•	Tooms To			431693	1979				140	
JOSLIN	_Joanne_F	Ronald L. Patricia A.	The Baraboo National Bank	R.E.Sec.Agt. 432451	1979				932 142	Pt. lot 1 Rambow's Add. City Baraboo.
JOCHUM	Helen	Marvin P.	Richard R. Garland, etal	W.Deed 432732	June 1979	22	8:30	l I	221	Lot 14 Raven Add. Lake Redstone Sub.
JUNGELS, Etal	Cletus	* , , , , , , , , , , , , , , , , , , ,	Michael P. Beckman, etal	Agmt.	July	5	9:45	AM	142 655	Lot 9 Lakeway Acres.
JORDAN, Etal	James J.	Mary M.	Jordan Motors, Inc.	433054 Assign.L.C.		23	8:30	AM	143 208	Reel 127 Image 167
JOSEPHSON, Etal		Dr.Thomas S.	Harold Peck		1979		9:30		143	Lots 1, 2,3, Cert. Surv. 906 in SW\(\frac{1}{4}\)NW\(\frac{1}{4}\) Sec. 3\(\frac{1}{4}\), T9N, R3E, Tn. Spring Green, (Ptt.Cert. Surv. 756)
JORDAN		, , and and constitution at a sec	Western Federal Savings	433459	1979				143	The state of the s
_ cm = 4 TT	James J.	Mary.M.	and Loan Association	Mortgage	Aug.	16	9:30	I AM	915 T	Lot 22 Matousek's Add. City Reedsburg

LOCATE NAME BY REFERENCE TO KEYTABLE IN FRONT OF T	HIS SECTION.

	age 933 in SE <sup>1</sup> / <sub>4</sub> 1 ec. 23; pt. SW <sup>1</sup> / <sub>4</sub> SW <sup>1</sup> / <sub>4</sub> NW <sup>1</sup> / <sub>4</sub> , Sec. 1 edsburg. Lot 2 age 933, Tn. Free			——(					GRANTEE	GIVEN NAMES		
	SWUNWU, Sec. 1 edsburg. Lot 2 age 933, Tn. Free	Lot 2 Cert. Surv. 933 Vol. 4 Page	Z, PAGE	FDAY	HOUR	DAY	MONTH	Z. KIND OF INSTRUMENT		I GIVEN NAMES II	GIVEN NAMES	
March   March   Mary M.   March   Ma	SWUNWU, Sec. 1 edsburg. Lot 2 age 933, Tn. Free	Lot 2 Cert. Surv. 933 Vol. 4 Page				L				L TO Z	A TO K	SURNAME
Margard 7	SWUNWI, Sec. 1 edsburg. Lot 2 age 933, Tn. Free			AM	9:45	10			_	Mary M.	James J.	TORDAN
Martin   Control   Contr	edsburg. Lot 2 age 933, Tn. Free	SETNET; NETSET; pt. SETSET, Sec. 2	144				1979	433735		Limited and the second	Arthur G.	en e e , e amp e accessé é administrat à marible e l'accidation cours s
March   Clear   March   Marc	edsburg. Lot 2 age 933, Tn. Free			AM	8:30				Donald F. Ovington, etux	e mahana sitore sa sagasangan ibridinsi mandhiragisan morenge «  e manista s		JUNGERMANN
Charles J.   Mary M.   and Ican "speciation"   Northean   Not 1   Northean   Not 1   Northean   N	age 933, In. Free	Tlln, R6E, Town Baraboo.		PM.	3:05			Agreement	The state of the s	TO SEE I SE ON ON ANNUARINE SE AND AND AND AND AND AND AND AND AND AND	Cletus	JUNGELS, etal
Charles   1.	dsburg.	Surv. 933 Vol. & Cert. Surv. Page	697	MA	10:30	24	Aug.	Mortgage	and Loan ssociation	Mary M.	James J.	JORDAN
March   Remark   Alfred   B.     Section   S	- 411	Lot 22 Matousek's Add. City Reedsb	_169	M	8:30	7	Sep.	R.E.Sec.Agt.	The Reedsburg Bank	Mary M.	James J.	TORDAN
Note   Part				AM	8:30	23	Nov	W. m	Eleanor Jolly		Alfred R	JOLLY, Est
	A final f a second of the seco					₽	1979		The state of the s	Mavis∵K.	Donald	. •
			151	· .			1980	437984		, and a second second	. The second of the second of	per 3 personales with recess on 20 persons services the personal services decommended and personal services are personal services and personal services are personal services and personal services are personal services and personal services are personal services and personal services are personal services and personal services are personal services and personal services are personal services and personal services are personal services and personal services are personal services and personal services are personal services are personal services are personal services are personal services are personal services are personal services are personal services are personal services are personal services are personal services are personal services are personal services are personal services are personal services ar
Carol 1,   State of Visconata Depart   1,9850   1950   1970   1			152				1980	438832	The Federal Land Bank	Konard L	Jeanette	
Display   Part   Company   Part   Comp	/ជNEជ; NWជNEជំ, Tn Excelsior	Pt. SWÉSEÉ; NWÉSEÉ; SEÉSEÉ; SWÉNE Lot 12 Swan Add. Lake Virginia Tn	694 152	H	1		1980	Mortgage 438950		. All managers of the commonstate the end about a few transfer of the ends	1	JUDD
Date   Date		kxx8E4SE4x8mex8m		PM	1:20	27	May	Mortgage	ment of Veterans Affairs		David O.	JULIUS
Bank County ACC Office   Fin. 8t.   June 11   8-30   Ms   Fin. 8t.   June 12   8-30   Ms   Fin. 8t.   June 12   8-30   Ms   Fin. 8t.   June 12   8-30   Ms   June 12   8-30   Ms   June 12   8-30   Ms   June 12   8-30   Ms   June 12   8-30   Ms   June 12   8-30   Ms   June 12   8-30   Ms   June 12   8-30   Ms   June 12   8-30   Ms   June 12   8-30   Ms   June 12   8-30   Ms   June 12   8-30   Ms   June 12   8-30   Ms   June 12   8-30   Ms   June 12   8-30   Ms   June 12   Ms   June			919	11	8:30	29	Ma	Land Contr.		· MOTHER / W. I. M. W. MARTINETH CONTROL MOTHER * 1 * MARTINET	T	עסס
Martin A		Sec. 4,Tl3N,R4E, Winfield Twp	FILED	АМ	8:30	11	June	Fin.St.				מתו
	R5E & Pt. $SE_{4}^{1}S$ ,Tl2N, R5E,	SELNEL; NELSEL Sec. 23, Tl2N, R5E Sec. 23-12-5.pt. SWLNWL Sec 24,Tl2	153 599	AM	9:15				The Baraboo National Bank	Martha A. Wayne A.		OHANSEN
### REMAIN					- · · · · · · · · · · · · · · · · · · ·	<b>b</b>	1980	439433	,	Martha A.	TO THE PER PER PROPERTY AND ADMINISTRAL AND ADMINISTRAL PER PER PER PER PER PER PER PER PER PER	
ORDAN   James J.   Mary M.   John T.   Normington, etux   Land Cont.   Luy 28 8:30 AM   515   Land Cont.   Luy 28 8:30 AM   516   Luy 28 8:30 AM   156   Luy 28 8:30 AM   Luy			153	_			1980	439593		endergrand to have miles typics and described the presumence entering a	· CHICKENSKAMIO OUTOCOMORNIANIO EM ME AME MAI MAI MAN ES (P. Accessible)	W A MAN W W O O MAN O O O O O O O O O O O O O O O O O O O
DERIAN			154	AM	8:30	2			Gary F. Ellis, etux	Mary M.	James J.	ORDAN
Note	5E, w/except	$E_2^{1}SE_{4}^{1}NW_{4}^{1};NE_{4}^{1}NW_{4}^{1}$ Sec 5, TllN, R5E,	511		8:30	<b>7</b> 28	. July	Land Contr	John_T. Normington, etux_	Mary M.	James J.	ORDAN
Mary   Sauk County ASCS   Fin. St. Aug. 11   8:30 AM   55   56   51   51   55   56   51   51		n <del>h</del> nekxseexsxxxxsenxxee	X88XX	XMX	X <b>&amp;XX</b>	XX8X	XXXXXX	KXXXXXXXXXX			**************************************	KKKIS
Charmaine E.   The First National Bank   LHOGHS   1950				AM_	8:30	ובו	Aug	Fin.St.		O CONTRABANDO DE CAMPO NEL EL CAL X 7 17 ANNO 20 NO 197 AM NOS. TATAS	Janette Harley	JDD
Charmaine E.   The First National Bank   LHOGHS   1950	mage 511 Country Club	Reel_l\1_Image 908. Reel 154_Image Lots 16 & 17 Plat of Reedsburg Cou	155 478	АМ	8:30	27	1980 Aug.	440601 Escrow Agt	John T. Normington, etal:	Mary M.	James J.	ORDAN, etal
ORDAN   Bernard K		4	155				1980	440648	The First National Bank	e en en en en en en en en en en en en en		AND THE PARTY OF T
REAL   Marie A   Bernard K   Jordan   April   April   Sep.   1   11.10   AM   165			156		***************************************		1980	440928				
Arthur G.   Dennis G. Jameson   M. Deed   Oct.   6   9:00   AM   804   Pt. Exesser, Sec. 13, T12R, 15E.     15E.   15E.   15E.     15E.			156		1		1980	440944		The second by specification and the second s	permara v	U
				MA	11:10				Bernard K. Jordan	Marie A.	Arthur G.	ORDAN, Est.
	5E.	pt. EZNETSET, Sec. 13, Tl2N, R5E.	864	AM	9:00			W.Deed	Dennis G. Jameson			UNGERMAN
							· . moreov en / maneov ·	A STATE OF THE STA	and a set has not discovered at some of some or some or some property discovering influences and a set of a set of	. I had skiller själdeligken mars stern som oversenskelt rikken mars med som over a stillet som om om om om		
	·		12 (VIVII) 1 (VIVII) 2 (VII) 1444 1444 1741 2					- ora on some supercompromoved and anti-control of the state of the st				
	* INC.   1 May 10 May 1					*******************************		2 - AMERICAN AND AND AND AND AND AND AND AND AND A				
	MARK COMPANY OF THE PROPERTY OF THE PARTY OF		11 11 11 11 11 11 11 11 11 11 11 11 11		F 25'04 4888 AV AV		, , ,,,,,,,,,,,,,,,,,,,,,,,,,,,,,,,,,,,	THE A THE A THE PROPERTY OF THE PARTY OF THE			and communicate and color to the total color and the first five and the state of the color of th	ATT / IN ABSORPTIONAL HOUSE ABOUT AND ADDRESS OF THE STREET AND ADDRESS OF THE STREET, AND ADDRESS OF
											C. Madesser Manuals Action resignate as a participated y signature year and size and	
					,		· / MI + / / MINIT ·	MM 11 M			a source of state of state of the state of t	Otherman is an adequate deletion amount, physician includes persons at general is before as the
	- 1 - 1 - 1 - 1 - 1 - 1 - 1 - 1 - 1 - 1			,-	, , , , ,	1117 7 200 1	, , ,	. And the control of	and a company of the		O Distribution Statement in the opposition of the control of the c	
								PRODUCTION AND THE PRODUCTION AND ADDRESS OF THE PRODUCTION ADDRESS OF THE PRODUCTION ADDRESS OF THE PRODUCTION ADDRESS OF THE PRODUCTION ADDRESS OF THE PRODUCTION ADDRESS OF THE PRODUCTION ADDRESS OF THE PRODUCTION ADDRESS OF THE PRODUCTION ADDRESS OF THE PRODUCTION ADDRESS OF THE PRODUCTION ADDRESS OF THE PRODUCTION ADDRESS OF THE PRODUCTION ADDRESS OF THE PRODUCTION ADDRESS OF THE PRODUCTION ADDRESS OF THE PRODUCTION ADDRESS OF THE PRODUCTION ADDRESS OF THE PRODUCTION ADDRESS OF	,			
			,		, , , , , , , , , , , , , , , , , , , ,		, , , , , , , , , , , , , , , , , , , ,			A AMERICA COMMISSION OF THE STATE OF THE STA		
					,,,,,,,,,,,,,,,,,,,,,,,,,,,,,,,,,,,,,,,							est in a processor destruction and annual an
											On addition of the addition on minimal to the state of th	
	ALTER AT ARTHUR ME S S S S S S S S S S S S S S S S S S			· / II / / / / / / / / / / / / / / / / /				N - 4400 N N I 1 1000 N N N N N N N N N N N N N N N N			and the second s	Небата дамного Аналия Аналия как дастатам изментурального какоматического систематического систематического с
					ORGANIZAÇÃO SEMANACIONA CONTRACTOR DE CONTRACTOR DE CONTRACTOR DE CONTRACTOR DE CONTRACTOR DE CONTRACTOR DE CO	o e como monera e constante de la constante de la constante de la constante de la constante de la constante de						
								y pile may nel 14 star prin principalisas as pring g g .				,
					1			AMERICAN ST. AN ESSAULT SEE SEE . AND				
	AND THE COMMENT OF TH					1 1		TO SECURE AND SECURE OF THE SECURITY WAS AND AND AND AND AND AND AND AND AND AND			O II I I NO TO THE THE THE THE CHARLES OF THE STATE OF TH	and according placements where the a section strained place can 1 to approximate 1 of all to
	Management of the second secon				** ***	-					THE THREE IS NOT THE PROPERTY AND THE PROPERTY AND ADMINISTRATION OF THE PROPERTY ADMINISTRATION OF THE PROPERTY AND ADMINISTRATION OF THE PROPERTY AND ADMINISTRATION OF THE PROPERTY ADMINISTRATION OF THE PROPERTY ADMINISTRATION OF THE PROPERTY ADMINISTRATION OF THE PROPERTY ADMINISTRATION OF THE PROPERTY ADMINISTRATION OF THE PROPERTY ADMINISTRATION OF THE PROPERTY ADMINISTRATION OF THE PROPERTY ADMINISTRATION OF THE PROPERTY ADMINISTRATION OF THE PROPERTY ADMINISTRATION OF THE PROPERTY ADMINISTRATIO	and the state of t
					<u> </u>	.	, , .					
					· reconstruction: Managementalistics							
	, N. ,							NAMES SEATO FOR SHOOM AN AMERICAN A OF MARKET MARKET SEATON			., .,,,,,,,,,,,,,,,,,,,,,,,,,,,,,,,,,,,	
			WARRIED ACTUALS & you -								a day Managama Andria da Marana hada hada hada hada hada hada hada h	
, <u></u>								er e nove e novel kontaño kode, en en e novel an ename e e e e e e e e e e e e e e e e e e			and the state of t	•
			F 199	.								MATERIAL STATE OF THE STATE OF
	A47 A47 \$4600 \$4400 \$ 2.500 \$											
				11			l b				1	



# GENERAL INDEX-GRANTOR

		RANTOR GIVEN NAMES	GIVEN NAMES	GRANTEE	1. NO. OF INSTRUMENT	DATE	OF RE	CEPTION	1. BOOK	DESCRIPTION OF LANDS
	SURNAME	A TO K	L TO Z		2. KIND OF INSTRUMENT	HONTH 17.066	DAY	HOUR OF D	2. PAGE	
	KACZMARK	John W.		Baraboo National Bank	Mortgage	1966 Jan.	4	11:45 A1	157_	Part: E <sup>1</sup> / <sub>2</sub> NE <sup>1</sup> / <sub>4</sub> Sec, 7, T12, R7,
	KACZMARK	John W.		Henry E. Schultz, etux	Mortgage	1966 Jan.	4	11:45 A		Part: E <sup>1</sup> / <sub>2</sub> NE <sup>1</sup> / <sub>4</sub> Sec, 7, Tl2, R7,
A The state of the	KANIA	Lale, Jayce		Dorothy, Moon, etal	_W.Deed		17	_8:30_AM	37 -	Lots 13-14-15-Blk 2 & Lot 9 Blk 4-Lake View Sub- Pt: SE NW Sec. 31, T13N, R6E.
	KAUFMAN, Etal	Dale, Joyce Clifford	~	State of Wisconsin	348381 Seenic_Est	1966 Jan.	21 ]	11:05 AN	327 476	Part: SW4 NW4 & the NW4 NW4 of Sec. 3, T8Ng R5E, Sauk County,
	" ", Etal	Clifford		State of Wisconsin	348382 Scenic Esmt.	1966 Jan.	21	1	327- 478	Part: SW4 NW4, Sec. 3, T8N, R5E, Sauk County, Etc.
	KACZMARK	_John_W		The-Baraboo-National-Bank	348632 Mortgage	1966 Feb.	11.	4:10_PM	233 485	Part of the Et of NEM, Sec. 7-12-7.
	KACZMARK	John W.		Henry E. Schultz etux	348633	1966	-	4:10_P	<b>↓.</b> _233	Part of El NE Section 7-12-7
	KAUFMAN, Fateba	Kathryn	edin -	Ronald R. Harvey, etux	Mortgage 348787 Order	Feb.	24	4:30 PM	184	Lot 4, Part of Lot 5, Block 21, City of Baraboo, formerly Adams.
,	KAHLER	Bertha Charles W.		Lin Downing, etux	348813 W.Deed	1966 Feb.	28	9:15 AM	328 199	Pt: $S_{\frac{1}{2}}^{\frac{1}{2}} SW_{\frac{1}{4}}^{\frac{1}{4}} NW_{\frac{1}{4}}^{\frac{1}{4}}$ , etc. Sec. 16, T13N, R3E, ETC. Part: $N_{\frac{1}{2}}^{\frac{1}{2}} SE_{\frac{1}{4}}^{\frac{1}{2}} SE_{\frac{1}{4}}^{\frac{1}{4}}$ , Sec. 24, T11N, R5E.
_	KASTEN	June M. Dean G.		Robert L. Gros, etux	348927 W.Deed	1966     Mar.		8:30 AI	328	Part: N SE4 S NE4, Sec. 24, Tlln, R5E.  Part: W Ne4 Sec. 19, Tlln, R6E,
	KALDENBERG.	Herman	LaVina	Alda Schweppe	348973 Lease			4:20 PM		Spring Green - See Record
	KALDENBERG	Gladys Ed		etum George E. Kaldenberg Jr.	349004 W.Deed			10:00 A	_328 M_425_	Part Lot 6, Block 5, Village of North Freedom,
	KALDENBERG	George E. Jr	Marveline M.	Farmers State Bank	Mortgage	1966 Mar.		10:00 A1	23 <u>4</u> 72	Part Lot 6, Blok 5, Vil. of North Freedom. Sec. 2.
	KADLEC	Amy	Otto F.	State of Wisconsin	349102 Scenic Esmt.	1966 Mar.		1:00 PI	328 505	Tiln, R5E; Part Lot 12 & 11 Blk 4, Blooms Add-Free Part: SW4NW4 & NW4NW4 Sec. 4, T10N, R7E; SW4SW4 do Sec. 33, T11N, R7E.
	KAUFMAN -	Clifford		D <sub>a</sub> le Kaufman, etux	349171 W.Deed ·	1966 Mar.		1:00 PM	328 567	$NW_{4}^{1}NW_{4}^{1}$ Sec. 3, Part: $SW_{4}^{1}$ $NW_{4}^{1}$ Sec. 3, Part $NE_{4}^{1}NE_{4}^{1}$ Sec. 3; T9N, R5E, ETC
	KAUFMAN	Joyce - Huld	1	Federal Land Bank	349172 Mortgage	1966			2311	All Fraction 5 Sec. 2, NW of Public Highway, ET( NW4NW4 Part SW4NW4 Part N2 NE4NE4 Sec. 3, T8N, R5E
	kaji	Dorothy James		Chester Lee Miller etux	31,91,90	Mar.	28	4:00 PM	M 581	Part SW Corner SW4NW4 Sec. 2, TllN, R6E, City of Baraboo.
,	KARG .	Emma		Floyd Davis, etux	W.Deed 349522 Pt. Rel.	1966		1:35 PM	234	Part NW SE Sec. 18, T12N, R7E.
	KAUFMAN	Merlin, By Sg	ecial Admx.	Ronald R. Harvey, etux	349550 Ad. Deed	1966		11:15 A	329_	Lot 4 and the E 6 feet of Lot 5, Block 21, City of Baraboo, formerly Adams.
	Kaufman	Kathryn		Ronald R. Harvey, etux.	349551 W.Deed	1966		11:15 A	329 M 211	Lot 4 and the E 6 feet of Lot 5. Block 21. City_of
	KĄŅEY, By Ad.	Albert		Wilbur M. Hanley, etux	349685 Ad. Deed	1966 May		3:30 PM	329	Baraboo, formerly Adams. SE $^{\frac{1}{4}}$ Sec. 9; NE $^{\frac{1}{4}}$ NW $^{\frac{1}{4}}$ ; E $^{\frac{1}{2}}$ NW $^{\frac{1}{4}}$ NW $^{\frac{1}{4}}$ Sec. 16; all in TllN, R5E.
	KAMLA	Judith David	Mary M.	William L. Berkley, etux	349710 Q.C.Deed	1966 May		10:00 A	329	Lot 7, Block 1, Victory Heights Add., City Baraboo
· -	KARLL	Cleo B. H.	•	Norbert J. Parchem, etux	350189 L.Cont.	1966		11:00 A	330	Part of Lot 4, Block 6, Peck's Addition to the
	_KASISKA	Agnes Hickey		Edward B. Strampe, etux	350282	1966		8:30_AM	330	Pt: NW corner Lot 4, Block 16, City of Reedsburg;
C	KAY .	Joanne Elean	or	George M. Knoll, etux	0.C.Deed 350293 Q.C.Deed	1966		1:15 PM	330	Part NE 4SW 4 Sec. 29, TI3N, R6E; Also Part NW 4 SW 4 Sec. 29, TI3N, R6E.
	KAY	John Roland,	By Adm.	George M. Knoll, etux	350320 Ex. Deed	1066		8:30 AM	220	Part NE \(\frac{1}{4}\)SW\(\frac{1}{4}\)Sec. 29, T13N, R6E; Pt NWSW 29-13-6.
	KAMINSKI, Etal	Delphine M. Frank W.		Country Market, Inc.	350328 W.Deed	1966 June	15	8:30 Al	330	Lots 1 & 2. Block 37. Vil. of Lake Delton and the Sa of vacated Adams Street lying North of said lots
	KARSTETTER	Delia Joseph		Production Credit Association_of_Baraboo	350501	<b>_1966</b>		1:20 F	235	Part SW4NW4 Sec. 29, Tl3N, R3E.
	Kast	Carol James		The Reedsburg Bank	Mortgage 350894 Mortgage	1966 July		8:30 AM	236	$W_2^{\frac{1}{2}}$ SE $_4^{\frac{1}{4}}$ ; part $E_2^{\frac{1}{2}}$ SW $_4^{\frac{1}{4}}$ ;, all in Section 31, TllN, of R3E.
	KANT	Janice Erwin F.		Federal Land Bank .	350910 Mortgage	1966		4:35 P	236	$NW_{4}^{1}NE_{4}^{1}$ ; $SE_{4}^{1}NW_{4}^{1}$ ; Part NW Corner $SW_{4}^{1}NE_{4}^{1}$ ; All in Sec. 13, Tiln, R5E.
	KAUFMAN, Estate	D <sub>E</sub> = 1 × 0 ×	Merlin		351002 Gert.Heirshi	1966			331	Lot 10 of Block 2 Crawford's Addition to the City of Baraboo. (Homestead)
, E. C. Carlotto P. Carlotto Company and Carlotto C	KAHLER, Etal	Charles W. Bertha	.101 1111	Northern Natural GasCo.	351157 Easement	1966	1 1	8:30 AM	331	N <sup>1</sup> / <sub>2</sub> SW <sup>1</sup> / <sub>4</sub> NW <sup>1</sup> / <sub>4</sub> Sec. 15, Tl3, R3 (part)
	KAVANAGH	Charles H.	Magdalen	Ivan Wayne Farber, etux	351244 W.Deed	1966		8:30 AM	331	S <sup>1</sup> / <sub>2</sub> Lot 4, Block 9 Original Plat, City Reedsburg.
·	KAUL	Section of the sectio	Mercedes	Wisconsin Power and Light Company	The same of the sa	1966	1	8:30 AM	∥ 331	Part $NE_{\frac{1}{4}}^{1}NE_{\frac{1}{4}}^{1}$ Sec. 18, T8N, R3E.
•	KALKA	Frances A. George F.		First National Bank & Trust Company of Baraboo	351541 Mortgage	1966		9:30 AM	236	Part SW Corner Sa SW Sec. 34, Tl3N, R6E.
	KAMRATH	Floyd		Sauk County	351661 Hwy Conv.	1966			332	Part SE4SW4, SW4SE4, SE4SE4, Sec. 2, T9N, R5E.  Part NE4NE4 Sec. 11, T9N, R5E.
	KAMRATH		Lloyd	Sauk County	351822 Hwy Conv.	1966	i [		332	Pt: SW4 SE4 Sec. 1, T9N R5E
	KAUFFMAN	Eunice I. Harvey M.		Vaughn G. Prather, etux	351863 W.Deed	1966 Sept.	1	1:50 PA	∥ 332	Part SE4SE4 Sec. 30, T13N, R4E.
	KAY, Estate	John Roland		Bank of Bermuda Limited D Joanne Eleanor Kay By/. Ex	om. 352636	1966			333	Pt: NE' SW Sec. 29, T13N R6E; Also Pt NW SW SW
	KAHLFELD		Stella A. William E.	Leland M. Thomas	Anc.Judgm 353153 W.Deed	1966	30	3:20 PM 9:45 A	334 290	Sec. 29, T13N R6E. City of Lot 3, Block I Mrs HH Potter's Sec. Add. Baraboo.
		Judith David		The Baraboo National Bank	353237	1967		3:25 P	238	Town of Fairfield Part Fractional Lot 3, Sec. 31, Tl3N, R7E;
	KAROW	Beverly	The state of the s	Rodney Bass, etal	353707 W.Deed	∥ 1967	1	9:35 A	335	1/2 Int: Lot 15, Baumgarten's Addition to the City of Reedsburg, being Pt NE NE Sec. 10-12-4.
	KAMINSKI	Frank J.		Farmers & Merchants State	353971	1967		8:30 A	239 -	Lots 7, 8, 9, 10, 11, 12, 13, 14, 15, & 16, Blk.
	KARSTETTER	Delia M.		Joseph E. Karstetter	354411 W.Deed	1967		9:10	3 36	Start SEta Sec. 20; Wanta Sec. 29; Start Sec. 29; Part SEta Wanta Sec. 29; All in Tl3N, R3E;
	The second secon	Iola			354487	1967	li		336	1
	KAMRATH	Iolæ	Lloyd E.	Wesley A. Andrews Sauk County Soil & Water	W.Deed 354579	1967		2:00 P	336	Assessor's Lot 12, of Blackhawk, Sauk County
	KANEY, Etal	Hannah James E.		Conservation District Sauk County Soil & Water Conservation District	W. Deed 354937	1967		11:00 A	337	SE SE SE Sec. 11, TION, R3E;  SW W SE 12 12-10-3-; NE SW Sec. 12; SE SW SEC. 12;
	wwith a mour	, JUNES E.			W.Deed	nay I	<u>  5</u>	11:10 A	M 09	Sec. 12; NE ANN Sec. 13; All TlON, R3E;

KANNENBERG.

Alice A.

Spring Green

GENERAL INDEX-GRANTOR FAULTLESS RECORD INDE DATE OF RECEPTION 1. BOOK NO. OF INSTRUMENT DESCRIPTION OF LANDS GRANTEE GIVEN NAMES GIVEN NAMES KIND OF INSTRUMEN 2. PAGE SURNAME MONTH HOUR а то к Gladys 355053 KALDENBERG ~183 Fred L. Lehmann, etux 31 10:45 AM W.Deed May Lot 14, Block 2, Lieder's Add., Vil. N. Freedom. Ict 9 Block 4: Lots 13, 14, 15, Block 2, LakeView Subdivision, Town of Delton. Elsie E. 1967 355484 KANIA, Etal, Ptffs. Arthur Charles Joppe, etal dfdts 217 30 8:30 ΑM Lis Pend. June 355622 1967 338 KASTEN Eileen Philip J. July Arthur R. Baumann, etux W.Deed. 11 4:40 PM \_48 Pt: SW4 Sec. 6, TllN R7E. Lots 1,2,3 & E 18 ft of Lot 4 Blk 40 Village of Delton 1967 ... 355797. 241 Elisabeth KALBLI Peter Clarence Parrish, etal Pt: NW SE Sec. 21 T13N R6E. Mortgage. July 21 2:15 HM .358. 242 .356306. 1967 Helen . Pt: Lot 6 Blk 6. Titus Add to Village now City Reedsburg 72 KAPP John. Alma A. Douglas Mortgage\_ Aug. Roland .356375. .339 1967 -31 10:45 AM 22 242 KAETHER, Etal Alba Monroe, Wilbur\_R.\_Reeve,\_etux W.Deed Assessor's Lot #46, Blackhawk Assessor's Plat. 356597 Satn. 15 10:30 AM KARG Mrs. Emma Floyd Davis, etux \_Volume\_203 of Mortgages\_on\_Page\_665. Sept. \_330\_ Assessor's Lot No. 46, Blackhawk 339 -356655. 1967 KAETHER, Estate Louis C. Ida Olson, etal Sept 20 8:30\_ 287\_ Assessor's Plat-Sauk City. Fin.Jdgmt. 356874 AM! 242 1967 KAM M Robert Durlin J. Meyers, etux Frances 5 10:40 AM 541 Mortgage Oct. Part NE NW Sec. 13, TllN, R6E; Town of Baraboo. Mary T. State of Wisconsin 356900 1967 .339 Option. AMMERMEIER (Conservation Commission) Oct. 6 1:00 Ralph F. 537 340 Lot 5. Oakwood Manor plat in NW SW Sec. 18-11-7 Charlotte 1967 357173 Mrs. Laura A. Garry 25 1:45 PM Daniel Oct. Part SE NW Sec. 29, T13N, R6E; etc..... L. Cont. KANAR 107 357394 11967 340 KAUFMAN 7 2:45 Willis Robert Po.ofAtty. Nov. Francine D. Kaufman 340 Power of Attorney: See Record Veterans Affairs 1967 Part Lot 5; Part Lot 4; Block 2, Kingsley's 357395 243 KAUFMAN Francine D. Willis R. Administrator of 7 2:45 233 Sub. of No of Swa of Sec. 16, Tl3N, R6E Vil. L.Delton. PN Mortgage Nov. ½ Int. Lots 13,14, & 15, Blk 2, & Lot 9, Blk 4, Elsie E. 357464 340 3:15 PM Lakeview Sub. Town of Delton KANIA, Etal, Ptffs. 13 Arthur Charles\_Joppe,\_etal\_Dfdts. Jdgmt.Part 341 358043 1967 Lots 23 and 24, Block 3, W. H. Jacob's Subdivision, Bernard H. Schubring, etuc Edward H. Meta V. 270 KARSTEN 29 8:30 Dec. AM Village of Prairie du Sac. L. Cont. 341 474 358237 1968 KAINE Margaret Breen Winifred Breen Jan. 16 NEINE Sec. 3, Tl2N, RhE; W.Deed 4:20 PM Baraboo Closed Circuit 358400 1968 341 Pt: NW4 SE4 Sec. 15, Tlln R7E, Town of Greenfield W.Deed... 358481 KASTEN Fred\_W. Jan. 1968 31 2:30\_ PM 635 Also\_right\_of\_way\_in\_NW4\_SE4\_Sec.\_15\_T11N\_R7E. Leona TV,\_Inc. 342 6 3:30 Feb. PM Ict 7, Block 1, Victory Heights Add., City Baraboo. KAMIA David Judith Mary M. Kamla, etal Q.C.Deed 1968 342 358630 KALDENBERG LaVina Herman Francis A. Kraemer Part NE NE Sec. 13, T8N, R3E; Lot 5, of Oakwood Manor. W.Deed. 15 2:45 PM 139 Mary T. 358831 342 306 State of Wisconsin, 10:05 AM KAMMERMETER Ralph F. W. Deed Mar. Part NW4 SW4 Sec. 18, TllN, R7E; Conservation Commission 245 359295. 1968 First National Bank of KAECHELE Adolph C. Meredith L. 159 342 Lot 20, Kingfisher Add. to Lake Redstone Sub. Apr. 11 2:15 PM Des\_Plaines,\_Illinois Mortgage 359301 1968 Alexandra Anna Sztuba KALLIN Apr. 12 | 8:30 AM 714 Q.C.Deed.Part SE Sec. 20, Tl2N, R7E 245 .359357... 1968 Ursula R. Farmers & Citizens Bank Apr. 17 1:55 PM Mortgage\_ .208. Pt: NW4 NW4 Sec. 22, T13N: R6E KARWACKI Walter S. Sauk\_City... interest in homestead: Lot 3, Blk 28, Village Frank S. Kaminski, etal ~359520 ~ 1968 343 KAMINSKI, Estate Amber of Lake Delton formerly Norris.Lot 108 Blk 1 Delton Cemetery Fin.\_Jdgmt. Apr.\_30\_10:35 AM -225 11968 343 Lots 7 & 8 Blk 66 Vil. of Delton for. Norris, Pt: Lot 2 & Lots 3.4.5. & 6. Blk 75 Vil. Lake Delton. Pt: SW SE 20-13-6 KAMINSKI. Estate Frank W. Fin Jdgmt May 13 4:45 PM <u>elphine Kaminski</u> \* \* \* × ~**\***~ 1968 343 492 359799 |20 |10:50 AM KALLAS Frank B. Everett Platt, etux May Part Sw4 SE4 Sec. 21-12-6; .W.Deed: 1968 .344 Undivided interest in Lot 1 & St Lot 2, Blk 17 . 360636.... KASTEL, Incompetent, By Gen. Gdn. Wallace Nachreiner, etux 542 Original Plat, Sauk City. Gdn's Deed July 10 13:30 PM 246 1968 ... 360883 ... KARSTETTER Frank P. Howard L. Fast, etux 672 Volume 173 of Mortgages on Page 359. 24 8:30 AM Satn. July 247 283 1968 The Farmers State Bank .361305... of Spring Green Stat 2 & all Lot 3 Blk 10 Orig. Plat Vil. Spring Green KALDENBERG Herman L. LaVina 19 11:20 <u>Mortgage</u> Aug. 361376 1968 KAHNWEILER, Etal Harriet Esther G. Sadek -373-Trust Agree - Aug -21 9:10 AM Trust Agreement in Volume 169 of Deeds on page 50\$ 361532 Mortgage 247 526 John 🕠. Mary Ann 1968 Aug. 29 9:15 AM KANNIN Lake Redstone Dev. Corp Lot 2, in Cert.Sur. #44 according to the plat. Aug. 1968 247 584 361610 Mortgage Ronald B. 8:30 AM KAZEL Jane M. Lake Redstone Dev. Corp. 4 Lot 8, Swallow Add. to Lake Redstone Sub., etc.. Sept. Add to City of Baraboo. 1968 345 361641 El Lot 10, Blk 2, & all Lot 11 Blk 2 English's Second 617 346 Elsie F. Dorothy\_Kartack\_Szilagi Fin.Jdgmt. 361776 .3:55 PM KARTACK, Estate Term.Jt. Ten.Sept. .12 10:20 AM SW14 NW14, Pt. E13NW14, N2SE14, Pt. SW14 NE14, SW14 NE14, NE14 SW14 9 KARSTETTER, Estate Frank P. Karstetter ₩g SW4 Sec. 10, T10N R6E, Pt: SW4 NW4 Sec. 10, T10N 361847 1968 346 W.Deed 17 10:35 AM 73 r6e*et*c. Sept KARLEN Sybil Meisser Roland W. Peetz 362227 W. Deed 1968 346 Etc. KAST 382 Mary E. Fargen George Kast 4 2:50 Pt E SW4; All Sec. 6, TlON, R3E Oct. PM 346 eorgia 362430 1968 and in Mill Reserve; Village of La Valle. W.Deed. 362504 579 lbert 0ct. 1968 .15 KATUIN. \_2:05 PM Village of La Valle 346 KARSTEN ' Geraldine M. Robert W. Kent H. Struebing 21 8:45 AM 643 Part Lot 6, Block 23, Original Plat, City Rdbg. W.Deed Oct. Farmers and Merchants Bank .362528 1968 248 Lot 3 Cert. Survey 12 being pt:  $NE_4$  N  $E_4$  18-8-3,et. KAUL Mercedes 597 249 Oct Lot 2, Cert.Survey 12, being pt: NE NE 18-8-3 <u>lortgage</u> 1968 Marlene R. Virgil J. 362807 KASPER Baraboo National Bank 7 9:20 AM 74 Lot 60, Warren Park, Addition to City of Baraboo Mortgage Nov. Lot 3 & Sz vacated Adams St. N of Lot 3 Blk 37. 1968 362892 249 KAMINSKI Frank J. Bank of Wisconsin Dells Village of Lake Delton, etc. 13 8:30 AM Mortgage Nov. 146 362904. 1968 -249 KAISER Wilhelmina John\_J. Morse, \_etal 14 8:30 AM Satn ... Nov. -157 Volume 211-of Mortgages on page 532. \_363017\_ 249 1968 KAST George Mary E.Fargen The Reedsburg Pank 20 8:30 AM NW4.SE1 Sec.6-10-3; etc. Mortgage. Nov. \_245. Elsie E. State of "isconsin (Dept. 363335 347 Town of Delton, Tl3N K6E. 1968 6)19 250 KĂNIĄ Arthur J Lots 13,14,15, Blk2; Lot 9 Blk 4 Lakeview Sub. of Natural Resources) 16 11:30AM Option-Dec Baraboo Federal Savings & 364047-1969 KARCH James W. MarilyaJ. Mortgage 364125 366 **250** Pt: SW4 SW4 Sec. 25, T12N R6E City of Baraboo. Loan <sup>A</sup>ssociation Farmers State Bank of 3:05 PM Feb. 1969 24

3

Mar.

Mortgage

3:55 PM

Pt Lots 4,5,6, Block 11, Vil. Spring Green.

	LOCATE	NAME BY REFEREN	CE TO KEYTABLE IN	FRONT OF THIS SECTION.							20-
	FAULTLESS_RECORD_INDEX G	RANTOR		CDANTEE	1. NO. OF INSTRUMENT	DATE C	F RE	CEPTION		1. BOOK	DESCRIPTION OF LANDS
	SURNAME	GIVEN NAMES A TO K	GIVEN NAMES L TO Z	GRANTEE	2. KIND OF INSTRUMENT	MONTH I	DAY	HOUR OF	ART F DAY	2. PAGE	DESCRIPTION OF LANDS
					364683	1969				349	Lots 40 & 41, Blk 2, Replat of Blks 1 & 2 Keysar's
*	KAMMERS, Etal	Gladys A.	Ruth	James H. Pings, etux	W.Deed 364710	Apr. 1	17	8:30	AMII II	493 251	Sub. Village of Prairie du Sac.
	KALDENBERG	Ed		Bank of Wisconsin Dells	Mortgage	Apr.	18	8:30	AM	107	Pt: SE <sup>1</sup> / <sub>4</sub> Sec. 2, Tll <sup>N</sup> R5E
	KAMÆRS, Etal		Ruth	Valentine Accola, etux	364789 Satn.	1969 Apr. 2	23	8:30 A	M	251 168	Volume 214 of Mortgages on Page 242.
:	KAMMERS, Etal		Ruth	Valentine Accola, etux	364790 Satn•	1969 Apr. 2	2	8:30 A	M.	251   169	Waluma 196 of Mantanaga on Page 216
,				The Production Gredit	365157	1969	7	ا درو		251	Volume 196 of Mortgages on Page 346. Pt: Assessor's Lot 16 Assessor's Plat Vil. LaValle
	KALEPP .	Fred Frank	Marion	Association of Baraboo	Mortgage 365254	May 1969	15	2:25	PM	1,58 350	Lot 17 Assessor's Plat Village of La Valle Lots 1,2,3,9, Part Lots 10,11,12, lying North of
The second control of the second will be always and post to be approximately the second control of the	KAKUSKA	Caroline M.		August R. Ovard	W.Deed	May 2	21	9:30 A	M	247	Hwy. 23, Block 66, Town of Delton.
	KANTA, Etal	Elsie E. Arthur J.		State of Wisconsin, Dept. of Natural Resources	365543 W.Deed	1969 June	9 1	8:55 A	M	350   506	Part SENW BE-13-6; Lots 13, 14, 15, Block 2, Lot 9, Block 4. Lake View Sub. Town of Delton.
	12 ETT TOTAL	Helen M₊		Farmers State Bank	365536	1969			ii	252	Block 4, Lake View Sub., Town of Delton. Siz Swiz Sec. 7, T13N, R2E; Road Right in NWSW, SENW, SWNW, Sec. 7, T13N, R2E;
men were a managementally a management of second	KAHLER			Hillsboro	Mortgage 365649	1969	- 1	8:30 A	Ï	12 252	Part NaSW4, SW4W4 Sec. 2; NESE except E 40 rods of
	KARSTETTER	Edna L. Genevieve M.	Lloyd P.	Federal Land Bank	Mortgage 365657	June   1   1969	.6	4:15 F	M	126 252	S 20 rods, Sec. 3, Tl2N, R3E; (154 Acres)
	KARNAFEL	Edward F.		Bank of Wisconsin Dells	Mortgage	June	17 8	8:30 A	M	133	Lot 34, First Add. to Hiawatha at the Dells
	KARLL		Mary ;	Charles H. Bair, etux	365870 W.Deed	1969 June 3	30	3:00 F	M	351 35	Part_Lots 5 & 6, Block 2, Peck's Addition_to_the
	TARET A TT	D A	T7 - 19	First Wis consin National	365883	1969		0-20		252	The companies and the companies of the c
* 1 - 1000 - 100 -	KAMLAH	Dora A. Eunice I. Harvey M.	Lyle E.	Bank of Milwaukee Inc	Mortgage	July 1 1969		8:30		330 <b>351</b>	L.D. Lot 23 Mockingbird Add to Luke Redstone Sub.
S MANIMARY - 2 TANISANDON E IS INCERNA MANIMARY 1/4 M/2 E-MANIMARY AND INCERNAL TO SECURITION OF SEC	KAUFFMAN	Harvey M.		Reedsburg Outdoor Club,	L.Cont. 366715	July 2	3_ 8	8:30	AM	425 352	Part SE SE Sec. 30, T13N, Rue; W. H. Jacobs Subdivision, City of Baraboo.
The second secon	KARCH	James W.	Maril yn J.	Louis P. Hellewell, etux	W.Deed	Aug. 2	5 :	3:00 P	M	32	Nalot 2, W 5.4 Ft of Nalot 1, Block 4;
	KAHL	Edith B.	Raymond F.	Bank of Prairie du Sac	367125 Mortgage	1969 Sept. 2	3	2:00 P	М	253 426	Lot 15, S. 10 Ft. Lot 16, Block 1, William T. Kelsey's Add., Vil. of Prairie du Sac.
	VA MTA	Judith		Baraboo National Bank	367396	1969				253	
The Committee of Control Contr	KAMIA	David			Mortgage 367766	0ct. 1 1 969	i	· · · i		563 353 286	Part Fractional Lot 3, Sec. 31 T13N R7E; Fairfield
THE THE MINE PROPERTY OF THE PERSON OF THE PERSON OF THE PERSON OF THE PERSON OF THE PERSON OF THE PERSON OF T	KADLEC	Amy	Otto F.	Gen. Telephone Co. of Wis.	Esmt.	Nov.	7	8:30 A	M		Part Was NWas Sec. 4-10-7; Town of Merrimac.
	KANEY	Gaynold Delbert K.		Wisconsin Finance Corp.	368171 Assign.L.C.	1969 Dec.	10 9	9:40	AM	639	Volume 346 of Deeds on page 389.
	KAUFFMAN	Eunice I. Harvey M.		Edward B. Strampe, etux	368417	1970	- 1	1		354	· · · · · · · · · · · · · · · · · · ·
		,			W.Deed 368605	Jan. 1970 Jan. 20	֓֓֓֓֓֓֓֓֓֓֓֓֓֓֓֓֓֓֓֓֓֓֓֓֓֓֓֓֓֓֓֓֓֓֓֓֓	8:30	AM	113 254	E'z NE'z Sec. 31, T13N RLE.
	KASIMATIS	John ,	`.	Edwin H. Nesemann, etal	Satn. 368670	Jan. 20	2	1:35	AM	610 354 B	Volume 253 of Mortgages on Page 458  I:SWASWA; ELS SWA; SEANWA; SWANEA; Sec. 6, T9N,
	KAUL, Etal	Francis	<b></b>	Donald Moore, etux United States of America,	Affdt.	1970 Jan. 2 1970	28	8:30	MA	329	R3E; FILED: See Personal Property Files.
	KATZMAN	Elizabeth A.	Robert L.	Farmers Home Administrati		Feb. 1	16	8:30 A	M	FILED	S'z NE'4, Part SE'4NW'4 Sec. 15, Tion, R6E;
	KAHLER, Estate	Charles W.	•	Bertha Kahler	368861 Jdgmt.Sum.Se	1970	,	2:35 P	м	354 493	Lot 7 Blk 1 Apkers Add to Village of LaValle.
		• •	Marion		368973	1970			-	354_	and the second s
والمساوية والمستقد وا	KARR		Louis	John P. Long, etux	Q:C.Deed 369218	1970	1	11:35		601 355	Pt:NE SW & Pt:NW SW Sec. 29, T13N R6E
	KAST	George M.	Mary	Gen. Telephone Co. of Wis.	Esmt.	Mar.	16	8:30	M	131	Part SWanEla Sec. 7, TION, R3E;
The state of the s	KARTACK, "state	a famor same a second second second	Roy E	Victoria G. Kartack, etal	369541 Fin.Jdgmt.	1970 Apr.	10	2:20	РМ	355 432	ll/15 int in E Lot 10 Blk 2 & all Lot ll2BlkA2dEnglis Lot 9 & W2 Lot 10 Blk 2 English's 2nd Add City-Baraba
	KALEPP	Karen A.	Ronald R.	State Bank of Cazenovia	369630   Mortgage	970 Apr. ]	17	8:30	M	255	Pt: W SW Sec. 23, Tl2N, R3E.
es que esperante de republica en contratar de manuello, que per	KALEPP	in access to the contract of the second contr		Ronald R. Kalepp	369657	1970		8:30	·	355 503	Pt: W SW Sec. 23, Tl2N, R3E.
· · · · · · · · · · · · · · · · · · ·	11111 / (1111 )	Frances A.	monard n.	The First National Bank &	369804	1970	i		i	255 556	
	KALKA	George F. Adeline		Trust Company of Baraboo General Telephone Company	Mortgage370078	Apr. 2	23	2:05	PM  		Pt: SW cor S SW Sec. 34, Tl3N R6E.
	KAMRATH	Glen		of Wisconsin	Easement	May 1	3 4	8:30 A	М		Pt: SE SE Sec. 1, Town of Troy.
	KAMRATH	Iola	Lloyd	General Telephone Company of Wisconsin	370079 Easement	1970 May 1	13	8:30 A	MM	356 217	Pt: St SEt & Pt: St Swa Sec.2-9-5, Town of Troy.
	KARSTEN, Incomp. by G	John M. en. Gdn.		James H. Wohling, etux	370114 Gdn. Deed	1970	-	8:30		217 356 241	South 49½ feet of Lot 8 Blk. 4, Dwinnell's Add.
	, •				370400	1970			ĺ	356	SW4 NE4; NE4 SE4 with exceptions; NW4 SE4 with
	KAYNE.	Janice Rol	off	Hilda Roloff Baraboo Federal Savings &	Q.C. Deed 370596	June   2	2	8:30	MA	516 256	exceptions; Sec. 10, Tl3N, R3E.
	KAUTZER		Ruth D. Shirley	Loan Association	Mortgage	June	15 1	1:30	PM	309	Lots 18 & 19 Oak Crest Park Sub. Tn of Reedsburg.
	KALDENBERG		Victor	Farmers State Bank, RockSpr	370685 ings Mtg	1970 June	24	2:25	PM	256 353	Pt: SW SE Sec. 2, TllN R5E, Village North Freedom.
	KAUTZER	Kenneth E.	Ruth D.	House of Harmony, Inc.	370708 Mortgage	1970 June	26	8:30	MΔ		Lots 18 & 19 Oak Crest Park Sub. to Town of Reedsburg being Pt: SE4 Sec. 12, Tl2N RLE.
			-		370904	1970	- 1	- 1	- 1	256′	Pt: Lot 6 Block 5, Village of North Freedom Sec. 2
ورور بيد د مد محمد ما محمد ما محمد المراور والمراور	KALDENBERG	ueorge E.,	Jr. Marveline	M. Farmers State Bank United States of America Farmers Home Administration	.Mortgage 370921	July 1970 July	ソ !   	4:05	li li	256 I	Tiln, R5E. Lot 12 Pt: Lot 11 Elk. 4 Bloom's Add.etc. Lot 8 Regenberg Sub., Village of Prairie du Sac.
	KAUFMAN	Donna J.	Richard A.	Farmers Home Administration	i i	1. 1	Пþ	2:20	P₩	531 35 <b>7</b>	Pt: NW4 NE4 Sec. 1-9-6.
	KASTEN (KASTIN), Etal	Dean,		Sauk County	371398		11	3:10 F	M	699	Pt: SEANE Sec. 14, T12N R6E, Town of Fairfield.
	KAMIN		Pauline H.	State of Wisconsin Department of Natural Res.	371702 Option	1970 Auα.	31	2:35	PM	358 222	t: NW   NW   Sec. 3213-6. Pt: SW   Sec. 29-13-6.
		Janice Erwin F.			371724	1970				358	M NE Sec. 13; SE NW Sec. 13; Pt: SW NE NE
		Dolores		Karl R. Beardsley, etux	W. Deed 372354	Sept. 1970		1;05	Ï	258	Sec. 13, all Tlin, R5E Pt: Sw 4 NE 4 Sec. 13-11-5.
1 1 1 1 1 1 1 1 1 1 1 1 1 1 1 1 1 1 1	KAISER	Joseph F.	Loretta	Wayne E. Stroede	Satn. 373215	0ct.		8:30			Volume 236 of Mortgages on page 317.
	KAMINSKI		Thomas	Bank of Wisconsin Dells	Mortgage	Dec.	17	8:30	AM		Pt: Nw4 SE4 Sec. 20, T13N, R6E, Town of Delton.
	KACZMARK	.John W.	Louise	The Baraboo National Bank	373535 Mortgage	1971 Jan.	ᆀ	10:25	A	169	Pt: NE  NE  Sec. 7, T12N, R7E. Being Part:
manus	KALEPP	Karen A.	Ronald R.	The Federal Land Bank of Saint Paul	373792 Mortgage	1971 Feb.		10:15	I	259	Pt: Waswa lying South of road, Sec. 23, Tl2N, R3E
					373978	1971	ĺ			360	
	KAMIN, Est.	John H.	es es esperador entre a monte a manera entre ent	Harold F. Lichtsinn, as Trustee	0rder 374092	110711	- 1		li li	מבה .	Land in Sec. 29, Tl3, R6, Town of Delton.
	KASTEN, Etal		Vera	Ralph H. Hornbeck, etux	Satn.	Mar.	4-	2:10	PM	605	Volume 231 of Mortgages on page 340.

## GENERAL INDEX-GRANTOR

DO LOCATE NAME BY REFERENCE TO KEYTABLE IN FRONT OF THIS SECTION

20-B

DATE OF RECEPTION GRANTOR NO. OF INSTRUMENT . BOOK DESCRIPTION OF LANDS **GRANTEE** KIND OF INSTRUMEN GIVEN NAMES L TO Z HOUR 2. PAGE GIVEN NAMES A TO K State of Wisconsin Pt: NWNW Sec. 32; Pt: SWSW Sec. 29, all Tl3N, R6E, 374367 1971 15 KAMIN Pauline H. . Department of Natural Res. W. Dæd Mar. 30 | 1:10 PM Town of Delton. 1971 361 See record: 374461 Pauline H. Kamin KAMIN, By Trustee John H. 6 3:45 PM 98 Land in the SW corner Sec.29, Tl3,  $^{
m R6}$ ,  $^{
m T}$ own of Delton rusteesDeed Apr. Loretta 374564 1971 260 Pt: NW4 SE4 Sec. 20, 13N R6E Town of Delton Thomas Bank of Wisconsin Dells KAMINSKI Mortgage 14 8:30 AM 212 Apr. 260 374640... 1971 Robert M. KANNENBERG Arlene Farmers & Merchants Bank 284 Lot 9, Blk 5, Orig Plat, City of Reedsburg. 20 8:30 AM Mortgage Apr. 374779 361 1971 Pt: SE Sec.2, TllN K5E, etc. Gladys A. Kaldenberg 323 KALDENBERG, Estate derSum.As ignApr 374810 W. Deed 361 351 Undivided & interest in: Lot 5, Block 5, 1971 KALDENBERG George E., Jr. Marveline Gladys A. Kaldenberg 28 10:35 AM Apr. Village of North Freedom. 374829 197 409 1:15 PM Pt: Lots 4, 5, & 6, Block 11, Village of Spring Green. KANNENBERG Alice A. Bank of Spring Green Mortgage Apr. 374870 260 1971 Shirley 438... KALDENBERG 3 1:15 PM. Pt: SWSE Sec. 2, TllN, R5E, Village of North Freedom Victor Farmers State Bank, Rock Spring Mortgage May 361 515 260 375008\_ || 1971 Pt: NE SESSec. 12, T11N R7E Pt: NE SESSEC. 12, T11N R7E Pt: NE SESSEC. 9-13-6 etc. James A. Kammer W.Deed 10|11:30AM KAMMER John . Velda L. May 375177 1971 Pt: NE SE Sec. 9, TI3N R6E KAMINSKI Frank J. The Baraboo National<sup>B</sup>ank <u>Mortgage</u> May .375218. 1971 361 684 Pt: NE SE' Sec. 12, Tlln, R7E. W. Deed May 1971 1:15 PH KAMMER John Velda L. James A. Kammer Pt: So NW M NW Sec. 18, T8N, RLE; Lots 10, 11, 12,13, w/exceptions Block 1, Post & Hoxie's Add. Vil. Spring Green. 375265 KA LDENBERG Herman L. LaVina Karl Bollerud, etux W. Deed May 25 4:05 PM 375266 1971 SEASEA Sec. 29; EANEA Sec. 32; WANNA Sec. 33, T9N, R3E. CALDENBERG Mortgage 25 Herman L. LaVina The Reedsburg Bank 4:05 PM | NW SW Sec. 28; SW NW Sec. 28; W SW Sec. 33 T9N R3E. etc May Shirley 375717 1971 1:15 PM 340 KALDENBERG The Reedsburg Bank Mortgage June 21 Pt: SWASE4 Sec. 2, Thin, R5E, Village of North Freedom Victor 375832 1971 362 Victor H. Kaldenberg KALDENBERG. Gladys A. Lot 5. Blk 5. Village of North Freedom nd Contra tJune. 375972 1971 nomas F. Mary Marion KALEPP 581 Frederick C. 6 AM 8:30\_ James Riley Stone, etux Q.C.Deed July SW4SW4 Sec. 5 Pt: SE4SE4 Sec. 6 all Tl3N, R3E, etc. Undivided 3/5 interest in W NW Sec. 23, TION, R3E, Town of Bear Creek. 376481 1971 363 W. Deed July 27 | 1:10 PM 270 KAMINSKI, Etal Edward Wittman, etal . Mrs. Wilford Emma M. 376618 1971 363 Pt: NE SE : NW SE : ; Frac. 3 Pt: Frac. 4 32-13-7 3 3:30 PM 364 KAMERER Howard W. hamerer, etal W.Deed Howard W. Aug., 363 542 376893 1971 June KASTEN 18 3:20 Dean Malter Anderson ssign.L.C. Aug. PM Assigns Vol. 349 of Deeds on page 104. Pt: NE4SE4 Sec. 9, Tl3N, R6E. Pt: NE4 SE4 & NM4 376892 1971 18 2:45 PM ·561 SE14 Sec. 9-13-6. KAMINSKI <u>fortgage</u> Aug. Frank J Chester P. Kon, etal Lot 60 Staghorn Addition of Branigar's Dutch Hollow 263 377680 1971 Branigar Lake Properties KATORSKI Eileen E. Ronald G. 29 10:25AM 417 Lake Sub. Sept. of Wisconsin, Inc. Mortgage Mary M. 263 377721 1971 Loretta M. The Baraboo National Bank 455 Mortgage 30 3:05 FM Sept Lot 5 Blk 22 City of Baraboo formerly Adams. 377813 1971 263 KALDENBERG, Etal Herman Bank of Prairie du Sac Lavina Pt: NEW SEW Sec. 24, TION 46E. For Sec. Int. See Record. 6 9:25 AM 526 Mortgage 46226 FILED Fin. St. 9:00 AM KALEPP Marion Commodity Credit Corp.  ${ t Fred}$ Madison Silo 20x65 Unloading Equip. NW Sec. 8 LaValle Tn Nov. 378315 W. Deed 1971 36 30<u>3</u>. 1 KASTEN 2:50 PM Fred W. Leona Bruce W. Jackson, etux Nov. Pt: NW SE Sec. 15, Tlln, K7E 378524 365 506 KALDENBERG W.Deed George E. Jr. Marveline M. Anthony G. Kaldenbergetux Nov. Land in Sec.2, TllN R5E - see record. 10. 10:45AM Lot 12 & W Lot 11 Blk 4 Bloom's Add Vil.NorthFreedom 378525 11971 KALDENBERG George E. Jr. Marveline The Reedsburg Bank Mortgage 378526 10 10:4\$AM 246 264 Lot 10 & E Lot 11 Blk 4 Vil of North Freedom (Blogms Add) Nov. KALDENBERG The Reedsburg Bank Anthony G. 10 248 Nov . 10:45AM Land in Sec.2, TllN R5E -- see record Mortgage. 1971 37.8545 Loretta 365 KAMLA 521 Lot 7 Blk 1 Victory Heights Add to City of Baraboo Pt: Lot 8, Block 29, Original Plat of the Village of 10 Mary M. Edward Gersch, etux Land Cont. 2:35 PM Nov. Diane 378940 1971 Mortgage | Dec. KAMPS Frederick K Farmers & Citizens Bank Sauk City & Pt: Lot 9, Blk. 29, Original Plat. 379051 || 1973 366 KAUTZER Dec. Lots 18 & 19 Oak Crest Park Sub., Town of Reedsburg. Kenneth E. Ruth D. Stuart E. Pacl, etux W. Deed 3:35 PM 379165 1971 Abr. Order Sum. Assign. Dec. 366 Sof Lot 7, Block 2, Peck's Add. City of Baraboo! KARLL, Estate Cleo B. H. Karll & Pt: Lots 3 & 4 Blk. 5 Vil. Baraboo, etc. 21 11:10 AM 318 366 379177 1971 Robert Loretta W.Deed -22 8:30 AM 322 E's SE'4 Sec.22; SW'4 Sw'4 Sec. 23, all T9N R4E. Delores Judy Robert K. Downs Dec. KASISCHKE 379264 1971 Mary M. 402 David J. Edward Gersch, etux 2:00 PM Lot 7 Blk 1 Victory Heights Add to City of Baraboo KAMLA 29 W.Deed. Dec. Eunice I. 1972 265 379311 KAUFFMAN Harvey M. Edward B. Strampe, etal Volume 254 of Mortgages on page 472 Loretta A. Pt: Lot 13 Blk 69 Village of Delton 379431 1972 265 The Reedsburg Bank Lot 3 Blk 38 Village of Lake Delton. KAMINSKI Thomas L. Mortgage 12 12:20 PM Frank S. Sr. Jan. 1972 366 379503. 575 366 KAMRATH, Estate Leta Kamrath ert.ofTerm 379518 Jan. 1972 18 Land in Sec.10, T9N R5E (Pt: NE NW) Edwin B. 10:00AM Pt: Lot 6, Blk. 6 Titus Add. Village now City of/ 597 Ord. Sum. Set. 2:45 PM KAPP, Estate Helen Kapp Jan. 18 John 379600 1972 265 25. 370 Volume 242 of Mortgages on page 43. 9:30 AM KASIMATIS John Willard Harrison, etal Satn. Jan. Lot 2 Cert. Survey #1 in NE SE Sec. 16, T13N R6E 379917 1972 Town of Delton, (now Village of Lake Delton) ARVONEN, Etal Renee Sylvia Schnoll Feb. .C.Deed Pt: SW4NW4 South of Baraboo River; Pt: NW4SW4 South of Baraboo River; SW4SW4 w/except.; ELSW4 Pt. Sec. 33, T12N, R6E. 367 315 380049 1972 11:55 AM KASTEN. Dean G. Northern Natural Gas Company Affidavit Mar. Pt: SWANWA S Baraboo River; Pt: NWASWA S Baraboo River; June M. 380050 1972 2 11:55 AM 316 SWASWA Sec. 33, Tl2N, R6E, w/except.; Pt: Exswa Sec. 33-12-6. James E. Pierce, etux. Mar. KASTEN Dean G. Deed June M. 380275 1972 The Reedsburg Bank The Production SE4SW4 Sec. 29; NE4Nw4 Sec. 32 all TllN, R5E. KASTEN Mortgage 165 Mar. 20 3:40 PM Dean G. 1972 Mar. Feeder Cattle all crops to be grown on S of SW4. Sec. 33, NW4 of SW4. Sec. 33. 49104 Filed KALDENBERG LaVina Credit Association Barabob Fin.St. 23 2:30 PM HermanL. Saswa Sec. 7, Tl3N, R2E. Pt: NWaswa Sec. 7 Pt: SE 380370 1972 KAHLER armers State Bank, Hillsboro Commodity Credit Corp. Mortgage Helen M. Mar. Madison Silo 20x65 49295 1972 FILED Sauk County ASCS Office. SW4 NW4 Sec. 8 LaValle Township T13N R3E. 8:45 AM Frederick Marion E. Fin.Stmt. Apr. KALEPP Madelyn Wilfred 380516 1972 W. Deed 4:20 PM Pt: NE NE Sec. 3, TllN, R6E; Pt: NE NE Sec. 3, TllN, R6E. KANEY Ronald G. Federman, etal Apr.

	—FAULTLESS RECORD INDEX	NAME BI REFEREN	CE TO RETTABLE IN	FRONT OF THIS SECTION.							H. C. MILLER CO., MILWAUKEE - Y-88757
	G	RANTOR		CDANTEE	1. NO. OF INSTRUMENT	DATE	OF R	ECEPTION	4	1. BOOK	DESCRIPTION OF LANDS
	SURNAME	GIVEN NAMES A TO K	GIVEN NAMES L TO Z	GRANTEE	2. KIND OF INSTRUMENT	MONTH	DAY	HOUR	PART OF DAY	2. PAGE	DESCRIPTION OF LANDS
					203222	070			-	0/7	
	KALDENBERG	Herman	LaVina	Bank of Spring Green		1972 Mav	17	10:30	АМ	_267 _258	Pt: NEW NEW Sec. 13, T8N R3E.
A manager comment of the second comment of t					3811,22	May 1972		l i	- 1	368	
Property of the section of section of	KANNENBERG	Alice A.		Dorothy M. Peterson General Telephone	W. Deed 3811,99	May 1972	23	8:30	AM	628 368	Pt: Lots 4, 5, 6, Blk. 11 Village Spring Green.
	KALEPP	Karen A.	Ronald R.	Company of Wisconsin	Easement	May	26	8:30	AM	672	Pt: NW SW4 Sec. 23, Tl2N, R3E, Town Ironton.
					381604	1972			Ī	369	
	KALDENBERG	Anthony G.	Rita	Harold C. Braithwaite, etw	H Mencea.	May	31	2:20	PM		Land in Sec. 2, TllN R5E - see record.
	KALDENBERG	Anthony G.	Rita	The Reedsburg Bank	381607 Mortgage_	1972 May	31	2:20	РМ	267	Lot 12 & Was Lot 11 Blk 4 Bloom's Add Vil of N. Freedom
					381606_	1972		220		369	The second secon
The state of the s	KALDENBERG	George E Jr.	Marveline M.	Anthony G. Kaldenberg, etu			31	2:20	PM		Lot 12 & W Lot 11, Blk 4 Bloom's Add Vil. N. Freedom
	KASISKA		Roger E.	Bank of Prairie du Sac	382713 Mortgage	1972 July	18	12:10	РМ		Lot 6 & 7, Block 4, W.T.Kelsey's Addition to Vil. of Prairie du Sac.
		·		State of Wisconsin, Dept.	382714	1972			1	268_	Lot 6 & Lot 7. Block 4, W. T. Kelseys Addition
A 174 difference of the Company colors applicate, promptingly, 178 for deciding in the Section 2 of Section 2	KASISKA	***************************************	Roger E.	of Veterans Affairs	Mortgage	July 1972	_18	12:10	_PM		to Vil. of Prairie du Sac. fraction in NE cor NE NE Sec. 3, TllN R6E
		Joyce Frederick F.		William F. Karg. etux			18	-3:05	PM		Fin not
				William F. Karg, etux TheFirst National Bank &	382732	1972	1 1		- 1	268	fraction_of_land_in_NE_cor_Sec.3,_TllN_R6E
	KARG		William F. Pamela I.	Trust Company of Baraboo State of Wisconsin, Depart		July 1972	18	3:05	PM	590 268	<u> </u>
	KARG		William F.	ment of Veterans Affairs	Mortgage		18	3:05	РМ	593	fraction of land in NE cor Sec. 3, Till R6E
,	KALDENBERG	Herman L.	LaVina	The Reedsburg Bank	382905 Mortgage	1972 July	27	11:10	.	268_	fraction of land in NE cor Sec. 3, T11N R6E SELSE4 Sec. 29, E3NE4 Sec. 32; WaNN4 Sec. 33, T9N,
the ofference was read that a separately process, but has been presented as a global process and process and the second s		Eunice I.	TICL A TIIC	Inc.	382932	1972	- !	. ++•4		37 <u>.</u> 0	R3E. NW4SW4 Sec. 28; SW4W4 Sec. 28 T9N R3E, etc.
THE IN	KAUFFMAN	Harvey M.		The Reedsburg Outdoor Club.	W.Deed	July	31	8:30	AM	138	SE SE SE Sec. 30, T13N RHE w/except.
	KAHLER	Helen M.		Farmers State Bank, Hillsboro	383059	1972	,	8.30	,	269	St SW4 Sec.7, T13N R2E, etc. NW4 Sec.18, T13N R2E
THE CASE I SECTION TO SECTION AND THE SECTION OF TH					Mortgage	Aug	4	8:30 A		141 370	Pt: NE' Sw Sec. 18, T13N R2E, etc. Lots 1,2,3 & E 18 ft Lot 4 Blk 40 Vil. Lake Delton
	ALBLI	Elisabeth	Peter	Victor W. Comstock, etux	W.Deed	Aug.	11	2:00	PM	350	Pt:NWaSE4 Sec.21, T13N R6E
	MIDIT	מי ברבי	 Data==	Winton W Compton		1972	,,	0.00	, l	370_	Vil Delton now Lake Delto
The court seem to the a second control of the second of	KALBLI	Elisabeth Christiné L.	reter	Victor W. Comstock, etux	383342	Aug. 1972		2:00	rm	352 26 <b>9</b>	t: vacated alley S of Lots 1,2,3 & PtLot 4 Blk 40
	KALSCHEUR	Donald H.		The Baraboo National Bank	Mortgage	Aug.	16.	11:05	AM	. 331	Lot 1 Ritzenthaler's Add City of Barabee
,		Christine L. Donald H.		State of Wisconsin, Department of Veterans Affairs	383343	1972	-		-	269	Lot 1 Ritzenthaler's Add City of Baraboe
B - C - A - A - C - A - A - C - A - A - A	VITOCITATE	Doug Id 11.		Security Savings and	Mortgage	1972	1.0	11:05	AM	333 269	Lots 1 and 2 Block 1, J. M. Cliffor's Subdivision
MANUFACTURE OF A SECTION FOR THE SECTION OF THE STREET	KAISER	Kay R.	Nancy K.	Loan Association	Mortgage		31	8:30	AM	.683	Village of Prairie du Sac, w/except/
	VAMEDED Fototo	Howard W.		Emma M. Kamerer, etal	383779- Will-Fin-Jd	1972	ا ہا	10:25	A M		Undivided int in SWA NEW Sec. 32, T13N R7E Tn of Fairfield & int in Pt: NEWSFA, etc. 32-13-7.
	KAMERER, Estate	noward W.		Emma M. Namerer, etal	383840—	mtsep 1972	->-	10:25	AMI	371	Petition for intestate administration by Edwin Zeich
and the second s	KARSTETTER, Estate	Frank P.		Leta C.M. Zeich, etal	Petition	Sept	7	8:30	AM	13	See record.
	KARSTETTER, Estate	Frank P.		Leta C.M. Zeich, etal	383842 Affidavit	1972 Sent	7	8:30	AM	371	Affidavit of Mailing of Deborah Harnish See record.
The second section of the second section of the second section					383844				- 1	371	Domiciliary Letters appointing Edwin Zeich personal
The second secon		Frank P.		Edwin Zeich	DemoLetters		7	8:30	AM		representative.
•	KARSTETTER, Estate,	By Per. Repres	sentative	Frederick Bochar, etux	384469 W.Deed	1972 Oct.	3	B:30. A	м	_371 _415	NE' NE' Sec. 30, T13N R3E.
,	·			Production Credit	53222	1972		] ]	- 1	-FILED	Livestock and machinery, 62 acres of corn, Sec. 15
	KATZMAN	Elizabeth ·	Robert L.	Association of Baraboo	Fin.St. 384792	1972		2:20	PM	371	TION, R6E, Feed Purchases
and the second s	KAMINSKI	Frank J.		Chester P, Kon, etal	W.Deed	Oct.	16	1:30	PM	620	Pt: NE SE'sSec.9, T13N R6E City of Wis. Dells.
	KARCH	Towns T. T.			384805	1972				371	Pt: Swaswa Sec. 3; SEaswa Sec. 4; NWawa & Swanwa
		James W.		Mollie A. Egerer, Estate Branigar Lake Properties	Affidavit 384877	0ct.	16	4:00	PM	271	Sec. 10 Tlln, R5E. NEANWANWAWA & SEAWA Sec. 26-11- Lot 293 Matterhorn Add Branigar's Dutch Hollow etc.
	KAMIN	Erna M.	Vernon L.	of Wisconsin, Inc.	Mortgage	Oct.	18	9:50	AM	149	Lake Sub.
S.	KARCH	James W.		Mollie A. Egerer Estate	385058 Affidavit	1972	26	2:50	PM	372 63	Pt: SW4 SW4 Sec.3; SE4 SE4 Sec.4; NW4 NW4 & SW4 NW4 Sec.10 all TllN R5E, etc.
the second second		ounce we	Patricia A.	Sparta Federal Savings	385465	1972	1 1	1 1	l lì	271	Lake Sub.
	KABB, Etal		Michael J.	and Loan Association . Branigar Lake Properties	Mortgage	Nov.		9:40	AM	372	Lot 378 Sioux Trails Add. Branigar's Dutch Hollow/ Lot 293 Matterhorn Add Branigar's Dutch Hollow
Subject to make the control of the community of the commu	KAMIN	Erna M.		of Wisconsin, Inc.	W.Deed	Dec.		10:05	AM	657	Lake Sub.
	KAMINSKI	Frank J.	-	Bank of Wisconsin Dells	386063	1972				272	Lot 3 & Sz vacated Adams St. N. said Lot 3 Blk 37
, a control communication of control of the control		* A SAIR U		Sair of ataconath agits	Mortgage 386160	Dec.	12	8:30.	AM	420 272	Vil.Lake Delton formerly Delton (formerly Norris)etc. State 2, and all Lot 3, Block 10, Original Plat,
in the contract of the contrac	KALDENBERG	Herman L.	LaVina	Bank of pring Green	Mortgage	Dec.	18	8:00	AM	.502	Village of Spring Green.
	KARSTEDONO B-11-	Fnonle		Tota C M Zoi-h	386216	1972		0.00	A 1.6	373	Pt: NEW Sec. 10-T12N RLE also described as Assess
a gas paned in the property of the contract of the performance of the	KARSTETTER, Estate	Frank		Leta C.M.Zeich Branigar Lake Properties	Final Jdgmt 386411	Dec.		8:30	ΗM	70 272	Lot 76 Assessor's Plat City Reedsburg(Land Cont.int.  Lot 301 in Matterhorn Addition of Branigar's
	KAMIN	Erna M.	Vernon L.	of Wisconsin, Inc.	Mortgage	Jan.	2	10:1	5 A		Dutch Hollow Lake Sub.
	KARSTETTER	g	30 4	etux	386569_	1973		,,,,,,		,373	Pt. Lot 1, Block 9, Titus' &dd. City of Reedsburg.
the second of th	· · · · · · · · · · · · · · · · · · ·	Gordon N.	Mariel M. Loretta A.	Lawrence F. Bezzone, Sr./	W. Deed 386709	Jan. 1973		10:50	AM	31.8 - 373	The state of the s
Section of the sectio	KAMINSKI	Frank S.,	Sr. Thomas L.		W. Deed	Jan.		4:15	PM	433	Lot 3, Block 38, Village of Lake Delton.
	KASTEN	Fred	Leona	G. A. Greenwood Forest Products, Inc.	386761 Easement	1973 Jan.	22	9:00	AM	373 470	Pt: NE SW Sec. 15, Tlln, R7E Pt: SW SE Sec. 15-11-7
P West Made		ا ۵۵۰ ما		The Federal Land	386946	1973	1 1	]		_273_	Pt: N-SW4, SW4NW4 Sec. 2. Pt: NE4SE4 Sec. 3. Pt: NS
* 1 - 1 - 1 - 1 - 1 - 1 - 1 - 1 - 1 - 1	KARSTETTER	Edna	Lloyd P.	Bank of Saint Paul	Mortgage	Feb.	1	3:55	PM	276	W3/4SE4NW4 all Sec. 2, all Tl2N, R3E
	KAMLAH, Ptff.	Dora A.	_	Lyle E. Kamlah, Dfdt.	386986 Jdgmt.	197 Feb.		8:30	ΔМ	373 643	Lot 23 in Mockingbird Addition to Lake Redsone, Sub.
			Thomas F., Mar		387212	1973				-51	the start of the property of the control of the con
	KALEPP	Frederick	Marion	Upton H. Richards, Trust	e W. Deed	Feb.		4:20	PM	71.2	Pt: NW-SN-Pt:NE-SW-Sec. 8: Pt: SE-NW-Sec. 8-13-8
	KALEPP	David L.	Rose	Frederick C. Kalepp, etux	Q.C. Dee d	1973 Feb.	21	8:30	AM	374 171	Pt: Swaswa 5-13-3; Pt: Nwasea 0; Pt: Seaswa etc. Sec. 8; Pt: Nwaswa Sec. 8, Pt: Neaswa Sec. 8-13-3, et
The second secon		ŕ	<u> </u>	,	387287	1973				374-	
A	KARLL	В. Н.		Anthony .C. Canepa, etux .	LandContr.	Feb.	23	3:50	PM	201	Pt: Lots 3 & 4 Blk. 5, Village of Baraboo, du Sac.
	KAHL	Judith James R.		Bank of Prairie du Sac	387494 Mortgage	1973 Mar		2:15	PM	273 651	Government Lot 2, Sec. 25, TlON, R6E, Town Prairie/
	,				387881	1973				374	Pt. NWANWA. Sec. 5; pt. NEANEA; SEANEA. Sec. 6. pt.
-	KARSTETTER	Gordon N.	Mariel M.	Thomas D. Nevins	W. Deed 387891	Mar. 1973	0اد	8:55	AM	616 274	all TllN, R3E.
· · · · · · · · · · · · · · · · · · ·	KALLIN	Alexandra	Stanley M.	Farmers & Merchants Bank	Mortgage	Mar.	30	9:35	M.	220	Waswaswa, Sec. 21, Tl2N, R5E.
· · · · · · · · · · · · · · · · · · ·	WAT DENDEDO	П	·	Production Credit Association of Baraboo	388106 Cons.Mtg.	1973	1	1:10	i <b>II</b>	274	SE SWA Sec. 33 9N, 3E; WaSWA; SE AWAWA Sec. 33,9N, BE; Eanel Sec. 32 9N, 3E; SWAWA WaSWA Sec. 28, 9N,
No. 1	KALDENBERG	Herman	LaVina	PRINCE OF TRANSPORTED IN THE PRINCE OF THE P	-01m e110ge		===			4+4	BE; SE SEZ Sec. 29, 9N, 3E
	i				‼ <u></u>	!!	!	! <u>.</u>			11

# GENERAL INDEX-GRANTOR

DOCATE NAME BY REFERENCE TO KEYTABLE IN FRONT OF THIS SECTION.

Ī	FAULTLESS RECORD INDEX	RANTOR				DATE OF RI	ECEPTION		H. C. MILLER CO., MILWAUREE T-88787	
		GIVEN NAMES	GIVEN NAMES	GRANTEE	1. NO. OF INSTRUMENT 2. KIND OF INSTRUMENT	MONTH DAY	HOUR PAI	I. BOOK	DESCRIPTION OF LANDS	
	SURNAME	А ТО К	GIVEN NAMES L TO Z				non of	PAY		Ĺ.
				Production Credit Associat				FILED	Livestock Machinery all crops to be grown on Saswa Sec. 33	
-	KALDENBERG	Herman	LaVina	of Baraboo First Federal Savings and	Fin. St. 388132	Apr.   12   1973	1:10	PM 274	NW\$SW\zero 33 Ro-9n R3E.	
	KAUL Mr.	John	Mr. Peter A.	Loan Association of Madiso	n Mortgag		10:15		Pt: SE4SE4 Sec. 1, T8N, R3E	
		Florence K.		•	57193	∥1973		FILED	One Madison silo 20x65, SW NW Sec. 8, LaValle Township Tl3N, R3E.	
-	KANE, Etal	G. Mitchell	•	Commodity Credit Corp.	Fin.St.	Apr. 17	1:25 PM	1    ·	LaValle Township Tl3N, R3E.	
	KAUL, Etal.		Peter	Mr. Peter A. Kaul, etal	388236 Q.D. Deed	Apr. 18	10:45 A	375 M 69	Pt: SE 45 4 Sec. 1, T8N, R3E	
	·	Joyce			388371	1973		375		
	KAUFMAN	Dale	•	Budde L. Fitch, etux	W. Deed 388457	Apr. 26 1973	10:50 A		Pt: Swa SEa Sec. 34, T9N, R5E, Town of Troy.	
	KAHLER	Bertha		Robert A. Schumacher, etu	x W. Deed	May 1	8:30 A1	M 215	Lot 7, Blk. 1, Apker's Add. Vil. LaValle.	
	KAMINSKI, Etal	• •	Loretta	The Reedsburg Bank	388462 Mortgage	1973 May 1	9:15 A1	M 681	District Co. CO. WICH Der Doller	
	MANIMONI DUAL	•	Thomas .	The Redusbulg Pank	388706	1973		275	Pt: NW SE Sec. 20, T13N, R6E, Town Delton, etc.	
	KAUL, Etal		Peter	Donald Goplin, etal	_ Mortgage	il I	2:00 P	M 119	Pt:SE4 SE4 Sec.1, T8N,R3E.	
	KAHLER	Bertha	Robert K.	The Baraboo National Bank	388768. Mortgage	1973 May 15	10:15	164 AM 164	Lot 5, Block 6, Moore & Drown's Add. City Baraboo.	
	KAST	To comb T	Chimles F	Richard Smith, etux	W. Dee d	H 1		375	<u> </u>	
$\vdash$	NASI	Joseph J.	Surrey E.	RICHARU SIRION, GUAX	389711	1973	AA UE:O	376	Pt: NW <sub>3</sub> NW <sup>1</sup> <sub>4</sub> Sec. 23, TllN, R3E  Lots 1 and 2 Block 1, J.M. Clifford's Sub. Village	-
	KA ISER	Kay R.	Nancy K.	Joseph A. Runde, etux			10:20			
	KAMLA	•	Mary M. Loretta M	The Baraboo National Ban		1973 July 11	8:15 A	276 M 317	Lot 5, Block 22, City of Baraboo, form. Adams.	
<u> </u>		and it is a second to the seco	Tor e o car la		389971	1973	1	376		Fig. 1 of Asset Mills and Co. Major
	KANNENBERG	_ Arlene	Robert M.	Martin E. Krohn, etux	W. Deed	July 13	8:45	M 520	Lot 9, Block 5, Original Plat City Reedsburg.	
	どABATRICとて	Tanana 10	Vana E	Joanne Kaminski, etal	390446 Q. C. Deed	1973		377	Pt: Lots 6 & 7; Lots 8, 9, 10, 11,12, Pt: Lat 13	
	KAMINSKI	Joseph F.	Leora M.	oomie vaninski e ear	390530	1973		B77		
	KAPITAN		Stephen J.	Dr. Norman E. Wagner	Q.C. Deed	Aug. 10	10:15 A		$SW_{11}^{1}$ Sec. 8, T9N, R6E.	<del></del>
	KAHL	Judith James R.		Lanner C Paallea chur	390592	1973 Aug. 14	8.30	377	Pt. Gov. Lot 2 Sec. 25 TION PAR To Proints du Sec.	•
	KANLI	_ James N.	i	Larry C. Roelke, etux	390696	1973	0:30 km	277	Pt: Assessor's Lot 16, Assessor's Plat Vil. LaValle.	· •-'
	KALEPP	Frederick	C. Marion E.	State Bank of Wonewoo	Mortgage	Aug. 17	3:20 P	144	Lot 17 Assessor's Plat Vil. LaValle Pt: SW Sec. 2-13-3.	
	KAHL	Judith James R.	<b>.</b> '	T James R. Kahl, Tetux R	Decl. cov.3.	Aug 20	11:30 4	M 346	Pt: Gov. Lot 2, Sec. 25, TlON, R6E, Tn. Prairie du Sac. Pt: Assessor's Lot 16, Assessor's Plat Vil. LaValle. Lot 17 Assessor's Plat Vil. LaValle Pt: SW Lavalle Sec. 22-13-3.  Declaration of Covenants on Plat knownas The Windings of Lake Wisconsin Sub. See Record.  Lots 27 & 28 plat of "The Windings" in Gov. Lot 2.	
1		Judith				Aug. 20 1973		377	Lots 27 & 28 plat of "The Windings" in Gov. Lot 2	• * *
	KAHL	James R. Judith	:	Myrna A. Engh, etvir	W. Deed 391527	Sept. 5	9:30 A	M 609 378	Sec. 25, TlON, R6E, Town Prairie du Sac.  Lot 26 in the Windings in Gov. Lot 2, Sec. 25,	
	KAHL .	James R.		Larry C. Roelke, etux	LandContr.	Sept.   25	8:30 A	м 150	Inlon. R6E. In. Prairie du Sac.	
	KATES, Estate	Harmar S.		June L. Kates	391696 Cert.Term.	1973 Oct. 2	1:45 P	378 M 264	Lots 6 & 7 Blk 3, Lot 1, Blk. 1, Lots 1, 2, 3, Blk. 4 Lots 7 & 8 Blk. 4 all Lieder's Add. Vil. North Freedom, etc.	
	·	i ilaimai b.	Leora M.	General Telephone	391704	1973		378	Town Prairie du Sac.	
	KAPITAN	Judith	Stephen J.	Company of Wisconsin	Easement		8:30	AM 274 378	Pt: SE <sup>1</sup> / <sub>4</sub> NW <sup>1</sup> / <sub>4</sub> , SW <sup>1</sup> / <sub>4</sub> NW <sup>1</sup> / <sub>4</sub> & NW <sup>1</sup> / <sub>4</sub> SW <sup>1</sup> / <sub>4</sub> Sec. 17, T9N, R6E  Town Prairie du Sac.	o a game o
	KAHL	James R,		Jerome N. Ernst, etux	392030 W. Deed	1973 Oct. 23	8:30 A	M 515	Lot 24 Windings in Gov. Lot 2, Sec. 25, \$10N, R6E/	
	• •			General Telephone Company		1973		378		
	KALDENBERG	Herman	LaVina	of Wisconsin	Easement 392294	0ct. 24 1973	0:30 AN		$W_{\overline{2}}^{1}W_{\overline{2}}^{1}NW_{\overline{4}}^{1}$ Sec. 33, T9N, R3E, Tn. Spring Green.	
<u>}</u>	KAMINSKI	Frank J.		Panorama Inn Corporation	W. Deed	Nov. 1	3:30	378 PM 698	Pt: NELSEL Sec. 9, Tl3N, R6E.	
ا مين	TEANTIN THE S	G. Mitchell		The Federal Land Bank of	392329 Mortgage	1973 Nov. 5	8:10 A	278 M 610	$E_{\overline{2}}^{1}$ Fr'l $NW_{\overline{4}}^{1}$ ; Pt: $NE_{\overline{4}}^{1}$ ; Pt: $E_{\overline{2}}^{1}NE_{\overline{4}}^{1}$ Sec. 7; Pt: $NW_{\overline{4}}^{1}$ ; $N_{\overline{4}}^{1}$ SE $_{\overline{4}}^{1}$ Sec. 8 T13N, R3E, etc.	
ž	KANE, Etal	Florence K.		Saint Paul	392384	1973		378	"12DWHW/except. 10. IMHDDH Dec. O 115M, 115D, 272"	
N.	KAMINSKI	Frank J.		McFarlane Building Service	W. Deed	Nov. 6	10:15 A	M 750	Land in Village of Lake Delton - See Record.	. 📻
	KANE	G. Mitchell	_	G. Mitchell Kane, etal.	392519Affidavit	1973 Nov. 13	2:10 PI	379 M 87	Swaswa, 5-13-3, sub.toHwy.; pt. NwasEa, Sec. 8; SEASwa w/excep.; Nwaswa w/excep.; NEASwa w/excep. etc.	
1	*				392541	197B		379	and the second s	•
	KANOUSE	Carolyn E.		Marian E. Kanouse	L.Contract 392786	Nov. 14   1973	TT:00 1	AM 101 279	Lots 11 & 12 Blk. 3, Vil Spring Green w/except.	
	KAMRATH, etal	T 3 • • •	Lloyd	The Baraboo National Bank	Mortgage_	Nov. 30	3:25 PM	1 178	Pt. SwaSwa. Sec. 20, T12N, R7E.  Lot 4 Kahl's Add. to The Winding located in Gov. Lot 2	
	KAHL	Judith James R.		Robert G. Cooper, etux	393261 W. Deed	1974 Jan. 4	8:30 A	380 M 52	Lot 4 Kahl's Add. to The Winding located in Gov. Lot 2  Sec. 25, TlON, R6E, Tn. Prairie du Sac.	
	, , , , , , , , , , , , , , , , , , , ,	Judith			393269	1974		380	Lot 2, Kahl; s Add. to The Windings in Gov. Lot 2	
	KAHL	James R.		Douglas R. Volker, etux	W. Deed	Jan.   4	10:00	AM 53	Sec. 25, TlON, R6E, Tn. Prairie du Sac.	
	KAHL	Judith James R.	-	Jon J. Gruber, etux	393372 W. Deed	1974 Jan. 11	1:20 P	380 M 131	Lot 5 Kahl's Add. to The Windings Gov. Lot 2 Sec. 25, TlON, R6E, Tn. Prairie du Sac	
· 				Faith Evangelical	394257	1974	ļ	381	Volume 11 Corp. page 179. Vol. 373 Deeds page 250.	
 	KAMPEN	George C.		Lutheran Church, Reedsburg	Affidavit	Mar. 21 1974	8:30 A	11 -	Certified Survey 141.	
	KARSTETTER	Judy A. Joseph E.		Dennis Karstetter, etux	394302 W. Deed		8:30 A	381 M 99	Pt: SEuNW Sec.29, T13N, R3E, Tn. of LaValle, etc.	
		Florence K			394335	197#		381	NET Frac. NWT SEC. 7, Pt: NWTNET Sec. 7 & Pt: NWTNT	
	KANE, Etal	G. Mitchell Judith		Dairyland Power Cooperativ	e Esmt. 394575	Mar. 26	o:30 Al	M 146 381	Sec. 8, Tl3N,R3E, etc. Lot 32 in "The Windings" in Gov. Lot 2, Sec. 25,	
	KAHL	James R.	<u></u>	Gary L. Schlender, etux	W. Deed	Apr.   8	2:00 P	M 335	TION, R6E, Town Prairie du Sac.	
	KALEPP		Mary Ann Thomas F.	United States of America Farmers Home Administration	65204 fin.St.	1974 Apr. 16	1:18	PMFILED	crops, livestock, farm products, etc. $NE_{\overline{4}}^{1}$ , $E_{\overline{2}}^{1}NW_{\overline{4}}^{1}$ Sec. 7 & Frac. Pt: $SE_{\overline{4}}^{1}SE_{\overline{4}}^{1}$ Sec. 7, T13N, R3E (Mike Kane)	
	;	•	. IIIOMAS F	TOTAL NOME VOMITHIES OF SOTOR	394747	1974	, , ,	281		*
	KARSTETTER	Dennis	Susann	State Bank of Cazenovia	Mortgage	Apr. 17	8:30 A		Pt: $SE_{4}^{1}NW_{4}^{1}$ Sec. 29, Tl3N, R3E, Town LaValle, etc.	•
	KAMRATH	Adeline Glen		Bank of Prairie du Sac	394759 Mortgage	1974 Apr. 17	10:15	281 AM 82	$S_{2}^{1}SE_{4}^{1}$ ; Sec. 12, T9N, R5E; $SW_{4}^{1}NE_{4}^{1}$ & $S_{2}^{1}SE_{4}^{1}NE_{4}^{1}$ ; Sec. 6-9-6	
7		Judy	,	The Rederal Land Bank of	394793	1974		281		
$\  \cdot \ $	KARSTETTER	Joseph	Shirley	Saint Paul, St. Paul, Minn.	Reamort.Agmt 394838	Apr. 18	2:15 PM	1 116 281	Volume 212 of Mortgages on Page 125.   Pt: SE <sup>+</sup> <sub>4</sub> Sec. 2, TlIN, R5E, being Pt: SW <sup>1</sup> <sub>4</sub> SE <sup>1</sup> <sub>4</sub> Sec. 2	
), II	KALDENBERG		Victor	The Reedsburg Bank	Mortgage	Apr. 22	9:55 A	M 151	Village of North Freedom.	
	KAMRATH		Leta	General Telephone Company of Wisconsin	394859 Esmt.	1974 Apr. 23	8:30 AM	381 4 571	Pt: $NE_{\overline{u}}^{1}NW_{\overline{u}}^{1}$ Sec. 10, T9N, R5E, Town Troy.	*
	•			/	394900	1974		281	Volume 150 of Mortgages on page 107.	yr 245 - 25 mil Mil
	KAMRATH		Leta	Glen Kamrath	Satn.	Apr. 25 1974	8:30 A	M 214 381	Volume 366, page 575.	
	KASSNER	Floyd E.	. Stella M	Richard R. Gilbert eta		Apr. 29	8:27 A	м 630	Lot 41 Lazy Acres Sub. Tn. Merrimac .	
		Judy		-	395091	1974		382		
	KARSTETTER	Joseph Adeline		Leslie A. Pauley, etux.	W. Deed 395096	May 3   1974	8:30 A	382	Pt: $SE_{\mu}^{1}NE_{\mu}^{1}Sec.$ 29, T13N, R3E	
	KAMRATH	Glen		Albert J. Fuchs, etux	Q.C.Deed	May 3	11:00 A	M 21	Pt: $SE_{+}^{1}SE_{+}^{1}$ Sec. 12-9-5; & Pt: $SW_{+}^{1}SE_{+}^{1}$ Sec. 12-9-5	
34		1	<u> </u>							

LOCATE NAME BY REFERENCE TO KEYTABLE IN FRONT OF THIS SECTION.	P	LOCATE	NAME	вү	REFERENCE	то	KEYTABLE I	IN	FRONT	OF THIS	SECTION.
--	---	--------	------	----	-----------	----	------------	----	-------	---------	----------

FAULTLESS RECORD INDEX									<u> 20-11</u> )
	RANTOR	Т.	GRANTEE	1. NO. OF INSTRUMENT	DATE	OF RECE		1. BOOK	DESCRIPTION OF LANDS
SURNAME	GIVEN NAMES A TO K	GIVEN NAMES L TO Z	GRANTEL	2. KIND OF INSTRUMENT	MONTH	DAY HO	UR PART OF DAY	2. PAGE	BESCHI NON OF EARLS
	Judith			395296	1974			382	Lot 4, in the "Windings" located in Gov. Lot 2,
KAHL	James R.		Marshall B.Klock, etux	W. Deed 395330	May 1974	13 10	MA DO:	190 382	Sec.25, TlON, R6E, Tn. of Prairie du Sac.
KAMT.A		Mary M.	Loretta M. Kamla	Q.C.Deed	4) .	4, 11:	55 AM	219	Lot 5, Blk 22 City Baraboo, form. Adams
KALDENBERG	Herman L.	LaVina	Daniel E. Berns, etal	395396 Land Contra	ct May		30 AM	276	$SE_{+}^{1}SE_{+}^{1}$ Sec. 29; $E_{-}^{1}NE_{+}^{1}$ Sec. 32; and $W_{-}^{1}NW_{+}^{1}$ Sec. 33; T9N, R3E. $NW_{+}^{1}SW_{+}^{1}$ &SW $_{+}^{1}NW_{+}^{1}$ Sec. 28, T9N, R3E
KARNAFEL	Genevieve M. Edward F.	e description and analysis and analysis and analysis and	Raymond W. Koch, etux	395614 W. Deed 395649	1974 May,	30_ 8:	MA OE	382 451 382	Lake Delton.  Lot 34 First Add. to Hiawatha at the Dells Vil./
KADLEC	Amy R.	Otto F.	General Telephone Company of Wisconsin	Esmt			30 AM	382 479	Pt: $SW_{\overline{\mu}}^{\frac{1}{4}}NW_{\overline{\mu}}^{\frac{1}{4}}$ Sec. 4, Tlon, R7E; Pt: $NW_{\overline{\mu}}^{\frac{1}{4}}NW_{\overline{\mu}}^{\frac{1}{4}}$ Sec. 4, Tlon, R7E; Pt: $SW_{\overline{\mu}}^{\frac{1}{4}}SW_{\overline{\mu}}^{\frac{1}{4}}$ Sec. 33-11-7 Tn. Merrimac
	Diane L.			395733 Cons.R.E. Sec. Agmt.	May 1971	f		202	Pt: Lot 8 Blk 29 Orig. Plat Vil. Sauk City& Pt:Lot9
KAMPS	Frederick Diane L.	7 7 7 8 7 8 1 2 100 Maria Contact Cont	Farmers & Citizens Bank	395744	Jur 1974		MA 0E:	282	Blk 29 Orig. Plat, etc. Pt: Lot 8 Blk 29 Orig. Plat Vil. Sauk City & Pt:Lot
KAMPS	Frederick_K Judith	Advisors discontinuously nomes a sun susceptible ( ) = 1 sun = similare ( ) .	Farmers & Citizens Bank	Mortgage 395801	June 1974	4 10	):00 AM	60 382	9 Blk 29 Orig. Plat, etc. Lot 26 in the Windings in Gov. Lot 2, Sec. 25,
KAHT	James R.	Throught-annichmentaria rathe, but the site sprangerate is, I hatterate sample and	Frederick K. Komps, etux	W.Deeda	Jun	6_1_10	): 5¢ ¥W	685	TION, R6E, Tn. Prairie du Sac
KAHL	Judith James R.		Daniel R. Heffron, etux	395908 W.Deed	1974 June	112 3	200 PM	383	du Sac Lot 29, Windings, Gov't. lot 2, 25-10-6, Town Prairie
KANNENBERG	Alice		Bank of Spring Green .	396124 Mortgage	1974		30 AM	. 282	Pt: Lots 4,5,6,7, Blk 27 Vil. Spring Green
78. 4 h	Judith			396 <b>2</b> 91	1974			383	Lots 3 Kahl's Add. to the Windings in Government
KAHL	James R. Diane L.		James E. Koenig, etux	W. Deed 396319 Cons.R.E. Sec. Agmt.	1974	2 9:	45 AM	282	Lot 2 Sec. 25, TlON, R6E, Tn. Prairie du Sac Pt: Lot 8 Blk 29 Orig. Plat Vil. Sauk City & Pt: Lot
KAMPS	Frederick F	•	Farmers & Citizens Bank	Sec. Agmt.	July	_3 8	:30-AM	511	9 Blk 29 Orig.Plat, etc.
KASTEL	John A .		Richard J. Schwarten, etux	396405 W.Deed	1974 July		MA 00:		Pt. Swanwa, Sec. 24-12-6. Volume 269 of Mtg. on page 315-16. Pt: NW4SE4
KALBLI	Elisabeth	Peter	Victor W. Comstock, etux	Rel.Mtg.	1974 July	11 8:	30 AM	589 589	Sec. 21, T13N, R6E, etc.
KANZENBACH, Etal, Pt	ffs.Ila		Charles Barton, Dfdt.	396911 Lis.Pens.	1974 Aug.		57 AM		Pt: $SE_{\mu}^{1}SW_{\mu}^{1}$ Sec. 28; Pt: $SW_{\mu}^{1}SW_{\mu}^{1}$ Sec. 28; Pt: $NW_{\mu}^{1}SW_{\mu}^{1}$ Sec. 28; Pt: $NW_{\mu}^{1}SW_{\mu}^{1}$ Sec. 33, T13N, R6E
KAPITAN		Leora M. Stephen J		396929	1974			383	Lot 20,21,22, Oriole Add. to Lake Redstone, Tn. LaVa
				397088	1974			384	
KARG	Elaine E. Judith	Roger F.	Roger F. Karg, etux	W. Deed 397167	Aug. 1974	14   1	35 PM	384	SW <sup>1</sup> <sub>4</sub> Sec. 23, T12N, R5E Lot 25 of the recorded plat of "The Windings" in
KAHL	Judy R.		Fredrick G. Mooers, etal	W.Deed. 397176	Aug. 1974	19_ 1:;	35 PM	132 283	Gov. Lot 2 Sec. 25, TlON, R6E, Tn. Prairie du Sac Pt: SE <sup>1</sup> <sub>4</sub> NE <sup>1</sup> <sub>4</sub> Sec. 18, Tl3N, R6E, being Pt: Lot 1
KAY	Dennis M.		Baraboo Federal Savings and Loan Association	397170 Mortgage 397247		20 8	30 AM		Cert. Surv. 108.
KABB, Etal			Vernon Electric Cooperativ	e Esmt.	Aug	23 9:	45 AM	190	Pt: NW <sup>1</sup> Sec. 13, T13N, R2E Tn. Woodland Lot 378 Sioux Trails Sub. Dutch Hollow Lake
KAPITAN		Leora M. Stephen J.	Fred Dittmer, Jr., et	397403	1974		:15 AM	384	Tn. LaValle Lots 20,21,22 Oriole Add. to Lake Redstone/
	Florence K.			397470	1974			384	An undivided one-half interest in: Pt:SW $\frac{1}{11}$ SW $\frac{1}{11}$
KANE	G. Mitchell	•	Richard Bland Lee V, etux	W. Deed 397525	Sept.	<b> </b>  +	15 PM	384	Sec.5,T13N,R3E;Pt:NW <sup>1</sup> <sub>4</sub> SE <sup>1</sup> <sub>4</sub> Sec.8,T13N,R3E,etc.
KASTEN, Estate	Frank W.	, Jr	Vera M. Kasten	Ord.Sum.Set 397715	Sept 1974		1:1b .Ai	400 384	Not.1 Blk 1 Moore and Drown's Add. City Baraboo
KALDENBERG	Herman L. Deborah S.		The Reedsburg Bank Baraboo Federal Savings	Assign/L.C. 397735	Sept. 1974	20 8:	30 AW	551 284	Assigns Volume 382 of Deeds on page 276 Lot 2 Lehman's Subdivision, City Baraboo.
KARR	Craig L.		and Loan Association	Mortgage	Sept	20 3:	35 PM	168	Pt: NELNWL Sec. 36, Tl2N, R6E, City Baraboo
KARTACK, Estate	Irwin C.		Elizabeth B. Kartack	397923 Cert.Descen		2 1:	50 PM	384	Undivided 1/15 int. in: E Lot 10 all of Lot 11
KASISKA	Betty	Roger E.	Bank of Prairie du Sac	397933 Cons.R.E. Sec.Agmt.	1974			284	Lots 6 & 7 Blk 4 W.T.Kelsey's Add. Vil.Prairie du Sa
	Judith	. voget ri•		397985	0ct. 1971	3 8:	30 AM	385	Lot 15 in The Windings located in Gov. Lot 2
KAHL	James R.	and the second s	Roger L. Howard, etux Western Federal Savings	398089	0ct.		MA DO:	284	Sec. 25, TlON, R6E, Tn. Prairie du Sac Lot 2, Block 14, Vil. of West
KACZMARK	, was so the section described by the section of th	Thomas A.	and Loan Association	Mortgage 398090	0ct.	L4  10	:15 AM	378 284	Baraboo, formerly Lyons. Lot 2, Block 14, Lyon's Sub., Vil. of
KACZMARK		Thomas A. Loretta	Vivian P. Howard, etal.	Mortgage	Oct.		:15 AM	379	West Baraboo.
KAMINSKI	e ancommunity homographicals as as an on a nation. As planted by 3 2 20	Thomas L.	Bank of Wisconsin Dells	H	1974 Nov.		30 AM	B	Pt: NW SE Sec. 20, T13N, R6E, Tn. Delton.
KAMMER	John	Velda L.	James A. Kammer, etux	1398609 L.Contract	1974 Nov.		.:22 AM	385	Pt: $NE_{ij}^{I}SE_{ij}^{I}$ ; Pt: $NE_{ij}^{L}SE_{ij}^{L}$ , Sec.12,TllN,R7E.
All as an extraordinates and extraordinates of extraordinates designed and extraordinates are extraordinates and extraordinates are extraordinates and extraordinates are extraordinates and extraordinates are extraordinates and extraordinates are extraordinates are extraordinates and extraordinates are extraordinates	June M.		The Federal Land Bank	398639	1974 Nov.		:21 PM	285	SELSWL Sec.29, NELWL Sec.32,
_KASTEN	Dean_G Judith		of Saint Paul	Mortgage 398721	1974	1 1		285	all Tlin, R5E.
KAMLA	David	Shirley C.	The Baraboo National Ba	k_Mortgage 398773	Nov. 1974	22  3:	20   PM	123 385	Pt: Frac. Lot 3 Sec. 31, T13N, R7E, Tn. Fairfield
KATER		William A.	Edward A. Zibolski,etux	W. Deed	Nov.		50 PM	668_	Lot 38 Cardinal Add. to Lake Redstone Sub., etc.
KASSNER	John A. John E.		John EKassner, etal	399086 Dec. Cov.	1974 Dec.	20 1:3	35 PM	386 166 386	Declaration of Conditions, Covenants, Restrictions and Esmt. for Summer Oak Coves, Tn. Merrimac-SeeRec
KASSNER, Etal	John A. John E.		Sauk County	399087 W. Deed	1974		35 PM	386	Pt: G.L. 5 Sec. 17, TlON, R7E, Tn. Merrimac
KASSNER	John A. John E.		John E. Kassner, etal	399170	1974			386	Declaration of Conditions, Dovenants, Restrictions, & Easements for Summer Oak Coves, Town Merrimac, Se
AND STREET, AND STREET, COMMISSION OF STREET	John A.		American National Bank	Dec. Cov. 399279	Dec. 1975		:30 AM	285	Lots 25, 26, 27, 36 all Summer Oak Coves Re
KASSNER	John E.		of Green Bay	Mortgage 399306	Jan 1975		30 AM	285	in the Town of Merrimac  Lot 7 and 8, E2 Block 66 vacated Dodge Street
KAMINSKI	Delphine John A.		Bank of Wisconsin Dells	Mortgage 399313	Jan. 1975		:30 AM		N2 Bem Street Vil. of Delton Pt: Gov. Lot 6 Sec. 17, TlON, R7E, Tn. Merrimac
KASSNER	John E.		Richard J. Waters, etux	W. Deed	Jan.	10 12	:30 PM	350	(Lot 35 Plat of Summer Oak Coves), etc.
KASSNER	John A. John E.		Ned E. Phipps, etux	399314 W. Deed	1975 Jan.	10 12	:30 PM	386 352	Pt: Gov. Lot 6 Sec. 17, TlON, R7E, Tn. Merrimac (Lot 34 Plat of Summer Oak Coves), etc.
KALDENBERG	Herman L.	LaVina	Daniel E. Berns, etal	399352 W. Deed	197 Jan.	5	30 AM	∥ 386	$SE_{+}^{1}SE_{+}^{1}$ Sec. 29; $E_{2}^{1}NE_{+}^{1}$ Sec. 32; $W_{2}^{1}NW_{+}^{1}$ Sec. 33, T9N, R3E.NW <sub>1</sub> .SW <sub>1</sub> . & SW <sub>1</sub> .NW <sub>1</sub> . Sec. 28-9-3
	John A.  John E.		Anchor Savings	399556	1975			285	
KASSNER	AMMAN AND A A A A A A A A A A A A A A A A A		and Loan Association Richland Center Federal	Mortgage 399656	Jan. 1975			286	Lot 15 Summer Oak Coves, Tn. Merrimac
KAISER	Joseph F.Jr	• Susan	Savings_and_Loan_Associati		Feb.	5 8:	30_ _AM.	37 386 661	Pt: $SW_{4}^{1}NE_{4}^{1}$ Sec. 7, T8N, R3E.
KASSNER	John E.		Division of Highways Production Credit Assoc.	Access Cov.	1975 Feb. 1975		30 AM	661	Pt: Gov. Lot 5 Sec. 17, TlON, R7E SWINEL: NWISEL: NEISWI Sec. 7 TION ROE SWISWI
KAHLER	Helen M	Lyle W.	of Sparta	Mortgage	Feb.		:30 AM	N .	$SW_{4}^{1}NE_{4}^{1}$ ; $NW_{4}^{1}SE_{4}^{1}$ ; $NE_{4}^{1}SW_{4}^{1}$ Sec. 7, T13N, R2E. $SW_{4}^{1}SW_{4}^{1}$ Sec. 6, $F$ 13N, R2E. $SS_{2}^{1}SW_{4}^{1}$ Sec. 7, T13N, R2E, etc.
	• • • • • • • • • • • • • • • • • • • •	<u> </u>			-			<del></del>	



(20-F) DOCATE NAME BY REFERENCE TO KEYTABLE IN FRONT OF THIS SECTION.

FAULTLESS RECORD INDEX

FAULTLESS RECORD INDEX	RANTOR				DATE	OF F	ECEPTIO	N	1 BOOK	
SURNAME	GIVEN NAMES A TO K	GIVEN NAMES L TO Z	GRANTEE	1. NO. OF INSTRUMENT 2. KIND OF INSTRUMENT	MONTH	DAY	HOUR	T	1. BOOK 2. PAGE	DESCRIPTION OF LANDS
KARG, Est. by Per.	Rep. Emma_		Abe Ramsey, etal	399797 Satn. 399798	1975 Feb.	18	4:20	ATTITUDE STATE .		Volume 163 of Mortgages on pge 321
KARG, Est. by Per.Re	p. Emma_	- Analytical Right Code Code (All Code House) - Clarifold Management (All Code Code Code Code Code Code Code Code	Elaine Ramsey	Per.Rep.Dee	Feb.	18	4:20	PM	387 6 387	Lot 1 Blk 1 Peck's Add. City Baraboo, form. Adams.
_KALDENBERG	Gladys A.	- MILANDEN ANAMINISMA STATE OF THE STATE OF	Victor H. Kaldenberg	399892 W. Deed	Feb.	25	2 <b>:2</b> 5	PM	, 72	Lot 5 Blk 5 Vil. North Freedom
KALEPP	Karen	Ronald	The Production Credit Association of Baraboo	399893 Mortgage	1975 Feb.	25	2:45	_ PM	286 227	Pt: W2SW4 Sec. 23, T12N, R3E
KAUL, Estate		Peter	Lenice Kaul	399941 Fin. Jagmt.	1975 Feb.	28	8:30	AM	387 114	Pt: $SE_{\mu}^{1}SE_{\mu}^{1}$ Sec. 1, T8N, R3E
KALDENBERG		Shirley Victor H.	The Reedsburg Bank	399984 Mortgage	1975 Mar.		8:30	1 1	286	Lot 5 Blk 5 Vil. North Freedom
	- «им понтосчилния пирантення подписы пирагы «подписы» подписы «подписы» подписы «подписы» подписы «подписы» п	The control of the second seco	United States of America	400218	1975		11:50	-	286	$W_{\overline{2}}^{1}SW_{\overline{4}}^{1}$ Sec. 23, Tl2N, R3E w/except., etc.
KALEPP KADLEC	Karen A.	Ronald R. Otto	State of Wisconsin	400618 Deed	1975 Apr.		12:15	ł l	387 615	
Per. Rep.		A II ORIGONISMINA JOQUARINI DOL DE DIA MARINIMINA DI GARANI		400657	1975				387	Pt: $NW_{\overline{\mu}}^{1}NW_{\overline{\mu}}^{1}$ , $SW_{\overline{\mu}}^{1}NW_{\overline{\mu}}^{1}$ Sec. 4, TlON, R7E; &SW $_{\overline{\mu}}^{1}SW_{\overline{\mu}}^{1}$ Sec. 33-1
KAMRATH, Estate by.	. refrancións see see se emissiones messentes en consenso se	Leta .	Harold K.Kolmorgen, etux	W. Deed 400739	1975		8:30		645 <b>387</b>	Pt: $NE_{\frac{1}{4}}^{1}NW_{\frac{1}{4}}^{1}$ Sec. 10, T9N, R5E, Tn. Troy
KAMERER	Emma M.		Lowell L. Kamerer, etux	W.Deed	Apr.				700_	Pt. NW\(\frac{1}{2}\) Sec. 32-13-7.
KALDENBERG	George E, Jr	. Marveline	The Reedsburg Bank	400754 Mortgage			10:00	AM	**	Lot 10 & E2 Lot 11 Blk 4 Vil. North Freedom.
KAMRATH	Iola G.		United States of America Farmers Home Administration	Fin. St.	1975 Apr.	25_	10:15	_AM	FILED	Farm & equip. on $E_{\overline{2}}^{1}NW_{\overline{1}}^{1}NE$ , $W_{\overline{2}}^{1}NENE$ Sec. 11, $W_{\overline{2}}^{1}SESE$ $E_{\overline{2}}^{1}SWSE$ , $NWSE$ Sec. 2, $SWSE$ , $N_{\overline{2}}^{2}SE\&SWNE$ Sec. 1, $T9N$ , $T5E$
KAMINSKI		Sarah J. Stanley	Robert D. Logan, Sr., et	400869 ux W. Deed	1975 May	.1	1:30	PM.		Lots 29,30,31,32 Blk6 Unit #1 Dells Manor
	Togonhino	1 a too as as controls 2 and as a control a	Dick D. Katuin	400944 Ord.Sum.Set	1975		11:1		388	$SW_{\frac{1}{4}}^{\frac{1}{4}}NE_{\frac{1}{4}}^{\frac{1}{4}}$ & $SE_{\frac{1}{4}}^{\frac{1}{4}}NW_{\frac{1}{4}}^{\frac{1}{4}}$ Sec. 31, T13N, R4E.Pt: $W_{\frac{1}{2}}^{\frac{1}{2}}SE_{\frac{1}{4}}^{\frac{1}{4}}$ Sec. 31, 13-
KATUIN, Estate	Josephine	Susan	Baraboo Federal Savings	401115	197	5			287	
KAMERER		Lowell L. Ursula R.	and Loan Association	Mortgage 401172	197	5	11:3		388	AND AND AND AND AND AND AND AND AND AND
KARWACKI	- MI ADMINISTRAÇÃO AMERICA MARTINISTRAÇÃO MARTINISTRA MARTINISTRA MARTINISTRA	Walter_S.	Robert D. Mattson, etux	Land Contr 401317	May 1975	21			262 388	Pt: NW <sup>1</sup> / <sub>4</sub> NW <sup>1</sup> / <sub>4</sub> Sec. 22, T13N, R6E Undivided one-half interest in:
KAMMERER	Ali	Richard M.	Clyde J. Zunker,	W. Deed	June	2	8:30	MA	375	$E_{2}^{1}NW_{4}^{1}NE_{4}^{1}$ Sec. 11; $NE_{4}^{1}NE_{4}^{1}$ Sec. 11 & $NW_{4}^{1}NW_{4}^{1}$ Sec. 12-11-
KARAAGACLI	Joan M.	. поличная выполняющим это почаления интернетивностичности	Thomas J. Meronek, etux	401523 W.Deed	1975 June	12	10,:00	AM	388 522 388	Lot_32_Mourning_Dove_Add. Lake_Redstone_Subetc.
KALDENBERG	Herman	LaVina	William A. Scharfenberg, e	401626 ux W. Deed	June		8:30	AM	601	Pt: NE <sup>1</sup> / <sub>4</sub> NE <sup>1</sup> / <sub>4</sub> Sec. 13, T8N, R3E
KAMENICK	Carol L. Duaine T.		Bank of Prairie du Sac	401654 Mortgage	1975 June	19	10:4	о ам	288 17	Lot 7 Blk 3 White Pine Sub.
KATER		Shirley C. William A.	Dale C. Gayther, etal	401726 W. Deed	1975 June		9:06		388 653	Lot 26 Kingfisher Add. to Lake Redstone Sub., etc.
KANEY				401901	1975				389	
Authorities and the second sec	, MACONDA, PORTON AND ANALOGUE, CONTRACTOR MACANISM AND ANALOGUE ANALOGUE ANALOGUE ANALOGUE ANALOGUE ANALOGUE ANALOGUE ANALOGUE ANALOGUE ANALOGUE ANALOGUE ANALOGUE ANALOGUE ANALOGUE ANALO	LaVerne F.	Lonna M. Kaney	W.Deed 401902	July 1975		-		22 389	Pt. Lot 1, Mott's 2nd Add. Vill. (Now_City) Reedsburg
KANEY	AN-MAN-PERSONAL PROPERTY AND AND AND AND AND AND AND AND AND AND	Lonna M.	LaVerne F. Kaney	W.Deed 402088	July 1975		8 : 30		<b>23</b> 288	Lots 5 & 6, Copper Springs Sub., Sec. 7-12-5.
KAFKA	Ellen A.	Patrick S.	Farmers & Merchants Bank	Mortgage 402086	July 1975	ւ7	10:15	AM	345 389	Pt: Lot 6 Blk 6 Titus' Add. City Reedsburg Volume 186 page 31. Pt: Lot 6 Blk 6
CAPP	Helen		Helen Kapp, 이 나	Affidavit		_17	10:1	5 AM	282 389	Titus' Add. City Reedsburg
CAPP	Helen	and and common as price as a superior as superior and an account of the common and common as a common	Patrick S. Kafka, etux	W. Deed	July		.0:15	AM	283	Pt: Lot 6 Blk 6 Titus' Add. City Reedsburg
KANEY .	ламический при в при в при при при при при при при при при при	Lonna M.	The Reedsburg Bank	402124 Mortgage	1975 July		8:30	AM	288 366 288	Pt: Lot 1 Mott's Second Add. Vil. now City Reedsburg
KALDENBERG	AND THE PRODUCTION AND A PARTY OF THE PRODUCTION OF THE PARTY OF THE P	Shirley Victor	The Reedsburg Bank	402130 C.R.E.Sec.Ag			8:3	O AM	372	Lot 5 Blk 5 Vil. North Freedom
KAECHELE	Adolph C.	Meredith 1	Bernard_JMcNichols,_	402374 tux W.Deed	1975 Aug.	4	10:45	AM	389 494	Lot 20 Kingfisher Add. to Lake Redstone Sub.
KANOUSE	Carolyn E.		Marian E. Kanouse	402429 W. Deed	1975 Aug.	6	9:00		389 552	Lot 12 & Pt: Lot 11 Blk 3 Vil. Spring Green
KAUFMANN	Hildi B.	Peter J.	Richland Center Federal	402689	1975		8:30		289	$S_{2}^{1}SE_{4}^{1}SW_{4}^{1}$ Sec. 17; $E_{2}^{1}NW_{4}^{1}$ Sec. 20; Pt: $NW_{4}^{1}NW_{4}^{1}$ Sec. 20 w/except.; Pt: $NW_{4}^{1}NW_{4}^{1}$ Sec. 20; Pt: $SW_{4}^{1}NW_{4}^{1}$ Sec. 20-9-4
garinamentariamentariamentaria aparellaria su arramantariamenta restruttura dimentariamente.	Make too production with the product and some considerable transfer of	4	Savings and Loan Associati	402690	1975				389	
KAUFMANN	Hildi B.	Peter J.	Richard Di Salvo, etal	W.Deed 75419	Aug. 1975		8:30		. 722 F ILED	Pt: NW <sup>1</sup> Sec. 20, T9N, R4E
KAMESCH, Etal	Charles C.	Laurie K.	Bank of Spring Green	Fin. St. 402869	Aug. 1975	28	8:30	AM	390	Alllaundromat machy-equip-furniture-fixtures, etc.  Parcel B of Certified Survey Map in Vol. 2 of
KASSNER .	John A. John E.		Harry B. Brown, etux	L.Contract	Sept.	_2	1:15	PM	121	Cert.Surveys on Page 206, Town of Merrimac.
ALEPP		Mary Thomas	R. Bland Lee .	75478 Fin. St.	A THE REAL PROPERTY OF THE PART	<u>.</u> 3	10:45	AM	FILED	Corn 1/2 int. Donald Towers land Sec. 6, T13N, R3E
CARLL	в. н.	-	Evan Doering, etux	403010 Satn.	1975 Sep.	9	12:15	PM	289 274	Volume 238 of Mortgages on page 429.
	Adeline len	A	Bank of Prairie du Sac	403064 Mortgage	1975		8:45		289	S <sup>1</sup> <sub>2</sub> SE <sup>1</sup> <sub>4</sub> , 12-9-5; SW <sup>1</sup> <sub>4</sub> NE <sup>1</sup> <sub>4</sub> ; S <sup>1</sup> <sub>2</sub> SE <sup>1</sup> <sub>4</sub> NE <sup>1</sup> <sub>4</sub> , 6-9-6.
Annantanian ( anno de angestapopo propins propins anno 1 manta attributor sur un est un anticul en un de l'ann I	ANY ANYTH PRODUCTION OF THE PR			403197	Sep. 1975				390	•
KARSTEN, Estate	E. H.	an or an annual constraint of manualships on manualships and manualships and manualships and an annual shi	Meta V. Karsten	Fin.Jdgmt. 403289	1975		8:30		390	Volume 341 of Deeds on page 270.
KAPP	Helen	ON SUMMERSHOOD IN SECURI MANAGEMENT AND SAFE HAS SEEN AND SAFE AND THE OPERAGE.	Patrick S. Kafka, etux	W. Deed	Sept.					Pt: Lot 6 Blk 6 Titus' Add. City Reedsburg
KACZMARK	John W. John A.	Louise	Lester L. Kropp, etux Johnson	·	197 Sept. 1975	<u>30</u>	3:45	PM	518 390	Pt: $E_{2}^{\frac{1}{2}}$ NE $_{4}^{\frac{1}{4}}$ Sec. 7, Tl2N, R7E.
Kassner	John E.		Contracting and Build		Oct.	17	9:40	AM	390 725	Lots 40 & 41 Summer Oak Coves Sub. Tn. Merrimac
KAMMER .	John	Velda L.	James A. Kammer, etux	403779 W. Deed	1975 Oct	. 21	11:4	АМ	391 . 17	Pt: $NE_{4}^{1}SE_{4}^{1}$ S. Pt: $NE_{4}^{1}SE_{4}^{1}$ Sec. 12, T11N, R7E
CAMINSKI		Loretta A. Thomas L.	Joan Kaminski	403867 ₩.C.Deed	1975 Oct.	24	1:25	PM	391	Pt: Lot 13 Blk. 69 Norris Add. to Vil. Lake Delton.
KAINDL	Flora L. John E.		The Reedsburg Bank	403966 Mortgage	1975 0ct.	l	10:30		290	Lot 4 Owl Add. to Lake Redstone Sub., etc.
	C	, y as angung as senger and as about the time commonwealth international construction.		404074	1975		·		290	
KANOUSE	. Ecarolyn E.	See were recommended in the commence of the contract of the co	Harland D. Kanouse, etux	404685	Nov. 1975	.	3:25		391	Volume 174 of Mortgages on page 313-A
KATUIN	Dick D. John A.		Richard, Garland, etux	Land Contr 404712	. Dec.	11	8:30	MA	391	$SW_{\frac{1}{4}}^{\frac{1}{4}}$ & $SE_{\frac{1}{4}}^{\frac{1}{4}}NW_{\frac{1}{4}}^{\frac{1}{4}}$ Sec. 31, T13N, R4E
KASSNER	John E.		Harry B. Brown, etux	W. Deed	Dec.	11	2:55	PM	634	Parcel B Cert. Surv. Map Vol. 2 Cert. Surv. Page 206

c	RANTOR			1. NO 05	DATE	OF P	ECEPTIC	N		
SURNAME	GIVEN NAMES A TO K	GIVEN NAMES L TO Z	· GRANTEE	1. NO. OF INSTRUMENT 2. KIND OF INSTRUMENT		DAY	HOUR	PART OF DAY	1. BOOK 2. PAGE	DESCRIPTION OF LANDS
	A IU K	L 10 Z	Romana Balana	100-	7.05			- AT	^	
KAVANAUGH	The street of th	Rose Mary	Baraboo Federal Savings and Loan Association	404951 _Mortgage: _404991	1975 Dec. 1975	21	10:30	AM	291 436	Lot 1, Cert. Survey #298, Vol. 2 C.S. page 298.
KALDENBERG		Shirley Victor H.	The Reedsburg Bank	404991 Mortgage	1975		12:3		291	Lot 5 Blk 5 Village of North Freedom
	e velus nel nelimbliogitustriamicopene ene Mattalliciamicalismicalismitatismicalismitatismicalismica	***	The state of the s	405117 Land Contr	1976 Jan.				392	10-
KALDENBERG, Etal	Herman Diane M.	LaVina	Marvin L. Vanover, etux Western Federal Savings	Land Contr 405244	Jan. 1976		11:30	MA	- my	
KAUFMAN	Dennis D.	radio blanche del contro del cont	and Loan Association	Mortgage	Jan.	13	10:00	MA	291 663	Lot 21 Carriage Hill Sub. City Reedsburg
KALEPP	Karen A.	Ronald R.	James F. Gavin, etal	405464 W. Deed	1976 Jan.	26	3:14	PM		$E_{2}^{1}NW_{4}^{1}$ & $E_{2}^{1}SW_{4}^{1}$ Sec. 34, T12N, R3E
	Karen A.	Ronald R.	United States of America Farmers Home Administration	405468	1976 Jan		######################################	is a second seco	700	Pt: $SW_{\frac{1}{4}}^{\frac{1}{4}}$ Sec. 23; $S_{\frac{1}{2}}^{\frac{1}{2}}NW_{\frac{1}{4}}^{\frac{1}{4}}$ ; $NW_{\frac{1}{4}}^{\frac{1}{4}}NW_{\frac{1}{4}}^{\frac{1}{4}}$ ; $S_{\frac{1}{2}}^{\frac{1}{2}}NE_{\frac{1}{4}}^{\frac{1}{4}}NW_{\frac{1}{4}}^{\frac{1}{4}}$ Sec. 23, Tl2N, R3E
KALEPP	John A.	VOIISTO X.		405455	Jan. 1976	~CO	36.44	FM	100	
KASSNER	John E. John A.	повителяннями выменяннями выший англичи англичи	Ed Johnson, etal	and Contr. 405456	Jan.	26	10:30	MA	238	Lots 38,39,42 Summer Oak Coves, Sub. Tn. Merrims
Kassner	John E.	* * A CONTRACTOR CONTR	Ed Johnson, etal	and Contr.		26	10:30	MA		Lots 24 & 25 Summer Oak Coves Sub. Tn. Merrimac
KAMINSKI	Frank J.		Bank of Wisconsin Dells	405780 Mortgage	1976 Feb.		8:30	MA		Lots 7 thru 16 inc. Blk 54 Vil. Lake Delton
		C+ 7		405872	1976	7			100	$NE_{\mu}^{1}SW_{\mu}^{1}SW_{\mu}^{1}$ , Pt: $NW_{\mu}^{1}SW_{\mu}^{1}SW_{\mu}^{1}$ , Pt: $NE_{\mu}^{1}SW_{\mu}^{1}$ Sec. 15-12-5
KALLIN	Alexandra John A.	. Stanley	Harold Roloff, etal	Q.C.Deed 405975	197	6	8:30			
KASSNER	John E.	-manufacturing and and and an arrange of the arrang	Charles K. DeFreece, etux	W. Deed	Mar.		9:20	MA		Pt: Gov. Lot 6 Sec. 17, TlON, R7E, Tn. Merrimadescribed as Lot 36 Plat of Summer Oak Coves, etc.
KASISCHKE	Helen J.	William C.	Kenneth Radtke, etux	406262 Satn	1976 Mar.	19	8:30	MA	101 456	Volume 245 of Mortgages Page 112
KALKA	Frances A. George F.	10 amount E M.I. (SPECIAN	George M. Kalka, etux	406297 W. Deed	1976 Mar.				101 512	Pt: S\frac{1}{2}SW\frac{1}{4} Sec. 3\frac{1}{4}, T13N, R6E
THE CO. CHARACTER PROPERTY AND ANALYSIS CONTINUES ON AL. CO., 1 TORS, IS AT ANALYSIS CO.	Gaynold E.		Baraboo Federal Savings	406380	1976				101	
CANEY	Delbert K.		and Loan Association Production Credit Associat	Mortgage on 406406			3:25	PM	101	Lot 16 Blk 3 Stanley's Sub., City Baraboo $S_2^1 N E_4^1 S E_4^1$ Sec. 27; & $S_2^1 N W_4^1 S W_4^1$ ; & $S W_4^1 S W_4^1$ ; & Pt: 1
KAUFMAN	Clifford B.		of Baraboo	Mortgage	Mar.	31	2:15	PM	674	SWI Sec. 26, TON, R5E, etc.
Kasten	June Dean		The Production Credit Association of Bara	406793	1976		2:10	) PN	102	The state of the s
	Kathleen M.	· A BAL AI ANNA JAI NA NA RAY WAI HARMANINAN Y NAN MANAGAMAN	Mutual Savings and	407297	197	6 1		1	103	, 10 / 1 minoral minor
KALKA	George M.	ме меженический межени	Loan Association of Wiscon	407325	1976		8:30		103	Pt; $SW_{\overline{+}}^{1}SW_{\overline{+}}^{1}$ Sec. 34, T13N, R6E $NW_{\overline{+}}^{1}SW_{\overline{+}}^{1}$ Sec. 28; $SW_{\overline{+}}^{1}NW_{\overline{+}}^{1}$ Sec. 28; $W_{\overline{2}}^{1}SW_{\overline{+}}^{1}$ Sec. 33;
KALDENBERG	Herman L.	SHIPMENT TO THE TAX TO THE SHIPMENT AND ADDRESS OF THE SHI	The Reedsburg Bank	R.E.Sec.Ag	t.May	13	8:30			$SE_{+}^{1}SW_{+}^{1}Sec.$ 33, T9N, R3E
KALDENBERG		Shirley Victor	The Reedsburg Bank	407504 Mortgage	1976 May	21	8:30	AM	доз 353	Pt: SW <sup>1</sup> / <sub>4</sub> SE <sup>1</sup> / <sub>4</sub> Sec. 2, TllN, R5E, Vil. North Freedom
andersonandersonary i man or a mount on a Administrative of Aller Mi medicinalistative	June M.	MINISTERNATION OF SETTING PARTIES AND MINISTERS AND MINIST		407737	1976 June		3:40	TOM	103	$E_{u}^{1}SW_{u}^{1}$ Sec. 29; $NE_{u}^{1}NW_{u}^{1}$ Sec. 32, TllN, R5E
KASTEN	Dean G. June M.		James F. Gavin, etal The Federal Land Bank of	W. Deed 407735	1976				103	
KASTEN	Dean G.	which has separatorium stradismus annatum annatum and annatum and annatum anna	Saint Paul	Mortgage 407899	June 1976		3:15	PM	721 103	$NE_{\frac{1}{4}}^{1}NW_{\frac{1}{4}}^{1}$ & Pt: $NW_{\frac{1}{4}}^{1}NW_{\frac{1}{4}}^{1}$ Sec. 11, Tlln, R7E
KATZNER	Gerald J.	Peggy J.	The Baraboo National Bank	Mortgage	June	. 9.	10:4		944	Pt: $NW_{4}^{1}NW_{4}^{1}$ Sec. 2, Tl2N, R7E
KAMMETER	Dorothy M.		Dorothy M. Kammeier, eta	407905 Q.C.Deed	1976   June	10	8:30	MA	104 5	Lot 6 Hickory Hills Sub. Tn. Merrimac
THE THE COURT OF THE CO. AND THE CO. ASS.	June	ATTACHMENTAL OFFICE THE PROPERTY OF THE PROPER	Production Credit	1.05051.	7.000		-		104	Pt: NE NE Sec. 11; Pt: NW NW Sec. 11, TllN, R7E,
KASTEN	Dean	, she si sumu mua , si si , si si , si si si si sinsistini a	Association of Baraboo		1976 June 1976					
CAFKA	Ellen A.	Patrick S. Loretta A.	Donald J. Eastman, et		June 197	18				Pt: Lot 6 Blk 6 Titus' Add. City Reedsburg
KAMINSKI	w managemental that a management on come of the	Thomas L.	Leslie H. Bremer, etal	Land Contr	July	2	8:30	AM	735	Pt: NWLSEL Sec. 20, Tl3N, R6E, Tn. Delton
KAMMER	Tomo a A		Jackie Lewis Kammer	408492 W. Deed	1976 July	6	11:25	Δ	104 811	
•	James A.		First Federal Savings and	408509	1976				104	201 / J
KAUL	<b>John</b>	Lenice V.	Loan Association of Madiso	n Mortgage 408902	1976				105	
KALEPP	David L.	Rose M.	The Reedsburg Bank	Mortgage	July	26	10:00	AM.	433	Cert. Surv. 380 Pt: SW4SW4 Sec. 31, Tl2N, R4E.
KAUFMAN	Joyce Dale	-	Budde L.Fitch, etux	408933 W. Deed		27	8:30	AM.	105 507	Pt: SW4SE4 Sec. 34, T9N, R5E, Tn. Troy
KAUFMAN	Diane M. Dennis D.		Western Federal Savings and Loan Associati	408947 on Mortgag			10:00	AM	105 535	Lot 21 Carriage Hill Sub. City Reedsburg
erromanian managan palau tahunga mang sa 2000 meng sa manag sa manag sa ta C , sa sa sa pamanan	. In monotonic distribution of the second control of the second co	Shirley A.	3	409161	1976	5			105	Land in Sec. 7, TllN, R6E - See Record.
KALDENBERG	A STREET OF STREET STRE	Victor	The Reedsburg Bank	Mortgage 409313	Aug. 1976	ָל ו	3:10	PM	106	Pt: SE <sup>1</sup> Sec. 2-11-5 Vil. North Freedom
KAUFMANN	Hildi B.	Peter J.	Richard DiSalvo, etal	W.Deed	Aug.	12_	10:35	AM	88	Pt.NW\u00e4NW\u00e4 Pt.SW\u00e2nw\u00e2 Pt.SE\u00e4NW\u00e4 Sec. 20-9-4.
KAUFMANN	Hildi B.	Peter J.	State Bank of Mt. Horeb	409314 Mortgage	1976 Aug.	12	10:35	AM	106 90	$S_{\overline{c}}^{1}SE_{+}^{1}SW_{+}^{1}$ , Sec. 17; $E_{\overline{c}}^{1}NW_{+}^{1}$ , Sec. 20; Pt. $NW_{+}^{1}NW_{+}^{1}$ , Sec. 20; pt. $SW_{+}^{1}NW_{+}^{1}$ , Sec. 20, e
a dispensionality ed in appendix information d'uniformatique de des des propriées des des des de la communication de la commun	THE RESERVED LIMITATION CAME IN 18 TO 19 THE PARTY OF THE	* 400 tilts 400 100 100 100 100 100 100 100 100 100	Richland Center Federal	409 <b>5</b> 34	1976				106	
KAISER	Joseph Frank John A.	, Jr. Susan	Savings and Loan Association	n Mortgage 409620	1976		8:30	AM	106	
KASSNER	John E.	Shirley A.	Bennett C. Sande, etux	W. Deed 409695	Aug 1976		8:3	BP AM		Pt: Gov. Lot 6 Sec. 17, TlON, R7E Tn. Merrimac
KALDENBERG	те чениро т голошими мет с голошим т эполого мак и полочина	Victor	Wayne E. Vertein, etux	W. Deed	Aug.	30	2:10	PM	657	Pt: SW SE Sec. 2, TllN, R5E, Vil. North Freedom
.KAHL	Judith A. James R.		Durlin Construction, Inc.	410017 W. Deed	197	76	10:30		107	Lots 1, 2, 3, of the Windings in Gov. Lot 2 Sec. 25, TlON, R6E, Tn. Prairiedu Sac
and the second delivation of the second seco	Judith A	) for modellistics or 4 for 100 ton temperatures abdum managements and state that the		410021	1976	\$	,		107	Lots 18, 19 of the Windings in Gov. Lot 2
KAHL	James R.	· companies and the state of th	John J. Koch, etux	W. Deed 410147	Sep. 197		10:3	MA O	161 107	Sec. 25, TlON, R6E, Tn. Prairie du Sac
KAMLA		Loretta M	The Baraboo National Ban	C.R.E.Sec.	Agt.Se	p.22	3:20	PM	331	Lot 5 Blk 22 City Baraboo form. Adams
KAHL	Judith A. James R.		Aloysius P. Miller, etu		1976 Sep	. 2	]11:	LO A	107 м 369	Lot 21 Windings in Gov. Lot 2 Sec. 25, TlON R6E, Tn. Prairie du Sac
	. 1			410574	19	76			107	The second secon
KAMRATH	Judy	Lloyd ·	Betty Parr(Gebhard) Saint Pau	Q.C.Deed 410571	197	6			107	71.
KARSTETTER	Joseph John A.		Saint Pau The Federal Land Bank of/	Mortgage 410816	197 0ct 197		3 _ 2:	15 F	м 941 108	
Kassner	John E.	THE REST OF THE TEST OF THE STATE OF THE STA	Roger L. Heidenreich, eta	Land Contr	Oct.	26	4:07	PM		Pt: Gov. Lot 6 Sec. 17, TlON, R7E, Tn. Merrima
KARSTETTER, Pltf.	Delie M		Joseph E. Karstetter, Dfd	410830 Jdgmt.	1976 Oct.	27	10:07	ΔM	108 334	Judgment, See Record.
	Delia M.	·	- W2.	411161	197	р			108	
KACZMARK		Thomas A.	Ronald L. Lestikow	Mortgage 411238	Nov. 1976	μо	12:05	) . PM	854 <b>1</b> 09	Lot 2 Blk 14 Lyons Sub. Vil. West Baraboo
KALDENBERG	George E.,Jr	Monrolino	The Reedsburg Bank	Mortgage	H	1	8:30			Lot 10 & E2 Lot 11 Blk 4 Vil. North Freedom



FAULTLESS RECORD INDEX	RANTOR				DATE	OF R	ECEPTION	4		
SURNAME	GIVEN NAMES A TO K	GIVEN NAMES L TO Z	GRANTEE	1. NO. OF INSTRUMENT 2. KIND OF INSTRUMENT	MONTH	DAY		PART OF DAY	1. BOOK 2. PAGE	DESCRIPTION OF LANDS
KAMINSKI	J.F.		Sauk County	11	1970 Nov.	19	10:00	AM	109 179	Land in Vil. Lake Delton -see record
KAUL	John	Lenice V.	Dean W. Smith, etux	411538 W. Deed	1976 Dec.	1	10:00	AM	109 476	Pt: SE <sup>1</sup> <sub>4</sub> SE <sup>1</sup> <sub>4</sub> Sec. 1, T8N, R3E
ARSTETTER	Bruce A.	Marcia M.	Western Federal Savings and Loan Association	411831 Mortgage	19 Dec.	15	2:10	PM		Pt: Lot 5 Blk 13 Mott's First Add. City Reedsburg
KALDENBERG		Shirley Victor	The Reedsburg Bank .	411961 Mortgage		22	8:30	AM	110 148	Lot 5 Blk 5 Vil. North Freedom
KAUFMAN	Clifford H		Farmers & Citizens Bank.	412121 Mortgage	1976 Dec.	30	8:35	AM	110 344	Pt: $SW_{\overline{u}}^{1}NW_{\overline{u}}^{1}$ Sec. 3, T8N, R5E
KAUFMAN , Etal	Clifford B.		Farmers & Citizens Bank	412261 Sub. Agt.	197 Jan.	7	11:05		110	SHELSEL Sec. 27; & SHNWLSWL; & SWLSWL Sec. 26; Pt: NELSWL Sec. 26, T9N, R5E, etc. Reel 110 Image 6
•	Judith A. James R.			412266 W. Deed	1977			-	110	Lots 16, 17, 23, 30, 31, The Windings in Gov. Lot
KAHL	Judith A.		Paul K. Moye	412267	1977	<b>[</b>	11:25		110	2 Sec. 25, TlON, R6E, Tn. Prairie du Sac Lot 14 of the Windings in Gov. Lot 2 Sec. 25, TlON, R6E, Tn. Prairie du Sac
KAHL.	James R. Judith A.		Patrick J. Taggart	W. Deed 412268	Jan. 197	7	1:25		110	Lots 9 thru 13, 34 thru38 of the Windings in Gov.
KAHL .	James R.	THE PROPERTY OF SECURIORISMS IN THE PRODUCTION AND PROCEEDINGS OF THE PROPERTY	Durlin Construction, Inc.	412539	Jan. _197	7	11:2	1	110	Lot 2 Sec. 25, TlON, R6E, Tn. Prairie du Sac
ALSCHEUR, Etal	Donald W. Judith A.		The Baraboo National Ban	Mortgage. 412671	Jan.	21		PM	938 111	Pt: N2SE4 Sec. 9, T12N, R6E  Lot 8 Kahl's Add. to the Windings in Gov. Lot 2
TAHL	James_R.	The state and the separate states and the states an	Thomas Tarnutzer	W. Deed 412758	1977 Jan. 1977		8:30	ΑM	202 111	Sec. 25, TlON, R6E, Tn. Prairie du Sac S½SW¼ Sec. 7, Tl3N, R2E; Pt: NW¼SW¼ Sec. 7 &
KAHLER	Helen M.		Lyle W. Kahler .	W. Deed	Feb.	3	3:50	PM	324	Pt: $SE_{4}^{\perp}NW_{4}^{\perp}$ Sec. 7 & Pt: $SW_{4}^{\perp}NW_{4}^{\perp}$ Sec. 7, etc.
KAHL		. Raymond F.	Edith B. Kahl .	412923 Q.C.Deed	197 Feb.			AM		Lots 15 and Pt:Lot 16 Blk 1 William T. Kelsey's Add. Vil. Prairie du Sac, etc.
KAHL	Edith B.		Raymond F. Kahl .	412924 Q.C.Deed			8:30	AM	_	Lot 15 and Pt: Lot 16 Blk 1 William T. Kelsey's Add. Vil. Prairie du Sac, etc.
KALB, Etal	Jeannie Kay	Peter W.	The Federal Land Bank of Saint Paul	413013 Mortgage	1977 Feb.	18	3:07	PM	111 653	$S_{2}^{1}NE_{u}^{1}SW_{u}^{1};SE_{u}^{1}SW_{u}^{1};$ Pt: $SE_{u}^{1}$ Sec. 5, Tl2N, R3E
·		Peter W.	Dennis L. Mortimer, etal	413027	197	7			111	Pt: $E_{2}^{1}SW_{u}^{1}$ & Pt: $SE_{u}^{1}$ Sec. 5, Tl2N, R3E
ALB, Etal	Tirro mile T		ту с марков. С на советник полительности пода с советник полительности пода с советник пода с советник пода с с	413054	1977	22	8:30	V34.		Pt: Lots 1,2,3, Blk 37 Vil. Lake Delton and Lots
AMINSKI	Frank J	TO THE PERSON AND THE REST OF THE SPECIAL AND	ank of Wisconsin Dells	Mortgage 413200	197	7			112	$S_{2}^{1}SW_{1}^{1}$ Sec. 7, T13N, R2E; Pt: $NW_{1}^{1}SW_{1}^{1}$ Sec. 7; Pt: $SU_{1}^{1}$
AHLER	A MACHINES OF THE EASING MINING LAW AND SAFE SAFE THE SAFE SAFE SAFE SAFE SAFE SAFE SAFE SAF	Lyle W.	Lyle William Kahler, Jr., Richland Center Federal		1)	1	8:30		112	$NW_{ii}^{1}$ Sec. 7 & $SW_{ii}^{1}NW_{ii}^{1}$ Sec. 7, etc. $S_{2}^{1}SW_{ii}^{1}$ Sec. 7, T13N, R2E; Pt: $NW_{ii}^{1}SW_{ii}^{1}$ Sec. 7; Pt: $SE_{ii}^{1}$
AHLER	Janet Marie	Lyle William	Jr. Savings and Loan Assoc	Mtg. 413344	Mar. 197		8:30	AM	99 112	$NW_{\overline{4}}^{1}$ Sec. 7 & $SW_{\overline{4}}^{1}NW_{\overline{4}}^{1}$ Sec. 7, etc.
ALDENBERG	*	Victor H. Loretta A.	Dominic V. Fera	W. Deed	Mar.	口」	9:50	AM		Lot 5 Blk 5 Vil. North Freedom
AMINSKI	har Bongono I	Thomas L. Representative	Bank of Wisconsin Dells	413330 Assign.L.C			8:30	AM	281	Reel 104 Image 735
KALSCHEUR, etal Est		<u></u>	D. F. Rhoades, etux	413480 Q.C.Deed	1977 Mar.	18	1:20	PM	112 499	Lot 3 Certified Survey No. 526 rec. Vol. 3, Page 526.
KASEMODEL		Susan M. Lee M.	Bank of Prairie du Sac	413587 C.R.E.S.Agt		25	8:30	AM		Pt: Outlot 30 Assessor's Plat Vil. Merrimac
KAHL	Judith A. James R.		Durlin Construction, Inc.	413832 Pt.Rel.	1977 Apr.	6	8:30	AM	_113_ 190	Lots 35,36,37, The Windings, Town of Prairie du Sac, loc. Gov't. lot 2, Sec. 25-10-6. Reel 110, Image 5
KAMINSKI	and the state of t	Thomas L.	Thomas L. Kaminski, etux	413929 Affidavit	1977	ווו	10:30	АМ	113	Volume 251 Deeds Page 243. Volume 391 Deeds Page 71. Pt. lot 13 Blk. 69 Vill. Lake Delton.
KAMINSKI	1	Loretta A.	Albert A. Elsen III	413930	1977				113	Pt. SWuswu, Sec. 21-13-6 Vill. Take Delton etc.
n on a same a successive montanees montanees as comme as a successive and a successive as a su	umaanamaanaa kaanamaan na moonaa ma . mii	Thomas L.		W.Deed 413975	Apr. 1977		10:30	j	334 113 396	
KALSCHEUR, etal	Donald W. Judith A.	THE THE TAX SEC. TO A SEC. ASSOCIATE THE SEC. SEC. SEC. SEC. SEC. SEC. SEC. SEC	Donald Hanson	Q.C.Deed 414007	1977	1	11:00		113	Pt. NW4SE4, Sec. 9-12-6 Town of Delton. Reel 110 Image 550. Lot 38 The Windings Tn. Prairie
CAHL	James R.	Astronomos voca and attached as , , and	Durlin Construction, Inc. Richland Center Federal	Part. Rel. 414161	Apr 1977		5 10:00	MA C	441 113	du Sac in Gov. Lot 2 Sec. 25-10-6
AISER .	Joseph F.,J	r. Susan	Savings and Loan Associat		Apr 1977	25	8:30	AM.	665 114	W.W. Kitchen's East End Add. Vil. Lone Rock
KALDENBERG ·	Anthony G.	Rita	George E. Kaldenberg, Jr.,			3	11:00	AM		Pt. Wa Lot 11 Blk 4 Bloom's Add. Vil. North Freedom
KALDENBERG	George E.,Jr.	Marveline M.	Anthony G. Kaldenberg, et	x W. Deed	May	β 1	1:00	AM		Pt. Lot 13 Blk 4 Bloom's Add. Vil. North Freedom
KALSCHEUR, Est. by	   Per.Rep. Blanc	he A.	Garry E. Mathews, etux	414394 Q.C.Deed	1977 May	3	8:00	AM	57	Lots 1 & 4 Cert. Surv. Map 526 Vol. 3 Page 526
AUFMANN	Hildi B.	Peter J.	State Bank of Mt. Horeb	414402 Mortgag	197 May	7	8:30	AM		$S_{2}^{1}SE_{4}^{1}SW_{4}^{1}$ Sec. 17; $E_{2}^{1}NW_{4}^{1}$ Sec. 20; Pt: $NW_{4}^{1}NW_{4}^{1}$ Sec. 20 Pt: $NW_{4}^{1}NW_{4}^{1}$ Sec. 20; Pt: $SW_{4}^{1}NW_{4}^{1}$ Sec. 20-9-4, etc.
KARG	Elaine E.		Wayne D. Mueller, etal	414466 Land Contr	197	7	3:20	PM	114 168	
- Mariner for an Advanced Mariner and Advanced Advanced and Advanced Advanc	Judith A.			414477	1977				114	Lot 22 The Windings loc. Gov't lot 2 Sec. 25-10-6
KAHL	James R.		Paul K. Moye	W.Deed 414496	1977		8:30		114	Town of Prairie du Sac.
	Anthony G. Anthony G.	Rita G.	The Reedsburg Bank The Reedsburg Bank	Mortgage 414497	1977		1:50		203 114	Pt. SE <sup>1</sup> / <sub>4</sub> NW <sup>1</sup> / <sub>4</sub> , Sec. 2-11-5 Vill. North Freedom.
TO POSSION THE WAY OF THE THE POSSION OF THE THE POSSION OF THE THE POSSION OF THE THE POSSION OF THE THE POSSION OF THE THE POSSION OF THE THE POSSION OF THE THE POSSION OF THE THE POSSION OF THE THE POSSION OF THE THE POSSION OF THE THE POSSION OF THE THE POSSION OF THE THE POSSION OF THE THE POSSION OF THE THE POSSION OF THE POSSIO	A THE COLUMN TO	** ** *********************************		Mortgage 414556	1977		1:50	ĺ	205	Lot 12, pt. lot 11 Blk. 4 Bloom's Add. Vill. North Free
KARSTETTER	Dennis	Susann	State Bank of Cazenovia	Mortgage 414938	May 1977	1 [ ]		_	114	The state of the s
KALDENBERG, Etal	Herman		Donald J. Bricco, etal	Lease . 415006	May 1977		10:40	AA. C		Land Lease - See Record Pt. lot 13, blk. 4, Bloom's Add. Vill. North
KALDENBERG	George E. Jr. John E.	Marveline M.	Anthony G. Kaldenberg, et	ux_W.Deed_	May 1977	_26	_1:25	_PM	22	Freedom a/k/a being platted as Bloom Station.
KASSNER	John A.		Anchor Savings and Loan As		May		4:17	PΜ		Pt. Gov't. lot 5, Sec. 17-10-7 Town of Merrimac, etc.
KALDENBERG	Anthony G.	Rita	William K. Grimm, Jr., et	415086 ux W. Deed	1977 May 1977	31	11:30	MA	115	Pt: ot 13; Lot 12; Pt: Lot 11 all Block 4 Bloom's Add. Vil. North Freedom
KAUFMAN	Clara	· · · · · · · · · · · · · · · · · · ·	Ryland Block, etux	W. Deed	May	31	8:30	AM	115	Lot 26 and Pt: Lot 25 Block 2 J.M.Clifford's Sub. Block 1 Riverside Sub., Vil. Prairie du Sac
KAMLA	Judith David		The Baraboo National Bank	415248 C.R.E.S.Agt	ft I	1 1	3:50	PM		Pt: Frac. Lot 3 Sec. 31, T13N, R7E Tn. Fairfield
Kassner	John A. John E.		George L. Staas, etux	415335 Land Conti	1977 June		8:45	AM	115	Pt: Gov. Lot 6 Sec. 17, TlON, R7E, Tn. Merrimac, etc.
ARLEN	- Commence of the Commence of	Svbil Meiss	er Donald L. Schafer, etal	415382	1977	1 1	9:40		<u>512</u> 115 579	$NW_{\mu}^{1}SE_{\mu}^{1}$ Sec. 31, TllN, R6E, Tn. Sumpter
. A cor	Judith			415404	1977	1			115 613	
KAHL	. James R.	<u> </u>	William David Cade	Land Cont.	June	ΤО	8:30	AM	613	Lot #7 Kahl's 1st Add. to Windings.

LOCATE NAME BY REFERENCE TO KEYTABLE IN FRONT OF THIS SECTIO		D LOCATE	NAME	BY	REFERENCE	то	KEYTABLE	IN	FRONT	OF THIS	SECTION
--	--	----------	------	----	-----------	----	----------	----	-------	---------	---------

FAULTLESS RECORD INDEX									(20-I)
G	RANTOR		GRANTEE	1. NO. OF INSTRUMENT 2. KIND OF INSTRUMENT	DATE O	. 1		1. BOOK	DESCRIPTION OF LANDS
SURNAME	GIVEN NAMES A TO K	GIVEN NAMES L TO Z		2. KIND OF INSTRUMERT	MONTH D	PAY HO	OUR PART OF DAY	2. PAGE	
	Judith A.			415448	1977		20 434	115 667	Lot 8 The Windings loc. Gov't. lot 2,
KAHL	James R.	***************************************	Richard W. Yanke, etux Baraboo Federal Savings	W.Deed 415472	June 1 1977	3 8:	30 AM	115	Sec. 25-10-6, Town of Prairie du Sac. Lot 43 Lubec Meadows 1st Add. Vill. Prairie du Sac
KASTBERG	Edwin S.	Marlene M.	and Loan Association	Mortgage	June 1	3 2:	15 PM	- 731	loc. wżwżsetnwt, sec. 1-9-6.
ANE	Elizabeth A. Daniel L.		State of Wisconsin, Dept. of Veterans Affairs	415488 Mortgage	1977 June 1	14 9	:45 AM	757	Lot 12 Blk. 1 Mackey's 2nd Add. City of Reedsburg
	John M.	•	The Poodshyng Pople	415527 Mortgage	1977 June :	15 8	30 AM	115 818	Cert. Surv. 571 im Vol. 3 Cert. Surv. Page 571 in SE HNE & SWHNE Sec. 3, TlON, R3E, Tn. Bear Cre
KANNENBERG	Janet .	•	The Reedsburg Bank Baraboo Federal Savings	415813	1977			116	
KALINOWSKI	Jan .	Veronica	and Loan Association .	Mortgage		<u>24 </u> _3	:45 P		Lot 25 Blk. 2 Victory Heights Add. City Baraboo
KAMENSKY	Helen M. Herman C.		Roland R. Moffit, etal	415886 W.Deed	1977 June 28	8_ 8:	30 AM		Lot 1 Blk. 11 Vill. West Baraboo form. Lyons.
KAMERER, Est. by Per	Don Tume 1		The Louis Rollin Head Foundation	415973 Per.Rep.Dee	1977 d June	30 9	:45 AM	116 554	Pt: $NE_{\mu}^{1}SE_{\mu}^{1}$ & Frac 3; Pt: $Frac. 4$ ; Pt: $NW_{\mu}^{1}SE_{\mu}^{1}$ Sec. 32, T13N, R7E
				416007	1977			116	
ALINOWSKI	Jan	Veronica	Robert A. Mael	Mortgage 416279	July 1 1977	1 11	.: 35 AM	604	Pt: $NW_{\downarrow}^{1}NE_{\downarrow}^{1}$ & $SW_{\downarrow}^{1}NE_{\downarrow}^{1}$ Sec. 2, TllN, R6E
ALSCHEUR, Est.	Blanche A.		Deloris G. Olson	Fin.Jdgmt.	July 11	4_10:	40 AM	63	Lot 2 Cert.Surv. 526 Vol. 3 Cert. Surv. Page 526
CASSNER	John A. John E.		James L. Schmitt, etux	416288 Land Contr.	1977  July 11	4   4:	10 PM	117 76	Pt: Gov. Lot 6 Sec. 17, TlON, R7E, Tn. Merrimac
	Judith A.			416550	1977			117	Lot 5 in The Windings loc. in Gov. Lot 2 Sec. 25, TlON, R6E, Tn. Prairie du Sac
CAHL	James R.		Michael A. Greimel	W. Deed 416600	July 2:	5   11	.:30 A	117	Sec. 25, Tion, Ros, In. Prairie du Sac Lot 4 Block 1 Prairie View Acres in $SE_{u}^{1}SE_{u}^{1}$
AUL, Etal	John R.	Lenice V.	Bank of Spring Green	Mortgage	July 2'	7 8:	30 AM	572	Sec. 1, T8N, R3E, Tn. Spring Green
CANOUSE		Marian E.	Bank of Spring Green	416849 R.E.Sec.Agt	1977 Aug.	8 8	:30 AM	117 926	Pt. lot 11, lot 12 Blk. 3 Vill. Spring Green.
T I II II M CHINA CII / MATHOLOGICO MAN IND HE PE QUE ON HE HE HE HE HE HE HE PLANTE PROPERTY CHINA CH	Matrician displayments and accomplished desired and accompanies are accompanies and accompanies and accompanies are accompanies and accompanies and accompanies are accompanies and accompanies are accompanies and accompanies are accompanies and accompanies are accompanies and accompanies are accompanies and accompanies are accompanies and accompanies are accompanies and accompanies are accompanies and accompanies are accompanies and accompanies are accompanies and accompanies are accompanies and accompanie		Western Federal Savings	417035	1977		[ ]	118	
AMMER	John	Velda L.	and Loan Association	Mortgage 417109	Aug. 1977	<u>5</u>  8:	30 AM	228 118	Lots 1 & 2 Blk 10 Village of West Baraboo
KALDENBERG	*	Shirley Victor	The Reedsburg Bank	R.E.Sec.Agt	Aug. 1	7 8	:30 AM	339	Land in Sec. 7-11-6, See Record.
ZAUT	Judith		Dumlin Construction Tro	417181 Engament	1977	ء اه	• 30 VM	118 420	Outlot 2 Windings loc. Gov't. lot 2 Sec. 25-10-6 Town of Prairie du Sac.
AHL .	James R. Diane L.		Durlin Construction, Inc.	417530	1977	İ	MA 0E:	118	
KAMPS	Frederick K.	mmorre and a too to the man and another and	George W. Roth, etux	W. Deed 417541	Sep. :	2:	05 PM	923	Pt: Lots 8 & 9 Blk 29 Orig. Plat Vil. Sauk City
YA	Judy R. Dennis M.		Baraboo Federal Savings and Loan Association	Mortgage	Sep.	1 2:	55 PM	942	Pt: $SE_{\Psi}^{1}NE_{\Psi}^{1}$ Sec. 18, Tl3N, R6E
KAUFMAN	Clifford B.		Commodity Credit Corporati Sauk County ASCS	n 91809 Fin. St.	1977 Sep. '	7   11	.:25 Al	FILED	2 Wire Cribs, etc. NW 1 Sec. 26-8,9-4-5 In. Troy
en ov. otto v. v. v. v. v. v. v. v. v. v. v. v. v.	Diane L.	of contradiction transportation , , easy deconvenient transportation in the contradiction of	Sauk Country Abob	417693	1977			وسدا	Lots 20 in the windings Sub. Lake wisconsin in
AMPS	Frederick K.		armers & Citizens Bank	Mortgage 417700	Sep. 9	9   8:	30 AM	211	Gov. Lot 2 Sec. 25, TION, ROE, Tn. Praiirie du Sac
ATES	June L.	THOSE PROTESSIONAL PROPERTY HAVE IT AT THE SOUT PROTESSIONAL PROPERTY OF THE SOUTH PROPE	The Village of North Freed	om Q.C.Deed	Sep. 9	*** ***** * * * * * * * * * * * * * * *	40 AM	220	Pt: SEunwi Sec. 2, Tlln, R5E
ASSNER	John A. John E.		Roy G. Franzen, etux	417768 W. Deed	1977 Sep. 1	3 8:	30 AM	119 305-	Pt: Gov. Lot 5 & 6 Sec. 17, TlON, R7E, Tn. Merrin
AND THE RESIDENCE OF THE PROPERTY OF THE PROPE	Judith		Windings Tomeowner's Association, In	I TOO ON THE	1977			119	Outlotsl & 2 of the Windings in Gov. Lot 2 Sec. 25
CAHL,	James R. John A.	CORPORATE ANNIANAMENTAL ARRESTMENT ARRESTMEN	nomeowner's Association, in	c. W. Deed 417831	Sep. 1	+   0:	20   AM	384 119	Tlon, R6E, Tn. Prairie du Sac, etc.
ASSNER	John E.		Hebert V. Ross, etux	W. Deed 417897	Sep. 1	<u>4</u> β:5	O AM	392	Pt: Gov. Lot 6 Sec. 17, TlON, R7E, Tn. Merrimac,
KAHL	Judith A. James R.		Wilbur J. Luetscher, etux	THE R. P. LEWIS CO., LANSING CO	Sep. 1	6 9:3	35 AM	AMANU AND RE 17 1 100 1 1 1 1000 AMANU 1	Lots 6 and 7of The Windings in Gov. Lot 2 Sec. 25, TloN, R6E, Tn. Prairie du Sac
	,	T 3 _ T.T	United States of America	417885	1977			119	SWLSWL Sec. 6, Tl3N, R2E, SWLNEL; NWLSEL; NELSWL;
AHLER	Helen M.	Lyle W.	Farmers Home Administratio	417999	Sep. 1977	o   o:	30 Hiv	119	Sec. 7, T13N, R2E Lots 27 & 28 Plat of Summer Oak Coves in Gov. Lots
ASSNER	John A. John E.	MINISTER OF SECURIOR STATE OF THEIR STATE STATE OF THE	Walter C. Nadolny	Land Contr.	Sep. 2	0 8:	30 AM_	647	5 & 6 Sec. 17, TION, R7E, Tn. Merrimac, etc.
ASTEN	June M. Dean G.		The Baraboo National Bank	418406   Mortgage	1977 Oct. 6	6 2:	10 PM_	120 287	Lot 1 Cert. Survey No. 594, rec. Vol. 3, page 594 being pt. $SE_{4}^{1}NE_{4}^{1}$ , Sec. 2-11-7.
,	June M.	, procedure / 33 / State Children of the F of the Anti-Anti-Anti-Children of the F of the Anti-Anti-Children of the F of the Anti-Children of the Anti	, , ,	418407	1977			120	
CASTEN	Dean G Judith A.	The second second second second second second second second second second	The Baraboo National Bank	418481	1977		10 PM	120	NELNWL, Sec. 11; pt. NWLNWL, Sec. 11-11-7. Lot 33 The Windings in Gov. Lot 2 Sec. 25,
(AHL	James R.		John A. McAuliffe	W. Deed 418690		<u> 10 1</u>	.0:15 A	388 120	TION, R6E, Tn. Prairie du Sac Lot 27 Plat of Summer Oak Coves in Gov. Los 5 & 6
KASSNER	John A. John E.		Harry A. Eichmann, etux	Land Contr	Oct.	19 9	20 AM	A CAME AND AN ANY A NAME OF THE OWNER, WHEN	Sec. 17, TION, R7E, Th. Merrimac, etc.
sue » , , , , , , , , , , , , , , , , , ,			Tomah Savings and Loan Association	418731 Mortgage	1977		):45 AM	120	Lots 1 & 12 Blk 60 Vil. Delton
CAMTNSKI	Frank J.		LaValle Telephone	419316	1977			121	Cert. Survey No. 631 rec. Vol. 3 page 631. Pt. lo
ASTER, etal	June	AND AND AND ADMINISTRAÇÃO PROCESSOR AND AND AND AND AND AND AND AND AND AND	Cooperative, Inc.	W.Deed 419435		4  8:	30 AM_		7,8 Blk. 1 Christian Hennenberg's Add. Vill. IaVa
KAUFMAN	Donna	Richard A.	Farmers & Citizens Bank	Mortgage	Nov.	17 8	30 AM	801	Lot 12 & Pt: Lot 13 Blk 12 Orig. Plat Vil. Prairie
KAMERER	ac-efficient for the party of a control of the party of t	Lowell L.	Robert P. Widerquist, e	419505	1977			121	Pt: $NW_{u}^{1}SE_{u}^{1}$ Sec. 32, Tl3N, R7E
				419479	1977			121	Commission of Commission Commission and Commission of Comm
KAUFMAN	Donna J.	Richard A.	Richard A. Campbell, etu	w. Dee	nov.	18 1	O:00 A1	857	, , , , , , , , , , , , , , , , , , ,
ASSNER	John A. John E.		Carlton W. Schultz, etux	419604 Land Cont.	1977 Nov. 2	3 4:	15 PM	122	Pt. Gov't. lot 6, Sec. 17-10-7, Town of Merrimac Lot 33 Plat of Summer Oak Coves, etc.
, # 1 / studentimentelember is a first father ablassical at	CHARTON OF A C 1 T T TO GOLDON II T T TO GOLDON II T T TO GOLDON II T T T T T T T T T T T T T T T T T T			419756	1977			122	Pt: $SE_{\mu}^{1}SE_{\mu}^{1}$ Sec. 1, T8N, R3E, etc.
KAMESCH, Etal	Charles_C John A.	mires in 1 states and the state of the state	Eugene F. Rock, etal Builder	Q.C.Deed 419836	1977		30 AM	122	(
ASSNER	John E.		Johnson Contracting and/	W. Deed 419937	Dec.	6 2:	27 PI	421	Pt: Gov. Lot 6 Sec. 17, TlON, R7E, Tn. Merrimac
CALSCHEUR	Christine L Donald H.	·	Donald J. Showalter, etux	W. Deed		2 2	:05 PM	122 553	Lot 1 Ritzenthaler's Add. City of Baraboo.
AIINWATATTATA	Tio			419966	1977		40 PM	122	Volume 224 Mortgages on page 149.
AHNWEILER	Harriet		Dale Bartley	Affidavit 419967	1977			597 122	•
HNWEILER	Harriet . Judith	<u> </u>	Dale Bartley, etux	Satn. 420635	Dec. 1	3 3	40 PM	600 123	Volume 224 of Mortgages on page 149.
AHL	James R.		Joann C. Glynn	W. Deed		18 1	:15 PM		Lot 6 Kahl's Add. to the Windings
ALDENBERG	e commence as the same Amil 2 above and advantage for many 2 dataset as a same a	Morrelline	The Poodshires Danis	420644	1978			123	Tot 10 mt lot 11 Dlb ) Wall North Broaden
ATDENREKG	George E. Jr.	marveline	The Reedsburg Bank Household Finance	R.E.Sec.Agt 421030	Jan. 1978		30 AM	124	Lot 10, pt. lot 11 Blk. 4 Vill. North Freedom.
KARPEN	Elizabeth	Shinlow C	Corporation of Wisconsin Dfdt.	Cert. 421051	Feb.	8	8:30 AM	243	Certificate - See Record Volume 285 of Mortgages on page 174. Lot 38
KATER, Ptff.		Shirley C. William A.	Edward A. Zibolski, etal	Lis Pens.	Feb		:15 AM	281	
KAUFMANN	Annual contraction of the contra	Peter J.	State Bank of Mt. Horeb	421202 Mortgage	1978 Feb. 1		1:30 AN	124	$S_{\overline{2}}^{1}SE_{\overline{4}}^{1}SW_{\overline{4}}^{1}$ Sec. 17; $E_{\overline{2}}^{1}NW_{\overline{4}}^{1}$ Sec. 20; Pt: $NW_{\overline{4}}^{1}NW_{\overline{4}}^{1}$ Sec. 20 Pt: $NW_{\overline{4}}^{1}NW_{\overline{4}}^{1}$ Sec. 20, Pt: $SW_{\overline{4}}^{1}NW_{\overline{4}}^{1}$ Sec. 20-9-4, etc.
	Hildi B	T C OCT. O.	In series terms or tare moren.	וו זייסד הפמפב	1 T G C S T 1	~ /   <del>'</del>	-• 74 WI	11. 732	$\parallel$ ~ . The matrice of the purity of the property of the prop

GENERAL INDEX-GRANTOR DOCATE NAME BY REFERENCE TO KEYTABLE IN FRONT OF THIS SECTION 20-J GRANTOR DATE OF RECEPTION NO. OF INSTRUMENT воок DESCRIPTION OF LANDS GRANTEE KIND OF INSTRUMENT GIVEN NAMES A TO K GIVEN NAMES HOUR . PAGE SURNAME Gaynold E. 421323 Baraboo Federal Savings KANEY Delbert K. Mortgage Feb. 23 11:50 AM 716 Lot 16 Block 3 Stanley's Sub. City Baraboo and Loan Association 1978 421335 Baraboo Federal Savings 124 and Loan Association Mortgage 23 732 Pt: Lot 67, Warren Park Add. City Baraboo, etc. Donald W. Feb 3:55 PM KASTEN Mary L. Reel 113 Image 272-273. Reel 113 Image 270-271 421442 1978 Shirley C. Edward A. Zibolski, etal, 8:30 KATER, Ptffs. William A. Lis Pens. AM Lot 38 Cardinal Add. Lake Redstone Sub. Tn. LaValle 1978 Mar. 421827 125 463 16 46% of Land in Sec. 19, T9N, R6E-See Record Q.C.Deed 8:30 AM Alberta L. Hildebrandt Violet Loeser KALSCHEUR, Etal 1978 Mar. First Federal Savings and Loan Association of Madiso 422138 Lot 11 The Windings in Gov. Lot 2 Sec. 25-10-6 Judith A. 9:25 AM 31 Sub Agmt. Ton. Prairie du Sac. Reel 110 Image 550 James R. 126 5 422172 1978 June M. Dean G. 3 11:45 AM  $NE_{\overline{u}}^{1}NW_{\overline{u}}^{1}$  & Pt:  $NW_{\overline{u}}^{1}NW_{\overline{u}}^{1}$  Sec. 11, TllN, R7E Krom Farms W. Deed Apr. KASTEN, 126 685 422561 1978 8:39 The Reedsburg Bank MA Pt: SELNWL Sec. 2-11-5 Rita G. . 18 KALDENBERG Anthony G. C.R.E.S.Agt Apr 422717 1978 126 898 W. Deed PMApr. 25 1:55 James B. Kieffer Lot 5 Blk 8 City Baraboo form. Adams B. H. KARLL 1978 126 422735 KARSTEN, Estate 9:00 923 Pt. NETNWT, Sec. 28-12-5, etc. Joseph P. Betty L. Seiler .26 AM Ord.Sum.Asgmt.Apr. 126 1978 422743 Land Cont. 940 Pt. SW中SE中, Sec. 2-11-5 Vill. North Freedom. KALDENBERG Clarence Koch, etux 11:52 Gladys A. 26 Apr. Production Credit Assoc-iation of Baraboo 1978 May 127 199  $S_{2}^{1}NE_{4}^{1}SE_{4}^{1}$  Sec. 27 &  $S_{2}^{1}NW_{4}^{1}SW_{4}^{1}$ ; &  $SW_{4}^{1}SW_{4}^{1}$ ; & Pt:  $NE_{4}^{1}SW_{4}^{1}$ 422887 2 2:0d PMKAUFMAN Clifford B. Mortgage Sec. 26, T9N, R5E, etc. United States of America 423122 1978 127 8:30 AM 558 KAISER Joseph F. Jr. Susan Farmers Home Administration Mortgage May | 10| Pt:  $SW_{\overline{\mu}}^{1}NE_{\overline{\mu}}^{1}$  Sec. 7, T8N, R3E Lot 1 Cert. Surv. 667 in  $SW_{\overline{\mu}}^{1}NW_{\overline{\mu}}^{1}$  Sec. 2 423211 1978 127 May 15 9:20 686 T12N, R3E, Ronald R. W. Deed MA Karen A. Town of Ironton KALEPP 127 Baraboo Federal Savings 423232 1978 Susan M. KASEMODEL May 16 Lee M. and Loan Association 8:30 ΜA 710 Outlot 30 Assessor's Plat Vil. Merrimac Mortgage 1978 127 423297 814 Pt: Lot 4 Blk 6 Peck's Add. City Baraboo 1:40 PM W. Deed May | 17 Norbert J. Parchem, etux KARLL в. н. Reel 110 Image 550. Lots 9 & 12 The Windings 423346 1978 Judith A. Tn. Prairie du Sac in Gov. Lot 2 Sec. 25-10-6 May 19 9:30 AM Durlin Construction, Inc. Part. Rel KAHL James R.  $NW_{L}^{1}NW_{L}^{1}$  & Pt:  $SW_{L}^{1}NW_{L}^{1}$ ;  $SE_{L}^{1}NW_{L}^{1}$  w/except. Sec. 4, Tlow, 1978 128 423428 Otto F. Kadlec Cert. Term KADLEC, Est. May 23 3:35 . Amy 128 Pt. Gov't. lot 5, Sec. 17-10-7 Town of Merrimac John A. 423574 1978 W.Deed 30 8:30 John E. Bruce Seibel, etux\_ May AM being lot 19 Plat of "Summer Oak Coves", etc. KASSNER The First National Bank 423604 1978 128 Mortgage 423738 30 PM Pt. lot 2 Blk. 18 Peck's Add. City Baraboo. Julie A. and Trust Co. of Baraboo 2:55 KALISH, etal May John A. 1978 Pt: Gov. Lot 5 Sec. 17, TlON, R7E, Tn. Merrimac 2 W. Deed 4:25 PM 523 John E. Bruce Seibel, etux June being Lot 19 Plat of Summer Oak Coves, etc. KASSNER 423764 W. Deed 128 560 Lot 10  $E_2^1$  Lot 11 and Pt:  $W_2^1$  Lot 11 Block 4 Bloom's Add. Vil. North Freedom 1978 5 10:30 AM George E. Jr. Marveline Larry A. Holloway, etux June KALDENBERG 424063 197 127 W. Deed 16 2:00 PM KAMINSKI Frank J. David N. Johnson June Lots 7 thru 16 incl. Blk 54 Vil. Lake Delton 1978 129 249 Assessor's lots 16 & 17, Sec. 22-13-3, Village of LaValle. 424146 8:30 AM KALEPP Fred June 20 Marion Chippewa Valley Bank Mortgage 129 466 Lot 34 The Windings Tn. Prairie du Sac in Gov. Lot 2 Sec. 25-10-6 424300 W. Deed 1978 Judith A. 26 10:40 AM Margaret A. Breunig James R. June KAHL, Etal 424541 129 197B 793 KATES Q.C.Deed 3 3:55 PM June L. Town of Freedom July Land in Sec. 2, TllN, R5E W 424560 129 Judith 1978 Lot 7 Kahl's Add. to the Windings in Gov. Lot 2 KAHL William David Cade W. Deed 3:10 PM 819 Sec. 25, TlON, Rée, Tn. Prairie du Sac James R. July 5 1978 425605 131 Lot 14 Blk 4 Unit 1 Lake Delton Sub. form. Dawn Bank of Wisconsin Dells Mortgage 15 9:30 AM 384 KALLBERG, Etal Aug. Donald P. Manor. Lot 15 Blk 4 Unit I Lake Delton Sub. 425658 131 197B Lot 14 Blk 1 Litchfield Add. City Baraboo tux W. Deet Aug. 17 9:55 AM 463 KAPELKA Gregory W. Hammermeister, Herman 425780 Geraldine D. Western Federal Savings 1978 131 James A. Aug. 1978 633 KAMMER and Loan Association Mortgage 23 9:30 MA Pt:  $NE_{\mu}^{1}SE_{\mu}^{1}$  Sec. 12, TllN, R7E 425810 1978 fdts.Lis\_Pen\_Aug.\_2 Dischess. Aug.\_24 Shirley C. 131 KATER. Ptff. William A. Volume 5 of Lis Pens. Page 281 676 Edward A. Zibolski, etal. 24 3:45 Shirley C. 131 Volume 5 of Lis Pens Page 281 KATER, Ptff. William A. 3:45 PM Zibolski.etal.Dfd 425812 1978 131 680 Shirley C. PM KATER Aug. 24 3:45 Volume 285 of Mortgages on page 174 William A. Edward A.Zibolski, etal Satn. 131 809 Lot 3 Cert. Surv. 12 in Pt:  $NE_{4}^{1}$  Sec. 18, T8N 425905 197B 8:30 Farmers & Merchants Bank mortgage AM KAUL Mercedes E Aug. 29 R3E & Lot 2 Cert. Surv. 12 in Pt:  $NE_{ii}^{1}NE_{ii}^{1}$  18-8-3, etc. 425981 1978 131 KANNENBERG Kim E. 919 132 Peggy E. Lawrence A. Lange Pt. lots 11 & 12 Blk. 34 City Baraboo form. Adams Mortgage 426020 Aug. 1978 30 4:07 PM Shirley A. 1 28 11:30 AM Land in Sec. 7, TllN, R6E - See Record KALDENBERG Victor The Reedsburg Bank Mortgage Sep. 1978 133 426711 Pt.  $SE_{u}^{1}NW_{u}^{1}$ , Sec. 2-11-5. KALDENBERG Anthony G. Rita G. The Reedsburg Bank Mortgage 426840 29 9:30 AM Sep. 1978 133 268 J. Jerome Norma R. Bank of Wisconsin Dells Mortgage Oct. 8:30 AM Lot 7 Meadow View Estate Vill. Lake Delton. KARAUS\_ 427667 134 1978 8 Pt. SW4SW4, Sec. 36-12-6 City Baraboo. KASISKA, Estate by Personal Rep. 2:50 PM 584 William H. James M. Arend, etux P.R.Deed Nov. 134 427791  $S^{\frac{1}{2}}$  Lot 2 & all of Lot 3. Block 10. 1978 Mortgage State Bank of Lone Rock LaVina. 13 3:15 PM **7**76 KALDENBERG Herman L. Nov. Vil. of Spring Green. 427969 W. Deed 135 1978 Nov. 20 9:30 AM Donavon K. Rabuck, etux Pt:  $SW_{11}^{1}SW_{11}^{1}$  Sec. 22, T13N, R3E KALEPP Fred Marion Shirley 428135 978 28 Reel 106 Image 661 8:30 404 AM KALDENBERG Victor The Reedsburg Bank Assign.Mtg. 428262 Nov. Reel 110 Image 550. Lot 11 The Windings in Gov. Lot 2 1978 Judith A. 11:30 AM Part.Rel. 4 606 Sec. 25-10-6, Tn. Prairie du Sac James R. Durlin Construction, Inc. Dec. Production Credit 428304 1978 Pt: SWL Sec. 23; SNWL; NWLNWL; SNELNWL Sec. 23 5 2:40 PM Association of Baraboo Mortgage Tl2N, R3E, etc. KALEPP Karen Ronald Dec. 428518 136 114  $NW_{L}^{1}SW_{L}^{1}$  Sec. 28;  $SW_{L}^{1}NW_{L}^{1}$  Sec. 28;  $W_{2}^{2}SW_{L}^{1}$  Sec. 33 & 1978 The Reedsburg Bank Dec. 14 9:45 AM LaVina Mortgage KALDENBERG Herman L.  $SE_{4}^{1}SW_{4}^{1}$  Sec. 33; T9N, R3E Western Federal Savings 428588 1978 136 Pt: Lot 5 Blk 6 Orig. Plat City Reedsburg Mortgage |18 | 11:58 Gail M. and Loan Association KARLL, Etal Dec.  $N_{2}^{\frac{1}{2}}NE_{\frac{1}{4}}^{\frac{1}{4}}SW_{\frac{1}{4}}^{\frac{1}{4}}Sec.$  4, Tlln, R6E. Pt:  $S_{2}^{\frac{1}{2}}NW_{\frac{1}{4}}^{\frac{1}{4}}SW_{\frac{1}{4}}^{\frac{1}{4}}$  &  $SW_{\frac{1}{4}}^{\frac{1}{4}}SW_{\frac{1}{4}}^{\frac{1}{4}}$ ; Pt:  $SE_{\frac{1}{4}}^{\frac{1}{4}}SW_{\frac{1}{4}}^{\frac{1}{4}}$  Sec. 4, Tlln, R6E 1978 State of Wisconsin Depart- 428568 ment of Agri. Trade, etc., etal Farm. Pres. Joyce Ded. 18 8:30 AM 192 Frederick F.

429020

W. Deed

1979

Jan. 10 2:58

Assessor's Lot 540 in  $SW_{\frac{1}{4}}^{\frac{1}{4}}$  Sec. 2, TllN, R6E

City of Baraboo

KARG, Etal

KALINOWSKI

Jan

Veronica

James E. Pierce, etal

		DECEDENCE		WEVEABLE			~-		
LOCATE NAME	BY	REFERENCE	10	KETTABLE	IN	FRONT	OF	1412	SECTION.

	D LOCATE NAME E	BY REFERENCE TO K	EYTABLE IN FRONT OF THIS SECTION.							(_20 <b>-</b> K)
FAULTLESS RECORD INDEX G	RANTOR		GRANTEE	1. NO. OF INSTRUMENT	-		ECEPTIO	-	1. BOOK	DESCRIPTION OF LANDS
SURNAME	GIVEN NAMES A TO K	GIVEN NAMES L TO Z		2. KIND OF INSTRUMENT	MONTH	DAY	HOUR	PART OF DAY	2. PAGE	
KANNENBERG	Kim E.	Peggy E.	Julie A. Smith	429123 W. Deed	1979 Jan.	15	9:15	AM	137 77	Pt: Lots 11 & 12 Blk 34 City Baraboo form. Adams
KAUFMAN	Clifford B.		Farmers & Citizens Bank	429271 Mortgage	1979	₱	2:00		137 311	Pt: $SW_{\overline{u}}^{1}NW_{\overline{u}}^{1}$ Sec. 3, T8N, R5E. $S_{\overline{c}}^{1}NE_{\overline{u}}^{1}SE_{\overline{u}}^{1}$ Sec. 27; $S_{\overline{c}}^{1}NW_{\overline{u}}^{1}SW_{\overline{u}}^{1}$ & $SW_{\overline{u}}^{1}SW_{\overline{u}}^{1}$ ; Pt: $NE_{\overline{u}}^{1}SW_{\overline{u}}^{1}$ Sec. 26-9-5
	Judith A. James R.		Durlin Construction, Inc.	429560 Satn.	1979 Feb.		1:20		137 732	Reel 110 Image 550
KAHL	Janet			429621	1979	1			137	Pt: Cert. Surv. 852 Vol. 4 Page 852 in SWiNE
KANNENBERG	John M.	•	Martin L. McCluskey, etux	429645	Feb. 1979	Ī		AM	818 137 850	Sec. 3-10-3 & Pt: Cert. Surv. 571
KANNENBERG	Alice		Bank of Spring Green	Mortgage 429657	Feb. 1979	14	8:30	AM	850 137	Pt: Lots 4,5,6,7, Blk 27 Vil. Spring Green
_KALDENBERG	Gladys A. Kathleen M.		Clarence Koch, etux Western Federal Savings	W. Deed 429707	Feb.	14	10:40	АМ	861 137	Pt: $SW_{\mu}^{1}SE_{\mu}^{1}$ Sec. 2, TllN, R5E, Vil. North Freedom
KALKA	George M.		and Loan Association	Mortgage 429812	Feb 1979	16	9:42	_ AM	923 138	Pt: SW4SW4 Sec. 34, Tl3N, R6E
KAST, Etal	John G.		Farmers and Merchants Bank	Mortgage	Feb.	23	8:30	AM.	157	w/exc Lot 10 Blk 15 Clark's Second Add. City Reedsburg
KALINOWSKI	Jan	Veronica	Mark W. Olsen, etux	429852 _WDeed	1979 Feb	26	9:30	AM	138 235	Lot 25 Blk 2 Victory Height Add. City Baraboo
KASSNER	John A. John E.		George L. Staas, etux	429847 W. Deed	1979 Feb.		8:30	AM	138 225	Pt: Gov. Lot 6 Sec. 17, TION, R7E Tn. Merrimac (Lot 29 Plat of Summer Oak Coves, etc.)
CALDENBERG	Herman	LaVina	Stephen M. McLennan, etal	429904 W. Deed	1979 Mab.	•			138 29 <b>6</b> 5	$W_{2}^{1}SW_{4}^{1}$ & $SE_{4}^{1}SW_{4}^{1}$ Sec. 33, T9N, R3E
The second secon	Frances A.			430029	1979	Ī -			138	Pt: S <sup>1</sup> / <sub>2</sub> SW <sup>1</sup> / <sub>4</sub> Sec. 34, Tl3N, R6E
KALKA	George F.		Bank of Wisconsin Dells The Federal Land Bank	Mortgage 430160	_Mar. 1979		8:30		478 _138	Sec. 27-9-5. Pt. SW $^{\frac{1}{4}}$ SW $^{\frac{1}{4}}$ ; Sec. 26; S $^{\frac{1}{2}}$ NE $^{\frac{1}{4}}$ SEC. 27-9-5. Pt. SW $^{\frac{1}{4}}$ NN $^{\frac{1}{4}}$ , Sec. 3-8-5.
KAUFMAN	Clifford B. Frances A., Ka	thleen M.	of Saint Paul	Mortgage 430184	Mar. 1979	14.	1:40	PM	- 138 - 659 - 138	Sec. 27-9-5. Pt. $SW_{+}^{1}NW_{+}^{1}$ , Sec. 3-8-5.
KALKA	George M., Geo	1	Bank of Wisconsin Dells	Assign.L.C.	Mar. 1979	1	8:30	MA		Reel 138 Image 319
KATZNER	Gerald J.	Peggy J.	Wilbur Capener	Mortgage	Mar.	16	2:35	PM	732	Pt: NW <sup>1</sup> / <sub>4</sub> NW <sup>1</sup> / <sub>4</sub> Sec. 2, Tl2N, R7E
KARSTETTER	Edna L.	Lloyd P.	Michael T. Cummings, etux	430310 Land Contr.		22	2:00	PM	138 881	Pt: $NE_{\mu}^{1}SE_{\mu}^{1}$ Sec. 3; Pt: $N_{2}^{1}SW_{\mu}^{1}$ Sec. 2; $SW_{\mu}^{1}NW_{\mu}^{1}$ Sec. 112N, R3E; Pt: W3/4SE $_{\mu}^{1}NW_{\mu}^{1}$ Sec. 2, T12N, R3E
KANNENBERG	Janet John M.		Paul H. Durst, etal	430434 Q.C.Deed	1979 Mar.	9   28	3:35	PM	139 87	Pt: $SW_{4}^{1}NE_{4}^{1}$ & Pt: $NW_{4}^{1}SE_{4}^{1}$ Sec. 3, T1ON, R3E
KANNENBERG, Est.	Albert	A LEEF PROPERTY AND APPLICATION APPLICATION AND APPLICATION AP	Lester Woolever	430473 Farm. Lease	1979	9	1:00		319	Land in Sec. 7 & 18 T13N, R3E Town LaValle
end hands and make the property the control of the second	e a man and annual state of the			430562 W. Deed	1979		10:20		139 257	Pt: Lots 3 & 4 Blk 5 Vil. Baraboo
KARLL	B. H. John A.		Alberta J. Canepa Builder	430651	1979		]		139	Pt. Gov't. lot 6 Sec. 17-10-7 Town Merrimac bei
KASSNER	John E. Frances A.		Johnson Contracting and/	W.Deed 430732	Apr. 1979		11:30	1 .1	139 496	Lot 41 Plat Summer Oak Coves, etc.
KALKA .	_George F.	A SON Chiam control control to the second of the control of the co	Bank of Wisconsin Dells	Mortgage 431300	Apr. 1979	12	8:30	AM.	496 _140	Pt. S2SW4, Sec. 34-13-6.
KANE	Amandanian maadaa ahaa ahaa ahaa ahaa ahaa ahaa ah	Linda Jo	Moore's World Foods, Inc.	Mortgage	May.	.7.	8:30	AM	381	Wi lots 7 & 8 Blk. 21 Orig. Plat Vill. Sauk Ci
KAUFMAN	Clifford B.	and consider 2 to the foresteened as the separate of a consideration	Kenneth O. Hornung, etux	Land Cont.	1979 May	_9_	2:25	PM.	_526	$S_{2}^{\overline{1}}NE_{4}^{1}SE_{4}^{1}$ , Sec. 27; $S_{2}^{1}NW_{4}^{1}SW_{4}^{1}$ ; $SW_{4}^{1}SW_{4}^{1}$ & pt. $NE_{4}^{1}SW$ Sec. 26-9-5. Pt. $SW_{4}^{1}NW_{4}^{1}$ , Sec. 3-8-5.
KASISKA	Betty	Roger E.	State of Wisconsin, Dept. of Veterans Affairs	1		14	12:15	PM.	_140_ _656_	Lots 6,7 Blk. 4 W.T.Kelsey's Add. Vil. Prairie
KAUFMAN	Clifford B.		Farmers & Citizens Bank	431521 Mortgage	1979 _May_	15_	11:15	_MA	140 687	Pt. $SW_{\frac{1}{4}}^{\frac{1}{4}}NW_{\frac{1}{4}}^{\frac{1}{4}}$ , Sec. 3-8-5. $S_{\frac{1}{2}}^{\frac{1}{2}}NE_{\frac{1}{4}}^{\frac{1}{4}}SE_{\frac{1}{4}}^{\frac{1}{4}}$ , Sec. 27; $S_{\frac{1}{2}}^{\frac{1}{2}}NW_{\frac{1}{4}}^{\frac{1}{4}}$ ; pt. $NE_{\frac{1}{4}}^{\frac{1}{4}}SW_{\frac{1}{4}}^{\frac{1}{4}}$ , Sec. 26-9-5.
KALEPP	Karen A.	Ronald R.	United States of America, Farmers Home Administration	431930	1979 May	วา	3:30	PM	141 427	Pt. $SW_{\frac{1}{4}}^{\frac{1}{4}}$ ; $NW_{\frac{1}{4}}^{\frac{1}{4}}NW_{\frac{1}{4}}^{\frac{1}{4}}$ ; pt. $S_{\frac{1}{2}}^{\frac{1}{2}}NW_{\frac{1}{4}}^{\frac{1}{4}}$ , Sec. 23-1
•	•			432145	1979				141	Lot 4 Blk. 1 Prairie View Acres loc. SETSET.
KAUL, etal	John R.	Lenice V.	Virginia L. Williams	W.Deed 433345	June 1979				143	Sec. 1-8-3 Town Spring Green. Lot 15, pt. lot 16, Blk. 1, William T. Kelsey'
KAHL	Edith B. Bernice E.	Raymond F.	Daleen Heffron, etal	Land Cont. 433504	Aug. 1979	9	9:30		144	Add. Vill. Prairie du Sac.
KANE	John M	Rosele M.	Farmers & Citizens Bank	Mortgage 434185	Aug. 1979	9)	8:30		145	Lots 15 & 16 Blk 14 Turner & Grubb's Add. Sauk
KAÉPPEL		Robert J.	Nancy L. Danner First Federal Savings and	W. Deed 434455	Sep 1979		3:07	PM	145	NISELUSWI Sec. 1, TIIN, R3E, Tn. Washington
KAVALĖ	Kathryn M.	I MA ME DE ANNO DE SEE MANAGEMENT MANAGEMENT MANAGEMENT DE LE C. M	Loan Association of Madiso	n Mortgage	Sep. 1979	18	9:50	MA	529 145	Pt. lots 2 & 3 Blk. 33 Orig.Plat Vill. Sauk Cit
KAJI	James H.	C SAME AND AND A S ST SAME AND AND ASSESSMENT AND A	Chester Lee Miller, etux	434525 Satn.	Sep.	20	1:10	PM .	641	Volume 234 of Mortgages on page 225.
KAUFMAN, Estate	Hulda by Per.	Rep.	Dale C. Kaufman, etux	434530 Per.Rep.Dee	1979 1 Sep.	20	2:10	PM		Volume 234 of Mortgages on page 225. Shwitset; Shset Sec.27; Netnet Sec.34, T9N, R5E; NWLSWL Sec.4; Selset Sec.5, T8N, R5E.
KAMI.A		Loretta M.	John M. Langer	434565 W.Deed	1979		11:05		145 691	Pt. lot 5 Blk. 22 City Baraboo form. Adams.
KALEPP, etal	Karen A.	Ronald R.	Wis. Dept. Agriculture.	434672 Farm Pres.	1979 Sep	<b>2</b> 8	8:30	AM	145 8ho	Pt. Waswi, Sec. 23, Tl2N, R3E. Pt. Swi, Sec. 23 Sanwi; Nwinwi; Saneinwi, Sec. 23, Tl2N, R3E et
	John A.	TOMMEN IN		434702	1979				145	11 1 1 1 1 1 1 1 1 1 1 1 1 1 1 1 1 1 1
KASSNER,	John E.		John E. Kassner, etal Wel The Federal Land Bank	434716	1979		3:45		145	Iots 20,21,22,23 Summer Oak Coves Town Merrimac SZNW4SW4; SW4SW4; Pt. NE4SW4, Sec. 26; SZNE4SE
KAUFMAN, etal	Clifford B.		of Saint Paul	Mortgage 434769	0ct.		10:20	AM	146	Sec. 27, T9N, R5E. Pt. SW市NW市, Sec. 3, T8N, R5I
KARSTETTER	Dennis John A.	Susann	State Bahk of Cazenovia	Mortgage 435030	0ct. 1979	] ∶2	8:30	AM	33 146	Pt. $SE_{\mu}^{1}NW_{\mu}^{1}$ , Sec. 29, T13N, R3E Tn. LaValle etc.
KASSNER	John E.	- 1	Michael F. Graper, etux Richland Center Federal	W. Deed 435248	0ct. 1979		1:45	PM		Pt. Gov. Lot 5 Sec. 17, TlON, R7E, Tn. Merrimac Pt. $SW_{\frac{1}{4}}^{\frac{1}{4}}NE_{\frac{1}{4}}^{\frac{1}{4}}$ Sec. 7, T8N, R3E. Lot 29 & 30 Blk 9
KAISER	Joseph F.,Jr	. Susan	Savings and Loan Associati	on Mortgage	Oct.		8:30	AM	761	W.W. Kitchens East End Add. Vil. Lone Rock
KAMENICK	Carol L. Duane T.		The Baraboo National Bank	435392 C.R.E.S.Agt	1979 • Oct		2:30	PM	147 24	Lot 7 Blk 3 White Pine Sub.
KAMMERÚD	. —— no special a si cana di a	Ruth	James O. Slezak	W. Deed	1979 Nov		11:30	AM		Undivided 1/10 int. in Lots 26 & 27 Block 3 Victory Heights City Baraboo
KALLIN	Alexandra H.	Stanley M.	Famers and Merchants Bank	435508 C.R.E.Agt	1979 Nov.		8:30	'	147 206	Waswaswa Sec. 21. Tl2N. R5E
KASEMODEL	Delores L. Delmar L.	Scott J.	Farmers & Citizens Bank	435591 C.R.E.S.ag	197	<b>∮</b> •			147	Lot 28 Plat of Camp Lake Wisconsin Tn. Merrima.  & Pt. Gov. Lot 2 Sec. 36, Tlln, R7E
man alla, dila major da simulandaria ir ndi ambittapo mettadaria metta melandaria metta melandaria metta metta	e Allestantingensk konspirit skalde i er ogske e Printingensk yn motovolske (organisesk em	where the manifestation describes are to the second of the		435810	1979		1	1 1	147	
KARAUS	J Jerome	Norma R.	Bank of Wisconsin Dells	Mortgage 435981	Nov :		4:20	-	7 ):77	Pt $NE_{ij}^{1}SE_{ij}^{1}$ Sec 28 T13N R6E Vil Lake Delton Reel 130, Image 105. Reel 130, Image 107.
KARAUS	J. Jerome	Norma_R	Bank of Wisconsin Dells State of Wisconsin Depart-	Asgmt.L.C. 436023	Nov.	28	8:30	AM	939 148	Volume 373 of Deeds on page 270.
KAUTZER	Keith L	Patricia A	ment of Veterans Affairs	Mortgage			11:40	MA (	58	Pt $SE_{\mu}^{1}SW_{\mu}^{1}$ Sec 3, Tl2N, R4E

FAULTLESS RECORD INDEX

DO LOCATE NAME BY REFERENCE TO KEYTABLE IN FRONT OF THIS SECTION.

FAULTLESS RECORD INDEX	GRANTOR			1	DATE	OF R	RECEPTION	N I		
SURNAME	GIVEN NAMES A TO K	GIVEN NAMES L TO Z	GRANTEE	1. NO. OF INSTRUMENT 2. KIND OF INSTRUMENT	T. MONTH	DAY	HOUR	PART OF DAY	1. BOOK 2. PAGE	DESCRIPTION OF LANDS
KARAUS	J Jerome	Norma R	Bank of Wisconsin Dells United States of America	436106 Mortgage 436215	1979 Dec 1979	4	8:30	AM	148 218 148	Pt NE <sup>1</sup> <sub>4</sub> SE <sup>1</sup> <sub>4</sub> Sec 28 Tl3N R6E Vil Lake Delton Lot 63 Lubec Meadows Second Add Vil Prairie du Sac
ATZMĄN	Bernard K		Farmers Home Administration State of Wisconsin Depart	n Mortgage	Dec 1979	10	3:30	PM	372	in SW\(\frac{1}{4}\)NW\(\frac{1}{4}\) Sec 1-9-6  Pt Lots 4 & 5 Blk 2 Kingsley Sub in N\(\frac{1}{2}\)SW\(\frac{1}{4}\)
AUFMAN	Francine D	Willis R	ment of Veterans Affairs	Mortgage 436547		13	1:55	P	461 148	Sec 16 T13N R6E Vil. Lake Delton
ALB	Jeannie K	_Peter_W	Victor P Kalb	W Deed 436671		2	11:30		149	Pt $W_{2}^{1}NE_{4}^{1}$ Sec 31 T12N R5E & $SE_{4}^{1}SE_{4}^{1}$ Sec 30 T12N R5E
KATZ	Judy A	Raymond J	Kenneth A Rhenborg, etux	W Deed 436986	1980		8:30	***************************************	149	Lot 13 Heron Add Lake Redstone Sub, etc
KALLIN	Alexandria	Stanley M Shirley A	Wisconsin Finance Corp	Mortgage 437809	Jan 1980	28	9:45		150	$W_{2}^{\frac{1}{2}}SW_{\frac{1}{4}}^{\frac{1}{2}}SW_{\frac{1}{4}}^{\frac{1}{2}}$ Sec 21 Tl2N R5E
KALDENBERG	Corinne_M	Victor	Ival Schellenberger, etux General Telephone	Mortgage 437837 Esmt	Mar 1980 Mar	manazoni	8:30	AM	947 151 42	Pt Land in Sec 7 TllN R6E
KAISER, Etal	Carrol F	. ACCRECATION CONTRACTOR AND CONTRACTOR AND AND AND AND AND AND AND AND AND	Company of Wisconsin	438174 Amend. Restr. Cov.		ANTONIO CONTRACTOR ANTO	12:35		151	Pt NE <sup>1</sup> <sub>4</sub> NW <sup>1</sup> <sub>4</sub> & W <sup>1</sup> <sub>2</sub> NW <sup>1</sup> <sub>4</sub> NE <sup>1</sup> <sub>4</sub> Secl TION R4E Tn Honey Creek
KARSTETTER, Etal	Edna L.	Lloyd P.	Dennis Schommer, etal	438193	1980	'	11:30		562 151	$SE_{\frac{1}{4}}^{\frac{1}{4}}SE_{\frac{1}{4}}^{\frac{1}{4}}$ Pt. $NE_{\frac{1}{4}}^{\frac{1}{4}}SE_{\frac{1}{4}}^{\frac{1}{4}}$ Sec 35 Pt. $NW_{\frac{1}{4}}^{\frac{1}{4}}SW_{\frac{1}{4}}^{\frac{1}{4}}Sec 36$ , T13N,R1
KASTEN	Fred W.	Leona	Sam Vander Galien, Jr., etux	438327 Land Contr	1980 Apr.	8	10:35 8:30	AM AM		Pt. NWLSEL Pt. ESSWL Sec.15, Tlln, R7E Pt. NELSWL & SELSWL W/except.; NWLSEL & SWLSEL, WES
AMRATH	Iola .	Lloyd	Ronald L. Kamrath, etux General Telephone	438397	1980		er Ann e e	-	151	SE <sup>1</sup> Sec 2, T9N, R5E, etc.
AUFMANN, Etal	Clifford B.	\$ 1 ft city and and the city course and accommon and continues and city accompany of	Company of Wisconsin	Esmt 438407	Apr. 1980	21	12:0		M 930 151 939	Pt. $NE_{\overline{1}}^{1}SW_{\overline{1}}^{1}$ & $SW_{\overline{1}}^{1}SW_{\overline{1}}^{1}$ & $SE_{\overline{1}}^{2}NW_{\overline{1}}^{1}SW_{\overline{1}}^{1}$ Sec 26, T9N, R5E Pt. $NE_{\overline{1}}^{1}SW_{\overline{1}}^{1}$ & $SE_{\overline{1}}^{1}SW_{\overline{1}}^{1}$ ; $NW_{\overline{1}}^{1}SE_{\overline{1}}^{1}$ & $SW_{\overline{1}}^{1}SE_{\overline{1}}^{1}$ , $W_{\overline{2}}^{1}SE_{\overline{1}}^{1}SE_{\overline{1}}^{1}$ Sec 2,; $E_{\overline{2}}^{1}NW_{\overline{1}}^{1}NE_{\overline{1}}^{1}$ & $W_{\overline{2}}^{1}NE_{\overline{1}}^{1}NE_{\overline{1}}^{1}$ Sec 11 T9N, R5E Tn. Tr
AMRATH	Iola	Lloyd		Rel.Gift Ta	1980		· - · ·	AM	939 <b>FIL</b> ED	
KALEPP	Karen	Ronald	Agristor Leasing	Fin. St 107993	Apr 1980	24	8:30	1	FILED	2 Harvestores & Unloaders NWHSWH Sec 23-12-3
KALEPP	Karen	Ronald	Agristor Leasing United States of America	Fin.St. 438526	Apr 1980	24	8:30		152	Pt SWL Sec 23, WLNWL, SINELNWL, pt SINUL Sec 23.
KALEPP	Karen A	Ronald R	Farmers Home Administration	438674	1980		2:00	PM	185 152	Tl2N,R3E, pt W2SW4 23-12-3
ASTEN	Fred W.	Leona	The Baraboo National Bank	438677	1980		2:30		441 152 444	Reel 151 Image 595
ASTEN	Fred W.	Leona M.	The Baraboo National Bank	Mortgage 438768	May 1980	8	2:30		152	Lot 4 Blk 5 Victory Heights Add. City Baraboo
ALDENBERG	Anthony G. Carol L.	Rita G.	Duane A. Behnke, etux	W.Deed 438969	198	b i	10:45		588 152	Pt. SE中N中, Sec. 2-11-5 Vill. North Freedom.
ASDORF	Dean C.		Community Development	439074	1980	28	_		897 153	Reel 118 Image 131
ASDOŘF	Dorothy E.	Todakerdenanti maankantitussak maa isa oo di sidaminishkalidantiiniiniiniiniiniinii	Auth. of the City Baraboo	439296	June 1980		9:45	AM	153	Lot 5 Blk 13 Moore & Drown's Add. City Baraboo Lot 85 First Add. John Hoppe Sub. in SE4SW4 &
ALEPP	Kim G.	Margo M.	The Baraboo National Bank The Federal Land Bank of		1980	"	3:00	PM	153	SWHSWH Sec 26, Tl2N, R6E, City Baraboo
ALEPP	Karen	Ronald	_Saint_Paul	Mortgage 440012	July 1980		9:15	AM	154	Pt. Waswi Sec 23, Tl2N, R3E
KANNENBERG	Alice	e and an administration of the minimum and the second annual annual and	Sauk County Housing Auth. Richland Center Federal	Mortgage 440049	July 1980		3:10	PM	154	Pt. Lots 4,5,6,7 Blk 27 Vil. Spring Green
AHLER	Janet M.	Lyle W. Ja	Savings and Loan Assoc.	Mortgage 440098	July 1980				577 154 644	Pt. Lots 8,9,10 Blk 11 Orig. Plat City Reedsburg  NW 1 SW 1; SW 1 NE 1 Sec. 8; NE 1 SE 1 SE 1 NE 1; SW 1 NE 1;
AST	George M.	Mary E.	Jerry G. Kast, etux	Land Contr	1980		10:30	AM (	154	Sec. 7, TION, R3E $NW_{4}^{1}SE_{4}^{1}$ ; Pt. $E_{2}^{1}SW_{4}^{1}$ ; Pt. $SW_{4}^{1}NE_{4}^{1}$ Sec 6, TION, R3E.
AST, Est.	M de pagner era naturansakkadattarratkera kanan ratikadratka ana ana ar anta ar ana	Mary E.	George M. Kast Richland Center Federal	440146 Abr.Ord Sum. Sett. 440157	Aug. 198	1	3:45	II.	721 154 735	Vendors Int. L.C. Reel 154 Image 644 Unit 1 Park Place Condominiums in SE4SW4 Sec 2-12-4, City Reedsburg
AHLER	mode analysis and the transfer and the second that the transfer and the second	Sarah M.	Savings and Loan Associati	440183	1980	[		AM	154	
ASISCHKE	John A.	Robert	Robert K. Downs	Satn. 440491	Aug. 1980	b	8:30		777 155	Volume 265 of Mortgages on page 65 Th. Merrimac
ASSNER	John E. Judy		Ed Johnson, et al	W. Deed 440577	Aug. 1980		***************************************		155	Lots 38,39 42 in Gov. Lot 6 Sec. 17, TlON, R7E/
AMIA, Etal	John A.	e mano na mai na mananana na matao e tahana may ne e de ger e e	Thomas Ritzenthaler, etal	Esmt. 440579	Aug. 1980		2:30	PM	155	Lots 7 & 8 Fox Hill Est. Tn. Baraboo
ASSNER	John E.	ACTION AND AND AND AND AND AND AND AND AND AN	Sauk County	ଷ୍ଟC.Deed 109308	Aug. 1980	25	3:25	PM		Pt. Gov. Lot 5 Frac. Sec. 17, TlON, R7E, Tn. Merr Harvestore Equipment Automation, etc. loc.
CALEPP	Karen	Ronald	FMC Finance Corporation	Fin.St. 441 <b>3</b> 24	1980		8:30	AM	156	NWTSWT, Sec. 23, T12N, R3E. Volume 224 of Mortgageson page 338
ASIMATIS	John	a	Albert H. Gay, etal	Satn. 441661	0ct. 1980		8:30		157	Pt. $NE_{\frac{1}{4}}^{\frac{1}{4}}NE_{\frac{1}{4}}^{\frac{1}{4}}$ Sec 29, Tl3N, R6E, etc.
ATZ, etal		Pauline	Gertrude Sadoff	Q.C.Deed 441978	0ct. 1980		2:20		364 157	Lot 7 Blk. 1 Bluff View Add. City Baraboo.
ARSTETTER		Mariel M.	William G. Bletsch, etal	W. Deed 442554	Nov. 1980	4	11:30	AM	794   158	Lot ll Blk l Litchfield Add. City Baraboo w/except $SW_{\frac{1}{4}}^{\frac{1}{4}}NE_{\frac{1}{4}}^{\frac{1}{4}}$ & $SE_{\frac{1}{4}}^{\frac{1}{4}}NW_{\frac{1}{4}}^{\frac{1}{4}}$ Sec. 31; Pt: $W_{\frac{1}{2}}^{\frac{1}{2}}SE_{\frac{1}{4}}^{\frac{1}{4}}$ Sec 31, T13N
ATUIN	Dick D.		Richard Garland, etux	W. Deed 442776	11 TAOO	1 1	8:30		917 159	R4E
CATUIN	Gerloff H. John A.	Phylis N.	Harold F. Leeds, Jr.	Land Contr.	1980		8:30 8:30			Land in Orig. Plat Vil. LaValle Pt. Gov. Lot 6 Sec. 17, TlON, R7E, Tn. Merrimac:
ASSNER	John E.		John L. Ballweg, etux.	Land Contr.	Dec	31	8:30	AM	676	Lots 44 & 45 Summer Oak Coves, etc.
							Office and the second s	and the charles of th		
	The second section of the second seco									•
			·		.,	-				
· · · · ·		· · · · · · · · · · · · · · · · · · ·								•
	Primordinalis of the at 121 of Australian Indicator Applications to	ensum mer kertu zuru u num eusken zer								
							nank malikunikakin sel Massinson nangunak - ekses			
· · · · · · · · · · · · · · · · · · ·	The state of the s	the contract of the contract o		10 to 2 2 200 1/2 2 10 100 00 100 100 100 100 100 100 10					11 1000 AV AMARIA OTT AMARIA 2	
•										

GENERAL INDEX-GRANTOR MILLER CO., MILWAUKEE Y-88384 FAULTLESS RECORD INDEX GRANTOR DATE OF RECEPTION DESCRIPTION OF LANDS GRANTEE GIVEN NAMES GIVEN NAMES SURNAME KIND OF INSTRUMENT 2. PAGE MONTH HOUR **А ТО К** L TO Z 327 225 348176 1966 PT:Lots 1, 2, 3, Block 1, Original Plat of the KINZLER Adeline Earl J. Pullen, etux 48:30 Jan. AM W. Deed Village of Prairie du Sac, etc. Part: Lot 2, Block 25, Original Plat of Sauk 348193 327 1966 Frank H. Haselwander-etux KEEFE, etal Jean Ann Jan. 5 8:30 W.Deed AM \_236 State of Wisconsin Sec. 31, T13N, R6E, Town of Delton Rosabea H. 348866 1966 328 William B. Conservation Commission 3 1:25 PM Lot 30 Block 11 Virgin Pine Subdivision KEATING W. Deed Mar. 274 No of Fraction or Lot 4 Sec. 22, T9N R6E 349216 1966 328 W.\_Deed\_ KELTER Werner F. 602 velyn Franz\_Wyttenbach Mar. 29\_1\_2:20\_PM Part SE Corner of NE4SE4 Sec. 2, T9N, R6E. 349322 1966 234 Marlene K KIRCH Joseph L. Alice M. Kelly Mortgage Apr. 1966 234 Lot 3, Block "D", Carlyn Addition to the Village 349376 Kelter, Etal Apr. 11 8:10 AM Patricia C. Bank of Prairie du Sac Mortgage :396 of Prairie du Sac. 349468 1966 234 469 KIRCH Joseph L. Marlene Alice M. Kelly Part: SE Corner of NE SE Sec. 2, T9N, R6E. 19 18:30 AM. Mortgage\_ Apr. 349515 1966 329  $E_{2}^{\perp}$   $E_{2}^{\perp}$ ,  $NW_{4}^{\perp}$   $SW_{4}^{\perp}$  Sec. 34, TllN, R6E. Wisconsin Telephone Co. Mamie KEITEL 21 1:30 PM Easement Apr. Patricia J. 349675 1966 234 Russell D. Baraboo National Bank Mortgage 2 1:20 PM KIMPFBECK 637 Lots 1 and 2, Block 3, Victory Heights Add-Baraboo. 349850 1966 329 Carl Jerry Moon, etal 514 Lot 9. Black 2, Willage of Merrimac. KIRCHSTEIN 12 9:15 RM Affidavit May 329 503 349840 General Telephone Company 1966 Part:  $NE_{4}^{1}$   $NW_{4}^{1}$  Sec. 3, TlON, R6E. Mamie KEITEL May |12 | 8:30 AM of Wisconsin Easementd Mildred E. Maurice Part Lot 8, Block 3, English' Addition to the 329 349916 1966 KENT 17 | 3:25 PM W.Deed \_582 City\_of\_Baraboo. Robert A. Coome, etux Part Lot 1, Block 4, Ellenwood & Stone's Add. to 1966 329 350050 KELLNER Dorothy Alice Albert L. Geffert, etux. City of Reedsburg. (Part SE4NW4 Sec. 9-12-4.) W. Deed 27 9:30 AM 701 May 350168 1966 235 Part NWANWA Sec. 6, T8N, RLE. Town of Spring Green. Farmers State Bank-SpGr. KEMPTHORNE Dr. Gerald C. 3 | 8:30 AM Mortgage June .330 Pt: SE NW Sec. 33, Tl2N, R5E. 350216 1966 330 KISTLER Corine R. Paul E. Earl Schluter, etux W.Deed <u>June</u> 137 Long Clara Isabel Celia, Marie, Eulalia, Patricia, Rev. Leroy B-Sister Raymond 330 202  $E_{\frac{1}{2}}^{\frac{1}{2}} NE_{\frac{1}{4}}^{\frac{1}{2}} Sec. 16, T10N, R3E; S_{\frac{1}{2}}^{\frac{1}{2}} NE_{\frac{1}{4}}^{\frac{1}{2}}; N_{\frac{1}{2}}^{\frac{1}{2}} SE_{\frac{1}{4}}^{\frac{1}{4}};$ 350259 1966 Norbert Nelson, etux KEEGAN, Etal Part NEANEA; NWANEA Sec. 17, All Tion, R3E. IO 8:30 AM Agmt. June 1966 330 Part NW4SE4 Sec. 18, TlOW, R3E; NW4 NE4 Sec. 17, 35026**1** KEEGAN, Estate Delia Irene Haas, etal June 10 8:30 AM 213 TION, R3E. Cert.-Heir. 350265 1966 330 W. & F. Jdt. June 10 8:30 AM Clara M. Keegan KEEGAN, Estate John L. 221 See Record  $E_{2}^{1}$  NE $_{4}^{1}$  Sec. 16, Tlon, R3E;  $S_{2}^{1}$  NE $_{4}^{1}$ ;  $N_{2}^{1}$  SE $_{4}^{1}$ ; NW $_{4}^{1}$ NE $_{4}^{1}$ ; 1966 330 350267 231 Sister Raymund Maureen Ke KEEGAN Norbert Nelson, etux W.Deed June 10 8:30 AM All Sec. 17, Tion, R3E; Part NE NE Sec 17-10-3. Ez NE Sec. 16, Tion, R3E; Sz NE S; NE Sec. 16, Tion, R3E; Sz NE Sec. 16, Tion, R3E; Sz NE Sec. 16, Tion, R3E; Sz NE Sec. 16, Tion, R3E; Sz NE Sec. 16, Tion, R3E; Sz NE Sec. 16, Tion, R3E; Part NE Sec. 17-10-3. Clara, Marie, Rev. LeRoy B. Cecelia, Isabella J. LeRoy, Eulalia 350268 1966 All Sec. 17, Tion, R3E; Part NE4NE4 Sec 17-10-3. KEEGAN, Etal Norbert Nelson, etux June 10 8:30 AM W.Deed 330 350705 W.Deed 1966 Lot 11, Part Lot 10, Block 1, City of Baraboo, Ruth Roger S. 8 11:00 PM 612 KEITH Lawrence Vignali, etux July Formerly Adams. 1966 .350740. ...640. Cert. of Term. July !12\_!\_9:30.IAM! Lot 9 Block 3 City of Baraboo formerly Adams KINGSFORD Estate Albert\_S. Emma B. Kingsford, 1966 .330 .35081.7.. 718 W. Deed KINGSFORD, By Atty \_3:00 PM Emma\_B Wilbur L. Johnsen, etux July Lot\_9k\_Block\_3,\_City\_of\_Baraboo,\_formerly\_Adams. 331 351370 Irene 1966 8:00 AM KESLER Arthur H. Mary Louise Higley W.Deed 17 ..597\_ Lot 34, First Addition to Hiawatha at the Dells Aug•\_ 1966 ...332 .351494 KIEFFER 2:35 PM Helen H. Raymond C. John C. Darrow, etux . ot 10 Luebke's Addition to City of Baraboo W.Deed Aug 351524 1966 -332 Lot 5, Lazy Acres Subdiv. Town of Merrimac. Part Lot 3 Block 6, Part Lot 2 Block 6, im KIRNER Donald George Hall W.Deed 351551 -26 First National Bank and 236 566 26 3:20 PM KIEFFER Skupniewitz's Subdivision, City of Baraboo.
City of Reedsburg. (SE4NW4 Sec. 9, Tl2N, RLE.) ETC Helen H. Raymond  $\mathtt{C}_ullet$ Trust Company of Baraboo Mortgage Aug. 332 351873 1966 KELLNER Albert L. Geffert, etux Dorothy Alice 21 1:20 PM 361 Sept. Part Lot 1, Block 4, Ellenwood & Stones Add. W.Deed 332 1966 .351888 384 22 5:00 PM Part Lots 1, 2 &3 Block 9, City Baraboo; For.Adams. KEHOE, Ptff. Lillian P. Lawrence F. Kehoe Dfdt. Sept. 351895 332 ~1966 3:10 PM 402 KIEFFER Edward J. Borski, etux Lot 10 Block 20, City of Baraboo, formerly Adams. Elizabeth W. Deed 23 Sept. 352018 1966 332 KELLNER Norbert A. Lawrence L. Durst 30 9:00 AM 562  $NW_{\frac{1}{4}}$ ;  $SW_{\frac{1}{4}}$   $NE_{\frac{1}{4}}$  of Sec. 31, TllN, R3E. Cont int Sept. 352441 333 312 1966 Lillian P. Lawrence F. Kehbe, Dfdt. Am. Judt. Nov. 1 4:45 PM Part Lots 1, 2, & 3 Block 19, Baraboo For. Adams KEHOE, Ptff. SW4NE4; Part SW Corner NW4NE4 Sec. 11, All in 237 536 352482 1966 Farmers & Merchants Bank Mortgage 4 8:30 AM T13N, Rue: Part SwasEa Sec. 2 T13N, Rue, ETC.... KIELY Genevieve P. Vincent W. Nov. 333 605 352719 1966 22 9:30 AM Jdt-Sum.Set Part SW4SW4 Sec. 35, T12N, R6E; KENNEDY, Estate William J. Viola S. Kennedy Nov. 352740 1966 -333 KEMP, Estate By ExecJohn F. ot 12 & the N's Lot 11 Blk 9, Orig Plat Dale L. Miles, etux Exec.Deed Nov 630 Lot 5, Block 40, of the Original Plat of the Village of Sauk City, excepting the West 52 feet thereof. 353150 11966 334 Phyllis KIRCHSTEIN Frank H. Jr. Gerald N. Eckstein, etux 30 9925 AM W.Deed 289 Dec. 1967 Pt: NW. NW4 Sec. 1 Tlln R6E, SW4 SW4 Sec. 36 Tl2N R6E 353212 -KIEFFER Pt: NW4 NW4 Sec. 1 TllN R6E SW4 SW4 Sec. 36 Tl2N R6E. William B. J. W. Realty W.Deed Jan. 4 3:05 PM | .340 353351 L.Cont. 1967 334 Armella KIRCHSTEIN Lawrence L. Wayne I. Smith 19 2:30 PM Jan. 459 Lot 6, Block 37, Original Plat, Vil. Sauk City. 1967 .334 353465 Gust 650 335 KIRCHSTEIN 🐣 Pt: SW NE Sec. 2 TION R7E, Etc. W.Deed Jan 7 30 2:00 PM Henry Wandry, etux -353560 1967 Cert. Heir Feb. 7 2:15 PM Walter W. Mattie Kinney, etal 39 Lot 2 Block 3 Henneberg's Add., Vil. LaValle KINNEY, Estate 353628 1967 239 KINNEY. Archie J. Feb. Walter W. Kinney, etux: Satn. 10 11:55AM -36<sup>°</sup> Volume\_110 Mortgages on page 328 .335 353629... 1967 Q.C.Deed Feb. 353630 1967 119 Lot 2 Blk 3, Henneberg's Add to Village of LaValle Eleanor Robert E. KINNEY 10 | 11:55 AM Thomas E. Kinney 353630\_ 335 10 11:55AM KINNEY MattieFeb. .120 Lot 2, Blk 3 Henneberg's Add to Village of LaValle Thomas E. Kinney ହ∙C•Deed଼ Hattie 1967 353632 335 KINNEY Feb. 110 11:55 AM 122 Lot 2 Blk 3, Henneberg!s Add to Village of La Valle Fred Thomas E. Kinney Q.C.Deed .353633. 1967 Gladys M. KINNEY 0.C.Deed 353840 Feb. Archie J Lot 2 Blk 3. Henneberg's Add to Village of LaValle Thomas E. Kinney 1967 335. W.Deed KINCADE Annette Ralph K. Devore, etux Feb - 28 8:30 AM Lot 1 Blk-3-Young, erry&-Stewart's Add City Reedsburg .371.... 239. 354084 1967

Mortgage | Mar. | 22 | 8:30 | AM |

\_\_hoh \_ Lot-2, Blk 3, Hennebergs Add to Village of La Valle

KINNEY

Thomas E.

State Bank of Cazenovia

## GENERAL INDEX-GRANTOR

FAULTLESS RECORD IN DATE OF RECEPTION 1. BOOK . NO. OF INSTRUMENT DESCRIPTION OF LANDS GRANTEE GIVEN NAMES GIVEN NAMES 2. PAGE SURNAME . KIND OF INSTRUMEN MONTH HOUR 354186 1967 336 KINLEY John R. Marshall O. Alexander, etux W. Deed Mar. 31 8:30 AM Part Lotli, Sugar Bowl Retreat
Part NE SE Sec. 2, T9N, R6E; The S 34 ft. Lot
1 Block 41, Original Plat, Vil. Sauk City. 22 239 354200 1967 Marlene Farmers & Citizens Bank KIRCH Joseph L. 3 2:40 472 PM Mortgage Apr. Harriet E. 354210 336 1967 KESSENICH Arnold Joseph L. Kirch, etux 55 4 10:45 AM S Bl ft. Lot 1 Block 41 Vil. of Sauk City. W.Deed Apr. 336 561 354686 1967 Q.C.Deed 8 May 11:10 AM Fredonia A. William O. Powell, etux KINNEE NE NE Sec. 5 TION R3E; lying North of Highway Arlene 354835 1967 240 Lot #200 Hiawatha Sub Village of Lake Delton KISSACK Charles Farmers & Merchants State/ 275 NE SEL Sec. 30, T12N RSE. Mortgage May 240 Pt: Lots 4 & 5, Blk 57, Village of Delton, (formerly .354984 1967 Norris, now Mirror Lake) Pt: NE SW4-Sec. 21-T13N ROE Pt: Lots 4 & 5, Blk 57, Village of Delton (Formerly KENT Lugene\_L. Mildred F. The Baraboo National Bank Mortgage. May\_ 25\_11:15. MA! 424 Wisconsin Department of \_354985.. 1967 240 Mortgage 355204 W.Deed 426 337 KENT Eugene L. Mildred E. Veterans\_Affairs May-1967 Norris, now Mirror Lake) Pt: NE SW4 Sec. 21 T13N R6E 25-11:15 AM : Lynn A. Clark, etal KIELY Genevieve P. Vincent W. 12 8:30 AM 334 June Part NWANE SWANE Sec. 11, T13N, RAE; Jewell L. \_35537.9\_ 1967 -240. International Homes, Inc. KEITH Howard Jr. 23 8:30 AM Lot 35 in Falcon Add to Lake Ledstone Sub . etc. Mortgage. June. 736 .337 596 .355452. 1967 Pt: Sec. 7, TllN R7E KELLERMA John L. Fisher, etux Q.C.Deed June lnna NW W Sec. 4, Tl2N, R3E; E SE SE Sec. 32; Ruby Paul 355512 1967 241 KINTZ Mortgage 355521 3 1:55 PM Federal Land Bank July NW4SW4; Part SW4SW4 Sec. 33; All Tl3N, R3E; 108 Katherine L. 241 Bank of Prairie du Sac 5 | 8:15 AM KIEMLE Erwin Mortgage July Part NE 4 SE 4; SE 4 SE 2 Sec. 24, TION, R6E; 121 Paraboo Federal Savings 355585 Pt: Lot 32, First Add to Hiawatha at the Dells. 1967 241 Irene 7 3:00 Lot 33, First Add. to Hiawatha at the Dells KESLER Arthur H. and Loan Association Mortgage July 190 .355617. 1967 338 Leona\_Hull,\_etal KERNAN, Estate Mary\_ 11.1.3:00. Fin.Jdgmt. July... \_19. Lots\_1 & 2, Blk\_4, George\_P. Sanders Add to LaValle 241 355753... 1967 Pt: NE SE Sec. 21 TION ROE Township of Pr.du Sac 331 338 KIEMLE Dietrich S Nancy R. Bank of Prairie du Sac ortgage 356054 July 1967 Evelyn Mayfield KIMBELL 453 Donald A. Grosklaus, etux 9 8:30 AM Lot 1, Block 5, Dwinnell's Add., City Reedsburg. W. Deed Aug. Helen 1967 338 356260 Part Government Lot 7, Sec. 6, T9N, R7E; James Kirchstein, etux KIR'CHSTEIN Frank H. 676 23 | 8:30 W. Deed Aug. Village of Prairie du Sac. etc... Virginia Florence 356274 1967 338 Pt: SE'a NE'a Sec. 8 TION R6E KIETZKE Chester Hilmer Robert H. Schuette, etux W.Deed 23.1:00 PM 691 .Aug. The First National Bank -356460-1967 242 KINGERY Vernon, L. .6.2:30 PM  $Darlene_J$ Mortgage ...356461.... and Trust o. of Baraboo-.Sept -195 Pt Lot. 10\_Blk\_1 City-of-baraboo-formerly-Adams Wisconsin Department of 1967 242 Mortgage. KINGERY Darlene J 199 Pt: Lot10 Blk 1, City of baraboo formerly Adams Vernon I Veterans Affairs Sept 356475 1967 .339 KIRCH Joseph Marlene \_7.|\_8:30.AM 114 Helga\_Hardtke,\_etal Lease .Sept store premises at 634 Water St. Village Sauk City 356543 .339 1967 Tenpt 12 4:00 PM KERNAN, Estate Francis rt.Term.Jt 177 Mary Kernan Lots 1 & 2 Blk 4 George P. Sanford's Add to LaValle .356544. 1967 339 KERNAN, Estate Mary Fin.Jdgmt 356546 \_Sept 1967 179 242 273 Leona Hull, etal 12 4:00 PM Lots\_1\_&\_2\_Blk\_4, George\_P.Sanford!s\_Add-to-LaVall Farmers State Bank of KEMPTHORNE Gerald C., M.D. Maria Spring Green Part NW NW Sec. 6, T8N, RLE, Town of Spring Green Mortgage 13 8:30 AM Sept. 339 240 356613 1967 Sept. 18 8:30 SE4SE4 Sec. 21, T13N, R5E KETTERER W.Deed Armand F. Margaret Anne Frank K. Dean 356762. 1967 339 KEYLOCK, Estate Mary E. Keylock Cert.Term. \_Sept 26 | 4:10 PM 400 Lot 11 Blk 18, Peck's Add to City of Baraboo. --356847--1967 .339-Lot 3 Blk 1 Goodells Sub. of NEW NEW Sec. 5-11-3 Hazel L. KINNEY, Estate dgmt.Sum.Set.Oct. 357039 1967 480 **339** Lot 2 Blk 2 Goodells Sub of NE NE Sec. 5-11-3 Part NW 1 NP 1 Part E NW 1; Sec. 6, Tlln, R3E; William J. Kinney -3-10:30 AM 357039 KINNEY Hazel I. Arnold McCullick, etux W.Deed 17 8:30 AM Part NWW Sec. 5; Pt NENE; Pt SENE Sec. 6 All 11-3 340 357096 F.Jdt. KERN, Estate Albert 20 | 11:30 AM Lot 12, Block 2, Litchfield, now City of Baraboo. Helen Deyhle Oct. 1967 Pt: Fraction 3 Sec. 36-TION R6E; also referred to as 357125 KESSLER Assessor's Lot 26 Assessor's Plat Village of Prairie du Sa Josephine P James K. Laufenberg, 1967 357463 305 Lot 51, Warren Park, an Addition to City of baraboo KIMPFBECK 13 2:30 PM Kenneth. J. Susan M. The Baraboo National Bank Mortgage Nov. 357482 1967 KIRCHSTEIN Armella M. Lawrence W. Evelyn Smith W.Deed . Nov. 14 2:45 PM 441 Lot\_6,\_Blk\_37,\_Sauk\_City.\_ 357839. 1967 .341 Pt: NEW NWW Sec. 3 T10N R6E Etc. KEITEL, Estate Dec. 12 10:30 AM .Edwin\_\_\_ Mamie\_Keitel, Cert.\_Term. ...60. 357908 1967 341 KEITEL Mancey S. Delaney M.Deed\_ Dec. 18 1:30 PM ...116. Pt:\_NR4\_NW4\_Sec.\_3\_TlON\_R6E\_ 357909 W.Deed 1967 Dec. 31,1 KEITEL 117 Pt: No NE NW Sec. 3, TION R6E lancey S. Delanev 357998 1967 341 W-C.P.-F.J 358013 26 2:30 PM Part Lot 4, Block 35, City of Baraboo, For. Adams. Emma B. Harold A. Kingsford, etal dt Dec. KINGSFORD, Estate 222 1967 244 Eva Baraboo Federal Savings & 27 10:00 AM Mortgage Dec. 54 KINNAMON Elgie L. Loan Association Part SE4 SE4 NW4 Sec. 3, Tlln, R6E; 1.968 358128 NE4 SE4; SE4 NE4; NW4 NE4; & NE4 NE4; all in Sec. 341 359 341 KESSENICH W.Deed. Jan. 4 2:40 PM 9, T9N\_R3E.\_\_\_ Helen. Don\_C.\_Wilford, etux.... 358245 Affdt. 11968 17 2:00 He**le**n Jan. PM KESSENICH NW NE , SE NE , NE SE Sec. 9, T9N, R3E; John Kinney, etuk 483 358410 1968 244 Vol. 185 of Mortgages on page 561
State NW4 Nt SW4: All Sec. 21, Tlon, R6E; except parcel of land in QCDeed in V. 205 P. 190. KINZLER Merlin Janet Elmer H. Pilger, etux Satn. 312 Feb Norine Victor 2111 358 358476 1968 Production Credit Assin. KEITEL 6 1:25 PM Feb. Mortgage Ismay 342 358670 1968 W.Deed 358746 10.7 acres of NW cor of NW4 Sec. 18, Tl2N R7E. KEEPERS 178 Glenn Jerome 4. Verthein, etux 20 1:55 PM Feb. 1968 244 KENDRICK 525 2111 661 Pt: NE NE Sec. 32, T12N R5E, etc.

Lots 17 & 18, Block 2, Junge's Rodneydale Sub.
to Vil. Sauk City, Being part SESW 1-9-6; Margaret ings Mtg. Francis Farmers State Bank, Rock Spr 28 | 1:10 PM 1968 358977... KIRCHSTEIN Mar. 20 8:30 AM Frank Jr. Phyllis Herman T. Junge, etux Mortgage 359281 1968 342 KIELER Ann Carroll Ann Carroll Kieler ot 2. Blk 1/1. Orig. Plat. City of Baraboo. 703 343 Dorothy James B. 359385 1968 UNDIVIDED 1/2 Int: Pearl Keilman KEILMAN 19 | 3:50 PM W.Deed. Apr. 87 Lot 10, Block 39, City of Baraboo, for Adams. 1968 Baraboo Federal Savings 359386 245 Apr. 19 Mortgage\_ Pearl and Loan Association-3:50 KEILMAN Lot 10, Block 39, City of Baraboo, for . Adams .

FAULTLESS RECORD-INDEX

<del></del>	FAULTLESS RECORD-INDEX			I	1	I		1		H. C. MILLER CO., MILWAUKEE Y-88757	-
	SURNAME	GIVEN NAMES A TO K	GIVEN NAMES L TO Z	GRANTEE	1. NO. OF INSTRUMENT 2. KIND OF INSTRUMENT	DATE OF		PART OF DAY	1. BOOK 2. PAGE	DESCRIPTION OF LANDS	
	KENT		Robert W.	Eleanor I. Burmeister	Affdt.	1968 Apr. 29	9:20	AM		Being Part NE SE Sed. 9-12-6; Part NECor. SE Sec. 9, T12N, R6E; T11N, R5E;	
	KIRKLAND, Etal	-	Rita Mathews	John E. Bogard, etux	359585 W.Deed	1968 May 3	8:30	MA	-	SEANE Sec. 15 SWAW Sec. 14; NE SWA Sec. 14; ET	С.,
	KEARNEY=	Dureta James		Fred O. Rafeld, etux	359838 W.deed		10:45	MA	343 524	Part NE M Ne Sec. 35, Tl2N, R6E; City Baraboo;	
	KEYLOCK, Incompetent	by Gen.Gdn.	Mary E.	Robert .Hatzinger, etux	359859 Gdn's Deed	1968   May   2   1968	2 1:10	PM	343. 542	Lot 11, Blk 18, Peck's Add to City of Baraboo.	
	ĶIR CH		Sharon J. Walter A.	Farmers & Citizens Bank	359941 Mortgage	May   28	3:25	PM	661.	Lots 4 & 5, Junge's Golden Sunset Acres.	
	KIETZKE	Florence Chester	<b>-</b>	Clinton Stewart, etux	360018 Satn.	1968 June	9:30	AM	246 5 246	Volume 224 of Mortgages on Page 196	
	KENDRICK	Eleanor K.	Peter F.	Baraboo National Bank	360078 Mortgage	1968 June 6	9:15	AM	59	Lot 17, Rolling Meadows Sub., City of Baraboo.	
	KINSMAN	Glenn B.	Tillie M.	Philip Kinsman, etux	360301 L.Cont.	June 21	8:30	MA	344 221	N≥ NE¼ Sec. 32, Tl2N, R3E;	
en malaintelle librother e vie n. malaintelle autropia, vo. al. and autropia political	KINDHART, Estate		Winifred	Harry C. Kindhart	360353 ert.of Term		11:3	MA O	_344 _268	Land in Sec.2, T10N R7E; Lots 11 & 12 Blk 15 Saler Oaks Sub. Kenosha County.	_
	KEMPTHORNE	Guy	Matie	Dr. Gerald C. Kempthorne	360498 W.Deed	1968 July 5	8:30	MA		Lot 16, Ederer Plat, Vil. of Spring Green.	
	KINNEY, Etal	Hattie		Harold A. Firari, etal	360529 W.Deed	1968 July 8	8:30	AM	3144 1445	Part of Lots 6, 7, 8, 9, All Block 3, Henneberg's Addition to the Village of LaValle.	
	KIRCH	Joseph L.	Marlene F.	Sauk City Farmers & Citizens Bank/	Mortgage		3:30	РМ	246 462	Vil.Sauk City, Pt: NEW SEW Sec.2, T9N R6E, Pt:Lot 1 Blk 41, Orig.	Plat
	KIRCHSTE IN	Frank Jr.	Phyllis	Bank of Prairie du Sac	360981 Mortgage	1968 July 30 1968	10:4	d am	247 247 247	Part Lots 3 and 4, Block 1, Steidtmann's Add., Vi Sauk City; Part Lot 2 Blk 1 Steidtmann's AddS.C	•  -
	KIRCH	Joseph L.	Marlene F.	Walter Anlauf	36112 3 Mortgage	1968 Aug. 6	8:30	AM	132	Part No NE4 Sec. 1-9-6;	
	KIRCH		Sharon K. Walter A. Jr	Farmers & Citizens Bank	361164 Mortgage	Aug. 8	8:45	AM	247 173	Lots 15, 16, 17, Block 1, William T. Kelsey's Addition to the Village of Prairie du Sac.	
, .	KILGER	Bonita J. Charles F.Jr.		The Baraboo National Bank	361246 Mortgage	1968 Aug. 13	3 4:00	PM	247 <u> </u>	Pt: Lots 23 & 24. Blk 3 W.H.Jacob's Sub.City-Baral Lot 33, First Add. to Hiawatha at the Dells.	00.
	KESLER	Irene Arthur H.		Baraboo Federal Savings and Loan Association	361290 Mortgage	1968 Aug. 16	1	1 11		Lot 33, First Add. to Hiswatha at the Dells.  Part Lot 32 First Add to Hiswatha at the Dells.	
	KINNEY		Thomas E.	Thomas W. Kinney	361633 Q.C.Deed	1968 Sept. 5	Ì		345 610	Lot 2 Block 3, Hennenbergs Add-Vil. LaValle.	
	KENT		ROBERT W.	Charles W. Hein	361926	1968 Sept. 23	1:25	PM	346 145 346	N 111 ft Lot 9 Blk 3 WHJacobs SubCity Baraboo.	,
÷	KEDING, etal	Eugene		Albert Leverenz, etux	361959	1968  Sept. 21	1	1 1	346 177	Part NW4 SW4 Sec. 9, Tl2N, R6E; Town Delton.	
	KESSLER	Helen E. Hinr	chs	Archie R. Thomas		1968 Oct. 1	8:30	MA	_31 <sub>4</sub> 6	Pt: Assessor's Lot 239, City of Reedsburg	
	KIETZKE, Eţal, Truste	es, Etal, Hil	1	The Baraboo National Bank	362213 Mortgage	1%8 0ct 3	4:15	PM	248	Lots 6,7, & 8, Blk 9, Case's Sub. City of Baraboo	
	KINGSFORD	Joy Harold A.	1	The First National Bank and Trust Company of Barabeo	Mortgage	Nov. 12	2:1		_249	Pt: Lot 4, Blk 35, City of Baraboo, for. Adams.	
	KESKEY	Carol .	Marvin	Mortgage Associates, Inc.	363020 Mortgage	1968 Nov. 20	8:30	M	249 251	Pt: Sec. 36, Tl2, R6E, Pecks Add City of Baraboo	
	KEDING, etc. '	s. James C. James , Grace		Earl W. Hodge, etux	363135 W.Deed	1968 Nov. 2	7 9:10	AM		W는 SW는 Sec. 9 NW는 NW는 Sec. 16 TION REE	
	KEDING, etal	Eugene Earl	Margaret Mary	Earl W. Hodge, etux	363136 W. Deed	1968 Nov. 27	9:10	AM	347 488	W는 SW 4 Sec. 9 NW 4 NW 4 Sec. 16 TI2N R6E	
	KEITEL		Norine	Orl in Trager, etux		1968 Dec. 2 1968	8:30	MA	347 525	Sz NE ; NW 4; Nz SW 4 Sec. 21-10-7; with exceptions	<b>;</b>
	KIVLIN	•	Lois M. Robert V.	Bank of Wisconsin Dells	Mortgage	Dec. 6	8:30	MA		Part S SW Sec. 21, T13N, R6E;	. ¥
The second secon	KEITEL		Norine Victor	Edward Kraemer & Sons Inc		1968 Dec. 11	8:30	MA		Pt: N Sec. 21, TlON R6E.	
	KERRISON	Everett <u>Ann C.Wheeler</u>		Louis H. Gursky, etux	363535 Assign Leas		7 8:30	AM		Apt 2 Building I Bluffview CourtsSee Record	
	KERRISON	Ann C. Wheele		Louis H. Gursky, etux	363536 Bill of Sal		7 8:30	AM	348 129	Apt 2 Building I Bluffview Courts-Tn of Sumpter.	
	KIRCHSTEIN	Frank Jr.	Phyllis	Dreistein Corporation.	Q.C.Deed		1:30	PM	169	Lots 17 & 18 Blk 2 Junge's Rodneydale Sub to Villa of Sauk City (Being Pt: SE4 5W4 Sec. 1-9-6).	ge
• • • • • • • • • • • • • • • • • • • •	KERNDT	Elsie	Walter T.	Elsie Kerndt	Q.C.Deed	1969 Jan. 21	1:30	РМ	31 <sub>4</sub> 8	Part Lots 5 & 6, Block 1, City Baraboo-For.Adams	
	KINSMAN		Mary Lou Philip	Saint Paul The Federal Land Bank of/	363980 Mortgage	1969 Feb. 18	2:20	PM		Sa Sa NE Sec.32; Swa Nwa Sec.33; Tl2N R3E.	
	KIRCH		Sharon K. Walter A.	Thomas J. Walsh, etux	364031 Land Cont	1969 Feb. 2	1 1:2	РМ	581	N 40 ft Lot 16 & all of Lot 17, Blk 1, Kelsey's Add to Village of Prairie du Sac.	
	KINNEY	Hazel I.		Edwin S. Winchell, etux	364184 W. Deed	1969 Mar 7	3:4	5 PM	349 13	Baraboo Lot 7 Block 3 Thomas Second addition to City of /	
		Bernard.	Mary	Eugene Mihlbauer, etux	364411 W.Deed	1969 Mar. 26	8:30	MA	349 248	Lots 15, 16, & 17 Blk 2 Schaeffer's Add to/	1
• • • • • • • • • • • • • • • • • • • •	KENNEDY etal	Elizabeth L. Charles J.	•	Security State Bank	364430 Mortgage	1969 Mar. 27	1		250	to+2 Rik 6 to+5 Rik 6 to+1 blk 6. To+ 1 blk	ρ,
or the second second	KITRŲSH, Estate	Joseph M.		Helen A. Kitrush	364637 F. Jdt.	1969 Apr. 15	.	1 1	349 山48	with exceptions, Village of Prairie du Sac. Lot 6, Block 7, Vil. of Ironton; Part Government 1 7, Sec. 20, T33N RlOW; Barron County:	ot
	KEITEL, Estate		Victor	Norine Keitel	F.Jdt.	1969 Apr. 15	4:25	PM		Part S'z NE'4; NW: N'SW'4; 21-10-6; w/exceptions	
	KEYES	Alfred R.	Lorraine P.	Alley Barreau	364658 Q.C.Deed	1969 Apr. 16 1969	8:30	AM	349 476	W SW SE SE Sec. 26; Pt NE Sec. 35; Pt NWW Sec. 3 All Tlin, RE; Lots 40 & 41, Blk 2 Replat of Blks 1 & 2 Keysar's	ႏ
	KESSLER, Etal	Irene		James H. Pings, etux		Apr. 17	8:30	AM	493	Sub. Village of Prairie du Sac.	
	KEIERIEBER	Catherine		General Telephone Company of Wisconsin	364734ight of Way		. 8:00	MA	349 525	The WanE NEW Sec. 21, Tl2N, RLE; for about 120 along the E side of STH 23 in about the center of	Set
	KESSIER, Etal	Irene		Valentine Accola, etux	Satn.	1969 Apr. 23	8:30	AM	251 168	Volume 214 of Mortgages on Page 242.	
	KESSLER, Etal	Irene		Valentine Accola, etux	Satn.	1969 Apr. 23	8:30	AM	251 169	Volume 196 of Mortgages on Page 346.	
	KINGERY .	Elsie		Winfried Bartz, etux	364834 Satn.	1969 Apr. 25	8:30	MA	251 206	Volume 229 of Mortgages on Page 620.  Volume 84 of Mortgages on Page 13.	
	KIETZKE	Florence M. (	ruber	George L. Gieck, etux	364862 Satn•	1969 Apr. 28	8:30	AM	251 230	Volume 84 of Mortgages on Page 13.	
.		,			ļ			1 1		1. 1. 1. 1. 1. 1. 1. 1. 1. 1. 1. 1. 1. 1	3. 7.

-1	FAULTLESS RECORD INDEX					1					H, C, MILLER CO., MILWAUKEE, Y-88757
	G SURNAME	RANTOR  GIVEN NAMES A TO K	GIVEN NAMES L TO Z	GRANTEE	1. NO. OF INSTRUMENT 2. KIND OF INSTRUMENT	<del></del>	OF R	ECEPTIO HOUR	PART OF DAY	1. BOOK 2. PAGE	DESCRIPTION OF LANDS
	KEEPMAN, Etal	Jay P.	o	Madison Bank & Trust Co.	361,959 Mortgage <b>365169</b>	1969 May 1969	2	9:45	AM	251 310	Part NE <sup>1</sup> <sub>4</sub> SW <sup>1</sup> <sub>4</sub> Sec. 16, Tl3N, R6E;
∥	KEEPMAN, Etal	Jay P.	Patricia	Village of Lake Delton	Easement	May	16	8:30	MA	350 171 251	Land in Section 16-13-6; See Record.
	KE MPTHORNE	Dr. Gerald C	Maria F.	State Bank of Spring Green	365249 Mortgage 365268	<b>1969</b>   <b>May</b>   1969	21	8:30	AM	541 350	Lot 16, Ederer Plat, Vil. of Spring Green. Pt: NE NW Sec. 34, TllN R6E; Pt: SE SW Sec. 34
	KEITEL	Edwin	Mamie	Edmund J. Shaker, etal	Land Cont.	May 1969		8:30	AM	259 252 240	TIIN R6E.
	KIRCH		Sharon K. Walter A. Jr.	Farmers & Citizens Bank	365806 Mortgage	June	26.	8:00	AM		Lot 15, S 10 feet of Lot 16, Block 1, William T. Kelsey's Add., to the Village of Prairie du Sac.
	KESKEY	Carroll M.	1	Baraboo Federal Savings and Loan Association	365837 Mortgage	1969 June	27	10:45	AM	252 275	Land in city of Baraboo formerly Adams-see record
	KIEFFER	Audrey Gerald E.		Baraboo National Bank	Mortgage 365902 Mortgage	1969 July	1	2:00	PM	252 345	Lot 6, Vernon Albert's Add., City Baraboo.
	(Kirchstein		WKXXXXX	**************************************	Nerkar -	TAKE		A XXXX	TRM	2052 2052	ARIXXXXXXXXXXXXXXXXXXXXXXXXXXXXXXXXXXXX
	KIRCHSTEIN	Frank H. Jr.	Phyllis	Gerald N. Eckstein, etux	366547 Satn.	1969 Aug.		8:30		253 41	Volume 238 of Mortgages on Page 399.
	CTEFFER	Dolores A.	William B. Jr	• Herbert H.Messer.etux	366604	1969 Aug.		9:30		351	Pt: NW4 SW4 Sec. 36-12-6.
	KENNEDY, Etal.	Fern	11222	Almo Bohannan, etux	.366912	1969		2:15		352_	Pt: SW: NW Sec. 25, TION R6E.
		Edith			W.Deed	Sept 1969				352	A CONTRACT OF THE RESIDENCE OF THE PROPERTY OF
	INNAMON	Jerry L.	Mae J.	Dorothy M. Scholl Jr.	W.Deed 367051	1969		.1:30.		303 352	Lot 3, Blk 1, Victory Heights Add to City of Baraboo.
	KIEFFER	1/3/3	William B.	William B. Kieffer/etux The First National Bank &	W.Deed	Sept. 1969	19	1:20	PM!	253	Lot 12, Warren Park, an addition to City of Baraboo
	KIEFFER	Dolores		Trust Company of Baraboo	Mortgage 367124	Sept. 1969	1 1	1:20	l ii	1382 352	Lot 12 Warren Park, an addition to City of Baraboo.  Lot 15, S 10 Ft. Lot 16, Block 1, William T.
$\  \cdot \ $	KIRCH .		Sharon Walter A. Jr. Marie	Raymond F. Kahl, etux General Telephone Company	W.Deed 367215	Sept. 1969		2:00		405 352	Kelsey's Add., Vil. of Prairie du Sac.
	KESSENICH		Peter	of Wisconsin	Easement	Sept 1969	1. [	1:15	PM	505	SEL SWA SE SEA Sec. 32, TION R3E Tn. Bear Creek.
	KENT, Etal	Eugene		Raymond G. Waddell, etal		t Oct	2	2:40	РМ	i . 1	Land in Pt:NE Sec: 14, TllN R6E
	KINZLER .	Janet	Merlin	Lawrence Thomas Jensen, etc	367546   X W.Deed	1969 Oct	21	1:35	PM	353 79 253	All Lot 7 & Pt: Lot 6 Blk 2, Oak Grove Sub. Vil. Pr. du Sac.
	KIMBALL .	Karen I.	Larry Dale	Mortgage Associates, Inc.		Oct.	23	8:30	AM	685	Lots 9, 10, 11, 12, 13, 14, Block 6, Dells Manor, Village of Lake Delton.
	KIEFFER		Mae J. William B.	The First National Bank & Trust Company of Baraboo	Mortgage	1969 Oct.		11:45	AM	253 699	Lot 11 Carriage Hills Estates, City of Baraboo
	KENNEDY, Etal	Elizabeth L. Charles J.	,,		367806 Land Contrac			8:30	AM		Pt: Lot 2, Blk 6; Pt: Lot 5 Blk 6; Pt: Lot 1 Blk 6; Lot 4, Blk 6, Village of Prairie du Sac.
		Arthur	Wiolet V.	Wisconsin Power and Light Company	367996 W.Deed	1969		2 <b>:1</b> 0	PM	353 1,76	Pt NWSW; Pt NESW Sec. 33, Tlln, R7E; Part SENW SWNE w/excpt. Sinenw Pt NWNE 33 w/exceptions.
الله الله	KINNEY	Al onui	William J.	Gen. Telephone Co. of Wis.	368220	1969	1 1	8:30	1 11	353 1	Village of Lime Ridge Lot 3, Block 1, Lot 2 Block 2, Goodells Sub.
N 12 Jan	KINSMAN	Jean John G.		Gen. Telephone Co. of Wis.	368207 Esmt.	1969 Dec.	בנ	8:30	AM	353 671	E 3/4 of NW NW Sec. 5, Tlln, R3E;
	KIMP FBECK	Judith A. Donald G.		The Baraboo National Bank	368286	1969 Dec.	16	2:35	TO M	254	Lot 12 Plat of Happy Acres (Being Pt: SELNW 8-12-6)
	KESSLER	Irene Lipka	·	Ronald L. Lipka, etal	3683311	1969				354	
	KINSMAN	Glenn B.	Tillie Mary Lou Phillip	Gen. Telephone Co. of Wis.	Land Cont.	Dec. 1970 Feb.		8:30 8:30		354	No NE Sec. 19; SE SE SE; E SW SE Sec. 18; all-Tion R6E.  Part NE NE Sec. 32, Tion, R3E; Town of Ironton.
	KINSMAN	grein p.	Mary Lou Philip	Gen. Telephone Co. of Wis.	368909	1970 Feb.		-	l II	354	Part St SENE Sec. 32, Tl2N, R3E; Town Ironton.
			Maureen M.	· · · · · · · · · · · · · · · · · · ·	369459	1970				255	
	KEPLER KIRCH		Sharon K.	Bank of Spring Green r. Farmers & Citizens Bank	Mortgage 369478 Mortgage	Apr. 1970 April	2	8:30 1:35	1 11	255	Pt: Lots 4, 5 & 6 Blk 25 Vil of Spring Green, etc. NE & SE 2-9-6; Lots 12 and 13 inclusive of Junge's
	KEEPERS	Ismay	WALLET A. U		369542	1970				355	Golden Sunset Acres.
		Glenn	Sharon K.	Noble E. Sprecher, etux	W. Deed 369557	Apr. 1970		3:30		355	
1	KIRCH, Etal			Walter A. Kirch, Jr., etux General Telephone Company	369619	Apr. 1970			1 1	1119 355	Lots 6, 12 & 13, inclusive of Junge's Golden Sunset Acres.
·   .	KELLNER, Etal		Norbert	of Wisconsin .	Easement 369761	Apr. 1970	1 1	8:00			
	KJORSTAD, by Exec.	Harry E.		eAllie Pezall, etux 145.	Satn. 369907	Apr. 1970	22	8:30	ΑM	255 534 356	Volume 218 of Mortgages on page 51.  Lot 10 Hickory Hills Subdivision, Town Merrimac,
	KELLNER,	Charles R.		Mary A. Kellner, Est.	Affidavit 370173	Apr.		2:10	PM	<b>6</b> 1 256	Being Pt: Frac. 5, Sec. 9-10-7.
	KERSKA	Audrey L.	Roger L.	Eank of Spring Green General Telephone Company	Mortgage	1970 May 1970		8:30	AM	. 51	Pt:SE4 Sec. 2, T8N R3E
	ERSKA,	Audrey L.	Roger L.	of Wisconsin	Easement	May	26	8:30	AM		Pt:SW SE Sec.2-8-3, town of Spring Green.
	KINGSFORD	Joy Matzek	- ,,	Arthur B. Waddell, etux	W.Deed	1970 June	11	9:40	AM		E 6 ft Lot 7 Blk 3; W Lot 8 Blk 3, City of Baraboo formerly known as Adams.
	KEHOE	Josephine	Lawrence F.	Lillian P. Radtke	370826 QC. Deed		6	8:30	am	357_ 164	Pt: Lots 1, 2, and 3, Block 19, Baraboo, for, Adams.
	KJELSON, Estate		Norma	Martin/Kjelson III, etal.	370912 Cert. Heirsh	<del></del>	10	1:40	PM		A one-half interest in: Lot 10, and N2 of Lot 9 Hlock 38, Original Plat, Village of Sauk City
	KIRCHNER	Henrietta	•	August O. Kirchner	371087 W. Deed	16		3:45	РМ		Wl/3 of Outlot 3, Litchfield, now City of Baraboo
	KEHL .	Bonita	Robert	Alfred H. Chevrette, etux				8 <b>:</b> 30	AM	35 <b>7</b> 536	Volume 338 of Deeds on page 367 NW4 SW4 & Ez SW4, Pt: SW4NE4, Pt: Wz SE4, Ez SW4 NW4
	KEITEL, Estate	Edwin C.		Mamie Keitel .	371480 Cert.Term.	1970 Aug.		1:10		358 35	NW4 SW4 & E2 SW4, Pt: SW4NE4, Pt: W2 SE4, E2 SW4 WW4 all Sec.34, Tlln R6E w/exceptions, etc., see record.
	KINSELLA		Patricia A. Lawrence J.	Baraboo Federal Savings and Loan Association	371598 Mortgage	1970	i l	1:10		257 226	Lot 5, All-Brite View Sub. Town of Merrimac.
الذواف	KISSACK	Joan M. Claron M.		United States of America Farmers Home Administratio	371641 n Mortgage	1970 Aug.	27	11:00		257 257	Pt: SE <sup>1</sup> / <sub>4</sub> NE <sup>1</sup> / <sub>4</sub> Sec. 31, Tl2N, R5E.
	KEITEL		Mamie	Walter E.Groth, etux	371804 W.Deed		4	11:45	AM	358 301	NW SWAR E'S SWA, Pt: SWA NEW Pt: WE SE', E'S SWA NWA Sec. 3h, TIIN ROE, w/exception, etc.
k	JELSON .	Carol	Martin A.III	John Slaney, etux	371813 WaDeed.	1970		2:15		.358	N <sup>1</sup> z Lot 9 & Lot 10 Blk 38 Orig Plat Vil.Sauk City.
1	Paragraphy in the second										

	FAULTLESS RECORD INDEX G	RANTOR				DATE	OF R	ECEPTION			H. C. MILLER CO., MILWAUKEE Y,88757
:	SURNAME	GIVEN NAMES A TO K	GIVEN NAMES L TO Z	GRANTEE	1. NO. OF INSTRUMENT 2. KIND OF INSTRUMENT	MONTH	DAY	HOUR	PART F DAY	1. BOOK 2. PAGE	DESCRIPTION OF LANDS
	KIRCH	Joseph L.	Marlene F.	Lyle N. Rierman, etux	372025 W•Deed 372260	1970 Sept. 1970	22	11:05	AM	358 467 358_:	Lots 7 & 8 Blk 4 Woodruff's Add to Vil.Sauk City.
	KEITH, Estate		Ruth	Roger Keith	Jdgmt.SumSe		6	9:45	AM	650 258	Pt: SW4 SE4 Sec.21; NW4 NE4; Pt:SW4 NE4 Sec.28-12-7. Pt: NE4 SW4 Sec. 16, T13N, R6E.
	KEEPMAN, Etal	Jay P.	Patricia		Sec. Mortga	e0ct. 1970	8	8:30 A	м.	258	S 60 ft Lots 1 & 2. Plk 2 City of Baraboo, form. Adams.
~	KENDRJ CK	Eleanor K.	Peter F.	The Baraboo National Bank	Mortgage 372529		21	10:55	AM		N 72 ft Lots 1 & 2 Blk 2 City of Baraboo, form. Adams. Land contract equity in: Pt: SW Sec. 11, Town of
	KINSER, Estate		Ruby M.	William M. Kinser	Cert. of Ter 372578	n.Oct 1970	27	3:25	PM	13½ 359	Reedsburg
	KENDRICK	Eleanor K. Katherine P.	Peter F.	David S. Nancarrow, etux The First National Bank	W.Deed 372669_	0ct.	30	11:20	AM	166	Lot 17, Rolling Meadows Sub., City of Baraboo. Pt: SWANE & SE NW Sec. 1, Till Roe City of Baraboo
	KINNEY	Alfred B.		& Trust Company of Baraboo Baraboo Federal Savings		Nov. 1970	5.	9:35	M.	262 258	Pt: SWANE & SEA NWA, Sec.1, Till Roll City Baraboo
to industrial condition of county access, a value in special residence can describe the other condi-	KISSACK	Doreen		and Loan Association	Mortgage 372967	Nov. 1970		4:05	M.	422 359	Pt: NW4 NW4 Sec. 33, T13N R6E Town of Delton.
	KEEPMAŅ	Jay P.	Sharon K.	Slides, Inc. St. James Evangelical	Q.C.Deed 373079	Nov. 1970		8:00	Ì	469_ 359	Pt: NE <sup>1</sup> 4 SW <sup>1</sup> 4 Sec. 16, T13N, R6F.  Lot 13, Junge's Golden Sunset Acres (NE <sup>1</sup> 4 SE <sup>1</sup> 4
	KIRCH	•	Sharon K.	Lutheran Church	W. Deed 373121	Dec. 1970	7	8:30		541 258	2-9-6.) Lot 12 of Junge's Golden Sunset Acres (NE SE
anding committee Manager and a rate and an admitted to the contract of the contract tractions.	KIRCH		Walter A.,	Jr. Farmers & Citizens Ban	Mortgage 373211	Dec. 1970		4:40	PM	603 359	2-9-6). Lots 3 and 4, Block 7, Village of Spring
	KIESTER	Edna	Vergel	Ruth Davies	Q. C. Deed 373619	1971			- 11.	639 259	Green. Release of Mortgagor and Hold Harmless Agreement
	KEEPMAN, Etal	Jay P.	Patricia G.	'	Rel.Mtg.Agm 373703	1971			l l	236 259 292 ·	Pt: NE 4 SW 4 Sec. 16, Tl3N, R6E.  Lot 1, Block 2, Mott's Addition to the City of
	KESSLER		Robert	State Bank of Cazenovia	Mortgage 373916	1971		11:10	11	360	Reedsburg w/ exceptions. etc.
	KENDRICK	Francis A.	Margaret H Sharon K.		W.Deed 374019 Mortgage	Feb.		0.20		259	t' NEWE' Sec. 32, Tl2N, R5E, Village of Rock Spring Lot 6, Block 1, Junge's Rodneydale Sub. Village_df
The state of the s	KIRCH	CANTO THE LANGE CONTRACTOR OF THE CONTRACTOR OF	Walter A.	Herman T. Junge, etux	Mortgage 374049		26	8:30	A.M	543 360	Sauk City, Being Pt: SE4 SW4 1-9-6.
	KEITEL	Joy G.	Mamie	Edmund J. Shaker, etal The First National Bank &		Mar. 1971		10:50	- 11	259	Pt: NE NE SEL SEL SEL SWASec. 34, TIIN ROE
	KINGSFORD .	Harold A.		Trust Company of Baraboo	Mortgage	1971		8:15	- 11	260	Lot 1 Blk 5 Orig Plat City of Baraboo.
	KEMPTHORNE	Gerald C., M.I		Bank of Spring Green Sauk City Electric and	Mortgage 374716	Apr.		8:00	- 1	361	Pt: NW4 NW4 Sec. 6, T8N, RHE. W 85' Lots 11 and 12, Blk 23, Turner and Grubb
	KINZLER	Joy ce	Merlin Sharon K.	Water Department	Easement 374732	Apr. 1971		8:15		_260	Addition, Village of Sauk City.  Lot 6, Block 1, Junge's Rodneydale Sub., Village
	KIRCH	Kenlyn	Walter A.,	r. Farmers & Citizens Bank Production Credit	42299	1971		1:55		EdJod.	of Sauk City, Being Pt: SE4 SW4 1-9-6. 20x60 Harvestore, Bunk feeder Surge pipe line milker
	KIMPFÆCK, Etal KISSACK	James Arlene		Association of Baraboo  Bank of Wisconsin Dells	Fin. St. 374855	Apr. 1971		2:10		260	Swapwa bec. 3, 112N, Ron.
<u></u>	KITRUSH	Charles Helen A.		David R. Schumacher, etux	Mortgage 374936 W. Deed	May 1971 May	! I	8:30 10:15	ļ	361	NE SE Sec. 30, Tl2N R5E.  Lot 6, Block 7, Village of Ironton.
		Eva Elgie L.		Baraboo Federal Savings an Loan Association		1971		11:45	-	260	Pt: SE SE NW Sec. 3, Tlln R6E Lot 1 Blk 3 Stanley's Sub. City of Baraboo
	KIRCHSTEIN	Frank, Jr.	Phyllis	Bank of Prairie du Sac	375029 Mortgage	1971 May		10:55	.	260	Lots 17 & 18, 19 & 20, Block 2, Junge's Rodneydale Sub. Vil. Sauk City, being Pt: SE SW Sec. 1-9-6.
	KEMPF		Marjorie Marlyn O.	Reedsburg Farmers & Merchants Bank/		1971 May		1:30	- 1	_260	Lots 36 & 37 Wren Add to Lake Redstone Sub. etc.
and the second of the second o	KINZLER	Addie	·	Theon J. Keller, etux	375088 W. Deed	1971	i 1	8:30		361 565	Pt: Lots 3 and 4, Block 3 in Keysar's Subdivision Village of Prairie du Sac
	KESSENICH, Estate		Peter J.		375132 Cert. Term.	1971 May	l I	11:30	ı	361	E <sup>1</sup> 4; SE <sup>1</sup> 45W <sup>1</sup> 4; NE <sup>1</sup> 45W <sup>1</sup> 4; SE <sup>1</sup> 4NW <sup>1</sup> 4 32-10-3
	KENT		Marlene J. William C.	The Baraboo National Bank	375195 Mortgage	1971 May	21	11:00	ΑN	260 683	Pt: Block 15, Moore & Drown's Add. City of Baraboo.
	KENNEDY, Estate		Viola	Katherine Birdsill	375246		25.	11:20	AM	361 703	Pt:SW4SW4 Sec. 35, Tl2N R6E.
	KENNEDY	Gordon H.		Ray G. Horenberger, Jr., et		1971 June	2	2:10	PM	362_ 129	E SW Sec. 11, T12N, R6E.
	KIRCH		Randall J.	Michael L. Peterson, etux	375471 Q.C.Deed	1971 June		4:10	PM	362 161	Lot 12, Junge's Golden Sunset Acres, being Pt: NEW SE's Sec. 2-9-6.
	KIRCH			Michael L. Peterson, etux	375472 W. Deed	1971 June	4	4:10	PM	362 162	Lot 12, Junge's Golden Sunset Acres, being Pt: NEW SE's Sec. 2-9-6.
	KIRCH	- D	Sharon K. Walter A., J.	Alma Schulenburg	375576 W. Deed			8:30	M	362 233	Iot 6, Block 1, Junge's Rodneydale Subdivision  Vil. Sauk City, being Pt: SELSW 1-9-6.
المراجع المراجع المراجع المراجع المراجع المراجع المراجع المراجع المراجع المراجع المراجع المراجع المراجع المراجع	KILGER	Bonita J. Charles F. J.	•	Arthur Hemshrot Jr.etux	375618 W.Deed	1971 June		8 <b>:</b> 35	AM	269	Pt: N2 Lot 24 & Pt: N2 Lot 23 Blk 3 W.H.Jacob's Sub. City of Baraboo w/except.
The second secon	KINNEY	Katherine P. Alfred B.	·· · · · · · · · · · · ·	The First National Bank & Trust Company of Baraboo	375713 Mortgage			11:55	AM	261 333	Pt: SW4 NE & SE1 NW Sec.1 TllN R6E City of Baraboo
	KIRK, Estate	Jessie M.		Jack V. Kirk The First National Bank	375734 Cert. Term.		22	10:45	AM		Lot 37 Warren Park, an Addition to City of Baraboo.
	KIEFFER	Dolores	William B.,	r. & Trust Company of Bara		1971 June	22	1:10	PM	261 355	Lot 12, Warren Park Add. City of Baraboo.
·	KEEPERS	Ismay Glenn		Steven R. Good, etux	375779 L. Contract		23	4:25 P	M	410	Pt: NW Sec. 18, Tl2N, R7E, Town of Fairfield.
	KENTZLER	Claire Ellen		L.Selma Pingree The First National Bank &	376037_ Land Cont.	1971 July	7	10:40	AM	657	Land in Sec. 34, T12-13-N R6, Township of Delton. N 46! Lot 3, Blk. 6 & S47! Lot 2, Blk. 6 in
	KIEFFER	Helen H.	Raymond C.	Trust Company of Baraboo	376059 Mortgage 376104	1971 July 1971	8	12:45	PM	261 594 362	Skupniewitz's Sub., City of Baraboo.
C. C. C. C. C. C. C. C. C. C. C. C. C. C	KIRK	Jack V.	THE CASE AND AND THE CONTRACTOR OF THE PARTY	Charles V. Goeb, etux	W. Deed 376218	July 1971	9	2:55	PM	699_	Lot 37 Warren Park Addition City of Baraboo.  W/exceptions
	KIRNER	Donna L. James A.		Farmers & Citizens Bank	Mortgage 376224	July 1971		2:10	Pm	18 363	Lot 4, Blk. 1, Keysar's Sub. Vil. Prairie du Sac/ Lot 15 Block 9, in the 4th Unit of Dells Manor,
	KTENZLE, Estate	Helen B.	Sharon K.	Lucille K. Carriar	I-C.Pro.F.Jd 376344		16	8:30	MA	58 262	Town of Delton.  Lot Five, Block One, Junge's Rodneydale Sub.,
	KIRCH			Farmers & Citizens Bank Branigar Lake Properties	Mortgage 376550	July 1971	20	2:40	M	111	Village of Sauk City (Pt. SE SWa, Sec. 1-9-6.)  Lot 121 Staghorn Addition of Branigar's Dutch
	KIEPKE	Albert M	Iydia	of_Wisconsin,_Inc.	Mortgage_		2	8:00	M	264	Hollow Lake Sub.

	FAULTLESS RECORD INDEX					1					H. C. MILLER CO., MILWAUKEE _Y-88757
	G	RANTOR		CDANTEE	1. NO. OF INSTRUMENT	DATE	OF F	ECEPTIC	N	1. BOOK	DESCRIPTION OF LANDS
	SURNAME	GIVEN NAMES A TO K	GIVEN NAMES L TO Z	GRANTEE	2. KIND OF INSTRUMENT	MONTH	DAY	HOUR	PART OF DAY	2. PAGE	DESCRIPTION OF EARDS
		<u> </u>	1.02		07/(00)	7.053				0/0	
	. WTTPPT A	Evelyn E.		Branigar Lake Properties	376834	1971		۵.۱.۲		262	Lot 12 Dutch Hollow Addition of Branigar's Dutch-
	KIVELA .	George P.		of Wisconsin, Inc.	Mortgage 376873_	Aug. 1971	10	0:45	AM	511 363	Hollow Lake Sub.
	KEITH		Roger	P. Keith Hackett	L. Contract	Aug.		11:05	AM	527	Pt: SWASEA Sec. 21; NWANEA Sec. 28; all Tl2N, R7E, etc.
	,	Elizabeth I		,	376919	1971		١ , .		363	Pt; Lot 2, Blk. 6; Pt: Lot 5, Blk. 6; Pt: Lot 1
	KENNEDY, Etal	Charles J.		James P. Kuehn	L. Contract	1	20	8:3	IP OF	i i	Blk. 6; Lot 4, Blk, 6, Vil. Prairie du Sac, w/except.
'	trattum.	Dorothy L. Charles R.		Clarence E W Card con stury	376944	1971	22	.0.4	JAM	363	Tot 10 Higher Hills Sub Manning of Manning
	KELLNER	onaries n.	,	Clarence E.W.Carlson, etux Branigar	W.Deed 377071	Aug 1971	23	8:50	JAM	2623	Lot 10 Hickory Hills Sub. Town of Merrimac, w/except.  Lot 241 Alpine Addition of Branigar's Dutch Hollow
	KELSO	Hugh B.	Virginia M.	Lake Properties of Wiscon				11:55	AM		Lake Sub.
		Antonette M.			377198	1971				. 364	
	KITZING	Donald R.		Donald R. Kitzing, etux	W.Deed	Sept.	3	2:30	PM	54	Lot 14 Bobwhite Add Lake Redstone Sub.
	KENDRICK	Eleanor K.	Peter F.	Delbert H. Randles, etux	377350 W. Deed	1971 Sept.	13	2:20	PM	182	N 72' Lots 1 & 2, Blk. 2 and S 60' of Lots 1 & 2 Blk. 2, City of Baraboo form. Adams.
	MMDICTOR	Diodilos ir		2020010 2.0	377377	1971				364	Dir. 2, Oldy of Daraboo Tolin. Adding.
	KELLNER, Estate		Mary A.	Charles R. Kellner,	Cert.Term.			11:30	AM	203	Lot 10 Hickory Hills Sub., Town of Merrimac.
			Mary Lou	The Production Credit	377512_ Mortgage	1971			. [	263 290	The second secon
	KINSMAN		Philip	Association of Baraboo		. –	• 2.	2:15	PM		Signification Sec. 32; Swighting Sec. 33, Tl2N, R3E.
	KTEFFER	Barbara A.	Ronald No.	Branigar Lake Properties of Wisconsin, Inc.	_377543 Mortgage_	1971 Sept	22	8.1.5	AM	.263 321	Lot 91 Staghorn Add Branigar's Dutch Hollow Lake Sub.
$  \neg  $	K J H, F F H, M	Barbara A.	Ronalo War	or wisconsin, inc.	377667	1971	-22	.0.45		364	200 /1 Oddgholldd Planigal S DavonOlion Jano Olo
	KESSLER, Estate by	Adm.	Stella	Bruce W. Wackson, etux	Adm. Deed	Sept.	28	4:35	PM	458	Land in the City of Baraboo- See Record.
	*****	7	m#3 - 1- T	Branigar Lake Properties	377683	1971	1			263	Lot 355 Sioux Trails Addition of Branigar's Dutch
-	KHANNA	Harita	Tilak R.	of Wisconsin, Inc.	Mortgage	Sept.	29	10:2	A d		Hollow Lake Sub.
	KINNEY	Katherine P. Alfred B.		Fred E. Morey III, etux	37.7697 Land Cont.	1971 Sept	20	2.1.0	₽ <sub>M</sub>	364 - 489	Pt. Still NEW Soc 7 Till Page Cate of Borning
	A SAMELY ( PANELLE L. L. L. L. L. L. L. L. L. L. L. L. L.		Sharon K.	1100, 20 Horey, 111, etux	377784	Sept 1971	47	J 545	M	263	Pt: SW NEW Sec. 1, TllN R6E City of Baraboo Village of Sauk City.
	KIRCH		Walter A. Jr.	Farmers & Citizens Bank	Mortgage	Oct.	5	11:10	MA c	503	Lot 1 & Pt: Lot 2 Blk 11 Turner & Grubb's Add/
	_	By General Gu			377795	1971				364	
	KESSLER, Incompetent	/ Josephine P.		Ellis Buroker, etux .		Oct.		3:55	PM		Lot 12 & N 33 ft Lot 11 Rlk 8 Trig Plat Vil.Pr.du Sac.
	VIII MINING CON SECO	D- 0		Hammer Barrelli	377832	1971		0		364	Tot 16 Edman Plat William of Guntur Grand
[	KEMPTHORNE	Dr. Gerald C.	Maria F.	Herman Bonetti, etal	W. Deed. 377841	0ct. 1971	7	8:30	AM	591 263	Lot 16, Ederer Plat, Village of Spring Green.
	KEMPTHORNE	Gerald C.		Bank of Spring Green .	Mortgage	Oct	. 7	8;30	AM		Pt: Lot 7, Pt: Lot 8 Blk. 10, Orig. Plat Vil. Spring Green.
				• , -	Mortgage 377921	0ct. 1971			1 1	304	
	KESSLER, Estate	Ernest		Stella Kessler, etal	Cert. Term		12	3:50	PM		Land in the City of Baraboo, See Record.
	*******		Pakarat 17	The Readehuma Benle	378091	1971		0.20		365	& NW SE & SW-SE 8-12-5 Th Excelsion.
-	KESSLER	·	Robert E.	The Reedsburg Bank	R.E.Sec.Agmt 378119	1971	21	8:30	AM	102 365	Lot 66 Ault's Add Lake Virginiaun SW-SW & SE-SW & NE-SW
	KIRCHNER, Etal		Marie M.	Gregory M. Schmitt, etux		Oct.	21	2:00	FM	119	Lot 1 Blk 28. Turner Grubbs Add Village of Sauk City
			Sharon K.			1971				264	Pt.: SW4 SE4 Sec. 33, TION, R6E; also Lots 4 &
	KIRCH	V- 11	Walter A., Jr	Farmers & Citizens Bank		Oct. 1971		2:45	PM	33 26h	5 of Junge's Golden Sunset Acres.
	KINNEY	Katherine Alfred B		The First National Bank & Trust Company Barab	378395 o Mortgage			9:50	MM	5 4 7	Pt: SWANE &SEAW Sec. 1, Tlln, R6E, City of Baraboo.
	KINNEI	ALITED B.	1	Lank & Trust Company Baras	378584	1971	4	9.00		365	Lots 4 and 5, Junge's Golden Sunset Acres,
·:	KIRCH		Randall J.	Walter A. Kirch, etux	Q.C. Deed	Nov.	12	11:39	AM	552	Township of Prairie du Sac.
4		Audrey	•		378909	1971				264_	
	KIEFFER	Gerald E.		The Baraboo National Bank	Mortgage	Dec.	6	3:35	PM	543	Lots 1 & 2 Blk 4 A:C.Tuttle's Sub. City of Baraboo
	KIELISCH	Anna Mae		Branigar Lake Properties	37.9071	1971	٠, ا		1.,,	264	
<del></del>	KTRITZOH	Herbert E.		of Wisconsin, Inc.	Mortgage	Dec. 1971	14	10:0	OAM		Lot 149 Black Forest Add Branigar's Dutch Hollow Lake Sub. Pt: NM4SW4; SE4NE4; SW4NE4; SW4NW4; NM4SE4 all Sec. 27,
;;	KESSLER,. Estate		Theodore	Carl Kessler, etal	379243 Fin.Jdgmt.		28	2:30	РМ		Tl2N. R7E; Pt:NWANE4; Pt:SW4NE4 Sec. 29, Tl2N, R7E, etc.
, of a	important, modade	* * * * * * * * * * * * * * * * * * * *	1.21.000010	our nobbier, cour		1971		,0	[ ]	366	Undivided one half int : Pt. WASWA; SEANEA; SWANEA
*	KESSLER, Estate	Carl	Memorina arabite apage	Ernest Kessler, etal	Fin. Jdgmt. 379405		28	2:30	PM		SW4NW4 NW4SF4 Sec. 27, Tl2N, R7E, etc.
		Eleman M	Dahamt A			1972	,,	0.00	A 35		Tatala Mainta Add City of Bonobas
7	KIEFFER	Eleanor M.	Robert A.   Sharon K.	& Trust Company of Baraboo	. – –	14		9:30	A.M	1	Lot 14, Hein's Add. City of Baraboo.
· ·	KIRCH	,		Wilbert N. Liegel, etux	.379587 W.Deed	1972 Jan •	2).	1.00	DM		Lot 1 & S 34 2/10 ft Lot 2 Blk 11 Turner & Grubb's
		· ·	,,,,,,,,,,,,,,,,,,,,,,,,,,,,,,,,,,,,,,,	108019	379615	1972	24	1.00	111	265	Add to Village of Sauk City Lots 17 & 18, 19 & 20, Blk 2, Junge's Rodneydale Sub
	KIRCHSTEIN .	Frank Jr.	Phyllis	Bank of Prairie du Sac	Mortgage	Jan.		2:40	PM	380	to Village of Sauk City being Pt: SE SW 1-9-6.
i, I			]	,,	379643	1972		0		366	Table to the Wallers of Continue Color Process
	KIDD	Gertrude L.		Norman Davis, etux	W. Deed		20	8:30	AM		Land in the Village of Spring Green, See Record.
	KECTED	Irene	] .	Baraboo Federal Savings	379651 Mort gage	1972 Jan.	ာ့ရ	2.24	DM	265 408	Lot 33, First Addition to Hiawatha at the Dells Pt: Lot 32 First Addition to Hiawatha at the Dells
	KESLER	Arthur H.		and Loan Association	Mortgage 379720	1972	. 20	2.35	1 - 14	367	Back 20' Lots 9,10,11,12,13, & 14, Blk 6 Dells
/	KIMBALL	Karen	Larry	Village of Lake Delton	Easement	Feb.	2	3:15	PM		Manor Unit #1 Village of Lake Delton
	1			Trust	379818	1972				ו אבר ו	December 18 8 2 cml 18 8 h December 18 1 Total 18
	KELAND			Karen Johnson Keland/by Tru		Feb.	11	ช <b>:3</b> 0	AM	544 266	Pt: 2 19-8-4, etc. All property owned by Grantor in Sauk Co. N 22.8 feet of Lot 2, all Lot 3, and S 11.4 feet
	KIRCH		Sharon K.	r. Farmers & Citizens Bank	380149 Mortgage	1972 Mar.	חב	8:30	MA	200	of Lot 4, Blk. 11, Turner & Grubb's Add. Vil. Sauk City.
-			Sharon K.	DELICIO COLUMNIA	380222	<b>11972</b>				367	
<u> </u>	KIRCH			Carl L. Baier, Sr., etux		Mar.	15	8:30	AM	488	Lot 5, Block 1, Junge's Rodneydale Sub., Vil. of Sauk City.
2		Elizabeth L.		Wisconsin Surety Co.,	380399	1972	ľ	,		266	Pt: Lot 2, Pt: Lot 5, Pt: Lot 1, Pt: Lot 4 all Blk
1		Charles J.		Inc.	Mortgage	Mar.	29	8 <b>±</b> 30=	AM		Village of Prairie du Sac.
	KEARNEY	elle, Katherin Frank L.		Richland Center Federal Savings and Loan Associati	380627	1972 Apr.	٦),	8.00	AM	1(3E	Pt: SW-SW-1 Sec. 6, T8N, R4E.
		L'ann'in	i rirerit		380796	1972		3.00	LY.I.	1435 266	
	KIEFFER, Etal	Gerald E.		The Baraboo National Bank	Mortgage			9:20	AM	542	Pt: Lots 7 & 8 Blk 26, City of Baraboo, formerly Adams.
6					380797	1972				<b>26</b> 6	
	KIEFFER, Etal	Gerald E.		Ella O. Nelson	Mortgage ·	Apr.	25	9:20	MA		Pt:Lots 7 & 8 Blk 26, City of Baraboo, formerly Adams.
	KEPFORD, Etal	James R.		The Baraboo National Bank	3807 <i>9</i> 6	1972	25	0: 00	1	266	Dt. Into 7 & 8 Plk 26 City of Panahan formanlar Adams
<u> </u>	indianomo post	cames its	• • •	Tive -araboo harronar pank	Mortgage 380797	Apr. 1972	25	3-50	AM	542 266	Pt: Lots 7 & 8 Blk 26 City of Baraboo, formerly Adams.
20	KEPFORD, Etal	James R.	•	Ella O. Nelson	Mortgage	Apr.	25	9:20	AM		Pt: Lots 7 & 8 Blk 26 City of Baraboo, formerly Adams.
	•				380808	1972		·	1	368	and the second s
	KISSACK, Estate	Clarence D.	and white the second second second second second	Dollie E. Kissack			25	3:05	PM		Lots 167,168, & 169 Hiawatha Sub. Lake Delton.
<u>,</u> *	KELAND, Etal		W. H.	William L. McKnight, etal	380809 Mortgage	1972 Apr.	26	8:30.	AM		Pt.: SW4 SE4; Pt.: SE4 SE4 Sec.18, T8N, RLE; Pt.: NE4 Sec.19, T8N, RLE; Lot 1, Sec.19, T8N, RLE; Pt.: Lot 2, Sec.19, T8N, RLE, etc.
		* 20 00 20 00 1111 0000 00			380915			1	1 1	266	
	KINNAMON	Joyce K.	Lloyd G.	Bank of Prairie du Sac	Mortgage.	1972 May		2:45	PM		Pt: SE4NE4 Sec. 3, TllN, R6E.
		1		State of Wisconsin, Depart-		1972		0.15	,   <sub>       </sub>	266	Pt: onlymbar of a max norm
	KINNAMON-By Tru	Joyce K.	Lloyd G.	ment of Veterans Affairs	Mortgage	May 1972	1	2:45	PM	662 267	Vol. 265, p. 549, Vol 265, p 544, Vol. 266, p. 560
ĝą.		Karen Johnson	J	William L. McKnight, etal	Sub Agmt.	1972 May	10	.8:30	MA C		54 SW4 SE4 & St SE4 SE4 18-8-4.Pt:NE4 19-8-4, etc.
			I to the second		I					· · · · · ·   V1.	Da on tony or o's ont ont to-ont or order order 12-ont sign

	FAULTLESS-RECORD-INDEX	NAME DI REFEREN	CE TO RETTABLE IN	· · · · · · · · · · · · · · · · · · ·							A.C. MILER CO. MILWAIKER VARAZAT
	1	RANTOR				DATE	OF R	ECEPTION	T.	DOOK	He Comittee Con Minanage 1999(2)
	SURNAME	GIVEN NAMES A TO K	GIVEN NAMES	GRANTEE	1. NO. OF INSTRUMENT 2. KIND OF INSTRUMENT	MONTH	DAY	HOUR OF		. BOOK . PAGE	DESCRIPTION OF LANDS
		A TO K	L TO Z					0"			
				Farmers & Merchants Bank,	_381459	1972			.	_267	N. J. and J. G. and J. and J. G. and J. G. and J. G. and J. G. and J. G. and J. G. and J. G. and J. G. and J. G. and J. G. and J. G. and J. G. and J. And J. G. and J. And J. And J. G. and J. And J. And J. And J. And
900g opin 45, 1 - 101 / 600	KENN	Edward	<i></i>	Reedsburg General Telephone	Mortgage	May 1972	24.	12:05 I	M.	372 368	Pt: Nw4 Nw4 Sec. 18, Tl3N RhE Town of Winfield
	KEIERLEBER	Catherine		Company of Wisconsin	Easement	May		8:30 A1		673	Pt: NE ANE Sec. 21, T12N, RLE, Town Reedsburg.
	·	Elizabeth L.			381529	1972				368	Pt: Lot 2, Pt: Lot 5, Pt: Lot 1, Lot 4, Blk 6
	KENNEDY, Etal	Charles J.		William J. Hopper, etal	W.Deed		26	1:45		701	Vil ofPrairie du Sac w/except. êtc.
	KEYES	Alfred R.	Lorraine	The Reedsburg Bank	381535 Mortgage	1972 May	26	1:45	PM	267	Pt: E'z SE'z Sec.26, Tl2N RLE
60	MULLIO	ALLI OU N.	Mary Lou	General Telephone	381628_					_369	Town of Dellona.
	KINSMAN	<u></u>	Philip	Company of Wisconsin	Easement	1972 June	1	8:30 AM		369 32	Pt: SWANN & Pt: SEANE Sec. 36, T13N, R5E/ Pt: Lots 3, 4, 5, & 6, Block 1, Thomas
	WID OUT ON THE	Toma T	Robert A.	Baraboo Federal Savings and Loan Association	381674 Mortgage	1972 June	2	11:15	м	267 511	Second Addition City of Baraboo
The manufacture of the property of the contraction	KIRCHOFF	Jane L.	""Tioner R*	and Loan Association	381693	972	-		11	369	Pt: SW4 NW4 Sec. 34, T13N R6E; Pt: SW4NW4 Sec. 34,
	SENTZLER	Claire Ellen		L. Selma Pingree	W.Deed	June	2	4:00 F	Μ	80	Tl3N R6E, etc.
	VTD OU		Sharon K. Walter A., Jr	Farmers & Citizens Bank	382051_ Mortgage	1972 June	20	8:30 A	M -2	268  74	Lots 4 & 5 Junge's Golden Sunset Acres.
An record state in the reconstructed distriction of the state of the s	KIRCH		Maricel 110 01	• Farmers & French Bank	382151	1972				369	of Reedsburg, etc.
	KELLNER	Dorothy A.		Gordon Emery, etux .	W. Deed	June	22	11:20	M	376	rt: Lot 1, Bik. 4, Ellinwood & Stone's Add. City/
					382212	1972		ا میما			Lots 167, 168, & 169 Hiawatha Sub. Lake Delton.
	KISSACK .	Dollie E.		Eleonore H. Lange	Land Cont.	June 1272		8:30 A		416	•••
,	KEITH .		Roger S.	Reginald W. Zimmerman, etc	x L.Cont.	June	29	2:15	PM-	-488-	Pt: SW4NE4 Sec. 28-12-7
r inter for matterior, come i a summatione des for consiste des services service service and a service design of the communities of the communitie	The second secon	A	Sharon K.		382395	1972				369	Add to Vil. of Sauk City
en and design of the contribution of a granded of the contribution	KIRCH	***************************************	and the contract of the contract of	Kenneth G. Richards, etux	W.Deed	July	5	11:00 A			Pt: Lot 2 allLot 3 Pt: Lot 4 Blk 11 Turner & Grubb s/
	KIRCH		Sharon K. Walter A. Jr	James M. Wiley, etux	382431 _W.Deed	1972	ا ہے	11:55			Pt: Lot 16, and
	COLLEGE OF THE STATE OF THE STA	Calvin D.	HOLOGE ME UF	of Wisc. Inc.		1972	-2	TT. 22   I			Lot_395_in_Sioux_Trails_Addition_of_Branigar's
and appear to come and from the last of th	KEHR	Annaro se		Branigar Lake Properties/	Mortgage	July	$ _{11}$	10:45 A	M	454	Dutch Hollow Lake Subdivision.
	treets - Twe		_		_382559	1972			1 3	268	Pt. Lot 4, Block 32, Turner & Grubb's Addition
	KIPPLEY	Clara	Leon	Farmers & Citizens Bank	Mortgage			8:30 AI	<u> </u>	4 <b>73</b> 268	to the Village of Sauk City.
	КЕНОЕ	Connie L.	William M.	Baraboo Federal Savings	382682	1972		4:10 F	<sub>м</sub> ∥		Lot 3, Blk. 2, Thomas Addition City of Baraboo.
A CONTRACTOR OF STREET			· · · · · · · · · · · · · · · · · · ·	and Loan Association State of Wisconsin, Departmen	nt_382683	July 1972				268_	
The state of the second state of the state o	KEHOE	Connie L.	William M.	of Veterans Affairs	Mortgage _	July	17_	4:10 F	M	<b>5</b> 58	Lot 3 Blk. 2 Thomas Add. City of Baraboo.
	KESSENICH			Company Wisconsin Power and Light/	382692 Easement	1972 July	<sub>18</sub>	8:30 A		369 718	Town Bear Creek Land in Sec. 32, TlON, R3E,/See Record.
was and a solution of the solution was a supported to the support of the solution of the support	VEDOENTOI		Sharon K.		382718	1972				268	Lot 6, School View Subdivision, Vil. of Sauk City
	KIRCH.	V	Walter A., Jr	Farmers & Citizens Bank	Mortgage	July	18	12:10		576	Being Pt: Wa Ela SEla SWa Sec. 1-9-6.
		Katherine P	•	The First National Bank &	382912_	1972	27	1:35 PM	.	269	Lots 5 & 6, Blk. 3, Village of Lyons, (now Village
	KINNEY, Etal	Alfred B.		Trust Company of Baraboo	Mortgage 383050_	1972	21	1:33 11		370	of West Baraboo)
	KIRCHNER	August 0.		Clarence A. Neitzel, etux	W.Deed	Aug.	3	11:15A			W 1/3 Outlot 3 Litchfield, now City of Baraboo
	.m.nem		1. T		383138	1972			1.3	269	Lots 2 and 3, Block 2, Mrs. V. Wheeler's Addition
a a administrative experience of the contract	KEMMER	Gerald J.	Margaret L.	The Baraboo National Bank		Aug. 1972		2:40 F	:1 -	370	to the City of Baraboo.  Lots 5 & 6 Blk 1 City of Baraboo, formerly Adams,
	KERNDT, Estate	Elsie		Walter T.Kerndt, etal	383293_ Will,FinJdg			9:45		391	w/except.Int in R.E.Mtg. Vol.223 page 376.
500 ×				,	383475	1972	1 1		- 11	370	
PAT.5	KELLERSBERGER	Elsa		Enrst Schmidhofer, etal	W. Peed		21	2:25 PA	::	520	Lot 4, Blk. 1, Village of Sauk City.
<b>7</b> -	KELTER	Kenneth H.		First Federal Savings and	383565	1972	ا ما	10:1:0A	- 11		Lots 33 & 34 Blk 3 W.H.Jacobs Sub Vil of Prairie du Sac (Being Pt: NW SE Sec. 1-9-6)
	VENTER	weinte of 11.		Loan Association of Madison	Mortgage	Aug. 1972	25	10:40A	M	370	The Sac (Being Pt: NW4SE4 Sec. 1-9-6)
Agricultural and agricultural and an analysis and an artist of the state of the sta	KIRCH	Joseph L.	Marlene	Erwin G. Hardtke, etux	Land Cont.	Aug.	28	8:30 A	M	576	S 34 ft Lot 1 Blk 41 Orig Plat Vil of Sauk City.
,		Eva K.		, , , , , , , , , , , , , , , , , , ,	383833	1972				371	Standard Sec. 20. Tiln Rob; Nt Swa Sba Sec. 20. Tiln
and the state of t	KINNAMON	Elgie L. Ismay B.		Vincent A. Stein, etux	W.Deed 383993	Sept 1972	6.	3:05	PM.		R6E; No No NW NEW Sec.29, T11N R6E.
•	KEEPERS	Glen B. Donna L.	•	Jon P. Bump, etal	Land Cont.	Sept	13	11:00	M	_371 - 121	Pt: NEA NWA & SEA NWA Sec.7, Tl2N R7E Town offairfiel
	WTDUDD				384094	1972				371 İ	
programme is the same of the s	KIRNER .	James A. Helen		Lyle A. Santo, etux Consumer's Co-op Oil				8:30 AI			Pt: St SE4 Sec.1-9-6
	KIRCHSTEIN	Frank Sr.		Company	384095 W.Deed	Sept		8:30 A		175	Pt: SE'4 NV & NE'4SW Sec. 12, TON ROE
	KID OU		Sharon K.		38),292	197	b l	-		FT 5 1	TOO " DO CHOOT ATEM "DRD * * " ATTTSEE "OT DRINK ATON * "DETINE
and the second s	KIRCH		walter A., Jr	. Farmers & Citizens Bank	4	<b>!:</b>	42	4:05 F	** <b>!</b>		Pt: WELSELSW' Sec. 1-9-6.
	KINZLER		Merlin	James N. Curry, etux	384386 W. Deed	1972 Sept.	28	9:40 1		374	Pt: Lots 1, 2, 3 in Block 1, Original Plat Village of Prairie du Sac being Pt: NENE Sec. 1-9-6.
e e sa e e e e e e e e e e e e e e e e e		A STATE OF THE STA	Mary Lou	The Federal Land Bank	384395	1972	l 1			270	St St NEta Sec. 32: SW NW Sec. 33. all Tien R3E.
and the second s	KINSMAN		Philip	of Saint Paul	Mortgage	Sept.	28	3:05 P		508	Pt: NW Sec.36, Tl3N R5E.
·	KIVLIN		Lois Robert V.	Village of Lake Delton	384583	1972 Oct.		3:30 ]	hve	_371.	The second of th
	1. Transmi		Sharon K.	*TITAGE OI DAKE WETCON.	Q.C.Deed 384795	1972	"	ון טכיכן	##!		Parcel of Land in Sec. 21, T13N, R6E, Vil Lake Delton
	KIRCH		Walter A. Jr.	Gordon R. Culver, etux	W.Deed 384802		16_	1:30 P	1	-371 -622	Lot 6 School View Sub. Village of Sauk City.
		Hilmer Florence M.	Virginia	Robert Slaney, etal	384802 W. Deed	1972 Oct.		3:55		371	
The second of th	KIETZKE	Chester	ATTRINITE	Troper o prancy e car	I.	11		55.0	r4		NW SE Sec. 36, TllN, R5E. E 48 ft of Lot 7 & E 48 ft of Lot 8, except N 1 ft
	KEMPTHORNE	Gerald C.		Bank of Spring Green	385005 Real Estate Sec. Agmt.	0ct.	21.	B: 30	AM	261	Lot 8, Block 10, Original Plat Vil Spring Green.
AND THE RESIDENCE OF THE SECOND SECON		,,,,			385064	1972			ii .	372	The state of the s
A to the state of many pages of the state of	KEITEL	100 00 00 1 P No. 1 P No. 1	Norine	Orlin Trager, etux	Land Cont.	Oct.	27	8:30		69	Sta NEA; NWA; Na SwaSec. 21 TION ROE w/ except.
	KERSTEN	Ton- M	Poron M	Branigar Lake Properties	385113	1972	, ,	ا مناجاً .	_  -		Lot 870 Remington Add Branigar's Dutch Hollow Lake
	NOILOTEM	Jean M Barbara	Roger M.	of Wisconsin, Inc.	Mortgage 385519	Oct. 1972	∪ر	9:45	171	. 351 271	Sub: 5 35 ft Lot 10 & N 41 ft 5 in. Lot 9 Blk 1 William
	KIRCH	James F.		Farmers & Citizens <sup>B</sup> ank Sar	kCity Mtg.	Nov.	15	10:00	М	689	r. Kelsey's Add Village of Prairie du Sac.
		Barbara A.		State of Wisconsin, Depart-	385520	1972	_			271_	5 35 ft Lot 10 & N 41 ft 5 in. Lot 9, Blk 1 William
	KIRCH	James F		ment of <sup>V</sup> eterans Affairs	Mortgage 385573	Nov. 1972	15	10:00	M.	691 272_	I. Kelsey's Add Village of Prairie du Sac.
	KELAND Trust by Trust	ee Karen Joh	nson .	Herbert F. Johnson	Assign.Mtg.	Nov.	17	8:30 A	Μ	i'-	Volume 265 of Mortgages on page 549.
	1	Judith A.	<u>-</u>		385727	1972			-	-372-	
	KIMPFBECK	Donald G.	•	Steven C. Sussek, etux =	W.Deed		27.	8:30 A	М 🖁	440	Lot 12 Plat of Happy Acres (Being Pt SE NW 8-12-6)
	KHANNA	Harita	Tilak R:	Branigar Lake Properties of Wisconsin, Inc.	385901 _ W.Deed	1972 Dec.	[], [	-10:10A		-372 -547	Lot 355 Sioux Trails Add Branigar's Dutch Hollow Lak
<ul> <li>Положения по солов им на напримендай подате в подате напримента на подате на подат</li></ul>	The second secon	Arlene			386001	1972	-			_272	The second secon
	KISSACK .	Charles	, , ,	Bank of Wisconsin Dells.	Mortgage		8-	8:30 /			NE SE Sec. 30, TI 2N R5E.
	KERSKA	Audrey L.	Roger L.	Bank of Spring Green.	386243 Mortgage	1972 Dec.	21	8:30 A		272 565	Pt: SE sec. 2, T8N, R3E
- NO 12 INVESTIGATION OF THE PROPERTY OF THE P		was ey 410		Wisconsin Surety Corporation	386310	1972		م در در در		272	Assigns.
	KENNEDY, Etal	Charles J.		Wisconsin Surety Corporation	n_Mortgage_	Dec.	26.	8:30 A	М	616	Volume 267 of Mortgages on page 409
	I * *	İ		II .	ii.	11	į. I	1	11	Ī	

	FAULTLESS RECORD INDEX	DANTOR								H. C. MILLER CO. MILWAUKEE - Y-88757
	SURNAME	GIVEN NAMES A TO K	GIVEN NAMES L TO Z	GRANTEE	. NO. OF INSTRUMENT 2. KIND OF INSTRUMENT	MONTH DA	RECEPTION HOUR	PART OF DAY	1. BOOK 2. PAGE	DESCRIPTION OF LANDS
	KINTZ		Ruby Paul Sharon K.	Marvin Hartje, etux	386511 W. Deed 386651	1973 Jan. 1973	8 8:30	AN	258 273	NWANWA Sec. 4, T12N, R3E; Also NWASWA Sec. 33, T13N, R3E; Pt: SWASWA Sec. 33, T13N, R3E. Lot 29, Crystal Lake Estates, part of NEA SEA Sec. 2
	KIRCH		Walter A.,	Jr. Farmers & Citizens Bank	Mortgage 386680		5 3:50	1 1	94 3 <b>73</b>	Roxbury Township, Dane County.
	KEIFER, etal	Josephine	Priscilla P.	George H. Searls	Q.C. Deed 387099	Jan. 16		1	414	Land in Mackey's 1st Add., City of Reedsburg. See Rec.
	KESSLER, Estate by I	er. Rep.	Mary Lou	Arden Hamilton The Production	Q.C. Deed 387368	Feb. 1		1.	4 55 273 554	Land in Block 9, Orig. Plat Vil. Prairie du Sac.
	KINSMAN KINSMAN		Philip Mary Lou Philip	Credit Association The Production Credit Association	Mortgage 387369 Mortgage	Feb. 28				Pt: NW Sec. 36, T13N, R5E.
	KIRSCHNER		Mary E.	Farmers & Citizens Bank	387423 Mortgage	1973	8 2:30 2 12:55		273 605	Signed Sec. 32; Swawd Sec. 33, Tl2N, R3E.  Lots 1 & 4, Blk. 31, Turner & Grubb's Add. Sauk City;  Pt: Lot 1 Blk. 30 Turner & Grubb's Add. etc.
		Archie R. Ar arl F. Frank Gustav R.		Farmers & Citizens Bank	387475	1973 Mar. 6			I 37 <u>L</u>	Outlot 19, Assessor's Plat, Village of Merrimac.
	KENNEDY	Fern E(Tabo	r)	James R. Kahl, etux	387559 W. Deed	1973 Mar	9 1:00		374	Gov. Lot 2, Sec. 25, TlON, R6E, Tn. Prairie du Sac.
	KEMP	Carol A.		The Reedsburg Bank	387572 Consumer Mortgage	1973 Mar. 12	2 10:	25 A	27	Pt: SW-NE-, NW-SE-, & SE-NW- sec. 15, T13N, RLE
	KIMPFBECK	Judith Ann. Donald G.		The Baraboo National Bank	Consumer Mortgage		10:2	5 AM		Pt: NE Sec. 27, Tl2N, R6E, etc.
	KEMP	Carol A.		M&I Northern Bank	387632_ Consumer Mortgage	11	16 8:30	AM		Lot 15, Blk. 15, Clark's Second Add. City Reedsburg.
	KEITEL		Norine	Orlin Trager, etux	387713 Q.C. Deed	11		1 1		Pt: N/2 Sec. 21-10-6 Signeria; NW 4 & N/2 Sw 4 Sec. 21, TION, R6E, with
	KEITEL		Norine =	Orlin Trager, etux	387714 W. Deed 387729	.1973 Mar. 20 1973	0   11:15	AM	511 274	exceptions. Lots 3 & 4 w/except Blk, 1 & Pt: Lot 2, Blk. 1
	KIRCHSTEIN	Frank, Jr.	Sharon K.		387729 Consumer Rea Estate Mtg. 387749	Mar. 2	27 70:30	d AN	97 374	Steidtmann's Add. Vil. Sauk City.
	KIRCH		Walter A., J	Farmers & Citizens Bank	W. Deed	Mar. 22		1	531 274	being Pt: When Sec. 1-9-6 Lot 5, School View Subdivision, Village of Sauk City,
	KIZER	Hubert Ray Florence R.	Sharo <b>n</b>	Advisory Board, Wisconsin	J 387922	1973	22 10:10		374	being Pt: W-E-SE-SE-SW-4 Sec. 1-9-6.
-	KIRCHSTEIN	Joseph S.	Milliam A	District, Church of Nazaren or. Farmers & Citizens Bank	II	1973			274	Pt: NWanwa Sec. 36, T12N, R6E, City Baraboo Lots 8 & 9, Pt: Lot 10 Blk. 1, Orig. Plat Vil. Merrimac.
	KIRNER	Fred		Richard L. Kirner, etux	Estate Mtg. 388495 W. Deed	1973 May 2				Lots 5,6, & 7 Blk. 1, Village Merrimack, etc.  Lots 7 & 8, Block 4, Oak Grove Sub. to Vil. Prairie du Sac,  also Pt: NWA NEW Sec. 1-9-6.
	KEHL	1164	Leonilla G. Russell P.	·	388526 Assign.Leas	1973	3 8:30	1 1	375	Assignment of Lease - See Record.
·	KELTER	Kenneth H		Paul J. Hodgson, etal	388678 Q.C. Deed	1973	10:30		375	Lots 33 & 34, Block 3, W. H. Jacobs Sub. Vil. Frairie du Sac being Pt: NW SE Sec. 1-9-6
,:	KELAND, TRUST BY Tr	ustee. Karen Jo	hnson	Herbert F. Johnson	388718 Assign.Mtg	1973 May 1	LL 8:30		275 130	Volume 265 of Mortgages on page 544.
÷:	KELAND, TRUST By Tru	1 1	nson	Herbert F. Johnson	388719 Assign.Mtg.	1973 May 1	L4 8:30	AM	275 132	Volume 265 of Mortgages on page 549.
	KETTER	Barbara Joseph E.  Katherine P.		Farmers & <sup>M</sup> erchants Bank	388795 Mortgage 388895	1973 May 16 1973	9:55	AM		Lot 3 Hills Crest Sub., City Reedsburg.
	KINNEY CARLET, THESE	Alfred B.		Robert L. Hiller, etux	.W. De ed 388921	May 21	8:35	AM	375 502 275	Pt: SWANEA & SEANWA Sec. 1, Tiln, R6E, City Baraboo.  Lots 3 & Lot 5 of Clemens Sub., a pt: NWA SWA
	KIRCH		Walter A., Jr.		Mortgage 389293	May 2:	2 10:3		310 275 606	Sec.1, T9N, R6E, Vil. Prairie du Sac. Pts. Lot 1,2,4 &5, Blk. 6, Vill. Prairie du Sac, See Rec. Volume 267 of Mortgages on page 409.
	•	Charles J.	Sharon K.	Midland National Bank	389299	June 11 1973			376	<b>∥</b>
200	KIRCH	Eulaine	Walter A. Roger L.	James P. Cunningham, etux  Leland Hutchison, etux	389460 W. Deed	June 11 1973 June 18			376	Pt. SW SE , Sec. 33, TION, R6E.
1.03	KEMP	Carol A.	nogor De	Pearl E. Jennings	389775 W. Dee d	1973 July 3				Lot 1, pt.lot2, Blk. 11, Orig.Plat, Vill. Prairie du Sac.  Lot 15, Block 15, Clark's Second Addition to  City Reedsburg.
	X <del>KZ1ZI</del> 4X*X	X <b>*EvI#In&amp;</b> *X	* <b>Kokok</b> * <b>k</b> *X		38458EX	XF6584X	1	1 1	7.876X	
	KEITH	Eulaine	Roger L.	Farmers & Citizens Bank	389786 Mortgage	1973 July 3	ľ	1 1	276	Pt: NE Sec. 2, Ton, R6E, Tn. Prairie du Sac
	KIRCH	Joseph L.	<sup>M</sup> arlene	Roger L. Keith, etux	389785 W. Deed	July 3	10:15	AM		Pt: NE SE Sec. 2, T9N, R6E, Tn. Prairie du Sac.
	KILGOŖE	Felicia G. James D.		Leon P. Kelly, etal	389802 - W. Deed	1973 July 5	8:30	AM		Lot 18 Heron Add. to Take Redstone Sub., etc.
] 	KEHOE, Estate	• . <u></u>	William M.	Connie L. Kehoe	390442 Cert. Term. 390575		2:45	PM	377 125 277	ot 3, Blk. 2, Thomas' Add. City Baraboo.
/ .	KERNDT		Walter T.	Lowell A. Follendorf, et		Aug. 13	3 11:45	A		Volume 223 of Mortgages on page 378.
	KIRCH	Joseph L.	Marlene F.	Firehouse Ltd. Sparta Federal Savings &	W. Deed 390803	Aug. 17			303	Pt: Lots 2 & 3/Hubbard's Add. Prairie du Sac. Pt. NEWNEY, 1-13-3. SENEY, Sec. 1-13-3, also
	KILEN	Joanne B.	Lawrence A.	Loan Association Richland Center Federal	<b>Mortgage</b> 390830	Aug. 23		1 1	<b>,215</b> 277	pt. NE NE 1, Sec. 1-13-3.  Lot 1, Plat of Laudon Flowage in SW LSE L
	KESSENICH PLACE	Jerome D.	Mary E.	Savings and Loan Associati	390875	1973	8:30		377	Sec. 8-8-3, Town Spring Green.
	KINGERY, Ptff.	Darlene J.		Vernon L. Kingery, Dfdt. Production Credit Assoc. of Baraboo, Wisconsin	60545 Fin.St.	1073		1 1	456 FILED	Livestock, mach. & mach. & equip. to be purchased, bees & bee equip., corn on Sz NW4 & NzSW4Sec.16, TION, R3E, Hear Creek, etc.
	KELTNER	•	Lorraine Lloyd W.	Leo A. Pizzolato, etux	391068 W. Deed	Aug. 3: 1973 Sept. 4	9:00	АМ		Lot 35 Plat of Pineland, North Lake Add. Tn. Spring Green, etc.
	KEYES	Alfred R.	Lorraine	The Reedsburg Bank	391198 Mortgage	1973 Sept.	10 10:3		277 M 531	Pt: $E_{2}^{1}SE_{4}^{1}$ Sec. 26, Tl2N, R4E.
	KIRCH	Toom T	Sharon K. Walter A.	Hubert W. McWane Jr. etux	W.Deed	1973 Sept. 18	10:30	AM	378 60	Pt. Swassa, Sec. 33. Tion, R6E.
	KIRKHUFF, Etal	Joan L. Curtis M. Irene		Robert Dougherty, etux Baraboo Federal Savings an	391603 Mortgage d 301718	1973   Sept. 1	28 4:20	PM	278 77	Frac. $NW_{\overline{\mu}}^{\overline{I}}$ Sec. 4, and $N_{\overline{Z}}^{\overline{I}}/NE_{\overline{\mu}}^{\overline{I}}$ Sec. 5, & $NE_{\overline{\mu}}^{\overline{I}}$ Frac. $NW_{\overline{\mu}}^{\overline{I}}$ Sec. 5, all Ti3N, R5E. Frac. Lot 32 First Add. to Hiawatha at Dells w/except.
	KESLER	Arthur H.		Loan Association	Mortgage	1973 Oct. 3	3 1:15	PM	278 154	Lot 32 First Add. to Hiawatha at Dells w/except.  Lot 33, First Add. to Hiawatha at Dells
.!!			<u> </u>	l						W

FAULILESS RECORD INDEX	DANTOS					)FC="=	-1		
SURNAME	RANTOR GIVEN NAMES A TO K	GIVEN NAMES L TO Z	GRANTEE	1. NO. OF INSTRUMENT 2. KIND OF INSTRUMENT	DATE OF F	<del></del>		BOOK PAGE	DESCRIPTION OF LANDS
KEITH		Roger S.	P. Keith Hackett	392001 L.Contr.	1973 Oct. 1	9 8:30		378 490	Pt: SW <sup>1</sup> <sub>4</sub> NE <sup>1</sup> <sub>4</sub> Sec. 28, Tl2N, R7E.
KIEMLE	Dietrich_	S. Nancy R.	Erwin Kiemle, etux	392121 W. Deed	1973 Oct. 25	8:30 A	M	378 575	Pt: $NE_{\mu}^{1}SE_{\mu}^{1}$ Sec. 24, T1ON, R6E, Tn. Prairie du Sac
KINNEY	Hazel I.	,	Philip A. Bassett, etal	392275 W. Deed		3:15			Pt: Lot 9, Blk 33 City Baraboo form. Adams.
KIMBALL		Laura E.	Vivian P. Howard	392360 Pr.Atty.	1973 Nov. 5			378 736	Power of Attorney - See Record.
KIRCH	Joseph L.	Marlene	Farmers & Citizens Bank	392596 Assign.L.C	1973			379 207	Volume 370 of Deeds on page 576
KIRKLAND	Kathleen	Richard L.	Ruth H. Hart	392820 Mortgage	1973 Dec. 3			279 234	Pt. NELSEL Sec. 26. TION. R6E.
KINNEY	Kathy J.	Timothy C	and the state of t	392913 Mortgage	1973 Dec. 10	i I	м	279 286	Green. Pt: Lot 1, Blk 1, Lesson & Parr's Add. Vil.Spring/
KINNEY, Etal	Hazel I.	ra amounta announcementalement common room commoners	Ben A. Thielitz, etux	393085	1973	-	PM	379 626	Pt: Lots 1 & 2 Blk 12 Baraboo (oldplat)
KELAND	antinoles assessed on an an action of a discovering sequence.	Willard H.		393105 Pr.Attorney	1973			379 639	Power of Attorney - See Record.
etal KELAND, Trust(Trus	too) Komen Tok	. Mild Million (Million dam um H almb d million d tre verschiter (Million auf 1877)	Justice Mortgage Investo	393106	1973		i	279	Vol. 265 of Mortgages on page 549. Vol. 272 of M P. 1. Vol. 275 Mtg. p. 132, etc.
	Bernard F.	IIISOII		393213 Ord.Sum.Set.	1974	9:57	AM S	379	Land in City Reedsburg-Orig. Plat, See Record.
KELLNER, Estate KIRCHSTEIN	Frank, Jr.	NAMES AND ASSOCIATE ASSOCIATION ASSOCIATIO	Baraboo Federal Savings & Loan Association	393601 W.Deed	1974	]		380	Pt: Lot 1 and all Lot 2 Block 43, Original Plat
	riam, or.	TT - 11 A		393612	Jan. 30		1 3	309 380	Village of Sauk City. Lot 5 Clemens Sub. to Vil. Prairie du Sac in NW14
KIRCH		walter A.,	r. Edward A. Miller, etux The Baraboo National Ba		Ján. 31 1974			280	$SW_{+}^{1}$ Sec. 1, T9N, R6E
KEHOE	Connie L.	MARCHA MINISTRALIZARI AND SATURITAL SAR SAR SAR AT AT AT AT AN AREA.	State of Wisconsin, Depart	H 393711	1974	1:18	PM 1	49 280	Lot 3 Blk 2 Thomas' Add. City Baraboo.  Green.
KINNEY	Kathy J.	Timothy C.	ment of Veterans Affairs  National Mortgage	Mortgage 393730	Feb. 11			280	Pt: Lot 1 Blk 1 Lesson & Parr'sAdd. Vil. Spring
KIRKPATRICK, Etal	John	Patricia A.	Corporation	Mortgage 393768	Feb 11	3:35	PM	108 280	Lot 3 Volume 1 Certified Sur. 125 Tn. Greenfield Lots3, 66, 67 Ault's Add. Lake Virginia/Th. Excels
KESSLER		Robert E.	The Reedsburg Bank .	Mortgage 393900	Feb. 15	8:30	м і	.45 380	Pt: Lot 1 Blk 2 Mott's First Add. City Reedsburg
KESSENICH		Marie	Peck's Feed & Grain, Inc.		R "	3:15		567 280	$SE_{4}^{\frac{1}{4}}; E_{2}^{\frac{1}{2}}SW_{4}^{\frac{1}{4}}; SE_{4}^{\frac{1}{4}}NW_{4}^{\frac{1}{4}} Sec. 32, TION, R3E$
KELTER	Katherine	CONTRACTOR OF THE CONTRACTOR O	Hubert M. Kelter, etc The Federal Land Bank			8:30		245 280	Volume 152 of Mortggages on pge. 483
KELSEY	Joel M.	Richard C		Mortgage 394030 Cert.Deter. Descent	Mar 1	1:25	PM		$W_{2}^{1}NW_{4}^{1}$ , $NW_{4}^{1}SW_{4}^{1}$ Sec. 27; $E_{2}^{1}NE_{4}^{1}$ Sec. 28 Tlln, R4E
KILEY, Estate	W A siles desired environmental time is no	Viola Schlos	ser Patricia Nee	Cert.Deter. Descent 394204	Mar. 6	8:30		651	Pt: $N_2^1 S E_{\frac{1}{4}}^1 N E_{\frac{1}{4}}^1 N W_{\frac{1}{4}}^1 S e c.$ 18, T8N, R4E Pt: $S W_{\frac{1}{4}}^1 S e c.$ 11, T12N, R4E (a/k/a Assessor's Lot
KINSER, Etal	Anita	William Ma			Mar. 18	10:05	AM	47 280	226 Assessor's Plat City Reedsburg) Lot 15 Williams Estates, Town of Reedsburg, in
KELLOGG, Etal	Kathy J.	AAAAAAAAAAAAAAAAAAAAAAAAAAAAAAAAAAAAAA	Sparta Federal Savings and Loan Association	394200 Mortgage 394449		10:05	AM	485 280	SE <sup>1</sup> / <sub>4</sub> NE <sup>1</sup> / <sub>4</sub> Sec. 12, Tl2N, R4E, Tn. Reedsburg.
KEMP	Carol A.	W MAR NO E I HAV NO B. HAVE MAD SIMMARIAN PROPORTION AND AND AND AND AND AND AND AND AND AN	The Reedsburg Bank	Mortgage 394453		10:25	AM	594	
KEHL	Cheryl Arthur		The Production Credit Association of Baraboo	Assign.L.C.	Mar. 29	2:25	PM 2	250	Assigns Vol. 380 of Deeds on pag e 575.
KEHL	Ch <b>e</b> ryl Art	At 177 10 MPONOTON MATERIAL MATERIAL MATERIAL STATE OF 1 1 1 1 1 1 1 1 1 1 1 1 1 1 1 1 1 1	Production Credit Association of Baraboo	64767 Fin. St.	1974 Mar. 29	2:25	PM	FILED	80 Acres of Corn on W2 Sec. 16, TlON, R3E.
KERNS, Estate	Charles	MANU	Leona Kerns	394590 Cert.Term. 394623	1974 Apr. 9	3:45 F	M	381 348 381	$NW_{i_{+}}^{1}$ $NE_{i_{+}}^{1}$ $Sec.3$ , also $Pt$ ; $NE_{i_{+}}^{1}$ $NW_{i_{+}}^{1}$ $Sec.3$ , $TLIN$ , $R3E$ .
KERNS, By Gdn.	adin at the street for the size of the state	Leona A.	Melvin H. Schulenburg, et	ux L.Contr	1974 Apr. 11	8:30	AM	370	NWHNEH Sec.3; Pt:NEHNWH Sec. 3, TllN, R3E
KELLOGG	Kathy J.	T AN ANGENING COMPANION AND THE ANALOGO FRANCE FRANCE OF THE T. DANGERS OF THE THE TANGEN	Wayne N. Reineke	394746 Affidavit 394809	1974 Apr. 17	8:30	AM 1	381 484 281	Lot 15 Williams Estates Tn. Reedsburg( $SE_{\frac{1}{4}}^{\frac{1}{4}}NW_{\frac{1}{4}}^{\frac{1}{4}}$ Sec 12-12-4) Vol. 381 P. 86. Vol. 280 P. 485
KISSACK	Avonelle M		Bank of Wisconsin Dells	Mortgag e	Apr. 19	8:30	АМ	124	Pt: Sec. 28, T13N, R6E - See Record.
KIEFFER	Barbara James B.		The First National Bank 8 Trust Company of Baraboo	Mortgage	1974 Apr. 25	11:20	AM	281 217	Pt: Lot 67 City Baraboo (Warren Park Add.)
KEMPTHORNE	Gerald C.		Bank of Spring Green	394966 Mortgage	1974 Apr. 29	8:30	AM	281	Pt: Lots 7 & 8 Blk 10, Orig. Plat Vil. Spring Gre
KEMPTHORNE	Gerald C.M.D	• Maria	Bank of Spring Green United States of America	394967	1974	1	2	281 263 281	Pt: NW4NW4 Sec.6, T8N, R4E, Tn. Spring Green.
KERSKA	Janet A.	Larry E.	United States of America Farmers Home Administrati	on Mortgage	Apr. 30	11:50		287	Lot 9 Rivercrest Sub. City Baraboo
KIMPFBECK	Judith Ann Donald G.		Lawrence Senger, etw	395114			,,,,,	382 35	Pt: $NE_{4}^{1}SW_{4}^{1}$ Sec. 27, Tl2N. R6E
KIMPFBECK	Judith Ann Donald G.		Robert D. Frank, etux	395120 W. Deed	1974 May 3	***************************************	PM	382 38	
KEHOE	Connie L.			395231 L.Contrac	1974		38	82	Lot 3 Blk 2 Thomas' Add. City Baraboo.
okstaniani kalikus promodul kipi i polimina mikadan kalikus kalikus oksa mikana amaz az a akida pi li z saz sa	Caroline		Gary R. Schmidt, etal	395233 W. Deed	1974	11:30		119 382 126	Lot 16 Bob-O-Link Add. Lake Redstone Sub., etc.
KENDRA KIRKPATRICK	John C.	THE REPORT OF THE PARTY OF THE	Walter L. Grajek, etal  Michael Piaskowski	395244 Q.C.Deed	1974	8:30	İ	382	Lot 16 Bob-O-Link Add. Lake Redstone Sub., etc. (Devil's Crown Sub., Lot 3) $SE_{\mu}^{1}SE_{\mu}^{1}$ Sec. 15, Tlly R7E, Tn. Greenfield/
KINGERY	TOTAL A SECURITION OF A SECURI		., ,	395474	1974			382 338	Pt. Lot 10, Blk. 1, City of Baraboo, form. Adams.
	Darlene J.		Gene A. Clingman, etux	W.Deed 395477	1974	2:46		382	
KEMPTHORNE	Gerald C.	Maria Sharon K.	John W. Johnson, etal	L.Contract 395808	1974	8:30	2	339 282	Pt: NW HNW Sec. 6, T8N, R4E Lots 13 and 14 Block 22 Turner; and Grubb's
KIRCH			Jr. Farmers & Citizens B		1974	10:35		105 383	Add. Village of Sauk City. Lot 3 Clemens Subdivision Vil. Prairie du Sac in
KIRCH	- MI was 10 Am American and 1 and 10	Walter A., J	-	396306	1974		PM	40 383	$N^{W_{\frac{1}{4}}SW_{\frac{1}{4}}}$ Sec. 1, T9N, R6E. Pt: Lot 3 and Pt: Lot 2 Block 6 Skupniewitz's
KIEFFER, Estate	Dorothy D.	Raymond C.	Helen H. Kieffer	_Cert.Term. 396335 	1971	11:30	li	277 383 293	Sub. City Baraboo
KILPATRICK	George A. Dorothy D.		John E. Kassner, etal	396336	1974	10:30	Carrie 1		Pt. Gov't. lot 6, Sec. 17-10-7, Town of Merrimac.
KILPATRICK	George A.		John E. Kassner, etal	Land Cont.	July 3	10:30		<b>383</b> <b>294</b> 383	Pt. Gov't. lots 5 & 6, Sec. 17-10-7. Pt: Lots 2 & 3 Block 6 Skupniewitz's Sub. City
KIEFFER	Helen H.		Denis W. Terry, etux	396723 W. Deed	July 25	3:15	PM		Baraboo being Pt: NW TNE &NE NE Sec. 35-12-6



FAULTLESS RECORD INDEX	RANTOR		l .	1	DATE	OF R	ECEPTION	v I		
SURNAME	GIVEN NAMES A TO K	GIVEN NAMES L TO Z	GRANTEE	1. NO. OF INSTRUMENT 2. KIND OF INSTRUMENT	MONTH	DAY		$\overline{}$	1. BOOK 2. PAGE	DESCRIPTION OF LANDS
KEIERLEBER	Catherine		Dean Labansky, etux	396902 W. Deed	1974 Aug. 19	5	8:30	AM	383 70 <b>3</b> 384	Pt: $S_{2}^{1}N_{2}^{1}NE_{4}^{1}NE_{4}^{1}$ Sec. 21, Tl2N, R4E
KINSMAN	Glenn B.	Tillie M.	Philip . Kinsman, etux	397159 W. Deed	Aug.	19	10:1¢	AM.	126	$N_{2}^{1}NE_{4}^{1}$ Sec. 32, Tl2N, R3E
KEMPTHORNE, Etal	Gerald C.		Bank of Spring Green	397209 Mortgage 397472	197 Aug. 1974	21	8:30	AM	283 460 <b>384</b>	Lot 6 Blk 24 Vil. Spring Green
KIMBALL	Toon	Laura	Vivian P. Howard, etal	W. Deed 397508	Sept. 197	6	2:40	PM.	361 284	Lot 2, Block 14, Vil. of Lyons, now Vil. of W. Baraboo. $NE_{\frac{1}{4}NE_{\frac{1}{4}}}^{\frac{1}{4}}$ ; $NW_{\frac{1}{4}NE_{\frac{1}{4}}}^{\frac{1}{4}}$ ; $NE_{\frac{1}{4}NW_{\frac{1}{4}}}^{\frac{1}{4}}$ ; Sec. 5; $W_{\frac{1}{2}NW_{\frac{1}{4}}}^{\frac{1}{4}}$ ; $E_{\frac{1}{2}NW_{\frac{1}{4}}}^{\frac{1}{4}}$
KIRKHUFF, Etal	Joan Curtis M.		Monona Grove State Bank	Mortgage	Sept	10	8:30	AM	1	Sec. 4, T13N, R5E.
KILPA TRICK	Dorothy D. George A.		Bank of Prairie du Sac	397578 Mortgage 397650 19	1974 Sep.	12_	LO#30	AM	284 32 384	Pt. NE-4NE-4, Sec. 18-10-7.
KESSENICH	W . MITORITORIUM RETURNAM RETURNAM AUGUSTUS CONTRACTORIUM AUGUSTUS AUGUSTUS CONTRACTORIUM AUGUSTUS AUGUS AUGUSTUS AUGUSTUS AUGUSTUS AUGUSTUS AUGUSTUS AUGUSTUS AUGUST	Marie	Peck's Feed & Grain, Inc.	W. Deed	Sept. 1974	17	8:30_	MA	492 384	Pt: $S_{\frac{1}{2}}^{\frac{1}{4}}SE_{\frac{1}{4}}^{\frac{1}{4}}SW_{\frac{1}{4}}^{\frac{1}{4}}$ & Pt: $W_{\frac{1}{2}}^{\frac{1}{2}}SE_{\frac{1}{4}}^{\frac{1}{4}}SW_{\frac{1}{4}}^{\frac{1}{4}}$ Sec. 32, Tion, R3E
_KISSACK	Avonelle	Ray	Bobby G. Henthorn, etux	397679 W. Deed	Sept 1974	.18	8:30	AM	511 284	Pt: $SE_{\mu}^{1}SE_{\mu}^{1}$ Sec. 15, T13N, R6E
KERSKA	Audrey L.	Roger L. Sharon K.	Bank of Spring Green	397740 Cons.R.E. Sec. Agmt. 397754	Sept.	23	8:30	AM	174 284	Pt: SE1 Sec. 2, T8N, R3E
KIRCH		Walter A., Jr	1	Mortgage	Sept.	23	12:10		182	ots 15 & 16 Blk 22 Turner & Grubb's Add. Vil. Sauk City
KELSO	Hugh B.	Virginia M.	Branigar Lake Properties of Wisconsin, Inc.	397793 Q.C.Deed	1974 Sept	25	9:45	_AM	384 623	Lot 241 Alpine Add. Branigar's Dutch Hollow Lake Sup. Pt: SW1NW1 Sec. 34, Tl2N, R6E
КЕНОЕ	Connie L.	e de de l'entreme des desentantementales confessiones constitues dans de soud cap	The Baraboo National Ban		197 Oct.	<u> </u> 3	1:37	PM	305	Pt: SWISWI Sec. 36, Tl2N, R6E, City Baraboo etc.
KIRCH		Sharon K. Walter A., Jr.			1974 Oct.	*** *********	بر: 44	AM.		Lots 13 & 14 Blk 22 Turner & Grubb's Add. Vil.SaukCity
KENYON	George W.	Theresa E.	Baraboo Federal Savings and Loan Association	398417 Mortgage		4 1	10:30	AM .	284 641	Pt: $NE_{\mu}^{1}NW_{\mu}^{1}$ Sec. 19, Tion, R5E
KENYON	George W.	Theresa E.	Harlen Slotty, etal	398418 Mortgage	1974 Nov.	4	LO:30		284 644	Pt: $NE_{\mu}^{1}NW_{\mu}^{1}$ Sec. 19, $TION$ , R5E
KESSLER, Etal	Irene(Lipke)		Farmers & Citizens Bank	398451 Mortgage	197 <sup>1</sup> Nov.		2:15	PM	284 679	$N_{2}^{1}NE_{4}^{1}$ Sec. 19; $SE_{4}^{1}SE_{4}^{1}$ ; $E_{2}^{1}SW_{4}^{1}SE_{4}^{1}$ Sec. 18, Tion, R6E
KESSLER		Patricia A. Robert E.	The Reedsburg Bank	398530	1974 Nov.		8:00		284	Lot 3, Ault's Add., Lake Virginia Sub., Town Excelsior
KESSENICH		. Material Control of the Second Control of Material Control of Material Control of Cont	Peck's Feed & Grain, Inc.	398533 W.Deed	1974 Nov.		8:00	· ·	385	Pt. SwaSE4, Sec. 32-10-3.
KINNEY .	A NATIONAL MATERIAL PROPERTY OF THE PARTY OF	William J.	Arthur C. Templin, etux	398654	1974		10:00		385	Pt: NEuNEL Sec. 5, TllN, R3E, etc.
KINGSFORD, Estate	Harold A.	Table after the Children St. Commission of the Commission of the Children of t	Joy G. Kingsford	398758 Fin.Jgmt.	1974		9:40		385 649	Pt. lots 2 & 3. Blk. J. Crawford's Add. City Baraboo
KESSENICH		Marie	Bank of Spring Green	398988 Mortgage	1974	-	3:30		285	Lot 1. Blk. 5. Orig. Plat. City Baraboo, etc.  SE <sup>1</sup> / <sub>4</sub> ; E <sup>1</sup> / <sub>2</sub> SW <sup>1</sup> / <sub>4</sub> ; SE <sup>1</sup> / <sub>4</sub> NW <sup>1</sup> / <sub>4</sub> Sec. 32 TlON, R3E w/except.  See Record.
KELLOGG	Kathy J.	***************************************	Mr. & Mrs. Norman Reineke,	399003	1974	1	4:10	- 1	386 90	Lot 15 Williams Est. located inthe SE <sup>1</sup> <sub>4</sub> NE <sup>1</sup> <sub>4</sub> Sec. 12 T12N, R4E, Tn. Reedsburg.
KILPATRICK, Etal .	Dorothy D George A.	1 to reacond the control of the cont	Sauk County	399087 W. Deed	1974 Dec.		1:35	PM	386	parcel of land in G. L. 5 Sec. 17, TlON, R7E, Tn. Merrima
KILPATRICK	Dorothy D. George A.	· · ·	JohnE. Kassner, etal	399088 Q.C.Deed	197	4	1:35		386	Parcel of land in G.L. 5 & 6 Sec. 17-10-7 Tn. Merrimac
KILPATRICK	Dorothy D George A.	as anno no attornomeno, reclaminario recomminante rivolumo su ( mas as anno	John E. Kassner, etal	399089 Q.C.Deed	1974 Dec.		1:35		386	Outlot 1 Plat of Summer Oak Coves, Tn. Merrimac
KILPATRICK	Dorothy D. George A.		John E. Kassner, etal	399090 Q.C.Deed	1974		1:35		386	Lots 25 thru 36 incl. Lots 38 thru 45 incl. Summer Oak Coves, Tn. Merrimac
KIRSCHNER	, · · dcorgo:	Mary E. William E.	Farmers & Citizens Bank	399099 Mortgage	1974		8:45		285 402	Lots 1 & 4 Blk 31 Turner & Grubb's Add. Sauk City; Pt: Lot 1 Blk 30 Turner & Grubb's Add., etc.
KEMMER	Gerald J.	Margaret L		399390	1975 Jan.	i i-	2:30		285	t: Lots 1 & 2 Blk 28 City Baraboo, form. Adams.
KESSLER		Patricia A Robert E.		399392 Mortgage	197 Jan.	5	8:30		285	Lot 3 Ault's Add. to Lake Virginia Sub., Tn. Excelsion
KISSACK	Arlene Charles	·	Bank of Wisconsin Dells	399434 Mortgage	1975		8:30		285 614	NE SEL, Sec. 30-12-5.
KERNDT		Walter T.	Lowell A. Follendorf, et	399464	1975 Jan.	1	1:35		285 641	Volume 223 of Mortgages on page 376
THE IS I PROPERLY REPORTED BY THE COLUMN TRANSPORT OF THE CONTRACTOR OF THE COLUMN TRACT		William A.		399471	1975		8:30		386	
KIRCHSTEIN	TT_444	WX.T.T.AW		399541	1975	1			518 386 552	Pt: Lots 5,6,7, Blk 1 Orig. Plat Vil. Merrimac.  S1 Lots 7 & 8 Blk 4 Wallace's Add. City Baraboo
KILIAN, Estate	Hattie L.	жен 1940, начанияния по и г на миновиниянияния контонии	Mrs. Helen Niles, etal Baraboo Federal Savings	Fin. Jdgmt. 399551	1975				285	MINE OF REPORT OF THE PARTY OF
KESKEY	Carroll M.	Marvin F.	and Loan Association	Mortgage 399668	1975		9:50 /		386	Pt: Lot 12, Blk 3 Peck's Add. City Baraboo form.Adams
KILPATRICK	George A.  Dorothy D.		Division of Highways	Access Cov.			8:30			Pt: Gov. Lot 5 Sec. 17, TlON, R7E
_KILPATRICK	George A.	• INSURANCE INTEREST TO THE PROPERTY OF STREET AND ADDRESS OF THE PROPERTY OF	John E. Kassner, etal	399704 W. Deed 399717	II 1975	1	2:40		- 386 I	Lot 15 Summer Oak Coves In. Merrimac
KIRCHSTEIN, Estate	A SANGER OF STREET AND A SANGE OF THE SANGE	LaVonne J.	G. R. Kirchstein	Abr.Fin.Jdg 399897	nt.Feb 1975	•11	10:35	MA	686 38 <b>7</b>	Lot 12 & 5 Plat of Sunrise Shor, Tn. Merrimac
KE TTERHAGEN .	John A.	TARIFFE TO THE TO THE THE THE STREET THE THE THE TENE TO A STREET THE THE THE THE THE THE THE THE THE	Daniel E. Berns, etal	Q.C.Deed 400080	Feb.	26	8:30	AM	<b>7</b> 5 387	Pt. Swaswa, Sec. 28-9-3. Pt: Lots 10 & 9 Block 1 William T. Kelsey's
KIRCH	James F.	e ne okoniuminoosiisino inkuliiniisinoosii isonii i minoosi a a k	Barbara A. Kirch	Q.C.Deed 400081	Mar. 197	12 5	8:30			Add. Vil. Prairie du Sac
. KIRCH.	Barbara An	n	James Frank Kirch	Mortgage 400323		15	8:30	AM	355	Pt: Lots 10 & 9 Block 1 William T. Kelsey's Add. Vil. Prairie du Sac Lots 3, 4, Blk 21 Turner & Grubb's Add. Vil. Sauk City
KIRCH	The statement of the facilities of the statement of the s		Jr. Farmers & Citizens B			31 .		il	523 387	being Pt: NE+NW+ Sec.12-9-6, etc.
KELTER, Est. by Per	Rep. Katherin	e	Loretta M. Aron	Per.Rep.Dee		14	8:30	AM	572 387	Lot 6 Blk 35 Orig. Plat Vil. Sauk City
KIRNER	James A.		Lyle A. Santo, etúx	W. Deed 400608	Apr.	16	8:30	ΑM	604 286	Pt: S\frac{1}{2}SE\frac{1}{4} Sec. 1-9-6
KIEFFER	Jewel E.	Robert, Jr.	Theodore J. Hellenbrand, e	11		16	9:15	AM	729 387	Pt: $SE_{4}^{1}NE_{4}^{1}$ Sec. 18, TllN, R5E, Tn. Freedom
KERRSEN		Lula .	Wisco Camps, Inc.	W.Deed 400781	Apr.	22	8:30	AM.	· 657	Pt: Frac. Gov. Lot 2 & SE <sup>1</sup> <sub>4</sub> NW <sup>1</sup> <sub>4</sub> Sec. 4, T13N, R6E  Lot 7 Lakeway Acres in SW <sup>1</sup> <sub>2</sub> NW <sup>1</sup> <sub>4</sub> Sec. 12, T11N, R6E
KELL	John R. Cheryl	Patricia M.	of Veterans Affairs	400781 Mortgage 400789	Apr.		10:55	MA		& water rights in Vol. 363 of Deeds on page 147
КЕНЬ	Arthur		Alex Zaluckyj, etux	W. Deed	Apr.	28	3:35	PM	722	$N_{2}^{1}SW_{4}^{1}$ ; & $S_{2}^{1}NW_{4}^{1}$ Sec. 16, T10N, R3E

1	LOCATE	NAME	BY	REFERENCE	то	KEYTABLE	IN	FRONT	OF	THIS	SECTION.

FAULTLESS RECORD INDEX	LOCATE NAME E	BY REFERENCE TO K	EYTABLE IN FRONT OF THIS SECTION.						(22-I)
SURNAME	GRANTOR GIVEN NAMES	GIVEN NAMES L TO Z	GRANTEE	1. NO. OF INSTRUMENT 2. KIND OF INSTRUMENT	·	RECEPTION		1. BOOK 2. PAGE	DESCRIPTION OF LANDS
SURIVAME	А ТО К	L TO Z		401184			OFDAY	388	Davida Citta
KIRCH		Walter A.,Jr	II	W.Deed	1975 May 22	8:30	_ AM	272	Sauk City Lot 15 & 16 Blk 22 Turner & Grubb's Add. Vil./
KEELE	Eilene L. Bruce A.	e filocolomous anno es communicación de	Baraboo Federal Savings and Loan Association	401369 Mortgage	1975 June 3	10;0	MA	556	Assessor's Lot 14 Blackhawk Assessor's Plat Tn. Troy
KIRCH		Sharon K. Walter A.,Jr	. Noel Ferry, etux	401657 W. Deed	1975 June 1	9 10:40	AM	388 615	Lots 3 & 4 Block 21 Turner and Grubb's Add. Vil. Sauk City
KIRCHSTEIN, Est. b	y Per.Rep. Gusta		LaVern L. Weisensel, etux	401789 W. Deed	1975 June 30	10:15	AM	388 678	
KIRCH	Terretorn at 2 - Stagenseamenenenenen amonttett Terretornagen stager, som ge studen påde	Sharon K.	r. Farmers & Citizens Bank	401859 Mortgage	1975 July 2	-	AM	288 202	Lot 2 Clemens Sub. Vil. Prairie du Sac in NWISW
KESSLER, Etal		Robert E.	Venture Development, Ltd.	402023 W. Deed	1975 July 14		PM	389	Sec. 1, T9N, R6E, Pt: $NW_{+}^{1}SW_{+}^{1}$ & $SW_{+}^{1}SW_{+}^{1}$ & Pt: $NE_{+}^{1}SW_{+}^{1}$ & Pt: $SW_{+}^{1}NW_{+}^{1}$ Sec. 4, T13N, R6E & Pt: $S_{-}^{1}NE_{+}^{1}$ Sec. 5-13-6 Tn.De
KEPLER		Maureen M. Raymond J.	Bank of Spring Green	402173 Mortgage	1975 July 23	. ,		288 403	Pt: Lots 4, 5, 6, Blk 25 Vil. Spring Green, etc
KINSMAN, Etal	John G.		Chief Cloud's Authentic Indian Village, Inc.	402183 W. Deed	1975 July 23		1	389 348	Pt: SW <sup>1</sup> / <sub>4</sub> SW <sup>1</sup> / <sub>4</sub> Sec. 10, Tl2N, R6E, Tn. Delton
KIRCH		Sharon K. Walter A.,Jn		402312	1975 July 30		ll ll	288	Lot 16 Clemens Sub. Village of Prairie du Sac i
I II NOV ANY AS IN PROTESSORAND COMPANY OF PASS ON A MAN OF MANY EXCHANGES AND ASSESSMENT AND ASSESSMENT AND ASSESSMENT A		And the street emphisions a family face of the street of t		402317	1975 July 31			389	$NW_{+}^{1}SW_{+}^{1}$ Sec. 1, T9N, R6E Lot 2 Clemens Sub. Vil. Prairie du Sac in $NW_{+}^{1}SW$ Sec. 1, T9N, R6E
KTRCH		Walter A., Jr. Sharon K.		402489	1975			288	Lot 17 Clemens Sub. Village of Prairie du Sac i
KTRCH		warter A.	Jr. Farmers & Citizens Bar	402668	1975	110:15		617 389	$NW_{\pm}^{1}SW_{\pm}^{1}$ Sec. 1, T9N, R6E.
KINGSFORD	Joy G.	er av er mu ene som me en me mune ensamme ensakernhetetistetenn	Marvin_S. Kreisman, etux_	W.Deed 383314	1972	1:50		<b>701</b> 370	Lot 1, Blk. 5, Orig.Plat, City of Baraboo.
KIRCHSTEIN	James .	Sara	Village of Sauk City	W. Deed 403025	Aug. 16	8:15	AM	412 289	Land in S6,T9N,R7E, Vil. of Sauk_City.
KESSENICH		Marie	Bank of Spring Green Baraboo Federal Savings	Mortgage 403374	Sep. 10	8:30	M	279 289	$SE_{\mu}^{1}$ ; $E_{2}^{1}SW_{\mu}^{1}$ ; $SE_{\mu}^{1}NW_{\mu}^{1}$ , Sec. 32-10-3, w/exceptions. w/except
KENT	Kathleen A.		and Loan Association	Mortgage 403438	Sept. 3	0 1:50	PM		Lots 8 & 9 Blk 2 W.H.Jacob's Sub. City Baraboo/
CILEN	Joanne B.	Lawrence A.	John E. Swinburne	W. Deed 403804	0ct. 3	8:30	AM		Pt: $NE_{\mu}^{1}NE_{\mu}^{1}$ & Pt: $NE_{\mu}^{1}NE_{\mu}^{1}$ Sec. 1, Tl3N, R3E
KILEN .	Joanne B.	Lawrence A.	Brady Investments	₩.C.Deed	Oct. 22	8:30	АМ	24	Pt: $NE_{4}^{1}NE_{4}^{1}$ Sec. 1, T13N, R3E
KIRCHSTEIN	James	Sarah	John H. Nolden, etux	403908 W. Deed	1975 Oct. 28	1:10	PM	391 102	Pt: Gov. Lot 7 Sec. 6, T9N, RÆ
KEHOE	Mrs. Conn	ie L.	Timothy A. Nolden, etux	404019 W. Deed	1975 Nov. 3	12:5	7 PM	391 171	Pt: SW SW Sec. 36, Tl2N, R6E Peck's Add. CityBa
CIRCHSTEIN, Estate	Gustav R.		Gustav R. Kirchstein II	404310 br.Fin.Jdgt		9:50	AM	340	Lot 13, Lot 12, Lot 5 Plat of Sunrise Shore Fown of Merrimac
KIRCH	AND THE PROPERTY OF THE PROPER		r. Thomas W. Murphy, etux	404353 W. Deed	1975 Nov. 19	10:05	MA		Lot 16 Clemens Sub. Vil. Prairie du Sac in NW15W1, Sec. 1, T9N, R6E
KINSMAN ,		Mary Lou Philip	Saint Paul The Federal Land Bank of	404383 Mortgage	1975 Nov.20	9:59	AM	291 11	$S_{2}^{1}S_{2}^{1}NE_{4}^{1}$ Sec. 32 $SW_{4}^{1}NW_{4}^{1}$ Sec. 33 Tl2N, R3E. Pt:NW Sec. 36, Tl3N, R5E.
KELL		Vivian M. Terry L.	The Baraboo National Bank	404527 C.R.E.Sec.A	1975 gt.Dec. 1	1:35	_PM	291 132	W1 Lots 1 & 2 Blk 1 Victory Heights Gity Barabo
KINGSFORD	Joy G.		Quinlan's, Inc.	404538 Land Cont.	1975		PM	391	Pt. lot 4, Blk. 35, City Baraboo, form. Adams.
KIPPLEY	Clara Jane	Leon	Loraine C. Horne	404553 W. Deed	1975 Dec. 2			391	t: Lot 4 Blk 32 Turner & Grubb's Add. Vil. Sauk
KINSMAN, Etal		Mary Lou Philip	The Federal Land Bank of Saint Paul	404579	1975			291	Vol. 273 Mtgs. page 554 & Vol. 273 Page 556. $S_{2}^{\frac{1}{2}}$ Sec. 32; $SW_{\frac{1}{4}}NW_{\frac{1}{4}}^{\frac{1}{4}}$ Sec. 33, Tl2N, R3E, etc.
KESKEY	. Carol M.	Marvin F.	Wilbur A. Capener	Sub. Agmt.	1975 Dec. 11	2.27	PM PM	29] 267	W <sup>1</sup> / <sub>2</sub> Lot 4 all Lot 5 Blk 18 Vil. West Baraboo
KIEFFER	uninanana manana an arana, an arranana an arranana an arranana an arranana an arranana an arranana an arranana	Robert A.		Mortgage 404699 Prop. Lien		1	ŀ	391	Lot 14 Hein's Add. City Baraboo
KIEFFER	Eleanor M.	A PARTICULAR PROPERTY OF A SECURIT A SECURITION ASSESSMENT AND A SECURITION OF A SECURITION ASSESSMENT ASSESSM	Robert A. Kieffer	404707 Q.C.Deed	1975 Dec. 11			391	An undivided one-half interest in Lot 14 Hein's Add. City Baraboo
CIPPLEY	Barbara E	A MAIN APPROXICE DE LES A MAINTE DE L'ALLEMANTAINE MAINTE PRESENTAINE PRESENTA	United States of America	404898	1975			291	Lots 9 & 10 Block 14 Turner and Grubb's Add. Village of Sauk City
KEEPERS	Ismay B. Glen B.		Farmers Home Administration Daniel Wayne Holzman, etux			2_11:40 8:30		392	Lot 2 Cert. Surv. Page 251 Volume 2 Page 251
ALLIGERATURA CARACTER OF THE PROPERTY OF THE P	Ismay B.		1 · · · · · · · · · · · · · · · · · · ·	404976	1975		li li	392	THE PROPERTY OF THE STREET OF THE PROPERTY OF
KEEPERS	Glen B.		Richard D. Wagar, etux	W. Deed 405501	1976		]	100	
KISSEL	John E.	Mary Z.	Sauk County	Hwy.Conv. 405641	Jan. 28		· 1	100	Pt: SW4NW4 Sec. 24, Tl2N, R6E, Tn. Fairfield
KIRCHSTEIN	ALIBERTON AS THE STATES OF THE PROPERTY OF THE PROPERTY OF THE STATES OF	William A.,S	David E. Burdick, etux	1,05862	Feb. 1076			100	Lot 1 Cert. Surv. Map 326 Vol. 2 Cert. Surv. 32
KEMP	Carol A.		Marvin J. Smith, etux	W. Deed 405978	Feb. 20	9:50	AM	839 101	Pt: $SW_{\frac{1}{4}}^{\frac{1}{4}}NE_{\frac{1}{4}}^{\frac{1}{4}}$ , $NW_{\frac{1}{4}}^{\frac{1}{4}}SE_{\frac{1}{4}}^{\frac{1}{4}}$ & $SE_{\frac{1}{4}}^{\frac{1}{4}}NW_{\frac{1}{4}}^{\frac{1}{4}}$ Sec. 15, T13N, R4E
KIRCHNER, etal	August 0. Florence, Hilme		Clarence A. Neitzel, etu		Mar. 1	11:5	O AI		W1/3 Outlot 3 Litchfield now City Baraboo $S_{2}^{1}NW_{+}^{1};NE_{+}^{1};SW_{+}^{1};SW_{+}^{1}NE_{+}^{1};NE_{+}^{1};NW_{+}^{1}SE_{+}^{1};SE_{+}^{1};SE_{+}^{1};W/excelland$
KIETZKE	Chester_	Virginia	Bernard Kruchten, etal	Land Contr		8:39	MA		Pt: NELSEL Sec. 17, TION, ROE, etc. Pt: ESSELSWL; Pt: NELSWL & SELNWL; Pt: NELSWL
_KEYES,_ETAL	A Section of the sect	Melissa-A. Sharon K.	The Baraboo National Bank		Apr. 5	2:55	PM	818	Sec. 4, TllN, R7E  Pt: Lots 13 and 12 Block 10 Turner and Grubb's
KIRCH	THE MANUAL PART OF MANY 1 1 1 1 1 1 1 1 1 1 1 1 1 1 1 1 1 1 1	Walter A.,J	• Farmers & Citizens Ban	Mortgage	11 1	1:50	PM		Add. Vil. Sauk City
KIRSCHNER		Mary E. William E.	Laverne Olingy, etal	406730 W. Deed	1976 Apr. 15	1:50	PM	102 189	Pt: SEHNWH Sec. 12, TON, ROE, Sauk City
KINGSLEY, Estate		Leslie B.	Erma M. Kingsley	406854 Appl Trans	1976 Apr. 21	2:20			Volume 342 on page 618
KIRCHSTEIN, Etal	Frank H.,Jr	I II ANIELINGO MITINE INI SI MANAGAMIN'ANI BERTHAMIN AI NO 16 17 7	Village of Sauk City	407137 Q.C.Deed	1976 May 5	8:30	· AM	102 759	Pt: Lot 5 Sauk City Assessor's Plat No. 1
KIRCHSTEIN	Frank, Jr.		Dennis J. Frame, etux	407190 W. Deed	1976 May 6		PM	102 829 <sub>1</sub>	Lot 15 Blk 28 Turner & Grubb's Add. Vil. Sauk C
KIRCH		Sharon K. Walter A.	Lawrence I. Marklein, et	407282	1976			103	Lot 8 Clemens Sub. to Village of Prairie du Sa in NW 4 Sec. 1, T9N, R6E
KEPLER		Maureen M. Raymond J.		407344 Mortgage	1976 May 14			103	Pt: Lots 4, 5, 6, Block 25 Village of Spring
Kestel	Donald J.	Michele B.	Bank of Spring Green Baraboo Federal Savings and Loan Association		1976			103	
er og til retten storgenske skopper mannskatterskommenskettet det mel er en er er er et en ble skalet i	Donata 0	Patricia	General Telephone	407388	∥ 197∮			103	Pt: SE <sup>1</sup> <sub>4</sub> SE <sup>1</sup> <sub>4</sub> Sec. 1, Tl2N, R4E, Tn. Reedsburg
KINSER	L	Richard	Company of Wisconsin	Esmt.	May 17	8:30	AM	<del>- 1</del> 69-	Dutout Dec. I, TIZN, R4E; III. Keedsburg





GENERAL INDEX-GRANTOR 22-J DOCATE NAME BY REFERENCE TO KEYTABLE IN FRONT OF THIS SECTION FAULTLESS RECORD INDE GRANTOR DATE OF RECEPTION NO. OF INSTRUMENT воок GRANTEE DESCRIPTION OF LANDS KIND OF INSTRUMENT GIVEN NAMES A TO K GIVEN NAMES PART OF DAY . PAGE MONTH HOUR SURNAME 407605 1976 103 Michele B. Hank W. Lee, etal Donald J. Kestel, Etal 512 May 25 4:10 Pt:  $SW_{\overline{u}}^{1}NW_{\overline{u}}^{1}$  Sec. 9, TllN, R7E Agmt. 407601 1976 103 507 25 3:15 PMQuinlan's Inc. W. Deed May KINGSFORD Joy G. Pt: Lot 4 Blk 35 City Baraboo form. Adams 407670 W. Deed Pt: Lot 10 and Pt: Lot 9 Blk 1 William T. Kelsey's 197 103 28 May 2:30 PM626 Billy E. Greening, etux Barbara A KIRCH Add. Vil. Prairiedu Sac 103 Volume 286 of Mortgages on page 355. Lots 9 & 10 407672 Rel.Mtg. James F. Barbara Ann Kirch KIRCH 28 PM2:30 May Blk 1 William T. Kelsey's Add. Vil. Prairie du Sac, Pt. 407719 1976 Gerald R. Bernet 1:14 PMKINNEY Alfred B. W.C.Deed June 1 697 Lots 5 & 6 Blk 3 Vil. Lyons now Vil. West Baraboo 407762 103 1976 Arlene A. Randolph R. Kissack, etux PΜ Land Contr June 2 2:05 KISSACK Charles J.  $NE_{\frac{1}{4}}^{1}SE_{\frac{1}{4}}^{1}$  Sec. 30, Tl2N, R5E NW UNE U., Sec. 32-11-6; W NW USW U, Sec. 28-11-6; SW USW U, Sec. 28-11-6; ENW USW U, Sec. 28-11-6, etc. Pt: Lots 5 Blk 2 Pt: Lot 1 Blk 3 Kingsley's 408082 1976 104 Robert J. McGilligan, etux Mamie 251 104 KEITEL by Conservator W.Deed 17 9:58 AM June 408143 1976 Mortgage 8:30 Sub. Vil Lake Delton, etc. 21 AM 341 Tomah Savings and Loan June KIMBALL Karen I. Larry D. 408395 1976 Cert. Term. 8:30 AM 674 Land Contract Int. Copper Creek Vol. 387 Page 481 Janice E. Kiehm July KIEHM, Estate Joseph A. Mary Lou 408514 1976 104 Walter C. Phillippi, etal July 7 11:20 AM 840 W. Deed  $E_2^{\frac{1}{2}}W_2^{\frac{1}{2}}Sec.$  34, Tl2N, R3E Philip KINSMAN Mary Lou  $S_{2}^{1}S_{2}^{1}NE_{4}^{1}$ ;  $N_{2}^{1}NE_{4}^{1}$  Sec. 32;  $SW_{4}^{1}NW_{4}^{1}$  Sec. 33; Outlots 2,3,4, 408518 1976 The Federal Land Bank 10 & Pt: Dutlot 8; Outlot 13 Assessor's Plat Lime Ridge S2S2NE; N2NE; Sec. 32 SW4NW4 Sec. 33, Outlots T12N,R3E,etc. 2,3,4,10 Pt: Outlot 8; Sec. 32 & 33 T12N, R3E,etc. KINSMAN Philip Mortgage July \_7 11:20 AM of\_Saint\_Paul 408534 1976 Mary Lou Production Credit July 8 865 KINSMAN Philip 9:35 AM Association of Baraboo Mortgage 08662 1976 July 14 105 Amendment to general plan of development and declaration Patricia A of protective covenants Reedsburg Country Club Amend.etc. 8:06 AM Robert E. Sharon K. Robert G. Miesbauer, etal KESSLER, Etal 408822 1976 105 Gary S. Giegerich, etux W. Deed July 21 10:00 AM 321 Lot 17 Clemens Sub. Vil. Prairie du Sac( $NW_{\mu}^{1}SW_{\mu}^{1}$  sed.1-9-6) KIRCH Walter 409104 1976 105 3 Mabel Kirchstein ppl.Trans. 1:10 PM755 Carl F. Aug. | KIRCHSTEIN, Est. Volume 192 Page 517 409291 1976 106 Pt.  $E_{S}^{1}SE_{L}^{1}SW_{L}^{1}$ , Sec. 4-11-7; pt.  $NE_{L}^{1}SW_{L}^{1}$  &  $SE_{L}^{1}NW_{L}^{1}$ , Sec. 4-11-7; pt.  $NE_{L}^{1}SW_{L}^{1}$ , Sec. 4-11-7. **MENNYRYMKXX**  $S_{2}^{1}W_{2}^{1}SW_{L}^{1}NW_{L}^{1}$  Sec. 32, T12N, R4E;  $NE_{L}^{1}SR_{L}^{1}$ Melissa A. Mortgage 3:08 PM KEYES, etal The Baraboo National Bank Aug. 11 53 106 409334 1976 Lorraine R. The Reedsburg Bank Aug. 8:30 124 13 AMMortgage Roger K. KERSCHKE Sec. 31, Tl2N, R4E;  $W_{\overline{2}}^{1}NW_{\overline{1}}^{1}$  Sec. 5, TllN, R4E, etc. 409431 1976 106 Aug. 18 8:30 W. Deed 252  $SE_{ii}^{1}FRac.$   $NE_{ii}^{1}$  Sec. 1, T13N, R3E Tn. LaValle KILEN Joanne B. Lawrence A John E. Swinburne AM 409581 106 1976 24 2:45 PM 493 Pt:  $NW_{\mu}^{1}NE_{\mu}^{1}$  Sec. 35-12-6 Calvin F. Mary Particia The Baraboo National Bank Mortgage Aug. KERR Wisconsin Power and 409792 1976 106 Light Company W. Deed 802 2 Pt. SETNET, Sec. 3-11-6. KINNAMON Joyce K. 1:15 MΑ Lloyd G. Sep. 409811 W. Deed 1976 Sep. 3 Lot 2 Cert. Surv. 217 Volume 2 Cert. Surv. Page 217 106 824 10:30 AM Claude M. LesterL. Michel, etux KIEFFER in WasEi Sec. 1-13-3, Tn. LaValle 409970 107 1976 Sep. 14 Pt:Land in Sec. 34, Tl2N, R6E, see record The Baraboo National Bank Mortgage 3:50 PM .93 KIMPFBECK Donald G. Barbara J. 409994 1976 107 The First National Bank Mortgage Sep. 15 Pt: Lot 67 Warren Park Add. City Baraboo KIEFFER James B. & Trust Company of Baraboo 2:10 PM124 410109 107 1976 Sep. 20 275 Pt: Lots 3,4,5,6, Blk 1 Thomas' Sec. Add. City Bareboo W. Deed 3:00 PM Robert A. Melvin R. Hanson, etux KIRCHOFF Jane L. Lots 2 & 3 Cert. Surv. 395 Vol. 2 Cert. Surv. Page 395 being Pt:  $SW_{\overline{4}}^{1}SW_{\overline{4}}^{1}$  Sec. 16, T13N, R6E. Baraboo Federal Savings 410230 1975 Florence Rose Sep. 27 9:55 AM 431 Mortgage KIETA Joseph Stanley and Loan Association Baraboo Federal Savings 1976 Lots 8 & 9 w/except. Block 2 W. H. Jacob's Sub. 410437 107 721 and Loan Association Mortgage 6 11:35 AM William S. Oct. City Baraboo KENT Kathleen A 1976 107 Patricia 410535 Edward P. Hill, Etal Well Agmt.x Oct. 12 410986 1976 884 Lots 66,67,65 Ault's Add. Lake Virginia KESSLER, Etal Robert 8:30 AM108 Land Cont NOV. 2 11:38 581 Lots 3 & 4 Block 8 Vil. Rock Springs Doreen D. Larry D. Robert C. Bormett, etux KISSACK AM Undivided  $\frac{1}{2}$  int. in  $S_{2}^{\frac{1}{2}NW_{+}^{\frac{1}{2}}}$ ;  $NE_{4}^{\frac{1}{2}SW_{+}^{\frac{1}{2}}}; SW_{+}^{\frac{1}{2}NE_{+}^{\frac{1}{2}}}$ ;  $N_{2}^{\frac{1}{2}NE_{+}^{\frac{1}{2}}}$   $NW_{+}^{\frac{1}{2}SE_{+}^{\frac{1}{2}}}; SE_{+}^{\frac{1}{2}NE_{+}^{\frac{1}{2}}}$   $NE_{+}^{\frac{1}{2}SE_{+}^{\frac{1}{2}}}; SE_{+}^{\frac{1}{2}NE_{+}^{\frac{1}{2}}}$   $NE_{+}^{\frac{1}{2}SE_{+}^{\frac{1}{2}}}; SE_{+}^{\frac{1}{2}NE_{+}^{\frac{1}{2}}}$   $NE_{+}^{\frac{1}{2}SE_{+}^{\frac{1}{2}}}; SE_{+}^{\frac{1}{2}NE_{+}^{\frac{1}{2}}}$   $NE_{+}^{\frac{1}{2}SE_{+}^{\frac{1}{2}}}; SE_{+}^{\frac{1}{2}NE_{+}^{\frac{1}{2}}}$   $NE_{+}^{\frac{1}{2}SE_{+}^{\frac{1}{2}}}; SE_{+}^{\frac{1}{2}NE_{+}^{\frac{1}{2}}}; NE_{+}^{\frac{1}{2}SE_{+}^{\frac{1}{2}}}; +}^{\frac{1}{2}}}; NE_{+}^{\frac{1}{2}SE_{+}^{\frac{1}{2}}};  Florence M. Nov. 15 1:28 PM948 KIETZKE Chester Chester Kietzke, etux. W.C.Deed Florence M. 411224 108 1976 Chester KIETZKE PN 950 Pt:  $SE_{\mu}^{1}SE_{\mu}^{1}$  Sec. 8, TlON, R6E Q.C.Deed Nov. 15 1:28 Chester Kietzke, etux 411228 109 1976 Eva K. Pt:  $SE_{\mu}^{1}SE_{\mu}^{1}NW_{\mu}^{1}$  Sec. 3, TllN, R6E Elgie KINNAMON Harold C. Braithwaite, etux W.Deed Nov. 15 3:25 PM 5 Baraboo Federal Savings 411382 1976 250 KIRCHOFF and Loan Association NZ lots 11 & 12 Blk. 13 Vill. West Baraboo, form. Jane L. Robert A. Mortgage Nov. 22 3:30 PM 109<sup>)</sup> 411391 Q.C.Deed 1976 Michael Piaskowski, Est. Nov. 23 8:30 AM Lot 3 Vol. 1 Cert. Surv. Page 125 Lot 1 Cert. Surv. 468 Vol. 3 Cert. Surv. Page 468 John C. KIRKPATRICK 411636 1976 109 622 W. Deed Dec. 7 8:30 KESSENICH Marie Harold Peck AM Pt: SELSWL & Pt: SWLSEL & Pt: SELSEL Sec. 32, TION, R3E 109 684 Antonette M. 411689 1976 Lot 14 Bob White Add. Lake Redstone Sub. 9 W. Deed 10:25 AM rank P. Dooley, etux Dec. Donald R KITZING 411706 1976 109 708 Dec. |10 Erma M. W. Deed AM Lot 5 Blk 4 Case's Sub. City Baraboo KINGSLEY Gordon P. Ringelstetter, 1976 Dec. 411811 109 859 Pt:  $NE_{\mu}^{1}SE_{\mu}^{1}$  Sec. 26, Tl2N, R6E 15 9:05 AM Kathleen Q.C.Deed KIRKLAND Richard L. Kathleen Kirkland Undivided  $\frac{1}{2}$  int. in:  $N_{2}^{1}NW_{4}^{1}$  Sec. 2**D**, TllN, R6E & SE 411865 1976 110  $NW_{\overline{\mu}}^{1}NE_{\overline{\mu}}^{1}SW_{\overline{\mu}}^{1}$  Pt:  $SW_{\overline{\mu}}^{1}NW_{\overline{\mu}}^{1}$  Sec. 22, TllN, R7E, etc. Undivided  $\frac{1}{2}$  int. in:  $N_{\overline{2}}^{1}NW_{\overline{\mu}}^{1}$  Sec. 20, TllN, R6E & SE 9:25 AM 1 Dec. 17 Robert W. John S. Kent, etal in.Jdgmt. KENT, Est. 411866 1976 Dec. 17 9:25 AM Amanda Lange Fin.Jdgmt. John S. Kent, etal KENT, Est.  $NW_{\mu}^{1}, NE_{\mu}^{1}SW_{\mu}^{1}Pt: SW_{\mu}^{1}NW_{\mu}^{1}$  Sec. 22, TllN, R7E, etc. 1976 411860 939 Kathrine Wisconsin Power and Dec. 17 8:30 AN Light Company Esmt. Pt:  $NE_{\mu}^{1}SE_{\mu}^{1}$  Sec. 24, T10N, R6E KIEMLE Erwin Lawrence L. Durst, etux Q.C.Deed  $\to$   $E_{2}^{1}NW_{4}^{1}$  Sec. 31 and  $SW_{4}^{1}NE_{4}^{1}$  Sec. 31, TllN, 110 85 1976 Dec. 20 2:50 PM KELLNER Norbert A. R3E and Pt:  $W_2^1NW_1^1$  Sec. 31, T11N, R3E 411930 1976 110 KESSLER Charles W. Spurgeon 97 110 Robert E. Pt: Lot 1 Blk 2 Mott's First Add. City Reedsburg Land Contr. Dec. 21 8:30 AM Pt: NELSW Sec. 36, Tl2N, R6E Mrs. V. Wheeler's Add. City Baraboo 412081 1976 Dec. 28 2:40 PM Ann Marie Kent by Trustee Q.C.Deed  $SE_{\overline{\mu}}^{1}NW_{\overline{\mu}}^{1}, NE_{\overline{\mu}}^{1}SW_{\overline{\mu}}^{1}$  and Pt:  $SW_{\overline{\mu}}^{1}NW_{\overline{\mu}}^{1}$  Sec. 22, TllN, R7E KENT Ann Marie

412082

Q.C.Deed

412433

Mortgage

Mortgage

412549

412207

Ann Marie Kent

The Reedsburg Bank

Farmers & Citizens Bank

Caroline L. Dalgard, Trust.Fin.Jdgmt

KENT, By Trustee

KINDHART, Est.

KIRCH

KILMER

Ann Marie

JoAnn

Harry C.

Sharon K.

Walter A.,J

Russell E.

1976 Dec. 28

Jan.

1977

1977

Jan. 18

Jan. 24

110

458\_ 110

796

11,1

16

293 N2NW Sec. 20, TllN, R6E, etc.

Pt:  $W_{\overline{2}}^{1}NE_{\overline{1}}^{1}$  Sec. 2, TlON, R7E, etc.

Lot 4 Clemens Sub. Vil. Prairie du Sac

being Pt: WasE Sec. 10, Tian, Rue

Pt: Assessor's Lot 173A,173, & 175 City Reedsburg

PM

ΔM

AM

2:40

8:30

8:30

LOCATE	NAME	ΒY	REFERENCE	TO	KEYTABLE	IN	FRONT	OF	THIS	SECTION.

FAULTLESS RECORD INDEV	LOCATE NAME E	Y REFERENCE TO KI	EYTABLE IN FRONT OF THIS SECTION.			***************************************			(22=K_)
FAULTLESS RECORD INDEX  G	RANTOR		CONTEST.	1. NO. OF INSTRUMENT	DATE OF	RECEPTIO	N	1. BOOK	DESCRIPTION OF LANDS
SURNAME	GIVEN NAMES A·TO K	GIVEN NAMES L TO Z	GRANTEE	2. KIND OF INSTRUMENT	MONTH DA	HOUR	PART OF DAY	2. PAGE	DESCRIPTION OF LANDS
KILMER	JoAnn	Russell E.	The Reedsburg Bank .	412550 C.R.E.S.Agt		4 8:30	AM	111 18	Pt: E <sup>1</sup> / <sub>2</sub> Nw <sup>1</sup> / <sub>4</sub> Sec. 1, Tl3N, R2E.
KESSLER		Patricia A. Robert E.	Reedsburg Country Club, Inc	412613 Mortgage	1977 Jan. 26			111 102	Lot 43 Plat of Birdie Add. Reedsburg Country Club
KIRCH		. Walter A.	Duane C. Bartnick, et	412690 x W.Deed	1977 Jan. 31			224 224	Vil. Sauk City. Pt: Lots 12 & 13 Blk 10 Turner & Grubb's Add./
KIRCH .	Joseph L.	Marlene	Erwin G. Hardtke, etux	412835 W. Deed		11:00	AM		Pt: Lot 1 Blk 41 Orig. Plat Vil. Sauk City
KIRCH .		Sharon K. Walter A., J	• Farmers & Citizens Bank	412958 Mortgæge		5 11:00	AM	111 576	Lot 1 Clemens Sub. Vil. Prairie du Sac
KERNS, Est.	Charles		Leona Kerns	413048 Amend.Cert.	1977 Feb.	 2 <b>2 4:1</b> 0	PM	111 710	NWHNEH Sec. 3; Pt: NEHNWH Sec. 3, TllN, R3E.Pt:L  1 & 2 Blk, 1 Young, Perry Stewart sAdd.CityReeds  Pt, NWHNWH, Sec. 6-8-4, Town Spring Green; pt. N
EMPTHORNE	Gerald C., MD	Maria	Bank of Spring Green	413107 Mortgage	1977 Feb. 2	8:30	AM	111 778	Pt, NWTNWT, Sec. 6-8-4, Town Spring Green; pt. NWT, Sec. 6-8-4; pt. lots 7 & 8 Blk, 10 Orig.Pla
ITZEROW	Karen C. Duane C.		Baraboo Federal Savings and Loan Association	413196 Mortgage		2:35_	PM		NW4, Sec. 6-8-4; pt. lots 7 & 8 Blk. 10 Orig.Pla Lot 28 Lubec Meadows First Add. Vil. Prairie du Sac in W2W2SE4NW4 Sec. 1,T9N, R6E
KESKEY		Terry M.	The Baraboo National Bank		1977 Mar.	9 1:40	PM	112 241	Lot 3 Blk 2 Crawford's Add. City Baraboo
ELLERMAN	Anna		Harold J. Gavin, etal	413431 W. Deed	1977 Mar. 10	6 2:10	PM		Pt: $NW_{\parallel}^{\frac{1}{4}}NW_{\parallel}^{\frac{1}{4}}$ Sec. 36, Tl2N,R6E
KESKEY	. Carol	Terry M. Marvin	Wilbur Capener	413425 Mortgage	1977 Mar. 10	6 11:35	AM		Lot 3 Blk 2 Crawford's Add. City Baraboo
KINSMAN	*** Andreadore come con con construction contribute con	MaryLou Philip	Audrey Von Behren	413447 W. Deed	1977 Mar. 17	9:00	.AM	THE PERSON NAMED AND PARTY OF THE PERSON NAMED IN CO.	Volume 2 Cert. Surv. Page 432
KIETA	Florence Rose Joseph Stanle	у	Baraboo Federal Savings and Loan Association	413505 Mortgage	1977 Mar. 2	1 11:45	AM		Lots 2 & 3 Cert. Surv. 395 Vol. 2 Cert. Surv. Page 395 being Pt: SW SW Sec. 16-13-6
KIRCH-		Sharon K. Walter A.J.	• Farmers & Citizens Bank		1977 Apr. 5	10:20	AM		Pt: Lot 12 & 13 Blk 3 Turner & Grubb's Add. Vil. Sauk City, etc.
KESSLER		Patricia A. Robert E.	The Reedsburg Bank	413879 R.E.Sec.Agt.	1977 Apr. 8	8:30	AM	113 258	Lot 3 Ault's Add Lake Virginia Sub. Town Excelsion
KESSLER		Patricia A. Robert E.	The Reedsburg Bank	413880 Mortgage	1977 Apr. 8	8:30	AM		Lots 66 & 67 Ault's Add. Lake Virginia Sub. Town Excelsior. Lot 1 Blk. 2 Mott's 1st Add. City Reed Durg Wieskeept
KESSLER		Robert E.	The Reedsburg Bank	413950 Asgmt.L.C.	1977 Apr. 12	10:05	AM	113 362	Reel 110, Image 97.
KIRSCHNER	PRODUCT OF MERCHANISM AND ADMINISTRATION OF SPECIAL MARKET AND ADMINISTRATION OF SPECIAL PRODUCT OF SPECIAL	Mary E. William E.	Farmers & Citizens Bank	414108 Mortgage	1977 Apr. 21	10:35	AM		Lots 1 & 4 Block 31 Turner and Grubb's Add. Sauk City; Pt: Lot 1 Blk. 30, Turner & Grubb's Add.,e
KIEHM	Janice E.		Copper Creek Corporation	414128 Q.C.Deed		22 8:30	AM	113 619	Lot 9 North Add. Lake Virginia Tn. Excelsior, et
KIRCH		Sharon K. Walter A.	Neil W. Wakefield, etux		1977 Apr. 22	10:0	O AM		Pt: SW4SE4 Sec. 33, T1ON, R6E
KIEFFER	Audrey Gerald E.	the subject on management of managers and the subject of the particular state.	The Baraboo National Bank		1977 Apr. 25	10:30	AM		Lot 6 Vernon Albert's Add. City of Baraboo.
KELLNER, Est.	a residentation of a state of the state of t	Leone	Gwen Kellner	414234 Fin. Jdgmt.	1977 Apr. 26	11:5			Land in Orig. Plat City Reedsburg - See Record
KIEFFER	Audrey Gerald E.	AND NO TO SEE SEED STATE OF THE PROPERTY AND ADDRESS OF THE PROPERTY ADDRESS OF THE PROPERTY AND ADDRESS OF THE PROPERTY AND ADDRESS OF THE PROPERTY ADDRE	Harold J. Machtan	414385 W. Deed	1977 May 2	1:00	PM	114	Lot 1 Blk 4 A.G.Tuttle's Sub. City Baraboo
ILMER		Russell E.	Martin F. Krueger, Sr., etc		1977 May 3	8:30	AM	87	Pt: Assessor's Lots 173A, 173 & 175 City Reedsbubeing Pt: W2SE4 Sec. 10-12-4
KIEFFER	Audrey Gerald E.		Stephen P. Sardeson, etux			11:2	O AM	t	Lot 2 Blk 4 A.G.Tuttle's Sub. City Baraboo
KILMER	AND ALL AS I THEN ALL IN C	Russell E.	Donald D. Jaech, etal	414482 W.Deed	1977 May 5	8:30	AM	114_ 189	Pt. E <sub>2</sub> NW <sub>4</sub> , Sec. 1-13-2.
	Arlene A. Charles J.	ATT.	Randolph R. Kissack, etux		1977 May 5	10:47	AM	114 199 114	Lot No. 200 Hiawatha at the Dells, Lake Delton. Pt: Lots 1 and 2 Block 1 Young, Perry & Stewart
KERNS_By_Gdn.	TOTAL CONTROL OF MICHIGAN IS AND MICHIGAN AND AS INCIDENCE OF THE	Leona A.	Lawrence J. Hoff	414592 Land Contr. 414644		8:30	MA	341	Add. City Reedsburg
KIRCH		Walter A.	Robert W. Allberg, etux	W. Deed 414815		2 8:30	AM	114 418 114	Lot 1 Plat of Clemens Sub. in NW SW Sec. 1, T9N, R6E, Vil. Prairie du Sac
KIRCH		Sharon K. Walter A., J	. James A. Stoffels, etux	W. Deed	1977 May 19	8:00	AM	682	Lot 4 andPt: Lot 5 Junge's Golden Sunset Acres, In. Prairie du Sac
KILPATRICK	Dorothy A. George A.	AMERICAN MATERIAL APPLICATION FOR PERSONNEL MATERIAL FOR F. F. F.	John_E. Kassner, etal	415016 W.Deed	1977 May 26	5 4:17	PM		Lot 20 Summer, Oak Coves Town of Merrimac.
KEESLING, etal		Larry D.	James Burns & Sons Farms, I		1977 June 13	1:00	PM .	690	SWTSWT; SETSWT; SWTSET, Sec. 35-9-3. Pt. WZNET, Sec. 2-8-3. NWT; NWTSET; WZNETSET, Sec. 2-8-3, e
ICKBUSH, Etal	1 1000 10000 1000 17 M2 47 1 7 1 42 7 10 M200 10000 10000 100000	Roland	Thomas R. Seymour, etal	415692 Land Contr.	1977 June 2	10:00	АМ		Pt: $N_{2}^{1}NW_{4}^{1}NE_{4}^{1}$ Sec. 34, Tl2N, R6E, Vil. West Barab
KICKBUSH, Etal	- /////	Roland	Elgin A. Bulin, etux	415706 Land Contr					Pt: $N_{2}^{1}NW_{4}^{1}NE_{4}^{1}$ Sec. 34, Tl2N, R6E, Vil. WestBarabo
KESSLER		Patricia A. Robert E.	Kenneth A. Zuehlke	415931 W. Deed	1977 June 29	9:30	AM	116 484	Lot 18 Plat of Reedsburg Country Club
KINNEY	Hazel I.		Stephen J. Anderson	415913 W. Deed	1977 June 29	8:30	AM		Lot 2 Blk 4 Warren's Add. City Baraboo
KISSACK	Joan M. Claron M.		The Baraboo National Bank	415944 Mortgage	1977 June 2	9 2:40	PM		Pt: SE <sup>1</sup> <sub>4</sub> NE <sup>1</sup> <sub>4</sub> Sec. 31, T12N, R5E
KENYON	George W.	Theresa E.	Paul H. Reinwald, etux	416118 W. Deed	1977 July 7	10:35	AM		Pt: NE <sup>1</sup> <sub>4</sub> NW <sup>1</sup> <sub>4</sub> Sec. 19, T10N, R5E
KISSACK	Dollie	,	Claron Kissack	416183 Pr. Atty.		10:1			Power of Attorney - See Record
KINGSFORD	Joy G.	·	Ervin S. Ellefson, etux	416222 W. Deed	1977 July 13	8:00	АМ	Control of the Contro	Lots 2 & 3 Blk. 4 Crawford's Add. City Baraboo
KIRCH		Walter A.	Norman E. Wagner	416349 W.Deed	1977 July 18	11:35	AM	117	Lot 4 Junge's S & R Sub. loc. NW中SW中, Sec. 1-9-6 Village of Prairie du Sac.
ŒSSLER, etal	Irene (forme	rly Lipka)	Farmers & Citizens Bank	416407 R.E.Sec.Agt.	1977 July 20	8:30	AM	117 250	$N_{2}^{\frac{1}{2}}NE_{4}^{\frac{1}{4}}$ , Sec. 19; $SE_{4}^{\frac{1}{4}}SE_{4}^{\frac{1}{4}}$ ; $E_{2}^{\frac{1}{2}}SW_{4}^{\frac{1}{4}}SE_{4}^{\frac{1}{4}}$ , Sec. 18-10-6.
KESKEY	Carroll M.	Marvin F.	The Baraboo National Bank	416502 Mortgage	1977 July 22	3:30	PM	117 450	Pt. lot 12 blk. 3 Peck's Add. City Baraboo form
KISSACK	Arlene Charles		The Baraboo National Bank	416505 Mortgage	1977 July 22	3:30	PM	117 453	$NE^{\frac{1}{4}}SE^{\frac{1}{4}}$ , Sec. 30-12-5.
INSMAN		Philip	Commodity Credit Corporat	on 91167 Fin.St. 417313	1977 Aug. 2 1977	3 _3:20	PM	FILED	Silo, etc SE <sup>1</sup> NW <sup>1</sup> Sec. 30, TllN, T <sup>1</sup> E, Tn. Westfie
CELLNER	Dorothy A.		Harold H. Will, etux	W. Deed	Aug. 2			118 602	Reed Pt: Lot 2 Blk 4 Ellinwood and Stones Add.City/
KIEFFER	Audrey Gerald E.		The Baraboo National Bank	417400 Mortgage	1977 Aug. 2	26 3:3	D PM	118 734	Lot 6 Vernon Albert's Add. City Beraboo3



C

Apr. 18

9:40

AM

~699

of Excelsion

W. Deed

KESSLER

Robert E.

Roger L. Frank, etux

FAULTLESS RECORD INDEX	GRANTOR			1. NO. OF INSTRUMENT	DATE OF	RECEPT		1. BOOK	DESCRIPTION OF LANCE
SURNAME	GIVEN NAMES A TO K	GIVEN NAMES L TO Z	GRANTEE	2. KIND OF INSTRUMENT	MONTH DA	AY HOUR	PART OF DAY	2. PAGE	DESCRIPTION OF LANDS
	Joan M.			422560	1978	<del>                                     </del>	_	126 684	
KISSACK	Claron M.		he Baraboo National Bank	C.R.E.S.Ag 422648	t. Apr. 1978	18 8:	3C AM	684 126	Pt: SE <sup>1</sup> / <sub>4</sub> NE <sup>1</sup> / <sub>4</sub> Sec. 31, T12N, R5E Lot 34 Country Side Sub. Vil. Sauk C ity in
CIRCHSTEIN	Frank H., Jr	general transcence of the official control of the c	Rodney A. Peterson, etux The First National Bank	W.Deed 422718	Apr. 21	_ <b>β:</b> 0	5 AM	808	$W_{2}^{1}NW_{4}^{1}$ Sec. 12-9-6
CIEFFER	James B.	er met met mit als aktivitier skinske dimensionskativiskelijke frikke met av konsummenssensens	and Trust Co. of Baraboo	Mortgage	1978 Apr. 2	5 1:5	PM_		Lot 5 Blk 8 City Baraboo form. Adams
KEMPF		Marjorie Marlyn O.	Farmers & Merchants Bank	422734 R.E.Sec.Agt	1978 . Apr. 2	26 8:	30 AM	126 922	Lots 36 & 37 Wren Add. Lake Redstone Sub., etc.
CIRCH		Sharon K. Walter A.,J		422761	1978 Apr. 27				Lot 18 Junge's S & R Sub. Vil. Prairie du Sac being Pt: NW Sec. 1-9-6
	Enough II In			422762 W. Deed	1978		30 AM	127	Lots 39 & 40 Country Side Sub. Vil. Sauk City in Wanty Sec. 12-9-6
KIRCHSTEIN	Frank H., Jr.	Patricia A.		422764	1978			127	
KESSLER		Robert E.	Reedsburg Country Club, Baraboo Federal Savings	Inc. Mtg. 422884	1978		IA OD	127	Lot 104 Plat of Fairway Add. Reedsburg Country C
KEISER, Etal	Douglas W.	Sharon K.	and LoanAssociation	Mortga <b>g</b> e 422865	May 2	2 10:	1	127	Pt: SELNWL Sec. 33, Tl2N, R5E, Vil. Rock Springs Lot 19 Junge's S & R Sub. Vil. Prairie du Sac
KIRCH		Walter A.,Jr	Farmers & Citizens Bank	Mortgage 423002	May 2	8:	30 AM	163 127	being in NW <sup>1</sup> <sub>4</sub> SW <sup>1</sup> <sub>4</sub> Sec.1-9-6
ŒSKEY	Carroll	M. Marvin F.	Clyde C. Cross, etux	W. Deed	May 5	11:2	MA DE	375	Lot 12 Blk 3 Peck's Add. City Baraboo
CIRCH		Walter A.	M. Herman Zech	423042 W. Deed		8:30	MA	127	Pt: Lots 13 and 15 and Lot 14 Block 3 Turner and Grubb's Add. Vil. Sauk City
CILPATRICK	Dorothy DGeorge_A		John E. Kassner, etal	423575 W. Deed	1978 May 3	0 8:3	O AM	128 296	Pt. Gov't. lot 5, Sec. 17-10-7 Town of Merrimac being lot 19 Plat "Summer Oak Coves", etc.
		Patricia K.		423653	1978	- 1		128 403	Lots 7, & 8 Blk. 4 Oak Grove Sub. Prairie du Sac.
KIRNER		Richard L	Richard L. Kirner, etux	_Q.C.Deed_ 423664	1978	L 8:3		128	Pt. NW#NE#, Sec. 1-9-6. An undivided 2 int. in: WZNW#; NW#SW#; Sec. 27;
KELSEY	Joel Dorothy D.	TO E THE E MATERIAL E HE HAVE REALISTED AND AND AND AND AND AND AND AND AND AN	Richard Kelsey	Mortgage 423737	June   1 1978	L   1:1	5   PM	420 128	EZNEL, Sec. 28-11-4. Pt: Gov. Lot 5 Sec.17, T10N, R7E, Tn. Merrimac
KILPATRICK	George A.		John E. Kassner, eta/	W. Deed 423803	June 2	4:2	5 PM	521 128	
CIRCHSTEIN	Frank Jr.	m mm var 1 s n captal edimentalistication departure about 10 n n captalistication of 1	LeRoy Grandt	Part. Satn.		10:1	.5 AM	11	Lot 36 Country Side Sub. Vil. Sauk City. Reel 124 Image 360
CIMPFBECK	Donald G.		Baraboo Federal Savings and Loan Association	424036 Mortgage	1978 June	15 3:5	O PM	129 87	Pt: Land in Sec. 34, Tl2N, R6E see record
CIRCHSTEIN	Frank J., Jr.		LeRoy J. Grandt	424052 Satn.	1978 June 1	.6 9:50	) AM	129 109	Reel 124 Image 365. Lot 38 Country Side Sub. Vi Sauk City in Wanw Sec. 12-9-6
CINSER	Donald R.	Nancy	State of Wisconsin Depart ment of Veterans Affairs		1978 June 1	0 10	20 AM	129 205	Lot 1 Cert. Surv. 717 Vol. 3 Cert. Surv. Page in $NW_{1}^{1}NW_{1}^{1}$ & $SW_{1}^{1}NW_{1}^{1}$ Sec. 21-13-5
AND ME S ITS SEE TO ADMINISTRAÇÃO MAIO CONTRAÇÃO MAION CONTRAÇÃO MAIO CONTRAÇÃO MAIO CONTRAÇÃO MAIO CONTRAÇÃO MAIO CONTRAÇÃO MAIO CONTRAÇÃO MAIO CONTRAÇÃO MAIO CONTRAÇÃO MAIO CONTRAÇÃO MAIO CONTRAÇÃO MAIO CONTRAÇÃO MAIO CONTRAÇÃO MAIO CONTRAÇÃO MAIO CONTRAÇÃO MAIO CONTRAÇÃO MAIO CONTRAÇÃO MAIO CONTRAÇÃO MAION CONTRAÇÃO MAIO CONTRAÇÃO MAIO CONTRAÇÃO MAIO CONTRAÇÃO MAIO CONTRAÇÃO MAIO CONTRAÇÃO MAIO CONTRAÇÃO MAIO CONTRARA CONTRAÇÃO MAIO CONTRAÇÃO MAIO CONTRAÇÃO MAIO CONTRAÇÃO MAIO CONTRAÇÃO MAIO C				Mortgage 424228 Q.C.Deed	1978 June 2			129	Lots 28 thru 58 incl. Country Side Sub. Vil. Sa City w/except. being Pt: NWH Sec. 12-9-6
CIRCHSTEIN	Frank H.,Jr		Kirchstein Realty, Inc.	424229	1978			129	Lot 42 Country side Sub. Vil. Sauk City in Wan Sec. 1-9-6
CIRCHSTEIN	Frank H.,Jr		LeRoy J. Grandt	W. Deed 424230	June 22 1978	10:15	AM	366 129	Sec. 1-9-6  Lot 41 Countryside Sub. Vil. Sauk City in $W_{\overline{2}}^{\frac{1}{2}}NW_{\overline{1}}^{\frac{1}{2}}$
KIRCHSTEIN	Frank H., Jr	At common want and estimated as the last way not any one of all to the	Le Roy J. Grandt	W. Deed 424375	June 22 1978	10:1	.5 AM	129 367 129	Sec. 1-9-6 City of Reedsburg
KINGSBURY, Etal	Dorothy A.	and the same and t	Helene Susan Nelson Full	W. Deed 424522	June 2	8 10:3	MA OS	558 129	Lot 4 Blk 1 Young, Perry & Stewart's Add./
KIRCHSTEIN	Frank H., Jr	•	LeRoy J. Grandt	Satn.	July	3 10:	30 AM	769	Reel 124 Image 363
KIRNER	Ben		Jack E. Kirner	424671 Q.C.Deed	1978 July	10 200	PM	130 30	Land inSimon's Add. Vil. Prairie du Sac -See Re
KETTNER	Daniel C.	Linda L.	Bank of Spring Green	424919 Mortgage	1978 July 2	0 8:30	AM	130 355	Lot 4 Gates Sub. Tn. Spring Green in SE <sup>1</sup> / <sub>4</sub> NW <sup>1</sup> / <sub>4</sub> Sec. 5, T8N, R4E
KIMBALL	. Howard W.	Leona		424992 W. Deed	1978 July 24			130 465	
KIMBAILI	. nowaru w.	Lorraine	Paul E. Bremer, etux	425246	1978		1	130 812	Pt: NW4SE4 Sec. 16, Tl3N, R6E, Vil. Lake Delto
KINGSTON	OPPORTUNITION OF A PROPERTY OF THE PROPERTY OF	Verne Miriam E.	William G. Loasching, etux	W. Deed 425356	Aug. 2		-	131	Lot 58 Warren Park Add. City Baraboo
KERNDT, Etal	Charles G.	Walter T.	LaVerne W. Kingston, etux	W. Deed 425357	Aug. 4	3:05	PM	35 131	Lots 5 & 6 Blk 1 City Baraboo form. Adams w/exc
KINGSTON		Laverne W.	The Baraboo National Bank	Mortgag e	Aug. 4	3:05	PM	36	Pt: Lots 5 & 6 Blk 1 City Baraboo form. Adams
KILEY	Darrell J.	Rose Marie	George Barkley, etux	425365 Mortgage	1978 Aug. 7	8:3	MA C	131 48	Lot 2 Raven Add. Lake Redstone Sub.
KILEY	Darrell J.	Rose Marie	George Barkley, etux	425366 Asgmt.Rents	1978	7 8:3	MA	131 50	Lot 2 Raven Add. Lake Redstone Sub.
	Dail Car 0.	Patricia A.		425880	1978			13L 780	Lot 104 Plat of Fairway Add. Reedsburg Country
KESSLER	Arlene	Robert_E.	Larry L. Connor, etux	W. Deed 425917	1978	"	5 AM	131	
KISSACK	Charles	Sharon K.	Baraboo National Bank	C.R.E.S.Ag 426076	1978	_ [		132	NEuSEu Sec. 30, T12N, R5E Lot 6 and Pt: Lot 5 Junge's Golden Sunset Acres Tn. Prairie du Sac
CIRCH		Walter A., Jr	James A. Stoffels, etux	W.Deed 426140	Sep 5	1:0	PM		Tn. Prairie du Sac Pt: Lots 4 & 5 Blk 57 Vil. Delton form. Norris
KENT	Eugene L.	Mildred F.	Peter Sipari, etux	W.Deed	Sep. 7	8:30	MA	132 261	Pt: $NE_{4}^{1}SW_{4}^{1}$ Sec. 21, T13N, R6E
CETELBOETER	Kevin	the state of the s	Commodity Credit Corporation	on 99793 - Fin.St.	1978 Sep. 15	11:0	MA O	FILED	One Co-op bin, etc., loc. $NW_{ij}^{1}$ $NE_{ij}^{1}$ Sec.7, Tl2N,R6E, Delton Township.
INNAMON	Eva K.		Jerry L. Kinnamon, etux	426649 W.Deed	1978 Sep. 2		50 PM	133	Pt. $SE_{4}^{1}SE_{4}^{1}NW_{4}^{1}$ , Sec. 3-11-6 etc.
CENNEDY		Wallan D	•	426705	1978			133 . 80	Lot 6 Blk. 1 Pine Oak Acres loc. pt. NEHNWH &_
EL D MM 2 AMERICAN MANUEL MANU	Harriet K.	_William E.	State_Bank_of Lone_Rock_	Mortgage 426787	Sep. 2		MA O	. 133	pt. SE <sup>1</sup> 4NW <sup>1</sup> 4, Sec. 9-8-3. Lot 35 Country Side Sub. Vill. Sauk City.
CIRCHSTEIN	Frank Jr.		LeRoy Grandt	Satn 426789	_0ct 1978	3 10:3	35 _AM_	190 133	Reel 124, Image 360.  An undivided 2 int. in: Lot 1 Certified Survey
KENNEDY, etal	Fern	, , , , , , , , , , , , , , , , , , ,	Gary H. Schara, etux	W.Deed 426977	0ct. 1978	3 10:3	35 AM	192	No. 815, rec. Vol. 4, page 815.
KESLER	Arthur H.	Cunous ~	Arthur F. Schaefer, etux	W.Deed	Oct. 1	2 3:0	PM OO	133 504	Lots 32 & 33 First Add. Hiawatha at the Dells v
CINGMA		Suzanne C. Paul M.	Roy F. Anderson, etal	427042 Satn.	1978 Oct.	16 1::	35 PA		
KIMBALL	Howard W.	Leona	Richard C. Novak, etux	427106 LandContr.	# 1	1:1	5 PM	133 693	Lots 9 & 10 Kimball's Add. Lake Delton in $NW_{4}^{1}SE_{4}^{1}$ & $NE_{4}^{1}SE_{4}^{1}$ Sec. 16, T13N, R6E, Vil. Lake Delton
CIMBALI.	Howard W.	Leona	Richard C. Novak	427107 Land Cont	1978	18 1	, , , , , , , , , , , , , , , , , , ,	133 695	Lots 4 & 5 Kimball's Add. Lake Delton in $NW_{\overline{4}}^{1}SE_{\overline{4}}^{1}$ $NE_{\overline{4}}^{1}SE_{\overline{4}}^{1}$ Sec. 16, T13N, R6E, Vil. Lake Delton, etc.
	(	ncona		427204	1978		1	695 133 866	and the second s
TEFFER	Claude M.	e manter a cale trans that cale cale from another minimum and the cale of the	Lester L. Michel, etux etal	Satn. 427414	0ct. 2	ರ∣_1:8	?⊃  PM	866 134	Reel 133, Image 864.

H.C.Miller Company

KILLINGSWORTH, etal

(22-N) FAULTLESS RECORD INDEX	> LOCATE NAME	BY REFERENCE TO K	GENERAL EYTABLE IN FRONT OF THIS SECTION.	INDEX		11 1				
<del></del>	RANTOR			1, NO. OF INSTRUMENT	DATE	OF RE	CEPTIO	N	1. BOOK	
SURNAME	GIVEN NAMES A TO K	GIVEN NAMES L TO Z	GRANTEE .	2. KIND OF INSTRUMENT	MONIH	DAY	HOUR	PART OF DAY	2. PAGE	DESCRIPTION OF LANDS
KILLINGSWORTH, etal		Ronnie M.	Audrey L. VonBehren, etal	427415 Well Agmt. 427480	1978 Oct. 1978		2:45	PM	134 208	Pt. $SE_{\overline{4}}^{1}SE_{\overline{4}}^{1}$ , Sec. 32-12-3 Vill. Lime Ridge. Pt: $S_{\overline{2}}^{1}NE_{\overline{4}}^{1}$ Sec. 5 and Pt: $SW_{\overline{4}}^{1}NW_{\overline{4}}^{1}$ Sec. 4, T13N,
KEESLER, Etal		Robert E.	Venture Properties .	Land Contr. 427483		2	8:30	AM	134 306 134	R6E, Tn. Delton, etc.
KENNEDY, Etal		Linda M.	Farmers & Merchants Bank	Mortgage 427568	Nov.	2	10:2		312	Lot 7 Blk 7 Mott's First Add. City Reedsburg Undivided 1/8 int. in: S2NE4 & N2SE4 w/except.
KINGSLEY	Dorothy		Lucille Boeker, etal	Q.C.Deed 427772	Nov.	6	8:30	AM	134 432 134	Sec. 1, T8N, R3E
KICKBUSH, Etal		Roland	Thomas R. Seymour, etal	W. Deed 427796					755 134	Pt: N\(\frac{1}{2}\)N\(\frac{1}{4}\)NE\(\frac{1}{4}\) Sec.34,Tl2N,R6E,Vil.West Baraboo.  Pt: NE\(\frac{1}{4}\)N\(\frac{1}{4}\) Sec.19,TlON,R6E, Tn. Sumpter;
KESSLER	Irene		Ronald E. Lipka, etux	W. Deed 427811	Nov.		4:05		134	Pt: $S_{2}^{1}SE_{4}^{1}$ Sec. 18 & $N_{2}^{1}NE_{4}^{1}$ Sec. 19, T10N, R6E. Pt: $NW_{4}^{1}SW_{4}^{1}$ Sec. 22, T13N, R6E. Pt: Outlot 7, Lot 4
KISSACK	Avonelle	Ray L.	Bank of Wisconsin Dells State of Wisconsin Depart-	Mortgage 427899	Nov.				807 135	Outlot 9, Outlot 10 Lake Delton Unit 4, etc.
KINNEY	Kathy J.	Timothy C.	ment of Veterans Affairs	Mortgage 427933	Nov. 1978		2:30		1 135 47	Pt: Lot 1 Blk 1 Leeson and Parr's Add. Vil. Sprin Lot 39 Country Side Sub. Vil. Sauk City
KIRCHSTEIN	Frank Jr.		LeRoy Grandt Richland Center Federal	Part. Satn. 428251	1978			1	135	Reel 128 Image 291  Lot 1 Plat of Laudon Flowage inSW LSE LSE Sec. 8
KESSENICH		Mary E.	Savings and Loan Associati Bank of Prairie du Sac	428298	Dec. 1978 Dec.		2:00		590 - 135 - 678	T8N R3E, Tn. Spring Green
KIRNER, Etal	Jack E.		,	Mortgage 428383	1978		214 2442000000 2140 2140		135	t: Lots 1 & 2 Blk 9 Orig. Plat Vil. Prairie du Sa
KINNEY	Donna J.	Manager 1 - 1 - 1	Wilbert O. Bruns, etux	W. Deed 428418	Dec. 1978		8:30.		135	Pt: NEHNEH Sec.13,T8N,R3E.
KEIL	Joseph J.	Margaret E. Patricia A. Robert E.	Reedsburg Country Club, Inc	428416	Dec.		8:30	i	135	Lot 81 Plat of Fairway Add. Reedsburg Country Club
KESSLER	D		Reedsburg Country Club, Inc	428836	Dec.		8:30			Lot 127 Plat of Eagle Ridge Add. Reedsburg Country Lot 4 Gates Sub. Tn. Spring Green in SE HNW Sec. T8N, R4E
KETTNER	Daniel C.	Linda L.	Bank of Spring Green Harold A. Beloungy	C.R.E.S.Agt 428927 Land Contr	1979	)	8:30 8:30		136	Vil. Sauk City
IRCHSTEIN	Frank H., Sr.	Marita A.		429529	1979				137	Pt: Lots 7,8,9,10 Blk 2 Turner & Grubb's Add./
KELTER D+26		Robert M.	Bank of Prairie du Sac	Mortgage 429576 Lis Pens	Feb.		2:10 8:30		682 5 295	Pt: Assessor's Lot 6 Assessor's Plat Vil. Prairie Reel 110 Image 97. Ist 1 Block 2 Mott's First Add. City of Reedsburg w/except.
KESSLER, Ptff.		Robert E.	Charles W. Spurgeon, Dfdt. National Boulevard Bank of Chicago	429834 Mortgage	1979 Feb.		8:30 1:25		138 196	Lots 1 to 150 incl., Outlots 1 & 2 Buckhorn Prop $S_{2}^{1}NW_{4}^{1}$ , $S_{2}^{1}NE_{4}^{1}$ , $NE_{4}^{1}SW_{4}^{1}$ & $SE_{4}^{1}$ Sec. 7 & $W_{2}^{1}SW_{4}^{1}$ Sec 8-12-6
KESSLER, Etal KIMBALL	Howard W.	Leona	Alvin Van Dam, etux	429996 W. Deed	1979 Mar.		3:45	1 - 1	138	Lot 6 Kimball's Add. Lake Delton in $NW_{\overline{4}}^{\overline{1}}SE_{\overline{4}}^{\overline{1}}$ & $NE_{\overline{4}}^{\overline{1}}SE_{\overline{4}}^{\overline{1}}$ Sec. 16, T13N, R6E, Vil. Lake Delton
KINCHSTEIN	Frank, Jr.	TIGONA	LeRoy Grandt	429981 Satn.	1979 Mar	5 (	3:45		138 418	Reel 129 Image 368. Lot 41 Country Side Sub. Vil. Sauk City
KENNEDY	Harriet K.	William E.	State Bank of Lone Rock	430004 Mortgage	1979	)	8:30	· · · - ·		Lot 6 Block 1 Pine Oak Acres in Pt: NEHNWH Sec. 9, T8N, R3E
KESSLER ·	The second secon	Patricia A. Robert E.	The Reedsburg Bank	430113 Mortgage	1979 Mar.				138 582	Pt. lot_1 Blk. 2 Mott's 1st Add. City Reedsburg.
KEELE	Eilene Bruce A.		James P. Neumaier, etux	430234 W.Deed	1979 Mar.				_138	Assessor's lot No. 14 Blackhawk Assessor's Plat Town Troy loc. NE4SW4, Sec. 8-9-5.
KIRCH	The second secon	Sharon K. Walter A. Jr.	Farmers & Citizens Bank	430227 Mortgage	1979 Mar				_138	Lot 20 Junge's S & R Sub. Vill. Prairie du Sac loc. NW4SW4, Sec. 1-9-6.
KIRCH		Sharon K.	John Young, etux	430245 W.Deed	1979 Mar.				138 784	Lot 78 Lubec Meadows Sec. Add. loc. $SW_{4}^{1}NW_{4}^{1}$ , Sec. 1-9-6 Vill. Prairie du Sac.
KEMPTHORNE .	Gerald C.			430272 R.E.S.Agt.	1979 Mar.	)			138	Pt: Lots 7 & 8 Blk 10 Orig. Plat Vil. Spring Green
KESKEY	Mana (M.) 1.77 m i mananananananan i marin 17 m ma	Terry M.	The Baraboo National Bank	430328 C.R.E.S.Agt	1979 Mar.	23		1 1	138	Lot 3 Blk 2 Crawford's Add. City Baraboo
KIRCHSTEIN .	Frank Jr.		Robert W. Ebert, etux	430459 W. Deed.	197 Mar.	30			139 124	Lot 15 and 16 Block 5 Turner and Grubb's Add. Sauk City
KIRCHSTEIN	Frank Jr.		LeRoy Grandt .	430608 Satn.	1979 Apr.		2:20		139 315	Reel 129 Image 370
KERSCHKE		Lorraine R. Roger K.	Lowell Heiser, etux	430754 W.Deed	1979 Apr.	12	4:00	PM	139 529 139	Sawaswanwa, Sec. 32-12-4; NEជSEជ, Sec. 31-12-4; Wanwa, Sec. 5-11-4; Swaswa, Sec. 32-12-4.
KENNEDY, Etal	THE STREET IS SET A SECOND AS	Linda M.	Wayne R. Muchow, etal	430854 Q.C.Deed	1979 Apr	9		l 1	697	Lot 7 Blk 7 Mott's First Add. City Reedsburg
KIMBALL	Howard W.	Leona	Esther Hjort	430894 W.Deed	1979 Apr.	19	11:15	AM	759	Lot 3 Kimball's Add. to Vil. Lake Delton, loc. NWLSEL & NELSEL Sec. 16, T13N, R6E, Vil. Lake Delton.
KEDING	AND AND ADMINISTRATION AND AND AND AND AND AND AND AND AND AN	Mary	Eugene C. Keding, etux	430922 Q.C.Deed	1979 Apr.				139 .	$NE_{4}^{1}SE_{4}^{1}$ , Sec. 10-12-5.
KINSMAN, etal	John Sr.		Chief Cloud's Authentic Indian Village, Inc.	430961 Satn.	1979 Apr.				I <b>-</b>	Reel 106, Image 502.
KIRCHSTEIN	Frank H. Jr.		Lyle R. Gieck, etux	430976 W.Deed	1979 Apr.	24	9:00	AM	. 139_ 869	Lots 37,38 & 39 Blk. 2 Replat pt. lots 1 & 2 Keysar's Sub. Vill. Prairie du Sac.
KICKBUSH,_etal	o o man a manadamanan aman kanadaman aman aman ang ata pada sa sa kanada	Roland	J. A. Verthein Construction Co., Inc.	431026 W.Deed	1979 Apr.		2:55		<b>1</b> 39 936	Pt. $NW_{\mu}^{1}NE_{\mu}^{1}$ , Sec. 34-12-6 Vill. West Baraboo.
KIMBALL .	Howard_W	Leona	Freeway Lumber and Supply Co., Inc.	431233 W.Deed	1979 May	3	9:30	AM.	284	Lot 2 Kimball's Add. Lake Delton loc. NW4SE4 & NE4SE4, Sec. 16-13-6 Vill. Lake Delton.
KINGSTON		Richard L.	Jack R. Uren, etux	431279 W.Deed	1979 May	4	2:00	PM	140 353 140	Lot 59 Warren Park Add. City_Baraboo.
KISSACK	Avonelle M.	Ray L.	Glenn A. Getgen, etux	431343 Q.C.Deed	1979 May	_8_	9:40	AM_	452	Pt. $SW_{+}^{1}SW_{+}^{1}$ , Sec. 28-13-6 & $NW_{+}^{1}NW_{+}^{1}$ , Sec. 33-13-6.
KEMPTHORNE, etal	Gerald C.	, and the same of the same and	Bank of Spring Green	431371 Mortgage	1979 May	9	8:30	AM.	140	W1 lots 7,8,9 Blk. 8 Vill. Spring Green.
KINGSLEY	Alta L.	Vern	Delbert Kingsley	W.Deed	1979 May	9	4:22	PM .	140 531	Pt. NW\(\frac{1}{4}\)Sec. 31-13-6.
CIMB® LL	Howard W.	Leona	William R. Hill, etux	431442 W.Deed		10.	3:30	PM	140 :590	Lot 8 Kimball's Add. Vill. Lake Delton loc. $NW_{\overline{4}}^{\frac{1}{2}}SE_{\overline{4}}^{\frac{1}{2}}$ , Sec. 16-13-6 Vill. Lake Delton.
KIRCHSTEIN	Frank H. Jr.		LeRoy Grandt	431501 Satn. 431514	II. ~ I	14	2:35	PM	140_ 668	Reel 128, Image 291. Lot 40 Country Side Sub. Vill. Sauk City.
KEEFFE, etal	Grace		James Sandman, etux	Land Cont.	1979 May 1979	15-	8:30	MA	140 680 140	Pt. E2SE4NE4, Sec. 12-12=4.
KINGSLEY	Delbert M. Karen C.		State of Wisconsin, Dept. of Natural Resources	431613 Option 431750	1979 May 1979	18	8:50	AM.	140 827 141_	Pt. NW:SE:, Sec. 31-13-6 Town Delton. Lot 28 Lubec Meadows 1st Add. Vill. Prairie du Sa
KITZEROW	Duane D.		Marquardt Agency, Inc.	431750 W.Deed	May	24	9:4	L AM	80	loc. WawasFinwi Sec. 1-9-6.

LOCATE NAME B	Y REFERENCE	TO KEYTABLE	IN FRONT	OF THIS	SECTION.

FAULTLESS RECORD INDEX	DANTOS				- · · · ·	05.55	CENT.	, II	- X-11	
SURNAME	GIVEN NAMES A TO K	GIVEN NAMES L TO Z	GRANTEE	1. NO. OF INSTRUMENT 2. KIND OF INSTRUMENT	MONTH	DAY DAY	HOUR	_	1. BOOK 2. PAGE	DESCRIPTION OF LANDS
			State of Wisconsin,	431951	1979	_			141	
KEYLOCK	Diane M.	Steven A.	Dept. of Veterans Affairs Baraboo Federal Savings	Mortgage 432100	June   1979	- 1	9:30		465 141	Pt. $NE_{\mu}^{1}NW_{\mu}^{1}SE_{\mu}^{1}$ , Sec. 2-11-6.
KESTEL	Donald_J,	Michele_B,	and Loan Association	Mortgage432171	June 1979	8 3	10:00	AM.	680_ 141	Pt. SW4NW4, Sec. 9-11-7.
KINNAMON	Joyce	Lloyd G.	City of Baraboo	Easement			11:05	AM_	781 141	Pt. SETNET, Sec. 3-11-6 City Baraboo.
CESSENICH		Marie	Harold Peck	432236 W. Deed	June	12	3:45	PM	866	Pt. $SE_{4}^{\frac{1}{2}}$ ; pt. $E_{2}^{\frac{1}{2}}SW_{4}^{\frac{1}{2}}$ ; $SE_{4}^{\frac{1}{2}}NW_{4}^{\frac{1}{2}}$ , Sec. 32-10-3.
ESSLER, Etal		Robert E	Elmer Swanson, Jr., etal			13	8:30	AM	Contract the second sec	Amendment to General Declaration of Covenants and Restrictions of Buckhorn Properties. See record.
KISSACK	Arlene A., Charles J.	Denise K. Randolph R.	Jane Groessel	432366 W. Deed	1979 June	19	9:45	AM	142	Lot 200 Hiawatha Sub. Vil. Lake Delton
p 20 ar no may agu an ar ar na mar ar spannan sa na mar na mar na mar na mar na mar na mar na mar na mar na ma			Phil_L. Farra	432449	1979 June	22	8.20	ΛM	142	Pt. lots 4 & 5 Blk. 2 Christian Henneberg's Add. Vill. LaValle.
KENNEDYKETTERHAGEN	Bernard John A.	Mary Ann	Affiliated Bank of Hilldal	Land Cont. 432895 e Mortgage	1979 July	- 1	10:15		218 142 916	$SW_{\mu}^{\perp}SW_{\mu}^{\perp}$ Sec. 28, T9N, R3E
KETTERNAGEN		Myrna	The First National Bank	432975	1979	marketani maarkenaaleesi a	waterspeed the state of the sta		143	
KIRCHSTEIN		William J.A.,J Mary Lou	rand_Trust_Coof_Barabo	433326	1979		10:30		143	Outlot 84 Assessors Plat Vil. Merrimac Lot 1 Cert. Surv. 952 in Vol. 4 Page 952of
KINSMAN		Philip	Alfred Keyes, etux	Land Contr 433336	July 1979	_31	3:40	PM	698 143	Cert. Surv.
KEYES 1	Alfred_R	1	Norman_WBrimmer,_etux	W.Deed433360_	Aug. 1979		9:30	AM	718 143	Pt. $E_{2}^{1}SE_{4}^{1}$ , Sec. 26, Tl2N, R4E.
KINSMAN		Mary Lou Philip	Herbert E. Dargel, etux	W.Deed	_Aug.	1	3:45	PM	762	Lot 1 Cert. Survey No. 946 rec. Vol. 4, page 946
KEMP		Suzan G.	First Federal Savings and Association of Madison	Mortgage	1979 Aug.	9	8:30	AM		Lot 12 Blk & Clark's Second Add. City Reedsburg
KIMBALL	Howard W.	Leona	Richard C. Novak, etux	433652 Land Contr.	1979 Aug.	13	3:50	PM	144 251	Lots 11 & 12 Kimball's Add. Lake Delton in $NW_{\frac{1}{4}}SE_{\frac{1}{4}}$ & $NE_{\frac{1}{4}}SE_{\frac{1}{4}}$ Sec. 16, T13N, R6E, Vil. Lake De
The second secon			Buckhorn Property Owners'	433661	1979				144	Lots 28; 40 thru 46; 57 thru 59; 89 thru 94; 100 thru 108; 143 thru 150.
KESSLER, etal		Robert E.	Association, Inc.	Use Agmt. 433689	Aug. 1979		8:30		144	Lots 11 & 12 Kimball's Add. Lake Delton, pt. NW
KIMBALL	Howard W.	Leona	Richard C. Novak, etux	Land Cont. 433727	Aug. 1979				144	& NE4SE4, Sec. 16, Tl3N, R6E Vill. Lake Delton
KINGSLEY, Est.		Vera Grace	Vern Kingsley	Cert. Term. 433755	Aug. 1979	15	4:10	PM	381 144	Pt. NWHSEH Sec. 31, T13N, R6E
KELL	John R.	Patricia M.	Eugene E. Pfeil, etux.	_Land Cont.	_ Aug.	16	3:05	PM		Lot 7 Lakeway Acres loc. SWINWI, Sec. 12, TllN, R6E, Town Baraboo.
KEMP		_Suzan_G	First Federal Savings and Loan Association of Madiso	n Mortgage		20_	8:30	AM.	461	Pt. lot 12 Blk. 8 Clark's 2nd Add. City Reedsbur
KESSLER, etal		Robert E.	Dan R. Astle	433794 W.Deed	1979 Aug.	20	8:30	AM	144 478	Pt. lot 1 Blk. 2 Mott's 1st Add. City Reedsburg.
KINGSLEY		Vern	Delbert M. Kingeley	433838 Rel.Tax Lie	1979 n Aug.	21	10:0	O AI	144 544	Pt. $NW_{4}^{1}SE_{4}^{1}$ Sec. 31, T13N, R6E
KINGSLEY	Delbert	The second discussion of a second second second second	State of Wisconsin(Depart:	_433839 W.Deed	1979 Aug.	, ]	10:00	AM	144 545	Pt. $NE_{4}^{1}SE_{4}^{1}$ Sec. 31, T13N, R6E
n and a second and	The second secon			433918	1979				144	Pt. $NW_{\frac{1}{4}}SE_{\frac{1}{4}}^{\frac{1}{4}}$ Sec. 16, T13N, R6E, Vil. Lake Delton
KIMBALL	Howard W.	Leona E.	Bank of Wisconsin Dells	Mortgage 434190	Aug.	·			145	Lot 9 Kimball's Add. Lake Delton in NWLSEL & NELSEL Sec. 16, TI3N, ROE, VII. Lake Delton
KIMBALL	Howard W.	Leona	Richard C. Novak, etux	W. Deed 434228	Sep 1979		8:30		145	Baraboo.
KIRCHOFF	Jane L.	Robert A. ·	Raymond J. Oswald, Jr., et		Sep. 1979	7	1:45	PM ·	190 145	$N_{\frac{1}{2}}^{\frac{1}{2}}$ lots 11 & 12 Blk. 13 Vill. Lyons now Vill. We
KIRCHSTEIN	Frank H. Jr.		Charles A. Lanius	W.Deed	Sep.	12 1	L2:55	PM .	-337	Lot 5 Blk. A Carlyn's Sub. Vill. Prairie du Sac.
KINNAMON	Edith M. Jerry L.		The Baraboo_National Bank		1979 Sep.	13.	2:00	PM.	145 383 145	Pt: SE <sup>1</sup> <sub>4</sub> SE <sup>1</sup> <sub>4</sub> NW <sup>1</sup> <sub>4</sub> Sec.3,TllN,R6E.
KEMPTHORNE, Etal	Gerald C.	or come Hillingson	Bank of Spring Green	434543 _Mortgage_	1979 Sep.	21	8:30	AM	662	Lot 6,Block 24, Vil. Spring Green.
KINGSLOW		Ramona J.	The Baraboo National Bank	434636 Mortgage	1979 Sep.	26	3:10	PM	145 801	Lot 3 Blk. 8 City Baraboo form. Adams.
KIRCHSTEIN	Frank Jr.	a na mannamunidiran	Emma M. Schaefer	434678 Affidavit	1979 Sep.				145 851	Lots 15 & 16 Blk. 5 Turner & Grubb's Add. Vill. Sauk City.
	,	Debeut 2	Buckhorn Property Owner's	434825	1979				_146_	Outlots 1 & 2 Plat of Buckhorn Properties.
ŒSSLER, etal	Helen E. Frank H.,Sr.	Robert_E	Association, Inc.	W. Deed 434947	0ct. 1979	)			146	
KIRCHSTEIN	Frank H., Sr.	A compa constraint reconstraint and a second	Merlin L. Fuchs, etal	Land Contr	. Oct.	•	8:30		146	Lot 18 Blk 1 Saukville Add. Vil. Prairie du Sac
KESSLER, Etal ·		Robert E.	Willard L. Zimmerman, etux		Oct.	10	3:45	PM		Lot 132 Plat of Buckhorn Properties
KESSLER, Etal		Robert E.	Robert L. Combs, etux	W. Deed	1979 Oct.	10	3:45	PM_	339	Lot 82 Plat of Buckhorn Properties
KESSLER, Etal		Robert E.	Donald J. Filip, etux	434971 W. Deed	1979 Oct.	10	3:45	PM		Lot 35 Plat of Buckhorn Properties
KESSLER, Etal	_	Robert E.	Dean A. Grass, etux	434975 W. Deed	1979 Oct.	10	3:45	PM	146 351	Lot 57 Plat of Buckhorn Properties
KESSLER, Etal	······································	Robert E.	Wesley J. Fenster, etux	434978 W. Deed	1979 Oct.				146	Lot 55 Plat of Buckhorn Properties
and the same of th				434992	1979				146	
KIMBALL	Howard W.		Gerald L. Kimball, etux	435053	0ct. 1979	<b>)</b>			146	Pt:NW4SE4 & NE4SE4 Sec.16,T13N,R6E,Vil.Lake Del
KIMBALL	Howard W.	Leona	Ben Dunda, etux	W. Deed 435175	1979		8:30		146	Pt. $NW_{+}^{1}SE_{+}^{1}$ & $NE_{+}^{1}SE_{+}^{1}$ Sec. 16, T13N, R6E, Vil.Lake
KESSLER, Etal		Robert E.	Albert E. Radcliffe, etux	W. Deed 435179	0ct. 1979	19	2:25	PM	146	Lot 32 Plat of Buckhorn Properties
KESSLER, Etal		Robert E.	Glenn R. Westman, etux		0ct. 1 1979	9	2;25	PM		Lot 31 Plat of Buckhorn Properties
		Robert. E.	Mark_J. Hoppe	W. Deed	Oct.	19	2:25	PM		Lot 120 Plat of Buckhorn Properties
KESSLER, Etal	Frank H.,Jr.		LeRoy J. Grandt	435227 Satn.	#	22	2:10	PM .	730	Reel 129 Image 368
KESSLER, Etal KIRCHSTEIN			11	435331	1979				146	
KIRCHSTEIN	Kenneth J.	Susan M.	Roger Ystad	W.Deed	Oct.	25	3:45	PM	887	Lot 51 Warren Park Add. City Baraboo.
KIRCHSTEIN KIMPFBECK	Kenneth J. Cathleen A.	Susan M.	Baraboo Federal Savings	W.Deed 435386	0ct.				147	Lot 51 Warren Park Add. City Baraboo.  Lot 6 Blk 17 City Baraboo form Adams w/except.
_	Kenneth J.	Susan M.		W.Deed	0ct.	30	3:45 10:19 11:30	5_AM	147 16 147	Lot 51 Warren Park Add. City Baraboo.  Lot 6 Blk 17 City Baraboo form Adams w/except.  Lot 11 The Windings Tn. Prairie du Sac in Gov.  Lot 2 Sec. 25, TlON, R8E



THE PROPERTY OF THE P. CO. LEWIS CO. LANS CO. LA	TO LOCATE NAME I	BY DEEEDENCE TO V	GENERAL SEYTABLE IN FRONT OF THIS SECTION.		<u> </u>		. • .				
FAULTLESS RECORD INDEX		TO REPERENCE TO R	II	II .	II				ır · · · · · ·		
SURNAME	GIVEN NAMES A TO K	GIVEN NAMES L TO Z	GRANTEE	1. NO. OF INSTRUMENT 2. KIND OF INSTRUMENT	MONTH	1	HOUR	PART OF DAY	1. BOOK 2. PAGE	DESCRIPTION OF LANDS	
KERNS, Etal, by Gdn.		Leona	Town of Washington	435640 W. Deed 435694	1979 Nov 1979	13	8:42	ΑM	147 397 14 <b>7</b>	$W_{\overline{2}}^{1}NE_{\overline{4}}^{1}$ Sec. 3, TllN, R3E pt.	
KERR	Calvin F.		William M. Murray	Q.C.Deed 435838		14	10:35	AM	486 147	Pt: NW-1NE-1 Sec.35-12-6.	*
KERNS, Incomp.	J	eona A	Boyd C Kerns	435895	Nov 1979	20	2:00	PM	696	Letter of Guardianship Lot 11 TheWindings Tn Prairie du Sac in	
KIRCH, Etal	James F.		Bank of Spring Green	Mortgage	Nov	21	3:32	PM	782	Gov Lot 2 Sec 25 TION R6E	
KISSACK	Doreen D	Larry D	Peggy L Bormett	436121 Land Contr 436143		4	1:20	PM	148 245 148	Lots 3 & 4 Blk 8 Vil of Rock Springs Lots 1 Cert Surv 990 Vol 4 Page 990 in	
KELTER, Etal	Evelyn	Werner_F	Michael M O'Donnell, etux		Dec	5	2:10	PM		NE <sub>4</sub> SW <sub>4</sub> Sec 11-9-6 Tn Prairie du Sac	
KESSLER, Etal	Helen E.	Robert E	Don C Grass, etal	W Deed 436426	1979 Dec 1979	12	4:07	PM	148 148	Lot 56 Plat of Buckhorn Properties	
KIRCHSTEIN	Frank H. Sr. Ann E		Raymond G. Rice, Sr.	Land Cont. 436530	Dec.	.  26	8:30	AM	682	Pt. lots 7,8,9 & 10 Blk. 2 Turner & Grubb's Add. Vill. Sauk City. Land in Blk 2 Mrs V Wheeler's Add City Baraboo in	
•	John S		Michael J Fillhouer	W Deed 436531	Dec 1979	31	3:10	PM		Pt NE <sup>1</sup> <sub>4</sub> SW <sup>1</sup> <sub>4</sub> Sec 36-12-6 Land in Mrs V Wheeler's Add City Baraboo in	
CENT, Est by Trustee	Amanda Lange		Michael J Fillhouer	Q C Deed	Dec	31	3:10	PM	828	Pt $NE_{\mu}^{1}SW_{\mu}^{1}$ Sec 36-12-6	
ESSLER	Irene	AND RESISTENCE AND ADDRESS AND	Ronald E. Lipka, etux	436608 W.Deed	1980 Jan. 1980		8:30	AM		Lot 2 Cert. Survey No. 1011 rec. Vol. 4, page 1011, pt. SEuSEu, Sec. 18-10-6 & NEUNWU & NENEu, Sec. 19-10	0-6 etc.
INNEY	Katherine P Alfred B		Fred E Morey III, etux	436700 W Deed	Jan	10	10:30	AM.		Pt SW <sup>1</sup> / <sub>4</sub> NE <sup>1</sup> / <sub>4</sub> Sec 1 TllN R6E City Baraboo	
INSER .	,	Patricia M Richard W	Paul J Roby, etux	436782 Land Contr	li	15	3:35	PM		Pt SE <sup>1</sup> <sub>4</sub> SE <sup>1</sup> <sub>4</sub> & SW <sup>1</sup> <sub>4</sub> SE <sup>1</sup> <sub>4</sub> Secl Tl2N R4Em Tn Reedsburg	
KELAND, TRUST BY TRU	STEE Karen Jo	nnson	Growth Realty Companies, et	11	1980 Jan	24	8:00	AM	149 500	Pt SELSEL & SWLSEL Sec 18 & NEL & Gov Lots 1 & 2 Sec 19 & Gov Lot 6 Sec 20 T8N R4E Tn Spring Green	
KELAND, Etal		Willard H	Growth Realty Companies, e	#	Jan	0	8:00		149	Pt $SE_{ij}^{1}SE_{ij}^{1}$ & $SW_{ij}^{1}SE_{ij}^{1}$ Sec 18 & $NE_{ij}^{1}$ & Gov Lots 1 & 2 Sec 19 & Gov Lot 6 Sec 20 T8N R4E Tn Spring Green	
KELAND, Etal Dfdt &	Ptff	Willard H	Transworld Realty Corporation, etal Dfdts		1980 Feb	18	8:30	AM		Volume 5 of Lis Pens on page 269 and Volume 5 of Lis Pens on page 277	
KESSLER, etal		Robert E.	Loren W. Whittemore, etux	437445 W.Deed	1980 Feb.	26	11:05	AM	150 432	Lot 53 Plat of Buckhorn Properties.	
KESSLER, etal	t and the second second second second second second second second second second	Robert E.	Loren W. Whittemore, etux	437448 W.Deed	1980 Feb.	26	11:05	AM	150 435	Lot 54 Plat of Buckhorn Properties.	
IRCHSTEIN, Est	man the description of the second section of the sec	Viola M	Archie R Kirchstein Sr	437518 Abr Ord Sum Sett		29	1:45	PM		Land in Sec. 2 TION R7E Vil Merrimack and Pt: Outlot 81 Assessor's Plat Vil Merrimac	
ESSLER, Etal		Robert E	Mark D Koepsel, etux	437557 W Deed	1980 Mar	-	3:00	PM	150 591	Lot 116 Plat of Buckhorn Properties	
KILPATRICK	Dorothy_D.		John E. Kassner, etal	437612 W.Deed	1980 Mar.	5.	8:30	AM		Lot 17 Summer Oak Coves Town Merrimac.	
KINSMAN, etal	White the Modernia or on the communication of the	Mary Phillip	General Telephone Company of Wisconsin	_ 438116 Easement	1980 Apr.	2_	2:45	PM.	151 475	Pt. $S_{V}^{\frac{1}{4}}$ & $S_{Z}^{\frac{1}{2}}NW_{+}^{\frac{1}{4}}$ , Sec. 30, TllN, R4E Town Westfield.	
KINSMAN, etal		Mary Phillip .	General Telephone Company of Wisconsin	438117 Easement	1980 Apr.	2_	2:45	PM	151 477	Pt. Sanwt, Sec. 30, Tlln, R4E; pt. SEtnEt, Sec. 2; Tlln, R4E; pt. Saswt, Sec. 30, Tlln, R4E In. Westfiel	ld & Washingto
KITCHEN, Etal	Edith C.	· · · · · · · · · · · · · · · · · · ·	Village of Spring Green	438166 W. Deed 438244	1980 Apr. 1980	7	8:30	AM		Pt S <sup>1</sup> <sub>2</sub> NW <sup>1</sup> <sub>4</sub> NW <sup>1</sup> <sub>4</sub> Sec 18, T8N, R4E	
IMBALL,	Howard W.	Leona	Andrew J. Waterman, etal	Land Cont	. Apr		8:30	AM	151 658	Pt. $NW_{\mu}^{1}SE_{\mu}^{1}$ Sec. T13N, R6E, Vil. Lake Delton	
ent	Genevieve M.	Lester D.	Sauk County Housing Authority	438463 Mortgage	1980 Apr	24	10:20	· · · - #		Lot 6 Blk 1 Moore & Drown's Add. City Baraboo	
KEILMAN	namenton kommunia ade romaniskimis Marikanomo . na na na . n. na	Pearl	William H. Stumpf	438553 W. Deed			4:25	PM	152 221	Lot 10 Blk 39 City Baraboo form. Adams w/except.	
CISSACK	Brian	Tamara	Russell Mittlesteadt, etux	438786 Mortgage 438885	1980 May 1980	15	4:20	PM	152 623 152	Pt. lots 16 & 17 Mott's 2nd Add. City Reedsburg. Pt. NW LSW & SW LSW & Pt. NE SW Sec 4, T13N, R6E,	
ESSLER, Etal	Glodys T	Robert E.	The Reedsburg Bank	RES Agt	May	22	8:30	AM	773-A	Pt. SETSWT Sec 4, T13N, R6E City Wis. Dells, etc.	
ELLICUTT	Gladys L. Keith Q.		Graciela Wood Aubey	439012 W. Deed 439008	1980 May 1980	30	8:30	AM	153 36	Lot 14 Swallow Add Lake Redstone Sub., etc.	
IRCH	W M ANDROVE OF THE SECURITION AND ADDRESS.	Walter A.Jr.	Benjamin K. Ward, etux	Land Contr	May		8:30	AM		Lot 20 Junge's S & R Sub. Vil. Prairie du Sac	
IEBLER	Janet_J	Vernon_H	Bank of Wheaton	439079 Mortgage	1980 Jun	e 3	10:	35. A	153 M 136	Lot 39 Chickadee Add. Lake Redstone Sub., etc.	
INNEY, Est. by Per.Re	ep. Hattie		Zion Lutheran Church LaVel		1980 June	16	8:30		l ' I	Lots 6 & 7 Blk 3 Henneberg's Add. Vil. LaValle	
ESSLER		Patricia A. Robert E.	State Bank of Cazenovia	439345 Mortgage			8:30	AM		Lot 3 Ault's Add. Lake Virginia Sub. Tn. Excelsion	
KEITH		Roger S.	Reginald W. Zimmerman, etu			25	3:00	PM	153 692	Pt. $SW_{\frac{1}{4}}^{1}NE_{\frac{1}{4}}^{1}$ Sec 28-12-7	
ERNS, By Gdn.		Leona May	Melvin H. Schulenburg, etc	439633 x.W.Deed 439723	1980 July 1980	3	10:00	ма с	153 928	NW <sup>1</sup> <sub>4</sub> NE <sup>1</sup> <sub>4</sub> Sec. 3; Pt. NENW Sec 3, TllN, R3E	
ELLESVIG	John L.	Wilda J.	Clyde Carre Hilmer & Virginia Kietzke	Land Contr 439727	July 1980	10	8:30	AM	154 121 154	Pt SW <sup>1</sup> <sub>4</sub> NW <sup>1</sup> <sub>4</sub> Sec 8,T1ON,R7E	ı
TETZKE	Hilmer A.	Virginia I.	Revoc. Trust #30094 by Trus	teeAssgn.Mtg	July		11:00	AM	127	Reel 153 Image 896 .	
ERSCHKE	· · · · · · · · · · · · · · · · · · ·	Lorraine R. Roger K.	The Reedsburg Bank	439895 Mortgage 439938	1980 July 1980	22 8	30	AM	154 373 154	Lot 29 Birdie Add. Reedsburg Country Club	•
ESSLER, Etal		Robert E.	James M. Higgason, etux Commodity Credit Corp.	W. Dee d	July 1980	23	11:40	MA C	433	Lot 77 Plat of Buckhorn Properties	
ESSENICH		Richard B. Maxine E.	Sauk County ASCS	Fin.St. 440109	July 1980	30	8:30	MA	FILED 154	Grain Bin, etc. $SE_{4}^{\frac{1}{4}}SW_{4}^{\frac{1}{4}}$ Sec 32, T9N, R5E_Tn. Troy	
KILPATRICK		William S.	W.R. Ingersoll, etux	Land Conti	July 198	7 31	2:10	PM	658	Lot 5 Scenic Heights Sub. City Baraboo	:
ESSLER, Etal		Robert E. Patricia M.	Thomas R. Holter, etal	W. Deed 440644	Aug. 1980	7	1:15	PM	154 873 155	Lot 75 Plat of Buckhorn Properties, etc	
INSER		Richard W. Patricia M.	Farmers & Merchants Bank	Mortgage		28	11:0	MA C	542	Lot 2 Cert. Surv. 971 Vol. 4 Page 971 in W2SW4 Sec 30-12-5	
INSER		Richard W.	Farmers & Merchants Bank	Assign.L.C.	Aug.	1	1:00	AM		Reel 149 Image 237	
ESSLER, etal		Robert E.	Leone M. Isermann Zion Lutheran Church	440677 W.Deed	1980 Aug. 1980		0:10	AM	155 590	Lot 135 Plat of Buckhorn Properties.	
į.			Zion Lutheren Church	440774	1080	j 1	,	11	- 736 - 736	ı	

LOCATE	NAME	BY	REFERENCE	то	KEYTABLE	IN	FRONT	OF	THIS	SECTION.

SURNAME	RANTOR				DATE (	OF RE	ECEPTIO	N		
SURNAME	GIVEN NAMES A TO K	GIVEN NAMES L TO Z	GRANTEE	1. NO. OF INSTRUMENT 2. KIND OF INSTRUMENT		DAY		PART OF DAY	1. BOOK 2. PAGE	DESCRIPTION OF LANDS
				440861	1980				155	
ILLINGSWORTH, Etal		Ronnie M.	John L. Prouty, etux	W. Deed 441028	Sep 8	8	L:50	PM	155 846 156	pt. $SE_{4}^{1}SE_{4}^{1}$ Sec 32, TllN, R3E, Vil. Lime Ridge
CENE	Daryl	Linda	Wisconsin Savings Assoc.	Mortgage		_16	8:30	AM		Lot 53 Second Add. Sugar Bowl_Retreat_SubTn.
SER	Douglas W.	Sharon J.	Thorp Finance Corporation	Mortgage	Sep_:	17_	8:30	AM .	302	Pt. SE <sup>1</sup> / <sub>4</sub> NW <sup>1</sup> / <sub>4</sub> Sec 33, Tl2N, R5E Vil. Rock Springs
SSLER, Etal	меритар мененден од мененден од мененден од мененден од мененден од мененден од мененден од мененден од мененд	Robert E.	Colman A. Hanlon, etux	441063 W. Deed		17	1:35	PM		ot 105 Plat of Buckhorn Properties
TTO	KIP Allen	LindaL.	Robert Slaney	441096 Q.C.Deed	1980 Sep :	19	10:10	AM	156 367	Pt. NE <sub>4</sub> SE  Sec 2, TllN, R5E
ESSLER, Etal		Robert E.	Mohamad H. Mani	441166 W. Deed		23	3:55	PM	156 481	Lot 60 Plat of Buckhorn Properties
SSLER, Etal	antimotoropo pre pr me monte elle possibilitaritativa discuplinazione dell'escapi	Robert E.	Bloomingdale State Bank	441168 Assign.Mtg.	1980 Sep 2	23	3:55	PM	156 484	Reel 156 Image 482 Lot 60 Plat of Buckhorn Properties
VI	John S.		The Baraboo National Bank	441199 CRES Agt	1980 Sep 2				156 533	Undivided $\frac{1}{2}$ int in: $SE_{+}^{1}NW_{+}^{1}$ , $NE_{+}^{1}SW_{+}^{1}$ & Pt. $SW_{+}^{1}NW$ Sec. 22, TllN, R7E
RCHSTEIN	Frank H. Jr.		Louis G. Monette, etux	441252 W. Deed	1980 Sep				156 611	Lot 5 & 6 Blk 39 Orig. Plat Vil. sauk City
HE FOR AND LINEAR FORMANDE AND TOMAND AND AND AND AND AND AND THE FORMAND AND AND AND AND AND AND AND AND AND	riank n. or.	Vicki L. Milo L.	First Federal Savings and Loan Association of Madiso	441288	~198¢	1	9:45	AM	156	Lot 4 Blk 27 Turner & Grubb's Add. Vil. Sauk C
JEN				441315	1980				156	
(BALL	Howard W.	Leona	Andrew J. Waterman, etal	W. Deed 441392	0ct. 1980				156	Pt. $NW_{\mu}^{1}SE_{\mu}^{1}$ Sec 16, T13N, R6E, Vil. Lake Delton
SSLER, etal	omakanamakanakanakanakanakan adhorekan kikulukanakanakan pelar dan massi	Robert E.	Gary R. Schueller	W.Deed 441396	1980	6	3:20	PM	818 156	Lot 137 Plat of Buckhorn Properties.
SSLER, etal	to Allowance succession allowed the allowed the control of the con	Robert E.	Otto Farbaky, etux	W.Deed 441398	0ct. 1980	_6	3:20	PM	823 156	Lot 11 Plat of Buckhorn Properties.
SSLER, etal		Robert E.	_Bloomingdale_State_Bank	Asgmt.Mtg.	Oct.	6	3:20	PM	826	Reel 156, Image 824.
CHSTEIN	Helen E. Frank H.	·	Ernest E. Fuchs, etal	441591 W.Deed		16	8:30	AM	157 264	Iot 17 Blk. 1 Saukville Add. Vil. Prairie du S
SLER, etal	o to so so so to stable to little authorized values of success of	Robert E.	Michael J. Hurless, etux	441605 W.Deed	1980 Oct.	16.	10:25	AM	157 280	Lot 99 Plat Buckhorn Properties.
SSLER, etal		Robert E.	Dean R. Lewis, etux	441771 W.Deed	1980 Oct.				157 512	Lot 22 Plat Buckhorn Properties.
SSLER, etal	to an other management at an / at the superior parameters and	Robert E.	Randall Jaroszewski	441775 W.Deed	1980 Oct.	- 1			157 517	Lot 69 Plat Buckhorn Properties.
ARNYY	Belle, Kather Frank L.		Donald L. Larson, etux	441792 W.Deed	1980 Oct. 2		2:15		157	Pt. SWLSWL Sec 6, T8N, R4E, Tn. Spring Green
LINGSWORTH	# # C # # # # # # # # # # # # # # # # #	Patrick A.	Baraboo Federal Savings and Loan Association	441984 Mortgage	1980		2:15	l i	157 806	Pt. Lot 2 Blk 10 City Baraboo form. Adams, etc
				442311	1980				158 560	
SSLER, etal	* THE DE DE SE DE SECULOR DE TIME THE SECULOR SECULOR SECULOR SECULOR SE	Robert E,	Paul J. Wolff, etux	W.Deed 442314	1980		10:40		158 563	Lot 40 plat Buckhorn Properties.
SSLER, etal		Robert E.	Rickie L. Lewison, etal	W.Deed 442318	1980	1	10:40		563 158 568	Lot 70 Plat Buckhorn Properties.
SSLER, etal		Robert E.	Michael R. Langlois, etal	W.Deed 442510	Nov.	19	10:40	AM	158	Lot 125 Plat Buckhorn Properties.
SSLER, Etal	. The state of the first of photos series boundaries of the fill-follow-bound diseases.	Robert E.	Richard S. Franchini, etal	W.Deed 442514	Dec.	2	9:00	AM	844 158	Lot 104 Plat of Buckhorn Properties
SSLER, Etal		Robert E.	James E. Mross, etal	W.Deed	Dec.	_2	9:00	AM	849	Lot 127 Plat of Buckhorn Properties
'					II IORNI	- 1		1 1		
ESSLER, etal	*** The transference of Page 2000 1000 1000 1000 1000 1000 1000 100	Robert E.	Roy A. Beach, etux	442607 W.Deed	II - I	8,	2:45	PM	159 61	Lot 71 Plat of Buckhorn Properties.
ESSLER, etal ESSENICH		Robert E.	Roy A. Beach, etux Commodity Credit Corp. Sauk County ASCS	W.Deed 110100 Fin.St.	Dec. 1980 Dec 1		2:45 8:30		FILED	Lot 71 Plat of Buckhorn Properties.  Elec. wiring on grain bin, etc.  SE <sup>1</sup> / <sub>4</sub> SW <sup>1</sup> / <sub>4</sub> Sec 32, T9N, R5E, Tn. Troy
• • • • • • • • • • • • • • • • • • • •	Howard W.	A A A A A A A A A A A A A A A A A A A	Commodity Credit Corp.	W.Deed 110100	Dec.	2		AM	1 ''	Elec. wiring on grain bin, etc. SE <sup>1</sup> <sub>4</sub> SW <sup>1</sup> <sub>4</sub> Sec 32, T9N, R5E, Tn. Troy
ESSENICH	Howard W.	Richard B.	Commodity Credit Corp. Sauk County ASCS	W.Deed 110100 Fin.St. 442868	Dec. 1980 Dec 1	2	8:30	AM	FILED	Elec. wiring on grain bin, etc. SE <sup>1</sup> <sub>4</sub> SW <sup>1</sup> <sub>4</sub> Sec 32, T9N, R5E, Tn. Troy
ESSENICH	Howard W.	Richard B.	Commodity Credit Corp. Sauk County ASCS	W.Deed 110100 Fin.St. 442868	Dec. 1980 Dec 1	2	8:30	AM	FILED	Elec. wiring on grain bin, etc. SE <sup>1</sup> <sub>4</sub> SW <sup>1</sup> <sub>4</sub> Sec 32, T9N, R5E, Tn. Troy
ESSENICH	Howard W.	Richard B.	Commodity Credit Corp. Sauk County ASCS	W.Deed 110100 Fin.St. 442868	Dec. 1980 Dec 1	2	8:30	AM	FILED	Elec. wiring on grain bin, etc. SE <sup>1</sup> <sub>4</sub> SW <sup>1</sup> <sub>4</sub> Sec 32, T9N, R5E, Tn. Troy
ESSENICH	Howard W.	Richard B.	Commodity Credit Corp. Sauk County ASCS	W.Deed 110100 Fin.St. 442868	Dec. 1980 Dec 1	2	8:30	AM	FILED	Elec. wiring on grain bin, etc. SE <sup>1</sup> <sub>4</sub> SW <sup>1</sup> <sub>4</sub> Sec 32, T9N, R5E, Tn. Troy
ESSENICH	Howard W.	Richard B.	Commodity Credit Corp. Sauk County ASCS	W.Deed 110100 Fin.St. 442868	Dec. 1980 Dec 1	2	8:30	AM	FILED	Elec. wiring on grain bin, etc.
SSENICH	Howard W.	Richard B.	Commodity Credit Corp. Sauk County ASCS	W.Deed 110100 Fin.St. 442868	Dec. 1980 Dec 1	2	8:30	AM	FILED 159 504	Elec. wiring on grain bin, etc. SE <sup>1</sup> <sub>4</sub> SW <sup>1</sup> <sub>4</sub> Sec 32, T9N, R5E, Tn. Troy
SSENICH	Howard W.	Richard B.	Commodity Credit Corp. Sauk County ASCS	W.Deed 110100 Fin.St. 442868	Dec. 1980 Dec 1	2	8:30	AM	FILED 159 504	Elec. wiring on grain bin, etc. SE <sup>1</sup> <sub>4</sub> SW <sup>1</sup> <sub>4</sub> Sec 32, T9N, R5E, Tn. Troy
SSENICH	Howard W.	Richard B.	Commodity Credit Corp. Sauk County ASCS	W.Deed 110100 Fin.St. 442868	Dec. 1980 Dec 1	2	8:30	AM	FILED 159 504	Elec. wiring on grain bin, etc.  SELSWL Sec 32, TON, R5E, Tn. Troy  Lot 1 Kimball's Add. Lake Delton Vil. Lake De
SSENICH	Howard W.	Richard B. Leona	Commodity Credit Corp. Sauk County ASCS  Kenneth Zbacnik, etux	W.Deed 110100 Fin.St. 442868	Dec. 1980 Dec 1 1980 Dec.	2 23	8:30	AM	FILED 159 504	Elec. wiring on grain bin, etc. SE <sup>1</sup> <sub>4</sub> SW <sup>1</sup> <sub>4</sub> Sec 32, T9N, R5E, Tn. Troy
SSENICH		Richard B. Leona	Commodity Credit Corp. Sauk County ASCS  Kenneth Zbacnik, etux	W.Deed 110100 Fin.St. 442868	Dec. 1980 Dec 1 1980 Dec.	2 23	8:30 8:30	AM	FILED 159 504	Elec. wiring on grain bin, etc.  SELSWL Sec 32, TON, R5E, Tn. Troy  Lot 1 Kimball's Add. Lake Delton Vil. Lake De
SSENICH		Richard B. Leona	Commodity Credit Corp. Sauk County ASCS  Kenneth Zbacnik, etux	W.Deed 110100 Fin.St. 442868	Dec. 1980 Dec 1	2 23	8:30	AM	159 504	Elec. wiring on grain bin, etc.  SELSWL Sec 32, TON, R5E, Tn. Troy  Lot 1 Kimball's Add. Lake Delton Vil. Lake De
SSENICH		Richard B. Leona	Commodity Credit Corp. Sauk County ASCS  Kenneth Zbacnik, etux	W.Deed 110100 Fin.St. 442868 W.Deed	Dec. 1980 Dec 1	2 23	8:30 8:30	AM	159 504	Elec. wiring on grain bin, etc.  SELSWL Sec 32, TON, R5E, Tn. Troy  Lot 1 Kimball's Add. Lake Delton Vil. Lake De
SSENICH		Richard B. Leona	Commodity Credit Corp. Sauk County ASCS  Kenneth Zbacnik, etux	W.Deed 110100 Fin.St. 442868 W.Deed	Dec. 1980 Dec 1 1980 Dec.	2 23	8:30 8:30	AM	159 504	Elec. wiring on grain bin, etc.  SELSWL Sec 32, TON, R5E, Tn. Troy  Lot 1 Kimball's Add. Lake Delton Vil. Lake De
SSENICH		Richard B. Leona	Commodity Credit Corp. Sauk County ASCS Kenneth Zbacnik, etux	W.Deed 110100 Fin.St. 442868 W.Deed	Dec. 1980 Dec 1 1980 Dec.	2 23	8:30 8:30	AM	159 504	Elec. wiring on grain bin, etc.  SELSWL Sec 32, TON, R5E, Tn. Troy  Lot 1 Kimball's Add. Lake Delton Vil. Lake De
SSENICH		Richard B. Leona	Commodity Credit Corp. Sauk County ASCS  Kenneth Zbacnik, etux	W.Deed 110100 Fin.St. 442868 W.Deed	Dec. 1980 Dec 1 1980 Dec.	2 23	8:30	AM	159 504	Elec. wiring on grain bin, etc.  SELSWL Sec 32, TON, R5E, Tn. Troy  Lot 1 Kimball's Add. Lake Delton Vil. Lake De
SSENICH		Richard B. Leona	Commodity Credit Corp. Sauk County ASCS Kenneth Zbacnik, etux	W.Deed 110100 Fin.St. 442868 W.Deed	Dec. 1980 Dec 1 1980 Dec.	2 23	8:30	AM	159 504	Elec. wiring on grain bin, etc. SELSWL Sec 32, TON, R5E, Tn. Troy  Lot 1 Kimball's Add. Lake Delton Vil. Lake De
ESSENTCH		Richard B. Leona	Commodity Credit Corp. Sauk County ASCS Kenneth Zbacnik, etux	W.Deed 110100 Fin.St. 442868 W.Deed	Dec. 1980 Dec 1 1980 Dec.	2 23	8:30	AM	159 504	Elec. wiring on grain bin, etc. SELSWL Sec 32, TON, R5E, Tn. Troy  Lot 1 Kimball's Add. Lake Delton Vil. Lake De
ESSENTCH		Richard B. Leona	Commodity Credit Corp. Sauk County ASCS Kenneth Zbacnik, etux	W.Deed 110100 Fin.St. 442868 W.Deed	Dec. 1980 Dec 1 1980 Dec.	2 23	8:30 8:30	AM	159 504	Elec. wiring on grain bin, etc. SELSWL Sec 32, TON, R5E, Tn. Troy  Lot 1 Kimball's Add. Lake Delton Vil. Lake De
SSENICH		Richard B. Leona	Commodity Credit Corp. Sauk County ASCS  Kenneth Zbacnik, etux	W.Deed 110100 Fin.St. 442868 W.Deed	Dec. 1980 Dec 1 1980 Dec.	2 23	8:30	AM	159 504	Elec. wiring on grain bin, etc. SELSWL Sec 32, TON, R5E, Tn. Troy  Lot 1 Kimball's Add. Lake Delton Vil. Lake De

GENERAL INDEX-GRANTOR MILLER CO., MILWAUKEE Y-88384 AULTLESS RECORD INDEX GRANTOR DATE OF RECEPTION 1. BOOK NO. OF INSTRUMENT DESCRIPTION OF LANDS GRANTEE GIVEN NAMES GIVEN NAMES KIND OF INSTRUMENT 2. PAGE SURNAME  $S_{\frac{1}{2}}^{\frac{1}{2}}$   $SE_{\frac{1}{4}}^{\frac{1}{4}}$  Sec. 10, All lands lying North of Co. Trunk H in the NE NW, Sec. 15,-All Tl3N, R5E. 348172 KOWALSKI Max Eugene Kobza, etux Blanche 4 8:30 AM Jan. 221 L. Cont. 1966 348188 Jan. 14 3:15 PM Darl A. Bernice L. Koebke Lot 4, Block 3, Village of North Freedom KOEBKE W. Deed. 348229 Village of Prairie du Sac 1966 233 Replat Leon A. Bank of Prairie du Sac Mortgage Jean Part: Lots 5 & 6 Block 7, Jacobs Subdivision & 7\_10:45 AM Jan. 193. 348346 233 269 327 1966 Bank of North Freedom Lot &, Block 4, Village of North Freedom. KLINGENMEYER Gary D. 18\_8:30\_AM Mortgage Jan. 1966 Katherine 348398 W.Deed Lorraine Outlots 6 and 7 (formerly Village of Bloom) in the 24 8:30 AM Harold 502 Lawrence Keith A. Bender, etux Jan. KLEIN, Etal Village of North Freedom. 348482 1966 327 Ethel A. Peter J. Schneider, etux Pt: lot 3, Blk. 3, Warren's Add., City of Baraboo KOEPP W.Deed 27 2:15 PM 575 Jan. 348535 1966 327 KLAETSCH , Ptff. Norma Walter Klaetsch, d£dt. 2 9:25 AM 620 See Record Judmt. Feb. 348581 Pt: NE' SW, Sec. 15, T13N R5E, etc. W SE Sec. 15. 1966 655 KOWALSKI Charles\_G.\_Leffingwell\_etux\_W. Deed Blanche\_ .8.10:30.AM T13N, R5E, SE4 NE4 Sec. 15, T13N R5E Feb. 348601 W.Deed 1966 327 KLEMM, Etal Robert L. Clara L. 10 11:15 AM 685 NET NET SEC. 24, TIIN, R5E. Feb. Richard M. Laird 348875 1966 233 Part: SW4SW4 Sec. 1, T8N, R3E. ETC. KOLLER George Mildred Farmers State Bank 711 <u>Mortgage</u> Mar 328  $S_{\frac{1}{2}}^{\frac{1}{2}} SE_{\frac{1}{4}}^{\frac{1}{4}}; S_{\frac{1}{2}}^{\frac{1}{2}} NW_{\frac{1}{4}}^{\frac{1}{4}} SE_{\frac{1}{4}}^{\frac{1}{4}}, Sec. 13, T13N, R2E.$ 1966 8 3:00 PM 333 KOCHER, Estate Albert Kocher Cert-Term | Mar. Emma 349061 1966 328 18\_10:15 AM 458 KLOPIEN William\_J. Robert W. Klopien Pr.of\_Atty. Mar.  $\text{FTS}_{\frac{1}{2}} \text{ SE}_{\frac{1}{4}}^{1}$ ;  $\text{S}_{\frac{1}{2}}^{1} \text{ NW}_{\frac{1}{4}}^{1} \text{ SE}_{\frac{1}{4}}^{1}$ , Sec. 13, T13N, R2E. .349080\_ **1**966 234 KOCHER 134 234 Margaret State Bank of Wonewoc . Mortgage\_ Mar. First National Bank & 1966 Part:  $SW_{4}^{1}SW_{4}^{1}$  Sec. 22, Tl2N, R6E. 349149 KOPF Duane E. Virginia R. 24 11:30 AM Mar. 185 Trust Company Mortgage 349220 Lots\_1\_&\_12,\_Block\_60,\_Village\_of\_Lake\_Delton, Marilynn L. Waldemar S. 234 252 Baraboo Federal Savings 1966 Subject to Water rights in Vol. X Deeds Page 580. KNEISLER 29 3:45 PM Mortgage  $\mathtt{Mar}_{ullet}$ Loan Association 349224 SE $\frac{1}{4}$  Se $\frac{1}{4}$  Sec. 7, T11, R4E, SW $\frac{1}{4}$ SW $\frac{1}{4}$  Sec. 8-T11N, R4E, 234 1966 The Reedsburg Bank 30 8:30 AM KOPF Evelyn D. Lawrence H. Mortgage 263 Mar.  $NE_{4}^{1}NE_{4}^{1}$  Sec. 18-11-4; Except parcels of highway. 349235 1966 328 Lots 1 and 2, Block 4, A. G. Tuttle's Subdivision William J. KLOPIEN Richard O. Lundholm, etux W. Deed 30 3:20 PM \_620 Mar. to City of Baraboo. 328 642 349268 1,966 Lot 10, Block 19, Peck's Addition to the City of 4 8:45 AM KLAWITTER, By Gdn. Cecil Jr. Bernhard Feld Jr. etux Gdn's.Deed Apr. Baraboo. 234 349499 1966 21 | 8: 30 AM KNECHT Volume 219 of Mortgages on Page 95. Joseph E. Marthæ Ronald R. Nichols, etux 502 Satn. Apr. 329 349559 1966 SE' NE' Sec. 11 TION R5E, Sauk County KLAETSCH Rosella <u>Fred Jr.</u> Eugene N. Stillings, etux W.Deed Apr 329 349623 1966 KOWALKE Albert W. Betty Jean Kowalke, etal Lot 8 Block 1 Mrs. Wheeler's Add. City Baraboo. Stella A. 287 Q.C.Deed\_ 28 3:35 PM Apr. 329 Part of Lot 9, Block 1, Moore and Dorwn's Addition Shirley I. 349751 1966 1:10 PM KOWALKE Charlene G. Frank 418 Lawrence B. W.Deed May to the City of Baraboo. 349835 1966 329 General Telephone Lyle E 12 8:30 AM 1198 Easement May Company of Wisconsin . Part  $SE_{4}^{1}SE_{4}^{1}$  Sec. 28, T10N, R6E. KLEINERT Emily B. 349852 329 1966 Lots 16, 17, and 18, (part of) Block 2, Remington 516 329 KLIPP Kathleen Gene Sinner, etux 12 | 11:45 AM Eugene W. May 1966 W.Deed Jacobs, Thomas & Prentice's Sub., City Baraboo. 350037 W.Deed Ruth Robert R. Markee, etux 694 Lot 10 Klotz's Subdivision, Vil. Prairie du Sac. KLOTZ Myron G. 26 1:45 PM May Part Lot 3, Block 14, Original Plat, Vil. Sp. Green. Spring Green Farmers State Bank 235 James A. 350065 1966 Lot 4 & PT Lot 3, Pt Lot 5 & 6, Blk 14, Ogiginal GP1 Barbara L. Mortgage 23L KLEBESADEL May 1966 27 3:05 PM 350081 727 4:10 PM KOEPP Elmer Reginald H. Briggs etux W.Deed 27 Part SEANE Sec. 36, Tl2N, R7E. May 350192 Jacquelin Farmers State Bank 235 Lots 3 & 4, Block 8, Vil. Rock Springs formerly 1966 Ableman: all land N. of Lots 3&4 lying N. of alley. SEASEA Sec. 13, T13N, R2E; SWASEA SE NWASEA (Part of) all in Sec. 13, T13N, R2E. Darrell KLINGENMEYER Rock Springs 6 11:00 AM Mortgage June 350. .350335. Anna Belle 330 1966 Mar garet Margaret Kocher WX KOCHER W. Deed June 15 10:15 AM Bennie Lot 26, Part Lot 27, Lot 51, 52, 53, 66, 67, 68, First Add. to Lakewood Park, Sub. of Town of Baraboc 350390 1966 KOERNER Minna Koerner, etal Minna Q.C.Deed June 20 8:30 AM 350448 1966 Pt: NW4 SE4 Sec.7 Tlln, R7E, W of State Trunk Hwy 11 10:00 AM .522. Mortgage\_ June 22 KLEMM Phillip D. Myrtle V. Klemm Johanna L. 350556...... Lot #27, Lazy Acre Sub-Division, Town of Merrimac, 1966 Jean M. Richard A.Jr. State Bank of Freeport 4:00 PM KLAUS Mortgage ... June-\_607 Sauk\_County. .350660 .... 1966 .235 SE' NW Sec. 30 T9N'R6E. Part No NE NE NW; Part NW NW; All in Section 2, KORST Donald R. Marion K. July 1966 -4:30 PM 670 235 705 Farmers & Citizens Bank Mortgage-350719 Mortgage Donna 11 9:30 AM July TION, R7E. KŁOCK Conrad Baraboo National Bank Lot 18, Block 3, Ellinwood and Stone's Addition, 350745 1966 330 Connie B. Klippel Amanda Margaret July 12 10:45 AM City of Reedsburg.
Pt N\(\frac{1}{2}\) Lot 26, W32 ft of N\(\frac{1}{2}\) Lot 25, Block 3, W.H. KLIPPEL, Estate Cert-Term 644 350796 Mortgage 236 43 1966 July 14 2:30 PM Sherryle M. Mortgage Associates, Inc. Jacobs Subdivision, City of Baraboo. David G. KOEPP **X506X**4X\*X\*X**2X66**64X\*X\*X\*X\*X\*X\*X\*X\*X\*X\*X\*X\*X \*\*\*\*\*\*\*\*\*\*\*\*\*\*\*\* KINGSEORD4XBX\*\*Abxx Mary 350836 July 18 1:05 PM 87 Volume 202 of Mortgages on Page 52. Reinhold W. Harold P. Kowalke, etux Satn. . KOWALKE Part NaNEa; Part SWANEa; Part ENW4; Part WaNWa; 236 88 1966 350837 Elatha C. Federal Land Bank 18 1:05 PM All in Sec. 18, TllN, R5E. KOWALKE Harold P. July Mortgage 331 350927. 1966 KOLLER Mildred 77 George Donald Koller, etux SW SW Sec. 1 T8N R3E W.Deed Hankscraft Pension Trust SW NW Sec.28 Tl2N, RLE. NW NW Sec.28, Pt: SW 350987 1966 236 28 8:30 AM SWA Sec.21, T12N RLE. SEA NWA Pt: NEA NWA 28-12-4.etc. KNUTH Howard J. Ramona K. The Reedsburg Bank Trustee Mortgage July .223  $SW_{4}^{1}SW_{4}^{1}$  Sec. 18, T9N, R6E;  $S_{2}^{1}SE_{4}^{1}$  Sec. 13, T9N, R5E; Irene, Dorothy Charles W. |W 1966 351042 331 NEHNW Sec. 19, T9N, R6E: Pt NW NW 19-9-6 ETC...
Part SEENE Sec. 15, # E2 SW 19E4 lying west of MA 00:01 1 KLEINERT, Etal W.Deed 193 William H. Hilman B. Schroeder Aug. 351113 1966 331 KNUTH, Etal H oward Ramona Northern Natural Gas Co. Easement. 4 8:30 AM 275 Baraboo River Sec. 15, All T12, R4. Aug. 351362. 1966 331. Lot 7 Blk 2 Peck's Subdiv. City of Baraboo. Lots 15, 16, 17 & 18, Block 1, Sec. 7, T8, R3, 583 Will.Fin.Jdgmt.Aug.16 11:00 AM Dorothea B. Knapp, etal. KNAPP, Estate Myron J. Carrie 351359.... 1966 236 Kitchen's Addition to Lone Rock Mortgage. KNIGHT Carl M. 448 State Bank of Lone Rock Aug. 236 592 351581 Farmers State Bank of 1966 Donald G. Gloria L. Irene M. Charles W. KOLLER Mortgage 351655 Part SW4SW4 Sec. 1, T8N, R3E. Lots 13 & 14, N 10 feet Lot 12, Block 3, W. T. Spring Green Aug. 30 8:30 AM

1966

Sept. 1 1:40 PM

Kelsey Addition to Village of Prairie du Sace

W.Deed

Robert H. Rasmussen etux

KLEINERT, Etal

DATE OF RECEPTION GRANTOR 1. BOOK GRANTEE DESCRIPTION OF LANDS GIVEN NAMES GIVEN NAMES 2. PAGE SURNAME MONTH HOUR A TO K 1966 332 3516կ3 Janet Donald Village of Loganville . Option KLIPP, Etal Sept. 1 9:15 AM Part Sec. 9, TllN, RLE. 124 351755 1966 332 Mae F. & H. Homes, Inc. Sept 12 9:10 AM Part Lot 8. Withington's Addition, City Baraboo. KLUENDER W.Deed 21,2 Inez H. 237 165 351941 1966 Household Finance Corp. Part No SE Sec. 29, Tl2N, R7E Henry R. 28 8:30 AM KLUENDER Mortgage 351969 Sept. Glorianne 1966 332 KOWALKE Betty Jean Erma C. Miller Q.C.Deed Sept. 28 \_3:05\_PM \_476\_ Lot\_8\_Block\_1 Wheeler's Add., City\_of\_Baraboo. First National Bank & Gloriane Betty Jean 351971 1966 . 237 KOWALKE Stella A. Sept 28 3:05 Lot 8 Block 1 Wheeler's Add. City of Baraboo. Trust Company of Baraboo 179 <u>Mortgage</u> .352066. 1966 .237 Volume-236-of Mortgages on page 271. Sec. 2-8-3. Part NEANER Sec. 11-8-3; part SEASE Sec. 2-8-3. Part SW4SW4 Sec. 1-8-3, Town of Spring Green. KLEINERT Oct. 1966 Charles\_W. Hilman B. Schroeder Satn. 333 352202 L.Cont. KOLLER George Mildred Peck's Feed & Grain, Inc. Oct. 13 4:45 PM 352261  $NE_{4}^{1}NW_{4}^{1}$  Sec. 33;  $SE_{4}^{1}SE_{4}^{1}$ ;  $NE_{4}^{1}SE_{4}^{1}$ ;  $SW_{4}^{1}SE_{4}^{1}$ :  $NW_{4}^{1}SE_{4}^{1}$ ;  $Sec._{28}$ ; All\_Tl3N,\_R6E\_(all\_Part\_of)\_\_ETC.... 1966 Tillie Anthony Kozakiewicz, etalCert.Descent Oct. 18 1:30 PM KOZAKIEWICZ, Est. 107 352338 1966 KNUTH Emil 25 8:30 AM 193 237 Howard Knuth, etux Part NEANWA Sec. 28, Tl2N, RLE. Oct. W. Deed 1966 352519 Satn. KLEMM Ernest C. Myrtle V. Circus City Sportsmen Inc 7 4:35 PM Volume 220 of Mortgages on Page 48 Nov. Charlotte 1966 Wa SW4 Sec. 20; NE4 SE4 Sec. 19, all in Tl3N 352638 .333 KLINGAMAN, etal Delbert Guy N. DeGiorgio, etux 15 4:15 PM W.Deed Nov. 333 698  $E_{2}^{1}SE_{4}^{1}$ ;  $SE_{4}^{1}NE_{4}^{1}$  Sec. 31 TllN, R7E; Part SE Corner  $SW_{4}^{1}NE_{4}^{1}$  Sec. 31; 352810 1966 Louise Donald Halweg, etux W. Deed 29 1:30 KLEEMAN, etal PM Nov. 352813 Mortgage First National Bank and 1966 KOPF Duane E. 29 1:45 PM Virginia 115 Part SW4SW4 Sec. 22, Tl2N, R6E; Nov. Trust Company of Baraboo Gloria L. . Wisconsin Department of .352982. 1966 .238 Pt: SW4 SW4 Sec.1, T8N, R3E, Town of Spring Green Mortgage. Donald G. Veterans Affairs KOLLER Dec. 14 8:30 AM \_247\_ Jaanette G. 353046 W.Deed 1966 .334 16 11:000 PM KLAETSCH Herman 🖯 . Ernest G. IKlaetsch, etux 195 El NE Sec. 28. TIIN RSE. Dec. 353084 334 1966 Richard Alvin W. Kowalke 22 11:45 AM 224 KOWALKE, Est. Dec. Order Confirming Sale See Record Order 353085 1966 334 Richard Reinhart Hinze, etux, KOWALKE, By Ada 22 11:45 AM 226 Part No Corner SwinE Sec. 2, Tlln, R5E Dec. & ExDeed 1966 Maria A. 353122.. Pr. of Atty Dec. 28.9:50 AM \_265. Lot 1 Blk 3 Young Perry & Stewart's Add City Reedsburg KLUENDER Robert . Elmer\_Steinweg Carol A. .238 ...353324---1967 Reedsburg. Lot 10 & N 10 ft. Lot 9, Blk 3 Friede's Add Reedsbarg Lot 10 and N. 10 feet of Lot 9, Block 3, Friede's Addition to City of Reedsburg. 548 238 171...8:30! AM KOWALKOWSKI Farmers & Merchants Bank Mortgage\_ Jan. 1967 Edward J Carol A. Edward J. 353334 Mortgage Wisconsin Department of Jan. 18 8:30 AM Veterans Affairs KOWALKOWSKI 334 E NE SE SE SE Part SW SE all Sec. 18, Tl2N R5E; 353375 196 Herbert G. LeMoine, etux Jan. 23 8:30 AM 483 Except: Part SESE 18-12-5. George P. KOSACK, By Ex. Ex.Deed 353422... 1967 552 Lot\_8, Blk 4, Village of North Freedom. KLINGENMEYER Gary D. Jolene M. W.Deed ... Jan. 1967 \$46.000 Lawrence R. Klingenmeyer, 26 8:30 238 686 353498 Mortgage 1 3:45 PM KNOOP Baraboo National Bank Lot 5 Block 12 Moore & Drown's Add., City Baraboo. Harlan R. Feb. 1967 239 353649 KOFFLER Ella D. Bank of Prairie du Sac 13 9:20 AM Peter Feb. Land in Sec. 2, TlON, R7E; Village Merrimac. Mortgage | 335 1967 353680 Feb. 14 10:00 AM 168 No Lots 1 & 2 Block 7, Baraboo, for. Adams. Edward W. Irvin Kowalke, etal .KOWALKE, Estate F.Jdt. Irene V. 335 1967 353824 KOPPEN Everett R. Farmers & Merchants Bank Feb. 27 8:30 W.Deed 352 Part Lot 4 Block 5, Titus! Add., City Reedsburg. Maria by Atty 353839 1967 Lot 1 Blk 3. Young Perry & Stewart's Add City Reedsburg KLUENDER, Etal W.Deed 28 8:30 AM 369 Robert & Ralph K. Devore, etux Feb. XXX XXXXXXX XXXX 235 . ALXXEMEX MALXEE EXXEXXED AND REPRESENTED BY KOENXK MXXXXXX akkax MXXXXX **1967 K**-- XXXXXXX XXXXXXXXXXXXXXX 353905 2:00 PM 251 Part SWANW Sec. 1, TllN, R6E; City of Baraboo. Mortgage Mar. 61 KOWALKE Clarence Baraboo National Bank 1967 354008 Janet 8:30 Pt: SE SW Sec. 4, TllN RLE, Town of Westfield. Village of Loganville Mar. 16 KLIPP, Etal Donald W.Deed Town of Westfield: 335 Janet 354009 1967 KLIPP. Etal 8:30 Pt: SW4 Sec.4, NW4 Sec. 9 & NE4 Sec.8 TllN RLE Village of Loganville Donald Easement 354035 Maria 1967 City of Reedsburg. Ralph K. Devore, etux 17 8:50 AM Lot 1 Block 3 Young, Perry & Stewart's Add. KLUENDER, Etal, By Atty. Robert W.Deed Mar. 562 354050 Mortgage 239 389 1967 KOZLOWSKI 20 8:30 AM Donald E. Mary P. Part SEANE'S Sec. 19 Tl3N, R6E; Town of Delton Miles Homes, Inc. Mar. Helen NIS NEW; SWW NEW; Pt SEW NEW all Sec. 7. Tiln R6E. .336 .354305 1.967 KLEMM FrankoP. 121 336 Clifford W. Klemm, etux 10 4:30 Land Cont 354378 PM Apr 1967 W. Deed 13 4:15 KOPF Josephine G. Raymond H. Ray A. Astle, etux PM April 213 Part NW4 Sec. 30 Tl2N, R6E Cora 354383 1967 336 W. Deed April 14 9:00 KLAETSCH Ewald Gilbert Schroeder, etux AM 218 Part SW4 SE4 Sec. 3, TlON, R5E; 354440 Town of Spring Green Barbara Spring Green 1967 239 An undivided int: Lot 1 Plat of Pineland, Lake Add/ S 72 ft. Lots 7 & 8, Block 3, Brown's Addition, Mortgage KLEBESADEL James A. The Farmers State Bank of 1987 .19 8:30. 697 336 AM 354603 Ex.Deed Albert V. Carlsen, etux PM Carl 1 1:05 469 City of Baraboo. KLUENDER, Est.ByAd. May NE' NE' Sec. 18, & SE' SE' Sec. 7, & Pt: SW SW SW 354642 \_\_ 1967 . 240 The Reedsburg Bank Reedsburg Real Estate Loan and Investment Corporation Sec. 8, & Pt: NW NW Sec. 17, all Tiln RLE. etc. Lawrence H. 97 3**37** KOPF Evelyn D. Mortgage\_ 18:30. 354929 W.Deed KOSAK, Etal June C. May 23 8:30 AM 47 Lot 7. Block 7. Clark's Add., City of Reedsburg. 354955 Q.C.Deed 337 1967 23 4:50 PM NW SW4; Part SW SWE Sec. 34, Tlln, R5E; May KLAETSCH Ernest G. Klaetsch, etux 92 Herman 337 355081 1967 KOPF, Est. by Ex. Herman James R. Bell Jr., etux 1 10:05 AM 214 337 330 Part of the Village of North Freedom; 2-11-5; Ex. Deed-Mane 355202 1 967 Louise Max: Heimlich E'z SW SE' Sec. 30, Tlln, R7E; KLEEMAN, Etal 12 | 8:30 AM Q.C.Deed June A55229 Affidavit 1967 ~337 13 9:45 AM June 356 NW NE Sec. 22, Tlln, RLE; NEW 22-11-4; KLEEBER Valera August Horstmann, Etal 355299 NE NE 4; NW NE 4; Part NE NW 4; SE NW A: All Sec. 1967 Doris 240 KLEMM 682 Harold The Reedsburg Bank Mortgage June 16 | 8:30 AM 12. TllN. R5E: Lena Reuben 337 355298 1967 16 8:30 KNOOP AM NENE; NWNE; Pt NEWW; SENW; All Sec. 12 Tlln R5E Harold Klemm, etux W.Deed June Viola M. Marvin M. 355334 1967 337 KLINGAMAN Fred G. Peck, etux W.Deed . June 19 4:00 PM 468 Pt: NW corner NE NE Sec. 8, T8N R3E.

Ti Ti	FAULTLESS RECORD INDEX	DANTOR				DATE	05 55	ECEPTION	N		H, C, MILLER CQ., MILWAUKEE -Y-88757
	SURNAME	RANTOR GIVEN NAMES A TO K	GIVEN NAMES L TO Z	GRANTEE	1. NO. OF INSTRUMENT 2. KIND OF INSTRUMENT		DAY		PART DF DAY	1. BOOK 2. PAGE	DESCRIPTION OF LANDS
	KLINGENMEYER, Etal	Jackie Darrell Bertha M.		Village of Rock Springs	355405 Q.C.Deed 355444	1967 June 1967	26	1:35	PM	337 564 337	All land lying S of Narrows Creek & N of N line of Block 8, Original Plat of Rock Springs; For Ableman. Pt: NEX SWA Sec. 29, T13N RoE. Also Pt: NWA SWA
·	KNOLL	George M.		Kenneth S. Stevens, etux	W.Deed	June		8:30	AM	592	Sec. 29, T13N R6E
	KOLLER	George	Mildred	The Farmers State Bank of Spring Green	355530 Mortgage	1967 July		9:50	AM	241 130	Part NW Cor. SW4 SW4 Sec. 1, T8N, R3E;
	KOEPP	Elmer H.		First National Bank and Trust Company of Baraboo	355821	1967	İ		İΙ	241	Lot 4, Blk 9 City of Baraboo formerly Adams.  Pt Lot 3 & Pt Lot 4 all Blk 2 Warren's 2nd Sub Barabo
	KCWALKE, Estate		Reinhold W.		Mortgage 355887 Jdt-Sum.Set.	July 1967 July				306	Part N NE NE Sec. 18, Tlln, R5E;
	KLISH	Iris J.	Sylvester	พิวัธีอัดกรin Power & Light Co	35 E880	July		8:30		338	Part NE SE Sec. 19, Tl3N, R6E;
	KOZLOWSKI	Donald E.	Mary Patricia	Capp-Homes, Inc.	356120 Mortgage	1967 Aug <b>1967</b>	15	8:30	$ _{AM} $	241 649	Pt: SE4 NE4 Sec. 19, T13N R6E Town of Delton
		Frederick		Sauk County	356132 Jdt-SumSet	1967 Aug.					Part SW4 NE4 Sec. 2, Tlln, R5E;
	KNUTH	Howard	Ramona	Wisconsin Power and Light Company		1967	- 1		1 1	338 672	Part E SW NE Sec. 15, Tl2N, RLE;
	Commission of Commission and Commiss			Viola M. Klingaman	356369	1967		8:30		339_	Pt: NW cor NE' NE' Sec. 8 T8N R3E.
	KLINGAMAN KNUTH	<u>-</u>	Viola M.	First National Bank and	Affidavit 356582	1967				242	Part Lot 7, Block 12, Vil. Baraboo, Old Plat
	THE STATE OF THE S		Reinhart	Trust Company of Baraboo		Sept. 1967					Part Lot 7, Block 12, Original Plat, City Baraboo
	KOWALKE	Garvin R.	Roberta R.	Baraboo National Bank	356634	Sept. 1 1967	- 1			339_	Part NE SW Sec. 36, T12N, R6E, City of Baraboo.
		Iris <sup>J</sup> . Donna	.Sylvester	Leon A. Porwicz .	í i	Sept. 1967	19	8:30	AM		Pt: NE cor. SE4 Sec. 19, T13N R6E.
	KLOCK	Conrad		The_Baraboo National_Bank	Mortgage	Sept. 1967	21	9:10	MA		Pt: N NE NE NW4, Pt: NW4 NW4 Sec. 2, Tlon R7E.
	KOEPP	Barbara	Roger	Baraboo National Bank	Mortgage	Sept. 1967	25	9:00	AM		Lot 16, Rehbein's Add., City of Baraboo.
	KLAETSCH	George L.	Margarete M.	Arthur A. Krueger, etux	W.Deed	Sept.	27	2:15	PM	ii I	Part NE SE Sec. 2, T9N, R6E;
	KORBACK	John		Louis Tichenor, etux	.W. Deed	Oct.	6	8:30	AM.	339 529_	Pt: NE NW Sec. 18, T8N R4E, Village of Spring Gree
		Constance J.		Bank of Prairie du Sac	356987	1967 Oct.	- 1			242	Lots 9 & 10 Blk 3 Owen's Sub of Prairie du Sac.
•		Ella K.			_357022 Land Cont.	1967	- 1	11:55		339	Pt: SE4 SW4 Sec. 11; Pt: NW4 NE4; Pt: SW4 NE4; NE4 NW4; Pt: SE4 NW4; NE4 SW4 NW4 SW4 all Sec.14-10-5
	KLOTZ	Ella K.			357023	1967 Oct.	16	11:55	AM	339	SE' NW Sec. 11; W NW Sec. 14; all TION RE.
	KOZLOWSKI	Alta	Ray	Wisconsin Power and Light Company	357.059	1967		8:30		339	Pt: NW14 SW14 Sec. 20 Tl3N R6E
		Clara R.		etux	357064	1967	- 1			339	**************************************
	KOWALSKI	prara n.	Leonard E	Leo Jacob Schonenberger,/ etux Charles G. Leffingwell	W.Deed 357069 W.Deed	Dct 1967 Oct.				689 339 693	Pt: Sec. 36, TlON R6E, Village of Prairie du Sac and Part NEW 15-13-5; Part NESW 15-13-5; Wase 15-13-5; SENW 15-13-5;
				· ·	357090	1967 Oct.	- 1			340	Pt: N NE Sec. 18 Tlin R5E.
. <u>_</u>	KOWALKE KNUTH	Emma Adelmer	Mary. E •:	Harold P. Kowalke Sauk County	W.Deed 357428 Hwy.Conv.	1967		1:05		340	Part NW NE W Sec. 31, Tlln, RLE;
	KOBISHOP .	Donna J.	Thomas M.	The Reedsburg Bank	_357633  Mortgage	1967 Nov. 2	$\neg \uparrow$	8:40		243 439	Pt: Blk 6, Titus' Add City of Reedsburg.
	KOBERSTEIN	Overage to the second	Minnie	Ralph H. Hornbeck, etux	357678 Q.C.Deed	1967 Nov.	29	8 <b>:</b> 55	AM	340 623 341	City of Baraboo. Part Lots 8 & 9, Block 13, Moore & Drown's Add.
	KNUTH	Esther	Wilmer H.	City of Baraboo	357859 W.Deed	1967 Dec.	13	2:15	PM	.78	Part N Sec. 36, Tl2N, R6E, City Baraboo, etc.
	KOERNER	Ŀ'rwin	Minna	Gertrude A. Hoffman	-357893	1967		8:30		-341	Lot 26, E 20 ft of Lot 27, Lot 51, Lots 52, 53, 66, 67 & 68 First Add to Lakewood Park Sub. Tn Barab
	KOHLMEYER	Herman	-	Harlich K. Kohlmeyer, etu	Q.C. eed 357963 L.Cont.	Dec 1967 Dec.	- I	-	1 1	105 341 199	Part N's SW'4, NW'4SE'4 Sec. 31, Tl2N, R6E;
	KOWAL KOWSKI	Carol A. Edward J.		George Schutz, Jr. etux	357990	1967 Dec. 26		8:30		341	Lot 10, Part Lot 9, Block 3, Friede's Addition to the City of Reedsburg.
	KOHLMEYER	Herman, Est.	by Ada	Harlich K. Kohlmeyer, etux	357997	1967		1:50	1	341	Part No SW4, Part NW SE4, Sec. 31, T12N, R6E;
_		Cora	~J Aw€		358090	1968	i		İ	341	
	KOWALSKE	August -		Kenneth Kowalske	·W.Deed _358221	1968		3:00	li	341_	Pt: Fractional Lot 3 Sec. 34, T13N R7E/
	KOZLOWSKI	Alta Hulda		James D. Paquin, etux	W.Deed 358719	Jan. 1968		1:35		454 342	Pt: NW4 SW4 Sec. 20, 13N R6E. All SE4 SW4 & SW4 SE4 lying W of center of Baraboo
	KOHLMEYER	Herman		Harlich K. Kohlmeyer, etux	W.Deed 359114			10:50	NM.	214	River also Pt: St SW4 SW4, Sec.31, T12N R6E etc.  NW4 NW4 Sec. 10; SW4 NW4 Sec. 10; Pt: NW4 SW4
	KLAETSCH .	:	Rosella	Harvey Bender, etux	W.Deed 359298	Mar. 1968		3:45	PM	II I	Sec. 10, all TION R5E.
	KLUGE	Clara R.	Leonard E. Sr	Baraboo National Bank	Mortgage 359299	Apr. 1	11	3:15	РМ	162 245 165	Part NE 4 SW 4 Sec. 36-12-6; ETC
	KLUGE	Clara R.	Leonard E. Sr	Raymond W. Farrey, etux	Mortgage	Apr.				165	Part NE SW Sec. 36-12-6; ETC
	KLOTZ	Erma ·		Chris Huber	359380 Affidavit	1968 Apr. 1	19	11:50	AM	343 83 245 665	No No Swia Sec. 29, Tlln R7E.
	KLEINERT	Emily B.	Lyle E.	Farmers & Citizens Bank	359944 Mortgage	1968 May 1	28	3:35	PM	665	Part SE4 SE4 Sec. 28, TION, R6E;
	KNUTH	Howard J.	Ramona K.	The Reedsburg Bank ,	360013 Mortgage	1968 June 1968	4	8:30	Am	246 2	SWNW Sec. 28, Tl2N, RhE; etc
	KOSCH	Alvina	William	Frank Finn, etux	360009 W.Deed		4	8:30	AM		N <sup>2</sup> NE <sup>1</sup> Sec. 6, Tl3N, RlE;
. •	Kosch	Katherine Ma Frederick Wi	e Lliam	Ralph R. Kosch, etux	360093 W.Deed	1968 June	7	8:30	AM		Iot 3, Block 3, Schulz Subdivision, being part of NE Sw Sec. 11, Tl2N, RuE;
	KOSCH .	Elaine .	Ralph R.	William Kosch, etux	360094 Mortgage	1968 June	7	8:30	AM	246 • 69	Lot 3, Block 3, Schulz Subdivision, being part of NE4 SW4 Sec. 11, T12N, RhE;
	KOWALKE		Stella A.	C. Paul Beranek	360129 W.Deed	1968 June			1 1	344 67	Lot 8. Blk 1. Wheeler Add to City of Baraboo.
	KOPF, Etal	Elaine K. Everett R.		etux Ivan Wayne Wartzok Jr.	360153 W.Deed	1968 June :			PM	3/1/1	Lot 8, Blk 1, Wheeler Add to City of Baraboo.  Lots 4 & 5, except West 10 feet thereof, Block 7,  Original Plat, Vil. of Prairie du Sac
The section was a functional new materials and section to the section of the sect	KOPF CCET	Elaine K. Everett R.		Sauk City Farmers & Citizens Bank,	360174	1968 June	i		рм	246	
my, uses a suggestion and a contract of a contract of contract of the state of the		2.01 enn H.			r.r.r.r.gaRe	o.une_[	عد اد	<b>42</b>	1 + 11	LGU	Pt: SE cor SW4 SW4 Sec. 12, T9N R6E.

LOCATE NAME BY REFERENCE TO KEYTABLE IN FRONT OF THIS SECTION

24-B

GRANTOR DATE OF RECEPTION 1. BOOK NO. OF INSTRUMENT DESCRIPTION OF LANDS GRANTEE KIND OF INSTRUMENT GIVEN NAMES A TO K GIVEN NAMES HOUR 2. PAGE The First National Bank an 360259 1968 Lots 14, 15, and 16, of Unit No. 4, Lake Delton Sub 246. Trust Company of Baraboo KLEPAK, Etal Rozalia Mortgage June 18 Sauk County 2:55 PM 200 . 360355. 1968 Land in City of Reedsburg. SE NW Pt: NE NW Sec. 344. KNUTH, ESTATE 28-12-4. NW NW Sec.28 T12N R4E, etc. Theresa tert. Term. June 25 11:30 AM 274 The First National Bank Lots 14,15 & 16 of Unit #4, Lake Delton Sub. Lot-13, .360393.. 1968 .246 KLEPAK, Etal Rosalia & Trust Company of Baraboo Unit #4, Lake Delton Sub. Mortgage 27 2:55 PM June 289 360394 1968 Lots 14,15 & 16 Unit #4, Lake Delton Sub. Lot 13,-246. KLEPAK, Etal Rosalia Claude L. Lewis, etux Mortgage June 1968 2:55 FM Unit #4 Lake Delton Sub. 360412 KLECKER Jeanette T. Richard L. Farmers & Merchants Bank Lots 18 & 19. Baumgarten's First Add., City Rdbg. 28 8:30 AM Mortgage June . 310 Raymond Alta 1968 Marilyn Walter J. 360813 KOZLOWSKI Raymond Kozlowski, etux 684 July 23 8:30 AM S S NW Sec. 13, T13N, R5E;  ${\tt W}ullet {\tt Deed}$ Raymond Marilyn Walter J. 360814 1968 Walter J. Kozlowski, etux KOZLOWSKI Alta 23 8:30 AM 686 W.DeedJuly Nasanwa Sec. 13, Tl3N, R5E; Cheryl J. 360896 1968 246 Lake Redstone Dev. Corp. Lot 36, Mockingbird Add. to Lake Redstone Sub. Etc.. Blaine S. 24 1:10 PM KNOWLES Mortgage July 680 Barbara L. 345 361065 1968 Roger L. McHone, etux KIEBESADEL, Etal James A.. 8:30 AM W.Deed l 146 Lot 1, Plat of Pineland, Lake Add.; Town Sp. Green. Aug. 361141 1968 247\_ N 37 ft Lot\_5, Blk 26, Orig Plat Vil. of Sauk City KOEHLER George V. Thelma Farmers & Citizens <sup>B</sup>ank Mortgage Lots 7, & 8 Orig 1 lat Grubers Grove in Sec. 21-10-6 361142 1968 .247. 2nd Mtg. Sub to Vol. 247 page 144) KOEHLER George V. Thelma Verna Diehl Mortgage 6. 3:10 PM 146 37\_ft Lot 5, Blk 26, Orig Plat, Vil of Sauk City Aug. 2nd Mtg. sub to Vol. 247 page 146) \_361143\_ 1968 247 KOEHLER Mortgage 361161 George V. The lma *l*erna Diehl 6 3;10 PM 148 ots 7 & 8 Orig Plat Grubers Grove in Sec. 24-10-6 Marilyn Baraboo Federal Savings 1968 KOZLOWSKI 4:00 PM Walter J. and Loan Association 170 Na Sa NWa Sec. 13, T13N, R5E; Mortgage Aug. 345. 361420 1968 Villiam E. Bonnell, etux KLOTZ, Etal Lot 6, Blk 5, City of Baraboo, formerly Adams. W.Deed Aug. 22 3:30 .433. Lake Redstone Development Also Pt: SE4 SW4 Sec. 24, Tl3N R3E, Town of LaValle 361450 1968 247\_ KOPECKY Anne V. Rudolph H Mortgage 410 Lot 1 Lake Redstone Sub. (Original) Aug. 361815 346 1968 16 Eugene J. Mark Weidman KOBZA Mary Ann 45 SW4 NE 4, Section 4. Township 13 North, Range 5 East W.Deed Sept. 9:10 AM [ris 361**8**72. 1968 346 ot #173 Hiawatha Sub. Lake Delton. Part SW4 SW4 Sec. 20, T12N, R7E; KOZLIK Karl D. Zepsa, etux Baraboo Federal Savings 19 8:30 AM 97 248 Eugene W.Deed Sept. 1968 361906 KLUENDER Ruth R. Lot 3, Block 2, Moore & Drown's Add.-City Baraboo Eugene H. and Loan Assin. 94 Sept 2d 2:05 PM Mortgage 362228 1968 346 384 Mildred Peck's Feed & Grain, Inc. 2:50 PM KOLLER L.Cont. Oct. Part SW SW Sec. 1, T8N, R3E; Lucille E. 362229 1968 Lawrence G. KORY, Etal City of Baraboo, etal 3;00 W. Deed Oct. 4 Part NW NE Sec. 15, Tl2N, R6E .362 265. 1968 346 Volume 333 of Deeds on page 36. 1,21, 346 1,65 248 KOLLER Mildred Amend .L.C. 362301 11:45 AM Pt: SE SW Sec. 1, T8N R3E. Undivided one-half of the Sz of the NE SW. Peck's Feed & Grain, Inc. 1968 Ethel, Joseph Q.C.Deed 10 8:30 AM Kosack Mrs. Julia Kosack Oct. George, Emanuel, Marie, Sec. 19, T12N, RLE; 362329 1968 Mortgage 11 9:00 KOHLHOFF Elaine H. Walter C. Oct. AM 435 Lots 22-23-24-25-Catbird Add. to Lake Redstone Sub etc Lake Redstone Dev. Corp. 362446 1968 346 now known as toganville COEPKE Octi 16 10:05 AM 590. Pt: NE4 NE4 Sec. 17 TllN, R4E, Vil. of Westfield/ Hulda W.Deed. Cliff ord Fry, etux 1968 346 .362551 KLAWITTER Evelyn, Ptff. Cecil Klawitter, Dfdt. 707 Pt: SW SE Sec. 3. TllN R6E. der App 362593 Cecil 1968 347 Harland A. Bechmann, etux KLAWITTER, Etal Cecil, by Gdn. W.Deed Oct. 28 9:40 AM 15 Part SW4 SE4 Sec. 3, TllN, R6E; 3626<del>0</del>2 1968 20 KIUE NDER 28 W. Deed 4:00 PM Lot 3, Block 2, Moore & Drown's Add-City Baraboo Eugene H. Ruth R. Harold G. Bochler, etux Oct. Helen 362908\_ 1968 249 KOWAL leorge, John Gladys Larson 14. 158 Mortgage. Nov. 8:30 AM Pt: SE's SW's Sec. 9, Tl3N R6E. plat of Hiawatha at the Dells. 362924 249 1968 KOWA L Eleanore Little Jurko Mortgage \_\_363045 .15 Lots 12,13,14 & 15 & 18 Lot 16 also Lots 143 thru 160/ Nov. 8:30 AM 173 2119 1968 KLEINSCHMIDT Ella Baumgarten Gilbert C. Baumgarten, etux Satn. Volume 160 of Mortgages on Page 418 Nov 1968 363047 Mortgage Farmers State Bank of KOLLER Part SW4 Sw4 Sec. 1. T8N. R3E; Town Spring Green. Mildred. 21 11:10 AM Nov. Spring Green 466 KLAETSCH, Estate Caroline George Klaetsch, etal 26 | 1:15 PM Part SW NE Sec. 35-11-5; Nov. 1968 Cert.Heir. Part NE4 SE4 Sec. 23, T10N, R5E 363112 347 KLAETSCH. Estate Friedrich Caroline Klaetsch, etal Cert.Heir. Nov. 26 1:15 464 Part SW4 NE4 Sec. 35, Tll R5; Inez H. 1968 249 Household Finance Corporation 363196... KLUENDER Henry R. 3 8:30 AM 399 Pt: N SE Sec. 29, T12N R7E. Mortgage Dec. 1968 363325 249 Baraboo Federal Savings KLEINERT Emily B. Lyle E. <u>Mortgage</u> Pt: SE's SE's Sec. 28. TION R6E and Loan Association 11211 249 363434 564 Part SW4 NW4 Sec. 1, TllN, RoE; City Baraboo. 1:35 Clarence 26 KOWALKE Baraboo National Bank Mortgage Dec. 348 363446 -Walter O., Norm KLAETSCH, Etal . . George E, FredMargarete, Ida Klaetsch, etal .. Pt: NE% SE% Sec. 23, T10N R5E. 8:30 AM 348 390 Q.C.Deed Dec. 1969 Feb. 27 363803 Judgment KLAETSCH, Ptff. Norma Walter Klaetsch, Dfdt. 11:55 AM Part SN NE Sec. 2, Tlln, R5E; S'z NW4; Part Nz NE4 SW4, all in Section 11, T12N 1969 363829 348 Jon C. Peterson KLEINOW, Etal Donna Fay 3:20 PM Q.C.Deed Feb. 414 R3E; With Exceptions. 250 140 363890 Mortgage 1969 Part NW SE Sec. 36, Tl2N, R6E; KLEEFISCH Loretta F. Arthur J. 1:45 Baraboo National Bank  $Feb_{ullet}$ ΙO PM 348 673 364142 1969 NWSW; WENESW Sec. 9, Tl3N, R2E; KLINGE Frank Regina Martin Ratzburg, etux Q.C.Deed 364144 W.Deed Mar. 2:40 PM 1969 348 675 KLINGE Harlin H. Klinge, etux WaW Sec. 9; Waselw Sec. 9; All Tl3N, R2E; Frank Regina 2:40 PM Mar. \_\_348 · 676 364145 1969 KOLLER, Estate Mildred Koller Part SWSW Sec. 1, T8N, R3E; etc. George, F.Jdt. Mar. 3:10 PM 364279 349 1969 Zack V. Chitwood, etux W.Deed KLAETSCH 14 3:10 PM 96 Part Sw4 NE4 Sec. 2-11-5; Vil. North Freedom. Walter Mar Elizabeth-364412 1969 Lots 3 & 4 Blk 1 Page's Sub of Lots 5,6,7 & 8 Blk 349-KOMMERS Hollis E. Zink Part Lot 3 Blk H, Orig. Plat, Wife Sp. Green Fred Mar W.Deed 2119 349 364466 Jdt. 1969 Lot 4 Pt Lot 3,5,6, Blk 14, Orig. Plat-Vil.Sp.Green. KLEBESADEL, Ptff. 297 250 672 Barbara L. James: A. Klebesadel, Dfdt. 8:30 AM  $\mathtt{Apr}_{ullet}$ LaVonne K. Raydean A. 364491 1969 Baraboo Federal Savings Lot 6, N 40' Lot 5 Blk 1 Cummings Add-Vil. PrDuSac. KNU TH and Loan Association Mortgage l 1:40 PM Apr. Lot18 N 40' Lot 17 Blk 6 W.T. Kelsey's Add-PrduSac

DO LOCATE NAME BY REFERENCE TO KEYTABLE IN FRONT OF THIS SECTION.

	FAULTLESS RECORD INDEX				1	I			<u> </u>	H. C. MILLER CO., MILWAUKEE_Y-88757
	SURNAME	GIVEN NAMES A TO K	GIVEN NAMES L TO Z	GRANTEE	1. NO. OF INSTRUMENT 2. KIND OF INSTRUMENT	MONTH D		PTION  PART  OF DAY	1. BOOK 2. PAGE	DESCRIPTION OF LANDS
	KOWALKE	Garvin R.	Roberta R.	Raymond A. Pepalis, etux	364551 W.Deed		8 11	:00 A1	• •	Part NE 4 SW 5 Sec. 36, Tl2N, R6E; City Baraboo.
norman survey and survey survey survey	·	Ethel Emanuel		Marie Kosack	364684Q.C.Deed		17 8:	30 AM		S½ NE¼SW¾ Sec. 19, T12N R¼E.
	KOSACK .	John		Marie Kosack	364687 Q.C.Deed		L7 8:	30 AM		St NE4 SW4 Sec. 19, Tl2N RLE.
	KOSACK	Joe F.		Marie Kosack	364688 Q.C.Deed	1969 Apr. 17	7   8:	30 AM		S <sup>1</sup> z NE <sup>1</sup> 4 SW <sup>1</sup> 4 Sec. 19, T12N RLE.
	KLAETSCH		Rosella	Harvey Bender, etux	364799 Q.C.Deed 364837	1969 Apr. 2 1969	24 8:	30 AM		Pt: NE  NE  Sec. 9, TION RSE.
	KIEMM		Myrtle V.	Harold M. Burton, etux	W.Deed	Apr. 2	5 10	OC AM		Lot 7 Blk 2, Litchfield Add-City Baraboo.
	KOZLOWSKI		Marilyn Walter J.	Baraboo Federal Savings and Loan Association	36483 <b>1</b> Mortgage 364849	1969   Apr.   2   1969	4 4:	20 PM		N-2 S-2 NW-4 Sec. 13, T13N, R5E;
	KLEIN, Etal	- Marie Landson e e e es es e e e e e e e e e e e e e	Max S.	Klein Industries, Inc.	Agree.of Lea 364891	se Apr 1%9	25 1:	40 PM	349 616 349	Pt: NW Sec. 2, Tlln R6E, City of Baraboo.
Application of the Control of the Co	KOSACK, Estate	John_H.		Julia_Kosack, etal	Fin.Jdmgt.		9 4:	30 PM	658	Is Int. SignElaSwia Sec. 19, T12N Rue.
-	KOSACK, Estate	Julia		Joseph Kosack, etal	Fin. Jdemt. 364893		9 4:	30 PM	662	13/42 int in Standard SW4 Sec. 19, T12N R4".
		Joseph	ange or known high taken at the best darker.	Marie Kosack, etal	Fin.Jdgmt. 365213	Apr. 2	29 4:	30 PM	· 666	13/294 int in St NEt Swt Sec. 19, T12N RLE
	KOEPP	Barbara	Roger	Sophie Gillette	W.Deed 365233	1969 May 1 1969	- 1	1 1	1 271 1	Lot 16, Rehbein's Add., City of Baraboo.
	KOSACK	Bv	Marie Special Adm.	Farmers & Merchants Bank	<b>Mortgage</b> 365263	May 20	8:	30 AM	· <b>529</b> 350	S≥ NE¼ SW¼ Sec. 19, T12N, RLE;
	KOSACK (Sister Mary			a Marie Kosack Baraboo Federal Savings	Adm.Deed 365288		8:3	30 MM	254	St NEt Swit Sec. 19, T12N R4E.
	KLUŒ	Clara R.	Leonard E.	and Loan Association	Mortgage 365303	May 2	2 3:	25 PM		N'z Lot 1, Block 4, Warren's Add-City of Baraboo. Pt: Lot 3 Blk 14 Orig Flat Village of Spring Green
	KLEBESADEL	James A.	**************************************	Barbara L. Klebesadel .	Q.C.Deed		23 8:	30 AM	294	Lot 4 Pt: Lots 3, 5 & 6 Blk 14 orig plat V.SpringGreen
	KOEPP , , , , , , , , , , , , , , , , , ,	Barbara A.	Roger L.	The Baraboo National Bank	Mortgage	May 2 1969	6 10:	55 AM	597 350	Pt: Lot 8 Blk 33, City of Baraboo, formerly Adams.
	KOSACK		Marie	Joseph Kosack, etux	Affdt. 365439	May 2	7 3:	10 PM	342 350	Staneta Swa Sec. 19, Tlan, RLE;
	KIEIN, Estate		Walter W.	Esther Klein	F.Jdt. 365492_		3   10	15 AN	417 251	NWSE; NESW; SWSW; SESW; All 20-11-5;
·	KLEMM	Johanna L.	Phillip D.	Myrtle V. Klemm General Telephone Company	Mortgage	June		AM DO:	717 350	Part NW4 SE4 Sec. 7, TllN, R7E;
	KNUTH	Adelmer		of Wisconsin	ight of Way 365554	1969 June	5 8	:30 AM	467 25 <b>2</b>	Part NW4 NW4 Sec. 34, TllN, RhE;
	KLEMM		Myrtle V. Viola	Phillip D. Klemm, etux	Satn. 365607	1969 June 1969	1d 10	14 oc sc	25 252	Volume 235 of Mortgages on Page 522.
	KLINGAMAN		Viola Marvin	Mortgage Associates, Inc.	Mortgage 365680_	June 1	.3 8:	30 AM	9 <b>1</b> 350	Part NE NE Sec. 8, T8N, R3E; E 109 ft Lot 7, Mackey's First Add to City of
	KOHLMEYER, Estate	Fred	Wanda	Mary A. Kohlmeyer	Jdgmt.Sum.S 365822		17 4:3	20 PM	600 <b>351</b> .	Reedsburg.
	KLINGENMEYER	Kay Ann	Lawrence	Gary Dean Klingenmeyer, et	1x W.Deed 365918	June 1969	26 3	:05 PM		Part E SW Sec. 15, TllN, R5E; Town Freedom.
	KLINGENMEYER	Gary Dean Donna		Bank of North Freedom	Mortgage 366090	1 1	2 8	:30 AM	252 357 252	Part E SW4 Sec. 15, TllN, R5E; Town of Freedom
	KLOCK .	Conrad		The Baraboo National Rank	Mortgage <b>366501</b>	July 1969	1	20 PM	1 351 1	Was SE' SW Sec. 35, Tlin R7E.
	KLAETSCH	George L. Gertrude	Margaret M.	Joseph L. Kirch, etux	W.Deed 366552 Q.C.Deed	1 0201	1	20 PM	357	Part NE SE Sec. 2, T9N, R6E; Part Lot 7, w/ & subject to an esmt. of Block 1,
production of the second production of the sec	KNOBLOCH, Etal	Frank J.		Walter Steinweg, etal	366597	Aug. 1	1	- 1 1	351	Dwinell's Add; Lot 8 Blk 1 Mackey's 2nd Add-Reedsbur
		Fred H.		Elmer Getschmann, etux	W.Deed 366701	1969		30 AM	253	Lot 3 Blk 6, Village of North Freedom.
	KOZLOWSKI	Donald E		Bank of Wisconsin Dells	Mortgage	1969		MA OO	253	Pt: SE4 NE4 Sec. 19, T13N R6E.
	KIEMM, By Ex-		Myrtle V.	Phillip D. Klemm, etux		1969	1	:00 PM	253	Volume 251 of Mortgages on Page 717.
	KLEMM	Johanna Helen	Phillip D. Viola	Baraboo National Bank Sauk City	Mortgage366775	Aug. 2	- 1	00 PM	253	Part NW4 SE4 Sec. 7, Tlln, R7E; Lots 19,20, 21 & 25, Replat of Blk 2, Keysar's Sub
	KORB	Kenneth H		Farmers & Citizens Bank/	Mortgage 366834	1969	1	45 AM	18h 253	Vil. of Prairie du Sac except N 10 ft. Lot 19.
	KCWALKE KLIPPEL, Est. by Ad.	Donna J.	Ronald L.	The Baraboo National Bank William L. Adelman, etux	Mortgage 366844	Sept 1969			352	Lot 4, Blk 3, Peck's Add to City of Baraboo, formerly City of Reedsburg
· · · · · · · · · · · · · · · · · · ·		Comad b		·	Ad. Deed 366917 Option	1969	1	30 AM	352	& Vil.LakeDelto
	KOZAK		Michael	Louis R. Cernocky, etal Baraboo Federal Savings and		1969	Ì	35 PM	207 253	Land in Sec. 28, & Sec. 33 Tl3N R6E in the of Delton/
		Cecil H.		Loan Association	Mortgage 367312	Sept 2	24 2	00 PM		N's Lots 5 & 6 Blk 17, Village of West Baraboo/ E'E'NWNE; Pt NE & NE & Sec. 31, Tlln, R5E; Containing 10 acres, more or less.
<u> </u>	KOFF, Etal KIETT	Evelyn D. Iva		Josef Legner, Jr., etux Fred G. Klett, Jr.	W.Deed 367502	1969	i i		598 353 55	Lots 3,4,5,12,13,14,15, Block 9, Vil. of LaValle.
			T.177.1		77.Deed 367961	1969			353	Ass. Lot 61, Vil. of LaValle.
	KNAACK, Etal	Tala		Katherine A.W. Malisch-Phel	368020	Nov. 2	İ		353	Lots 1,2,3,4, Block 24, Village of Lake Delton
	KLEMM KIEBESADEL, Etal	Johanna L.  Barbara M.	Phillip D. Romer	Arthur Meisel, etux Kenneth Duren, etux	W.Deed 368110	Nov. 2		05 PM	353	Pt: NW4 SE4 Sec. 7, T11N R7E, etc.  Part NE4 SW4 Sec. 7, T8N, R4E;
	KLEBESADEL, Etal	Barbara M.	Romer	Harry Johnson, etux	W.Deed 368111 Q.C.Deed	1969		15 AM	353	Part NE SW4 Sec. 7, T8N, RLE;
					368155	1969			353	Pt: NE' NW & SE'NW 24-11-5. Pt: NW NW Sec. 1, TIIN
	KLEMM, Estate			Ernest C. Klemm,  Dfdt.	Fin.Jdgmt. 368245 Lis Pend.	Dec. 1969 Dec. 11		:45 AM	633 5 <sub>229</sub>	R6E NENW 33; SESE, NESE, SWSE, NWSE, Sec. 28-13-6; W/exceptions: Also right of way.
	KIEMENT, Etal, Ptff.	Mrs. Frances Florence M. James	Patrick Iorraine	Sophie_Eilenfeldt,_etal	368245 Lis Pend.	1969	-		5 .229	NEW 33; SESE, NESE, SWSE, NWSE, Sec. 28-13-6; w/exceptions; Also right of way.
	KOZAK, Etal, Ptffs.	James:	міслает		TTO TOURS	2000	-  - •	+ F1		ny cambo pozonia a napo

	FAULTLESS RECORD INDEX					<b></b>					H. G. MILLER CO.T. MILWAYKEE - Y-89757
	G	RANTOR		GRANTEE	1. NO. OF INSTRUMENT	<del> </del>	OF R	ECEPTIC	<del>,          </del> 1	1. BOOK	DESCRIPTION OF LANDS
	SURNAME	GIVEN NAMES A TO K	GIVEN NAMES L TO Z	GRANTEL	2. KIND OF INSTRUMENT	MONTH	DAY	HOUR	PART OF DAY	2. PAGE	BESCHI NON OF EARDS
		_			368495	1970				354	Part SWSW Sec. 1-8-3; Part SWSW Sec. 1-8-3;
	KOLLER, Estate	George	   Viola	Mildred Koller	F.Jdt.	Jan.	9	3:50	PM	11 -	Part SWSW Sec. 1-8-3;
	KLINGAMAN		Marvin	Mortgage Associates, inc.	368655 Mortgage	1970	27	8:30	) AM	254 614 <b>255</b>	Pt: NE NE Sec. 8, T8N R3E.
	KOLINSKI	Annastasia Clemens B.		Arthur A. Dederich	368800	Jan 1970			1 1		
	NODINGAL	OTemens D.		Randolph	Satn. 368813	1970		8:30	AM	255 255	Volume 254 of Mortgages on Page 427.  SW4 SE4; SE4 SE4; E5 SE4 SE5 SW5; W5 SE4 SW4 all
	KOLBERG, Etal		Margaret A.	Dairyman's State Bank/	Mortgage			8:30	AM	42	Sec.12; Lot 5; Wa NE'4; NE'4NWA; Etc., all 13-12-7
	KLEMM	Clara L.	Robert L.	Robert E. Thorsgard, etux	369001	1970 Mar.		7.20		354 627	Paradi ai ar da a a a a a a a a
_	,	olara b.	RODEL C D.	Baraboo Federal Savings and	W.Deed 369116	1970	-5-	1:30	PM		Pt:SW4 SW Sec.5-11-7; Pt: NW4SW4Sec. 5-11-7.
	KOPECKY.	Anne V.	Rudolph H.	Loan Association	Mortgage	Mar.	9.	10:15	AM		Lot 1 Lake Redstone Sub. (Orig) also Pt:SE SW 24 13-3
	KOCHER	•	Margaret	Corp Lake Redstone Development/			77	11• <b>5</b> 0	AM	355 71	SEL SEL & SWL SEL & SL NWL SEL WAYGONT 13 13 2
;	•		lan garoo	•	369184 Cert.Heirsh	1970				355	SE' SE' & SW SE' & S' NW SE' w/except. 13-13-2. Sec. 28 all T13 R6E w/except.
· ;	KOZAK, Estate	John		James Kozak	369185	ipMar   1970	12	11:5	OAM	355	1/20 int in NE4 NW4 Sec.33; SE4 SE4; NE4 SE4; SW4SE4 etc./ 1/20 int in NE4 NW4 Sec.33; SE4 SE4; NE4 SE4; SW4 SE4;
		Anthony		Adeline hozakiewicz, etal	Cert.Heirsh	ipMar	12	11:50	AM	.101	: NW4 SE4 Sec.28, all T13 R6E w/exceptions, etc.
	KOLLER	Constance Duane A.		Bank of Spring Green		1970 Mar.	10	8+30	M	255	Lot 3 & St Lot 2. Blk 2. Village of Spring Green.
					369310	1970				355	NENW 33; SESE; NESE; SWSE; NWSE 28; All 13-6;
	KLEMENT	Frances	to a to a to a to a to a to a to a to a	Louis R. Cernocky, etal		Mar. 1970	20	3:55	PM	219 355	w/ exceptions; NENW; 33; SESE; NESE: SWSE; NWSE 28; All 13-6;
	KLICK	Josephine		Louis R. Cernocky, etal	369304 W.Deed	Mar.	20	3:55	PM	213	w/exceptions.
	KOZAKIEWICZ	Adeline		Louis R. Cernocky, etal	_369306	1970	20	2 . PP	DM	355	NENW 33; SESE; NESE; SWSE; NWSE 28; all 13-6;
		AUGELIO.	A to the state of	e e file de la coloniale de la		Mar. 1970	20	3:22	PM	215 355	<pre>w/ exceptions. NENW 33; SESE; NESE; SWSE; NWSE 28; all 13-6;</pre>
	KOZAKIEWICZ		Norbert	Louis R. Cernocky, etal	W. Deed	Mar.	20	3:55	PM	216	w/exceptions.
	KOZAK		Michael	Louis R. Cernocky, etal	369308 W.Deed	1970 Mar.	20	3:55	PM	355 217	NENW 33; SESE; NESE; SWSE; NWSE 28; all 13-6; w/exceptions.
	•				369311	1970				355	NENW 33; SESE; NESE; SWSE; NWSE 28; all 13-6;
	KOZAK	James	Lorraine	Louis R. Cernocky, etal	W.Deed	Mar.	20	3:55	PM .	220	w/exceptions.
	KOZAK	Florence M.	Patrick	Louis R. Cernocky, etal	369313 W.Deed	1970 Mar.	20	3:55	PM	355 222	NEW 33; SESE; NESE; SWSE; NWSE 28; all 13-6; w/exceptions.
	KOLLER		Mildred	Bank of Spring Green	369438	1970	· · · ·			255	Lot 3 and the St of Lot 2, Block 2, Village
	KOTHER.	Dorri e	Milarea	ank of Spring Green	Subordinati Agreement 369450	onMar.	_31	3:110	PM	381 355	of Spring Green. Sub. of 255 of Mortgages on Page 272.
	KLEMM	Doris Harold		Edwin C. Green	L. Contract		1	1:45	PM	337	Part NE 1/4 NE 1/4; NW 1/4 NE 1/4 Sec. 12, T11 N, R5E.
	KOROCH, Estate		Walter F.	Dorothy Koroch	369533 Fin. Jdgmt.	1970 Apr	10	8.30	MA C	355 416	Pt: NE 4 SW 4 Sec. 36-11-7.
				Bor only nor our	369539	1970	_			-355	E 58 ft Lots 3,4,5 & 6 Blk 1 Thomas' 2nd Add to City
	KNOOP, Estate	t	Reuben L.	Lena Knoop	Jdgmt.Sum.Se			1:20	PI	425	of Baraboo, Pt: SE Sec. 1-11-5. Pt: St NW & Nt SW 6-11-6.
	KLEMM	Ernest C.		Virgil Klemm, etux	369858 Land, Cont.	1970= Apr.		10:30	AM	355 708	Pt: NW4 NW4 Sec. 1, Tl1N R6E
:	∵.				- 369981	1970				356	
• , <sup>2</sup>	KLICKO, Estate	Herbert A.		Myrtle G. Klicko	Cert.of <sup>T</sup> erm 369999	1. May 1970	.5	11:25	AM	120 356	Pt: SWANE Sec. 2, TllN R5E Town of North Freedom.  Lot 8 Original Plat Gruber's Grove; being Pt;
	KOEHLER	George V.	Thelma	William J. Krebsbach, et al	L. Contract		6	1:10	P	M 137	SE4 SE4 sec. 24, TlON, R6E, etc.
٠٠٠. عي :	KOLMORGEN	Joyce .	Melvin	John B. Green, etux	370096	1970 May	7.2	2:10	DM	356	(Being Pt: NW4 Sec. 1-9-6) Lots 8 & 9 Elk 15 Vil Prairie du Sac Orig Plat
					370110	1970				256	
	KLAETSCH	Janis	Lester F.	Bank of Prairie du Sac	Mortgage 370118	May 197 <b>9</b>	14	1:15	PM	256	Pt: Sec. 36, TlON R6E - see record.
	KOZAK	Annie M.	Walter D.	Kenneth O. Gibeaut, etux	Mortgage	May	15	8:30	MA		Wasela; Selasela; NelaselaPt; all Sec. 3, Tl2N, R3E.
	KOZAK	Annie .	Walter D.	The Production Credit Association of Baraboo	370165 Mortgage	1970 May	10	3:35	рм	256	Wiz SEia; SEia; Pt: NEia SEia all Sec. 3, Tl2N,
3.	, nobak		walter b.	General Telephone Company		1970	±2.	رروور	l II	356	
1	KOLLER	07	Mildred	of Wisconsin	Easement		26	8:30	MA		Pt:SW SW Sec.1-8-3, town of Spring Green.
118		Gloria Donald G.		General Telephone Company of Wisconsin		1970 May	26	8:30	ΔМ	356 398	Pt:SW4SW4Sec. 1-8-3, town of Spring Green.
		Doris	·		370477	1970				356	
	KLEMM	Harold		Allan Beauchaine, etux.	Land Cont. 370549	June 1970	5	2:30	PM	596	Pt:NE <sup>1</sup> <sub>4</sub> NE <sup>1</sup> <sub>4</sub> Sec. 12 TllN R5E, etc.
	KLICKO, Estate by Ex	ec.	Myrtle G.	John P. Sholtes, etux .	Exec. Deed		11	2:00	PM	666	Pt: SW NE Sec. 2, Tlln, R5E, etc.
* 3	KOZLOWSKI	Alta	Raymond	Bank of Wisconsin Dells	370553 Mortgage	1970 June	,	2 8:30	,,	256 277	S <sup>1</sup> S <sup>1</sup> 2 NW <sup>1</sup> 4 Sec. 13, T13N, R5E.
	·			,	. 370569	1970		٠, ١	1	356	D-20-2 M-4 Dec. 19, 119M, 109B.
	KNUTH	Esther M.	Wilmer H.	Walter A. Ramsey, etux	W.Deed 370588	June 1970	12	4:35	PM	685	
	KONKE, Etal		Sharon C. Thomas E.	Riversedge Enterprises, I			15	2:40	PM	696	Lots 1, 2, 4, 5, 6, 7, 8, 9, 10, 11, 12, Blk. 14, Lot 3, 4, 5, Blk, 15 Vil. Dell Creek.
	KOSIK, Etal	Elaine M. Joseph F.		John Vlahos, etux .	370590	1970				356	
.		Elaine M.		John Vianos, Cour	W.Deed 370611	1970	72	3:25	1ºM	356	Wasely NW Sec. 24, Tlln R7E. Wasely NW Sec. 24, Tlln, R7E. Wasely NW Sec. 24,
	KOSIK, etal	Joseph F.		John Vlahos, etal	Option 370621	June  1970	16	1:50	PM	740	Tlln, R7E.
' ا	KNUTH	Albert		Evelyn Wollschlager, eta	Q. Deed	June	17	8:30	AM	357 9	Pt: NW SE Sec. 15, TION, R5E.
7	KOWALKE .	Elaine M. Kenneth I.		The First National Bank &	370693	1970	۸۲	*7.7.401		256	
7			Donna J.	Trust Company of Baraboo	370692	June 1970		`11:09		357	Lot 8 Blk 2, Peck's Add to City of Baraboo
	KOWALKE	Elaine K.	Ronald L	Kenneth I. Kowalke, etux	W.Deed	June	25	11:09	AM	71	Lot 8, Blk 2, Feck's Add to City of Baraboo Pt: SW4 SW4 Sec. 12, T9N, R6E. Pt: SW4 SW4 Sec. 12
<u>.</u>	KOPF	Everett R.		Farmers & Citizens Bank	370730 Mortgage	1970 June	26	4:20	PM	256 397 357	T9N, R6E. PT: SW Sec. 12, T9N, R6E.
: :-	KLEMM	Doris Harold		Frank Wright, etux .	370778 W. Deed	1970 July	1	4:50	Med	357 127	SF4 NW4 Sec. 12, TllN, R5E.
	•		Wasser Assert	General Telephone Company	370818	1970				357	
	KOBZA	Eugene J.	Mary Ann	of Wisconsin General Telephone Company	Easement 370820	July 1970	. 6 .	.8:30	MAK		Pt: S SE SE SW Sec. 10, T13N, R5E, Town of Dellona.
₹38.0 - 190	KO <b>B</b> ZA	Eugene .	Mary Ann	of Wisconsin .	Easement	July		8:30			Pt: SE SW Sec. 11, T13N, R5E, Town of Dellona.
30	KOBZA	Eugene	Mary Ann	General Telephone Company of Wisconsin	370821 Easement	1970 July	6	8:30	AM	357	Pt: Was SE Sec. 10, T13N, R5E, Town of Dellona.
	KOVALKE	•		Associati	on 370844	19,70				256	
	KOVALKE	Garvin R.	Roberta R.	Baraboo Federal Sav. & Loa	11	July	, 6	2:20	P	480	Pt: SW4 SE4 Sec. 36, T12N, R6E.
1	KLEIN, Etal	Joan E.		John A. Young, etux	370928 W: Deed	1970 Júly	10	4:15	PM	357 _260	Lot 11, Block 6, Moore and Drown's Addition to the City of Baraboo.
							<u> </u>				

LOCATE NAME BY REFERENCE TO KEYTABLE IN FRONT OF THIS SECTION.

	FAULTLESS-RECORD-INDEX					+					HC. MILLER CO. MILWAUKEE -Y-89787
	G SURNAME	RANTOR GIVEN NAMES A TO K	GIVEN NAMES L TO Z	GRANTEE	1. NO. OF INSTRUMENT 2. KIND OF INSTRUMENT	<del>                                     </del>	DF RE	HOUR P	11	1. BOOK 2. PAGE	DESCRIPTION OF LANDS
		Elizabeth A.,	Helen	The Federal Land Bank of	_371015	1970	_		╬	256	SE14 Sec. 6; N12 NE4, SW4 NE4, Pt: SE14NE4, all Sec.
	KLEMM	Clifford W.,I	rank.P.,	Saint Paul	Mortgage	July	16	11:00 A	MA	600	7, all TllN R6E.
	KOWALKE	Geneva L. Irvin E.		The Baraboo National Bank	371020 Mortgage	1970   July	16	1:55 P	M	605	Pt: NE4 SE4; Pt: E2 SE4; N2 NN4 SE4; NE4 SN4
	KOCHER	,	Margaret	Branigar Lake Properties of Wisconsin, Inc.	371025 W. Deed	1970	7	10:15	ΔN	357 337_4	SE SE SE SE SW SE SE NW SE Part, Sec. 13, T13N, R2E.
					371081	1970	`	10.17	^	357.	NE' NE'; Pt: SE' NE'; NE' NW; NW NE'; all Sec.22.
	KORBACH	Mrs.Joseph (C	ertrude) Marilyn	Frederick Lins	Q.C.Deed 371195	July   1  1970	21	1:55 F	M	1400 256	T9N R3E. Pt:NWa NWa Sec. 23, T9N R3E.
	KOZLOWSKI		Walter J.	Bank of Wisconsin Dells	Mortgage	July	29	8:30 A	M	720	N's St NW Sec. 13, T13N R5E.
	KNOOP	,	Lena	David F. Knoop, etux	_371307 L. Cont.	1970 Aug.	6	2:50	PM	357 595	Pt: SE4 Sec. 1, TllN, R5E, Town of Freedom.
	KNUTH	Florence (Boo		David H. Fry, etux	371343	1970	į		-   _	357	
	VNOTU	riorence (bod	Virginia G.		Land Cont. 371648_	1970	Ì	8:30 A	1	627 358	Pt: Nw4SW4 Sec. 10, T12N R4E.
. —	KLEMM .		Virgil E., Šr	Tommy C. Shelton, etux	W. Deed	Aug. 1970	27	1:15	PM	174   358	Land in Sec. 2, Tlln, R5E, Seer record SELSE 16-11-5. NE NE NE NW NE & NE NW 21-11-5.
an a sum magnin namana a <u>samanaman a sam</u> a nama a nama (a sama sama) sa samanan a	KLINGENMEYER, Estate		Wanda	Lawrence Klingenmeyer	ert.of_Term	Sept	1	9:45	AM _	233.	SE <sup>1</sup> 4SE <sup>1</sup> 4 22; SW <sup>1</sup> 4 SW <sup>1</sup> 4 23-11-5.E <sup>1</sup> 2 SE <sup>1</sup> 4SW <sup>1</sup> 4 28-11-5, etc.
	KOSIK,Etal	Elaine M. Joseph F.		Donald R. Stieve, etal	371800 W. Deed	1970 Sept.	4	11:10	AM	358_   295	Pt: NE <sup>1</sup> 4 St. Sec. 24, TllN, R7E, Town of Merrimac.
•		17 D	`T=-1 o F	Page d/h/a Sahama Pagia	_371948	1970	- (	}		257	
	KLEINERT	Emily B.		Roco d/b/a Sahara Pools	Mortgage	1970		8:30 AI		465 358	Land in Sauk County, Wisconsin - see record
	KNUTH, Estate	A	William	Marie Knuth	dgmt.Sum.Se 372050		22.	9:45. A	AM  .	456 _257_	Pt:NE NE Sec. 32, T12N R5E.
:	KLEBESADEL		Ruth E.	Bank of Spring Green	Mortgage	Sept.	23	8:30 AM	1_  -	536	Pt: N N N Sec. 18-8-4.
	KLEMM	Ethlyn M.	Richard F.	The Reedsburg Bank	372271 Mortgage_	1970 Oct.	6	1:35. L	PM	25 <b>7</b>	Sla NEla Sec. 26, Tll, R5E.
,	KLEMM	Ethlyn M.	- producers (190-10) are not the color to the color of th	State of Wisconsin, Depart ment of Veterans Affairs	372272	1970				_257_	The second secon
	1 1 1 1 1 1 1 1 1 1 1 1 1 1 1 1 1 1 1	E OILE Y II 110		Baraboo Federal Savings	Mortgage 372426	0ct. 1970		1:35 1	<u>M</u>	70lı 258	Stanta Sec. 26, Tll, R5E. to City of Baraboo
	KOPECKY	Dorothy E	t csv.	and Loan Association	Mortgage		19	3:15	PM	79	Pt:Lot889, Block 13, Moore and Drown's Addition/
	KLEBESADEL,_By_Truste		tcy Romar	Albert . Koch	372602 Q.C.Deed	Nov.	2	8:30 <i>A</i>	AM.	359 176	Pt: Els NW4 Sec. 9, T8N R3E township Spring Green.
	KOEPP	Barbara A.	Roger L.	Ivan F. Koepp, etux	_372670 Mortgage	1970		10:3041	-    -	258 265	Pt: NW4 SW4 Sec. 36, T12N R6E, City of Baraboo.
	KLIPP, Etal	Kathleen	-0		372676	1970	- 1			258	and a company of the
				Gordon F. Krueger, etux	Satn. 372678	1970		1:45 P	Ï	272 359	Volume 240 of Mortgages on Page 252. Pt: NW4 SW4 Sec. 36, Tl2N,
	KOHLMEYER	Harlich K.	Opal E.	Roger L. Koepp, etux	W. Deed.	Nov.	5	2:30 F	Me	226 258	R6E.
	KOWALKE	Harold		LaVerne C. Faris, etux	Satn.		.0	4:40 P	М	340	Volume 223 of Mortgages on page 624.
	KOWALSKI, Estate		Max	Anna Gawronski	372831	1970 Nov.	17	11:5QA	M	359 364	Land Cont. Vol. 327, page 221 w/Eugene Kobza, etux St SE4 SW4 Sec. 10 & Pt: NE4NW4 Sec. 15, T13N R5E.
	KOWALKE, Etal		Lenore Cotoll	city of "eedsburg	372897	1970		8:30	-   -	359	Pt: SW/SW/4; Pt: NW/4 SW/4 all Sec.10, Tl2N R4E.
· · · · · · · · · · · · · · · · · · ·					W.Deed 372951 Divorce	1970	- 1		M.   .	359 460	The second secon
The state of the s	KLEMP, Ptff.	Betty_J.(Hy	,	LaVerne G. Hyames, Dfdt. Administrator of	Judgment 373128	Nov. 2	: I.,	1:15 P	IAT	258	Lot 11, Block, City of Reedsburg,
	KLINGENMEYER	Emma M.	Robert C.		Mortgage 373199		10	2:00 ]	PM	611 258	Pt: NW SE Sec. 2-11-5 Village of North Freedom. 34,all TllN REE.
the second secon	KNUTH	Adelmer A.	, , , , , , , , , , , , , , , , , , , ,	Farmers & Merchants Bank	Mortgage	Dec	16	8:30 AI	М	673	Swa Swasec.27, Nanwa Sec.34, NEA Swa Sec.34, Sawa Sec./
	KOEHLER .	Janice	Melvin C	Bank of Wisconsin Dells	373249 Assign Pur. Int. L.C. n373394	1970 Dec.	22	8:30	ΔМ.	359 658	Volume 343 of Deedson page 461.
The second secon		, 0411200	Lucille	Associati Security Savings and Loan/	n373394_	1971 Jan		8:30 A	II.	_259	Lot 7 Ez of Lot 8. Block 3. W. H. Jacob's
	KIEIST			State of Wisconsin, (Depar	373459	1971	•	İ	ij.	360	Subdivision City of Baraboo, w/ exceptions.
	KOBERSTEIN		Mrs. Nellie Viola M.	ment of Natural Resources)	Option 373531	1971	ĺ	1:55 P	- 11	259	ots 1 & 2 Blk 3 Loch Mirror Sub.Div. Sec.31,T13N,RbE
	KLINGAMAN		Marvin M.	Mortgage: Associates, Inc	Mortgage 373718	Jan. 1971	14	8:30	Al/	167 259	Pt: NE Sec. 8, T8N, R3E. Pt: Lots19 and 20 Block 2, Remington, Jacobs,
	KLIPP	Eugene W.	N. Kathleen	Harold J. Gavin, etal	Mortgage	Feb.	ı	9:55 A	М	308	Thomas & Prentice's Resubdivision City of Baraboo.
	KLIPP	Eugene W.	N. Kathleen	Wallace G. Buchanan, etux	373750 Mortgage	1971 Feb.	2	8:30	AM.	259	SWA NEA Sec. 3 T12N R5E. NWA NEA Sec. 3, T12N R5E subject to easements
		3			373752	1971				360	
	KNUTH,		Louis	Marie Knuth	Affidavit 373753		2	9:50 AI	М.	292 360	Pt:NW4 NE4 Sec. 32, Tl2N R5E
	KNUTH, Estate	**************************************	William	Marie Knuth	373753Am.Jdgmt.Sum			LO: 00 A	M.	294	Pt: NW4 NE4 Sec. 32, T12N R5E.
	KNUTH, Incompetent, B	y Gen.Gdn.	Marie	Boyd Potter Jr.	373857 Gdn's Deed	1971 Feb. 1	u	10:25	AM	373	Pt: NW4 NE4 Sec. 32, Tl2N R5E.
	KLEIST	Karla		United States of America	374278	1971		1.05		260	
·		Donald R.		Administrator of Veterans			ادے	1:05 F		361	Lot 2 Blk 15, Orig Plat Village of Sauk City Pt: Et SE Sec. 19, Tl3N, R6E, lying North of
	KLISH	Iris J.	Sylvester	Summergreen, Inc.	W. Deed 374518	1971	ŀ	:15 P	11	· 361	Hwy. w/ exceptions.
	KOZIAL, Etal	Edward	Virginia	Jon W. Schulze, etux	W. Deed	Apr.	12	1:25 P	M	147	Pt: NE4 NE4 Sec. 35, Tl2N, R6E.
	LINGE NMEYER	_ Joe	Mildred	James Cummings	374531_ W. Deed	1971 Apr. 1	.2	4:05 1	РЙ	361 151	NE SW Sec. 29, TllN, R5E.
•	KOWALKE	Joyce Alvin W.		Wisconsin Finance Corporat	37),539	1971			li	361 159	Volume 251 of Deeds on page 396.
			D **		374610	1971			H	260	SWANN Sec. 28, Tl2N, RLE.NNAW Sec. 28; Pt: SWA
	KNUTH	Howard J. Doris	Ramona K.	The Reedsburg Bank	Mortgage 374650_	Apr. ]		8:30 A		259 260	SW4 Sec. 21 all Tl2N, R4E, etc.
	KLEMM	Harold	• .	Frank Wright, etux	Satn. _374747		20	10:05		292	Volume 256 of Mortgages on page 441 SW4 SE4 Sec. 2, TllN, R7E. W2 NE4 Sec. 11, TllN, R7E.
N. M	KOBERSTEIN	Elsa	Lou <b>is</b>	Durlin T. Koberstein, etux	W. Deed	Apr. 2	26	1:20 P		299	SE NEW Sec. 2, 111N, R/E. W2 NEW Sec. 11, 111N, R/E. SE NEW Sec. 11, 111N, R/E. Lot 114 Staghorn Add of Branigar's Dutch Hollow
	KOEHN	Katherine E.	William R.	Branigar Lake Properties of Wisconsin, Inc.	374776 Mortgage	1971 Apr.	27	9:05 AI	м   -	260 374	Lake Bub.
	Anterior de la compansa de la compansa de la compansa de la compansa de la compansa de la compansa de la compa		A SECTION OF THE PROPERTY.		374837	1971		8:30 A		361 373	Lots 15, 16, 17, and 18, Block 1, Sec. 17, T8
	KNIGHT, Estate	Carl M.		Mrs. Carrie Knight	374834	1971				361	R3, Kitchen's Addition to Lone Rock.
	KOPPEN	Arthur	Vera_L	Arthur Koppen , etux Reedsbur	W. Deed	Apr. 1971	30	8:30 A	M.   ]	370 260	Land in the City of Reedsburg, See record:
	KOPPEN	Arthur	Vera L.	Reedsbur Farmers & Merchants Bank,	Mortgage_	17 1	. 3.	.8:30 A	M	_432	Land South of SE cor Blk 28 City of Reedsburg, see/
			Ì	N		I., I			_	,	

DO LOCATE NAME BY REFERENCE TO KEYTABLE IN FRONT OF THIS SECTION.

_	FAULTLESS-RECORD-INDEX										H. G. MILLER CO. MILWAUKER - Y-88757
		RANTOR			1. NO. OF INSTRUMENT	DATE	OF R	ECEPTIO		1. BOOK	DESCRIPTION OF LANDS
	SURNAME	GIVEN NAMES A TO K	GIVEN NAMES L TO Z	GRANTEE	2. KIND OF INSTRUMENT	MONTH	DAY	HOUR	PART OF DAY	2. PAGE	DESCRIPTION OF LANDS
_		A 10 K				<u> </u>			-		T
	WODED CHEET			State of Wisconsin (Depart ment of Natural Resources)		1971 May		10:59	ار ا		Lots 1 & 2 Blk 3, Loch Mirror Sub. Sec. 31, Tl3N
	KOBERSTEIN		Nellie	ment of Natural Resources)				•	1 1	361	
	KLICKER	Daniel F.	Thelma	Chester E. Busse, etux	374960 Option	1971 May	6	4:30	PM		Pt; NE <sup>1</sup> <sub>4</sub> Sec. 33, Tl3N, R6E.
		· .			375013	1971					Pt: NE SW4 Sec. 36-12-6; Pt: NE SW4 Sec. 36-T12N-R6E;
-	KLUGE	Clara R.		r. The Baraboo National Ba				2:45	PM	11 1	Pt: NE SE Sec. 36T12N-R6EPt: NE SW Sec. 36-T12N, R6E.
	KNIGHT		Margaret A. Laurel B.	Baraboo <sup>F</sup> ederal <sup>S</sup> avings an Loan Association	Mortgage.	1971 May	116	. 3:35	PM	260 613	Pt:SwaNE4Sec. 2, Tiin R6E
	1 · · · · · · · · · · · · · · · · · · ·	Helen, Cliffe Frank P. Eli			375106	1971 May			] ]	361	Pt: SwinE Sec. 7, TllN R6E
	KLEMM	Frank P., Eli:	zabeth A.	Frank Klemm, Jr, etux	W.Deed	May	17	<u>4:30</u>	PM	579	Pt: SWANEZ Sec. 7, TIIN RGE
	KOLBERG, Etal	_	Margaret A.	Francis A. Hohl	375160	Marz	10	150	PM		States SEtates Setates SEtates SEtates Sec. 12; Lot 5 described as Frac. Eta NEta; Wta NEta; NEta NWa, etc. 13-12-7.
'			anor, Raydean,	[ ]	375267	1971	12	4.50		362	Lescribed as ride be hera, my hera,
				nne Daniel C. Mielke etal		May	25	4:05	PM	6	Pt: NW SE Sec. 15, TION, R5E.
	Manimii 19+-3	Diama I		Bank is Santan Onesa	375268	1971	مر	1 05		261	Pt: NW SE Sec. 15, T10N, R5E.
,	KNUTH, Etal	Diana J.		Bank of Spring Green	Mortgage375305	May 1971	25	4:05	PF	. 3 .261.	ro: wwa sha sec. 15, 110N, nsh.
l	KORISHOP	Donna J.	Thomas M.	The Reedsburg Bank	March	May_		3:00	PM	31_	Land in Blk 6 Titus' Add. City of Reedsburg-see record.
	4	Gloria	Richard A. Sa	Branigar Lake Properties dra of Wisconsin, Inc.	375350_	1971 June	٦	8: 30	AM		Lot 42 Dutch Hollow Addition of Branigar's Dutch
	KLOPOTEK - 1911	Harry R	Margaret L.	Coint De	Mortgage nl 375433_	1971	1	0:30	ALM	261	Hollow Lake Subdivision.
	KOBERSTEIN	Durlin T.	Rose Marie E	The Federal Land Bank of.	Mortgage		3	10:00	AM	11	SW4 SE4 Sec.2; Wa NE4 Sec.11; all Tiln R7E.
		Katherine	M.		375588	1971				261	
	KLEIN	Harold L.		The Reedsburg Bank	Mortgage		11	.8:30	AM	255	Pt: NE SW Sec. 10, T12N, RiE.
	KOSIK	Elaine M. Joseph F.	. ,	Racine Junction Savings and Loan Association	375629 Mortgage	1971 June	15	11:20	MA C	283	Pt: Government Lot 6, Sec. 10, TION, R7E, Town
		Land Company of the			375648	1971	-		"	362	
		Alta	Ray	Roger Hudzinski, etux	W.Deed	June	16	8:30	AM	300	Pt: NW4 SW4 Sec.20, T13N R6E Pt: NW4 Sw4 Sec.20, T13N R6E.
	By Exec			Tanana Barana Barana	375766	1971	_		<u> </u>	362	The state of the s
	KOEPP, Estate/	Kate		Lawrence Przybylski, etux	Exec.Deed 375881	June 1971	23	11.50	AM	<u>402</u> 362	W & Outlot 32 Assessor's Plat Village of Merrimac W/except
	KOROCH	Dorothy		Alpine Valley Ski Area, In		41	29	3:55	PM		Pt: NE4 SW 4 Sec. 36-11-7.
		, , , <del>, - , , , , , , , , , , , , , </del>		·	375897	1971				362 .	
, 	KNOOP		Lena	Donald W. Frisch, etux		June 1971	30	- 1:35	PM	510 261	Pt: N2 SW Dec. 6, Till R6E
	KOMISAROW		Marva Marvin	Jay D. Elmer, etux	Part. Rel.	July	1	9:30	AM		Vol. 257 of Mortgages on page 109. Lot 4 & 5, Blk. 1 First Add. Victory Heights, City of Baraboo, w/exceptions, etc.
	lioittouron " "'''		1 1 1 1 1 1 1 1 1 1 1 1 1 1 1 1 1 1 1 1		375901	1971		. , , , , ,		362	12100 Man 120001 Mozgroby Oldy Ol Dalaboo, Wy Gadop Diologo 000
: .	KOBERSTEIN .	Elsa	Louis	Ivan L. Koberstein	W. Deed	July		8:30	AM	515	Land in Sec. 11, TllN, R7E See Record.
:	TP OTT OFF UT V	V +W. H MY UV	}	VMVKAR KVDV ARM	3 <b>XKXXX</b> XXXX	X <b>XXXX</b> X	V 23 7	v & ~ 30	A No	XXXX	XTII+SV\XXXXXXCC+XII;XXIXIN;XRXBX&XBX+XXVXXXXXXXXXXXXXXXXXXXXXXXXXXXXX
; ;	XGR FN ±X*	Xxxxxxxx		XMXXXXXXXXXX	376045	1971	PAZA	<b>本版李及</b> 位	44-17/17	362	ALLNIAR SMAX
;	KLICKER .	Daniel F.	Thelma	Chester E. Busse, etux.	Land Cont.	July	7	3:25	PM		Pt: NE Sec. 33. T13N R6E Town of Delton
	·	. ,			376131	1971				. 362	
	KNOOP			Lewis Green, etux	Q.C.Deed 376222	July:	13	9:20	AM	712 262	Pt: N Sw Sec. 6, TllN R6E
	KNIGHT .		Margaret A. Laurel B.	Terrance L. Knight	Mortgage		16	8;30	AM		Pt: SW NE Sec. 2, TllN, R6E.
	·	Donna			_376298	1971-				.363	
1	Krock	Conrad		James L. Clement, etux	W.Deed	July		11:45	AM	118	Pt: N NE NE NW Sec. 2, TION R7E.
	KOPECKY		Sharon Rodney	The Baraboo National Bank	376302 Mortgage	1971 July	70	77.1.	FVM	262	Lot 6 Blk 5 City of Baraboo formerly Adams.
	, INOLITORI	(	haron	State of Wisconsin, Depart-	376303	1971	1.5		DAPI	262	LOUGH BIR 5 GIGY OF DATABOO TOTMETTY Adams.
3	KOPECKY		1 , '	ment of Veterans Affairs	Mortgage	July.	19	_11:4	5A M	. 76 .	Lot 6 Blk 5 City of Baraboo formerly Adams.
es.	VI TWODINGS	, ,			376346	1971				<u> </u> 262	Di ordani adami cul. o. or maray pro
1	KLINGENMEYER	Duane L.	Mary F.	The Reedsburg Bank	Mortgage 376347	July 1971	20	2:40	PM	113 262	Pt. SWANE, NAWASE, Sec. 21, TllN, R5E
	KLINGENMEYER	Duane L.	Mary F.	The Reedsburg Bank	R.E.Sec.Agt		20	2:40	PM	115	NE NE Sec. 32, TllN, R5E, Town of Freedom
	7700 4 0 774		n	Branigar Lake Properties	376485	1971				262	
	KORACIN	Brenda R.	Richard V.	of Wisconsin, Inc.	Mortgage 376544	July	27	1:50	PM	201	Lot 146 Black forest Add Branigar's Dutch Hollow Lake Sub.
	KLUGE, Etal	<u> </u>	Leonard E.	Sr. Raymond Farrey, etal	Lease	1971 July	30	12:5	PI	y 311	Private Service Station Lease - See Record.
	,	Janet		General Telephone Company	376625	1971	1			363	
	KLIPP	Donald	ļ	of Wisconsin	Easement	Aug		8:30	AM		Pt: SEA SEA SEA Sec. 4, The River Town of Westfield
	KOEPP	Barbara A.	Roger L.	The Baraboo National Bank	376701	1971	1 .		AR	262	City of Baraboo, formerly Adams.
: ;,	12 V 12 4 4 4 4 4 4 4 4 4 4 4 4 4 4 4 4 4 4	Judith K.	Troger ne	Baraboo Federal Savings	Mortgage . 376791	Aug.	ا کا	9:55	AM	391··· 262	Lot 8 except N-40 ft of E 34 ft said Lot Blk 33/
12	l man a a a a a a a a a a a a a a a a a a	David H.	<u></u>	and Loan Association	Mortgage	Aug.	12	2:50	PM	472	Lot 1 Blk 2 Friede's Add City of Reedsburg. Lots 3 & 4 Blk 8 Vil of Rock Springs formerly Ableman,
12" 1-12"		Jacquelin			376825	1971			1	262	
ş- #-	KLINGENMEYER .	Darrell		The Baraboo National Bank		Aug.	¥3	. 3:25	PM		etc. being Pt: SE NE Sec. 32, Tl2N R5E, etc. Order for change of Name to Christine Anne
	KLOSSNER .	Christine Ann	le	Christine Anne Synsteby	376867 Order Ch.Na	1971 Me Aug	16	3:10	PM	363 522	Synsteby - see record.
					376889	1977		`		363	
	KLEEBER	Hilbert S.	Valera	Walter E. Rose, etux	. 376889 . W.Deed(::	Aug.	18	1:30	PM		Pt: Lot 6 Blk 9 Orig Plat Vil now City Reedsburg.
i	KOGTK B+-3	Joseph F		Wisconsin Power and	376987	1971	21.	8 <b>:</b> 30	A M	363 602	Pt: Na SEASWA 23-11-7 Pt: NEA SWA 23-11-7 In Merrimac.
	KOSIK, Etal	Joseph F. Donna J.		Light Company United States of America	Easement 377124	Aug. 1971	- 4	050 ا	WIA	262	
1.	KLEMM .	Donna J. Frank P.,	Jr.	Farmers Home Administratio	n Mortgage	Aug.	31	2:25	PM	745	Pt:SW-4 NE-4 Sec. 7, Tll N M6E
	VT 4000 71 1 7 7	· Pa	1	·	377197	1971				∥ 36L I	
į,	KLAGOS, Estate By Tr	ustee, Ed Jean P.		Eugene Knuth, etux Baraboo Federal Savings	Tr.Deed	Sept.	3.	2:30	PM	52 263	SE NW Sec. 25, T12N Rue w/except.
		Donald M.		and Loan Association	377283 Mortgage	Sept	_8_	և:35	PM	120	Lot 12 Blk 11 Clark's Second Add to Reedsburg.
		Helen B.		ì	377 323	1971				263	
	KNUTH .	Eugene H.		William A. Horkan, Jr.	Mortgage	Sept	13	8:30	MA	137	Pt: NE SIN .
	KOSCH, Estate		William	Alvina Kosch	377366 Ord.Sum.Set	Jy/l Sent	٦١.	70.2	5 41	364   194	Property described in deed in Vol. 343 on page 676.
group. Start	10 to 10 to			North Freedom Br.	377574	1971	4		1 🖺	263	
	KLINGENMEYER	Duane L.	Mary F.	The Reedsburg Bank		Sept.	23	8 <b>:</b> 30-	AM		Pt: SW4 NE4 Sec.21; N2 NW4 SE4 Sec.21, all Tiln 355.
	KLOPPMAN	Elnora Bennet	 ##.	Benno L. Hamburg, etux	377632 W. Deed	1971 Sept.	27	3 • 30	) <sub>DM</sub>		Pt: W-NE 8-13-4. Pt: S-SW-SE 5-13-4.
37.		THE PRINCE	1	Donne Hamburg Cour	45616	1971	[ -1	ار ر		FILED	(A. (. l.) Tn. of Sumpt.
	KOSSACK	Pertha		Rank of Prairie du Sac	Fin.Stmt.	Sept	29_	8:30	AM	1	Personal prop. known as Apt 1 Bldg.G.Bluffview Courts
	KOSIK, Etal	Elaine Joseph F		General	377733	1971 Oct	,	8.20	Ам	364 513	Pt: St NW4 SW4 Sec. 23, Tlln, R7E, Town of Merrimac.
	MOUTE ENGL	Joseph F.	10 and 10 1 1000 gr = 1 00 0000	Telephone Company of Wiscon	sin Easemen	t	XXX	بردی ا	AFI	X* <b>X6X</b> *	
<b>#</b> . ™ 1		37 26 3777777 378 277 27	Tu VMunt - Hav ur-	V Ctoto videntus fulla canagirar	VV. Montgage	W Oct	15 v.	8 30	LAM	1 Y 1 1 2 9 2 Y	XMINDA-FRXXXXXXXXXXXXXXXXXXXXXXXXXXXXXXXXXXXX
	KORTNYXEXXXXX	YAYX YAYX XXXX	<b>"人本人物及亚人母的的人本人</b> "	(公文·英文·英文·英文·英文·英文·英文·英文·英文·英文·英文·英文·英文·英文	**********	$M \times M \times M \times M$	<b>ው</b> ሥ የንና	$\lambda \pi \pi \pi \wedge$	XXX	7, 2LA 21, N.Z. A. A.	የ <u>እላዲላቸው እና እላዲላ</u> ች እና እና እና እና እና እና እና እና እና እና እና እና እና

DOCATE NAME BY REFERENCE TO KEYTABLE IN FRONT OF THIS SECTION.

	G	RANTOR		CDANTEE	1. NO. OF INSTRUMENT	DATE	OF R	ECEPTION	1. BOOK	DESCRIPTION OF LANDS
_	SURNAME	GIVEN NAMES A TO K	GIVEN NAMES L TO Z	GRANTEE	2. KIND OF INSTRUMENT	MONTH	DAY	HOUR PAR	2. PAGE	DESCRIPTION OF LANDS
					377949	1971			263	
• <u>.</u>	KOZLOWSKI	Donald E. Elaine M.	Mary Patricia	Bank of Wisconsin Dells	Mortgage 378016	0ct.	14	8:30AM	627	Pt: 3E4NE4 Sec. 19, T13N R6E
	KOSIK, Etal	Joseph F.		Walter C. Nadolny, etux	W.Deed	Oct.	18	9:30AM		Pt:N1 Sw1 Sec. 3, TION R7E Town of Merrimac.
	KLOCK	Donna Conrad		The Baraboo National Eank	378258 Mortgage	197	1 29	11:15	∥264 M79	Pt: No NE NW4; Pt: NW4 NW4 lying east of Baraboo Road all Sec. 2, TlON, R7E.
		constanc <del>e</del>	· · · ·		378278	1971	i	ĺ	264	Lot 3 and S Lot 2, Block 2, Village of Spring
	KOLLER	Duane A. Elaine M.		Bank of Spring Green etal	Mortgage   378356	"ov. 1971	+	.8:30 A	96 365	Green.   N <sup>1</sup> 2 NE% SE <sup>1</sup> 4; N <sup>1</sup> 2 NW4 SE <sup>1</sup> 4; Pt:S <sup>1</sup> 2 NW SE <sup>1</sup> 4 Sec.23, Tlln R7E
	KOSIK, Etal	Joseph F.		Alpine Valley Ski Area Inc	W.Deed	Nov.	3	8:45 AM		S's NE4 Sec.23, T11 R7E; SW4 NW4 & NW4 SW4 24-11-7.
		Elaine M. Joseph F.		Alpine Valley Ski Area,Inc		1971 Nov.	3	8:45 AM	365	NE Wa; Sec. 24; etc. Town of Merrimac
11 1 1 1 1 1 1 1 1 1 1 1 1 1 1 1 1 1 1		Elaine M. Joseph F.		Alpine Valley Ski Area, Inc	. 378358 <u>-</u> W•Deed	1971 Nov.		8:45 AM	365	Wa NELNEL Sec. 23, Tiin 17E.
		Elaine M.	• <u>-</u>	Alpine Valley Ski Area, Inc		1971	l i	l	365	
	KOSIK, Etal	Joseph F.		etal	W.Deed378504_	Nov.				NW NEW Sec. 23, TIIN RTE.
	KOSIN, Estate	Ernest		Minnie Kosin	Ord.Sum.Set	Nov.	9	10:45	14 483 ii 365	TIIN, R5E; SE SW4 Sec. 2 TIIN, R5E; Pt: NE SW4 Sec. 2, TIIN, R5E; SE SW4 Sec. 2 TIIN, R5E, w/except.  Lot 4, Block 9, of that part of the ty of Baraboo
	KOE PP	Elmer H.		Dale V. Leatherberry, etus			15	1:40 PM		formerly known as Adams.
	KOCZOROWSKI		War and a M	Branigar Lake Properties	378920	1971	7	8:30 AM	26	Lot 80 Staghorn Add Branigar's Dutch Hollow Lake Sub.
				of Wisconsin, inc.	Mortgage37.9136	Dec. 1971			_265_	The second control of the second control of
- Approximate a construction of the first of the control of the co		Judith A. Elaine M.	Leonard A.	State_Bank_of_Cazenovia SaukCity	Mortgage 379256	Dec.	20.	8:30 A	:∥20 . ∥ 265	S SW Sec. 35, T13N R2E.
	KOSIK	Joseph F.		Farmers & Citizens Bank	Mortgage	Dec.		9:10 AM	112	SW4 NW4 Sec.22, TllN R7E except E 10 acres
	KLIPP	Eugene W.	N. Kathleen	Farmers & Merchants Bank	379407 Mortgage	1972 Jan.		10:05	∥_265 M 230	SWANEA NWANEA all Sec. 3, Tl2N, R5E.
		~			_379563	1972		8:30 AM	366	
	KORBEL, Etal	Jeanne M.	_	Linda J. Ingram	Q.C. Deed 379795	1972			367	Lot 24 Robin Addition to Lake Redstone Sub., etc.
	KLICKER	Daniel F.	Thelma	Chester E. Busse, etux	W. Deed	Feb. 1972	9	2:45 PI	ii	Pt: SW4NE4 Sec. 33, T13N, R6E, Town of Delton.
	KOZAK		Walter D.	Charles C. Loper, etux	37.9846 W.Deed	Feb.	11	1:15 PI		Who SEla; SEla SEla & Pt: NEla SEla Sec.3, Tl2 R3E.
	KOWAL H	elen, John George	:	Michael Papushkewych, etu	379865	1972 Feb.		8:30 AM	367_	Pt: SE <sup>1</sup> SW <sup>1</sup> Sec. 9. TI3N. R6E.
	The second secon		Marilynn L.		379944	1972			367	Pt: SE SW Sec. 9, T13N, R6E. Lots 1 & 12, Block 60, Village of Delton also pt.
	KNEISLER	Helen	Waldemar S.	Peter D. Smith, etux	W. Deed 380102	Feb. 2	<u> </u>	10:20 A	367	vacated alley lying between Lots 1 &12 & adjacent.
	KNUTH	Eugene Constance	•	Merton W. Schultz	W. Deed 380318	Mar. 1972	7	1:30 P	266	Pt.: SE's NW Sec.25, Tl2N, RIE.
	KOLLER by Executor	Duane A.		Bank of Spring Green		Mar	23	8:30 A1		Lot 3 & S Lot 2 Blk 2 Village of Spring Green .
	KIEMM, Estate /	Ernest C.		Virgil Klemm, etux	Mortgage 380379 eed by Per Rep			11:00 A	11	Pt: NWANW Sec. 1, TilN, R6E.
	VT 73.01		Virginia	The Baraboo National <sup>B</sup> ank	380380 Mortgage	1972		11:00 A1	266	Pt: NWANWA Sec. 1, TllN, R6E
1 4	KLEMM	100 10 06	و تن وغند و بند		380397	1972			266	Sub. Mtg. of Duane A. Koller etux-Vol.228 of Mtg.
and a company of the second of	KOLLER	î têr ⊶	Mildred	Bank of Spring Green	Sub Agmt. 380460 W. Deed	Mar. 1972	29	8:30 A	279	page 123 to Mtg in Volume 266 of Mtgs on page 195
	KOWALKE	Harold P.		Harold P. Kowalke, etux	W. Deed	Apr.		4:20 Pi		Pt: NaNE Sec. 18, Tiln, K5E.
	KNOOP		Lena	Donald W. Frisch, etux	380490_ W. Deed	1972 Apr.	6	11:30 A	367 M 713	Pt: Nas 1/4 Sec. 6, Tiln, R6E;
	KLINE	, , , , , , , , , , , , , , , , , , , ,	Marilyn William J.	Baraboo Federal Savings and Loan Association	380678 Mortgage	1972	17	2:55 PM	266 470	Pt: NE NE Sec. 1, T13N, R3E.
		177 - 17	. WIIIIdii 0.		380699	1972			368	
	KLOTZ	Ella K.		Wilbert H. Rung, etux	W.Deed 380746	Apr. 1972	19	8:30 AM	133 368	SEA NWA Sec. 11 & Wa NWA Sec. 14, all TION R5E.
,	KOPPKE, etal	Hans H.	Mildred _	Forrest M.Zantow, etux	W.Deed 380812	Apr.		2:40 PM	11	SE' NE' Sec. 27, TllN R6E etc.
Photo	KNIGHT		Terrance L.	Laurel B. Knight, etal	Satn.	1972 Apr.	26	8:30 AM		Volume 262 of Mortgages on Page 22.
	KON, Etal	Chester P	Valerie	The Bank of Wisconsin Del	380870 ls Mortgage		28	8:30 AM		Pt: NE SE Sec. 9, T13N, R6E.
		Judith		General Telephone Company of Wisconsin, etal	380934	1972	İ	8:30 AM	368	E 5 ft Lot 1 Blk 2 Friede's Add City of Reedsburg.
	KOEHIE R	David H.			Easement 380969	May 1972		ינאן טכיט אויי	368	Pt: NW4 Sec. 19, T9N R6E. Pt: Wa Fractional NW4
	KLEINERT		William H.	Charles R.Kraemer Reedsburg	Land Cont.	May 1972	3	8:30 AM	II -	Sec. 19, T9N R6E.  ReSub City of Baraboo
	KLIPP	Eugene W.	N. Kathleen	Farmers & Merchants Bank,	Mortgage	May	3	12:10 P	4 691	Pt:Lots 19 & 20 Blk 2 Remington, Jacobs, Thomas& Prentic
	KNIGHT		Terrance L.	Laurel B. Knight, etal	380999_ Satn.	1972 May	4	8:30 AM	266 710	Volume 262 of Mortgages on page 22.
,		Geraldine M.			203.025	7.020			065	
·	KLINGENMEYER,	Dennis C. Elatha C.		Farmers & Merchants Bank	Mortgage 381226	мау 1972		8:30 A	368	Pt: SE NW Sec. 33, Tl2N, R5E, Village of Rock Spring
· · · · · · · · · · · · · · · · · · ·	KOWALKE	Harold P. Gisela		Walter W.Kroeger, etux Branigar Lake	Land Cont. 381397	May    1972	12	2:35 PM	512 267	SWA NEA Sec. 18; Pt: No NEA Sec. 18 All Till R5E Lot 191 in Black Forest Addition to Branigar's
	KORTHALS	Heinz D.	· · ·	Properties of Wisconsin, In	c. Mortgage	May	22	10:45	M 314	Dutch Hollow Lake Sub.
	KLOTZ		Ruth Myron G.	Richard E. Zelinski, etux	38148 <b>]</b> W. Deed	1972 May	25	10:00 A	368 657	Lot 9, Klotz Add. Village of Prairie du Sac.
- v v v v v v v v v v v v v v v v v v v	KLEINERT	James	,	Lawrence H. Tschirki, etu	381590	1972		1:05 PI	369	Lots 7 & 8 Block 22, Turner & Grubb's Add. Vil.
		Jerry		·	381673	1972			369	Sauk City, Pt: NEANWA Sec. 12-9-6. Pt: Lots 3, 4, 5, & 6, Block 1, Thomas' Second
	KNOOP		Lena	Robert A. Kirchoff, etux	W. D <sub>eed</sub> 381741	June 1972	2	11:15 A	1 60 267	Addition City of Baraboo. SELSW Sec. 22, Tiln, R6E, lying West of West
	KLINGENMEYER	Dale G.	Verla E.	The Reedsburg Bank	Mortgage	June	6	8:30 AM	562	boundary of U.S. No. 12
	KLUGE		Lawrence Leonard E.	The Baraboo National Bank	11 - 1	1972 June	9	8:30 A	- 267 620	N 111 ft Lots 1.2.3 & 4 Blk 3 W.H.Jacob's Sub./
	KLUGE .		Lawrence		381882	1972			369	Sub. City of Baraboo
· • • • • • • • • • • • • • • • • • • •		The North Control of the State of the Control of the State of the Stat	Lawrence	Robert D. Arnold, etux	W.Deed 381935	June 1972		9:45 AM	369	N 111 ft Lot 2 & E N 111 ft Lot 3 Blk 3 W.H.Jacob's Sub. City of Baraboo
	KLUGE		Leonard E.	E. A. Cassity	W.Deed 381950	June 1972		9:30 AM	369	N 111 ft Lot 4 & W N 111 ft Lot 3 Blk 3 W-H-Jacob's
	KOEPP	Barbara A.	Roger L.	Harold C.Braithwaite, etal		June		11:20 A	234P	Lot 8 Blk 33, City of Baraboo, formerly Adams S3/4 of E SE Sec. 12, w/exceptions; NE NE 4
	KOZELKA	Faye A. John E.	,	The Baraboo National Ban		1972 June	26	1:30 P	213	Sec. 13, TllN, R5E.
	,									

DO LOCATE NAME BY REFERENCE TO KEYTABLE IN FRONT OF THIS SECTION

21-Н GRANTOR DATE OF RECEPTION NO. OF INSTRUMENT GRANTEE DESCRIPTION OF LANDS KIND OF INSTRUMEN GIVEN NAMES A TO K GIVEN NAMES L TO Z HOUR 2. PAGE SURNAME Faye A. 382228 S3/4 E2SE2Sec12 w/exceptions; NE2NE2 Sec. 13 KOZELKA 216 John E. Charles Marshall Mortgage 26 1:30 PM TIIN, RSE. June 1972 268 -382248-Mortgage 382252 Lots 12 & 13 Blk 2 Junges Rodneydale Sub. Vil. Saukdity, w/except. William H. Bank of Prairie du Sac. 27 11:00AM KLEINERT June 231 Jacquelyn R. 268 1972 KLINGBAIL George F. Bank of Prairie du Sac Mortgage June 27 2;20 PM 233 Pt: SW SE4 & NW SE4 Sec.33, TION R6 Branigar Lake Properties 382423\_ \_\_268 1972 of Wisconsin, Inc. Mortgage 5 11:30 AM 376 KNAPIK. Lot 369 Sioux Trails Add Branigar's Dutch Hollow Lake Sub. Gregory R. July Lots 38,39,40,67,68, plat of Yellow Thunder Valley, SWANE's, SE'ANE's, Sec. 33, T13N, R6E, Town of Delton. 382551 1972 KLICKER Daniel F. Thelma Chester E. Busse, etux W. Deed 1:20 PM 627 July 268 382565 1972 KONOLD Marilyn K. Land in the City of Reedsburg, see record. H. Pearce Anchor Savings & Loan Assn. 12 11:45 AM 481 Mtg. July 382707 Lots 64 & 65 in Yellow Thunder Valley Subdivision. 370 1972 W. Deed 382899 268 KLICKER Daniel F. Thelma Chester E. Busse, etux 18 11:10 AM Town of Delton. SWANWA Sec. 28; Pt: SWASWA July 1972 The Reedsburg Bank Mortgage Sec. 21, all Tl2N, RhE. SE W Pt: NE W Sec. 28, Tl2N, RhE, etc. KNUTH Howard J. Ramona K. 27 8:30 AM July 732 382922 1972 370 135 \_370 \_189 KORB Pt: NE SW Sec. 18, TION R5E, etc. Lot 1, Lake Redstone Sub. (original) & also Pt:\_ W.Deed Florence Dale L. White, etux July 28 9:40 AM! 383013 Cert. Term 1972 Aug. 1 KOPECKY, Estate Rudolph H. Anne V. Kopecky 4:00 SEASWA Sec. 21, TI3N, R3E, 383089 1972 269 166 10:50 AM KLEMM Clara L. Robert L. Robert E. Thorsgard, etux Satn. Aug. 7 Volume 255 of Mortgages on page 164. 383263 1972 370 NW4 Lot 6; W2 Lot 7; W2 Frac. Lot 8 all Block 2 Dwinnell's Add. to City of Reedsburg. W. Deed 14 11:50 AM . 362 370 KOHLMEYER Clara S. Philip H. Frambs Aug. 383314 1972 Aug. 16 8:15 AM Land in Sec.6. T9N R7E Village of Sauk City-see record Village of Sauk City W.Deed 412 KIRCHSTEIN ames Sara 383455 Deed by Rep. 38**3530** 1972 370 518 **269** Pt: NEINWA, & SEINWA Sec. 24. TILN. RSE. KLEMM, Est. by Per.Rep. Gerd Muchllehner, etux Ernest 21 9:45 AM Aug. 1972 Baraboo Federal Savings Joanne David L. KLUTE and Loan Association 23 11:20 AM 512 Lot 6, Blk. 19, Vil West Baraboo, Form. Lyons. Mortgage Aug Pt: NE SW4 Sec. 36-12-6 and Pt: NE SW4 Sec. 36, T12N, 383545 1972 KLUGE Clara R. Leonard E., Sr. The Baraboo National Bank Mortgage Aug. 24 10:00 AM 554 ROE; and Pt: NE SWA Sec. 36, Tl2N, RoE, City Baraboo, etc. 269 .383641 1972 Land in the Original Plat, Village of Prairie du Sac/ Aug. 29 .8:55 AM KLEPPER Harlan Bank of Prairie du Sac Mortgage 630 State of Wisconsin, Depart-.383642\_ 1972 .269 Land in the Original Plat, Village of Prairie du KLEPPER Harlan ment of Veterans Affairs Aug. 29 8:55 AM Sac, See Record. Mortgage 632 Lawrence .383791 270 Pt: SEM NEW Sec.36, Tl2N R6E City of Baraboo, etc. 1972 5 **KLUGE** Leonard E. The Baraboo National Bank 10:40 AM 111 ft Lot 1 Blk 3 W.H. Jacob's Sub. City of Baraboo Mortgage Sept 17 383884\_ 1972 Lot 5, Lot 6, Lot 7 & Lot 8 all Blk 61 Vil of Lake Delton Bank of Wisconsin Dells Darrell D LaVerne A. Mortgage Sept. 8:30 83 KLICKO 383998 Judy K. 371 1972 W.Deed 1:15 PM Pt: SE NEW Sec. 11, T12N R6E Town of Fairfield One 20x39 Hervestore silo, etc. on NW SE Sec. 29, KLEE Donald L. Michael L. Newman, etux. Commodity Credit Corporation Sept. 13 126. \_\_52688 1972 FILED KNUTH Joyce E. Vernon H. T13N, R5E, Dellona Township, Security Interest, etc. 11:40 AM Sauk County ASCS Office Fin. St. Sept. 111 Elatha C. 384140 1972 KOWA LKE Harold P. David H. Kowalke, etux Pt: NE NE & NW NE Sec. 18, TllN R5E Town of Freedom Land Cont. Sept 19 10:50AM 199 371 270 Sanwane & Swane Sec. 11, Tlan, RSE and Wase 4 384228\_ 1972 Land Cont. 21 11:30 AM KÖVA LKE Duane A. Kowalke, etux Sec. 11, T12N, R5E, with exceptions. Dorothy Sept. 384258\_ 1972 270 Sept. 25 8:30 AM KOSCH Alvina Ralph R. Kosch, etux 396 Volume 246 of Mortgages on page 69 Satn. Real Estate Sec. Agmet Land in Titus' Add. City of Reedsburg. NWaNW Pt: SWa 1972 W Sec. 4, Tl2N, RLE, etc, Twn. Reedsburg, etc. See Record. KOBISHOP Donna J. Thomas M. The Reedsburg Bank Sept. 28 9:40 AM 496 1972 270 2 9:55 AM 553 Pt: NEWSE Sec. 33, Tl3N, R5E KOEPP, Etal Diana R. The Baraboo National Bank Mortgage Oct. Viola M. 384801 1972 \_371 KLINGAMAN Marvin M. Fred G. Peck, etux Oct. 1972 Pt: NE NE Sec.8, T8N R3E W.Deed 16 3:15 PM 624 384903 371 Oct. 18 W. Deed 4:00 PM 709 Pt: New NEW Swig Sec. 23, TllN, R7E. KOSIK, Etal Joseph F. Alpine Valley Resort, Inc. Branigar Lake Properties 384973-1972 271 KOLODZIEJCZYK, Etal Aimee E. of Wisconsin. inc. Oct. <u>Mortgage</u> 20 231 Lot 777 Green Knoll Add Branigar's Dutch Hollow Lake Sub 385144 ... 1972 KNIGHT, Etal 11:20 AM Oct. 30 377 Pt: NMANN Sec. 10, T12N, RLE. Robert G. Farmers & Merchants Bank Mortgage | 1972 Nov. 3 489 Frank J. Kaminski 1:00 PM Satn. Valerie E. KON, Etal Chester P. Volume 262 of Mortgages on page 561. 1972 385357 271 KOPECKY 7 11:50 559 Lot 9, Block 14, Moore and Drown's Add. City Baraboo. Dorothy E. The Baraboo National Bank Mortgage Nov. AM 385416\_ 1972 271 Lots 3 & 4 Blk 3 Schulz's Sub. City of Reedsburg. Lot 378 Sioux Trails Addition of Branigar's KOSCH. .1d 8:30 AM claine. Ralph R. The Reedsburg Bank Mortgage Nov. 603 Sparta Federal Savings 385465 1972 271 647 Dutch Hollow Lake Sub.

NENE SEL; NEW SEL; Pt: SEW SEL; Sec. 23, Tlln, R7E;

SEWEL Sec. 23, Tlln, R7E; SWLW & WLSW Sec. 24, Tlln, R7E 14 9:40 Mortgage Nov. KLINGLER, ETAI Kyra M. Phillip nd Loan Association 385497 1972 372 tal W.Deed Nov. 14 11:20 AM Alpine Valley Resort, Inc. KOSIK, Etal Joseph F. 372 385500 1972 Alpine Valley Resort, Inc., eta Wassign. Assigns Volume 354 of Deeds on page 377. 317 KOSIK, Etal Joseph F. Nov. 14 11:20 AM Viola M. 385504 1972 LINGAMAN Marvin M. Fred G. Peck, etux Pt: NE NE Sec. 8, T8N R3E W.Deed 14 3:35 PM 318 Nov. Gertrude E. 385592 1972 37.2 KNOBLOCH, Etal Frank J. Nov. 20 .8:30 AM Charles Warn, etux W.Deed 373 Pt: Lot 7 Blk 1 Dwinnell's Add City of Reedsburg. Lots 17, 22 and 24 Yellow Thunder Valley 385624 1972 KLICKER W. Deed Chester E. Busse, etux Nov. 21 Daniel F. Thelma 9:55 Subdivision, Town of Delton. E lo ft of Lot 11 and all Lot 12, Block 32, City 1972 385707 272 KLUGE Nov. 24 3:30 PM Marla of Baraboo, form. Adams E 10 ft of Lot 11 and all Lot 12, Block 32, City o Dennis K. The Baraboo National Bank Mortgage State of Wisconsin, Department \_\_ 385708. 272 1972 KLUGE Baraboo form. Adams. Dennis K. Marla of Veterans Affairs Mortgage Nov. 24 3:30 PM 132 385780\_ \_\_37; \_463 Nov. 28 11:49 KORB, Estate Walter Korb, etal Ervin Fin.Jdgmt. Pt: NE NW Sec. 19-10-5 \_386021. 1972 372. Lot 1 Blk 2 Village of North Freedom, etc. KOWALKE Cecelia Harold Kowalke, etal 8 681 W.Deed Dec. 10:45 AM Pt: Lots 19 and 20, Block 2, Remington, Jacobs, 386177\_ 1972 37.3. W.Deed. KLIPP Eugene W. N. Kathleen Dec. James S. Meyer, etux homas & Prentice's Re-subdivision City Baraboo 386218 1972 -37.3 KORB, Etal Q.C.Deed Dec. 20. Melvin Korh, etux Walter 18:30 AM Pt: NE NW 40 ec. 19, TION R5E.

Lot 520 in Netherlands Addition of Branigar's 74 Patricia E. Branigar Lake Properties \_386253\_\_ 1972 272 KOCHAN Thomas G. of Wisconsin, Inc. Mortgage . Dec. 21 9:50 MA 571.. Dutch Hollow Lake Sub.

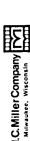
LOCATE	NAME BY	REFERENCE	то	KEYTABLE	IN	FRONT	OF	THIS	SECTION.

FAULTLESS RECORD INDEX	RANTOR				DATE OF	RECEPTIO	N I		
SURNAME	GIVEN NAMES A TO K	GIVEN NAMES L TO Z	GRANTEE	I. NO. OF INSTRUMENT 2. KIND OF INSTRUMENT	MONTH DAY	HOUR	PART OF DAY	1. BOOK 2. PAGE	DESCRIPTION OF LANDS
				386322	1972			272	Pt. Sw. N. N. SE. Sec. 9, Tl.3N, R6E; pt. N. Sec. 9, Tl.3N, R6E, Sauk County.
KOEHLER	Janice	Melvin C. Ruth	Bank of Wisconsin Dells	Mortgage 386443	Dec. 26 1973	12:25	PM		Sec. 9, T13N, R6E, Sauk County.  Elaswa Sec. 28; NW & Elaswa Sec. 33; SE AW & Sec. 33; SW & Sec. 33; SW
KLOTZ	- and the state of	Myron G.	Wilferd Gasser	W. Deed	Jan. 4	8:30	_AM	221	ec. 33; NE 4W 4 Sec. 33; TION, R5E, etc.
KNODLE	. Eldon C.	, as parlandarios de calendarios de la companya del companya del companya de la c	Maureen P. Knodle	386473 Q.C. Deed		8:30	AM	238 238	Lot 21, Goldfinch Add. Lake Redstone Sub.
COZYRA	maken more allowable an archive property allowable property and a second second	Maria Tedusz	Bank of wisconsin Dells	386610 Mortgage	1973 Jan. 12	8:30	AM	273 62	Pt: SE N Sec. 4, T13N, R6E, Town Delton.
KOZYRA		Tedeusz	Tedeusz Kozyra, etux	386727 Q.C. Deed	1973 Jan. 19	8:30	AM	373 444	Pt: SE NW Sec. 4, Tl3N, R6E, Town Delton.
KLICKER	Daniel F.	Thelma	Chester E. Busse, etux	386943 W. Dee.d.	1973 Feb. 1	1:30	PM	- 373 618	Lot 66, Yellow Thunder Valley Subdivision Town of Delton.
KLUGE	Clara R.	•	Baraboo Federal Savings and Loan Association	386973 Mortgage	1973 Feb. 2			273	N's Lot 1, Blk. 4, Warren's Add. City Baraboo
KIEMM	Curtis F.		THE First National Bank and Trust Company of Barab	387173	1973		1	273	
displaced programme and the particular and the part		Pary		387230	1973			374	SW4 Sec. 21; SE4W4; W4NE4 Sec. 28; Pt: NE4NW4
KOLNER	Edward H.	Antari dentro del Carrio de Carrio d	Helen T. Birkemeier	W. Deed 387267	Feb. 20		.	273	Sec. 28, T9N, Rue. Pt: Swanea Sec. 21; & Namasea Sec. 21 all
KLINGENMEYER	Duane L.	Mary F.	The Baraboo National Bank	M <sub>o</sub> rtgage 387329	Feb. 22	1:50	PM	<u>487</u> 273	TllN, R5E.
KLIPP	Eugene W.	N. Kathleen	Farmers & Merchants Bank	Mortgage 387361	Feb. 27	9:20	AM.	540 374	SWANE & NWANE Sec. 3, T12N, R5E
KOPF	Evelyn	Lawrence	Gerlad Roecker	Land Contr.	Feb. 28	11:2	D AM	260	NELNEL Sec. 18; SELSEL Sec. 7; Pt: SWLSWL Sec. Pt: NWLWL Sec. 17 all Tiln, RLE, etc.
KLINKNER, Estate	manusanasanasanasanasanasanasanasanasanas	Lucille M.	Ado D. Klinkner .	Abr. 387576 Sum. Set.	1973 Mar. 12				Pt: SW SE Sec. 1, T9N, R6E, Vil. Sauk City.
KLUGE		Leonard E.	E. A. Cassity	387643 W. Deed	1973 Mar. 16	9:70	AM	374 473	Lots 1, 2, 3, 4, Block 3, w/except. & Lot 15 Blk. 3, W. H. Jacob's Sub. City Baraboo
CLOTZ	generali salaminama-anto-angu sa san si san si tenda saga kanadad (	Ruth Myron G.	Myron L. Higby, etux	387806 W. Deed	1973 Mar. 27			374	Lot 6, Klotz Sub. Vil. Prairie du Sac
	4	Ruth		387870	1973		w.b	374	Lot 14 & the north 23 ft. of Lot 13. Klotz Sub.
LOTZ	w. Managaran mana mana mada sa a na a san Marana a	Myron G.	Ronald D. Taylor, etux, The Home Savings and	W. Deed. _ 388068	Mar. 29	10:0	O AM	274	Vil. Prairie du Sac being Pt: SEANWa Sec.1-9-6.
CLINGELE	John W.	Marilyn R.	Loan Association	Mortgage 388240	Apr. 11	10:4	5 _AM	386 274	Lot 4, Plat of Meadow View Estates, Vill. Lake
CLAETSCH	Alvin E.	- 10 Aug 1000000 101 1 10 10 1 10 10 10 10 10 10	_The_Reedsburg_Bank	Cons. Mtg. 388256	Apr. 18	10:4	5 am		SWanea; Seanwa Sec. 28, Tlln, R5E.
KIEMM, Estate by Exe	c. Ernest C.	Myrtle	Betty Meyers	Cem. Deed	Apr. 19	8:45	AM.		Lot 6, Block 4, Rock Hill Cemetery.
COEHLER	George V.	Thelma	Jerome W. Schwaiger, etw	388410 W. Deed.		8:30	AM		Lot 7, Orign. Plat Gruber's Grove being Ptb Se
CLINGENMEYER (	Jacquelin Darrell	The contaction on two spaces where we describe the contact resonant the contact and the contac	Gerald J. Wentz, etux	388481 W. Deed	1973 May 1	2:00	PM	375 236.	Lots 3 & 4, Block 8, Village of Rock Springs
KON	Chester P.	Valerie	Richard Makowski, etux=	388544 Assign.L.C.	1973 May 3	10:1	5 AM	375 271	Volume 361 of Deeds on page 199.
KON	Chester P.	Valerie		388546 W. Dee d	1973 May 3			375	Undivided int. in: Lot 24 in NE SE Sec. 9-1
Kosch	Elaine	Ralph R.	Edward Schulz	3886714 W. Deed	1973	9:50		375	Lot 4, Blk. 3, Schulz's Sub. Town Reedsburg.
	•			388728	1973			375	Pt: Blk. 12, Mott's First Addition to City Rec
KLEEBER, Estate	Glen	Ruth	Madeline Kleeber	Cert. Teri 388747	1973	9:05		375 .	etc. Lot 7, Klotz Sub. to Vil. Prairie du Sac, bei
ILOTZ	. I W AI AII AI A W COLUMNIAM AND SI SI M SHIMMANA AND SI SI SI SI SI SI M SHIMMANA AND SI SI SI SI SI SI SI SI SI SI SI SI SI	Myron G.	Philip J. Platt, etux	W. Deed 388760	May 14	2:25	PM		Pt: SE NW Sec 1-9-6.
KLUGE	Clara R.	Leonard E.	The Baraboo National Bank	_Mortgage	May 15	10:15	MA	275 154 375	Pt: E'sNW Sec. 30-12-7. Pt: Fractional Lot 3, Section 34, T13N, R7E,
KOWAISKE, Estate	Kenne th	manadahan mana kanan makan mananan kana kana	Theodore Kowalske, etal	Abr. 388779 Abr. Sum.	May 15	11:4	5 AM	453	
CNŮTH		LaVonne K. Raydean A.	Ferdinand F. Dohm, etux	389011 W. Deed	1973 May 25	4:15	PM -	573 375	Pt: Lot 5, Lot 6, Blk. 1 Cumming's Add. Vil Praj du Sac.Pt:Lot 17;Lot 18, William T. Kelsey's Ad
KOOP, etal	Howard J.		Charles E. Carr, etux	389017 W. Deed	1973 May 29	8:30	AM	577	Pt. SwanEa, Sec. 26, Ton, R5E.
OBZĄ	Eugene	Mary Ann	Sauk County	389040 Hwy. Conv.	1973 May 29	1:45	PM	375 595	NE's NW's Sec. 15, T13N,R5E, Town of Dellona.
OBZA		,	Sauk County	389047	1973 May 29			375	SE's Sw's Sec. 11, T13N, R5E, Town of Dellona.
and a second sec	Eugene,,	Mary Ann ,		Hwy. Conv. 389068	1973	1		275	Lots h & 9. Block 1 Vil. of West Baraboo.form
LUENDER .	Eugene H.	Ruth R. LaVonne K.		Mortgage389095	1973			430 275 452	Lyons; Pt: SwaSwa Sec.20, Tl2N, R7E. Prairie
NUTH	Joyce M.	Raydean A.	Bank of Prairie du Sac	Mortgage 389327	7 973	10:15	1 1	275	Pt:Lot 3 & Pt:Lot 2, Block 3, Cummings Add., Vil. West 3/4 of lot 4 and the E4 of Lot Five, Blo
KOWALKE	Alvin W.		The Reedsburg Bank	Mortgage	June 12	10:3	O AM	275 627 376	3. Leider's Add. Vill. of North Freedom.
CLINKNER, Etal	Ado	MINIMA SO M. M. J. L. S. HIND N. MINIMAND. THE P. S. SAMBORATORIOUS (MI	William Theisen, etal	389341 W. Deed	June 12	2:05	PM	71	Lot 9, Block 21, Original Plat, Vil. of Sauk City.
KLINKNER, Etal	. Ado	eneny communica seri <b>ik</b> neu mpamamanana horonykii displananses se seriis mene s	Balmoral Realty Corporation	389343 n W. Deed	1973 June 12	2:05	PM	376 72	Lots 1,2,3,4 & 9 and South & of Lot 5, Block 21 Original Plat in Vil. of Sauk City.
KLEMM	Doris Harold		Allan Beauchaine, etux	389401 W. Deed	1973 June 14	3:30	PM	376 114	Pt: NELNEL Sec. 12, T11N, R5E.
CLINGENMEYER	Jerrold R.	Sharon M.	The Baraboo National Bank	389429	1973 June 15			275 697	Lot 14, Blk. 2, Lieder's Add., Vill. North Fre
CON		•		389468	1973		1	275	All Blk. 10. except the N 34 ft. in Kingsley's
	Chester	Valerie	The Baraboo National Bank	389469_	June 18			275	of NoW, Sec. 16, T13N, R6E, Vill. of Take De All Blk. 10, except the N 34 ft. in Kingsley's
CON	Chester	Valeria	Mykola Petrasz, etux	Mortgage 389548				727 376	of Name of Lake De Name Lot 5 and Lot 6, Block 21, Original Plat,
LINKNER, Etal	Ado	Management with white a six of the six of th	William Theisen, etal	W. Deed	June 22	B:30	AM	209 276	Village of Sauk City. Pt: NaNEAWA Sec. 2, TION, R7E WASELSWA
KLOCK	Donna Conrad	, a , a, a, a, a, a , a , a , a , a , a	The Baraboo National Bank	Real 1507 Real 15to Sec. Agmt.	June 25	2:05	PM	72	Sec. 35, Tiln, R7E. XPARERLENDE X PAR SEC. 2, HON, R7E PONTON TO THE PO
XXXXXXXXX	X <b>B&amp;#X&lt;/b&gt;#X*X * X*X&lt;/td&gt;&lt;td&gt;+&lt;b&gt;X&lt;/b&gt;MX+XMX&lt;/td&gt;&lt;td&gt;Theor*Pokesh&lt;/td&gt;&lt;td&gt;3&lt;b&gt;%9%2%&lt;/b&gt;*X&lt;br&gt;X*&lt;b&gt;¼&lt;/b&gt;*,X&lt;del&gt;5&lt;/del&gt;68&lt;br&gt;380726&lt;/td&gt;&lt;td&gt;AFAT AFX&lt;/td&gt;&lt;td&gt;&lt;b&gt;22*2&lt;/b&gt;*62&lt;/td&gt;&lt;td&gt;XMX&lt;/td&gt;&lt;td&gt;********&lt;br&gt;*&lt;b&gt;I&lt;/b&gt;FI*X*&lt;/td&gt;&lt;td&gt;KRI*XHEXBEXXSECX *XEX *X 2 in Yellow Thunder Va&lt;br&gt;Lots 8, 55, 62, 63 and 70 in Yellow Thunder Va&lt;/td&gt;&lt;/tr&gt;&lt;tr&gt;&lt;td&gt;KLICKER&lt;/td&gt;&lt;td&gt;Daniel F.&lt;/td&gt;&lt;td&gt;Thelma&lt;/td&gt;&lt;td&gt;Chester E. Busse, etux&lt;/td&gt;&lt;td&gt;389726&lt;br&gt;W. Deed&lt;/td&gt;&lt;td&gt;June 29&lt;/td&gt;&lt;td&gt;3:4&lt;/td&gt;&lt;td&gt;ф РМ&lt;/td&gt;&lt;td&gt;343&lt;/td&gt;&lt;td&gt;Sub. Town of Delton&lt;/td&gt;&lt;/tr&gt;&lt;tr&gt;&lt;td&gt;CNUTH&lt;/td&gt;&lt;td&gt;Dennis G.&lt;/td&gt;&lt;td&gt;Marsha A.&lt;/td&gt;&lt;td&gt;The Reedsburg Bank&lt;/td&gt;&lt;td&gt;389754&lt;br&gt;Mortgage&lt;/td&gt;&lt;td&gt;1973&lt;br&gt;July 2&lt;/td&gt;&lt;td&gt;10:45&lt;/td&gt;&lt;td&gt;AM&lt;/td&gt;&lt;td&gt;-276&lt;br&gt;181&lt;br&gt;376&lt;/td&gt;&lt;td&gt;Pt. SE SW Sec. 3, TI2N, RLE.&lt;/td&gt;&lt;/tr&gt;&lt;tr&gt;&lt;td&gt;&lt;/td&gt;&lt;td&gt;&lt;/td&gt;&lt;td&gt;&lt;/td&gt;&lt;td&gt;T&lt;/td&gt;&lt;td&gt;389782&lt;/td&gt;&lt;td&gt;1973&lt;/td&gt;&lt;td&gt; &lt;/td&gt;&lt;td&gt;1 1&lt;/td&gt;&lt;td&gt;376&lt;br&gt;376&lt;/td&gt;&lt;td&gt;&lt;/td&gt;&lt;/tr&gt;&lt;/tbody&gt;&lt;/table&gt;</b>								

	GRANTOR GIVEN NAMES	GIVEN MANES	GRANTEE	1. NO. OF INSTRUMENT 2. KIND OF INSTRUMEN	DATE OF	Т		1. BOOK	DESCRIPTION OF LANDS
SURNAME	GIVEN NAMES A TO K	GIVEN NAMES L TO Z			MONTH DA	у нои	R PART OF DAY	<u> </u>	
klaetsch	George L.	Margaret M.	Joseph L. Kirch, etux	389783 W. Deed		10:	15 AM	376 377	Pt: NELSE, Sec. 2, T9N, R6E, Tn. Prairie du Sac.
KLAETSCH	George L.	Margaret M.	Arthur A. Krueger, etux	389838 W. Deed	July 6	8:3	30 AM	376 404	Pt: NE SE Sec. 2, T9N, R6E, Tn. Prairie du Sac. Land in Sec. 1, TlON, R7E, Outlot 45 of Assessor's Plat
KOZIEL	Joseph S., Sr	Stella M.	Bank of Prairie du Sac	389841 Mortgage	1973 July 6	9:1	15 AM	276 262	I Land in Sec. 1, TlON, R7E, Outlot 45 of Assessor's Plat of the Village of Merrimac.
KLEIN, etal		Max S.	Consolidated Foods Corp.	389982 Not MemoLea	1973 se_July_1	3 3:2	5 PM	376 523	Pt. NW4, Sec. 2, TllN, R6E, City of Baraboo.
KLEIN, etal		Max S.	The Lafayette Life Insurance Company, etal.	389983 Col.Asgmt.L	1973				Pt. NW, Sec. 2, TllN, R6E, City of Baraboo.
KLEIN, etal		Max S.	The Lafayette Life Insurance Company, etal	389984 R.E.Mtg.	1973 July 13	1.		276	
KOWALKE	Elaine M. Kenneth I.		The First National Bank & Trust Company of Baraboo	389975	1973 July 13			276	Lot 8, Block 2, Peck's Add., City of Baraboo.
KOPPEN	nemie wii	No.		Mortgage 390067 Satisfacti	1973		- 1	276 364 276 438	Volume 226 of Mortgages on Page 631.
	_	Norma	Harvey Hamburg, etux	390079	1973			376	Undivided 1/5 interest in: Lots 8 & 9 Block 5
KOLKA	Anna Lou Jean P.		Arthur J. Bresnahan, etux	W. Deed 390372	July 1 1973			377	Moore & Drown's Addition City Baraboo.  Lot 12, Block 11, Clark's Second Addition to
KNABEL.	Donald M. Jo Anne R.		Arthur L. Moon, etux	W. Deed	Aug. 2	10:	30 AM	82	the City of Reedsburg.
KOZEL	Gary K.		Fred N. Hjort, etux	390407 W. Deed 390512	Aug. 3	_ 11:	.35 AM	377 100 377	Pt: Lots 3 & 4 Blk. 4, W. H. Jacob's Sub. City Baraboo.
OBZA	Eugene	Mary Ann	Sauk County .	Hwy Conv.	Aug. 9	12:	50 PM	181	Pt: NE <sup>1</sup> <sub>4</sub> NW <sup>1</sup> <sub>4</sub> Sec. 15, T13N, R5E.
LINE		Marilyn William J.	Lawrence A. Kilen, etux	390802 W.Deed	1973 Aug. 23	8:3	MA OS	377 422	Pt. NEWEZ, Sec. 1-13-3. SEZNEZ, Sec. 1-13-3, also pt. NEZNEZ, Sec. 1-13-3.
Repr KOSACK, Estate by I	resentative Personal /	Marie	James A. Hulberg, etux	391002 Exec.Deed	1973 Aug. 30			377 550	SINELSWA, Sec. 19, Tl2N, RLE.
KOSACK	Frieda		James A. Hulberg, etux	391004	1973 Aug. 30		· · [	377	An undivided 1/84 int. of an undivided 13/42 int. in
•	George	C+		391005	1973		′	377	Pt. St. NELSWa, Sec. 19, T12N, RhE.  An undivided 1/8h int. of an undivided 13/42 int. in
KOSACK .	John Christi	ne Steven .	James A. Hulberg, etux	W.Deed 391006	Aug. 30			377	Pt. S-NE-SW4, Sec. 19, T12N, RhE.  An undivided 1/84 int. of an undivided 13/42 int. in
COSACK	Catherine	to as the same with a man working a trade analysis theory and he improved a service the service and he improved a service to the service and the improved and the service and	James A. Hulberg, etux	W. Deed 391084	Aug. 30	2:0	DO PM	555 277	Pt. Sawaswa, Sec. 19, Tl2N, Rie.
KOSCH	Elaine	Ralph R.	The Reedsburg Bank	Mortgage	Sept.5	8:3	O AM	442	Lot 2, Blk. 3, Schulz's Sub. Town Reedsburg.
KLICKER	Daniel F.	Thelma	Chester E. Busse, etux.	W.Deed	Septe 6	11:0	MA OC		Lot 9, Yellow Thunder Valley Sub., Town of Delton.
LUGE		Leonard E. Sr	• Leonard Edward Kluge Jr.		1973 Sept. 20	1:3	30 PM	378 97	Pt. NWANEL, Sec. 32, TL2N, R6E, Town of Baraboo.
LUGE		Leonard Edward	Jr. Michele R. Kluge	391)1111 Q.C.Deed	1973 Sept. 20	1:3	BO PM	378 98	Pt. NW4NE4, Sec. 32, Tl2N, R6E, Town of Baraboo.
COSACK	Frieda		James A. Hulberg, etux	391612	1973	8:30	ı	378	Pt. NW NE Sec. 32, Tl2N, R6E, Town of Baraboo. Undivided $1/84$ int. of undivided $13/42$ int. in: Pt: $S_{\frac{1}{2}NE_{\frac{1}{4}SW_{\frac{1}{4}}}^{\frac{1}{4}Sec}$ Sec. 19, Tl2N, R4E.
	Christine, Geor John	ge Steven	James A. Hulberg, etux	391613	1973 Oct. 1		MA C	378	Undivided 1/84 int. of Undiv.13/42 int. in: Pt: S#
	A THE STATE OF THE	, neven	,	391614	1973			378	$NE_{4}^{1}SW_{4}^{1}$ Sec. 19, T12N, R4E.  Undivided 1/84 int. of undiv. 13/42 int. in: Pt: $S_{2}^{1}$
COSAÇK	Catherine Carol A.	A	James A. Hulberg, etux	W. Deed 391772	0ct. 1 1973		30 AM	278	NEW Swing Sec. 19, Tl2N, R4E.  Lot 6 Block 7, Camp Idle Wild Sec. 2, Tl0N, R7E
KLEPPER	Harold R. Gertrude	•	Bank of Prairie du Sac	Mortgage 391839	0ct. 5	10:	LO AM	-	Town of Merrimac, w/except.
NOBLOCH, Etal	Frank_J.	Of These are consistent annual and a fewere as designed in the constitution of	Carl R. Schrank, etux	W. Deed 392042	Oct.  10	1:1	O PM	378 382 378	Lot 8 Block 1, Mackey's Second Add. City Reedsburg.
LICKER	Daniel F.	Thelma	Chester E. Busse, etux	W. Deed	Oct. 23	9:3	S5 AM	529	Lot 25 Yellow Thunder Valley Sub., Tn. Delton.
LEPAK, etal			The First National Bank and Trust Co. of Baraboo	Mortgage	1973 Oct. 24	1:1	10 PM	278 408	Lots 13,14,15 and 16, Unit 4, Lake Delton Sub.
INUTH	Howard J.	·	Charles J. Marking, etux	392194 Land Cont.	1973	1		378	SEANWA, pt. NEANWA, Sec. 28-12-4; NWANWA, Sec. 28; pt. SWASWA, Sec. 21-12-4; NWASWA, Sec. 28; pt. NEASEA, Sec. 29-12-4, e
KOBISHOP	Donna J.	Thomas M.	The Reedsburg Bank	392264 Mortgage	1973 Oct. 31	1	- 1	278	Land in Titus' Add: City Reedsburg-See Record.
				392316	1973			378	Volume 309 - 181
KLAUS, Estate	Jean_M	, , , , , , , , , , , , , , , , , , , ,	Richard Klaus, Jr.	Appl.Trans. 392387	1973			278	Lot 27 Lazy Acres, T Merrimac Volume 255 of Mortgages on page 293. Pt. NEWSEL,
KOZAK	of distance from outcomes concentration of the six of Addition . *	Michael 1	Louis R. Cernocky, etal Baraboo Federal Savings	Pt.Rel. 392686	Nov. 6	1:3	LOPM	648 279	Sec. 28-13-6, Vil. Lake Delton. Pt. NW SE4, 28-13-6, Town
LEMM .		Virgil E., Jr	and Loan Association	Mortgage	Nov. 26	1:	30 PM		Lots 5 & 6, Block 8, Vil. of West Baraboo.
LUENDER	Eugene H.	Ruth R.	Lloyd Kamrath, etal	W.Deed	Nov. 30		25 PM	344	Pt. Swaswa, Sec. 20, Tl2N, R7E.
KOPEC (	John .	Valentine .	Warner E. Nagel, etux	392971 W.Deed	1973 Dec. 12	3:4	5 PM	379 485	Lots 83 & 84 Hiawatha Sub.,
KOLLER	Gloria L. Donald, G.		Bank of Spring Green	393070 Cons. R.E. Sec. Agmt	1973 Dec. 1	9 8:5	30 AM	279	
(OBERSTEIN		Rose Marie E.	The Federal Land Bank of Saint Paul	393081 Mortgage	1973 Dec. 19		1	279	SWasek Sec.2; Waysk Sec.11,
	Elda			393288 Satn.	1974		MA O	279	
KLIPP		*****	Edward Bergman, etux	393480	1974	1	1	380	
LICKER	Daniel F.	Ţhelma •	Chester E. Busse, etux	W. Deed 393485	Jan. 21		1	380	203 Town of Delton.
KOEHLER	Janice		n C. Stanley F. Wodka, Jr.,					208 380	Pt: $SW_{4}^{1}$ & $NW_{4}^{1}SE_{4}^{1}$ Sec. 9, T13N, R6E Lots 3, 4, 5, and 6 Block 6 Dells Manor, in the
KOROCH ,		Marjory Hoffma	n Alanson Hays, etux Dairyman's State Bank	393503 Q.C.Deed 393608	Jan. 23	2:1	14 PM	380 224 380	Town of Delton.
COLBERG, Etal	Management of the Control of the Con	Margaret A.	of Randolph	Assign.L.C.	Jan. 31	8:	30 AM	312	Assigns Vol. 361 of Deeds on page 641.
COPEC	John .	Valentine .	Thomas P. Krzeminski	393609 W. Deed	1974 Jan. 31	8:	30 AM	380 314	Lots 85 through 89 and Lots 93 through 105 Hiawatha Sub., Vil. Lake Delton.
OZIAL, Etal		Virginia E	. Gary L, Richardson, etal	393707 W. Deed		3:0	)5 P	380 408	Lot 3 Blk. 1, English Sub. City Baraboo.
OBZA	Fucono T	Mary Ann	The Federal Land Bank of Saint Paul	393799 Mortgage	1974 Feb. 19	8.55		280	11 12 47 12 4 4 14 7 1 2 1 1 1 1 1 1 1 1 1 1 1 1 1 1 1 1 1
5.	Kay Ann	MOLY HIII	The Reedsburg Bank	393953 Mortgage	1974	L 8:3	- 1	168 280 256	Pt: E <sup>1</sup> / <sub>2</sub> SW <sup>1</sup> / <sub>4</sub> Sec. 15, T11N, R5E, Tn. Freedom.
KLINGENMEYER	Cary Dean.	Lorraine	. ' <b>1</b>	393984	1974		.	380	
KLINGENMEYER	1	Lawrence	Martin Alwin, etux	W. Deed	Mar. 4	19:	51 AM	616	Pt:SELING Sec.15-11-5 Tn. Freedom Plat of "Oliver"

,	-			
	_	١.	7,	
	~	4-	f١	

AULTLESS RECORD INDEX								
	RANTOR	GIVEN NAMES	GRANTEE	1. NO. OF INSTRUMENT 2. KIND OF INSTRUMENT	DATE OF F	1	1. BOOK	DESCRIPTION OF LANDS
SURNAME	GIVEN NAMES A TO K	GIVEN NAMES L TO Z			MONIA DAY	HOUR PA		·
ORTHALS	Gisela Heinz D.		Branigar Lake Properties of Wisconsin, Inc.	394058 W. Deed	1974 Mar. 8	10:10	380 4M 673	Lake S Lot 191 Black Forest Add. Branipar'sDutch Hollo
	Esther			394136	1974	[·	280	Unit 14 Mars Building Lower Level NE Sec.
KLEBESADEL	James A. Cecilia		Farmers & Citizens Bank	Mortgage 394255	1974	11:15	280	in Rocky Glen Condominium, etc.
KNEZIC	Emil		The Reedsburg Bank	Mortgage	Mar. 21	8:30 A		Lot 27 Ault's Add. Lake Virginia
KLUGE	Clara R.	Leonard E.	Baraboo Federal Savings and Loan Association	394272 Mortgage	1974 Mar. 21	3:47	280 3M 482	Pt: $NE_{\mu}^{1}NW_{\mu}^{1}$ Sec. 30, Tl2N, R7E, etc. $N_{2}^{1}$ Lot 1 Bl Warren's Add. City Baraboo.
	1	. Wichael		394511	1974	3:45 F	280	Vol. 255 of Mtgs. on page 293. Pt: $SE_{\overline{4}}^{1}$ Sec. 28 T13N, R6E, Town of Delton.
KOZAK		Michael	Louis R. Cernocky, eta	394583-	1974		381	
LUKAS, Estate	Gertrude E.		Rufus C. Owen Production Credit Associa	.&Fin.Jdgmt 65152	Apr. 9	9:27 A	II	Lot 6 Blk 1 Wallace's Add. City Baraboo All crops, all farm mach.& equip., trucks, all su
LEMEN	Elaine	Stephen J.	tion_of_Baraboo	Fin.St.	Apr. 11 1974	1:30 P	FILED	all potatoe equip. ENETNET Sec. 30 TON RELECT
ORST	Donald R.	Marion K.	Daniel R. Busse, etux	394649 Land Contr	1974 Apr. 12	8:30	381 AM 404	$SE_{4}^{1}NW_{4}^{1}$ Sec. 30, T9N, R6E
	Dolores A.		`	394854	1974	8:30 A	381 M 561	Lot 4 Plat of Pineland, Unit 1, Tn. Spring Gre
NIGGE	Alvin A.	Michele R.	William E. Halverson, e	395032	1974	1  -	38:	
KLUGE	ļJ	eonard Edward Sheila M.	Jr. Gerald A. Emery, etu		May 1 1974	2:27	M 692 281	Pt: $NW_{\overline{4}}^{1}NE_{\overline{4}}^{1}$ Sec. 32, Tl2N, R6E, Tn. Baraboo.
KOSTROSKI		Ronald L.	The Bank of Prairie du Sa		May 2 1974	9:20 A	IL	Lots 8 & 9 Blk 12 Orig. Plat Vil. Prairie du S
CLINGBAIL	Jacquelyn George F.		James A. Cottrill, etux	395000	1974	10:00 /		
			of Saint Paul	395109	1974	1	28:	1
KOZAK	Annie M.	Walter D.	The Federal Land Bank /	Mortgage 395184	May 3	1:58	382	
KOZAK	Annie M.	Walter	D. James R. Mitchell, etu The Production		11 ' 1	2:10 1	M 89 281	Assigns Vol. 367 of Deeds on page 331.
KOZAK	Annie M.	Walter D.	The Production Credit Association of Bar	aboo Mortgag	e May 7	2:10 I	M 414	$NW_{\mu}^{1}SW_{\mu}^{1}$ Sec. 29; $NE_{\mu}^{1}SE_{\mu}^{1}$ Sec. 30, Tl2N, R4E
	Flacas Poss	++	Dale Farber, etux	395257 Satn.	1974 May 10	10:25 A	281 M 458	
LOPPMANN	Elnora Benne	*		395261	1974		382	Volume 250 of Mortgages on page 509.  An undivided 1/8 interest in:
LOPPMANN	Elnora Bennet	<b>t</b> t	Dale Farber, etux The First National Bank	W. Deed 395437	May 10	10:25 A	M 151 28:	1
OECKERITZ	Christina K.	. William H	. & Trust Company of Barabo	o_Mortgage	May 20_	2:59	11	Lot 3 Blk 1 English Sub. City Baraboo.
KLAETSCH	Ervin E.	Marilyn J.	_Bank of Wis. Dells	395479 Mortgage	1974 May 22	8:30	28 AM 600	Lot 9 Sandy Acres in SE NW Sec. 6-12-6, Tn. Delto
	·		·	395659	1974		382	Pt: SELSWL Sec. 11; NELNWL Bt; SELNWL; Pt: N
LOTZ	Ella K.		Ervin E. Balfanz, etux General Telephone		May 31	8:30	M 490 382	$NE_{\frac{1}{4}}^{\frac{1}{2}}$ ; Pt: $SW_{\frac{1}{4}}^{\frac{1}{4}}NE_{\frac{1}{4}}^{\frac{1}{4}}$ Sec. 14, T10N, R5E, etc.
)BZA	Eugene	Mary Ann	Company of Wisconsin	Esmt. 395666	May 31	8:30 A	4.80	Pt: $SE_{\mu}^{1}SW_{\mu}^{1}$ Sec. 11, T13N, R5E, Tn. Dellona
KLICKER	Daniel F.	Thelma	Chester E. Busse, etux	W. Deed	May 3.	11:1ÞA	м 492 м 492	Lot 11 Yellow Thunder Valley Sub. Tn. Delton.
COLEK	Barbara R.	Robert J.	Sparta Federal Savings and Loan Association	395704 Mortgage	1974 June 3	77:74 A	282 M 27	Pt: NE <sup>1</sup> / <sub>4</sub> SW <sup>1</sup> / <sub>4</sub> Sec. 27, T12N, R6E
	Elaine M.	Nobel C D		395756	1974 Jun	<b>,</b>	_382	To confirm Declaration of Restrictions for Lots
KOSIK, etal	Joseph F.	e management e e e e e e e e e e e e e e e e e e	Joseph F. Kosik, etal Pr	op.Own.Prot.	Plan 4.	4:25 PI	1 548 382	Indian Heights Sub. Town Merrimac. Vol. 13 Plat
KLEINERT					11 - 1 /	10.54	AM 684	Lots 11 & 12 Blk 22 Turner & Grubb's Add. Sauk
	Jerry		Patrick J. O'Donnell	W. Deed		10.20		BOCS II & 12 BIK 22 Turner & Grubb's Add. Sauk
	Jerry	Michael	Louis R. Cernocky, etal	395810 Satn.	1974	1:20 P	282	Volume 255 of Mortgages on page 293.
KOZAK	Elaine M.	Michael	Louis R. Cernocky, etal State of Wisconsin Depart	395810 Satn. 395817	1974 June 6 1974	1:20 Pi	282 4 107 382	Volume 255 of Mortgages on page 293.
COZAK OSIK, Etal			Louis R. Cernocky, etal State of Wisconsin Department of Highways	395810 Satn. 395817 Access Cov 395974	1974 June 6 1974 June 7 1974	1:20 Pi 8:30 A	282 4 107 382 M 693 383	Volume 255 of Mortgages on page 293.  Access Covenant-Indian Heights Plat - See Reco
COZAK OSIK, Etal	Elaine M.	Michael Reinhert	Louis R. Cernocky, etal State of Wisconsin Depart	395810 Satn. 395817 Access Cov 395974 L.Contract	1974 June 6 1974 June 7 1974 June 17	1:20 Pi 8:30 A	282 4 107 382	Volume 255 of Mortgages on page 293.  Access Covenant-Indian Heights Plat - See Reco Pt: Lot 7 Blk 12 Vil. Baraboo Old Plat
KOZAK OSIK, Etal	Elaine M. Joseph F.		Louis R. Cernocky, etal State of Wisconsin Department of Highways	395810 Satn. 395817 Access Cov 395974 L.Contract 395975 W. Deed	1974 June 6 1974 June 7 1974 June 17 1974 June 17	1:20 Pi 8:30 Ai 9:42 A	282 107 382 M 693 383 M 62	Volume 255 of Mortgages on page 293.  Access Covenant-Indian Heights Plat - See Reco Pt: Lot 7 Blk 12 Vil. Baraboo Old Plat
KOZAK OSIK, Etal INUTH	Elaine M.	Reinhart . Reinhart	Louis R. Cernocky, etal State of Wisconsin Depart- ment of Highways Dennis Fjelstad, etux	395810 Satn. 395817 Access Cov 395974 L.Contract 395975 W. Deed 395988	1974 June 6 1974 June 7 1974 June 17 1974 June 17	1:20 Pi 8:30 Ai 9:42 I	282 107 382 M 693 383 M 62 383 M 64 383 AM 71	Volume 255 of Mortgages on page 293.  Access Covenant-Indian Heights Plat - See Reco Pt: Lot 7 Blk 12 Vil. Baraboo Old Plat Pt: Lot 7 Blk 12 Vil. Baraboo Old Plat Lot 6 Indian Heights Sub., Tn. Merrimac.
KOZAK OSIK, Etal KNUTH KNUTH KOSIK, Etal	Elaine M. Joseph F.  Elaine M. Joseph F.	Reinhart . Reinhart	Louis R. Cernocky, etal State of Wisconsin Department of Highways  Dennis Fjelstad, etux  Devils Land Company, Inc.	395810 Satn. 395817 Access Cov 395974 L.Contract 395975 W. Deed 395988 W. Deed	1974 June 6 1974 June 7 1974 June 17 1974 June 17 1974 June 17	1:20 Pi 8:30 Ai 9:42 Ai 9:42 Ai	282 107 382 M 693 383 M 62 383 M 64 383 AM 71	Volume 255 of Mortgages on page 293.  Access Covenant-Indian Heights Plat - See Reco Pt: Lot 7 Blk 12 Vil. Baraboo Old Plat Pt: Lot 7 Blk 12 Vil. Baraboo Old Plat Lot 6 Indian Heights Sub., Tn. Merrimac. Lots 9 & 10 prop. sub. of Indian Heights being
KOZAK OSIK, Etal KNUTH KNUTH KOSIK, Etal	Elaine M. Joseph F. Elaine M.	Reinhart . Reinhart	Louis R. Cernocky, etal State of Wisconsin Department of Highways  Dennis Fjelstad, etux  Dennis Fjelstad, etux	395810 Satn. 395817 Access Cov 395974 L.Contract 395975 W. Deed 395988 W. Deed 396051 W. Deed 396048	1974 June 6 1974 June 7 1974 June 17 1974 June 17 1974 June 17 1971 June 19	1:20 P1 8:30 A 9:42 P 9:42 P 10:50 P	282 107 382 693 383 4M 62 64 383 AM 71 383 383	Volume 255 of Mortgages on page 293.  Access Covenant-Indian Heights Plat - See Reco Pt: Lot 7 Blk 12 Vil. Baraboo Old Plat Pt: Lot 7 Blk 12 Vil. Baraboo Old Plat Lot 6 Indian Heights Sub., Tn. Merrimac. Lots 9 & 10 prop. sub. of Indian Heights being Gov. Lot 6, Sec. 10, TlON, R7E, Tn. Merrimac.
KOZAK OSIK, Etal CNUTH KNUTH KOSIK, Etal KOSIK, Etal	Elaine M. Joseph F.  Elaine M. Joseph F.	Reinhart Reinhart Raymond H.	Louis R. Cernocky, etal State of Wisconsin Department of Highways  Dennis Fjelstad, etux  Devils Land Company, Inc.  Devils Land Co, Inc.  Everett R. Kopf, etux	395810 Satn. 395817 Access Cov 395974 L.Contract 395975 W. Deed 395988 W. Deed 396051 W. Deed 396048 L.Contract	1974 June 6 1974 June 7 1974 June 17 1974 June 17 1974 June 19 1974 June 19	1:20 P1 8:30 A 9:42 P 9:42 P 10:50 P	282 107 382 M 693 383 M 64 383 AM 71 383 AM 383 AM 383 AM 109	Volume 255 of Mortgages on page 293.  Access Covenant-Indian Heights Plat - See Reco Pt: Lot 7 Blk 12 Vil. Baraboo Old Plat Pt: Lot 7 Blk 12 Vil. Baraboo Old Plat Lot 6 Indian Heights Sub., Tn. Merrimac. Lots 9 & 10 prop. sub. of Indian Heights being Gov. Lot 6, Sec. 10, TlON, R7E, Tn. Merrimac. Pt: NW <sup>1</sup> / <sub>4</sub> Sec. 30, Tl2N, R6E
KOZAK OSIK, Etal KNUTH KNUTH KOSIK, Etal KOSIK, Etal	Elaine M. Joseph F.  Joseph F.  Joseph F.  Josephine G.	Reinhart . Reinhart	Louis R. Cernocky, etal State of Wisconsin Department of Highways  Dennis Fjelstad, etux  Devils Land Company, Inc.  Devils Land Co, Inc.	395810 Satn. 395817 Access Cov 395974 L.Contract 395988 W. Deed 396051 W. Deed 396048 L.Contract 396108 Mortgage	1974 June 6 1974 June 7 1974 June 17 1974 June 17 1974 June 19 1974 June 19 1974 June 19	1:20 P1 8:30 A 9:42 P 9:42 P 10:50 P	282 107 382 M 693 383 M 62 383 M 383 AM 71 383 AM 114 383 AM 109 28 PM 320	Volume 255 of Mortgages on page 293.  Access Covenant-Indian Heights Plat - See Reco Pt: Lot 7 Blk 12 Vil. Baraboo Old Plat Pt: Lot 7 Blk 12 Vil. Baraboo Old Plat Lot 6 Indian Heights Sub., Tn. Merrimac. Lots 9 & 10 prop. sub. of Indian Heights being Gov. Lot 6, Sec. 10, TlON, R7E, Tn. Merrimac. Pt: NW <sup>1</sup> / <sub>4</sub> Sec. 30, Tl2N, R6E
KOZAK OSIK, Etal KNUTH KOSIK, Etal KOSIK, Etal KOPF	Elaine M. Joseph F.  Joseph F.  Joseph F.  Josephine G.  Elaine M.	Reinhart  Reinhart  Raymond H.  Sandra G.	Louis R. Cernocky, etal State of Wisconsin Department of Highways  Dennis Fjelstad, etux  Devils Land Company, Inc.  Devils Land Co, Inc.  Everett R. Kopf, etux  Baraboo Federal Savings and Loan Association	395810 Satn. 395817 Access Cov 395974 L.Contract 395975 W. Deed 396051 W. Deed 396048 L.Contract 396108 Mortgage 396197	1974 June 6 1974 June 17 1974 June 17 1974 June 17 1974 June 19 1974 June 19 1974 June 19 1974 June 19	1:20 P1 8:30 A 9:42 P 9:42 P 10:50 P 4:20 P	282 107 382 693 383 40 62 364 383 40 71 383 40 109 28 28 29 30 30 31 31 32 33 34 38 38 38 38 38 38 38 38 38 38	Volume 255 of Mortgages on page 293.  Access Covenant-Indian Heights Plat - See Reco Pt: Lot 7 Blk 12 Vil. Baraboo Old Plat Pt: Lot 7 Blk 12 Vil. Baraboo Old Plat Lot 6 Indian Heights Sub., Tn. Merrimac. Lots 9 & 10 prop. sub. of Indian Heights being Gov. Lot 6, Sec. 10, TlON, R7E, Tn. Merrimac. Pt: NW <sup>1</sup> / <sub>4</sub> Sec. 30, Tl2N, R6E Pt: SE <sup>1</sup> / <sub>4</sub> NE <sup>1</sup> / <sub>4</sub> Sec. 13, Tl2N, R6E
KOZAK OSIK, Etal KNUTH KNUTH KOSIK, Etal KOSIK, Etal KOPF KLIPSTEIN	Elaine M. Joseph F.  Joseph F.  Joseph F.  Joseph F.  Joseph F.  Elaine M.  Joseph F.	Reinhart Reinhart Raymond H. Sandra G. Truman R.	Louis R. Cernocky, etal State of Wisconsin Department of Highways  Dennis Fjelstad, etux  Dennis Fjelstad, etux  Devils Land Company, Inc.  Devils Land Co, Inc.  Everett R. Kopf, etux  Baraboo Federal Savings and Loan Association  Joseph F. Kosik, etal.	395810 Satn. 395817 Access Cov 395974 L.Contract 395975 W. Deed 396051 W. Deed 396048 L.Contract 396108 Mortgage 396197 Q.C.Deed 396208	1974 June 6 1974 June 7 1974 June 17 1974 June 17 1974 June 19 1974 June 19 1974 June 24 1974 June 24 1974 June 27	1:20 P1 8:30 A 9:42 P 9:42 P 10:50 P 4:20 P	282 107 382 M 693 383 M 62 64 383 71 383 M 109 28 PM 320 383 M 221 383	Volume 255 of Mortgages on page 293.  Access Covenant-Indian Heights Plat - See Reco Pt: Lot 7 Blk 12 Vil. Baraboo Old Plat  Pt: Lot 7 Blk 12 Vil. Baraboo Old Plat  Lot 6 Indian Heights Sub., Tn. Merrimac.  Lots 9 & 10 prop. sub. of Indian Heights being Gov. Lot 6, Sec. 10, TlON, R7E, Tn. Merrimac.  Pt: NW <sup>1</sup> / <sub>4</sub> Sec. 30, Tl2N, R6E  Pt: SE <sup>1</sup> / <sub>4</sub> NE <sup>1</sup> / <sub>4</sub> Sec. 13, Tl2N, R6E  Pt. SW <sup>1</sup> / <sub>4</sub> NE <sup>1</sup> / <sub>4</sub> Sec. 22-11-7, Town of Merrimac.
KOZAK OSIK, Etal INUTH KOSIK, Etal KOSIK, Etal KOPF LIPSTEIN	Elaine M. Joseph F.  Joseph F.  Joseph F.  Joseph F.  Elaine M. Joseph F.  Elaine M. Joseph F.	Reinhart  Reinhart  Raymond H.  Sandra G.  Truman R.	Louis R. Cernocky, etal State of Wisconsin Department of Highways  Dennis Fjelstad, etux  Dennis Fjelstad, etux  Devils Land Company, Inc.  Devils Land Co, Inc.  Everett R. Kopf, etux  Baraboo Federal Savings and Loan Association  Joseph F. Kosik, etal  Anthony J. Lucin, eta	395810 Satn. 395817 Access Cov 395974 L.Contract 395975 W. Deed 396051 W. Deed 396048 L.Contract 396108 Mortgage 396197 Q.C.Deed 396208 W. Deed	1974 June 6 1974 June 7 1974 June 17 1974 June 17 1974 June 19 1974 June 19 1974 June 24 1974 June 27 1974 June 27 1974 June 28	1:20 P1 8:30 A 9:42 P 9:42 P 10:50 P 4:20 P	282 107 382 M 693 383 M 62 64 383 71 383 M 109 28 PM 320 383 M 221 383	Volume 255 of Mortgages on page 293.  Access Covenant-Indian Heights Plat - See Reco Pt: Lot 7 Blk 12 Vil. Baraboo Old Plat Pt: Lot 7 Blk 12 Vil. Baraboo Old Plat Lot 6 Indian Heights Sub., Tn. Merrimac. Lots 9 & 10 prop. sub. of Indian Heights being Gov. Lot 6, Sec. 10, TlON, R7E, Tn. Merrimac. Pt: NW <sup>1</sup> / <sub>4</sub> Sec. 30, Tl2N, R6E Pt: SE <sup>1</sup> / <sub>4</sub> NE <sup>1</sup> / <sub>4</sub> Sec. 13, Tl2N, R6E Pt. SW <sup>1</sup> / <sub>2</sub> NW <sup>1</sup> / <sub>2</sub> , Sec. 22-11-7, Town of Merrimac. Lot 4 Indian Heights Sub. Tn. Merrimac
KOZAK OSIK, Etal KNUTH KNUTH KOSIK, Etal KOSIK, Etal KOPF KLIPSTEIN KOSIK	Elaine M. Joseph F.  Joseph F.  Joseph F.  Joseph F.  Joseph F.  Elaine M.  Joseph F.	Reinhart  Reinhart  Raymond H.  Sandra G.  Truman R.	Louis R. Cernocky, etal State of Wisconsin Department of Highways  Dennis Fjelstad, etux  Dennis Fjelstad, etux  Devils Land Company, Inc.  Devils Land Co, Inc.  Everett R. Kopf, etux  Baraboo Federal Savings and Loan Association  Joseph F. Kosik, etal.	395810 Satn. 395817 Access Cov 395974 L.Contract 395988 W. Deed 396051 W. Deed 396048 L.Contract 396108 Mortgage 396197 Q.C.Deed 396217 Mortgage	1974 June 6 1974 June 7 1974 June 17 1974 June 17 1974 June 19 1974 June 19 1974 June 24 1974 June 27 1974 June 28 1974 June 28	1:20 P1 8:30 A 9:42 P 9:42 P 10:50 P 4:20 P	282 107 382 M 693 383 M 62 64 383 AM 71 383 AM 109 28 PM 320 383 M 221 383 M 221 383 M 221 383 M 221	Volume 255 of Mortgages on page 293.  Access Covenant-Indian Heights Plat - See Record Pt: Lot 7 Blk 12 Vil. Baraboo Old Plat  Pt: Lot 7 Blk 12 Vil. Baraboo Old Plat  Lot 6 Indian Heights Sub., Tn. Merrimac.  Lots 9 & 10 prop. sub. of Indian Heights being Gov. Lot 6, Sec. 10, Tlon, R7E, Tn. Merrimac.  Pt: NW <sup>1</sup> / <sub>4</sub> Sec. 30, Tl2n, R6E  Pt: SE <sup>1</sup> / <sub>4</sub> NE <sup>1</sup> / <sub>4</sub> Sec. 13, Tl2n, R6E  Pt. SW <sup>2</sup> / <sub>4</sub> W <sup>2</sup> / <sub>4</sub> , Sec. 22-11-7, Town of Merrimac.  Lot 1 Blk 2 Friede's Add. City Reedshurg
KOZAK OSIK, Etal KNUTH KNUTH KOSIK, Etal KOSIK, Etal KOPF KLIPSTEIN KOSIK	Elaine M. Joseph F.  Joseph F.  Joseph F.  Joseph F.  Elaine M. Joseph F.  Elaine M. Joseph F.  Judith K.	Reinhart  Reinhart  Raymond H.  Sandra G.  Truman R.	Louis R. Cernocky, etal State of Wisconsin Department of Highways  Dennis Fjelstad, etux  Dennis Fjelstad, etux  Devils Land Company, Inc.  Devils Land Co, Inc.  Everett R. Kopf, etux  Baraboo Federal Savings and Loan Association  Joseph F. Kosik, etal  Anthony J. Lucin, eta  Baraboo Federal Savings	395810 Satn. 395817 Access Cov 395974 L.Contract 395975 W. Deed 396051 W. Deed 396048 L.Contract 396108 Mortgage 396197 Q.C.Deed 396217 Mortgage 396511 Q.C.Deed	1974 June 6 1974 June 17 1974 June 17 1974 June 17 1974 June 19 1974 June 19 1974 June 24 1974 June 28 1974 June 28 1974 June 28 1974 June 28	1:20 Pi 8:30 Ai 9:42 Pi 9:42 Pi 10:50 Pi 4:20 Ii 3:28 Ii 1:15 10:27 Ai 9:27 Ai	282 107 382 M 693 383 M 62 64 383 AM 71 383 AM 109 28 PM 320 383 M 221 383 M 221 383 M 221 383 M 221	Volume 255 of Mortgages on page 293.  Access Covenant-Indian Heights Plat - See Record Pt: Lot 7 Blk 12 Vil. Baraboo Old Plat  Pt: Lot 7 Blk 12 Vil. Baraboo Old Plat  Lot 6 Indian Heights Sub., Tn. Merrimac.  Lots 9 & 10 prop. sub. of Indian Heights being Gov. Lot 6, Sec. 10, Tlon, R7E, Tn. Merrimac.  Pt: NW <sup>1</sup> / <sub>4</sub> Sec. 30, Tl2n, R6E  Pt: SE <sup>1</sup> / <sub>4</sub> NE <sup>1</sup> / <sub>4</sub> Sec. 13, Tl2n, R6E  Pt. SW <sup>2</sup> / <sub>4</sub> W <sup>2</sup> / <sub>4</sub> , Sec. 22-11-7, Town of Merrimac.  Lot 1 Blk 2 Friede's Add. City Reedshurg
COZAK COSIK, Etal COUTH COUTH COSIK, Etal COSIK, Etal COPF CLIPSTEIN COSIK COSIK COSIK COSIK	Elaine M. Joseph F.  Joseph F.  Joseph F.  Joseph F.  Elaine M. Joseph F.  Elaine M. Joseph F.  Judith K. David H.  Kazimierz	Reinhart  Reinhart  Raymond H.  Sandra G.  Truman R.	Louis R. Cernocky, etal State of Wisconsin Department of Highways  Dennis Fjelstad, etux  Dennis Fjelstad, etux  Devils Land Company, Inc.  Devils Land Co, Inc.  Everett R. Kopf, etux  Baraboo Federal Savings and Loan Association  Joseph F. Kosik, etal  Anthony J. Lucin, etal  Baraboo Federal Savings and Loan Association  Helga Klejman	395810 Satn. 395817 Access Cov 395974 L.Contract 395975 W. Deed 396051 W. Deed 396048 L.Contract 396108 Mortgage 396197 Q.C.Deed 396217 Mortgage 396511 Q.C.Deed 396512	1974 June 6 1974 June 7 1974 June 17 1974 June 17 1974 June 19 1974 June 19 1974 June 24 1974 June 28 1974 June 28 1974 June 28 1974 June 28 1974 June 28 1974 June 28 1974 June 28	1:20 Pi 8:30 Ai 9:42 Pi 9:42 Pi 10:50 Pi 4:20 Pi 10:50 Pi 10:50 Pi 4:20 Pi 4:20 Pi 4:20 Pi 4:20 Pi 4:20 Pi 4:20 Pi 4:20 Pi 4:20 Pi 4:20 Pi 4:20 Pi 4:20 Pi 4:20 Pi 4:20 Pi 4:20 Pi 4:20 Pi 4:20 Pi 1:15 Pi 9:27 Pi 2:50 Pi	282 107 382 M 693 383 M 62 383 M 383 AM 71 383 M 109 PN 320 383 M 221 383 M 221 383 M 221 383 M 221 383 M 221 383 M 221 383 M 221 282 M 282	Volume 255 of Mortgages on page 293.  Access Covenant-Indian Heights Plat - See Reco Pt: Lot 7 Blk 12 Vil. Baraboo Old Plat Pt: Lot 7 Blk 12 Vil. Baraboo Old Plat Lot 6 Indian Heights Sub., Tn. Merrimac. Lots 9 & 10 prop. sub. of Indian Heights being Gov. Lot 6, Sec. 10, TlON, R7E, Tn. Merrimac. Pt: NWH Sec. 30, Tl2N, R6E Pt: SEHNEH Sec. 13, Tl2N, R6E  Pt. SWAWA, Sec. 22-11-7, Town of Merrimac. Lot 1 Blk 2 Friede's Add. City Reedsburg Pt: SEH Frac. NEH Sec. 1, Tl2N, R6E, etc. Pt: SEH Frac. NEH Sec. 1, Tl2N, R6E, etc. Pt: SEH Frac. NEH Sec. 1, Tl2N, R6E, etc.
COZAK  COSIK, Etal  CNUTH  CNUTH  COSIK, Etal  COSIK, Etal  COPF  LIPSTEIN  COSIK  COSIK  COSIK  COEHLER  LEJMAN  LEJMAN	Elaine M. Joseph F.  Joseph F.  Joseph F.  Joseph F.  Elaine M. Joseph F.  Elaine M. Joseph F.  Judith K. David H.	Reinhart Reinhart Raymond H. Sandra G. Truman R.	Louis R. Cernocky, etal State of Wisconsin Department of Highways  Dennis Fjelstad, etux  Dennis Fjelstad, etux  Devils Land Company, Inc.  Devils Land Co, Inc.  Everett R. Kopf, etux  Baraboo Federal Savings and Loan Association  Joseph F. Kosik, etal.  Anthony J. Lucin, eta  Baraboo Federal Savings and Loan Association  Helga Klejman  Erwin Griffith, etux	395810 Satn. 395817 Access Cov 395974 L.Contract 395988 W. Deed 396051 W. Deed 396048 L.Contract 396108 Mortgage 396197 Q.C.Deed 396217 Mortgage 396511 Q.C.Deed 396512 Mortgage 396541	1974 June 6 1974 June 7 1974 June 17 1974 June 17 1974 June 19 1974 June 19 1974 June 24 1974 June 28 1974 June 28 1974 June 28 1974 June 28 1974 June 28 1974 June 28 1974 June 28 1974 June 28 1974 June 28 1974 June 28 1974 June 28 1974 June 28 1974 June 28 1974 June 28 1974 June 28 1974 June 28	1:20 Pf 8:30 Af 9:42 Af 9:42 Af 10:50 Af 1:15 10:27 Af 9:27 Af 2:50 If 3:20 If	282 107 382 M 693 383 M 62 M 383 AM 71 383 AM 109 282 M 383 M 225 282 M 415 383 M 225 282 M 415 383 M 225 M 383 M 225 M 383 M	Volume 255 of Mortgages on page 293.  Access Covenant-Indian Heights Plat - See Reco Pt: Lot 7 Blk 12 Vil. Baraboo Old Plat  Pt: Lot 7 Blk 12 Vil. Baraboo Old Plat  Lot 6 Indian Heights Sub., Tn. Merrimac.  Lots 9 & 10 prop. sub. of Indian Heights being Gov. Lot 6, Sec. 10, TlON, R7E, Tn. Merrimac.  Pt: NWH Sec. 30, Tl2N, R6E  Pt: SEHNEH Sec. 13, Tl2N, R6E  Pt. SWANN, Sec. 22-11-7, Town of Merrimac.  Lot 4 Indian Heights Sub. Tn. Merrimac  Lot 1 Blk 2 Friede's Add. City Reedshurg  Pt: SEH Frac. NEH Sec. 1, Tl2N, R6E, etc. Pt: SEHNEH Sec. 1, Tl2N, R6E, etc. Pt: SEHNEH Sec. 1, Tl2N, R6E, etc. Pt: SEHNEH Sec. 1, Tl2N, R6E, etc. Pt: SEHNEH Sec. 1, Tl2N, R6E, etc. Pt: SEHNEH Sec. 1, Tl2N, R6E, etc. Pt: SEHNEH Sec. 1, Tl2N, R6E, etc. Pt: SEHNEH Sec. 1, Tl2N, R6E, etc.
COZAK  COSIK, Etal  NUTH  COSIK, Etal  COSIK, Etal  COPF  LIPSTEIN  COSIK  SIK  COEHLER  EJMAN  EJMAN	Elaine M. Joseph F.  Joseph F.  Joseph F.  Joseph F.  Elaine M. Joseph F.  Elaine M. Joseph F.  Judith K. David H.  Kazimierz  Helga	Reinhart  Reinhart  Raymond H.  Sandra G.  Truman R.	Louis R. Cernocky, etal State of Wisconsin Department of Highways  Dennis Fjelstad, etux  Dennis Fjelstad, etux  Devils Land Company, Inc.  Devils Land Co, Inc.  Everett R. Kopf, etux  Baraboo Federal Savings and Loan Association  Joseph F. Kosik, etal.  Anthony J. Lucin, eta  Baraboo Federal Savings and Loan Association  Helga Klejman  Erwin Griffith, etux	395810 Satn. 395817 Access Cov 395974 L.Contract 395988 W. Deed 396051 W. Deed 396048 L.Contract 396108 Mortgage 396197 Q.C.Deed 396217 Mortgage 396511 Q.C.Deed 396512 Mortgage 396512 Tin.Jdgmt.	1974 June 6 1974 June 17 1974 June 17 1974 June 17 1974 June 19 1974 June 19 1974 June 24 1974 June 28 1974 June 28 1974 June 28 1974 June 28 1974 June 28 1974 June 28 1974 July 15 1974 July 15 1974 July 15	1:20 Pi 8:30 Ai 9:42 Pi 9:42 Pi 10:50 Pi 4:20 Pi 10:50 Pi 10:50 Pi 4:20 Pi 4:20 Pi 4:20 Pi 4:20 Pi 4:20 Pi 4:20 Pi 4:20 Pi 4:20 Pi 4:20 Pi 4:20 Pi 4:20 Pi 4:20 Pi 4:20 Pi 4:20 Pi 4:20 Pi 4:20 Pi 1:15 Pi 9:27 Pi 2:50 Pi	282 107 382 M 693 383 M 62 383 M 383 AM 71 383 AM 109 28 282 383 M 221 383 M 225 282 M 415 383 M 225 282 M 415 383 M 427 282 M 546 M 646 M 383 M 427	Volume 255 of Mortgages on page 293.  Access Covenant-Indian Heights Plat - See Reco Pt: Lot 7 Blk 12 Vil. Baraboo Old Plat  Pt: Lot 7 Blk 12 Vil. Baraboo Old Plat  Lot 6 Indian Heights Sub., Tn. Merrimac.  Lots 9 & 10 prop. sub. of Indian Heights being Gov. Lot 6, Sec. 10, TlON, R7E, Tn. Merrimac.  Pt: NWH Sec. 30, Tl2N, R6E  Pt: SEHNEH Sec. 13, Tl2N, R6E  Pt. SWANN, Sec. 22-11-7, Town of Merrimac.  Lot 4 Indian Heights Sub. Tn. Merrimac  Lot 1 Blk 2 Friede's Add. City Reedshurg  Pt: SEH Frac. NEH Sec. 1, Tl2N, R6E, etc.  Pt: SEH Frac. NEH Sec. 1, Tl2N, R6E, etc.  Pt: SEH Frac. NEH Sec. 1, Tl2N, R6E, etc.  Pt: R6E  Lot 7 and NH Lot 6 Block 12 Orig. Plat, Vil.
COZAK  DSIK, Etal  NUTH  NUTH  COSIK, Etal  COPF  LIPSTEIN  COSIK  SIK  COEHLER  EJMAN  EJMAN  COLMORGEN, Estate	Elaine M. Joseph F.  Joseph F.  Joseph F.  Joseph F.  Elaine M. Joseph F.  Elaine M. Joseph F.  Judith K. David H.  Kazimierz	Reinhart Reinhart Raymond H. Sandra G. Truman R.	Louis R. Cernocky, etal State of Wisconsin Department of Highways  Dennis Fjelstad, etux  Dennis Fjelstad, etux  Devils Land Company, Inc.  Devils Land Co, Inc.  Everett R. Kopf, etux  Baraboo Federal Savings and Loan Association  Joseph F. Kosik, etal.  Anthony J. Lucin, eta  Baraboo Federal Savings and Loan Association  Helga Klejman  Erwin Griffith, etux	395810 Satn. 395817 Access Cov 395974 L.Contract 395988 W. Deed 396051 W. Deed 396048 L.Contract 396108 Mortgage 396197 Q.C.Deed 396217 Mortgage 396511 Q.C.Deed 396512 Mortgage 396512 Mortgage 396512 Mortgage 396511 Q.C.Deed 396512 Mortgage 396514 Fin.Jdgmt. 396884 W. Deed	1974 June 6 1974 June 17 1974 June 17 1974 June 17 1974 June 19 1974 June 19 1974 June 24 1974 June 28 1974 June 28 1974 June 28 1974 June 28 1974 June 28 1974 July 15 1974 July 15 1974 July 15 1974 July 16 1974 Aug. 2	1:20 Pf 8:30 Af 9:42 Af 9:42 Af 10:50 Af 1:15 10:27 Af 9:27 Af 2:50 If 3:20 If	282 107 382 693 383 40 64 383 414 383 40 383 40 40 415 383 415 383 427 282 445 449 449 449 449 449 449 449	Volume 255 of Mortgages on page 293.  Access Covenant-Indian Heights Plat - See Reco Pt: Lot 7 Blk 12 Vil. Baraboo Old Plat  Pt: Lot 7 Blk 12 Vil. Baraboo Old Plat  Lot 6 Indian Heights Sub., Tn. Merrimac.  Lots 9 & 10 prop. sub. of Indian Heights being Gov. Lot 6, Sec. 10, TlON, R7E, Tn. Merrimac.  Pt: NWH Sec. 30, Tl2N, R6E  Pt: SEHNEH Sec. 13, Tl2N, R6E  Pt. SWAWA, Sec. 22-11-7, Town of Merrimac.  Lot 1 Blk 2 Friede's Add. City Reedsburg  Pt: SEH Frac. NEH Sec. 1, Tl2N, R6E, etc. Pt: SEH Sec. 1, Tl2N, R6E. Pt: SEHNEH Sec. T12N, R6E  Lot 7 and NH Lot 6 Block 12 Orig. Plat, Vil. Prairie du Sac  Pt: SWHSWH Sec.12,T9N,R6E.
COZAK  COSIK, Etal  NUTH  COSIK, Etal  COSIK, Etal  COPF  LIPSTEIN  COSIK  SIK  COEHLER  LEJMAN  LEJMAN  COLMORGEN, Estate	Elaine M. Joseph F.  Joseph F.  Joseph F.  Joseph F.  Elaine M. Joseph F.  Elaine M. Joseph F.  Judith K. David H.  Kazimierz  Helga	Reinhart Reinhart Raymond H. Sandra G. Truman R.	Louis R. Cernocky, etal State of Wisconsin Department of Highways  Dennis Fjelstad, etux  Dennis Fjelstad, etux  Devils Land Company, Inc.  Devils Land Co, Inc.  Everett R. Kopf, etux  Baraboo Federal Savings and Loan Association  Joseph F. Kosik, etal  Anthony J. Lucin, etal  Baraboo Federal Savings and Loan Association  Helga Klejman  Erwin Griffith, etux  Ruth E. Kolmorgen	395810 Satn. 395817 Access Cov 395974 L.Contract 395988 W. Deed 396051 W. Deed 396048 L.Contract 396108 Mortgage 396197 Q.C.Deed 396217 Mortgage 396511 Q.C.Deed 396512 Mortgage 396512 Tin.Jdgmt.	1974 June 6 1974 June 7 1974 June 17 1974 June 17 1974 June 19 1974 June 19 1974 June 28 1974 June 28 1974 June 28 1974 June 28 1974 July 15 1974 July 15 1974 July 16 1974 July 16 1974 Aug. 2 1974	1:20 Pf 8:30 Af 9:42 f 9:42 f 10:50 f 1:15 10:27 Af 9:27 f 11:30 f 2:50 f 11:57 f	282 107 382 M 693 383 M 62 64 383 M 383 M 109 PN 320 383 M 221 383 M 221 383 M 221 383 M 221 383 M 221 383 M 221 383 M 221 383 M 282 M 383 M 29 383 M 383	Volume 255 of Mortgages on page 293.  Access Covenant-Indian Heights Plat - See Record Pt: Lot 7 Blk 12 Vil. Baraboo Old Plat  Pt: Lot 7 Blk 12 Vil. Baraboo Old Plat  Lot 6 Indian Heights Sub., Tn. Merrimac.  Lots 9 & 10 prop. sub. of Indian Heights being Gov. Lot 6, Sec. 10, TlON, R7E, Tn. Merrimac.  Pt: NW¼ Sec. 30, Tl2N, R6E  Pt: SE¼NE¼ Sec. 13, Tl2N, R6E  Pt. Sw²Nw²z, Sec. 22-ll-7, Town of Merrimac.  Lot 4 Indian Heights Sub. Tn. Merrimac  Lot 1 Blk 2 Friede's Add. City Reedshurg  Pt: SE¼ Frac. NE¼ Sec. 1, Tl2N, R6E, etc.  Pt: SE¼NE¼ Sec. 1, Tl2N, R6E. Pt: SE¼NE¼ Sec.  Tl2N, R6E  Lot 7 and N½ Lot 6 Block 12 Orig. Plat, Vil.  Prairie du Sac  Pt: SW¼SW¼ Sec.12,T9N,R6E.
COZAK COSIK, Etal COUTH COUTH COSIK, Etal COSIK, Etal COPF CLIPSTEIN COSIK COS	Elaine M. Joseph F.  Joseph F.  Joseph F.  Joseph F.  Elaine M. Joseph F.  Elaine M. Joseph F.  Judith K. David H.  Kazimierz  Helga	Reinhart Reinhart Raymond H. Sandra G. Truman R.  Marvin A.	Louis R. Cernocky, etal State of Wisconsin Department of Highways  Dennis Fjelstad, etux  Dennis Fjelstad, etux  Devils Land Company, Inc.  Devils Land Co, Inc.  Everett R. Kopf, etux  Baraboo Federal Savings and Loan Association  Joseph F. Kosik, etal  Anthony J. Lucin, eta  Baraboo Federal Savings and Loan Association  Helga Klejman  Erwin Griffith, etux  Ruth E. Kolmorgen  Paul J. Patterson, etux  Teachers Resort, Inc.	395810 Satn. 395817 Access Cov 395974 L.Contract 395975 W. Deed 396051 W. Deed 396048 L.Contract 396108 Mortgage 396197 Q.C.Deed 396217 Mortgage 396511 Q.C.Deed 396512 Mortgage 396541 Fin.Jdgmt. 396884 W. Deed 396912 Q.C.Deed 396913	1974 June 6 1974 June 7 1974 June 17 1974 June 17 1974 June 19 1974 June 19 1974 June 24 1974 June 28 1974 June 28 1974 June 28 1974 July 15 1974 July 15 1974 July 15 1974 Aug. 2 1974 Aug. 5 1974 Aug. 5	1:20 Pf 8:30 A 9:42	282 107 382 M 693 383 M 62 64 383 71 383 M 109 282 M 383 M 221 383 M 221 383 M 225 M 282 M 415 383 M 282 M 415 383 M 427 282 M 383 M 427 282 M 383 M 415 383 M 427 282 M 383 M 710 383 M 383	Volume 255 of Mortgages on page 293.  Access Covenant-Indian Heights Plat - See Reco Pt: Lot 7 Blk 12 Vil. Baraboo Old Plat Pt: Lot 7 Blk 12 Vil. Baraboo Old Plat Lot 6 Indian Heights Sub., Tn. Merrimac. Lots 9 & 10 prop. sub. of Indian Heights being Gov. Lot 6, Sec. 10, TlON, R7E, Tn. Merrimac. Pt: NWH Sec. 30, Tl2N, R6E Pt: SEHNEH Sec. 13, Tl2N, R6E Pt. SWAWA, Sec. 22-11-7, Town of Merrimac. Lot 4 Indian Heights Sub. Tn. Merrimac Lot 1 Blk 2 Friede's Add. City Reedshurg Pt: SEH Frac. NEH Sec. 1, Tl2N, R6E, etc. Pt: SEHNEH Sec. 1, Tl2N, R6E. Pt: SEHNEH Sec. Tl2N, R6E Lot 7 and N2 Lot 6 Block 12 Orig. Plat, Vil. Prairie du Sac Pt: SWHSWH Sec.12,T9N,R6E. Land in Lake Delton, See Record.
KOZAK OSIK, Etal KNUTH KNUTH KOSIK, Etal KOSIK, Etal KOPF KLIPSTEIN KOSIK OSIK OSIK COEHLER LEJMAN LEJMAN KOLMORGEN, Estate KOPF KNOTT, Etal	Elaine M. Joseph F.  Joseph F.  Joseph F.  Joseph F.  Elaine M. Joseph F.  Elaine M. Joseph F.  Judith K. David H.  Kazimierz  Helga	Reinhart  Reinhart  Raymond H. Sandra G. Truman R.  Marvin A.  M. Earl Sandra G.	Louis R. Cernocky, etal State of Wisconsin Department of Highways  Dennis Fjelstad, etux  Dennis Fjelstad, etux  Devils Land Company, Inc.  Devils Land Co, Inc.  Everett R. Kopf, etux Baraboo Federal Savings and Loan Association  Joseph F. Kosik, etal.  Anthony J. Lucin, etal Baraboo Federal Savings and Loan Association  Helga Klejman  Erwin Griffith, etux  Ruth E. Kolmorgen  Paul J. Patterson, etux  Teacher's Resort, Inc.  Baraboo Federal Savings	395810 Satn. 395817 Access Cov 395974 L.Contract 395988 W. Deed 396051 W. Deed 396048 L.Contract 396108 Mortgage 396197 Q.C.Deed 396217 Mortgage 396511 Q.C.Deed 396512 Mortgage 396512 Fin.Jdgmt. 396884 W. Deed 396912 Q.C.Deed 396913 Assign.L.C. 396984	1974 June 6 1974 June 7 1974 June 17 1974 June 17 1974 June 19 1974 June 24 1974 June 28 1974 June 28 1974 June 28 1974 June 28 1974 July 15 1974 July 15 1974 July 15 1974 Aug. 5 1974 Aug. 5 1974 Aug. 5 1974	1:20 Pf 8:30 Af 9:42 f 9:42 f 10:50 f 4:20 f 3:28 f 1:15 10:27 Af 11:30 f 2:50 f 11:57 f 11:52 Af 10:30 Af 10:30 Af	282 107 382 M 693 383 64 383 71 383 M 114 383 M 221 383 M 221 383 M 225 M 282 M 282 M 383 M 29 M 383 M 29 M 383 M 427 282 M 415 383 M 427 282 M 383 M 710 383 M 383 M 383 M 221 383 M 221 383 M 221 383 M 221 383 M 225 M 383 M 221 383 M 282 M 383 M 282 M 383 M 282 M 383 M 282 M 383 M 282 M 383 M 282 M 383 M 282 M 383 M 282 M 383 M 282 M 383 M 282 M 383 M 282 M 383 M 282 M 383 M 710 383 M 711 283	Volume 255 of Mortgages on page 293.  Access Covenant-Indian Heights Plat - See Record.  Pt: Lot 7 Blk 12 Vil. Baraboo Old Plat  Pt: Lot 7 Blk 12 Vil. Baraboo Old Plat  Lot 6 Indian Heights Sub., Tn. Merrimac.  Lots 9 & 10 prop. sub. of Indian Heights being Gov. Lot 6, Sec. 10, TlON, R7E, Tn. Merrimac.  Pt: NW¼ Sec. 30, Tl2N, R6E  Pt: SE¼NE¼ Sec. 13, Tl2N, R6E  Pt. SW¼N¼, Sec. 22-11-7, Town of Merrimac.  Lot ¼ Indian Heights Sub. Tn. Merrimac.  Lot ¼ Indian Heights Sub. Tn. Merrimac  Lot 1 Blk 2 Friede's Add. City Reedshurg  Pt: SE¼ Frac. NE¼ Sec. 1, Tl2N, R6E, etc.  Pt: SE¼NE¼ Sec. 1, Tl2N, R6E, Pt: SE¼NE¼ Sec.  Tl2N, R6E  Lot 7 and N½ Lot 6 Block 12 Orig. Plat, Vil.  Prairie du Sac  Pt: SW¼SW¼ Sec.12,T9N,R6E.  Land in Lake Delton, See Record.  Assigns Vol. 368 of Deeds on page 152.
KOZAK OSIK, Etal KNUTH KNUTH KOSIK, Etal KOSIK, Etal KOPF KLIPSTEIN KOSIK OSIK OSIK COEHLER LEJMAN LEJMAN KOLMORGEN, Estate KOPF KNOTT, Etal	Elaine M. Joseph F.  Joseph F.  Joseph F.  Joseph F.  Elaine M. Joseph F.  Judith K. David H.  Kazimierz  Helga  Elaine K. Everett R.	Reinhart  Reinhart  Raymond H. Sandra G. Truman R.  Marvin A.  M. Earl Sandra G.	Louis R. Cernocky, etal State of Wisconsin Department of Highways  Dennis Fjelstad, etux  Dennis Fjelstad, etux  Devils Land Company, Inc.  Devils Land Co, Inc.  Everett R. Kopf, etux  Baraboo Federal Savings and Loan Association  Joseph F. Kosik, etal  Anthony J. Lucin, etal  Baraboo Federal Savings and Loan Association  Helga Klejman  Erwin Griffith, etux  Ruth E. Kolmorgen  Paul J. Patterson, etux  Teacher's Resort, Inc.  Teacher's Resort, Inc.	395810 Satn. 395817 Access Cov 395974 L.Contract 395988 W. Deed 396051 W. Deed 396048 L.Contract 396108 Mortgage 396197 Q.C.Deed 396217 Mortgage 396511 Q.C.Deed 396512 Mortgage 396512 Fin.Jdgmt. 396884 W. Deed 396912 Q.C.Deed 396913 Assign.L.C. 396984 Mortgage	1974 June 6 1974 June 7 1974 June 17 1974 June 17 1974 June 19 1974 June 24 1974 June 28 1974 June 28 1974 June 28 1974 June 28 1974 July 15 1974 July 15 1974 July 15 1974 Aug. 5 1974 Aug. 5 1974 Aug. 5 1974	1:20 Pf 8:30 A 9:42	282 107 382 M 693 383 64 383 71 383 M 114 383 M 221 383 M 221 383 M 225 M 282 M 282 M 383 M 29 M 383 M 29 M 383 M 427 282 M 415 383 M 427 282 M 383 M 710 383 M 383 M 383 M 221 383 M 221 383 M 221 383 M 221 383 M 225 M 383 M 221 383 M 282 M 383 M 282 M 383 M 282 M 383 M 282 M 383 M 282 M 383 M 282 M 383 M 282 M 383 M 282 M 383 M 282 M 383 M 282 M 383 M 282 M 383 M 282 M 383 M 710 383 M 711 283	Volume 255 of Mortgages on page 293.  Access Covenant-Indian Heights Plat - See Reco Pt: Lot 7 Blk 12 Vil. Baraboo Old Plat  Pt: Lot 7 Blk 12 Vil. Baraboo Old Plat Lot 6 Indian Heights Sub., Tn. Merrimac.  Lots 9 & 10 prop. sub. of Indian Heights being Gov. Lot 6, Sec. 10, TlON, R7E, Tn. Merrimac.  Pt: NW\(\frac{1}{4}\) Sec. 30, Tl2N, R6E  Pt: SE\(\frac{1}{4}\) NEC. 13, Tl2N, R6E  Pt. SW\(\frac{1}{2}\) NEC. 13, Tl2N, R6E  Lot 1 Blk 2 Friede's Add. City Reedshurg  Pt: SE\(\frac{1}{4}\) NEC. 1, Tl2N, R6E, etc. Pt: SE\(\frac{1}{4}\) NEC. 1, Tl2N, R6E, etc. Pt: SE\(\frac{1}{4}\) NEC. 1, Tl2N, R6E, Pt: SE\(\frac{1}{4}\) NEC.  T12N, R6E  Lot 7 and N\(\frac{1}{2}\) Lot 6 Block 12 Orig. Plat, Vil. Prairie du Sac  Pt: SW\(\frac{1}{4}\) Sec.12,T9N,R6E.  Land in Lake Delton, See Record.  Assigns Vol. 368 of Deeds on page 152.  Pt: SE\(\frac{1}{4}\) NE\(\frac{1}{4}\) Sec. 13, Tl2N, R6E
KOZAK  COSIK, Etal  KNUTH  KNUTH  KOSIK, Etal  KOSIK, Etal  KOPF  KLIPSTEIN  KOSIK  COSIK  COSIK  KOEHLER  LEJMAN  LEJMAN  KOLMORGEN, Estate  KOPF  KNOTT, Etal  LIPSTEIN	Elaine M. Joseph F.  Joseph F.  Joseph F.  Joseph F.  Elaine M. Joseph F.  Elaine M. Joseph F.  Judith K. David H.  Kazimierz  Helga	Reinhart  Reinhart  Raymond H. Sandra G. Truman R.  M. Earl Sandra G. Truman R.	Louis R. Cernocky, etal State of Wisconsin Department of Highways  Dennis Fjelstad, etux  Dennis Fjelstad, etux  Devils Land Company, Inc.  Devils Land Co, Inc.  Everett R. Kopf, etux Baraboo Federal Savings and Loan Association  Joseph F. Kosik, etal.  Anthony J. Lucin, etal Baraboo Federal Savings and Loan Association  Helga Klejman  Erwin Griffith, etux  Ruth E. Kolmorgen  Paul J. Patterson, etux  Teacher's Resort, Inc.  Baraboo Federal Savings	395810 Satn. 395817 Access Cov 395974 L.Contract 395975 W. Deed 396051 W. Deed 396051 W. Deed 396108 Mortgage 396197 Q.C.Deed 396217 Mortgage 396511 Q.C.Deed 396512 Mortgage 396512 Mortgage 396512 Fin.Jdgmt. 396884 W. Deed 396912 Q.C.Deed 396913 Assign.L.C. 396984 Mortgage 397163 W. Deed	1974 June 6 1974 June 17 1974 June 17 1974 June 17 1974 June 19 1974 June 19 1974 June 24 1974 June 28 1974 June 28 1974 July 15 1974 July 15 1974 July 16 1974 Aug. 2 1974 Aug. 5 1974 Aug. 5 1974 Aug. 19	1:20 Pf 8:30 Af 9:42 f 9:42 f 10:50 f 4:20 f 3:28 f 1:15 10:27 Af 11:30 f 2:50 f 11:57 f 11:52 Af 10:30 Af 10:30 Af	282 107 382 M 693 383 M 62 M 383 M 383 M 109 PM 383 M 221 383 M 221 383 M 221 383 M 221 383 M 221 383 M 282 M 383 M 384 M 129	Volume 255 of Mortgages on page 293.  Access Covenant-Indian Heights Plat - See Reco Pt: Lot 7 Blk 12 Vil. Baraboo Old Plat  Pt: Lot 7 Blk 12 Vil. Baraboo Old Plat  Lot 6 Indian Heights Sub., Tn. Merrimac.  Lots 9 & 10 prop. sub. of Indian Heights being Gov. Lot 6, Sec. 10, TlON, R7E, Tn. Merrimac.  Pt: NWH Sec. 30, Tl2N, R6E  Pt: SEHNEH Sec. 13, Tl2N, R6E  Pt. SWHW Sec. 22-11-7, Town of Merrimac.  Lot 1 Blk 2 Friede's Add. City Reedshurg  Pt: SEH Frac. NEH Sec. 1, Tl2N, R6E, etc. Pt: SEH Frac. NEH Sec. 1, Tl2N, R6E, etc. Pt: SEH Frac. NEH Sec. 1, Tl2N, R6E, etc. Pt: SEH SEL Sec. 1, Tl2N, R6E.  Lot 7 and N1 Lot 6 Block 12 Orig. Plat, Vil. Prairie du Sac  Pt: SWHSWH Sec. 12, T9N, R6E.  Land in Lake Delton, See Record.  Assigns Vol. 368 of Deeds on page 152.  Pt: SEHNEH Sec. 13, Tl2N, R6E
KOZAK  COSIK, Etal  KNUTH  KNUTH  KOSIK, Etal  KOSIK, Etal  KOPF  KLIPSTEIN  KOSIK  COSIK  COSIK  COSIK  COSIK  COSIK  COSIK  KOEHLER  LEJMAN  LEJMAN  KOIMORGEN, Estate  KOPF  KNOTT, Etal  LIPSTEIN  KOPF  KLIPSTEIN	Elaine M. Joseph F.  Joseph F.  Joseph F.  Joseph F.  Elaine M. Joseph F.  Judith K. David H.  Kazimierz  Helga  Elaine K. Everett R.	Reinhart  Reinhart  Raymond H. Sandra G. Truman R.  M. Earl Sandra G. Truman R.	Louis R. Cernocky, etal State of Wisconsin Department of Highways  Dennis Fjelstad, etux  Dennis Fjelstad, etux  Devils Land Company, Inc.  Devils Land Co, Inc.  Everett R. Kopf, etux  Baraboo Federal Savings and Loan Association  Joseph F. Kosik, etal  Anthony J. Lucin, eta  Baraboo Federal Savings and Loan Association  Helga Klejman  Erwin Griffith, etux  Ruth E. Kolmorgen  Paul J. Patterson, etux  Teacher's Resort, Inc.  Baraboo Federal Savings and Loan Association  Durlin W. Astle	395810 Satn. 395817 Access Cov 395974 L.Contract 395975 W. Deed 396051 W. Deed 396051 W. Deed 396108 Mortgage 396197 Q.C.Deed 396217 Mortgage 396511 Q.C.Deed 396512 Mortgage 396512 Mortgage 396512 Fin.Jdgmt. 396884 W. Deed 396912 Q.C.Deed 396913 Assign.L.C. 396984 Mortgage 397163 W. Deed 397213	1974 June 6 1974 June 17 1974 June 17 1974 June 17 1974 June 19 1974 June 19 1974 June 28 1974 June 28 1974 June 28 1974 July 15 1974 July 15 1974 July 15 1974 Aug. 2 1974 Aug. 5 1974 Aug. 5 1974 Aug. 19 1974 Aug. 19 1974 Aug. 19 1974 Aug. 19	1:20 Pf 8:30 Af 9:42 Pf 9:42 Pf 10:50 Pf 1:20 If 3:28 If 1:15 Pf 10:27 Af 9:27 Pf 11:30 Pf 11:57 Pf 11:52 Pf 10:30 Af 10:30 Af 1:15 If	282 107 382 4 693 383 4 693 383 4 64 383 4 114 383 4 109 282 383 221 383 221 383 427 282 415 415 415 415 415 415 415 415	Volume 255 of Mortgages on page 293.  Access Covenant-Indian Heights Plat - See Record.  Pt: Lot 7 Blk 12 Vil. Baraboo Old Plat  Pt: Lot 7 Blk 12 Vil. Baraboo Old Plat  Lot 6 Indian Heights Sub., Tn. Merrimac.  Lots 9 & 10 prop. sub. of Indian Heights being Gov. Lot 6, Sec. 10, Tlon, R7E, Tn. Merrimac.  Pt: NWH Sec. 30, Tl2N, R6E  Pt: SEHNEH Sec. 13, Tl2N, R6E  Pt. SWHOW, Sec. 22-11-7, Town of Merrimac.  Lot 4 Indian Heights Sub. Tn. Merrimac.  Lot 4 Indian Heights Sub. Tn. Merrimac.  Lot 1 Blk 2 Friede's Add. City Reedshurg  Pt: SEHNEH Sec. 1, Tl2N, R6E, etc.  Pt: SEHNEH Sec. 1, Tl2N, R6E, etc.  Pt: Nac Ne Lot 6 Block 12 Orig. Plat, Vil.  Prairie du Sac  Pt: SWHSWH Sec.12, TON, R6E.  Land in Lake Delton, See Record.  Assigns Vol. 368 of Deeds on page 152.  Pt: SEHNEH Sec. 13, Tl2N, R6E  Pt: SWHSWH Sec. 12, TON, R6E
KOZAK  COSIK, Etal  KNUTH  KNUTH  KOSIK, Etal  KOPF  KLIPSTEIN  KOSIK  DSIK  KOEHLER  LEJMAN  LEJMAN  KOLMORGEN, Estate  KOPF  KNOTT, Etal  LIPSTEIN  KOPF	Elaine M. Joseph F.  Joseph F.  Joseph F.  Joseph F.  Elaine M. Joseph F.  Elaine M. Joseph F.  Audith K. David H.  Kazimierz  Helga  Elaine K. Everett R.	Reinhart  Reinhart  Raymond H. Sandra G. Truman R.  M. Earl Sandra G. Truman R.	Louis R. Cernocky, etal State of Wisconsin Department of Highways  Dennis Fjelstad, etux  Dennis Fjelstad, etux  Devils Land Company, Inc.  Devils Land Co, Inc.  Everett R. Kopf, etux  Baraboo Federal Savings and Loan Association  Joseph F. Kosik, etal  Anthony J. Lucin, eta  Baraboo Federal Savings and Loan Association  Helga Klejman  Erwin Griffith, etux  Ruth E. Kolmorgen  Paul J. Patterson, etux  Teacher's Resort, Inc.  Baraboo Federal Savings and Loan Association  Durlin W. Astle	395810 Satn. 395817 Access Cov 395974 L.Contract 395975 W. Deed 396051 W. Deed 396051 W. Deed 396108 Mortgage 396197 Q.C.Deed 396217 Mortgage 396511 Q.C.Deed 396512 Mortgage 396512 Mortgage 396511 Fin.Jdgmt. 396884 W. Deed 396912 Q.C.Deed 396913 Assign.L.C. 396984 Mortgage 397163 W. Deed 397213 nk Mortgage 397247	1974 June 6 1974 June 17 1974 June 17 1974 June 17 1974 June 19 1974 June 19 1974 June 24 1974 June 28 1974 June 28 1974 July 15 1974 July 15 1974 July 15 1974 Aug. 2 1974 Aug. 5 1974 Aug. 5 1974 Aug. 19 1974 Aug. 19 1974 Aug. 19 1974	1:20 Pf 8:30 Af 9:42	282 M 107 382 M 693 383 M 62 M 383 M 383 M 114 383 M 109 282 M 383 M 221 M 383 M 225 M 383 M 225 M 383 M 415 383 M 427 282 M 383 M 415 383 M 427 282 M 383 M 271 383 M 383 M 282 M 383 M 225 M 282 M 383 M 225 M 282 M 383 M 225 M 282 M 383 M 225 M 282 M 383 M 225 M 282 M 383 M 282 M 383 M 282 M 383 M 282 M 383 M 282 M 383 M 282 M 383 M 282 M 383 M 282 M 383 M 282 M 383 M 282 M 383 M 282 M 383 M 282 M 383 M 282 M 383 M 286 M 383 M 286 M 383 M 286 M 383 M 286 M 383 M 286 M 383 M 286 M 383 M 286 M 383 M 286 M 383 M 286 M 383 M 286 M 383 M 286 M 383 M 286 M 383 M 286 M 383 M 286 M 383 M 286 M 383 M 286 M 383 M 286 M 386 M 386 M 386 M 387 M 386 M	Volume 255 of Mortgages on page 293.  Access Covenant-Indian Heights Plat - See Record Pt: Lot 7 Blk 12 Vil. Baraboo Old Plat  Pt: Lot 7 Blk 12 Vil. Baraboo Old Plat  Pt: Lot 7 Blk 12 Vil. Baraboo Old Plat  Lot 6 Indian Heights Sub., Tn. Merrimac.  Lots 9 & 10 prop. sub. of Indian Heights being Gov. Lot 6, Sec. 10, TlON, R7E, Tn. Merrimac.  Pt: NWH Sec. 30, Tl2N, R6E  Pt: SEHNEH Sec. 13, Tl2N, R6E  Pt. SWHW, Sec. 22-11-7, Town of Merrimac.  Lot 4 Indian Heights Sub. Tn. Merrimac.  Lot 1 Blk 2 Friede's Add. City Reedshurg  Pt: SEH Frac. NEH Sec. 1, Tl2N, R6E, etc.  Pt: SEHNEH Sec. 1, Tl2N, R6E. Pt: SEHNEH Sec. 1  Tl2N, R6E  Lot 7 and NH Lot 6 Block 12 Orig. Plat, Vil. Prairie du Sac  Pt: SWHSWH Sec.12, T9N, R6E.  Land in Lake Delton, See Record.  Assigns Vol. 368 of Deeds on page 152.  Pt: SEHNEH Sec. 13, Tl2N, R6E  Pt: SEHNEH Sec. 12, T9N, R6E



24-L LOCATE NAME BY REFERENCE TO KEYTABLE IN FRONT OF THIS SECTION GRANTOR DATE OF RECEPTION NO OF INSTRUMENT ROOK **GRANTEE** DESCRIPTION OF LANDS GIVEN NAMES A TO K KIND OF INSTRUMENT GIVEN NAMES L TO Z 2. PAGE SURNAME 1974 Lot 16, Yellow Thunder Valley Sub. 397640 38<u>4</u> 488 KLICKER 16 1:55 PM Daniel F. The lma Chester E. Busse, etux W.Deed Sep. Town of Delton. 397946 384 1974 W. Deed \_3\_| 1:32 PM 734 Lot 47 Yellow Thunder Valley, Tn. Delton Chester E. Busse, etux Oct. KLICKER Daniel F. Thelma 398148 1974 385 Joseph F. W. Deed KOSIK, Etal 18 9:30 175 Devils Land Co., Inc. Oct. Lot 12, Indian Heights Sub., Town of Merrimac. 398189 1974 385 KLICKER Chester E. Busse, etu W.Deed 21 10:47 229 Lot 21 Yellow Thunder Valley Sub., Tn. Delton. Thelma Oct. Daniel F. Karla 385 398220 1974 Donald R. 22 250 KLEIST Marvin Roos W. Deed Oct. 3:50 Lot 2 Blk 15 Orig. Plat Vil. Sauk City Lots 9,10,11 Pt: Lot 12 Block 26 Turner and Grubb Karla J. 398222 1974 22 Add. Vil. Sauk City Lots 9, 10, 11 and Pt: Lot 12 Block 26 Turner and KLEIST Donald R. Bank of Prairie du Sac Mortgage 3:50 284 Karla J. 398223 State of Wisconsin Depart 1974 KLEIST Denald R Grubb's Add. Vil. Sauk City
Pt: N\frac{1}{2}NE\frac{1}{4}NW\frac{1}{4}; Pt: N\frac{1}{4}NW\frac{1}{4}Sec. 2, TlON, R7E. 3:50 ment of Veterans Affairs 22 Mortgage Oct. 284 398428 1974 Donna  $W_{2}^{1}SE_{4}^{1}SW_{4}^{1}Sec. 35, Tlln, R7E$ 2:45 PM KLOCK Conrad The Baraboo National Bank Mortgage Nov 385 398467 1974 Lot 7 & Pt: Lot 8 Blk 1 Simon's Add. Vil. Prairie du NOv . 6 W. Deed 10:38 AM 413 Marian Gerald A. Young, etux Sac. Pt: Assessor's Lot 61 Assessor's Plat Vil. Prairie du Sac KOEHL, Etal Francis 285 398570 1974 United States of America Farmers Home Administration 8:45 11 Pt: SWinEi Sec. 9, Tl2N, R4E, City Reedsburg. Mortgage 13 KOBERSTEIN Edward L. Susan Ann Nov. Inez 285 61 398645 1974 Wisconsin Finance Corporation KLUENDER Henry R. 18 3:05 PM Pt. N-SE4, Sec. 29-12-7. \_\_Mtg. Nov. 398795 385 1974 Donald W. Frisch, etux 27 1:35 PM681 Land in Sec. 6, TllN, R6E KNOOP and Contr. Lena Nov. 386 398898 Jacquelin 1974 KLINGENMEYER 20 Lots 3 & 4 Blk 8 Vil. Ableman now Rock Springs :15 PM Darrell Larry Kissack, etux Land Contr. Dec.5 398897 285 Pt: Lots 19 & 20 Block 2 Remington, Jacobs, Debra D. Baraboo Federal Savings 1974 3:40 Mortgage PM 261 Thomas & Prentice's Re-Sub. City Baraboo KNERZER KennethE. and Loan Association Dec. |5 285 398926 Wisconsin Savings 1974 284 Pt: SELSWL Sec. 3, Tl2N, R4E 8:30 AM Dennis G Marsha <u>and Loan Association</u> Mortgage Dec. 9 KNUTH 285 298 Marie 398947 1974 8:30 10 AM Pt: NW1NE1 Sec. 18, T8N, R4E Ralph E. Bank of Spring Green Mortgage Dec. KOLAN Assigns Vol. 366 of Deeds on page 82. Pt: Wanwi Sec. 398950 197 Howard J. Fair Valley Estates, Inc. 10 8:30 ssign.L.C. KOOP, Etal AMDec. 25 Pt: NE Sec. 26, T9N, R5E 1974 285 399033 Dec. 17 1:07 360 Volume 261 of Mortgages on page 527 KNOOP Lena Donald W. Frisch, etux Satn. PM 399141 285 Baraboo Federal Savings Hazel 1974 432 386 and Loan Association Mortgage 399152 Dec. 1974 26 3:20 PM Note 5 & 6 Blk 17 Vil. West Baraboo form Lyons KLAWITTER Cecil H. Dec. 27 217 Daniel F. Thelma Chester E. Busse, etux W. Deed PMLot 20 Yellow Thunder Valley Sub., Tn. Delton. KLICKER **2**85 399157 1971 Baraboo Federal Savings KONKEL Gust, Jr. Mary Ann 465 Pt: Frac. Lots 1 & 2 Sec. 36, Tlln R7E and Loan Association \_Ded \_10: 05 \_AX Mortgage 30 Production Credit Associa 71171 1975 FILE Rose Marie 6 KOBERSTEIN Durlin tion of Baraboo Fin.St. Jan. 3:15 PMAll farm equip-livestock-crops- Sec. 11 11-12N 7E Volume 5 of Lis Pendens on page 257. Volume 274 Jacquelin 285 546 399316 Satn. 1275 10 1:50 PM Darrell Gerald J. Wentz, etux of Mortgages on page 674 KLINGENMEYER 386 399322 1975 362 Pt:  $NE_{\mu}^{1}NE_{\mu}^{1}$  Sec. 11, T8N, R3E 10 4:22 PMMildred Harold Peck W. Deed KOLLER Jan. 386 399327 1975 364 8:30 ots 17 & 18 Ault's Add. to Lake Virginia, Tn. Excelsior Kathryn C Richard D Hugh Reynolds W. Deed Jan. 13 KOLPIN 285 .399338 1975 Western Federal Savings Philip B. KNOBEL, Etal <u>:</u>560 Pt: Lots 3 & 4 Blk 9 Titus Add. City Reedsburg and Loan Association 13. 10:00 AM Mortgage. Jan. 386 386 Pt: SELNEL & Pt: NELNEL Sec. 32, Pt:SELSEL Sec. 29, Rt: 399353 1975 Jan. 14 8:30 W.Deed ΑM KLINZING, Etal Carl Robert M. Krier, etux Pt:  $SW_{+}^{1}NW_{+}^{1}$  Sec. 33, T9N, R3E etc. 285 Richland Center Federal 399396 1975 Savings and Loan Association Mortgage 16 9:00 AM 592 Pt:  $NW_{4}^{1}SW_{4}^{1}$  &  $NE_{4}^{1}SW_{4}^{1}$  Sec. 29, TlON, R4E Janet B. Rollin J. KOVARS Jan. 386 562 399553 1975 W. Deed 28 KLINGENMEYER Thomas W. Armbruster, etuk Duane L. Mary F. 10:50 AM Jan. Pt: SWHNEH Sec. 21, TllN, R5E, Tn. Freedom SWLSWL; SELSWL; SWLSEL Sec. 35, t9N, R3E; WNNEL 399621 Sec. Mtg. 3 1:15 PM Stephen J. River Valley Farms, Inc. KLEMEN Sec. 2, T8N, R3E w/except., etc. 399660 Mortgage 1975 Feb. 8:30 AM KOZIEL Edward W. Patricia A. The Bank of Poynette Pt: Outlot 42 Assessor's Plat Vil. Merrimac 399840 286 1975 182 Janis E. Land in Sec. 36, TlON, R6E, Vil. Prairie du Sac Bank of Prairie du Sac .R.E.Sec.Agnt.Feb. 218:30 KLAETSCH Lester F. MA. 387 207 Katherine M. Assessors' Lot 131 Assessor's Plat City Reedsburg 400054 W. Deed 10 3:10 PM Harold L. James D. Zimmerman, etux KLEIN being Pt:  $NE_{\mu}^{1}SW_{\mu}^{1}$  Sec. 10, T12N, R4E. 400062 1975 KLINZING, etal Carl Harold J. Levy, etal 11 8:30 AM 210 SWaNWa & NWaSWa, Sec.28-9-3, etc. W.Deed. 400070 Mar. 1975 387 Mildred KOLLER Harold Peck 11 11:40 AM Pt:  $SW_{4}^{\perp}SW_{4}^{\perp}$  Sec. 1, T8N, R3E. Pt:  $SE_{4}^{\perp}SW_{4}^{\perp}$  Sec. 1, T8N, R3E W. Deed Mar. 219 Pt:  $W_{2}^{1}NW_{4}^{1}$  Sec. 33 Pt:  $NE_{4}^{1}NE_{4}^{1}$  Sec. 32 Pt:  $SE_{4}^{1}SE_{4}^{1}$ 400085 1975 W. Deed Mar. 12 9:10 AM Sec. 29, T9N, R3E. Pt:  $NW_{4}^{1}NW_{4}^{1}$  Sec. 33, T9N, R3E. Carl KLINZING, Etal Jack Ketterhagen Arthemise A 400224 1975  $W_{2}^{\frac{1}{2}}NW_{4}^{\frac{1}{4}}$  Sec. 9, T13N, R2E;  $W_{2}^{\frac{1}{2}}SE_{4}^{\frac{1}{2}}NW_{4}^{\frac{1}{4}}$  Sec. 9, T13N, R2E Mar. 21 Harlin H. 3:45 PM State Bank of Wonewoc 451 KLINGE Mortgage Marilyn 400257 286 470 1975 KOZLOWSKI Mar. 25 Walter J. Bank of Wisconsin Dells 8:30 AM N Sec. 13-13-5. Mortgage Vill. Spring Green. 387 400259 1975 Mar. 25 KORBACK, Estate Mary C. 343 387 Nick Korback Cert.Term. 8:30 AM Ez lots 7 & 8, pt. Wz lot 8, Blk. 13, Orig. Plat. 400287 26 2:35 PM SWINWI & WISEINWI Sec. 9, TI3N, R2E, Tn. Woodland .364 KLINGE Harlen J. Jr. Marsheil North-West Telephone Company Esmt. Mar. 400363 1975 W. Deed 2 11:30 AM KLICKER Daniel F. Thelma Chester E. Busse, etux 412 Lot 27. Yellow Thunder Valley, Town of Delton. April 400437 Cons.R.E. Sec. Agmt 400449 1975 286 The Baraboo National BankC KLUGE Clara R. Leonard E N2 Lot 1 Blk 4 Warren's Add. City Baraboo Apr. 1975 611 7 1:27 PM 8:30 8 AM KNOTT (Knotts) Darlene Edward Knott, etux W. Deed Apr. Pt: NWLNEL Sec. 35, Tl3N, R5E, Tn. Dellona 387 400507 Doris 1975 Apr. |10 |2:10 | PM Pt:  $NE_{\mu}^{1}NE_{\mu}^{1}$  &  $NW_{\mu}^{1}NE_{\mu}^{1}$  Sec. 12, TllN, R5E 523 KLEMM Harold Edwin C. Green W. Deed 400597 1975 Volume 368 of Deeds on page 152. Volume 383 of Security Marine M. Earl KNOTT, Etal Deeds on page 711 Bank of Madison 603 ssign.L.C 2:45 -PM Apr 400642 W. Deed 387 628 1975 Apr. 17 Chester E. Busse, etux 4:25 PM KLICKER Daniel F Thelma Lot 12 Yellow Thunder Valley, Tn. Delton. 287 Baraboo Federal Savings Bonnie J. 1975 Apr 400658 and Loan Association Mortgage 21 8:3d AM 6 Pt: NEHNWH Sec. 10, T9N, R5E, Tn Troy KOLMORGEN Harold K.

I -	LOCATE	NAME	BY	REFERENCE	то	KEYTABLE	IN	FRONT	OF THIS	SECTION.

FAULTLESS RECORD INDEX			YTABLE IN FRONT OF THIS SECTION,	·					<u> </u>	(_24-M_)
	RANTOR		GRANTEE	1. NO. OF INSTRUMENT	-		ECEPTIO	. —	1. BOOK	DESCRIPTION OF LANDS
SURNAME	GIVEN NAMES A TO K	GIVEN NAMES L TO Z	CIVITIE	2. KIND OF INSTRUMENT	MONTH	DAY	HOUR	PART OF DAY	2. PAGE	
KNUTH	Esther M.	Wilmer H.	Wilmer H. Knuth, etu	400877 * W. Deed	1975 May		3:40	DM.		Pt: $NE_{\overline{4}}^{1}NE_{\overline{4}}^{1}$ Sec. 36; Pt: $E_{\overline{2}}^{1}NW_{\overline{4}}^{1}NE_{\overline{4}}^{1}$ Sec. 36; $SE_{\overline{4}}^{1}SE_{\overline{4}}^{1}$ ; Pt: $E_{\overline{4}}^{1}/SNE_{\overline{4}}^{1}SE_{\overline{4}}^{1}$  ; Pt: $E_{\overline{4}}^{1}/SNE_{\overline{4}}^{1}SNE_{\overline{4}}^{1}$ ; Pt: $E_{\overline{4}}^{1}/SNE_{\overline{4}}^{1}SNE_{\overline{4}}^{1}$ ; Pt: $E_{\overline{4}}^{1}/SNE_{\overline{4}}^{1}SNE_{\overline{4}}^{1}$ ; Pt: $E_{\overline{4}}^{1}/SNE_{\overline{4}}^{1}SNE_{\overline{4}}^{1}SNE_{\overline{4}}^{1}$ ; Pt: $E_{\overline{4}}^{1}/SNE_{\overline{4}}^{1}SNE_{\overline{4}}$
AND THE PARTY OF A COURT CONTRACTOR METALORISES METALORISES AND THE PROPERTY OF THE PARTY OF THE	ESCHET M.			400939	1975			'	388	The state of the s
KORB, Estate.		Walter R.	Florence L. Korb	Cert.Term. 400940	May 1975		10:20	AM	102 388	Pt: $SW_{\mu}^{1}NE_{\mu}^{1}$ Sec. 18-10-5. Pt: $SE_{\mu}^{1}SW_{\mu}^{1}$ Sec.18-10-5
KORB	Florence		Lois M. Jones	W. Deed 401109	May 1975	6	10:20	AM	103	Pt: SW <sup>1</sup> <sub>4</sub> NE <sup>1</sup> <sub>4</sub> Sec. 18, T1ON, R5E
KLINGENMEYER, Est.	y Per.Rep.	Lawrence R.	David H. Schroeder, etal	Per.Rep.Dee			10:0	D AM		Lot 8 Blk 4 Vil. North Freedom
KOLASA	Barbara		Zdzislaw Kolasa	401103 <b>Q.</b> C.Deed	197 May	5 16	8:30	AM	388 214	Lot 19 Raven Add. to Lake Redstone Sub.
KLUGE		Leonard	Margaret M. Pasko	401151 W.Deed	1975		0:30	ΔМ	388 247	Pt: NE <sup>1</sup> / <sub>4</sub> NE <sup>1</sup> / <sub>4</sub> Sec. 35, Tl2N, R6E.
and the second s	THE MATERIAL PROPERTY OF THE PA	e and a see not and Administration of the Administration and Administr	Production Credit	401175	197	5			388	
KNUTH	Joyce	. Vernon	Association of Baraboo Production Credit	Assign.L. C 73668	1975	[	2:40			Volume 367 of Deeds on page 197 All Livestock-farm equipmilk & proceeds-crops,et
KNUTH	Joyce	Vernon	Association of Baraboo	Fin.St. 401310	May 1975	21	2:40	PM	388	$\frac{1}{4}$ SW $\frac{1}{4}$ Sec.29-13-5.SE $\frac{1}{4}$ NE $\frac{1}{4}$ SW $\frac{1}{4}$ Sec.29-11-5 Lot 1 Cert. Surv. 224 Vol. 2 Cert. Surv. on page 22
KOBZA	Eugene J.	Mary Ann	Blaire L. Weidling, etux			2	8:30	MA		in Pt: $NE_{4}^{1}SW_{4}^{1}$ Sec. 11, T13n, R5E, Tn. Dellona
KOWAL	John George, Hel	en	Michael Papushkewych, et		June		11:40	AM	629	Volume 265 of Mortgages on page 591. Pt: SE <sup>1</sup> <sub>4</sub> SW <sup>1</sup> <sub>4</sub> Sec. 9, T13N, R6E
	Elaine M. Joseph F.		Joseph F. Kosik, etal	401526 Amend.Dec.	1975 June	12	12:50	PM	388 52h	Amended Declaration of Restrictions, lots 1-48 Indi Heights Sub. Town Merrimac, 13 Plats 16, 382 Deed 9
	_	Warr Datain		401536	1975 June		8:3		287	Pt: $SE_{\mu}^{1}NE_{\mu}^{1}$ Sec.19, T13N, R6E
KOZLOWSKI	Donald E.	Mary Patricia	The First National Bank	401631	1975				287	
_KLEMM	Curtis F.	Mary E.	& Trust Company of Baraboo	Mortgage 401677	June 1975		10:1	O_AM	739 388	Pt: $E_{2}^{1}NE_{4}^{1}$ Sec. 24, Tl2N, R6E
KLAUS, Jr., Est. by	Per. Rep.	Richard A.	Charles W. Dyslin, etux	Q.C.Deed		20	10:00	MA		Lot 27 Lazy Acres Sub., Tn. Merrimac Lot 21 Indian Heights Sub. in Gov. Lot 6 Sec. 10
KOSIK, Etal	Joseph F.		Devil's Land Company, Inc.		June	30	10:1	5 AM	676	TION, RYE.
KOZLOWSKI		Marilyn Walter J.	Bank of Wisconsin Dells (	401873 .R.E.Sec.Ag	1975 t.Jul	y .3	8:30	MA.	288 216	N <sup>1</sup> <sub>2</sub> S <sup>1</sup> <sub>2</sub> NW <sup>1</sup> <sub>4</sub> Sec. 13, T13N, R5E .
* ************************************				401961	1975				389	THE THE PERSON NAMED IN TH
KLICKĘR	Daniel F.	Thelma	Chester E. Busse, etux	402016	July 1975 July	9	10:3	D AM	389	Lot 13 Yellow Thunder Valley Sub., Tn. Delton
KLICKER	Daniel F.	Thelma	Grove-Dells, Ltd	W. Deed 402118	July 197	I	0:20	AM	130 389	$SE_{\mu}^{1}NW_{\mu}^{1}$ Sec. 33, T13N, R6E.
KOBZA	Eugene J.	Mary Ann	John E. Nelson, etux	Land Contr.		18	1:42	PM	302 380	Lot 3 of 2 Certified Surveys Page 224
KOSIK, Etal	Joseph F.		Devils Land Company, Inc.	W. Deed	July	29	10:20	ΑM	430	Lot 47 Indian Heights Sub., Tn. Merrimac
KOSIK, Etal	Joseph F.		Devils Land Company, Inc	402281 . W. Deed	1975 July		10:2	O AM		Lot 46 Indian Heights Sub. In. Merrimac
KOERNER	_	Minna	Minna Koerner, etal	402308 Q.C.Deed	1975 July	B0	10:58	AM	389 462	Lots 26 & 27 Lake Wood Park, Sub. Tn. Baraboo. Lots 51,52,67 & 68 First Add. Lake Wood Park Sub.
KOSIK, Etal	Elaine M. Joseph F.	the state of the s	Devil's Land Company	402381 W. Deed	1975 Aug.		11:15	li	389 498	Lot 35 Indian Heights Sub., Tn. Merrimac
	Constance			402506	1975				288	
KOLLER	Duane A.		Bank of Spring Green .	Mortgage 402513	Aug. 1975	12	8:30	AM	623 389	Lot 3 & S <sup>1</sup> / <sub>2</sub> Lot 2 Blk 2 Vil. Spring Green
KOSIK, Etal	Joseph F.		Devils Land Co., Inc.	W. Deed 402524	Aug.		9:45	MA		Lot 8 Indian Heights Sub. In. Merrimac.  Lot 7 Indian Heights Sub. in Gov. Lot 6 Sec. 10,
KOSIK, Etal	Joseph F		Devils Land Co., Inc.	W. Deed	Aug.	12	11:45	AM	613	TION, R7E, Tn. Merrimac
KOZIEL	Edward W.	Patricia A	. Household Finance Corp.	402532 Mortgage	1975 Aug.	13	8:30	AM	288 638	Pt: Outlot 42 Assessor's Plat Vil. Merrimac, etc.
KLOCK'	Donna Conrad		Gary L. Thompson, etux	1,02662	7975	l .			389	Lot 1, Cert. Survey #261, Vol. 2, page 261.
KOEPP		Roger L.	Barbara A. Koepp	402896 Pr. Atty.	Aug. 197		3:15		696 390 137	Power of Attorney-See Record
**************************************	Not service the service of a service of the service			402897	1975				390	
KOEPP	Barbara A. Ethel		Roger L. Koepp	Pr. Atty. 402965	Sept. 1975		3:15_	PM	139 390	Power of Attorney- See Record
KOSACK .	Emanuel		James R. Treptow, etux	W.Deed	Sep.		8:30	MA		Lots 12 & 13, Seymour's Add., City of Reedsburg.
XXXXXXX	XXXXXX	MANAKAKAX	MXXXXXXXXXXXXXXXX	MXXXXXXXXXX	XXXXX	XXX	XXXXXX	XXXX		TXXXXXXXXXXXXXXXXXXXXXXXXXXXXXXXXXXXXX
KLEINERT	Jerry		Robert P. Thompson, etux	403233 W. Deed	1975 Sept	. 22	4:20	PM	390 401	Lots 9 & 10 Blk 22 Turner & Grubb's Add. Sauk City
KOSIK, Etal	Elaine M. Joseph F.	AND COMMENTS IN THE COMMENTS OF	Inter Lakes Building, Inc.	403251 W. Deed	1975 Sept	. 23	11:3	5 AM	11 1	Lot 16 Indian Heights Sub. in Gov. Lot 6 Sec. 10
Person	1 Representat	I I		403261	1975				390	$N_{2}^{1}NE_{4}^{1}$ , Sec. 21; $NE_{4}^{1}NW_{4}^{1}$ , Sec. 21; $SE_{4}^{1}SE_{4}^{1}$ , Sec. 16,
KLINGENMEYER, Estate	υ <b>y</b> /	Lawrence R.	Dale G. Klingenmeyer, etu	403262	1975	;	8:35		289	all 11-5, Town of Freedom. $N_{\frac{1}{2}}^{\frac{1}{2}}$ , Sec. 21; $N_{\frac{1}{4}}^{\frac{1}{4}}$ , Sec. 21; $N_{\frac{1}{4}}^{\frac{1}{4}}$ , Sec. 16,
KLINGENMEYER	Dale G.	Verla E.	The Reedsburg Bank	Mortgage 403315	Sep.	24	8:35	AM	423	all 11-5, Town of Freedom.
KLICKER	Daniel F.	Thelma	Chester E. Busse, etux	W. Deed	Sept	26	4:1	2 PM		Pt: $SE_{\mu}^{1}NE_{\mu}^{1}$ Sec. 33, Tl3N, R6E, Tn. Delton.
KOFAL	Alice C.	The second section of the section of the s	The Baraboo National Bank			t.30	1:45	PM		Power of Attorney-See Record
KORBACK		Nick	Steven K. Ruff, etux	403404 W. Deed	1975 Oct.	2	8:30	AM	390 _530	$E_{\overline{2}}^{1}$ Lots 7 and 8 and Pt: $W_{\overline{2}}^{1}$ of Lot 8 Block 13 Orig. Plat Vil. Spring Green
KOSIK, Etal	Joseph F.		Devils Land Co., Inc.	403440 W. Deed	1975		9:10	1	390	Lot 5 Indian Heights Sub., Tn. Merrimac
	ouseph F.		Western Federal Savings	403446	1975				289	
KNOBEL, Etal		Philip B.	and Loan Association	Mortgage 403527	197	\$	10:00		390	Pt: Lots 3 & 4 Blk 9 Titus Add. City Reedsburg Lots 1,2,4,5,6,10 and 11 Blk.1; Lots 1,4, 20 Blk.2
KLINGENMEYER, Estate	by Per.Rep.	Lawrence R. Nancy A.	Randy D. Klingenmeyer, et				10:10	AM	608 289	Abandoned Plat First Add. to LaRue, etc. Lots 1,2,4,5,6,10,11 Blk 1 & Lots 1,4,20 Blk 2
KLINGENMEYER		Randy D.	The Reedsburg Bank	Mortgage	Oct.		0:10	AM	657	Abandoned Plat First Add. to LaRue.etc.
KLINGENMEYER	en standant lake e e e e e e e e e e e e e e e e e e	Nancy Randy D.	Darrell Klingenmeyer, etal	N	1975 Oct.		10:10	AM	289 659	Lots 1,2,4,5,6,10,11 Blk 1 & Lots 1,4,20 Bk. 2 Abandoned Plat First Add. to LaRue,etc.
-	Don 47-1		William D. Newman, etux	403638 W. Deed_	1975		liero		390	Lot 1 Blk 2 Leiders Add. Vil. North Freedom.
	ce M.,Gary A.		•	403662	0ct.		_4312		290	Pt: Lot 4 and Pt: Lot 5 Blk 3 Leider's Add. Vil. Notth Freedom. Pt: NW4SE4 Sec. 2-11-5
	L.,Alvin W.		The Reedsburg Bank	Mortgage 403756	0ct.	15	3:5	p_PM	391	Pt: Outlot 42 Assessor's Plat Village of Merrimac being Pt: Frac. 5 Sec. 1, TlON, R7E
KOZIEL	Edward W.	Patricia A.	Paul K. Moye	W. Deed	Oct.	20	3:50	PM	1	being Pt: Frac. 5 Sec. 1, TlON, R7E



24-N GRANTOR DATE OF RECEPTION NO. OF INSTRUMENT воок GRANTEE DESCRIPTION OF LANDS PART OF DAY GIVEN NAMES A TO K GIVEN NAMES L TO Z HOUR . PAGE SURNAME 403758 1975 Chester E. Busse, etux KLICKER Daniel F. 2 W. Deed Oct. 20\_ 4:15 PM Lot 7 Yellow Thunder Valley Sub., In. Delton Sharon 403820 391 30 1975 Dennis F. Gruenewald. etux W. Deed 23 9:00 AM Oct. KOPECKY Rodney Lot 6 Blk 5 City Baraboo form. Adams Sharon M. 403839 1975 Pt: Lot 1 Block 2 Moore and Drown's Add. City The Baraboo National Bank KOPECKY Rodney K. Mortgage Oct. 23 2:25 PM Baraboo being Pt:  $NE_{\perp}^{1}SE_{\perp}^{1}$  Sec. 35-12-6 Production **268** 29 1:42 N. Kathleen Credit Association of Baraboo Mortgage PMSWINEL & NWINEL Sec. 3, Tl2N, R5E, etc. KLIPP Eugene W. 391 404023 1975 175 Lot 3 Blk. 1 English Sub. City Baraboo Rolla C. Masonbrink, etux W. Deed PM KOECKERITZ Christina R William H Nov. 404070 197 391 Nov. 4 Lot llIndian Heights Sub., Tn. Merrimac Devils Land Com, Incorporated W. Deed 3:25 PM Joseph F. KOSIK, Etal Michele R. 404113 1975 290 Leonard Edward, Jr. The Baraboo National Bank Mtg. 2:40 PM 417 Pt: NWHNEH Sec. 32, Tl2N, R6E, Tn. Baraboo KLUGE Nov. Constance L. 404299 1975 290. KONICKI James H. The Baraboo National Bank Nov. 17 671 4:00 PM Lot 12, Fox Meadows Sub., Town of Baraboo. Mortgage 404450 1975 391 445 W. Deed Nov. 25 10:25 AM Lot 42 Yellow Thunder Valley Sub., Tn. Delton. KLICKER Daniel F. Chester E. Busse, etux 404526 1975 391 Pt:  $NW_{n}^{1}NW_{n}^{1}$  Sec. 33, T9N, R3E John A. Ketterhagen, etal W. Deed :20 512 KLINZING, ETAL Carl Dec. Lots 1 to 525 incl..and Outlots A & B Plat of Oliver 404628 1975 391 Larry K. Klingenmeyer, etux Per.Rep. 404630 In. Freedom. Pt:  $E_2^1SW_{44}^1$  Sec. 15, TllN, R5E, In. Freedom, Lots 1 to 525 incl. and Dutlots A & B Plat of Oliver Lawrence R. eedDec.8 10:55 AM KLINGENMEYER, Esta by Per. Rep. 1975 Dec. 8 In. Freedom. Pt:  $E_2^1SW_4^1$  Sec. 15, Illn, R5E, In. Freedom Mortgage 10:55 AM KLINGENMEYER Andrea Jean State Bank of Cazenovia 206 Larry K.  $W_{\overline{2}}^{1}SE_{\overline{4}}^{1}SW_{\overline{4}}^{1}Sec.$  35, Tlln, R7E. Pt:  $N_{\overline{2}}^{1}NE_{\overline{4}}^{1}NW_{\overline{4}}^{1}Sec.$  2 404646 1975 Land Contr. Dec. Donna 391 582 8:30 AM TION, R7E, etc. w/except. 9 KLOCK Conrad Edward L. Esch, etux Elaine K. 404663 1975 391 Pt:  $NW_{4}^{1}$  Sec. 30, Tl2N, R6E KOPF Everett R. Everett R. Kopf, etux Q.C.Deed Dec. 9 11:25 AM 595 404672 1975 Ruth 391 10 9:45 600 Lot 5 Plat of Klotz' Sub. Pt: SELSW Sec. 1-9-6 W. Deed KLOTZ Myron G. John E. Ederer, etux Dec. 404797 1975 391 KLINGENMEYER. Est. by Per Rep. Lawrence R. Gary D. Klingenmeyer, etux P.R.Deed E-SE-SW-2. Sec. 28-11-5. Dec. 16 10:15 AM 690. 404798 1975 391 69**1** 391 Lawrence R. P.R. Deed 404802 KLINGENMEYER, Est. by Per. Rep. Duane L. Klingenmeyer, etux Dec. 1975 16 10:15 AM SE4SE4, Sec. 22 & Sw4Sw4, Sec. 23, all 11-5 16 10:55 AM 695  $SE_{4}^{1}NW_{4}^{1} \& S_{2}^{1}NE_{4}^{1} Sec. 16, T12N, R6E$ Lucille W. Deed Dec. Frances J. Frenzel, etal KORY, Etal Lot 1 & 2 Cert. Surv. 295 Vol. 2 Cert. Surv. Page 404852 1975 391 18 1:15 Esther\_M. Wilmer David N. Johnson W. Deed Dec. PM 719 295 in NW HNE Sec. 36, Tl2N, R6E, City Baraboo KNUTH 404944 392 1975 KLIC KER Daniel F. Chester E. Busse, etux 85 W.Deed Dec. 24 10:15 Pt. NE, Sec. 33-13-6, Town of Delto 197 392 213 405129 Lease 5 2:35 PM  $W_2^1 N E_{\perp}^1 \& S E_{\perp}^1 N E_{\perp}^1 Sec. 15, T12N, R6E$ KORY Lawrence G. Edward Kraemer & Sons, In Jan. Pt:  $SE_{4}^{1}NE_{4}^{1}$  Sec. 33, T13N, R6E. Land Contr. Int; in 405237 Cert.Term. 1976 392 311 KLICKER, Estate Thelma R. Daniel F. Klicker 9:05 AM Pt:  $NE_{\frac{1}{4}}^{\frac{1}{2}}$  Sec. 33, T13N, R6E, Tn. Delton. Vol. 362 \$\frac{1}{2}.663\$ Jan. 13 Angeline M. 291 699 405270 1976 9:58 KOEPP Ivan F. AM Volume258 of Mortgages on page 265 Roger L. Koepp, etux Satn. Jan. 392 345 405271 1976 KOEPP ion W.Deed 9:58 AM Pt:  $NW_{4}^{1}SW_{4}^{1}$  Sec. 36, Tl2N, R6E. Roger L. Employee Transfer Corporat: Barbara A Jan. 14 100 405294 1976 8:30 W. Deed Jan. 16 ΑM 12 KOHLER Douglas M. Laurell G. Eleanore C. Little Pt:  $NE_{1}^{1}SE_{2}^{1}$  Sec. 16, T13N, R6E 405388 1976 100 Donna 2:02 PM KLOCK Conrad L. 143 Lot 1 Cert. Surv. 309 in  $NE_{4}^{1}SW_{4}^{1}$  Sec. 36-11-7 Farmers & Citizens Bank Mortgage . 21 Jan. 405584 1976 100 KLINGENMEYER W. Deed Feb. 11:35 AN 422 Darrell R. Thomas W. Armbruster, etux One-half int: SELNEL Sec. 21, TllN, R5E. 405585 1976 Per Rep. Deed Feb. 2 11:35 AM 423 KLINGENMEYER, Est. by Per.Rep . Lawrence R. Thomas W. Armbruster, etuk One-Half int; SETNET Sec. 21, TllN, R5E 405610 100 State of Wisconsin Depart-1976 3|1:10 | PM ment of Natural Resources Option Feb. 470 KOLAR, Etal Dorothy C. Pt:  $SW_{\overline{L}}^{1}NW_{\overline{L}}^{1}$  Sec. 18, TllN, R7E 405676 Appl.Tran. 405681 1976 100 Paul KOLBA, Estate Esther Kolba Feb. volume 130 page 554 1976 Pt: NEuSEu Sec. 11, TllN, R7E, Tn. Greenfield, etc. 9 8:30 KOKESH ! W. Deed. AM 574 Pamela Sue Gerald A. Kokesh, etux Feb 100 An Undivided  $\frac{1}{2}$  int. in: Pt:  $SE_{\frac{1}{4}}^{\frac{1}{4}}NE_{\frac{1}{4}}^{\frac{1}{4}}$  Sec. 36, T12N, R6E, City Baraboo. Pt:  $SE_{\frac{1}{4}}^{\frac{1}{4}}NE_{\frac{1}{4}}^{\frac{1}{4}}$  Sec. 36-12-6. 405720 • 1976 KLUGE W. Deed Feb. 10 3:00 PM Lawrence Leonard E. Kluge 623 405721 Land Contr 1976 100 624 Feb. 10 3:00 PM No Lot 1 Blk. 4 Warren's Add. City Baraboo KLUGE Clara R. Leonard E. Michael Kluge 405768 1976 100 KOBERSTEIN Durlin T. Charles D. Koberstein, etux LandCont. WNEA, Sec. 11 & SWASEA, Sec. 2-11-7. Lot 1 Lake Redstone Sub. (Orig.). Also Pt:  $SE_{\mu}^{1}SW_{\mu}^{1}$ 4:17 PM Rose Marie Feb. 12 691 405813 1976 • Feb Land Cont KOPECKY 8:30 AM 758 Marvin L. Abramson, etux Anne V. Sec. 22, T13N, R3E, etc Ruth A. Roger W. 406026 1976 101 KNOTT State Bank of Lone Rock Mortgage Mar. 12:50 PM 127 Lot 53 Plat of Pineland North Lake Add. Tn. Spring Green 1976 Mar 8 406070 101 186 Saint Paul Elizabeth A. Frank P. Clifford W. Helen Mortgage 8:30 AM  $SE_{4}^{1}$  Sec. 6;  $N_{2}^{1}NE_{4}^{1}$ , Pt:  $SW_{4}^{1}NE_{4}^{1}$ ; Pt:  $SE_{4}^{1}NE_{4}^{1}$  Sec. 7, TllN, R6E. KLEMM The Federal Land Bank of/ Pt: Lots 5 & 6 S vacated alley in Blk 7 Jacob's Sub. & Replat Vil. Prairie du Sac 406066 R.E.S.Agmt 1976 Mar. 8 KNUTH Bank of Prairie du Sac Jean Leon A. 8:30 AM 183 Production Credit Carolynn , Durlin Charles . Rose 406114 1976  $SW_{\frac{1}{4}}^{\frac{1}{4}}Sec. 2; W_{\frac{1}{2}}^{\frac{1}{4}}Sec. 11, T11N, R7E, etc.$   $SE_{\frac{1}{4}}^{\frac{1}{4}}NW_{\frac{1}{4}}^{\frac{1}{4}}, Pt: NE_{\frac{1}{4}}^{\frac{1}{4}}NW_{\frac{1}{4}}^{\frac{1}{4}}Sec. 28, T12N, R4E; NW_{\frac{1}{4}}^{\frac{1}{4}}NW_{\frac{1}{4}}^{\frac{1}{4}}Sec.$  28; Pt:  $SW_{\frac{1}{4}}^{\frac{1}{4}}SW_{\frac{1}{4}}^{\frac{1}{4}}Sec. 21, T12N, R4E, etc.$ Mortgage 406223 KOBERSTEIN Rose Association of Baraboo . Mar. 10 2:20 · PN 243 1976 101 Charles J. Marking, etux Mar. 17 KNUTH Howard J Ramona K. W. Deed 9:35 AM 406246 1976 101 Sylvia G. Paul G. Moye W. Deed 18 12:50 PM 432 Pt: Assessor's Lot 2 Assessor's Plat Vil. Prairie du Sac KLEINEDLER James J. Mar.  $NW_{\mu}^{1}SW_{\mu}^{1}$ .  $SW_{\mu}^{1}NW_{\mu}^{1}$  w/except.  $SE_{\mu}^{1}NW_{\mu}^{1}$  w/except. Sec. 22, TllN, R5E.  $NE_{\mu}^{1}SW_{\mu}^{1}$  Sec. 22, TllN, R5E, etc. 101 406375 1976 KLINGENMEYER, Est. Lawrence R. Duane Klingenmeyer, etal W.&Fin.Jdgt. Mar. 30 9:30 AM 406400 1976 Lot 33 Indian Heights Sub. in Gov. Lot 6 Sec. 10, Devil's Land Company, Inc KOSIK, Etal W. Deed 31 10;00 AM Joseph F. Mar. 667 TlON, R7E, Tn. Merrimac 406437 Mortgage 101 735 1 KLINGENMEYER 10:00 AM Dale G. Verla E. The Reedsburg Bank Pt:  $SE_{ii}^{1}SW_{ii}^{1}$  Sec. 22, TllN, R6E 406442 Bank C.R.E. 406504 1976 Michele R. 101 KLUGE. Leonard Edward, The Baraboo National 10:55 <u>741</u> Pt: NW4NE4 Sec. 32, T12N, R6E Apr. 1976 101 Pt: E2SE4SW4; Pt: NE4SW4&SE4NW4; Pt: NE4SW4 Sec.4-11-7
Lot 3 Klotz' Sub. to Vil. Prairie du Sac being The Baraboo NationalBank Mortgage 818 5 PM Patricia\_K 2:55 KLUG, Etal 406531 1976 Ruth 101 KLOTZ 7 8:30 AM Myron G. Dean J. Skare Land Contr. Apr.

Pt:  $SE_{\underline{u}}^{1}NW_{\underline{u}}^{1}$  Sec. 1-9-6

Σ	
company	Visconsin
.C.Miller	Milwaukee, V

SURNAME	GIVEN NAMES A TO K	GIVEN NAMES L TO Z	GRANTEE	1. NO. OF INSTRUMENT 2. KIND OF INSTRUMENT	MONTH	DAY	HOUR	PART OF DAY	1. BOOK 2. PAGE	DESCRIPTION OF LANDS
CLEINSCHMIDT, Est.		Virgil J.	Della Kleinschmidt	406672 Appl. Trans Jt. Prop.	1976 Apr	. 1;	3_3;30	PM	102	Volume 324 on page 615 Freedom
KNOOP	Harvey L.	Una L.	Warren H. Knoop, etux	406695 W. Deed		. 1	10:2	26_AM		Lots 5 & 6 Blk 1 form. Vil. Bloom now Vil. Nor
KOBZA	Eugene J.	Mary Ann Virginia	Marc R. Platt, etux.	406790 Land Contra 406856	1976 ct Apr 1976	. 19	17:1	15 AM	102 272	Lot 2 Certified Survey No. 349 Volume 2 Cert. Surv. on page 349
LEMM		Virgil, Sr.	The Baraboo National Bank Baraboo Federal Savings		Apr. 1970	21	2:40	PM	102 368 102	Pt: NW <sup>1</sup> <sub>4</sub> NW <sup>1</sup> <sub>4</sub> Sec. 1, TllN, R6E
KLEINERT	Emily B.	Lyle E.	and Loan Association	Mortgage 406983	Apr.	28	9:3	AM	536	Pt: SELSEL Sec. 28, Pt: SELSEL Sec. 28, TION, Lot 2 Klotz' Sub. Village of Prairie du Sac be
LOTZ	A the state of the	Myron G.	Karsten L. Forsmo, etux	W. Deed		28	37	MA	102 539 102	Pt: SE4NW4 Sec. 1-9-6
.ccк	Janet T.	Marshall_B	Edward_J. Wagner, etux	407059 W.Deed 407127	1976 May 1976	3	8:30	AM	644 102	Lot 4 in "The Windings" loc. Gov't. lot 2, Sec. 25-10-6, Town of Prairie du Sac.
KOBZA	Eugene J. Kay A.	Mary Ann	Richard C. Doersch	Land Contr	act.Ma	JV 4	3:15	PM	747	Lot 1 Cert. Surv. Map 349 Vol. 2 Page 349
LINGENMEYER	Gary D. Kay A.		The Reedsburg Bank	407147 C.R.E.S.Agt 407155	1976 May 1976	5	8:30	AM	769 102	Blk. 4 Lots 9 & 10/Orig. Plat Vil. North Freedom
KLINGENMEYER	Gary D.		The Reedsburg Bank	Mortgage	May		9:30	AM	781	Pt: $E_2^1SW_{\frac{1}{4}}^1$ Sec. 15, T11N, R5E, Tn. Freedom
KOZAK	Annie M Elaine M.	Walter D.	James R. Mitchell, etu	407169 x W. Deed 407220	1976 May 1976	5_	3:00	PM	102 798 102	Pt: $SW_{\overline{4}}^{1}$ Sec. 19, TllN, R4E
KOSIK, Etal	Joseph F.		Devil's Land Comapny, Inc.		May 1976	7	3:25	PM	***************************************	Lot 34 Indian Heights Sub., Tn. Merrimac
KOBZA \	Eugene J.	Mary Ann	William E. Brechler, e		tr.May	10	10:07	AM.	913	Lot 4 Cert. Surv. Map 349 Vol. 2 Page 349
KORST	Donald R.	Marion K.	Daniel R. Busse, etux	W. Deed 1407377			4:02			$SE_{\mu}^{1}NW_{\mu}^{1}$ Sec. 30, T9N, R6E
KLAGOS		Reva	Marie Luetkens	W. Deed	976 May	17	8:01	AM		Pt: Assessor's Lot 211 Assessor's Plat City Rec
LINGAMAN	ME ESTERATORISMENTATION CONTRACTORISMENT	Rex W.	Geneva_Klingaman	407474 Q.C.Deed 407540			10:20			Pt: $NW_{\overline{\mu}}^{1}NW_{\overline{\mu}}^{1}$ Sec. 20, TllN, R4E Lot 10 & $N_{\overline{2}}^{1}$ Lot 9 Blk. 1 Oak Grove Sub. Vil.
KLOTZ	Mrs.Ella K.	and the second-second state at all all all all all all all all all	Samuel E. Griffiths		1 May	24	10:1	D AM	103 421 104	Prairie du Sac
KLINGENMEYER	Duane L. Doris	Mary F.	Frederick W. Schramm, etu	Land Contr 407951	June 1976	10	10:0	MA do	21 104	$SE_{\mu}^{1}SE_{\mu}^{1}$ Sec. 22; & $SW_{\mu}^{1}SW_{\mu}^{1}$ Sec. 23, T11N, R5E; Esmt. $NE_{\mu}^{1}SW_{\mu}^{1}\&NW_{\mu}^{1}SW_{\mu}^{1}\&SW_{\mu}^{1}SW_{\mu}^{1}$ Sec. 23-11-5
KLEMM	Harold		Harold Schroeder, etux	W. Deed		בנ	10:15	AM.	73 104	$SE_{\mu}^{1}SW_{\mu}^{1}SW_{\mu}^{1}$ SE of Baraboo River in 1-11-5
KOLAR, Etal	Dorothy C.		ment of Natural Resources		June 1976	11	10:00	MA	67 104	Pt: $SW_{ij}^{1}NW_{ij}^{1}$ Sec. 18, TllN, R7E
KLINKNER, Etal	Ado D.	e regionalizationistications dans en 2 automaticationistans dans de 2 automaticationistans des des 2 automaticationistans des des des des des des des des des de	Balmoral Realty, Inc.	Satn, 407986	June 1976	1/	8:3	BO AM		Volume 275 of Mortgages on page 636
KOBZA	Eugene J.	Mary Ann	Charles Miller, etal The Production Credit	LandContr 408023	June 1976	14	10:2	7 AM	125	Lot 3 Cert. Surv. 349 Vol. 2 Cert. Surv. Page 3
KOWALKE	Duane A.	Nancy	Association of Baraboo	Mortgage 408128	June 1976	15_	1:40	PM	174 104	Sawanea & Swanea, Sec. 11-12-5; pt.wasea, 11-
KOCI	Constance J	• Raymond J	Robert L. Zondag, etux State of Wisconsin Depart	W. Deed	June 1976	21	8:30	MA C	317 104	Lots 9 & 10 Blk 3 Owen's Add. Vil. Prairie du
KOCI	Constance Doris	J. Raymond J		Mortgage 408305	June 1976	2:	8:30	MA	322 104	Lots 9 & 10 Blk 39 Orig. Plat Vil. Sauk City Pt: SELSWL Sec. 1, TllN, R5E, Vil. North Freed
LEMM	Harold		David W. Ruttenberg, etu		June 1976		8:30	AM	552 104	Pt: $NE_{\frac{1}{4}}^{\frac{1}{4}}NW_{\frac{1}{4}}^{\frac{1}{4}}$ Sec. 12, T11N, R5E, etc.
KNIPSCHIELD	A Million Court of the time and an analysis to the court of the court	Larry L.	Farmers & Citizens Bank The First National Bank	Mortgage 408386	June	29 K	į.	1 1	602 104	Pt: Frac. 5 Sec. 1, TlON, R7E Vil. Merrimac Pt: $SW_{\overline{1}}SE_{\overline{1}}$ Sec. 36, Tl2N, R6E. Pt: $E_{\overline{2}}^{\overline{1}}W_{\overline{2}}^{\overline{1}}E_{\overline{2}}^{\overline{1}}SE_{\overline{1}}^{\overline{1}}NN$ Sec. 25 Tl2N, R6E. $E_{\overline{2}}^{\overline{1}}SE_{\overline{1}}^{\overline{1}}NN$ Sec. 25, Tl2N, R6E.
KOWALKE	Garvin R. Mary F.	Roberta R.	& Trust Company of Baraboo		June 197	30	11:1	2 AM	661 <b>10</b> 4	Marie To V. D. Makining on M. D. T. T. M. Makining on M. D. T. T. M. D. T. T. M. D. T. T. M. D. T. T. M. D. T. T. M. D. T. T. M. D. T. T. M. D. T. T. M. D. T. T. M. D. T. T. M. D. T. T. M. D.
KLINGENMEYER	Duane L.	The account our institution and there is no construction in	The Baraboo National Bank		st. Ju 1976	Ly:	3:1	D PM	704 <b>1</b> 05	Pt:SW $\frac{1}{4}$ NE $\frac{1}{4}$ Sec. 21; $N_{2}^{1}$ NW $\frac{1}{4}$ SE $\frac{1}{4}$ Sec. 21, Tlin, R5E
OHLMEYER	Darlene E. Constance L.	. William E.	State Bank of Cazenovia	Mortgage 408812			8:30	AM	194	Pt: NWHNEH Sec. 22, TllN, R3E
ONICKI	James H.		The Baraboo National Bank		uly 1976	20	4:00	PM	105 308 105	Lot 12 Fox Meadows Sub. Tn. Baraboo Pt: $SE_{\mu}^{1}SW_{\mu}^{1}$ Sec. 11; $NE_{\mu}^{1}NW_{\mu}^{1}$ ; Pt: $SE_{\mu}^{1}NW_{\mu}^{1}$ ; Pt: NW
KLOTZ	Ella K.		Ervin E. Balfanz, etux Baraboo Federal Savings	W. Deed 408973	Jul;	y 23	8:3	MA O	376 105	Pt: $SW_{\overline{4}}^{\overline{1}}NE_{\overline{4}}^{\overline{1}}$ Sec. 14, TlON, R5E, etc.
KOSMICKI, Etal	Joan M. Diana K.	. Is not store recently the	and Loan Association	Mortgage	July 197	28 6	[	1 1	572 105	Pt: NEUSW Sec. 36, T12N, R6E Lot 2 Cett. Surv. 259 Vol. 2 Page 259
LINGAMAN	Bradley W. Judith K.	. , amo e and an est an antinonica , announce as a 1,4	The Reedsburg Bank	Mortgage	Aug.	3	8:30	AM	724	Lot 2 Čert. Sury. 259 Vol. 2 Page 259 being Pt: SELSEL Sec. 17-13-5
KOEHLER	David H.  Judith K.		Daniel T. Wiltrout, etux	W.Deed 409215	Aug. 1976		8:30	AM_	105 841 105	Lot 1 Blk. 2 Friede's Add. City of Reedsburg.
OEHLER .	David H.		Farmers & Merchants Bank	Mortgage 409262	Aug. 1976	9	9:45	AM		Lot 14, Reed's Add., City of Reedsburg. Lot 3 Certified Survey No. 224 being pt.
COBZA, etal	Eugene J.	Mary Ann	Richard A. Patterson, etux	W.Deed 	Aug. 1976	10.	12:70	PM:	106	SE <sub>4</sub> SW <sup>1</sup> 4, Sec. 11-13-5.
COSSACK	Bertha	, and any 1 or 10 mer restricted descriptions in serial simplicate description	Bluffview Acres, Inc.			10	3:58	PM	18	Apt. 1 Bldg. G. Bluffview Courts Town of Sumpt
KOSSACK	Bertha		Bluffview Acres, Inc.	Surr.Lease 409291	Aug. 1976	10	3:58	PM	20 106	Surrender of Lessee to Lessor, See Record.  Pt. ESELSWIT. Sec. 4-11-7: pt. NELSWIT & SELNWIT
KLUG, etal		Patricia K.	The Baraboo National Bank		Aug. 1976	11	3:08	PM	53 106	Pt. $E_{2}^{\frac{1}{2}}SE_{4}^{\frac{1}{4}}SW_{4}^{\frac{1}{4}}$ , Sec. $\frac{4-11-7}{5}$ ; pt. $NE_{4}^{\frac{1}{4}}SW_{4}^{\frac{1}{4}}$ & $SE_{4}^{\frac{1}{4}}NW_{4}^{\frac{1}{4}}$ Sec. $\frac{4-11-7}{5}$ ; pt. $NE_{4}^{\frac{1}{4}}SW_{4}^{\frac{1}{4}}$ , Sec. $\frac{4-11-7}{5}$ .
NAMULLI	Helga I.		Household Finance Corp.	Mortgage 409563	Aug. 197	12			72 106	Pt. $SE_{4}^{1}$ Frac. $NE_{4}^{1}$ , Sec. 1-12-6, etc.
KONKEL	Gust Jr.,	Mary Ann	Matthew Hillebold, etux	W. Deed 409724	Aug.	24	8:45		464 106	Pt: Frac. Lots 1 & 2 Sec. 36, Tlln, R7E
ковізнор	_Donna_Jean_	Thomas M. Mary F.	Norman L. Ahlstrom, etux	W. Deed 410079	Aug. 197	'n	8:30	1 li	701 107	Land in Titus' Add. City Reedsburg - See Recor
KNIGHT	Donna	Robert G.	The Reedsburg Bank	Mortgage 410168	Sep.	20	9:30		234	Pt: Lot 94 Assessor's Plat City Reedsburg
KLOCK	Conrad Donna		Farmers & Citizens Bank	Assign.L.C 410169	1976 Sep. 197		8:55	AM	107 358 107	
KLOCK	Conrad L.	\$ av - empression communication communication and analysis and an experience and a second	Farmers & Citizens Bank	C.R.E.S.Agt 410275	11		8:55	MA		Lot 1 Cert. Surv. 309 in $NE_{4}^{1}SW_{4}^{1}$ Sec. 36-11-7

LOCATE NAME BY REFERENCE TO KEYTABLE IN FRONT OF THIS SECTION.

FAULTLESS RECORD INDEX	RANTOR		CRANTES	1. NO. OF INSTRUMENT	DATE OF	RECEPTION	N	1. BOOK	DESCRIPTION OF LANDS
SURNAME	GIVEN NAMES A TO K	GIVEN NAMES L TO Z	GRANTEE	2. KIND OF INSTRUMENT	MONTH DAY	r HOUR	PART OF DAY	2. PAGE	DESCRIPTION OF LANDS
KOBZA	Eugene_J.	Mary Ann	Irvin Zander, etux	410290 W. Deed	1976 Sep. 29	10:10	) AM	107 523	Lot 1 Cert. Surv. 399 Volume 2 Cert. Surv. Page 399
KOSIK, Etal	Elaine M. Joseph F.		Devils Land Co., Inc.	410292 W. Deed	1976 Sep. 2	9 10:4	O AM		Lot 36 Indian Heights Sub. in Gov. Lot 6 Sec. 10, T10N, R7E, Tn. Merrimac
KLEMM	Ethelyn M	. Richard F.	The Reedsburg Bank	410560 Mortgage 410624	1976 Oct. 13 1976			107 920 108	$S_{\overline{2}}^{1}NE_{\overline{4}}^{1}$ Sec. 26, TllN, R5E Lot 45 Indian Heights Sub. in Gov. Lot 6 Sec. 10,
KOSIK, Etal	Joseph F.	Maria	Devil's Land Co., Inc.	W. Deed 410720	0ct. 1 1976	.5 2:55	PM	62 108	Tion, R7E, Tn. Merrimac
KOZYRA		Tedeusz	Tedeusz Kozyra, etux	W. Deed 410723	0ct. 21 1976	8:30	AM	184	Pt. SETNWT, Sec. 4-13-6, Town of Delton.
KOLAN	Eileen Delore	S	Kenneth W. Hanson	Q.C.Deed 410736	Oct. 21 1976	8:30	AM	188 108	Pt. SW中SE中, Sec. 23-13-6, Town of Delton.  Volume 267 of Mortgages on page 442.
KOWALKE	Harold P. Constance		LaVerne C. Faris, etux	Satn. 410885	0ct. 21 1976	1:40	PM	207	Volume 258 of Mortgages on page 342.
KOLLER .	Duane_A	•	Bank of Spring Green .	Mortgage 411034	0ct. 29	8:30	AM		Lot 3 & S <sup>1</sup> / <sub>2</sub> Lot 2 Blk 2 Vil. Spring Green
KLEEBER, Etal	*	Mildred T. Patricia A.	The City of Reedsburg State of Wisconsin Depart	Release	Nov. 4	_8:30	AM	660 108	Release - See Record
KLESTINSKI,		Robert C.	ment of Veterans Affairs	Mortgage 411180	Nov. 1	10:2	5 AM	844	Pt: Assessor's Lot 38 City Reedsburg
OLINSKI, Etal	Anastasia		Giuseppi Perna	W. Deed		10:0	р. дм	004	SE $\frac{1}{4}$ Sec. 20; SW $\frac{1}{4}$ SW $\frac{1}{4}$ Sec. 21; N $\frac{1}{2}$ NE $\frac{1}{4}$ Sec. 29; W $\frac{1}{2}$ NW $\frac{1}{4}$ SW $\frac{1}{4}$ Sec. 28, TlON, R3E, etc.
OWALKE .	Garvin R.	Roberta R.	Gerald J. Holmen	411253 W. Deed	1976 Nov. 16	1:45	PM 5	109 55	$E_2^{\frac{1}{2}}N_2^{\frac{1}{2}}SE_4^{\frac{1}{2}}NW_4^{\frac{1}{4}}$ Sec. 25, Tl2N, R6E w/except., etc.
KOCZAN	Frank J., Jr. Jerome F.		James F. Nesvacil, etux	411522 W. Deed	1976 Nov. 30	3:40	PM	109 455	Lot 1 Cert. Surv. Vol.2 Page 192( $SE_{4}^{1}SE_{4}^{1}&SW_{4}^{1}SE_{4}^{1}$ 6-9-
KLEINERT, Etal		Lyle E.	Lyle E. Kleinert, etal	Lease	1976 Dec. 1	10:30	. AM	109 483	Pt: Lots 1,2,3 Blk 3 Orig. Plat Vil. Prairie du Sac
LUGE	Clara R.	Leonard E.	The Baraboo National Bar	411610	1976			109	Pt: $E_{2}^{1}NW_{4}^{1}$ Sec. 30-12-7. Pt: $SE_{4}^{1}NE_{4}^{1}$ Sec. 36-12-6, etc.
	Inez Henry R.		Wisconsin Finance Corporat	411625	1976			109	Pt: N <sub>2</sub> SE <sub>4</sub> Sec. 29, Tl2N, R7E
LUENDER	, ,	Viola		411639	1976			109	Pt: Lots 19 and 20 and 21 and 25 Replat of Blk 2
KORB	Kenneth H., He		Farmers & Citizens Bank	C.R.E.S.Agt 411667	1976 Dec. 8	1101 2001	AM AM	109	Reysar's Sub. Vil. Prairie du Sac Pt: NELSEL Sec. 16, Tl2N, R6E. Pt: NELSEL Sec. 16.
KNOWER		Raymond S.	First Bank of Sparta	Mortgage 411781	1976		1	109	Tl2N, R6E, etc.
LUENDER	Eugene H.		Harold L. Meyer, etux	W. Deed 411802	Dec. 14			109	Lot 4 Blk 1 Vil. Lyons now West Baraboo
XOVZ	Jacqualine M Arthemise A.		Ronald F. Knox	W.C.Deed 412310	Dec. 15			110	Lot 903 Remington Add. Branigar's Dutch Hollow Lake NELNWL Sec. 9, T13N, R2E, w/except.; WZSELNWL Sec.
KLINGE	Harlin_H		George I. Anderson, etux	Land.Contr. 412341	1977			110	T13N, R2E. WaNWt Sec. 9, T13N, R2E
KOFFLER	Ella D.	Peter	Village of Merrimac	Esmt. 412358	Jan. 11 1977			659 110	Outlot 70 Assessor's Plat Vil. Merrimac, etc. Pt: NW <sup>1</sup> <sub>4</sub> SE <sup>1</sup> <sub>4</sub> Sec. 36, Tl2N, R5E, Vendors Int. Land Co
KLEIN, Est.		Martha B. Sandra	Loranz A. Klein,	Ord.Sum.Set 412405		3:12	PM	686	SZNEL Sec. 36, T12N, R5E, w/except, etc. Lot 1 Cert. Sur. 486 Vol. 3 Cert. Surv. Page 486
LAINOS		Michael E.	Lillian M. Kraus	Mortgage 412634	Jan. 14	11:00	AM	110 756	being Pt: $NW_{\frac{1}{4}}^{\frac{1}{4}}NW_{\frac{1}{4}}^{\frac{1}{4}}$ & $NE_{\frac{1}{4}}^{\frac{1}{4}}NW_{\frac{1}{4}}^{\frac{1}{4}}$ Sec. 17, T13N, R6E, Tn.De
KOLLER, Etal	Duane A.	***************************************	Bank of Spring Green, eta	L Assign.Acc	ep.Jan. 2	27 8:30	AM	111 140	Pt: SW Sec. 7, T8N, R4E, Tn. Spring Green
KLEMM	n or an ambatana and an or or an antisymmetric state. The systems	Virgil E.	Baraboo Federal Savings Jr. and Loan Association	412772 Mortgage 412984	1977 Feb. 4 1977	3:50	PM	111 343 111	Lots 5 & 6 Blk 8 Vil. West Barab∞
NUTH	Joyce E.	Vernon H.		Mortgage	Feb. 17	3:55	PM	613	$SE_{4}^{1}$ , $NE_{4}^{1}SW_{4}^{1}$ Sec. 29, T13N, R5E.
NUTH	Joyce E.	Vernon H.	Production Credit Association of Baraboo	412986 Mortgage	1977 Feb. 17	3:55	PM	111	
LUENDER, Etal .	Eugene	Ruth	Lawrence Senger, etal .	413004 Well Agmt.	1977 Feb. 18	2:30	PM	641	Lots 21,22,23 Pine Acres Sub. Tn. Baraboo being Pt: NELSWE Sec. 27, Tl2N, R6E
LUENDER	Eugene H.	Ruth R.	The Baraboo National Bank		1977 Feb. 18	3 2:30			Lot 23 Pine Acres Sub. in Tn. of Baraboo being Pt: $NE_{4}^{1}SW_{4}^{1}$ Sec.27-12-6
KOHLMEYER	. Herbert W.	Marian G.	Herbert W. Kohlmeyer, e			8:30	AM		Pt: Lot 3 Blk 7 Titus' Add. City Reedsburg
KOSIK, Etal	Joseph F.		Devil's Land Co., Inc.	412989 W. Deed	1977 Feb. 18			111 623	Lot 37 Indian Heights Sub. in Gov. Lot 6 Sec. 10, T10N, R7E, Tn. Merrimac
LUVER		Vera C. .Simon H.	Harold L. Henninger	413279 W. Deed	1977 Mar. 9	8:30	AM	112	Lot 8 Plat of Pineland, Lake Add., Tn. Spring Green
KORITZINSKY	Allan R.	**************************************	Verne J. Goodenough, etal	413369	1977 Mar. 14	I	· 1	112 350	, , , , , , , , , , , , , , , , , , , ,
KOSIK, Etal	Joseph:F.	and a decomposition of the second of the sec	Devil's Land Co., Inc.	413497 W. Deed	1977 Mar. 21			112	Pt: NELSE Sec. 12, TllN, R7E, Tn. Greenfield Lot 15 Indian Heights Sub in Gov. Lot 6 Sec. 10, TlON, R7E, Tn. Merrimac
	Emma M.		The Federal Land Bank	413596	1977			770	$SW_{\mu}^{1}SW_{\mu}^{1}$ Sec. 27; $NW_{\mu}^{1}$ , $NE_{\mu}^{1}SW_{\mu}^{1}$ Sec. 34, Tlln, R4E
NUTH	Adelmar A.		of Saint Paul :	Mortgage 413650 W. Deed	Mar. 25 1977 Mar. 29			112	Lot 11 Blk 1 Ellinwood & Stone's Add. City Reedsburg
KLEMP	Betty J. Hyan	•	James R. Klemp, etal.	413704	1977			112	
KNUTH		Reinhart .	Frederick J. Gruber, et First Federal Savings and	413838	1977			113	Pt: Lot 7 Blk 12 Orig. Plat City Baraboo
KLEMM, etal			Loan Association of Madisor	414058	Apr 6			192	Lot 22 Hein's Add. City of Baraboo.  Lot 777 in Green Knoll Add. of Brandigar's Dutch
KOLODZIEJCZYK, Etal	Aimee E.		Donald R.Ehrlichmann, etal	Q.C.Deed 414059	Apr. 19 1977	8:30		514 113	Hollow Lake Subdivision.  Lot 777 in Green Knoll Add. of Brandigar's Dutch
KOLODZIEJCZYK, Etal	Aimee E. Cindy L.		Donald R.Ehrlichmann, etal					515 113	Hollow Lake Subdivision., Vol. 372 of Deeds on page
KOWALKE	Gary A. Cindy L.		Marvel M. Pearson Baraboo Federal Savings	W. Deed 414114	Apr. 19	8:10	AM	506 113	Pt: $NW_{\frac{1}{4}}^{1} SE_{\frac{1}{4}}^{1} Sec. 2-11-5.$
KOWALKE	Gary A.	;	and Loan Association	Mortgage 414376	Apr. 21	2:10	PM.	605 114	Lots 30 & 31 Pt: Lot 26 Lake Virginia Sub. Tn. Excel Lot 1 Indian Heights Sub. in Gov. Lot 6 Sec. 10,
OSIK, Etal	Joseph F.		Devil's Land Co., Inc.	W. Deed 414722	May 2	<b>9:</b> 35	AM	37 114	TION, R7E, Tn. Merrimac  Pt: $E_2^2NW_{\frac{1}{4}}$ Sec. 12, T9N, R6E. Lot 10 & $N_2^2$ Lot 11 Blk
KOUT, Est.		Laddie Nancy	Irene Kout .	Ord.Sum.Set		5 1:55	_PM		Woodruff's Add. Vil. Sauk City, etc.
LINGENMEYER	- Annual - Annual and		The Reedsburg Bank	C.R.E.S.Agt	. May 18	8:30	AM	597	Blk. 2 Abandoned Add. Plat of LaRue, ets.
LAPPER	1	Patricia D	Bank of Wisconsin Dells	414850 Assign.L.C.	1977 May 20	0 8:30	ΔΜ.	114 735	Volume 373 of Deeds on page 270

FAULTLESS RECORD INDEX		DI REFERENCE TO RE	EYTABLE IN FRONT OF THIS SECTION.						r	(24=6)
SURNAME	GRANTOR  GIVEN NAMES A TO K	GIVEN NAMES L TO Z	GRANTEE	1. NO. OF INSTRUMENT 2. KIND OF INSTRUMENT		OF R	ECEPTIC HOUR	PART OF DAY	1. BOOK 2. PAGE	DESCRIPTION OF LANDS
JUNIAME	A TO K	L TO Z		414854	1977			OF DAT	114	Lots 1 & 2 Blk. 44 Village of Lake Delton form.
KIAPPER, Est.	. Frank Otto Joyce M.		Patricia D. Klapper	Abr.Ord.Sum 414968	1977 May 1977	20	8:50	AM	742 114	Delton, etc. Pt: Lot 11 Block 3 Vil. North Freedom( Lot 1
KOWALKE	Alvin W. Joyce M.		The Reedsburg Bank	Mortgage 4149 <b>6</b> 9	May 1977	25	10:00	_AM_	894 114	Cert. Surv. 559 Vol. 3 Cer.Surv. Page 559)  North Freedom
KOWALKE	Alvin W.		The Reedsburg Bank	Mortgage 414999	Máy 1977	25	10:0	MA C	896	W3/4 Lot 4 & $E_{+}^{1}$ Lot 5 Blk 3 Lieder's Add. Vil./
KLUGE	Clara R.	Leonard E.	James W. Hillmer, etux Baraboo Federal Savings	W.Deed 415134	May 1977	26	11: <u>5</u> 8	AM	115 17 115	Pt. lot 1, blk. 3, W.H.Jacob's Sub. City Baraboo
KLUGE		Leonard E., Jr	_	Mortgage 415221	June 1977	1	9:50	AM	212	Pt: NWLNEL Sec. 32, Tl2N, R6E, Tn. Baraboo Lot 3 Klotz' Sub. Vil. Prairie du Sac being
KLOTZ .		Myron G.	Dean J. Skare	W. Deed 415240	June 1977		10:00	AM	349 115	Pt: $SE_{4}^{1}NW_{4}^{1}$ Sec. 1-9-6
KNOWER		Raymond S	, Bank of Wis∞nsin Dells	Mortgage 415463			1:55	PM	375	Pt: NEUSE Sec. 16, T12N, R6E, etc.
KLEMEN, etal		Stephen J.	James Burns & Sons Farms, 1	nc. L.C.	June	13	1:00	PM	115 690	Swiswi; Seiswi; Swisei, Sec. 35-9-3. Pt. Winei, Sec. 2-8-3. NWi; NWISEI; Wineisei, Sec. 2-8-3.
KOBZA	Eugene J.	Mary Ann -	Phillip N. Dorow, etal.	415689 Land Contr	1977 • June	21	9:00	AM	116 .123 116	Lot 2 Cert. Surv. Page 224 Vol. 2 Page 224
KOHLHAPP	Goldie M. Harry		James E. Quandt, etux	415713 W. Deed	1977 June		1:30	PM	161	Land in City Baraboo - See Record
KOHLHAPP	Goldie M. Harry		James E. Quandt, etux.	415758 Land Contr.		23	1:10	PM		Land City of Baraboo - See Record
KOWALKE	Joyce M. Alvin W.		Richard G. Myhre, etux	415801 W. Deed			2:40	PM	116 292	Pt: Lots 4 & 5 Blk 3 Lieder's Add. Vil. North Fr
KOBZA		Mary Ann	Phillip N. Dorow	415841 W. Deed	1977 June		.9:55	AM	116 357	Lot 1 Cert. Surv. 574 Vol. 3 Cert. Surv. Page 5 being in $NE_{+}^{1}SW_{+}^{1}$ Sec. 11, T13N, R5E, Tn.Dellona
KOBERSTEIN	Janelle Gary J.		Baraboo Federal Savings and Loan Association	415872 Mortgæg e	197 June	7 27	Α.		116 400	Pt: NELSW Sec. 36, Tl2N, R6E, City Baraboo
KLUENDER	Eugene H.	Ruth R.	Harold L. Meyer, etux	415980 W. Deed	1977		2:00		116	Lot 9 Blk 1 Vil. West Baraboo form. Lyons
KLUEVER, etal	Gary H.		The Equitable Life Assurance Society of the United State	e 416328	1977		10:20		117 134	SEដុំលេដុំ; NEជុំនុសដុំ; Szswt, Sec. 24; Nznwt, Sec. 25, all 9-3. Nwtnwt; SEtnwt; pt. Nwtswt, Sec. 30-9-1
KOSIK, etal	Joseph F.	The second secon	•	416410 W.Deed	1977		8:55		117 253	Lot 3 Indian Heights Sub. loc. Gov't. lot 6, Sec. 10-10-7, Town of Merrimac.
KLEPPER	Carol A. Harold R.	AMELIATIVE AMELIA AMELI	Devil's Land Co., Inc.  Granville H. Midworth, etu	416443	1977		9:45		117 297	Lot 6 Blk. 7 Camp Idle Wild Town Merrimac etc.
* so about 4 114 shall-reproduce the contract of the contract	,			416459	1977		8:15		117 316	SWTSWT, Sec. 27-11-4; NWT; NETSWT; SWTSET, Sec. 34-11-4; WZSWT, Sec. 35-11-4 Town of Westfield.
KNUTH	Adelmer	Emma.	Adelmer_Knuth, etal	FarmLease 416513	1977	1			117 464	Lot 18 Indian Heights Sub. loc. Gov't. lot 6, Sec. 10-10-7, Town of Merrimac.
KLUGE	Joseph F.  Dennis K.	Marla M.	Devil's Iand Co., Inc. Western Federal Savings	W.Deed 416536	1977 July	1	3:45		117	Lot 10 Verthein's Add. City Baraboo being Pt:S
MA AMELIANTONINO-AMELIANTONICO TOTO CONTENENTE PROPERTY AND AND AND AND AND AND AND AND AND AND	ford on \$ 2 cm come to 20 merch matches a constitutional code solutions over controls specially	- Additional Control of the Control	and Loan Association	Mortgage 416595	1977				117	NE <sup>1</sup> <sub>4</sub> Sec. 36, Tl2N, R6E Pt: Lot 11 Block 32 City of Baraboo form. Adams
KLUGE	Dennis K. Katherine M.	Marla M.	William H. Alexander, etux	416603	July 1977				117	Lot 12 Blk. 32 City Baraboo form. Adams
KOSCH	Frederick W	ANTICLE PRODUCTION OF THE PROPERTY OF THE PROP	The Reedsburg Bank	Mortgage 416651	197	7		1 1	117	Lot 3 Block 5 Clark's Add. City Reedsburg
KOERNER	and the second of the second o	Minna	John Stanko, etux	W. Deed 416665	197	7	10:3		117	Lots 53 & 66 First Ad.Lake Wood Park Sub., Tn. Bar
KOWALSKE	August		Theodore Kowalske, etal	Q.C.Deed 416964	July 1977		3:15	PM	118	Pt: Frac. Lot 3 Sec. 34, T13N, R7E,
KOZAK	Annie M	Walter_D.	James F. Gavin, etal The First National Bank	W. Deed 417101	Aug. 1977			MA	118	$NW_{+}^{1}SW_{+}^{1}$ Sec. 29; & $NE_{+}^{1}SE_{+}^{1}$ Sec. 30, T12N, R4E
KOWALKE	Garvin R.		and Trust Company of Barabo Commodity Credit Corporation	91166	Aug. 197	7	2:55			Pt: $SW_{+}^{T}SE_{+}^{T}Sec.$ 36, Tl2N, R6E, etc.
KLEMM	Joyce M.	NO EMPLORATION NAME OF THE PARTY OF THE PART	Sauk County ASCS .	Fin.St. 417256	Aug. 1977				FILED 118	Bin, etc $NE_{\frac{1}{4}}^{\frac{1}{4}}NW_{\frac{1}{4}}^{\frac{1}{4}}$ Sec. 7, TllN, R6E, Tn. Baraboo W3/4 of Lot 4 and $E_{\frac{1}{4}}^{\frac{1}{4}}$ of Lot 5 Block 3 Lieder's
KOWALKE	Alvin W.		The Reedsburg Bank	C.R.E.S.Ag 417380	.Aug. 197	23 7	8:30	MA	523 118	W3/4 of Lot 4 and Et of Lot 5 Block 3 Lieder's Add. Vil. North Freedom
KLINGENMEYER	Darrell R. Kay A.		Bryan L. Miller, etux	Land Contr 417477		26	10:50	MA O		Pt: $NW_{4}^{1}SE_{4}^{1}$ Sec. 15, T12N, R5E Pt: $E_{2}^{1}SW_{4}^{1}$ Sec. 15, T11N, R5E, Tn. Freedom. Pt: E
KLINGENMEYER	Gary D. Kay A.	· · · · · · · · · · · · · · · · · · ·	The Reedsburg Bank	Mortgage 417478		31	10:1	AM		$SE_{4}^{1}SW_{4}^{1}$ Sec. 28, Tlln, R5E.
KLINGENMEYER	Gary D.	* * 1 THE COOK * 1 PRODUCTION AND ADMINISTRATION IN THE OWN W.	The Reedsburg Bank	CR.E.S.Agt.	Aug.	31	10:15	AM	850	Lots 9 & 10 Blk 4 Orig. Plat Vil. North Freedom
KLUENDER	Inez Henry R.	Magas per an internet to a code of the an and internet source.	Donald Small, etux	417505 W. Deed 417643	1977 Aug. 1977	31	3:47	PM	118 888 119	Pt: $NE_{+}^{1}SE_{+}^{1}$ Sec. 29, Tl2N, R7E
KOEHLER	Edwin A.	Marie E.	Arnold A. Marquardt, etux	W. Deed	Sep.	7.	11:1	1	147	Pt: Lot 12 Blk 1 Peck's Add. City Baraboo
KLEIN	Herbert W.		Commodity Credit Corporati Sauk CountyASCS	Fin.St.	•	9	10:2	AM	FILED-	Bin, etc. $SW_{\mu}^{1}NE_{\mu}^{1}$ Sec. 36, Tl2N, R5E, Tn. Excelsion
KOLLE	Darlene P.		Nicholas G. Aiello, etux	417827 W. Deed		14	8:30	ΑM	119 388	Lot 24 Eagle Add. Lake Redstone Sub.
KOLB		Linda L. Thomas E.	Baraboo Federal Savings and Loan Association	417842 Mortgage	1977 Sep.	14	1:40	PM		Lot 3 Block 4 Peck's Sub. City Baraboo being Pt: SWuSWu 36-12-6
KLOCK	Donna Conrad	A MATERIAL PROPERTY AND THE PROPERTY AND ADDRESS OF THE PROPERTY ADDRESS OF THE PROPERTY ADDRE	Gary L. Thompson, etux	417902 Satn.	1977 Sep.	16	10:12	AM	119 498	Volume 289 of Mortgageson page 82. Lot 1 Cert. S 261 in Vol. 2 Cert. Surv. Page 261, etc.
KOZLOWSKI	Donald E.	Mary Patrici	a H. Edward Powell	417957 W. Deed	1977 Sep.		11:3	MA_ P		Pt: $SE_{\mu}^{1}NE_{\mu}^{1}$ Sec. 19, T13N, R6E, Tn. Delton
KOWALKE	Donna J.	Ronald L.	The Baraboo National Ba	A CONTRACTOR OF THE PARTY OF TH	1977 Sep.		3:20		819 819	Lot 4 Blk 3 Peck's Add. City Baraboo form. Adams
KOSIK, Etal	Joseph F.	·	Devil's Land Company, Inc.	418157 W. Deed	1977 Sep.	27	8:25	AM	119 880	Lots 2 and 3 Indian Heights Sub. in Gov. Lots 6 Sec. 10, TlON, R7E, Tn. Merrimac
KOBISHOP	Donna J.	Thomas M.	The Reedsburg Bank	418183 Mortgage	1977 Sep. 2	7	9:30		119 913	$NW_{\overline{\mu}}^{1}NW_{\overline{\mu}}^{1}$ Pt: $SW_{\overline{\mu}}^{1}NW_{\overline{\mu}}^{1}$ Sec. 4, Tl2N, R4E; Pt: $NE_{\overline{\mu}}^{1}NW_{\overline{\mu}}^{1}$ Sec. 4; $SE_{\overline{\mu}}^{1}NE_{\overline{\mu}}^{1}$ Sec. 5, Tl2N, R4E, etc.
KOSCH	Katherine M Fredrick W.		Norman E. Fike, etux	418181 W. Deed	1977 Sep.	27		AL A	119 910	Lot 3 Blk 5 Clark's Add. City Reedsburg
KLINGENMEYER	Dale G.	Verla E.	Robert G. Wright, etux	418229 W. Deed	1977		8:30		120	Pt: SELSW L Sec. 22, TllN, R6E
KOWALKE	Gary V.	The same of the sa	The Reedsburg Bank	418294 R.E.Sec.Agt	1977		8:30		120	Pt. W2SW1. Sec. 19-12-6.
KLINGEMEYER, Etal		Susan A	The Reedsburg Bank	418513 Mortgage	1977		3:45		120	Lot 1 Belterra Heights Tn. Excelsion in N2NW4 Sec. 36, Tl2N, R5E
er ere errettenstatud erabethaltenberannsanderer av ere 🗸 omnomets etterholosischenberanderer	Togonh C C	اد		418540	1977	1			120	
KOZIEL	Joseph S.,S	4 •	Catarino G. Diaz	Pr. Atty.	UCT.	12	2:20	PM	463	Power of Attorney - See Record

DO LOCATE NAME BY REFERENCE TO KEYTABLE IN FRONT OF THIS SECTION.

FAULTLESS RECORD INDEX									
<del></del>	GRANTOR  GIVEN NAMES A TO K	GIVEN NAMES L TO Z	GRANTEE	1. NO. OF INSTRUMENT 2. KIND OF INSTRUMENT	DATE OF	RECEPTION	<del> </del>  ¹	I. BOOK 2. PAGE	DESCRIPTION OF LANDS
KLINGELE	John W.	Marilyn R.	Wayne Stapleford, etux	418556 W. Deed	1977 Oct. 1	3 11:15		120 1484	Lot 4 Plat of Meadow View Est. Vil. Lake Delton
KLINGELE	John W.	Marilyn R.	The Baraboo National Bank	418632	1977	4:17		120	Lot 51 John Hoppe Sub. City of Baraboo.
KOLAN	JOINI W.	Roger	Bank of Spring Green	418720	1977	0 8:30		120	Pt: Lots 6 & 5 Blk 2 Orig. Plat Vil. Spring Green
Okadul-Bibblio Disanosmanas ma motara markama sa moti malindo alda Ardall/Alondindellal/Allinosidellal/Allinos	ne de la mentale de la manufactura de la manufac			Mortgage 418887	1977			121	
KNUTH		Richard A.	Farmers & Merchants bank	Mortgage 419283	0ct. 20 1977		Ш	17_	Pt. lot 3 Certified Survey No. 324 Vill. Loganville.
KLAWITTER, Est.	Cecil H.		Hazel Klawitter	Ord.Sum.Set 419285	1977			121	N½ Lots 5 & 6 Blk 17 Vil. West Baraboo
KOWALKE	Garvin R.	Roberta R	John C. Alvin, etux	W. Deed 419374	Nov. 10	_ 10:45	AM	. 597 121	Pt: $SW_{\mu}^{1}SE_{\mu}^{1}$ Sec. 36, Tl2N, R6E, etc.
KLIPP	Eugene W.	N. Kathleen	Farmers_&_Merchants_Bank	C.R.E.S.Agt 419408	Nov. 1	5 8:30		121	$SW_{4}^{1}NE_{4}^{1} & NW_{4}^{1}NE_{4}^{1} Sec. 3, T12N, R5E$
KNIPSCHIELD	Jeanne	Lorenz	Jeanne Knipschield	W. Deed 419545	Nov. 16	8:30	AM	772 121	Land in Sec. 1, TlON, R7E Vil. Merrimac-See Record
KLINGLER	Eleine M	Phillip	Kyra M. Klingler	Q.C.Deed 419664	Nov. 22	8:30	AM	938 122	Lot 378 Sioux Trails Add. Branigar's Dutch Hollow La
OWALKE	Elaine M. Kenneth I.		Irvin E. Kowalke, etux	W. Deed	Nov. 28	3:40	PM	161	Lot 8 Blk 2 Peck's Add. City Baraboo
KLINGENMEYER	Jacquelin K. Darrell R.		The Baraboo National Ban			9 12:02	11-	122 1 201	Reel 106 Image 328
COWALKE · ·	Elaine M. Kenneth I.,	SR.	United States of America Farmers Home Administration		1977 Dec. 1	4:00	11	122 280	Lot 5 & Pt: Lot 6 Draper's Sub. Vil. North Freedom
KORKOW	Carol E. George A.	•	Gerald A. Kowkow	419963 Asgmt.L.C.	1977	3:15		122 593	Pt. $SE_{4}^{1}SE_{4}^{1}$ , Sec. 7-11-7. Reel 116, Image 465.
KLINGENMEYER	Dale G.	Verla E.	The Reedsburg Bank	420117 Mortgage	1977	1 10:50		122 822	Tn. Freedom $N_{2}^{1}NE_{4}^{1}$ Sec. 21; $NE_{4}^{1}NW_{4}^{1}$ Sec. 21 & $SE_{4}^{1}SE_{4}^{1}$ Sec. 16, Till
, и на выпробления месяна инсовиция	Date G.	Patricia E.		420428	1978			123	`````
KOCHAN		Thomas G.	Mid-State Associates, Inc.	W.Deed 420438	1978	1:45		331 123	Lot 520 Netherlands Add. Branigar's Dutch Hollow Lak
KORKOW	Gerald A.		Curtis D. Meyers	Asgmt.L.C. 420453	Jan. 6	4:05	PM	352 123	Reel 116, Image 465.
CORKOW	Gerald A.	Maria	Curtis D. Meyers	W. Deed 420460	Jan. 9	_ 10:30	MA	374 123	Pt: $SE_{\mu}^{1}SE_{\mu}^{1}$ Sec. 7, TllN, R7E
COZYRA	A NAME OF THE ADDRESS OF THE PARTY OF THE PA	Tedeusz	John_Bielewicz,_etux	W. Deed 420581	Jan. 9	10:40	AM.	382 123	Pt: SE <sup>1</sup> <sub>4</sub> NW <sup>1</sup> <sub>4</sub> Sec. 4, T13N, R6E
TLAUS	Frederick C		George R. Gentili, etux	W. Deed	1978 Jan.	16 11:05	AM	552	Lot 6 Indian Heights Sub. in Gov. Lot 6 Sec. 10, TION, R7E, Tn. Merrimac
KLOTZ		Ruth Myron G.	Larry C. Roelke, etux	420600 W. Deed	1978 Jan. 1	7 11:05			Pt: Lot 13 all Lots 11 and 12 Klotz'sSub. Vil. Prairie du Sac being Pt: $SE_{\frac{1}{4}}NW_{\frac{1}{4}}$ Sec. 1-9-6
CON	Chester	Valeria	Bank of Wisconsin Dells	420662 Mortgage	1978 Jan. 20	8:30	MA	123 664	All Block 10 w/except. Kingsley's Sub. in $N_2^{\frac{1}{2}}$ SW $_{\frac{1}{4}}$ Sec. 16, T13N, R6E, Vil. LakeDelton
DRY, Etal		Lucille E. Lawrence G.	Frances J. Frenzel, etal	420714 Q.C.Deed	1978 Jan. 23	1 1		123	$W_{2}^{1}NE_{+}^{1}$ and $SE_{+}^{1}NE_{+}^{1}$ Sec. 15; $SW_{+}^{1}NW_{+}^{1}$ Sec. 14, Tl2N, R6E, w/except.
COSCH	Alvina		Frank Finn, etux	420726 Q.C.Deed	1978		il	123 747	N <sup>1</sup> / <sub>2</sub> NE <sup>1</sup> / <sub>4</sub> Sec. 6, T13N, R4E
	,,,			420796	1978		_	123	Lot 93 thru 100 incl. Hiawatha Sub. Vil. Lake Delton
KOPEC .	John .	Valentine	Thomas W. Webb	W. Deed 420824	1978	3:52		123	Lot 1 Cert. Surv. 687 Vol. 3 Cert. Surv. Page
KOSIK, Etal	Joseph F.		Gerald A. Sprecher, etux	420877	1978 Feb. 1	0 10:35		124 26	687 in Gov. Lot 6 Sec. 10-10-7 Tn. Merrimac
KOLEK	. Barbara R.	Robert J.	John Reichard, etux	Q.C.Deed 420878		9:40	- #		Pt: $NE_{\mu}^{1}SW_{\mu}^{1}$ Sec. 27, T12N, R6E Lot 1 Pine Acres <b>S</b> ub. Tn. Baraboo. Pt: $NE_{\mu}^{1}SW_{\mu}^{1}$
KOLEK, Etal .	Barbara R.	Robert J.	George F. Baker, Jr., etal	Esmt.	1978 Feb. 1		AM	124 27	Sec. 27, Tl2N, R6E
KOLEK	Barbara R.	Robert J.	Thomas A. Williams, etux	W. Deed	1978 Feb. 1	9:40	AM	12 <sup>1</sup> 4 28	Pt: $NE_{\overline{4}}^{1}SW_{\overline{4}}^{1}$ Sec. 27, Tl2N, R6E
KOLEK	Barbara R.	Robert J.	The Baraboo National Bank		1978 Feb. 1	11:10	AM	124 34	Lots 3 & 5 Fox Meadows Sub. Tn. Baraboo
KLAETSCH	Ervin W.	Marilyn J.	Bank of Wisconsin Dells	421056 Mortgage	1978 Feb. 9	1_ 1	AM	124 278	Lot 10 Sandy Acres Tn. Delton in $SE_{u}^{1}NE_{u}^{1}$ Sec. 6-12-6
OSIN, Est.	.Herbert P.		Marie Kosin	421111 Cert. Tem	1978 Feb. 1	3:40	PM	124 347	Pt: Sec. 1, TllN, R6E = See Record
	Elizabeth A.	e firminum neritabilituskulusum neritabilitähirinen etti liin Asurutus ur e mohas un en	State of Wisconsin Depart-	421273	1978			124	Lots 3 and 4 Block 1 Pages Sub. Fern Dell Sub.
KOMMERS, Etal	Fred R.,Jr. Kay A. Gary D.	Accountance of the State Control of Stat	ment of Natural Resources	Option 421405	1978	9:10		645 124	Sec. 31, Tn Delton T13N, R6E  Lots 9 & 10 Blk 4 Orig. Plat Vil. North Freedom
KLINGENMEYER	Gary D.	aringulature of the column to \$20000 perspectation and the column of the	The Reedsburg Bank	C.R.E.S.Agt 421497	1978	28 8:30		831 125	Pt: E2SE4SW4 Sec. 28, TllN, R5E Lots 4 & 5 Block 1 First Add. Victory Heights
KOMISAROW, Etal		Marva Sharyl	Willard L. Zimmerman, etux Adams Marquette	421586	Mar. 2	4:05	PM	15	City of Baraboo w/excepts
KOERBER		Raymond .	Electric Cooperative	Esmt. 421652	Már 6	1:45	PM	125 132 125	Pt: $SW_{\mu}^{1}NW_{\mu}^{1}$ Sec. 24, Tl2N, R6E
OERBER, Est.	Darlene M.	Olga M.	Earl W. Koerber .	Cert. Terr	.Mar. 7	11:08	. AM	227	Pt: $E_2^1 N E_4^1$ Sec. 21, T13N, R6E. Pt: $N E_4^1 N E_4^1$ Sec.21 etc.
KOPENHAFER	Edward E.	· 197 · Noticel Contro	The Reedsburg, Bank	412803 Mortgage	1978   Mar.   15	10:15	АМ		Pt: Lots 8,9,10 Blk 19 Reedsburg - See Record
KOPENHAFER	Edward.	7	Owen Manville	421804 Lease .	1978 Mar. 15	10:15	АМ	125 431	Lease - See Record
KLOPACK	Joseph	Susan	George R. Perry, etux	421921 W. Deed	1978 Mar. 20	3:52	PM	125 590	Lot 2 Cert. Surv. 232 Vol. 2 Page 232 in $SW_{\mu}^{1}SE_{\mu}^{1}$ Sec. 6-9-6 Tn. Prairie du Sac
KOZELKA	Faye A. John E.	Machine and the state of the section	The Baraboo National Bank	W. Deed 422000 C.R.E.S.Agt	1978   -	3 4:10	l l	125	Pt: S3/ $4E_2^1SE_4^1$ Sec. 12; $NE_4^1NE_4^1$ Sec. 13, TllN, R5E
KLEEBER		Madeline .	City of Reedsburg	422358 Esmt.	1978	8:30		126	Pt: Lots 1 & 2 Blk 12 Mott's 1st Add. City Reedsburg
	B	Sharyl.		422412	t · · t · ·	2 2:35			
KOERBER		Raymond R.	The Baraboo National Bank	422556	1978	1 1	]	126	Pt: SW <sup>1</sup> / <sub>4</sub> NW <sup>1</sup> / <sub>4</sub> Sec. 24, Tl2N, R6E
KOEHLER	Janice	Melvin C. Michele R.	Stanley F. Wodka, Jr., eta	1 W. Deed 422690	Apr. 1 1978	8 8:30	il	678 126	Pt: SW\(\frac{1}{4}\)NW\(\frac{1}{4}\)SE\(\frac{1}{4}\) Sec. 9, Tl3N, R6E
KLUGE	The same analysis resources of relations to a 1 th result to the contraction control of the control on the con-		rd, Jr. The Reedsburg Bank	Mortgage 422989	Apr. 24	9:45	AM	127	Pt: NWHNEH Sec. 32, T12N, R6E, Tn. Baraboo Lot 15 Blk 7 Steidtmann's Add. Vil. Sauk City in
KOLLER	Duane A. Helen	Viola	Bank of Spring Green	Mortgage 422977	May 5	8:30	AM -	355 127	SE <sup>1</sup> <sub>4</sub> SE <sup>1</sup> <sub>4</sub> Sec. 1, T9N, R6E  Vil. Prairie du Sac
KORB	Kenneth H.		Thorp Finance Corporation	Mortgage	1970 May 5	8:30			t: Lots 19,20,21,25 Replat of Blk 2 Keysar's Sub.
	Beverly K.		•	423239	1978	1		127	<del>"</del>

	LOCATE NAME E	REFERENCE TO K	EYTABLE IN FRONT OF THIS SECTION.					(24 <b>-</b> \$)
FAULTLESS RECORD INDEX  G	RANTOR			I. NO. OF INSTRUMENT	DATE OF R	ECEPTION	1. BOOK	BECCOUNTS OF LANDS
SURNAME	GIVEN NAMES A TO K	GIVEN NAMES L TO Z	GRANTEE	2. KIND OF INSTRUMENT	MONTH DAY	HOUR PART		DESCRIPTION OF LANDS
				423283	1978		127	SET Pt:/SET Sec. 1, T9N, R6E being R5: Lot 15 Block 7
KOLLER	Duane A.		Bank of Spring Green	Mortgage 423313	May 17 1978	8:30 AM	783 127	Steidtmann's Add. Vil. Sauk City Pt: Lots 8, 9, 10 Block 19 City Reedsburg. Reel
KOPENHAFER	_Edward		Edward E. Kopenhafer, etux	Affidavit		8:30 AM	829	125 Image 425 and Reel 125 Image 427
KOERBER	Earl		Linda Steyer	423364 W. Deed		3:15 PM	127 900	Pt: $E_2^{\frac{1}{2}NE_4^{\frac{1}{4}}}$ Sec. 21, T13N, R6E, etc.
	- and notices relative to	par y aur aus derreichteidereichte fürderschreibteider derreichte derreichte derreichte der eine er		423372	1978		127	Lot 1 Cert. Surv. 735 Vol. 3 Cert. Surv. Page 735
KLICKER	Daniel F.		_Alexander_Wolodkowicz, e	ux_Land_Con 423433	tr. May 22 1978	8:05 AM	912_	in $SE_{\overline{\mu}}^{1}NE_{\overline{\mu}}^{1}$ Sec. 33, T13N, R6E, Tn. Delton $N^{\frac{1}{2}}NE_{\overline{\mu}}^{1}$ , Sec. 21; $SE_{\overline{\mu}}^{1}SE_{\overline{\mu}}^{1}$ ,
KLINGENMEYER	Dale G.	Verla E.	The Reedsburg Bank	Mortgage 423442	May 24 1978	8:30 AM		Sec. 16, all li-5 Town of Freedom.
KLINGENBERG	Geraldine Emil_M	•	The Reedsburg Bank .	_Mortgage		10:00 AM	77	Land in Juneau County - See Record.
KLINGENMEYER, etal_		Randy	Township of Excelsion	423448 Q.C.Deed		12:45 PM	128	Pt. NW4NW4, Sec. 36-12-5 Town of Excelsior.
KLEPPER	Eileen F. Harlan L.		Bank of Prairie du Sac	423618 Mortgage	1978		128	Lot 34 Har-Low Acres Town Prairie du Sac being pt. W2SE4, Sec. 31-10-6.
		*		423790	1978		128	
KOSIK, Etal	Joseph F.		Kindschi's Inc.	W. Deed 423793	1978	4:11 PM	128	Pt: SW4 Sec. 3, TlON, R7E, Tn. Merrimac Lot 48 Indian Heights Sub. in Gov. Lot 6 Sec. 10
KOSIK, Etal	Joseph F.		Devil's Land Co., Inc.	W. Deed 423810	June 5	4:11 PM	128	TION, R7E, Tn. Merrimac
KOEPP	Elmer_H.	· managementation . Annual or the extra contrasting decreases contribution after all	Robert L. Schmidt, etux	W. Deed	June 6	12:40 P	M 630	Pt: Lots 3 & 4 Blk 2 Warren's Second Sub. City Bare
KON	Chester	Valeria	Dells Lumber & Construction, Inc.	423903 Mortgage	1978 June _9	3:10 PM	128 830	Pt. Naswi, Sec. 16-13-6 Vill. Lake Delton.
KLAETSCH	Joyce E.	cano no finalizatione	Baraboo Federal Savings and Loan Association	424038 Mortgage	1978 June 15		129	Pt: Lots 1 & 2 Hock 8 Village of West Baraboo form. Orig. Plat of Lyons
	Access Accessful control of the Cont		The First National Bank	424128	1978		129	
KLEMM	Curtis F.	Mary E.	and Trust Co. of Baraboo	Mortgage 424090	June 19 1978		129	E 7
KOSIK, Etal	Joseph F.		Harry A. Eichmann, etal	Land Contr	June 19	8:15 AM	164	Lot 1 Cert. Surv. 722 Vol. 3 Cert. Surv. Page 722 in Gov. Lot 6 Sec. 10-10-7 Tn. Merrimac Assessor's Lot 43 Assessor's Plat City of Reedsbur
KNUTH	Dennis G.	Marsha A.	James F. Gavin, etal	424226 W. Deed		8:30 AM		Pt: $SE_{4}^{1}SW_{4}^{1}$ Sec. 3, Tl2N, R4E
KOPECKY	Tomordia W 1 1	Sharon M. Rodney K.	State of Wisconsin Department of Veterans Affairs	424266 Mortgage	1978 June 23	,	129	Pt: Lot 1 Blk 2 Moore & Drown's Add. City Baraboo being Pt: NE4SW4 Sec. 35-12-6
- 10 / 111 00 00 0 1 10110 1 1 10100 1 1010 1 1010 1 1010				424416	1978		129	The state of the s
KOEPP	Ethel		Dolores M. Waldo	Pr.Atty 424506	1978		129	Lot 4 and Pt: Lot 5 Block 2 Owne's Sub.
KNICKMEYER	Donna J.	. William W.	Bank of Prairie du Sac	Mor tgage 424733	July 3 1978	10:30 AM	744 130	Prairie_du Sac
KLAPPER		Patricia D	J.Jerome Karaus, etux	Assign.L.C	July 12	4:00 PM	107	Reel 130 Image 105
KLAPPER	, , , , , , , , , , , , , , , , , , , ,	Patricia D	Frank O. Klapper	424734 Affidavit	1978 July 12	4:00 PM	108	Lots 1 & 2 Block 44 Vil. Lake Delton form. Delton Pt: Lot 3 Blk 44 Vil. Lake Delton, etc.
KOWALKE	Clarence E.		Gilbert R. Barton, etux	424726 W. Deed	1978 July 12	3:15 PM	130 94	Pt: SW4NW4 Sec. 1, TllN, R6E, City Baraboo, etc.
A STATE OF THE PARTY OF THE PAR	Clizabeth A.	, a	State of Wisconsin (Depart	424760	1978		130	Lots 3 & 4 Blk 1 Pages Sub. Fern Dell Sub. Sec.31-1
KOMMERS, Etal	Fred R., Jr.		ment_of_Natural_Resources)	W. Deed 424911	July 13 1978	l I.	130	Lot 14 Block 35 Village of Delton
KOUTROMANOS		Louis	Richard V. Marsich, etux	₩.C.Deed 424915	1978	11:59 A	130	Pt: NW4SW4 Sec. 21-13-6
KOUTROMANOS	Ta-k1	Louis	Richard V. Marsich, etux	Affidavit	July 19 1978	4:10 PM	348 130	Reel 114 Image 794
KLEBESADEL	Esther James A.		Robert L. Dunihue, etux	424928 W. Deed	July 20	10:30 A	M 367	Unit 14 Mars Bldg. Lower Level Rocky Glen, Cond.
KLINGENMEYER		Nancy Randy	he Reedsburg Bank	424982 C.R.E.S.Agt	1978 July 24	8:30 AM	130 452	Lots 1,2,4,5,6,10,11, Blk 1 & Lots 1,4, 20 Blk 2 in $SW_{\frac{1}{4}}NW_{\frac{1}{4}}^{\frac{1}{4}}$ Sec. 15, TllN, R5E aban. add. Plat LaRue
KNUTH	Howard		Dennis Knuth, etux	98980 Bill of Sal	1978	' ' '	TATTED	Farm equipment - see record
A TO TO CONTINUE OF THE STATE O				425234	1978	i 1	130 797	Cert. Surv. 764 Vol. 4 Cert. Surv. Page 764
KOWALKE	Gary V. Jolene M.	Susan	The Reedsburg Bank	Mortgage 425254	Aug. 2 1978		130	in $SE_{4}^{1}NW_{4}^{1}$ Sec. 28-12-6
KNOOP	Harlan R.		George A. Gogue, etux	W. Deed 425312	Aug. 3	8:30 AM	830 130	Lot 5 Blk 12 Moore and Drown's Add. City Baraboo
KORFMACHER, Est.	John A.	F FFRMS - DOME MANUE AS A LANGUA AND F THE FIRST SOUTH ASSESSMENT CONTRACTOR AND A SAIL.	Marion D. Kormacher	Abr.Fin.Jdg	. Aug. 3	1:40 P	M 914	Pt: Frac. 3 Sec. 36, TlON, R6E, etc.
KORZENDORFER	* : : : : : : : : : : : : : : : : : : :	Theresa	Augusta Burens Asg	425398 mt.Int.Lease		2:20 PM	131	Apt. #16 Bldg. C. Bluffview Courts.
KOWALKE	Emma T. Clarence E.		Emma T. Kowalke	425512 W. Deed	1978 Aug.10	3:40 PM	131	Lot 4 Plat of Northdayl Vil. West Baraboo
* '.	""oras orice" me"	Morris		425668 W. Deed	1978	3:58 PM	131	Land in Sec. 1, TllN, R6E
KOSIN	Goldie	Marie .	Pamela H. Beyer	425656	1978		131	and the second s
	Harry		James E. Quandt, etal	W. Deed 425829	Aug. 17	9:17 AM	461	
KLEIN		Loranz A.	Henry V. Scoles, etux	Satn.	Aug. 25	115 P	M 717	Volume 214 of Mortgages on page 515
KLINGENMEYER, Etal		Randy	Earl Helder, etux	425950 W. Deed	1978 Aug. 29	3:40 PM	131 875	Lot 1 Bellterra Heights Tn. Excelsior being in NZNW Sec. 36, T12N, R5E
KOLTON, Etal, Truste	ac Tammal 24		Trustees Arthur O. Armstrong, etal	426028	1978		132	Vol. 279 Mtgs. on page 200. Pt: $SE_{ij}^{1}SE_{ij}^{1}$ & $SW_{ij}^{1}SE_{ij}^{1}$ Sec 18 & $NE_{ij}^{1}$ & Gov. Lots 1 & 2 Sec. 19, t8N, R4E, etc.
	_		Trustees	426029	1979	3:00 PM	132	Pt: SELSEL & SWLSEL Sec. 18, & NEL & Gov. Lots 1&
KOLTON, Etal, Trustee	ss Jerrold D	AN THE INVESTIGATION PROPERTIES PROPERTY TO P 2 3 A S. (8) ARMS P	Arthur O. Armstrong, etal/ Trustees	Q.C.Deed 426030	Sep.   1   1978	3:00 PM	1	Sec. 19, Ton, RuE, In.Spring Green, etc.
KOLTON, etal, Truste	es Jerrold D	<u> </u>	Arthur O, Armstrong, etal/ Trustees	_Asgmt.Mtg.		_3:00 PM	III .	Volume 279 of Mortgages on page 200.
KOLTON, etal, Truste	es Jerrold D	••	Arthur O. Armstrong, etal/	Asgmt.Mtg.	Sep. 1	3:00 PM	132	Iowa County - See Record.
KLEINSCHMIDT	Ewald		Osçar M. Baumgarten, etux	426084 W. Deed	1978		132	Lot 1 Blk 3 Lieder's Add. Vil. North Freedom
	Emma Adelmer	/	Oscar M. Baumgarten, etux State of Wisconsin Dept.of Agriculture, Trade & Consumer Protection etal	426099 Farm Pres A	1978 gt.Sep. 6		132	$W_{2}^{1}$ SW $_{4}^{1}$ Sec.35,TllN,R4E; NE $_{4}^{1}$ NW $_{4}^{1}$ Sec.36,TllN,R4E; SW $_{4}^{1}$ SW $_{4}^{1}$ Sec.27 & N $_{2}^{1}$ NW $_{4}^{1}$ Sec.34,TllN,R4E,etc.
KNUTH, etal	Jolene			426205	1978		132	
_KNOOP	_Harley		The Baraboo National Bank	Mortgage . 426223	Sep. 8	1:25 PM	355 132	Pt:NELSEL Sec.28, T12N, R6E, etc. See record.
KOFFLER	Ella D.	Peter	Bartlett A. Olson, etux	W. Deed	Sep. 8	4:07 PM	1 382	Pt: Gov. Lot 2, Sec.2, TlON, R7E.
KOSIK, etal	Joseph F.		Devil's Land Co. Incorpora			10:16 AM	132 638	Lot 13 Indian Heights Sub. loc. Gov't lot 6
KOSIK, etal	Joseph F.		Devil's Land Co. Incorpora	426423	1978	1:50 PM	132_	Lot 14 Indian Heights Sub. loc. Gov't lot 6
TDAS CAT	oosepii F.		B Dank Co. Incorpora	Mor Hener	п реры 10			i beca to-to-; town werringe.



24-T	D LOCATE NAME	BY REFERENCE TO K	GENERAL EYTABLE IN FRONT OF THIS SECTION.					***		
	RANTOR		GRANTEE	1. NO. OF INSTRUMENT	DATE	OF F	ECEPTIO		1. BOOK	DESCRIPTION OF LANDS
SURNAME	GIVEN NAMES A TO K	GIVEN NAMES L TO Z	GRANTEE	2. KIND OF INSTRUMENT	MONTH	DAY	HOUR	PART OF DAY	2. PAGE	DESCRIPTION OF LANDS
KLINGAMAN, etal	Diana Frawle	, <b>y</b>	Gladys Frawley	426465 Q.C.Deed	1978 Sep.	19	2:45	PM.	132 707	Pt. $SE_{\mu}^{1}NE_{\mu}^{1}$ , Sec. 17-12-5.
KONKEL		Walter	Allen Zurbuchen, etal	426460 Satn.	Sep.	19	11:15	AM-	132 701	Volume 211 of Mortgages on page 362.
KONKEL, Estate	George		Walter R. Konkel	426461 Dom.Letter	1978 Sep.		11:15	AM.	132 702	Domiciliary Letters - See Record.
KNOWER		Raymond S.	The Baraboo National Bank	426512 Mortgage	1978 Sep.	20	3:40		132	Pt. $NE_{4}^{1}SE_{4}^{1}$ , Sec. 16-12-6, etc. Pt. $SE_{4}^{1}SE_{4}^{1}$ , Sec. 16-12
KOPEC	John	Valentine	Thomas W. Webb	426533 W.Deed	1978 Sep	21	11:15		132	Lots 85,86,87,88,89 Hiawatha Sub. Vill. Lake Delton.
KOWALKE		Lawrence	Irvin Kowalke	426728 W.Deed	1978 _Sep.	29	4:10	PM	133	N1 lot 1 & 2 Blk. 7 Baraboo form. Adams.
KLINGENMEYER, etal		Randy	Earl N. Helder, Sr., etux	426760 W.Deed 426970	1978 Oct.	2	<b>ት:</b> 00	PM	133 153	Lot l Bellterra Heights Town Excelsior loc.
KORKLEWSKI	Fredrick':		Patricia Korklewski	Q.C.Deed			<u>ቱ</u> :00 8:30		133 495	Land in Sec. 17, Tl3N, R5E, Tn. Dellona
KNUTH	Howard J.	Ramona K.	The Reedsburg Bank	427063 Mortgage	Oct.		9:30	AM.	133 630	$E_{2}^{1}NW_{4}^{1}$ Sec. 22; $E_{2}^{1}S_{2}^{1}S_{2}^{1}SW_{4}^{1}$ Sec. 15 w/except. $NW_{4}^{1}SE_{4}^{1}$ Sec. 15, T12N, R4E, etc.
CNIOLA	Dolores V. Edward W.		Dean R. Oetzman, etux	427222 Mortgage	<b></b>	24	. 8 <b>:</b> 30	AM	133 889	Lot 1 Cert, Survey No. 832, rec. Vol. 4, page 832 loc. NEWNW & NWWNEW, Sec. 15-13-3.
KLEEBER, Estate	W Anto-morphological constitution and conficulties and co	Willard	Mildred Kleeber	427324 Fin.Jdgmt.		27	8:30	AM.	134 72	An undivided int. in; Pt. lot 5 Blk. 15 Orig. Plat City Reedsburg. Pt. SETNWT, Sec. 10-12-4 City Reedsbu
KOBERSTEIN	Edward L.	Susan Ann	Edward William Schmitz, et	427331 ux W.Deed			10:00	AM	134 89	Certified Survey #202, rec. Vol. 2, page 202, pt. lot 7 Blk. 6 Ellinwood & Stone's Add. City Reedsb
KLEEBER	Cheryle I.	Ralph D.	Martin Koenecke, Jr.	427405 W.Deed	1978 Oct.	31	10:40	   MA	134 197	Pt. NWINEI, Sec. 29-12-4 Town Reedsburg.
KLINGAMAN	Diana K. Bradley W.		The Reedsburg Bank	427628 Mortgage	1978 Nov	3	1:30		134	Lot 2 Cert. Surv. 259 Vol. 2 Cert. Surv. Page 259 in Pt: SEuSeu Sec. 17, Tl3N, R5E
KNOOP		Lena	Donald W. Frisch, etux	427620 Land Contr.	1978	3	11:10		134	Pt: N <sup>1</sup> / <sub>2</sub> SW <sup>1</sup> / <sub>4</sub> Sec. 6, Tlln,R6E
KLEIBER	Dorothy M.		Roger K. Zimmerman, etux	427908 W. Deed	1978 Nov.	17	8:30		135	Lot 70 Ault's Add. Lake Virginia Tn. Excelsion
KLEIN		Shirley E. Philip E.	Boardwalk Realty, Inc.	428152 Q.C.Deed	1978 Nov	28	2:20		135	Lot 10 Cedar Knoll Sub.
KOZELKA	Faye A. John E.	MODERATE TO BE TO THE TOTAL THE STATE OF THE	Rodney E. Stevenson, etal	428395 Option	1978 Dec		11:15		135	Pt: $E_2^1$ SE $_4^1$ Sec12 & NE $_4^1$ NE $_4^1$ Sec.13,TllN,R5E,Tn.Freedom.
KOZEL	Joanne R. Gary K.	THE PROPERTY OF THE PROPERTY O	The First National Bank and Trust Company of Barab	428602	1978 Dec	1 1	4:07		136	Lot 7 Blk 4 A.G. Tuttle's Sub. City Baraboo. Lot 29 Pine Acres Sub. Tn. Baraboo in NEuSW Sec. 27-12-6
KOWALKE	Elsie		Ervin Kowalke	428793 Q.C.Deed	1978 Dec.			PM	136 533	No Lots 1 & 2 Blk 7 Baraboo, form. Adams
KOBZA .	Eugene J.	Mary Ann	Betty Nudelman	428802 W. Deed	1978		8:30		136	$SE_{\mu}^{1}SW_{\mu}^{1}$ Sec. 10; and Pt: $NE_{\mu}^{1}NW_{\mu}^{1}$ Sec. 15, T13N, R5E, Tn. Dellona
KOBZA	Eugene J.	. Mary Ann	Betty Nudelman	428879 Land Contr.	1979	<b>d</b>	8:30		136	$SE_{\mu}^{1}SW_{\mu}^{1}$ Sec. 10 Pt: $NE_{\mu}^{1}NW_{\mu}^{1}$ Sec. 15, T13N, R5E, Tn. Dellona. Pt: $SW_{\mu}^{1}NW_{\mu}^{1}$ Pt: $NE_{\mu}^{1}SW_{\mu}^{1}$ Pt: $SE_{\mu}^{1}NW_{\mu}^{1}$ Sec. 11-13-5,
KOSIK, Etal	Joseph F.	The second contract of the second contract of	Devil's Land Co., Inc.	428914 W. Deed	1979 Jan	1 1	10:35		136	Lot 40 Indian Heights Sub. in Gov. Lot 6 Sec. 10, TION, R7E, Tn. Merrimac
ONICKI	Constance L. James H.		The Baraboo National Bank	429149 Mortgage	1979 Jan.	16	2:35	PM	137 114	Lot 20 Rolling Meadows Sub. city of Baraboo in NW14NE14 Sec. 35-12-6
KNUTH	Joyce E.	Vernon H.	Baraboo Federal Savings and Loan Association	429142 Mortgage	1979 Jan.	16	11:52	АМ	137 103	Lot 1 Cert. Surv. 864 Vol. 4 Page 864 Cert. Surv.
KNUTH, Etal	Joyce E.	Vernon H.	Vernon H. Knuth, etal	429267 Well Esmt.	197 Jan	9	11:	,,,,,,,,,,,,,,,,,,,,,,,,,,,,,,,,,,,,,,,	137	Cert. Surv. 864 Lot 1
KONICKI	Constance L. James H.		George A. Paske, etux	429463 W. Deed	1979 Feb	<b>,</b>	11:00		137	Lot 12 Fox Meadows Sub. Tn. Baraboo, etc.
KLINGBEIL		Vera M.	Vera M. Gwin	429519 Ord.Chg.Name			10:06		137	Order for Change of Name - See Record
KOWALKE	Geneva Irvin	The second secon	The Baraboo National Bank	429540 Mortgage	1979 Feb.		2:55		137 696	N <sup>1</sup> / <sub>2</sub> Lots 1 & 2 Blk 7 Baraboo form. Adams
KOPACZ		Sandra J. Robert J.	Mitchell Wozniak, etux	429604 W. Deed			8:30	AM	137 793	Lots 9 thru 12 Lower Dells Vil. Sub.
KOEHLER .	Daniel E.	Mary P.	Samuel T. Priola, etux	429678 Mortgage		15	11:45	AM	l'	Lots 27 & 28 Falcon Add, Lake Redstone Sub., etc.
KLUEVER	Gary H.		Gary H. Kleuver, etal	429859 Affidavit	1979 Feb	26	2:4	5 P	138 M 243	Reel 117 Image 134. $SE_{\overline{4}}^{1}NW_{\overline{4}}^{1}$ and Pt: $SW_{\overline{4}}^{1}NW_{\overline{4}}^{1}$
KLUEVER, Etal	Gary H.		James A. Urness, etal	429861 W. Deed	1979 Feb.				138	SELNWL and Pt: SWLNWL Sec. 30, T9N,
KOWALKE	Deborah L.	Thomas A	Production Credit Association of Baraboo		1979 "	1	2:10		138	R4E, Tn. Spring Green Lots 4 & 5 Plat of Sandy Acres Sub. in SE <sup>1</sup> / <sub>4</sub> NE <sup>1</sup> / <sub>4</sub> Sec. 6, Tl2N, R6E, Tn. Delton
KLUEVER, Etal	Gary H.	, and the second	Gerald J. Meixelsperger	429928 W. Deed	1979 Mar.		8:30		138	NW\\(\frac{1}{4}\)NW\(\frac{1}{1}\) Sec.30,T9N,R4E.
KLUEVER, Etal	Gary H.			A service of the serv	1979				138	$NE_{u}^{1}NE_{u}^{1}$ & $N_{z}^{1}SE_{u}^{1}NE_{u}^{1}$ Sec. 25, T9N, R3E.
KNULL	David W.	Linda S.	Richard A. Lawinger, etux United States of America Farmers Home Administration		Mar. 1979 Mar.		8:30 8:10		338 138 328	Lot 7, Block 1, Apker's Add. to Vil. of LaValle.
KOVARS	David He	Rollin J.	Janet B. Dischler	430157	1979				.138	
KLUEVER, etal	Gary	A S Control of Life Control of		Q.C.Deed 430214	1979		12:50		18	Pt. $NE_{\overline{4}}^{1}SW_{\overline{4}}^{1}$ , Sec. 29-10-4. $SE_{\overline{4}}^{1}NW_{\overline{4}}^{1}$ & pt. $SW_{\overline{4}}^{1}NW_{\overline{4}}^{1}$ , Sec. 30-9-4 Tn. Spring Green.
CNOOP .		Lena	Gary Kluever, etal partne Donald W. Frisch, etux	rshipResol. 430278 _W. Deed	Mar. 1979 Mar	19.	.8:30 _11:1		360 138 831	$NE_{\frac{1}{4}}^{\frac{1}{4}} \& N_{\frac{1}{2}}^{\frac{1}{2}}SE_{\frac{1}{4}}^{\frac{1}{4}}$ , Sec. 25-9-3 Tn. Spring green, etc. Land in Sec. 6, TllN, R6E
KOZELKA	Faye A John E.	,	Rodney E. Stevenson, etal	430611 W. Deed	1979 Apr.	Ί. Ι	2:52		139	Pt: $E_2^1 S E_4^1 S e c$ . 12, TllN, R5E & $N E_4^1 N E_4^1 S e c$ . 13-11-5
KOZEL, etal	John E. JoAnne Gary		Stephen Proctor, etal	430708	1979				139 464	Lots 29,30,31,32 & 33 Pine Acres Sub. Town Baraboo pt. NELSWL, Sec. 27-12-6. Lots 19, 20, 21, 25 Replat of Blk. 2 Keysar's
KORB	Helen Kenneth H.	Viola Melvin	Wisconsin Finance Corpcar		Apr. 1979 Apr.		9:45 10:0		139 638	Baraboo pt. NEASWA, Sec. 27-12-6. Lots 19, 20, 21, 25 Replat of Blk. 2 Keysar's Sub. Vil. Prairie du Sac w/except.
KLUENDER, Estate by	**************************************	Mae	Donald R. Dopp, etux	431114	1979				140_	
•	Eugene	Leo	W = P	431191	Apr. 1979				132	Pt. lot 8 & lot 9 Withington Add. City Baraboo.
KNUTH, etal	Howard Florence	Lyle	John P. McSweeney, etal Carmen J. Stevens	W.Deed 431196	1979		LO:45		233_ 140	Land in Blk. 24 Orig. Plat City Reedsburg.
KOHLMEYER	Darlene E.	7.7.2 7 7	First National	Land Cont. 431219	May 1979		0:45		238 _140_	Lot 1 Assessor's Plat #1 Town Honey Creek.
1204444444444	DOTTETTS E.	William E.	Bank of Casper	Mortgage	May	<u>. 31</u>	8:30	AM	263	Pt. NW1NE1, Sec. 22-11-3.

130	LOCATE	NAME	BY	REFERENCE	TO	KEYTABLE	IN	FRONT	OF THIS	SECTION.

FAULTLESS RECORD INDEX	DOCATE NAME E	REFERENCE TO KE	EYTABLE IN FRONT OF THIS SECTION.							( <u>24-u</u> )
G	RANTOR		GRANTEE	1. NO. OF INSTRUMENT 2. KIND OF INSTRUMENT		T I	ECEPTIO	N PART	1. BOOK	DESCRIPTION OF LANDS
SURNAME	GIVEN NAMES A TO K	GIVEN NAMES L TO Z		2. KIND OF INSTRUMENT	MONTH	DAY	HOUR	OFDAY	2. PAGE	
KOSIK, etal	Joseph F.		Devil's Land Co., Incorpor	431335	1979 May	8	9:15	ΔМ	140 440	Lot 32 Indian Heights Sub. loc. Gov't. lot 6, sec. 10-10-7 Town Merrimac.
-	Constance L.	-monadevaluestrationers i n === ter (1820/2014) multima regire i ademakarioner i		431385	1979				140	Lot 20 Rolling Meadows Sub. City Baraboo,
KONICKI	James_H	At the Galland and Control of Con	The Baraboo National Bank	431386	1979		1:50		514 140	pt. NW4NE4, Sec. 35-12-6.
KOSAK	June C.	Wilfrid J.	Steven R. Blakeslee	W.Deed 431517	May 1979	9	2:00	PM _	515 140	Pt. SELSEL, Sec. 9-12-4 City Reedsburg.
KOSAK	June C.	Wilfrid J	Farmers and Merchants Bank	R.E.Sec.Agt	May 1979	15_	.8:30	AM·	684 140	Pt. SE4SE4, Sec. 9-12-4 City Reedsburg.
KLEJMAN	Helga		Household Finance Corporat		May 1979	16	8:30	AM	701 140	Pt. $SE_{+}^{1}$ Frac. $NE_{+}^{1}$ , Sec. 1-12-6, etc.
KLAWITTER	Hazel	, populare party . w com- all de laboration de laboration as an employed laboration as a compression of the laboration and the laboration as a compression of the laboration and the lab	Barbara A. Ploof	431570 Land Cont.	May	16	3:35	PM	752	Pt. lots 5 & 6 Blk. 17 Vill. West Baraboo form. L $NE_{\overline{L}}^{1}NW_{\overline{L}}^{1}; NW_{\overline{L}}^{1}NW_{\overline{L}}^{1}; SW_{\overline{L}}^{1}SW_{\overline{L}}^{1}; SW_{\overline{L}}^{1}SW_{\overline{L}}^{1}; NE_{\overline{L}}^{1}SW_{\overline{L}}^{1};$
KORTBEIN	Glenda M. James C.	, , , , , , , , , , , , , , , , , , ,	   Wisconsin_Savings_Associat	431622 ion Mtg.	1979 May	18	10:15	AM	.140 838	NEthwit;
KOHLMEYER,_etal	Darlene_E.	William E.	Gary W. Korth, etal	431738 Option	1979 May	24_	8:30	AM	141 59	Pt. NW1NE1, Sec. 22-11-3.
CNUTH	Howard J.	Ramona K.	General Telephone Company of Wisconsin	431801 Easement	1979 May	25	2:20	PM	141 242	Pt. NElNWl, Sec. 22-12-4 Town Reedsburg.
	Joanne R.		Robert A. Baek, etux	431924 W.Deed	1979		2:50		141	Lot 7 Blk. 4 A.G. Tuttle's Sub. City Baraboo.
KOZEL	Gary K.			432109	1979				141	Pt. SEUSEU, Sec. 7-11-7.
	Gerald A.	IN THE THE SE SECURIORISTICATION AND ADMINISTRATE CONTRACTORISTICATION .	Fred Schmidt, etal	W.Deed 432126	June 1979		-		141	
KOEPP	Glenda	Lillian Quindt	The Baraboo National Bank Production Credit Assoc.	Mortgage_ 432243	June 1979	8	3:20	PM	712 141	Lots 7 & 8 Blk. 1 Hill's Add. City Baraboo.  NELTHEL Sec. 19: NETHWL Sec. 20. TI2N. R4E; WESWL:
KORTBEIN	_James_C	-	of Sparta	Mortgage 432266		13	_8:30	_AM		$NE_{\overline{\mu}}^{\frac{1}{2}}NE_{\overline{\mu}}^{\frac{1}{2}}$ Sec. 19; $N_{\overline{\nu}}^{\frac{1}{2}}NW_{\overline{\mu}}^{\frac{1}{2}}$ Sec. 20, T12N, R4E; $W_{\overline{\nu}}^{\frac{1}{2}}SW_{\overline{\mu}}^{\frac{1}{2}}$ ; Pt: $S_{\overline{\nu}}^{\frac{1}{2}}NW_{\overline{\mu}}^{\frac{1}{2}}$ Sec. 20, T12N, R4E.
KORKOW	Gerald	of the control of the supplying the states and the control of the control of the control of the control of the	Robert Rabyor	R.E.S.Agt.	June	14	8:30	AM	912	Pt. $SE_{\frac{1}{4}}^{\frac{1}{4}}SE_{\frac{1}{4}}^{\frac{1}{4}}$ Sec. 7, TllN, R7E $NF_{\frac{1}{4}}^{\frac{1}{4}}NE_{\frac{1}{4}}^{\frac{1}{4}}$ Sec. 19-12-4; Pt: $NW_{\frac{1}{4}}^{\frac{1}{4}}Sec$ . 20; Tl2N, R4E;
KORTBEIN	James C.		Sinkule Real Estate	432287 Mortgage			8:30	AM	141 942	W는SW나 Sec. 20; NE나SW나 Sec. 20; NW나 Sec. 20-12-4
KORTBEIN	James C.		Hoeschler Realty Corporati	432361 on Mortgage	1979 June	19	8:30	AM	142 94	NE <sup>1</sup> <sub>4</sub> NE <sup>1</sup> <sub>4</sub> , NW <sup>1</sup> <sub>4</sub> Sec. 20, T12N, R4E w/except
KOBZA	Bruce A.	Shannon S.	Bank of Spring Green	432441 Mortgage	1979	į	8:30		142	Lot 12 pt. lot 11 Blk. 12 Vill. Spring Green.
KNUTH	Howard	Ramona		432502 W.Deed	1979		11:10	1 1	142	Lot 5 Blk. 12 Clark's 2nd Add. City Reedsburg.
man as ( ) is to a constant the control of the cont	A SI SISTEMA MARKALLA	The second of th	Marsha L. Davis Western Federal Savings	432625	1979	•			142	Lot 1 Cert. Surv. 915 Vol. 4 Cert. Surv. Page 915 in NE 4NW Sec. 18-12-4, Th. Reedsburg
KLANG	Barbara J.	William F.	and Loan Association		1979		9:30		142	Lot 1 Cert. Surv. 856 in Vol. 4 Page 856 being Pt:
KOPF	Gordon D.	Lois A.	The Reedsburg Bank	Mortgage 432621	1979		9:30		142	Lot 16 Vil. Loganville, etc.  Lot 9 Blk 3 Ellinwood and Stone's Add.
KOZAK	Annie M. Essie O.	Walter D.	The Reedsburg Bank	Mortgage 432669	June 1979	29	9:30	AM	486 142	City Reedsburg in SW4NE4 Sec. 9-12-4
KNOOP	Herman W.	· min dans the simulation and simulation of the	Sidney E. Ballweg, etux	W. Deed	July		11:3	30 A	1 560	Land in Blk. 3 Litchfield City Baraboo
KOHLMEYER	Darlene E.	William E.	Gary Korth, etux	433043 W.Deed	1979 July	20	1:35	PM	143 194 143	Pt. NW\u00e4NE\u00e4, Sec. 22, TllN, R3E. Lot 2 Cert. Surv. 934 Vol. 4 Page 934 in SW\u00e4SE\u00e4
KOBERSTEIN	Carolynn M. Charles D.	енимунуцияминуния отники терени маранда этиллену ин жимин эти теменичения	Peter L. Vissat, etal	433139 Land Contr		25	12:40	PM	325	Sec. 2-11-7 Tn. Greenfield
KLINGENMEYER	Jerrold R.	Sharon M.	The Reedsburg Bank	433247 C.R.E.Agt	1979 July	30	8:30	AM	143 457	Lot 14 Blk 2 Lieder's Add. Vil North Freedom
KOWALSKI		Thomas	Lester Large	433301 W. Deed	1979 July	31	8:30	AM	143 661	Lot 13 Blk 11 South Park Add. City Reedsburg
	Togonh Ti	, 200 1 1871112 20030 342		433332	1979	İ			143	Lot 44 Indian Heights Sub. loc. Gov't. lot 6,
KOSIK, etal	Joseph F.		Devil's Land Co. Incorpora	433469	Aug. 1979	I		]	143	Sec. 10-10-7 Town Merrimac.  NWTNET Sec. 29, T12N, R4E and Lot 7 Blk 23  Orig. Plat City Reedsburg,
KLEEBER	Cheryle I.(V	vagner <u>)</u>	Farmers & Merchants Bank	Mortgage 433634	Aug 1979	i	10:30	1 1	144	Lot 1 Cert. Surv. 934 in Vol. 4 Page 934 in SW1
KOBERSTEIN	Charles D.	AND VINIBLE FOR SHE AND AND AND AND THE PERSONS A SUPPLICABILITY OF	Arthur L. Newell, etux	Land Contr 433714	1979	<b>)</b>	8:45		144	SE <sup>1</sup> Sec. 2, TllN, R7E, Tn. Greenfield
KOPEC	John	Valentine	Thomas Webb	Land Contr. 433818	1979		2:05	PM	364 144	Lots 101 thru 105 Hiawatha Sub.
KOWALKE	Dennis D. Darlene	Ruth A.	Robert L. Jackson, Sr., et		Aug.		2:40	PM		Lot 5, pt. lot 4 Plat Raven Estates In. Baraboo. Lot1 Schiefelbein Add. City Reedsburg in
KOPENHAFER	Edward E.	. Mari summunian a sa i i i sa - i an a mandunian mana summun sa	The State Bank of Wonewoc	Mortgage	Aug	21	11:15	AM	563	$SW_{4}^{1}SE_{4}^{1}$ Sec. 9, Tl2N, R4E
KOWALKE	Dennis D.	Ruth A.	Western Federal Savings and Loan Association	433842 Mortgage	1979 Aug.	21	10:00	АМ (	II	Pt. $NE_{4}^{1}NE_{4}^{1}$ Sec. 1-11-6 & Pt. $SE_{4}^{1}NE_{4}^{1}$ Sec. 1-11-6
KLOUDA	Frank		Hilda E. Klouda	433950 W.C.Deed	1979 Aug	27	8:30			Pt. Lot 5 Weigands Point in SELNWL Sec. 8, TION, R7E, etc.
KLOUDA	Hilda E.	MI , a compres de les compres des cette est des de des de de de de de de de de de de de de de	Harold B. Ellingson	433951 Q.C.Deed	1979 Aug.	27	8:30	AM	144 735	Pt. Lot 5 Weigands Point in SELNWL Sec. 8, TLON, R7E
	Herbert		Arthur Krolikowski	433957 Land Cont	1979		8:30		144	Lots 4, 5,7 Blk 1 Schulz's Sub. in Tn. Reedsburg NELSWL Sec. 11, T12N, RLE
KOHLMEYER , Etal		PROMOTER A SECULAR ASSESSMENT ASS	TO THE STREET, AS A COMMITTEE OF THE STREET, AS AN ALL HE CAME AND ALL HE CAME	434066	1979				144	Lot 31, Indian Heights Sub., loc. Gov. Lot 6,
KOSIK, Etal	Joseph F. Kathleen E.	* ADMIS - 180 - 2 - 2 - 2 - 2 - 2 - 2 - 2 - 2 - 2 -	Devil's_Land Co., Inc.	W. Deed 434103	Aug. 1979		9:30		145	Sec. 10, TlON, R7E, Tn. Merrimac.
KLINGENMEYER	Durlin A.	- Ann continuity of code ( ) - squares ( ) and code of the code of	IDL Mortgage Corporation_	Mortgage 434244	Aug.	31	2:52	PM	4	Lot 54, John Hoppe Sub., City of Baraboo. Pt. SW4NW4; Pt. NE4SW4; Pt. SE4NW4; Pt. SE4SW4;
KOBZA	Eugene J.	Mary Ann	Betty_Nudelman	W.Deed 434360		10	8:30	АМ	210	all Sec. 11. Tl3N. R5E Town Dellona.
KOSACK, Estate	Emanuel G.	Qb41	Ethel M. Kosack	Ord Sum Set	Sep.	13_	3:10	PM		Pt: Lots 8 & 9, Block 5, Dwinnell's Add.to
KLEIN		Shirley E. Philip E.	Sauk County	434374 Hwy.Convey.		14	9:10	АМ		Pt. $NW_{4}^{1}SW_{4}^{1}$ , Sec. 23, Tl3N, R5E Town Dellona.
KOPENHAFER	Darlene Edward E.	MINT NO 700 7 100 - NO 8 AM AND ADMINISTRATION OF THE ADMINISTRATI	The State Bank of Wonewoo	434420 Mortgage			8:30	AM.	480	Lot 1 Schiefelbein Add. City Reedsburg, pt. SW4SE4, Sec. 9-12-4.
KLINGENMEYER	Jacquelin K. Darrell R.	Anti-Angle Statistic	Darrell R. Klingenmeyer, e	434446	1979		8:30	١.	145 513	Lots 5 & 6 pt. lots 7 &8 Blk. 4 Vill. West Barab
KOWALKE	Emma		Larry L. Zimmerman, etux_	434633	1979 Sep.		2:59		145 708	D+ NW1CW1 Sec 27 TION REF Town Barahoo
~	Elatha C.			Memo.Lease 434907 W.Deed	1979 Oct.		1:40	]	146	EZNWL Sec. 18 w/except.; Pt.W Frac. NWL Sec. 18; Pt. SWLNEL Sec. 18; Pt. SWLNEL Sec. 18; Pt. NZNEL Sec. 18. Tiln. R5E City Reedsburg
KOWALKE	Harold P.	T	Walter W. Kroeger, etux	434915	1979				231 146 242	City Reedsburg
KLEEBER		lagner	Farmers and Merchants Bank	434916	0ct. 1979	1	8:30		146	$NW_{\frac{1}{4}}^{\frac{1}{4}}NE_{\frac{1}{4}}^{\frac{1}{4}}$ Sec. 29, Tl2N, R4E. Lot 6 Blk 23 Orig.Pla Lot 1 & Pt. Lot 2 Blk 13 Orig. Plat City Reedsby
KLEEBER	Cheryle I.	Ralph D.	Farmers & Merchants Bank	Mortgage	Oct.	9	8:30	AM	244	Pt. Lot 2 Blk 13 Orig. Plat City Reedsburg

FAULTLESS RECORD INDEX  G	RANTOR				DATE	OF P	ECEPTIO	N		
SURNAME	GIVEN NAMES A TO K	GIVEN NAMES L TO Z	GRANTEE	1. NO. OF INSTRUMENT 2. KIND OF INSTRUMENT	l	DAY		PART OF DAY	1. BOOK 2. PAGE	DESCRIPTION OF LANDS
KOLEK	Barbara R.	Robert J.	CUNA Credit Union	434930 Mortgage	1979 Oct.		1:45	PM	- Interes well and all me compared	Lots3 & 5 Fox Meadows Sub. Tn. Baraboo
KLINGENMEYER	Jacqueline F	-	Terry T. Klingenmeyer, etu		1979 . Oct.	22	2:50	PM	146 734 146	$NW_{\mu}^{1}SW_{\mu}^{1}$ Sec. 14 and $NE_{\mu}^{1}SE_{\mu}^{1}$ Sec. 15-11-5 w/except.
CORKOW	Gerald A.	bendung constant course and constant and constant and constant and constant and constant and constant and the constant and	George A. Korkow	435223 Assign.L.C.	l1		11:3	O AI	726	Assigns Reel 141 Image 694
CLINGENMEYER		Shirley Terry	Darrell R. Klingenmeyer, e			26	10:15		146 909	Pt. Lots 7, 8, 9, 10 Blk 4 Vil. West Baraboo, form Lyons
LINGE <b>N</b> MEYER	Jacquelin K. Darrell R.		The Reedsburg Bank	435345 Mortgage	1979 Oct.	26	10:15	ΑM	146 910	Pt. Lots 7,8,9,10 Blk 4 Vil. West Baraboo form Lyons
TOT		Ronald J.	Eugene F. Niewiadomski, et	435356 ux L.Contr.	1979 Oct.	29	8:30	AM	146 924	Lot 9 Bob-O-Link Add. Lake Redstone Sub., etc.
CORB	Helen Kenneth H.	Viola Melvin	Wisconsin Finance Corp.	435420 Mortgage	1979		12:30			Pt: Lot 19, all of Lots 20,21, & 25, Replat of Block 2, Keysar's Sub. to Vil. Prairie du Sac.
CLINGENMEYER	Jacquelin Darrell		Larry Kissack, etux	435931 W Deed	1979 Nov	26	10:15	AM		Lots 3 & 4 Block 8 Village of Ableman now Rock Springs in NEu Sec 32-12-5
KLINGENMEYER		Mary	Dennis W. Colvin, etux	436024 W. Deed	1979	)	1:35		148	Lot 1 Cert Surv 1005 Vol 4 Cert Surv Page 1005 in SW1NE1 Sec 21 TllN R5E Tn Freedom
	Darrell R	I THE TANK THE PROPERTY OF THE	1 To 100 A 1	436122 Lis Pens	1979 Dec		1:25		5	Lots 2,3,4, Prairie Pines Add Tn Excelsior in NW <sup>1</sup> <sub>4</sub> SE <sup>1</sup> <sub>4</sub> Sec 15 Tl2N R5E Reel 126 Image 875
CLINGENMEYER, Ptff. CLAETSCH	Debra A	Walter L Jr		436149 W Deed	1979 Dec		3:25		148	Pt NELSEL Sec 34 Tl2N R6E Vil West Baraboo form Lyons, etc.
TO MODEL TO COLD SECURIOR AL ACT AND AND AND AND AND AND AND AND AND AND		**************************************		436297	1979				148	$S_{1}/3$ $SW_{1}^{1}NW_{1}^{1}$ Sec 2; $NW_{1}^{1}SW_{1}^{1}$ Sec 2; $S_{1}/3$ $SE_{1}^{1}NE_{1}^{1}$ ;
CLEMM .	Ethlyn M	Richard F	Gerd Muehllehner, etux	Mortgage 436387	1979		11:45		148	$N_{2}^{1}NE_{4}^{1}SE_{4}^{T}$ Sec 3, TiON R5E
NOOP		Lena	David F Knoop, etux	W Deed 436570	Dec 1980		3:12		148	Pt SE <sup>1</sup> 4 Sec 1, TllN R5E Tn Freedom
COSIN, Est by Per Re	p Fred H		Arnold E Robinson, etal	PerRep Deed			3:40	PM	.893.	Lots 1,2,10 Blk 2 Case's Sub City Baraboo Harvestor, unloader, conveyor on
KNUTH	Joyce	Vernon	Agristor Leasing	Fin St 107020	Jan 2	21	8:30			NWHSEH Sec 29 T13N R5E  Harvestor, unloader, conveyor on
KNUTH	Joyce .	Vernon	Agristor Leasing	Fin St 436912	Jan 1980	21	8:30	AM	FILED 149	NW <sub>4</sub> SE <sub>4</sub> Sec 29 T13N R5E Pt Lot 1 Cert Surv Map 350 in
KOODA, Etal		Lillian E	Carl C Johnson, etal	Q C Deed 436915	Jan	23	8:30	AM	426	Pt $NW_{\downarrow}^{\perp}NW_{\downarrow}^{\perp}$ Sec 9 Tl3N R6E City Wisconsin Dells
COODA, Etal		Lillian E	Holidel Inc	Q C Deed	1980 Jan	23	8:30	AM		Pt $NW_{4}^{1}NW_{4}^{1}$ Sec 9 Tl3N R6E City Wisconsin Dells
COERBER	•	Sharyl Raymond	Adams Marquette Electric Cooperative	437009 Esmt	1980 Jan	28	1:00	PM	149 678	Pt SWHNWH Sec 24 Tl2N R6E
COWAL	Joseph M		Stephen P Narveson, etux	437035 W Deed	1980 Jan 2	28	2:25	PM	149 703	Lot 14 and Pt Lot 13 Carriage Hills Est City Baraboo in SW1SE1 Sec 25-12-6
LINGENMEYER	Duane L	Mary F	Dennis W Colvin, etux	437124 W Deed	1980 Feb	4	1:10	PM	149 864	Lot 1 Cert Surv 1055 in Vol 4 Page 1005 in $SW_{\overline{4}}^{\perp}NE_{\overline{4}}^{\perp}$ Sec 21-11-5 Tn Freedom Lots 2,6,7 (Pt $SE_{\overline{4}}^{\perp}$ ) Sec 13 & Pt Frac Lot 4 Sec 13-12-7
DLBERG, Etal		Margaret A	State of Wisconsin Department Agri Trade etc etal	437225 Farm Pres		11	8:30	АМ		Pt Lot $5(NW_{\downarrow}^{\perp}NE_{\downarrow}^{\perp})$ Sec 24 & $NE_{\downarrow}^{\perp}NE_{\downarrow}^{\perp}; S_{2}^{\perp}NE_{\downarrow}^{\perp}$ Sec 24-12-7, w/excer
LEINERT		William H	Charles R Kraemer	437256. W Deed	1980 Feb	12	11:20	AM		Pt NW <sup>1</sup> Sec 19 T9N R6E. Pt W <sup>1</sup> Frac NW <sup>1</sup> Sec 19 T9N R6E
OODA, Etal	•	Lillian E	Carl C Johnson, et al	437279 .Q C Deed	1980 Feb		3:3 <del>0</del>	PM	150	Pt NW <sup>1</sup> uNW <sup>1</sup> u Sec 9 Tl3N R6E City Wisconsin Dells
OODA, Etal	,	Lillian E	Holidel, Inc	437280 Q C Deed .	1980 Feb		3:30		150 150	Pt $NW_{L}^{1}NW_{L}^{1}$ Sec 9 Tl3N R6E City Wisconsin Dells
KLAETSCH, Estate	Fred C. Jr.			437453 r.Fin.Jdgmt	1980		2:15		150 439	Pt. $W_{2}^{1}NE_{4}^{1}$ , Sec. 11, TlON, R5E.
•	rieu G. ur	Rodney L	Richland Center Federal Savings and Loan Associati	437528	1980	3	8:30		150 558	Parcel 59 Cert Surv Vol 1 Page 28
LINGAMAN, ETAL	Haley	ALL CONTROLOGICAL AND ALL CONTROL AND ALL CONTROL CONT		437558	1980 Mar		3:00	,	150	Lot 116 Plat of Buckhorn Properties
EPSEL	Christine M/	Mark D	The Reedsburg Bank tate of Wisconsin Depart-	Mortgage 437569	1980				150	$W_{2}^{1}SW_{4}^{1}$ Sec 35 Tlln R4E & $NE_{4}^{1}NW_{4}^{1}$ Sec 36 Tlln R4E &
NUTH, Etal	Adelmer	* Annual Commission of the Com	ment Agri Trade etc, etal Commodity Credit Corp.	Farm Pres	Mar 1980		8:30		Filed	SW SW Sec 27 TILN R4E etc One Harvestore structure 20 x 42 w/unloader, etc.
LEMM .	Clifford W.	Tymn .T	Sauk Co. ASCS Office	Fin.St. 437746	Mar. 1980	_5	8:30	AM	150	loc. NW क्री E क्रे. Sec. 7, Tlln, R6E Baraboo Twp.
CLAETSCH		Lynn J Robert W	The Reedsburg Bank	C R E S Agt 437804		14	8:30	AM	876 150	Pt Lots 3 & 4 Blk 2 Mott's First Add City Reedsburg
KOWALSKI	· monmontana normanos es un mengalan alanenanan s — — — — — — — — — — — — — — — — — —	Sandra S	Russell K Kowalski	Assign LC	Mar		3:35	PM	939	Reel 116 Image 395
KOWALSKI .	A MARKON MARKATAN MAR	Russell K	Sandra S Kowalski	437805 R E S Agt 437936	1980 Mar 1980	17	3:35	P		Pt NW <sup>1</sup> <sub>4</sub> SE <sup>1</sup> <sub>4</sub> Sec 15 T1ON R5E
TOT .	- AND THE CONTROL OF	Ronald J	Eugene F Niewiadomski, etu	x W Deed	Mar	25	8:30	AM		Lot 9 Bob-O-Link Add Lake Redstone Sub., etc.
ORB, Etal	Kenneth J.	,	etal George Mosby, Tr. by Trust	. Assign.Ren	1980 ts Apr	- 4	9:45	AM	535	Lot 2 Cert Surv 928 Vol 4 Page 928 being Pt. Lots 2 & 3 Green Meadow Sub City Reedsburg
ORB, Etal	Kenneth J	METEROPHISM for y at y a submission is ensurement to an	Harold Hovestol, etal	438156 Assign.Rent	1980 s Apr	4	9:45	AM	540	Lot 1 Cert Surv 928 Vol 4 Page 928 in Pt. Lots 1 & 2 Green Meadow Sub City Reedsburg
LUEVER, Etal	Gary H.	OTHER EXPENSIONS	Allen H. Gerstein, etal	438259 Resolution		11	3:15	PM		Resolution for Sale
UEVER, Etal	Gary H.	William of the same page, and the same of	Donald C. Krom, etux	438260 W. Deed		וו	3:15	PM	690	SELSEL pt; Pt. EZSWLSEL; Pt. EZWZSWLSEL; SZSZSZNEL SEL;SZSZSZSZSZSZNEL;SZSZSZSZSZZZWZNWLSEL Sec 25-T9N, RZE
TUDTSON	,	Patricia A. Robert L	Lawrence L. Shimniok, eta		1980 Apr.	15	8:15	MA	151 719	Parcel 58 Cert Surv Vol 1 Page 28
	Amelia E.	, ,	Ida E. Klaetsch	438304 in. Jdgt	1980		8:30	1	151	Pt. $NE_{\mu}^{1}SE_{\mu}^{1}$ Sec23, T1ON, R5E
JEMM	Elizabeth A. Clifford W.		Clifford W. Klemm, etux	438361 夏.C.Deed	1980	1	8:30		151 882	$N_{\overline{2}}^{1}NE_{\overline{4}}^{1};SW_{\overline{4}}^{1}NE_{\overline{4}}^{1};$ Pt. $SE_{\overline{4}}^{1}NE_{\overline{4}}^{1}$ Sec 7, Tlln, R6E
OSIK, Etal	Joseph F.		Devil's Land Co., Incorpore	438488	1980		2:20		152	Lots 28,29 and 30 Indian Heights Sub. in Gov. Lots Sec. 10, TION, R7E, Tn. Merrimac
LEINSCHMIDT, Est.	Ella K.	The state of the s	Ewald Kleinschmidt	438575 Appl.Trans.			10:25		152 258	See Record
ORTBEIN, Etal	James C.		George H. Wagner, etal	438617 Esmt.	1980	6	8:30		152	$N_{2}^{1}NW_{4}^{1}$ Sec 20 & $NE_{4}^{1}NE_{4}^{1}$ Sec 19, Tl2N, R4E &
ALLE TOTAL T	erentation of residue of the second section of the second	and the contributes to entertainmental modes for an electric or an		438716	198				152	$N_{\perp}^{2}NW_{\perp}^{1}NE_{\perp}^{1}$ Sec 19, Tl2N, R4E $NW_{\perp}^{1}SW_{\perp}^{1}$ & Pt. $SW_{\perp}^{1}SW_{\perp}^{1}$ Sec 34, TllN, R5E; $E_{\geq}^{1}NE_{\perp}^{1}$ Sec. 28
	Jeanette G. sonal Represer	tative	Ernest G.Klaetsch	Cert. Term 438785	1980		THE PARTY OF THE P		152	Tiln, R5E; & Pt. SWunwi Sec 27, Tiln, R5E
COLBA, Estate by/	Esther A. Helen	Viola	Brian L. Kissack, etux	W.Deed 438930	1980		4:20		622 152 837	Pt. lots 16 & 17 Mott's 2nd Add. City Reedsburg. Lots 19,20,21 & 25 Replat Blk. 2 Keysar's Sub.
KORB	Kenneth H.	Melvin	Wisconsin Finance Corp.	Mortgage	May	23	3:10	PM	837	Vill. Prairie du Sac w/exceptions.

_1		
Эμ	_W	

	GIVEN NAMES	GIVEN MARKES	GRANTEE	1. NO. OF INSTRUMENT 2. KIND OF INSTRUMENT			ECEPTIO	PART	1. BOOK 2. PAGE	DESCRIPTION OF LANDS
SURNAME	GIVEN NAMES A TO K	GIVEN NAMES L TO Z			MONTH	DAY	HOUR	OF DAY		
OBERSTEIN	Carolynn Charles	NOVAMBER PROFESSIONAL STREETS ASSESSED TO STREET STREET, STREET STREET, STREET	Production Credit Association of Baraboo	438956 Mortgage	1980 May		1:45	PM	152 879	Pt. SWHSEH Sec 2; WNNEH Sec 11 all TllN, R7E, Tn. Greenfield
ORTBEIN	James C.		Omer U. Gray, etal	438984 W. Deed	1980 May		8:30	АМ	152 915	NELSWL Sec. 20, Tl2N, R4E, Tn. Reedsburg
V A T T T T T T T T T T T T T T T T T T	Elaine M.	***************************************	Michigan National	438999	1980				153	Volume 264 of Mortgages on page 293.
SIK, Etal	Joseph F.		Bank of Detroit Production Credit	Sub. Agt. 439118	Мау 1980		11:20	AM	153	Pt. NEd Sec 23, Tlin, R7E, Tn. Merrimac
NUTH	Adelmer	The control of the co	Association of Baraboo	Mortgage	June 1980		2:00	PM	153 189	Lot ll Lake Virginia Sub. Tn. Excelsior
CLEMM		Sandra K.	Timothy D. Klemm	439172 Q.C.Deed	June		11:20	AM	153 264	Lot 22 Heins Add. City Baraboo.
KLEMM ·		Timothy D.	Sandra K. Klemm	439179 Mortgage	1980 _ June	9	2:05	PM	153 274	Lot 22 Heins Add. City Baraboo.
KNOOP	David F.	Nora J.	Charles J. Marking, etc	439547 x W. Deed	1980 June		3:15	PM	153 783	Pt. SE <sup>1</sup> / <sub>4</sub> Sec 1, TllN, R5E
KOERBER		Sharyl Raymond R.	Baraboo Federal Savings and Loan Association	439637 Mortgage	June 1980 July	1	10:0		153 783 153 934	Pt. SW 1 NW Sec 24, Tl2N, R6E
actualismuster state of the 1 st supplemental state of the state of th	A STATE OF THE STA	Mary F.		439691	1980		0.1.5		154	
KNIGHT		Robert G.	The Reedsburg Bank	Mortgage 439757	July 1980		9:45	AM.	78 154	Pt. Assessor's Lot 94 Assessor's Plat City Reedsb
KOODA, Etal		Lillian E.	Holidel, Inc.	Esmt. 439953		14	_3:35	_PM		Lot 1 Cert. Surv. 1024 in NW1 Sec 9-13-6/ Reel 140 Image 238. Lot 1 Honey Creek Assessor's
CORB, Ptff.	Florence	· water the second control of the second control of the second of the se	Carmen J. Jancek, etal Dfo	ts. Lis Pen	July	24	11:3	5. АМ	311	Plat No. 1 Tn. Honey Creek
LINGENMEYER	Jacquelin K Darrell R.	•	The Baraboo National Bank	440068 RES Agt	1980 July	30	10:30	MA C	154 603	$NW_{4}^{1}SE_{4}^{1}$ & $NE_{4}^{1}SE_{4}^{1}$ Sec 15, TllN, R5E Tn. Freedom
KOWALKE	Garvin R.	Roberta R.	The First National Bank	440131 Motgage	1980 Aug.		10:2	5 AM	154 693	$E_{\overline{u}}^{1}SE_{\overline{u}}^{1}NW_{\overline{u}}^{1}$ Sec 25, Tl2N, R6E, w/except.
no es and de desirementaries destinated de la constante de la	2 1 1 1 1 1 1 1 1 1 1 1 1 1 1 1 1 1 1 1	M AND DOLL OF S A S A S A S A S A S A S A S A S A S	and Trust Co. Baraboo	440173	1980			<i>'</i>	154	Baraboo
KLUENDER	Eugene H.	Ruth R.	Carl R.Schellenberger, etc	x W. Deed 440176	Aug 1980		.3:35	PM	757 154	Lot 23 Pine Acres Sub. in $NE_{\overline{4}}^{1}SW_{\overline{4}}^{1}$ Sec 27-12-6 Tn./
KLUENDER	Eugene H.	Ruth R.	The Baraboo National Bank		Aug.	4	3 <b>;</b> 35_	PM_	_763_	Pt. Lots 1,2,3 Blk 19 City Baraboo form. Adams
KOPECKY	Anne_V	. Sport-March 1 to Succession of the Control of Control	Marvin L. Abramson, etux_	W. Deed	1980 Aug		12:30	PM		Lot 1 Lake Redstone Sub. Orig Pt. $SE_{\frac{1}{4}}^{\frac{1}{4}}SW_{\frac{1}{4}}^{\frac{1}{4}}$ Sec. 24, T13N, R3E, Tn. LaValle
KOSIK, etal	Joseph F.		Devil's Land Co. Incorpora	II '	1980 Aug.	18	9:05	ΔМ	155 146	Lot 17 Indian Heights Sub. loc. Gov't. lot 6, Sec. 10-10-7 Town Merrimac.
KOLODZKINSKI	Edward F.	Rose A.	Edward F. Kolodzinski, eta	440533	198 Aug	<b>Φ</b>	11:3		155	pt. SE <sup>1</sup> <sub>4</sub> NE <sup>1</sup> <sub>4</sub> Sec 18, T13N, R6E, Tn. Delton
N AMARAKO NI NI AKSIMBO ME I E E P. PORTAN PITO I SI TIMBONINA MORPHISMONINA MANANINA	Donna	rose A.		440581	1980				155	Lot 1 Cert Surv 309 loc NE <sub>4</sub> SW <sub>4</sub> Sec 36-11-7
KLOCK	Conrad L. Donna	antitionalistaksiteksiteksiteksiteksiteksiteksiteksite	Farmers & Citizens Bank	C_R_E_S_Agt 440583	1980		8:30		155	
KLOCK	Conrad L.	Marie	Farmers & Citizens Bank	Assgn L C 44 <b>06</b> 30	Aug.	26	8:30	AM	455 155	Vol 391 page 582
COLAN		Ralph	Village of Spring Green	W. Deed	Aug.	28	8:30	AM	518	pt. NWHNWH Sec 18, T8N, R4E
KLINGENMEYER	Gary Darrell		Randy D. Klingenmeyer, et	440692 x Pt.Rel.	1980 Aug.		11:45	AM	155 610	Volume 289 of Mortgages on page 659.  Land in Sec. 15, TllN, R5E. See Record.
KLINGENMEYER		Nancy Randy D.	Raymond Shimniok, etal	440693 Q.C.Deed	1080				155	Land in Sec. 15, TllN, R5E. See Record.
		•		440901	1980	20.	11:45	AM	_156	Waseu, Sec. 10, Tl3N, R5E Town Dellona.
KOBZA	Eugene_J	Mary Ann	Betty Nudelman	W.Deed 441011	1980		10:45		156	
KOWALKE	Emma T.		Larry L. Zimmerman, etux	Land Cont.	Sep. 1980		2:30	PM_	255 156	Pt. NWդSWդ, Sec. 27, Tl2N, R6E Town Baraboo.
KORKOW	Gerald A.		Charles Stocking	Assign.L.C	Sep	16	3:45	PM	300	Reel 141 Image 694
KORKOW	George A.		Charles Stocking	441048 Q.C.Deed	1980 Sep	16	3:45	PM		Pt. SE <sup>1</sup> / <sub>4</sub> SE <sup>1</sup> / <sub>4</sub> Sec 7, TllN, R7E Lots 4,5,6 Plat of Sandy Acres Sub in SE <sup>1</sup> / <sub>4</sub> NE <sup>1</sup> / <sub>4</sub>
KOWALKE	Deborah L.	Thomas A.	Ivan T. Strampe, etux	441115 W. Deed	1980 Sep	<b>1</b> 9	3:45	PM	156 399	Lots 4,5,6 Plat of Sandy Acres Sub in SETNET
KOPF	Everett		Commodity Credit Corporation	n 109379	1980		1:35		Filed	2 Simon wire cribs, etc. loc. NETNET, Sec. 30, Tl2N, RoE Delton Township.
KLAETSCH		D 11 - A	A salata to page at a man amount of the salata at a man and a man	Fin.St. 441152	1980				156	
ALAETSCH	Connie A.	Rosella A.	David A. Yaeger, etux Small Business	Land Contr 441170	1980		10:2		156	Pt. $W_{2}^{\frac{1}{2}}NE_{ij}^{\frac{1}{2}}$ Sec 11, TlON, R5E Pt. $SE_{ij}^{\frac{1}{2}}SE_{ij}^{\frac{1}{2}}$ Sec 1, T9N, R6E (Lot 15 Blk 7 Steidtmann)
KOLLER	Duane_A Jessica L.	CONTROL AND AND AND AND AND AND AND AND AND AND	Administration by Admin. Richland Center Federal	Motgage 441345	Sep 1980		8:30	A**	487 156	Add, Vil. Sauk City, etc.
KONTOS	Jim D.	A MARINA ATT A MARINANCEMENT I A I MARINANCEMENT	Savings & Loan Association	Mortgage	Oct.	3	8:30	AM	763	Lot 1 Cert. Survey No. 449 rec. Vol. 2, page 449
CLIMAS		Lydia	Walter A. Seegebrecht, eta.	441418 W.Deed	1980 Oct.		2:20	PM	_ 156 854 _	Lot 39 2nd Add. Sugar Bowl Retreat Sub. Tn. Delto
KLICKO	Darrell D. Sr		Baraboo Federal Savings and Loan Association	441494 Mortgage	1980 Oct		2:15	DM	157	Lot 70 Warren Park Add. City Baraboo.
Committee that they as introductional relation and residual to 1 of the 20 at 2			•	441496	1980				157	100 100 100 100 100 100 100 100 100 100
KLICKO	Darrell D.	LaVerne A.	Darrel D. Klicko, Jr., et Baraboo Federal Savings	441497	0ct.		2:15	PM	32 157	
KLICKO	Darrell D. Jr	Geralyn_J	and Loan Association	Mortgage 441498	0ct	9	2:15	PM	33	Lots 5,6,7,8 Blk. 61 Vill. Lake Delton.
KLICKO	Darrell D. Jr	. Geralyn J.	Darrell D. Klicko, Sr., e	ux Mtg.	Oct	9.	2:15	PM	11	Iots 5,6,7,8 Blk. 61 Vill. Lake Delton.
KOLLER	Constance A.		Constance Koller	441518 Affidavit		13	8:30	AM	157 64	Volume 322, page 198. Reel 108, Image 422. Volume 228, page 123. Reel 156, Image 487.
KLINGENMEYER	,	Nancy A. Randy D.	The Reedsburg Bank	441636 Mortgage	1980 Oct.		8:30		157	Lots 1,2,4,5,6,10 & 11 Blk. 1 & Lots 1,4, & 20 E 2 Aban. Plat 1st Add. LaRue, pt. SWINWI, Sec. 15-
· ,		x.cx.v.yD •,		441680	1980	þ			157	Lot 42 Indian Heights Sub. loc. Gov't. lot 6,
KOSIK, etal	Joseph F.	Nancy	Devil's Land Co., Inc.	W.Deed 441706	0ct 1980	þ	8:45		157	Sec. 10, TION, R7E Town Merrimac.
KLINGENMEYER		Randy D.	The Reedsburg Bank The Federal Land Bank of	Mortgage 441783	0ct 1980		8:30	MA		Pt. SWHNWH, Sec. 15, TllN, R5E.
KNUTH	Adelmar A.	mer also as an rise men a as should reproduce the annual constitution and set an	Saint Paul	Mortgage 441808	0ct. 1980	24	11:	5. A		$SW_{\frac{1}{4}}^{\frac{1}{4}}SW_{\frac{1}{4}}^{\frac{1}{4}}$ Sec 27; $NW_{\frac{1}{4}}^{\frac{1}{4}}; NE_{\frac{1}{4}}^{\frac{1}{4}}SW_{\frac{1}{4}}^{\frac{1}{4}}$ Sec 34, Tlln, R4E
KLEIN, Est.	Katherine	. ,	Harold Klein	Ord.Sum.Se	t. Oc	t . 2	7 8:30	AM.	557	Lot 5 Blk 12 Mott's First Add.City Reedsburg
KLINK	Delbert D.		Valley Bank of Watertown	441823 Mortgage	198 Oct.	27	9:40	AM	157 581	Lot 51 Second Add. Lazy Acres Sub. Tn. Merrimac & Pt. SWLSEL Sec 4-10-7 Tn. Merrimac
		DO M. SORE OF TO HANDSOME SOURCE. If the moved-framed rather M. happenstraments conserve		441851	198	d			157	
KORB	Florence		Carmen J. Janecek,	W. Deed 441885	1980		9:30	AM	157	Lot 1 Honey Creek Assessor's Plat #1 Tn. Honey C
KLAETSCH		Rosella A.	David A. Yaeger, etux Baraboo Federal Savings	Land Cont	JI -		3:10	PM_		Pt. Wane 1 Sec 11, Tion, R5E
KLEMM	Kenneth H.	R. Karen	Baraboo Federal Savings   and Loan Association	Mortgage	Nov		1:30	PM	739	Lot 2 Replat of Crestview Heights



24-X DATE OF RECEPTION GRANTOR . NO. OF INSTRUMENT BOOK GRANTEE DESCRIPTION OF LANDS GIVEN NAMES A TO K GIVEN NAMES L TO Z PART OF DAY . KIND OF INSTRUMENT 2. PAGE SURNAME 158 792 159 91 Lot 1 Cert. Surv. 1108 in  $SE_{\mu}^{1}SW_{\mu}^{1}$ Sec 33, T13N, R4E, Tn. Winfield 442480 1980 Robert J. Soback, etux W. Deed 442627 1:30 PM KOBISHOP Donna J. Thomas M. Dec 1980 Dec |9 1:15 PM. Lot 2 Certified Survey 1114 Resolution Allen H. Gerstein, etal KLUEVER, Etal Gary H. George R. Punter, Jr., etux W. Deed Lot 2 Cert. Sury. 1114 Vol. 5 Page 1114, loc Pt.SEt SEt Sec 25 & NEt NEt Sec 36, T9N, R3E, Tn. Spring Green 159 1980 Gary H. 94 KLUEVER, Etal Dec 9 1:15 PM 159 103 442632 1980 8:30 AM Lot 10 Sandy Acres Tn. Delton in  $SE_{\frac{1}{4}}^{\frac{1}{4}}NE_{\frac{1}{4}}^{\frac{1}{4}}$  Sec 6-12-6  $NW_{\frac{1}{4}}^{\frac{1}{4}}NW_{\frac{1}{4}}^{\frac{1}{4}}$  & Pt.  $SW_{\frac{1}{4}}^{\frac{1}{4}}NW_{\frac{1}{4}}^{\frac{1}{4}}$  Sec. 4-12-4; Pt.  $NE_{\frac{1}{4}}^{\frac{1}{4}}NW_{\frac{1}{4}}^{\frac{1}{4}}$  Sec. 4  $SE_{\frac{1}{4}}^{\frac{1}{4}}NE_{\frac{1}{4}}^{\frac{1}{4}}$  Sec 5-12-4, w/except. etc. RES Agt Bank of Wisconsin Dells Dec 10 Ervin W. Marilyn J. KLAETSCH 159 196 442690 1980 Dec 11 9:45 Mortgage The Reedsburg Bank KOBISHOP Donna J. Thomas M. 442723 W. Deed 159 1980 Pt.  $SE_{\mu}^{1}SW_{\mu}^{1}$  Sec 33, T13N, R4E, Tn. Winfield Dec 15 10:30 AM 258 Russell Mittlesteadt, etu Thomas M. KOBISHOP Donna J. 442888 1980 159 Dec. 23 2:30 PM Vendor's int. in L.C. Volume 336 of Deeds on page 121. Frank P. Klemm KLEMM, Estate Helen Cert.Term. 537

H. C. MILLER CO., MILWAUKEE Y-88384

# GENERAL INDEX-GRANTOR

LOCATE NAME BY REFERENCE TO KEYTABLE IN FRONT OF THIS SECTION.

	FAULTLESS RECORD INDEX									H. C. MILLER CO., MILWAUKEE Y-88384
	SURNAME	GIVEN NAMES A TO K	GIVEN NAMES L TO Z	GRANTEE	1. NO. OF INSTRUMENT 2. KIND OF INSTRUMENT	монтн	DAY HOUR	PART OF DAY	1. BOOK 2. PAGE	DESCRIPTION OF LANDS
	KROGMAN	Clara Joseph C.		Leon F. Krogman		1966 Jan. 1966	14 8:30	AM	327 361 327	Pt: of Sec. 3, T8N, RLE, described as that Pt. of Frac. Lot 2 S of the First branch of Wis. River.  Lot 8, Block 7, Clark's First Addition to the
,	KRUG	Gale R.	Ruth P.	Harold A. Alwin etux	348442 W. Deed	Jan.	26 8:30	AM	538	City of Reedsburg Village of Prairie du Sac
	KYLE	Dean W.	Mary Ann	Bank of Prairie du Sac	348539 Mortgage 348600	Feb.	2 10:2	1		Pt: Lots 9 & 10, Block 1, Owen's Addition
	KRUSINA, Estate	John Ferne		Elizabeth E. Krusina	348600 Cert-Term. 348729	Feb.	_10_11:0	MA O	683 328	See_Record
	KRAHN	Bernard W.		Robert C. Geffert, etux	W.Deed		21 9:05		96	WE SEL Sec. 3 TIIN, Rue (Part)
	KREILEIN -		Thomas H.	State of Wisconsin Conservation Commission	348861 Option 349112	Mar. 1966	3 10:00			Part: SE <sup>1</sup> / <sub>4</sub> NE <sup>1</sup> / <sub>4</sub> Sec. 14, TllN, R6E.
	KRAINIK	The second secon	Pamela Ralph B.	Baraboo National Bank	Mortgage 349148	Mar. 1966	22 3:35	PM	23lı 150 23lı	Part Lot 8, All of Lots 9 and 10, Part Lot 11, Block 12, City of Baraboo, formerly Vil. Adams
•	KURTZ	Jeanne A. Edward J.		First National Bank and Trust Company	Mortgage		24 11:30	MAC	181 329	Lot 8 & Wa Lot 9, Alberts Addition to City Baraboo
	KRZYZAK	James A. Grace A.		Edward Ryczek, etux	349423 Q.C.Deed 349446	Apr.	13 3:45	1 1	83 231	Part: SE4 NW4 Sec. 4, Tl3N, R6E.
	KREY, Etal	•	Phillip O.	Farmers & Merchants Bank	Mortgage 349689	Apr. 1966	18 8:30	MA (	1 <b>.52</b> 329	Part: NE <sup>1</sup> / <sub>4</sub> NW <sup>1</sup> / <sub>4</sub> Sec. 33, Tl2N, R5E.  Lot 5, Block 8, Clark's Second Addition to the
	KREY, Estate	Edward		Ella Krey .	Cert:of Term	1900 May 1966	_3_10:00	MA_C	359 _ <b>329</b>	City of Reedsburg.  Part: NEINE SEINE SEC. 1, Tlin, R6E;
·	KUNZELMAN	Elizabeth G. Harold A.		Norman F. Vleek, etux	350056 W.Deed 350277	May 1966	27_11:45	MA	7 <b>12</b> 330	formerly Adams.
	KUNCE .	Elsie	· · · · · · · · · · · · · · · · · · ·	Edna Janssen	W•Deed	June 1966	10 7:00	) РМ	246 330	Lot 6 Blk. 18, of that part of City of Baraboo/ Ez Swa; Pt: Swa Swa Sec. 33, T13N R3E; also NE4
_	KRUG	Gale R.	Ruth P.	Marvin A. Hartje, etux St. Peter's Lutheran	W.Deed 350997	July	<u>5</u> 4:30	1 1	566 331	NW4_Sec. 4, Tl2N_R3E.
	KUTZBACH	Elmer A.		Congregation, Reedsburg	Affidavit 351116	July 1966	28 9:45	AM	156 	Pt: Block 8 City of Reedsburg.
	KROHN	Alta	Wm. Lucille L.	Northern Natural Gas Co.  Baraboo Federal Savings	Easement	Aug	<u>ц 8:30</u>	1 1	28 <b>1</b>	SENEL Sec. 16, Tl2, Rh.
	KUNTZ	· .	Wesley J.	And Loan Association	Mortgage_	Sept  1966	27 1:15	1 1	157 332	Pt: NE SW4 Sec.36-12-6, City of Baraboo.  Lot 3 Willie Acres Formerly Certified Survey No.3;
4	KREUTER	Elizabeth J.	Robert H.	Joseph S. Kieta, etux	W.Deed352069	Sept.	29_10:	30 AM	1 499 _332	Being Pt. Fract. Gov't. Lot 1, Sec. 25 T13N R6E.
	KUZYK, Etal	The state of the s	Romana	Edwin W. Krenz, etux	W.Deed 352152	Oct. 1966	43:3!	5 PM		Pt: NE SW Sec. 16, T13N R6E Part Lots 4-10-11- Block 6 Mott's First Add. to
	KUNKEL, Estate	Fred A.		Frieda Kunkel .	Jdt-Sum.Set 352160	0ct.	11 11:0	1 1	722° 333	Part Lots 1, 2, 3, Block 34 Village of Lake Delton
A CONTRACTOR OF A CONTRACTOR OF CONTRACTOR O	KUNSTMANN	Jean Ann	Walter B.	Albert Howard, etux Farmers & Merchants State	_L.Gont	Oct	12 8:3	O AM	237	Formerly Norris; Being Part NESE SENE 20-13-6.
	KUZYK, Etal		Romana	Bank, Wisconsin Dells	352340 Mortgage 352341	0ct.	25 8:3	MA O	1. 450 333	Part NE4SW4 Sec. 16, Tl3N, R6E, Vil. of Lake Delto
And the second s	KUHNAU, Estate	Edward G.		Anna Kuhnau State of Wisconsin	Cert-Term 352343	1966	25 9:2	- 1 1	333	Part NE 4NW Sec. 1, TllN, R6E.
	KREILEIN	Donna	Thomas H.	Conservation Commission	W.Deed352370	1966	25 9:5	1 1	333	Part_SE4NE4 Sec. 14, TllN, R6E, Town of Baraboo
	KUHNAU	Anna		Donald L. Schaefer, etux	352488		26 4:0 4 8:30	4 11	ì	Part NE NE NE NE NE NE NE Sec. 13, T13N, R3E;
, , , and the second se	KRAYER, Etal	Harriet		Junior D. Gates, etux Selfreliance Federal	W.Deed 352690	Nov.	<u>Ц  </u> 8:30 	1	238	NWANWA Sec. 18, T13N, RLE;
,	KUZYK, Etal		Romana	Credit Union .	Mortgage   352890	11966	1810:30		334	Part NE4SW4 Sec. 16, T13N, R6E Vil. Lake Delton
	KUHNAU, Etal	Clara Fred	Selma	Harold T. Malone, etux.	W.Deed 353021	1966	6 8:30		_ 334	Pt: SE SE Sec. 219 TION R6E, Town of Sumpter. Pt: NE NE Sec. 3 TIIN R6E
·		August	Marie	Mary Kunzelman	W.Deed353022	1966	15 2:3	-	334	Pt: NE NE Sec. 3 TllN R6E.
	KUNZELMAN		Mary	Fred Ohl etux	W-Deed 353068	1966	15 2:30		238	Pt: NEW NEW Sec. 3 TllN R6E  N 43 Ft. Lot 4 Block 7 Original Plat, Village of
	KRIZAN, Etal	Arlene Ann	Thomas	Monona Grove State Bank	Mortgage 353 XXX	-XXXX	19 2:30 K	1	2036X	Loganville, Being Part SE4SE4 Sec. 8, TllN, RLE.
	XXXXXXX	Bertha	Mathhaxixixax	HAKKAX XXXXXXXXXXXXXXXXXXXXXXXXXXXXXXXXX	YYYYYYYYYYYYYYYYYYYYYYYYYYYYYYYYYYYYYY	XDXeXX.	X29XXXXX	XXXXX	334	VOIDER POR THE WAY WOMEN PROPERTY AND THE REAL PROPERTY AND THE PROPERTY A
	KRENZ, Etal	Edwin Bertha	ay o paga paga a . An i . Balaki . Kanggarapin di membahana	Warn Enterprises, Inc.	354097	11967			335	Land in the Village of Delton, See Record
	KRENZ, Etal	Edwin Dorothy A.	a pu <u>andigina dings an internationally an</u> against extending the second region.	Warren R. Schultz, etux	Land Cont.	1967			239	Pt: NE SWa Sec. 16 T13N R6E. Part Lot 2 Block 24, Orig. Plat of Sauk City; ETC. No Lot 2; Lot 3; Block 27 Turner & Grubbs-SaukCity
	KUNDERT	Henry Duane	<u> </u>	Farmers & Citizens Bank	Mortgage 354312	1967			336.	Pt: Fraction 5 Sec.1-10-7; Pt: Frac.1 Sec. 2-10-7
And the state of t	KUTZLER	W1	Sharyn	Ralph E. Smith, etux	0.C.Deed 354435	1967	11 8:3		336	Pt: Outlot 31 Assessor's Plat Village of Merrimac 1/9 int: SW SW Sec. 1; Sz SE Sec. 2; NE NE Sec. 11, TlON, R3E; All subject to easements
	KRANZ, Estate	Florence Mea		Clara Mears, etal Gary G. Piepenburg, etux	Sum. Set. Jdt 354503	196			336	Lake Delton. Lot 14 First Add. to Hiawatha at the Dells Bub.
5	KUCHER	Charles C.			355032	Apri 1967 May			21.0	
	KUNZELMAN	Dorothy		Donald D. Schleicher, etu	355033	1967 May	29 3:3		240	Volume 218 of Mortgages on page 5.
	KUNZELMAN KUCHER, Etal	Dorothy Helen	•	Donald D. Schleicher, etu Charles C. Kucher, etux	355226 W.Deed	1967			337	Part NW Sec. 10, T12N, RLE;
	KRANTZ	Joseph A.	Sadie	Walter W. Fritz	355934	1967			338	SESW Sec. 3; Part NWSW Part SWSW Sec. 3; NEW Sec. 10; All T9N, R4E;
· · · · · · · · · · · · · · · · · · ·		oospii W			L.Cont.	July 1967			241	Volume 192 of Mortgages on Page 126.
•	KUTZ	Donelda	Marcella	Gordon D. Craker, Etal  Millard Harding Jr., etw	Satn.   356212	Aug. 196'	1 9:00 7   21   11:		338	(Charles W. Hein)  Volume 329 of Deeds on Page 540
	KUHNAU	Gilbert   Donelda		Millard Harding Jr., etw	356213	1967			338	(Frank L. & Betty Hein) Volume 329 of Deeds on Page 538
	KUHNAU KUEHN	Gilbert	Leona Roland D.	Warren A. Burtch, etux	356239 Satn•	(1967	22 11:40	1	242 14	
	KUHNAU	Emma	Leonhard G.	The state of the s	356539	1967		ĺ	339	
The state of the s	KUIIIMU	and a Cabrie			ii w. Deed	i pebr	. 12 10	۱۳. بر <u>.</u> ا	<u> </u>	The same of the sa

FAULTLESS RECORD IN GRANTOR DATE OF RECEPTION NO. OF INSTRUMENT 1. BOOK DESCRIPTION OF LANDS **GRANTEE** GIVEN NAMES L TO Z GIVEN NAMES . KIND OF INSTRUMEN 2. PAGE MONTH DAY HOUR а то к Joan Fred 242 1967 356615 State Bank of Spring Green KUCERA Mortgage. 18 8:30 AM Sept. 344 Part NW4NW4 Sec. 10, T8N, R3E, Town Spring Green. Dorothy 356648 1967 ..339 281 KUNZELMAN E. C. W. Deed Sept. 19 3:15 PM Robert J. Gurske, etux Lot 1, E Lot 2 Block 42 City Baraboo, For Adams Evelyn M. 1967 242 356690 Harold W. Farmers & Merchants Bank Mortgage 406 22 8:30 AM Lot 54, Lake Redstone Sub. Original Sept. 356955 1967 339 10 4:00 **KREJEWESKI** James V. Janes VunMcCauley Order Oct. 575 Order Changing Name: See Record. Amelia .242 .357086. 1967 Mortgage 357402 Affidavit S 55 ft Lot 12, Rlk 7, Village of Ironton.
Village of North Freedom
Part Sec. 2, TllN, R5E; Part NE SW 2-11-5; KUEHNI Arnold S Raymond Allert, etux-727 340 St. Paul's Evangelical Lutheran Church-N. Freedom KUHNAU 8 9:40 AM 346 L.G. Nov. .341 .357918 1967 Pt: Lots 9 & 10 Blk 20 Orig Plat City of Reedsburg 124 KROHN\_ Erwin A. Charles\_Krohn Affidavit \_Dec. -19-8:30 AM 358 154\_ 1968 341 City ofBaraboo. Wa Lot 4 & Fa Lot 5 Blk 11 Moore ← Drown's Add-to
Wa NE 4 NW 4; Sa NW 4; NE 4 SW 4 Sec. 1 T9N R5E. Also NE KUNZELMAN, Estate Fred Anton Selma\_A.\_Kunzelman Cert. of Term.Jan 9 <sub>-</sub>378. Cert. Pro. F. Jdmt 358853 342 KRIEGL, Estate Frank 2:20 PM 229 NE' Sec. 2; NW NW Sec. 1 T9N R5E. Joseph Kriegl, etal Anna 342. KRINTZ The Nature Conservancy Inc W.Deed Is NE' SE' Sec. 2. TION RSE. Carl Mar 318 Wig of Fraction 3: Eig of Fraction 4, All in Sec. 21, T9N, RoE; 358969 L.Cont Mary Alice 1968 342 Mar. 19 11:30 William R. Grassman, etux KUEHLING Warren 443 358985 1968 342 1,56 **245** KROPP Bettie Mar. 1968 Erma Haush Q.C.Deed 20 2:30 FM Land in the Village of La Valle 359692. Bertha Warn Enterprises, Inc. KRENZ 13 | 8:30 AM 474 Volume 232 of Mortgages on Page 523. Edwin May Satn. 359768 1968 343 KURTZWEIL Helen M. Roman J. Melvin C. Koehler, etux and Cont. May 1968 16 8:30 AM 461 Pt: SW NW SE4, Sec. 9, T13N R6E. Clara E 359792 343 486 KROGMAN Harry Johnson, etux Joseph 20 8:30 AM Part NE SW Sec. 7, T8N, RLE; W.Deed May Beatrice 360761 1968 246 Maynard Woolever, etux Volume 223 of Mortgages on Page 511. KREDL, Etal. July 18 10:45 AM 554 Chas. Satn. 10:55 AM 696 247 360820\_ 1968 Ray McAllister, etux KROGMAN Joseph Affdt. Part NE SW4 Sec. 7, T8N, RLE; 23\_ Lot 5, Part Lot 2, lying S of Depot Grounds, except Alley; All Block 4, Village of LaValle, Orig. Plat. 361100 Mortgage 5 KRUG Justin Margery State Bank of Cazenovia 8:00 AM Aug. 113 361222 1968 345 Ws Lot 4 & Es Lot 5, Blk 11, Moore & Drown's Add 258 345 285 KUNZELMAN Lawrence V. Schell, etal W. Deed 361258 Selma A Aug 8 12 4:25 FM to the City of Baraboo Evelyn KREY: Harold W. Jerrald Ulrich, etux 14 ΑM W.Deed Aug. Part Assessor's Lot 203, City of Reedsburg. Charlotte 361501 1968 345 KUḤNAU Derlan L. David A. Dallmann, etux W.Deed Aug. 28 10:05 AM 496 Pt: NE SE Sec. 2, TllN R6E, City of Baraboo 247 Ronald J. 361759-1968 KULIKOWSKI Geraldine F Robert A. Lake Redstone\_Development \_694 -11 3:40 PM  ${
m Lots\_22,23,\&.24\_Wren\_Add\_to\_Lake\_Redstone\_Sub\_etc}$  $^{ exttt{M}}$ ortgage Sept Charlotte D. ..362 I 98. 1968 Pt: Lot 27 Lower Dells Village in NE SE 9-13-6; The First National Bankand KUHNAU Derlan L. Mortgage\_ Oct. \_3\_! 2:20 PM Pt:  $NE_4$   $SE_4$  9-13-6 Town-of Delton, etc. Trust-Company-of-Baraboo-Charlotte D. Pt: Lot 27 LowersDells Village in NE SE Sec. 9-13-6 362199 1968 Mid-America Securities.Corp. Mortgage Derlan\_L. KUHNAU .328. Oct. -2:20--PM Pt:\_NE4-SE4-9-13-6-Tn-Delton,-etc.-36 263 0\_ 1968 Lot 64 & Pt: Lot 65 Warren Park City of Baraboo KURTZ, Estate Arthur Augusta Kurtz Pt: N' S' NE' SE'Sec. 26, TI2N R6E, Town of Baraboo  $0_{ct}$ ert.of Ter 363012 1968 KROHN, Estate Erwin A. Clara W. Krohn Lot\_1\_B1k\_2\_Mott's\_First\_Add\_City\_of\_Reedsburg rt.of-Term  $Nov_{\bullet}$ -19|4:30-PM-363238 347 1968 KRUG Gale R. Ruth P. Helen Miller 6 W. Deed 11:45 AM Dec. .569... 363321 1968 347 farm road lying & being adjacent to W line of SE4 Kenneth Edmund Easem ent KREY JaVera Dec. 639 SW4 Sec. 3, TION RLE. Alvin Fenske 13. 8:30 AM \*3<del>83</del>434\* 2119\* KONALKE\* \*X&XHXHK#X FDSC4 X+26X+21+ 25. PMF X584X+X+R4X+XBM4XMM4X S6+6X+X+XBXXN4XB8BX+C4X+XA6A6A6A6A6 363485 1969 (RATOCHWILL Harold C. Dethlefsen Els NEW Sec. 26, T9N R3E, etc. <u>larian</u> Elizabeth & Part NE 4 NE 4 Sec 1; Part NW 4 NE 4 Sec. 1; Frank J. Wenban, Jr. etal KUNZELMAN Harold A. W.Deed 3:40 PM 13 Feb. 494 All Tiln, RoE; 349 358 7 8:30 AM KREY, Etal Melvin Edward Gardner, etux W.Deed Part of Mill Reserve, Vil. of LaValle. Apr. 1969 365039 251 KUNZELMAN E. C. James P. Brockley, etux 368 7 10:30 AM Satn. May Volume 191 of Mortgages on Page 133. Selfreliance Federal Credit 365111 1969 251 Pt: NE' SW Sec. 16, T13N R6E, Village of Lake Delt NE' SW4; NWSE; SWNE; WSENE; 32-11-6; SENE; SESE; SWSE 32-11-6; NE' NE' 5-10-6; 199 197 May 1969 KUZYK Romana Mortgage 13 1:00 PM Jean 365195 Timber Deed Steber Lumber Sales 19 8:00 AM KRALDVETZ, Etal Darrell May 251 524 365227 1969 KUHNAU Dorothy Lyle R. Farmers & Citizens Bank Mortgage May 19 3:55 PM Part NW4 SW4 Sec. 11, T9N, R6E; 365228 251 526 State of Wisconsin, Dept. of Veterans Affairs 1969 Iyle R. KUHNAU Dorothy 19 3:55 PM Part NW SW Sec. 11, T9N, R6E; Mortgage May 365302 350 1969 KUZYK 292 350 456 Мау **1969** Romana Michajlo Sarabyn, etux W.Deed: 23. \_8:30 AM Pt: NE SW Sec. 16, T13N R6E, Village of Lake Delton 365473 W.Deed Emma KUHNAU Leonard G. James S. Getschman, etux 4 4:00 PM Part Sw4 SE4 Sec. 23, T12N, R5E; Pt NWNE 26-12-5; June 366246 351 383 1969 KRANTZ, Etal Sadie E. Gen. Telephone Co. of Wis! 22 8:30 AM Jos. A. Esmt. July NESE SW Sec. 3-9-4; Town Franklin 366428 eanne A. 1969 252 KURTZ Edward J. Mortgage, Lot 8 & Wa Lot 9 Alberts Add to City of Baraboo. Aug. 4 8:00 AM .654.. Ethel K. Corley 366810 W.Deed 352 122 Jeanne 1969 E 15 ft Lot, 2, all of bot 3 & W 24 ft. Lot 4, all in Isenberg's Add to City of Baraboo.

Town of Sumpter with exceptions KURTZ, Etal 2 10:45 AM Edward J. Sept. Ruth Viola Craft
The Nature Conservancy Jean 1969 366941 352 242 KRALOVETZ, Etal Darrel W.Deed 11 8:30 M St NEt; NEt Swa; NW SEt Sec.32; Swa NW 33-11-6/ Pamela W. 1969 366984 KRAINIK, Etal Ralph B. Baraboo National Bank 334 Mortgage 15 3:25 PM E 50 ' Lot 12, Block 12, City Baraboo, For. Adams Sept. Mary Alice 367134 1969 KUEHLING Warren E. Pt: Fraction l. Sec. 21, T9N R6E William R. Grassman, etw W.Deed 1969 .352 .533. Anna .367241 KRINTZ Carl Harold K. Kolmorgen, etux Pt: NW NE Sec. 10, T10N R5  $W.\mathtt{Deed}$ Sept 29 3:00 PM Anna 367240 1969 352 KRINTZ Marvin W. Krintz, etux. Pt: NW NE Sec. 10, TION RSE Carl W.Deed: Sept 29\_ \_3:0d\_PM .53**2**..

LOCATE NAME BY REFERENCE TO KEYTABLE IN FRONT OF THIS SECTION.

	FAULTLESS_RECORD_INDEXG	RANTOR				DATE	OF R	ECEPTION	, II		H. C. MILLER CO., MILWAUKEE Y-88757
	SURNAME	GIVEN NAMES A TO K	GIVEN NAMES L TO Z	GRANTEE	1. NO. OF INSTRUMENT 2. KIND OF INSTRUMENT	MONTH	DAY		PART OF DAY	1. BOOK 2. PAGE	DESCRIPTION OF LANDS
	, · · ·	Elma Joseph L. Bertha		Sorensen Ruick Olds, Inc.	367308 W.Deed 367474	1969 Oct. 1969	2	.8:30	AM	352 596 353	Lot 32, Gov. Lot 2, Sec. 14, T13N R6E, the First Add to Sugar Bowl Retreat Sub in Tn of Delton.
	KRENZ	Edwin		Hilltop Motel, Inc.	W.Deed			8:30	AM	ழ்3 353	Pt:NE4 SW4 Sec. 16, T13N R6E
		E. C. (Ernes	Theo A.	LaVerne Charles Spencer, Baraboo Federal Savings and	367500 W.Deed 367620		17	3:40		54 254	Part NESE Part SESE Sec. 4, TllN, R6E;
	KRETSCHMER		Richard J.	Loan Association Company	Mortgage 367960	Oct. 1969	28	11:40	AM.	53.	Lot 28 Kingfisher Add to Lake Redstone Sub. etc.
	KUELTZ	· · · · · · · · · · · · · · · · · · ·			W. Deed 367961	Nov. 1969		8:30	AM	1440 353	Railway in SWANWA all Sec. 3, TlON, R7E.
	KUPKA, Etal		Mary Alice	Katherine A.W. Malisch-Phel	368061	1969		8:30	- 1	442 353	Lots 1,2,3,4, Block 24 Village of Lake Delton.
	KUEHLING KRAYER, Estate	Alfred C.	Warren E	William <sup>R</sup> .Grassman, etux Amelia B. Krayer	W.Deed 368438 Jdt-Sum.Set.	Dec. 1970 Jan.	1	8:30 A 9:30	- 11	540 354 140	Pt: Els Fraction 4, Sec.21-9-4 - also basement.  Lot 9, Block 10, Clark's Second Add., City Reedsburg
		and the second s	M		368511	1970			ii .	_254	
	KYLE KRUMENAUER	Dean W. Edward J. Jr	· "	Bank of Prairie du Sac  Bank of Prairie du Sac	Mortgage 368548 Mortgage	Jan. 1970 Jan.		10:20 1:30	Ï	535 254 551	Lot 10, Pt: Lot 9, Blk 1 Owen's Add, Village Pr.du Sac Land in the Village of Prairie du Sac; See Record.
	KRAHN, Estate	Bernard W.	12-62-3	Ferne Krahn	368873 Jdt:Sum.Set.	1970		8:55		354	Part W SE SE Record.
The second secon	KUNZELMAN	E. C.		P.A. Spencer, etux	368919 _W.Deed	1970 Feb.		1:45	i ji	.354	SW4 SE4 Sec. 21, TllN R6E.
	KREDL, Etal	Charles Beatrice	arriventation was a result with the con-	Cyrus Rott, etal	369303	1970		2:45	- 1	255	And the control of th
	KYLE, Etal	,	Mary Ann	Thomas Arthur Tarnutzer, et	Satn. 371164	Mar 1970			- 1	. 292 - 357— - 459	Volume 225 of Mortgages on page 666.  Lot 2 Blk 1 Owen's Add to Village Prairie du Sac.
A second	KUNZELMAN	Jessie		Robert H. Hackett, etux	W. Deed	July 1970 July 2	20	2:05		459 357 490	Lot 2 Block 44 City of Baraboo formerly Adams, Pt: SE 35-12-6
	KYLE			Bruce M. Koch	371280 Land Contact	1970		8:30		357	Lot 9 except N 10 ft; Lot 10 all Blk 1 Owen's Add Village of Prairie du Sac.
/	KROON	· Deatt · M • · · · · · · · ·		United States of America Farmers Home Administrat	371666	1970	)	4:30	- 1	257 276	Lot 2, Regenberg Sub. Village of Prairie du Sac, Being Pt: NW NE Sec. 1-9-6.
	KUHNAU	Charlotte D Derlan L.	2.2. 2.2. CONTRACTOR	D. R. Massey, etal	371795	1970 Sept.		8:30	l l	358	Pt: Lot 27 according to the recorded plat of Lower Dells Village in the NE SE Sec. 9, T13N, R6E, etc.
	KRASK		Nancy N.	Raymond M. Krask	372137 Q.C. Deed	1970		i	- 1	358 556	Lot 51 Catbird Addition to Lake Redstone Sub.
	KUNZELMAN, Estate	Dorothy		Ernest Kunzelman	372282 Fin.Jdgmt.	1970 Oct.		11:20	i i	-358 - 673	Pt: Lot 9,Pt: Lot 10 Blk 32 City Baraboo-formerly Adams, Lot 1 Pt: Lot 2 Blk 30, City of Baraboo, etc.
	KUNZELMAN	E. C.		Carroll R. Gray, etux	372681 Land Contr.	1970 Nov.		3 <b>:</b> 55	- I	359.	Lot 6, Block 41, City of Baraboo, formerly Adams.
	клничп	Charlotte Derlan		B & N Construction Co.etal		1970 Nov.	i	2:55		359 334	Pt: NF SE Sec. 2, TllN R6E City of Paraboo
	KUHNAU	Charlotte Derlan		Baraboo Federal Savings and Loan Association	37.2808 Mortgage	1970 Nov.	13	2:55	PM		Lot 14, Hyer's Add to City of Baraboo.
	KUWITZKY	· · · · · · · · · · · · · · · · · · ·	Mary A.	Lorin D. Sefkar, etux	372948 W. Deed		.27	10:45	AM	359 458	Pt: SW4 NW4 Sec. 36-12-6.
	KROHN, Estate	Clara W.		Charles Krohn, etal	373195 Fin.Jdgmt.	1970 Dec.	15	3:10_	PM	626	Lot 1 Blk 2 Mott's First Add to City of Reedsburg w/exceptions.
	KUEHLING		Mary Alice Warren E.	William R. Grassman, etux			17	8:30	AM	359 643	Pt: E Fraction 4, Sec. 21, T9N, R6E.
	KROHN	Carla F Charles	Ronald, Nancy Martin, Luanne Pamela W.	Robert 3. Kessler	373702 W. Deed 373734	1971 Jan. 19 <b>71</b>	28	11:10	Al	265. 360	Lot 1, Block 2, Mott's First Addition to the City of Reedsburg, w/exceptions.  Adams
	KRAINIK, Etal		Ralph B.	William D. Weitzel, etux	₩•Deed 373732	Feb. 1971	1	3:10	РМ	283	E 50 ft Lot 12 Blk 12, City of Baraboo formerly/ E 36 ft W 63.55 ft Lot 9 Blk 39, City of Baraboo,
	KUNZELMAN	E.C. Carol J.		Merle A. Spencer, etux Branigar Lake Properties	Land Cont. 374101	Feb. 1971		3:00		281 <b>259</b> 50	formerly Adams. Lot 90 Staghorn Addition Branigar's Dutch
	KRATCHA	Donald J.		of Wisconsin, Inc.	Mortgage 374168	Mar. 1971	5	11:15	AM	613 259	Hollow Lake Sub. Pt: Lot 2, Block 13, Original Plat, City of
	KUBALL	August J.	Laura 0.	The Baraboo National Bank General Telephone	11	1971		1:50		663 361	Baraboo.
·	KUHS	Jack J. Carol A.	Margaret E.		Easement 375505	May 1971		8:30	ji	362	Pt: SWANE Sec. 34, Tl3N, R4E, Town of Winfield.
	KURBYUN	Albert C.		Ernest Hermanek, etux	W. Deed 375598	June 1971	1	8:30		181 362	Lot 40 Oriole Addition to Lake Redstone Sub., etc. Pt: ELSELSW Sec. 4, TllN, R7E. Pt: NELSW & SELW S
	KRIEGL	Elizabeth Joseph		Frederick L. Berkebill, etc	x L.Cont.	June 1971	. '	9:45		362	Sec. 4, Tlln, R7E. Pt: NE SW Sec. 4, Tlln, R7E. all int of Melvin P. rey in E 8'6" Lot 18 & W 29'
	KREY, Estate By Exec	•	Melvin P.	Frederick Stambaugh	W.Deed 375835	1971		8:20			(Pt: Lot 4, Blk 7 Orig Plat Village of Loganville)
	KRIZAN, Etal	Arlene Ann	Thomas	Monona Grove State Bank	Mortgage 375961	June 1971	28	1:55		435 261	Pt: SE4 SE4 Sec. 8, Tin Rie E2 SW4 & Pt: NW4 SW4 Sec. 11, Tin R5E
	KRAYER	Donna F.	Wilbur E.	The Reedsburg Bank Selfreliance Federal Credi	Mortgage t 376121	July 1971	2	2:45	.	537 261	Pt: NW4 SW4 Sec. 11, T11N R5E
	KUZYK		Romana	Union	Mortgage 376195	1971	l	12:15		683 363	Pt:NE4 SW4 16-13-6 Village of Lake Delton. Lot 4, Beich's Addition to Bellevue Resort being Pt:
· · · · · · · · · · · · · · · · · · ·	KRAMAN	Elizabeth A.	Mary Alice	William M. Simpson, etal	Q.C.Deed 376220	1971		9:40		35 363	Frac. 1, sec. 36-11-7, Town of Merrimac.
	KUEHLING		Warren E. Pamela W.	William R. Grassman, etux	376400	1971		3:30		363	Pt: Ws Fraction 3, Sec. 21, T9N R6E etc.
	KRAINIK, etal	Anna	Ralph B.	Ralph B. Krainik, etal General Telephone Company of Wisconsin	Rest.Covnt. 376626 Easement	1971	22	2 <b>:3</b> 0 8:30		363_	Pt: NW NE Sec. 10 TION RE Town of Honey Creek.
	KRINTZ KRAHN	Carl Ferne		Wisconsin     Wisconsin Finance Corporat	376702	Aug. 1971	4	2:10	∭.	262	
CONTRACTOR OF THE CONTRACTOR O	KRAINIK, Etal		Pamela W. Ralph B.	Ralph B. Krainik, etal	376946 Am.Rest.Cov	Aug. 1971 Aug.		10:30		394 363 575	Pt: Ws SE4 Sec.3, Till Rue Amended Restrictive Covenants on St SE4SE4 Sec.5-11- and NE4 NE4 Sec. 8-11-7.
	KRAINIK, Etal		Pamela W. Ralph B.	Miroslav F. Simunovic, et	377446 і	1971		1:30	Ĭ	575 364 261	
	KRAINIK, Etal		Pamela W. Ralph B.	Richard V. Gilbertson, etc	377447	1971				364	Pt: NEANE Sec. 8, TllN, R7E, Twn. Greenfield, etc.
	KUEHLING	American Marian Princip Leaning Com. or Improve Spanish Principal Company Code	Mary Alice Warren	William R. Grassman, etu	377897	1971	11	4:40	- 1	364	Pt: Wa Fraction 3, T9N, R6E. Pt: Ea Fraction 4 Sec. 21, T9N, R6E w/exceptions.
	Approximate to the second seco	, mak kan dang apang dang da Nabanyalih Yan . A maya nindahakakakakakaka	······································	A CONTRACTOR OF THE CONTRACTOR			-			· · · · · · · · · · · · · · · · · · ·	A STATE OF THE STA

GENERAL

26-B

Description:

Less-regord-index

1.26-B

Less-regord-index

1.26-B

Less-regord-index

1.26-B

Less-regord-index

1.26-B

Less-regord-index

1.26-B

Less-regord-index

1.26-B

Less-regord-index

1.26-B

Less-regord-index

1.26-B

Less-regord-index

1.26-B

Less-regord-index

1.26-B

Less-regord-index

1.26-B

Less-regord-index

1.26-B

Less-regord-index

1.26-B

Less-regord-index

1.26-B

Less-regord-index

1.26-B

Less-regord-index

1.26-B

Less-regord-index

1.26-B

Less-regord-index

1.26-B

Less-regord-index

1.26-B

Less-regord-index

1.26-B

Less-regord-index

1.26-B

Less-regord-index

1.26-B

Less-regord-index

1.26-B

Less-regord-index

1.26-B

Less-regord-index

1.26-B

Less-regord-index

1.26-B

Less-regord-index

1.26-B

Less-regord-index

1.26-B

Less-regord-index

1.26-B

Less-regord-index

1.26-B

Less-regord-index

1.26-B

Less-regord-index

1.26-B

Less-regord-index

1.26-B

Less-regord-index

1.26-B

Less-regord-index

1.26-B

Less-regord-index

1.26-B

Less-regord-index

1.26-B

Less-regord-index

1.26-B

Less-regord-index

1.26-B

Less-regord-index

1.26-B

Less-regord-index

1.26-B

Less-regord-index

1.26-B

Less-regord-index

1.26-B

Less-regord-index

1.26-B

Less-regord-index

1.26-B

Less-regord-index

1.26-B

Less-regord-index

1.26-B

Less-regord-index

1.26-B

Less-regord-index

1.26-B

Less-regord-index

1.26-B

Less-regord-index

1.26-B

Less-regord-index

1.26-B

Less-regord-index

1.26-B

Less-regord-index

1.26-B

Less-regord-index

1.26-B

Less-regord-index

1.26-B

Less-regord-index

1.26-B

Less-regord-index

1.26-B

Less-regord-index

1.26-B

Less-regord-index

1.26-B

Less-regord-index

1.26-B

Less-regord-index

1.26-B

Less-regord-index

1.26-B

Less-regord-index

1.26-B

Less-regord-index

1.26-B

Less-regord-index

1.26-B

Less-regord-index

1.26-B

Less-regord-index

1.26-B

Less-regord-index

1.26-B

Less-regord-index

1.26-B

Less-regord-index

1.26-B

Less-regord-index

1.26-B

Less-regord-index

1.26-B

Less-regord-index

1.26-B

Less-regord-index

	(26-P) I	S LOCATE NAME BY	REFERENCE TO KEYT	ABLE IN FRONT OF THIS SECTION.	·			• ••••••		
	FAULTLESS REGORD INDEX	RANTOR				DATE O	F RECEPTI	ON		H. G. MILLER CO. MILWAUKEE Y-98757
			CIVEN NAMES	GRANTEE	1. NO. OF INSTRUMENT 2. KIND OF INSTRUMENT	<del>                                     </del>	1	PART	1. BOOK 2. PAGE	DESCRIPTION OF LANDS
	SURNAME	GIVEN NAMES A TO K	GIVEN NAMES L TO Z		La King of Indiana	MONTH I	DAY HOUR	OF DAY	2. PAGE	
				Branigar Lake Properties	378101	1971		+	263	
	KRESS		Raymond W.	of Wisconsin, Inc.	Mortgage	Oct. 2	9:1	5 AM		ot 381 Sioux Trails Add Branigar's Dutch Hollow Lake Sub.
			Pamela W.		378217	1971	. [		∥ 365 ·	
	KRAINIK, Etal		Ralph B.	James R. Morrison, etux	Land Contra	t Oct.	27 3:2	5 PM		Pt: NE NE Sec. 8, TllN, R7E, Town of Greenfield
		Elsie			378553	1971			365	· · · · · · · · · · · · · · · · · · ·
	KUEHN, Etal	Arthur C.		Robert D. Holum	Land Cont.		11 9:40	AM		SW4 Sec. 36, TllN R7E, etc.
	YEAR A T T			United States of America		1971			264	
	KUBALL,	Joan E.	Robert L.	Farmers Home Administration	11 1		L8   8:10	MA	366 26L	Pt: NE4 SW4 Sec. 36, Tl2N R6E City of Baraboo
	KUNSTMAN	Audrey J.	Robert T.	Ervin W. Giese, etux	378693	1971   Nov.	18 2.20	) PM		Lot 17 Lazy Acres Sub. Town of Merrimac.
	RUNGIHAN	nuarey o	1,0001010	Li vin ki didbo, dum.	Mortgage . 378834	1971	10 2031	7 1 1 1	264	DOUT LAZY ACTES DUD. LOWIT OF METITIMAC.
	KUBALL	August J.	Laura 0.	The Baraboo National Bank			30 3:20	PM		Pt: Lot 2, Blk. 13, Original Plat, City of Baraboo.
				Wisconsin, Ir	" 1	1971			366	
	KURTZ, Etal		Lena	The Nature Conservancy of/	W.Deed	Dec.	6   8:30	MA	100	SW4 SE4 Sec. 27, 11N R6E
	VDEV Fototo		Melvin Paul	Leola M. Krey	379232	1971	ر م	1	366	·
	KREY, Estate			the second secon	Fin. Jdgmt.	1971	28 11:5	JAM		Pt: Lot 11, Mott's Second Addition to the City of Reedsburg.
	KUNKEL	Jeanette A.		Branigar Lake Properties of Wisconsin, Inc.	l	Dec. 3	20 8.20	l <sub>M</sub>	265 125	Lot 465 Summit Add Branigar's Dutch Hollow Lake Sub.
	NONTER	lo came o ce A.	roper c 1 •	bi wisconsin, inc.						bot 405 Summit Add Branigar 8 Dutch notion bake Sud.
,	KROENER, Etal		Regina A.	Linda J. Ingram ,	379563 Q.C. Deed	1972 Jan.	24 8:30	AM	366 645	Lot 24 Robin Addition to Lake Redstone Sub., etc.
			Mary Alice		<del>                                   </del>	<del></del>		-	366	120 Et Nobili Addioini do Jako Redistolia Dubis e de.
	KUEHLING		Warren	William R. Grassman, etux	379632	1972 Jan. 27	1:15	PM		Pt: W2 Frac. 3, Sec. 21, T9N, R6E,
	. E	y Personal Re	presentative		37.9841	1972			367	
	KRETZSCHMAR, Estate/	Ethel V		Julius H. Schreiner, etux			1   1:10	PM	149	W 44 ft Lot 2 Blk 36, City of Baraboo, formerly Adams.
	Perra	D II	M	Process W. Kash	379867	1972	.   .			Lot 9, except North 10 feet; & Lot 10 all Block 1,
	KYLE	Dean W.	Mary Ann	Bruce M. Koch	W. Deed	, i	4 8:30	MALC		Owen's Addition Village of Prairie du Sac.
	M1777	Twoma		Goorge Kumula		1972	ייני פני	ا لي	367 4 266	Principal Control of the Principal Control of
	KUZYK	Irene George J.		George Kuzyk	ower of Atty		رةيل الم	AL ה	li	Power of Attorney-See Record.
	KUZYK	Irene	.	Bank of Wisconsin Dells	380242	1972 Mar	16 8:30		266	Pt: T13N R6E, Sec. 16, NE SW thereof Vil. Lake Delton.
	110011	11 0110	`	Union	Mortgage 380686	1972	16-8:30	MAL	136— 266	Blk 40, Orig Plat Vil of Lake Delton.
	KUZYK	Anna	Lubomyr	Selfreliance Federal Credi	Mortgage	Apr. :	18 10:1	S AM		Pt: Lot 5 Lots 6 thru 17 Pt Lot 18 Pt vacated alley in/
	* · · · · ·	1 .			380687			1 "		Pt:Lot 5, Lots 6 thru 17, Pt: Lot 18, Pt: vacated alley
	KUZYK	Anna	Lubomyr Pamela W.	Aqua Ducks, Inc.		Apr.	18 10:3	S AM	480	in Blk 40, Orig Plat Village of Lake Delton
		,	Pamela W.	The First National Bank	380721	1972			.266	City of Baraboo, formerly Vil of Adams.
	KRAINIK	5 . <u>.</u>	Ralph B.	& Trust Company of Baraboo	Mortgage	Apr. 2	20 9:40	AM		E 32 ft Lot 8 all Lots 9 & 10 & Pt:Lot 11 Blk 12/
		_	Ì		380839	1972				ll I
	KROGMAN	Joseph C.		Alice Kannenberg	W. Deed		7   8:30	AN		Pt: Lots 4, 5, 6, 7, Blk. 27, Village Spring Green.
	750 T 0 4 3 7		m	Taman W IIIank akana	380886	1972	30 3.7	DM	368	W 12 St Tat 1 Par Z Out - Part Williams of Language 12
	KRIZAN		Thomas Pamela W.	James W. West, etux	W.Deed 380955	1972	28 3:10	) PM	262 368	N 43 ft Lot 4 Blk 7 Orig Plat Village of Loganville
	KRAINIK, Etal			James H. Fehlberg, etal	W.Deed		2 9:35	AM		Pt: SE4 SE4 Sec.5, Tiln R7E In of Greenfield
	The Local Control of the Local		incorpii 20	,	381041	1972			368	
	KUH NAU	Clara Gruber		Jeannette Breunig	Q.C. Deed	May	5  8:30	AM	366	Pt: SE4SE4 Sec. 24, TION, R6E.
*		Charlotte D.		Baraboo Federal Savings		1972			267	
	KUHNAU .	Derlan L.		and Loan Association	Mortgage		L5 2:10	PM	il .	Pt: W-NE4 Sec. 2, Tiln, R6E, City of Baraboo.
	VD A VED	Danus 17	77.31	m D D .	381280	1972			267	Pt: NW4 SW4 Sec. 11, TllN R5E
	KRAYER	Donna F.	Wilbur E.		R.E.Sec.Agmt		16   8:30	MA		E's SW & Pt: NW SW all Sec. 11, Till R5E w/except. Pt: SE NE & Pt: NE SE & Pt: NE SE all Sec. 16
Ĭ	KROHN	Alta	Wm.	General Telephone Company of Wisconsin	381503 Easement	1972 May 1	26 8:3	AM C	368 676	Tien, Rie, Town Reedsburg.
			***************************************	Company of "Isconsin".	381528	1972	ر د د ا	7	368	Pt: Lot 2, Pt: Lot 5, Pt: Lot 1, Lot 4 Blk 6 Village
	KUEHN	James P.	·	Duane E. Millard, etal.	Q.C.Deed		26 1:45	S PI		of Prairie du Sac w/except. etc.
, .	**	, ,	Pamela W.	The state of the s	381569	1972	1		368	01.4 Tall 20 da 5do 4/ 5do 5do 5
	KRAINIK, Etal	Grap To	Ralph B.	Frank W. Pirruccello, etus	L.Contrac	May	30 1:25	PM	727	Pt: NEANE Sec. 8, TllN, R7E, Town Greenfield.
1.4			Pamela W.		381570	1972			368	
į	KRAINIK, Etal		Ralph B.	Martin R. Sullivan, etux	L.Contract		30 1:2	5 PM		Pt: NE NE Sec. 8, TllN, T7E, Town Greenfield.
;	KILIMATA	D-7 W		Branigar Lake		1972			267	Lot 189 Black Forest Addition of Branigar's
į	KUFFEL	Dolores M	Louis G.	Properties of Wisconsin, In	c. Mortgage	May :	31 1:05	PM	454	Dutch Hollow Lake Sub.
;	KRAYER	Harriet Bernard		General Telephone Company of Wisconsin	381629 Easement	1972 June	1 8:30	MA	369 33	Pt: ElsEla Sec. 36, Tl3N, RuE, Pt: SElaSEla Sec. 36
	and We age Auff & to	Charlotte		company or who company	382216	1972	<u>بر ، ب .</u>	L Tri	369	TION TOWN WINITED.
	KUHNAU	Derlan		Bernard Lloyd Sorenson, etu	W.Deed -		26 9:40	,   <sub>A</sub> ,		Lot 14, Hyer's Add City of Baraboo
;	, , , , , ,	•	Pamela W.		382320 Res. Cov.	1972	- 1	1 1	. 369 /	
	KRAINIK, Etal		Ralph B.	Ralph B. Krainik, etal		June BC	2:00	PM	21 1 1	SW4SW4 Sec. 4-11-7 Pt: NW4NW4 Sec. 9-11-7.
4 .		Karen A.		<b>_</b>	382343	1972			268	Lots 1, 2, 3, Blk. 2, C. H. Holt's Add.
	KREMSTEITER	James K.		The Reedsburg Bank	Mortgage		30 3:30	PM		Village of North Freedom.
ļ.: I	KROGMAN	Clara	]	Reuben Ederer, etux	382443 Satn.	1972 July 5	2:59	Me	268 389	Volume 186 of Mortgages on page 250.
	· · · · · · · · · · · · · · · · · · ·	,	Pamela W.	The First National Bank and		1972		1.44		
1.	KRAINIK, Etal		Ralph B.	Trust Company of Baraboo	Assign.L.C.		17 7:5	MG O		Pt: NE% NE% Sec. 8, TllN R7E Town of Greenfield (Perruccello)
			Pamela W	The First National Bank and	71 1				13	Pt: NE 4 NE 4 Sec. 8, TllN R7E Town of Greenfield, etc.
4, 1	KRAINIK, Etal			Trust Company of Baraboo	Assign.L.C.		7	O PM	706	Wolume 368 of Deed on page 730 (Sullivan)
7	•			The First National Bank and	382676	1972			369	Pt: NE4 NE4 Sec. 8, TllN R7E Town of Greenfield
' i .	KRAINIK, Etal			Trust Company of Baraboo	Assign.L.C.		17 1:5	O PM	709	Volume 36h of Deeds on page 263 (Gilbertson)
	VDATNITV TIL-T			The First National Bank and	11	1972	, ,		268	Programme and the second secon
	KRAINIK, Etal		Ralph B. Pamela W.	Trust Company of Baraboo		July	17 1.2	אין <sub>ו</sub> ט		Pt: Lot 12, Blk 33, City of Baraboo (formerly Adams)
;	KRAINIK, Etal		Ralph B.	A. Wayne Farrell, etux	382830 L.Contract	1972 July	24 1:59	(PM	370 80	Pt: NW4NW4 Sec. 9, TllN, R7E, Town Greenfield.
; -			Marie S.	Branigar Lake Properties	382855	1972		-,1	268	Lot 429 Summit Addition of Braniger's Dutch Hollow
	KROLL		Stanley J.	of Wisconsin, Inc.	Mortgage	July 2	5 h1:10			Lake Sub.
; ]	·		Mary Ann	Branigar Lake	382918	1972			269	Lot 207 Alpine Addition of Branigar's Dutch
. ,	KRUCKY	,	Robert M.	Properties of Wisconsin, I	dc. Mortgage	July 3	31   1:05	PM	269	Hollow Lake Sub.
٠. ا	ሆው ለ ጥማ ሆነ።	Charlene M.		Dank of Dunimia de Co-	- 202220	i !		· I I	/.,	Tot 17 Pinet Add Inshits out 1747 separate as Con
-		James E. Barbara		Pank of Prairie du Sac First Federal Savings and	Mortgage		LO 2:00	PM	11	Lot 17 First Add Luck's Sub. Vil ofPrairie du Sac.
	KRULITZ	George C.		Loan Association of Madiso		1972 Aug.	14 11:5	d An	269 282	Pt: SE4SE4 Sec. 16, TllN, R3E.
	[*	. ,-, <b>o</b> - <b>: *,</b>			, ,	1972			11	
	KREY	•	Paula	Mitchell Block, etal.	. W. Deed.	Aug. 1	.7   3:45	Į PI	4 485	NEANE Sec. 23-12-4 lying N of Baraboo River; NWAWA Sec. 24-12-4, & SWASWA Sec. 13, 12-4 S of RR all T12N R4E.
		1			383672	1972			269.	
	KUZYK			Bank of Wisconsin Dells	Mortgage		30 8 <b>:</b> 3	O AM		Pt: NE SW 16-13-6, Village of Lake Delton
1855	KRAINIK, Etal		Pamela W. Ralph B.	Dr. Elias Mandel, etux	383864 W.Deed	1972	7 222	DM	371	Pt; SW4 Sec.l, TllN R7E Town of Greenfield, etc.
謠	· A Tanalan A	. , , ,	Pamela W.		384144	Sept 1972	7 2:35	ITM	371	of Greenfield, etc.
- 75	KRAINIK, Etal	<b>!</b>	Ralph B.	Robert J. Dimpfl, etux	LandContrac	† • •	19 77.0	55AM	16	Pt: SEASE Sec. 5 & NEANE Sec. 8, TIIN, R7E, Town
	Control of the second			out				1		

DOCATE NAME BY REFERENCE TO KEYTABLE IN FRONT OF THIS SECTION.

FAULTLESS RECORD INDEX			II					
	GIVEN NAMES	GIVEN NAMES	GRANTEE	1. NO. OF INSTRUMENT 2. KIND OF INSTRUMENT	DATE OF RE	HOUR PART	1. BOOK 2: PAGE	DESCRIPTION OF LANDS
SURNAME	A TO K	GIVEN NAMES L TO Z			MONTH DAY	OFDAY	2. FAGE	
	Elaine E.			384257	1972		270	
KURT	John_H	Patricia R.	heState Bank of Lodi Branigar Lake Properties	Mortgage	Sept 25	8:30 AM.	_ 394 _ 270	Lot 8 School View Sub. Village of Sauk City.  Lot 291 in Matterhorn Addition of Branigar's
KUCHARSKI		Robert A.	of Wisconsin Inc.	Mortgage	Sept. 27	12:45 PM		Dutch Hollow Lake Sub.
	<u>.</u>		D 3.5 #	384513_	1972	2 00   74	371	Pt: NasinEase Sec. 26, Tl2N, R6E, Town Baraboo.
KURTZ	Augusta L.		Donald R. Kurtz, etux The First National Bank &	W. Deed 385045	0ct. 3	3:00 PM_	435 271	10. 1435 4134524 GCC. 203 II2113 MGB, IOMI Dalaboot
KURTZ	June M.	Richard E.	Trust Company of Baraboo	Mortgage	Oct. 25	3:05 PM	291_	and in Baraboo - See Record.
KUTZ, Incomp. by Ge	n Gdn	Marcella	Shirley M. Burmester, eta	385143	1972 Oct. 30 1	1:20 AM	372 97	Pt: NW14W4 Sec. 10, T12N, R4E.
	Ella L.		Baraboo Federal Savings	385218	1972		271	TO THE PROPERTY OF THE PROPERT
KURTZ	Donald_R	Pamela W.	and Loan Association .	_Mortgage_	Nov. 1 2	2:25 PM.		Pt: N3:S NE SE Sec. 26, T12N R6E
KRAINIK, Etal	1	Ralph B.	Dr. Elias Mandel, etux	3852110 W. Deed	1972 Nov. 3	10:25 AM	372 166	Pt: SW4SW4 Sec. 4, TllN, R7E, Town of Greenfield,
an analysis of the annual annu				385353	1972	22.50 43	271	A MARKA CHARLES AND AND AND AND AND AND AND AND AND AND
KROPP	_Junior Elaine %.		Laura Rosella Koch State of Wisconsin, Depart-	Satn	Nov. 7	11:50 AM	556. 271	Volume_186_of_Mortgages_on_page_68
	John H.		ment of Veterans Affairs	Mortgage	Nov. 8	.8:30 AM	569_	Lot 8 Schoolview Sub. Village of Sauk City
KWIECINSKI	Darlene M. James R.		Branigar Lake Properties of Wisconsin, Inc.	385485 Mortgage	1972   Nov. 11 10	0:),5 AM		Lot 320 Sioux Trails Add Branigar's Dutch Hollow Lake Sub.
		Mary Ann	Branigar Lake Properties	385693	1972		372	Lot 207 Alpine Addition of Branigar's Dutch
KRUCKY		Robert M. Mary Ann	of Wisconsin, Inc. Branigar Lake Properties	W. Deed		10:45 AM	14 1	Hollow Lake Sub.
KRUCKY		Robert M.	of Wisconsin, Inc.=	386013_ Mortgage_	1972 Dec. 8 1	10:35 AM	272 370	Lot 537 Netherlands Add Branigar's Dutch Hollow
KURTZWEIL	***	D		386319	1972		373	
KUKTZWEIL	Helen M.		Melvin C. Koehler, etux Branigar Lake Properties	W. Deed 386564	Dec. 26 1	12:25 PM	130 273	Pt. Swa, NwaSEa, Sec. 9, Tl3N, R6E, Sauk_County.  Lot 391 Sioux Trails Addition of Branigar's Dutch
KUNDINGER	Joyce E.		of Wisconsin, Inc.	Mortgage	Jan. 10	10:30 AM	. 38 .	Hollow Lake Sub.
KRUSCHKE	Donna L.	]	United States of America	386774	1973 Jan. 23	9:15 AM	273	Lot 16, Pt: Lot 15, Oak Crest Park Sub. Town
KRUSCHKE	James G.	Pamela W.	armers Home Administration The First National Bank	Mortgage 386957	1973	_9:15 AM		Reedsburg being Pt: SE SE Sec. 12, T12N, RhE. Lot 12, Blk. 33, City Baraboo, form. Adams. Pt: NE
_KRAINIK, Etal	NAMES ASSESSMENT AND ADMINISTRAÇÃO DES CO. F. AND AN ADMINISTRAÇÃO		& Trust Company of Baraboo	Mortgage	Feb. 2	10:45 AM	287	NE' Sec. 8 & SE'SE' Sec. 5, TllN, R7E, Town Green- SW SW 44-11-7 & Pt: NW 4Nw 49-11-7; and field et
KRAINIK, Etal		Pamela W.	Ralph B. Krainik	387070_ Pr.Attorney	1973   8	1:45 PM	374	SwaSwa 4-11-7 & Pt: NwaNwa 9-11-7; and Market Naswa, SwaNwa, WaSwa & NE'S 사고 23-13-5, etc.
- 1117 17 / William 11 11 11 11 11 11 11 11 11 11 11 11 11	ALL CHARLESTONIC CONTRACTOR AND ADMINISTRATION OF AN ADMINISTRATION OF A STATE OF THE PROPERTY	Pamela W.		387103	1973		374	
KRAINIK, ETAL		Ralph B. Pamela W.	Martin R. Sullivan, etux	44	Feb. 12	10:55_A		Pt: NEWNEY Sec. 8, TllN, R72, Town Greenfield, etc
KRAINIK, Etal		Ralph B.	Beaver Creek	387 <b>]</b> 11 Rest.Cov.	1973 Feb. 12	2:30 PM		Restrictive Covenants of Beaver Creek-Secrecord.
KUHNAU	Charlotte D. Derlan L.		Gene A. Rose, etux	387249 W. Deed	1973 Feb. 21	10:50 AM	374	Pt: WaNE Sec. 2, TllN, R6E, City Baraboo
ROMNAU	Derian L.		dene nose, eoux	387331	1973	10.70	374	
KRANE, Estate	P. HARMACHER AND M. CONTRACTOR COMP. COMP. COMP. Solve Section College Co. Assertation distribution	Raymond J.	Grace_AKrane,	Cert. Term.	Feb. 27	10:40 AM	227	Lot 13, Grouse Add. Lake Redstone Sub.
KUEHLING		Mary Alice Warren	William R. Grassman, etux	387430 W. Deed	1973 Mar. 5 1	0:35 AM	374 311	Easterly 260 ft. Ez Frac. 4, 21-9-6 and Westerly 40 ft. Wz Frac. 3, T9N, R6E.
VDATNITY		Pamela W.		_ 387538	1973 1		374	
KRAINIK, etal		Ralph B.	A. Wayne Farrell, etux	W.Deed 387561	Mar. 8 1	IJ.\$25 AM .	273	Pt. NWaNWa, Sec. 9, TllN, R7E, Town of Greenfield.
KRAFT	Helga Ida George		William P. Weiten, etux	Pledge Agmt	Mar. 12	8:30 AM	705	Lots 26, 27, 28, First Add. to Hiswatha Sub. Tn. Delton now Vil. Lake Delton T13N, R6E SE NEW Sec. 10
KUNZELMAN	E.C.		Turk A: Budamakan	387652 Land Contr.		2 • EO   PM	374	Pt: Lot 3, Blk. 42 City Baraboo form. Adams.
KOWASHIAN	프		Judy A. Rodamaker	387816	1973		374	Pt: Wasea Sec. 17. Tiln. R6E; SwanEa; & Manea
KUBALL, Estate	THE PROPERTY OF THE PROPERTY O	Iydia	William A. Kuball	Cert. Term.	Mar. 27	_10:20 AM		Pt: Mase Sec. 17, Tiln, R6E; Swane; & Nwane Sec. 17, Tiln, R6E; NEANWa Sec. 17, Tiln, R6E
KUBALL .		William A.	George E. Albrecht	387846 W. Deed	1973 Mar. 28	10:10 AM	374_ 584_	Pt: NW SE Sec. 17, TllN, R6E
KUHNAU	Charlotte	The second to establish to		388045	1973		271	Pt: Lots 13 and 1). Block 3. W. H. Jacob's Sub-
KUNNAU	Derlan L.	Pamela W.	The Baraboo National Cank		Apr. 10	8:45 AM	365 375	City Baraboo Town Greenfield, etc
KRAINIK, Etal		Ralph B.	Gibson_CKurtz	W. Deed	_Apr. 30	2:35 PM	205	Pt: NWaNWa Sec. 9 & SWaswa Sec. 4, Tlln, R7E/
KUNZELMAN		Mary	Russell Hall, etal	388580 Q.C. Dee	1973	10:20 AM	375 294	Lot 8 & 9 Blk. 5, Moore & Drown's Add. City Barabo
	Jeanne A.		The First National Bank and	388588	1973		275	
KURTZ	Edward_J.		Trust Company of Baraboo The First National Bank and	Cons. Mtg.	May 4	1:45 PM		Lot 8 W2 Lot 9 Alberts Add. City Baraboo.
	Jeanne A. Edward J.		Trust Company of Baraboo	388751 Agmt.Sub.Mt		3:20 PM	275	Lot 8,W Lot 9, Alberts Add. to City of Baraboo, Vol 252, Page 654, Vol. 275, Page 41.
	Bertha H.			388752	1973		375	
KRENZ,	Edwin W.	A	Warren R. Schultz, etux	W. Deed 389244	May 15	8:30 AM		Pt: NE Swa Sec. 16, T13N, R6E
KREY .		Paula	Mitchell Block, etal	W. Deed	_June7	10:30_A	375 M 730	SE1 SW Sec. 13, Tl2N, RhE, S of railway
		Mildred A.		389573	1973	241.0	276	Pt: NE NW Sec. 36, Tl2N, R6E, City Baraboo.
KRUBSACK	Erna E.	naymond H.	The Baraboo National Bank	Mortgage389625	June 22	-3:40 PM	276	WWWNE4: Pt:NE4 NW4 Sec.15, TllN, R6E;
	Henry H.		The Baraboo National Bank	Mortgage	June 26	9:20 AM	85	Pt:NE4 NW Sec. 15, TllN, R6E, Town of Baraboo.
KRENZ etal	Bertha H. Edwin		Sha Ray Enterprises, Inc.	389734 W. Deed	1973 July 2	8:30 AM	376 347	Pt. NE Sw Sec. 16, T13N, R6E.
• •	AUW LII	Pamela W.		_389765	1973	~	376	Pt. Swaswa, Sec. 4 & Nwanwa, Sec. 9, Tlln, R7E,
KRAINIK, etal		_Ralph B.	John B. McGarry, etux.	Land Cont.	July   2	3:15 PM		Town of Greenfield, etc.
KUTER	Judith A. David P.		The Baraboo National Bank	389850_ Mortgage	1973 July 6	3:00 PM	276 278	Na Lots 1 and 2, Blk. 4 also Lot 3, Blk. 4, English's Sub. City Baraboo.
er vegan grynningen i sti strangener bled her den er den er den er den er den er den er den er den er den er d		_		389966	1973		376	l · · · · · · · · · · · · · · · · · · ·
KROGMAN		Leon F.	Irene I. Bohnsack	WDeed 389972	July 13- 1973	8:_3¢_am	516_ 276_	Pt: $NE_{4}^{1}NW_{4}^{1}$ Sec. 18, T8N, R4E.
KROHN .		Luanne M. Martin E.	Farmers & Merchants Bank	Mortgage	_July   13	8:45 AM	360	Lot 9 Block 5, Orig. Plat City Reedsburg
	Company			390166 W. Deed?	1973	10:05 AM	376	Pt: NE <sup>1</sup> / <sub>4</sub> SW <sup>1</sup> / <sub>4</sub> Sec. 16, T13N, R6E
KRENZ	Carnoma J.	Wayne E. Pamela W.	Sha Ray Enterprises, Inc.	H	1973			
KRAINIK, Etal		Ralph B.	Dr. Elias Mandel, etux	390221 W. Deed		2:35 PM		Pt: SW <sup>1</sup> <sub>4</sub> SW <sup>1</sup> <sub>4</sub> Sec. 4, TllN, R7E, Tn. Greenfield
KRAINIK, Etal		Pamela W. Ralph B.	The Baraboo National Bank	390222 Mortgage	1973 July 26	3:00 PM	276 548	$NE_{4}^{1}SW_{4}^{1}$ Sec.23, T13N, R5E.
		Marilyn K.	Baraboo Federal Savings an	d 390324	1973		276	
KUEHNE		Richard L.	Loan Association	Mortgage 390444	Aug. 1 8	8:45 AM		Lot 10 Klotz's Sub., Vil. of Prairie du Sac.
	1	Pamela W.	William C Tohman other	W. Deed	1 4213 6	3:30 PM	_377_ 126	Pt: $NW_{\frac{1}{4}}^{\frac{1}{4}}NW_{\frac{1}{4}}^{\frac{1}{4}}$ Sec. 9, TllN, R7E, Town Greenfield, et
_KRATNTK Rts1		Ralph R.	William S. Johnson, etux	,,, Deca	Aug. 6	2.20 70	η	annum and and an at a state of the state of
_KRAINIK, EtalKRITZ, Estate	Elizabeth	Ralph B.		390599 Abr.Ord.Sum	1973	10:45 AM	377	, .



GRANTOR DATE OF RECEPTION NO. OF INSTRUMENT BOOK GRANTEE DESCRIPTION OF LANDS GIVEN NAMES A TO K GIVEN NAMES L TO Z PART OF DAY HOUR . PAGE SURNAME 390621 1973 No Lot 7 and all Lot 8, Block 2, Saukville Sauk=Prairie L.Contract Aug. |15 3:30 PM 278 now part of Village of Prairie du Sac. Willard Memorial Hospital, Inc. Dorothy Donna L. Pt. Lots 3 and 4, Block 25, Village of Lake Delton, 390748 1973 KRUMSCHEID Gerald W. 179 Oscar Mayer Credit Union Mortgage Aug. 21 8:30 AM formerly Village of Delton, formerly Village of Norris. Lots 64 and 65 Warren Park Addition to City of 390865 W. Deed 377 1973 Patrick C. Brophy, etux KURTZ Augusta 10:45 452 24 AM Baraboo, w/excepts. Aug. x Range ka xw x x x THAXREMENSALE 391009 XX XX XXX, XX XX <del>\*\*\*\*\*\*\*\*\*\*\*\*\*\*\*\*\*\*\*</del> X 391273 197 Mildred A. Pt: S=SW=SW=SW= Sec. 25-12-6 710 KRUBSACK Raymond H. Monte W. McFadden, etux W. Deed Sept. 2:35 PM Pamela W. 391323 1973 378 KRAINIK, etal Ralph B. John W. Christian, etux W.Deed 32 17 11:05 AM Pt. NEANE, Sec. 8 & SEASE, Sec. 5, TllN, R7E, Town Greenfield. Sept. Jeanne A. The First National Bank 391415 277 1973 KURTZ Edward J. & Trust Company of Baraboo The First National Bank and **Mortgage** 391545 675 278 Lot 8, W Lot 9, Albert's Add., City of Baraboo. Lot 8 and Pt: Lot 9, Alberts Add. City Baraboo. Vol. Sept. 19 2:50 PM Jeanne A. 1973 KURTZ, Etal Edward J. Trust Company of Baraboo Sub.Agmt. 48 25\_ 2:25 PM 252 P. 654. Vol. 277 P. 675. Sept. 278 392119 1973 Oct. 25 448 8:30 Volume 214 of Mortgages on page 551. AM KREPS, Estate by Trustee, et al Mary Jane Mark Birdsill, etux Satn. 278 448 392119 Satn. 25 8:30 AM Mark Birdsill, etux KREPS, Est. by Exec, etal John Volume 214 of Mortgages on page 551. 392339 378 1973 Donald A. Couvia, etux W. Deed 9:15 AM 715 KRANE Nov. 5\_ Lot 13 Grouse Add. to Lake Redstone Sub., etc. Grace A. 392549 379 1973 W. Deed 14 3:15 Lot 12, Lake Virginia, Town of Excelsior.
Pt: Lot 9; and Pt: Lot 10 all Blk 20, Original **KRENZ** Gilbert J. Marcella E. Marlene M. Schroeder PM 167 Nov. 1973 Lila F. 392862 5 10:20 AM William H. Farmers & Merchants Bank Mortgage Plat City Reedsburg, etc. Dec. KREY 379 468 197 392939 Dec. 11 8:55 Power of Attorney - See Record. LaVerne M. Grams Pr.Atty. KROPP Bettie Pamela W. 392967 1973 279 KRAINIK, Etal Ralph B. 12  $NW_{L}^{1}SW_{L}^{1}$  Sec. 23, T13N, R5E. The Baraboo National Bank 2:55 318 Mortgage Dec. 393159 Q.C. Deed 1973 27 1:27 Mary Alice Kuehling Dec. 를 Frac. 3 & E를 Frac. 4 Sec. 21, T9N, R6E KUEHLING Warren E. Pamela W. 1974 380 393250 2:45 Pt: SW4 SW4 Sec.4 & NW4 NW4 Sec.9, T11, R7E, Tn. of Greenfield. Ralph B. John B. McGarry, etux 3 41 W. Deed KRAINIK, Etal Jan. .393251 Pamela W. 1974 380 Ralph B. KRAINIK, Etal George Gangas, etux L.Contract 2:45 PM 43 SW4 NW4 Sec. 23, T13N, R5E. Jan. \_3\_ Pamela W. \_393321 1974 .380. Ralph B. Pt: Sw4Sw4 Sec.4 & Nw4 Nw4 Sec.9, TllN, R7E, Tn. Greenfield. Larry A. Woodcock, etux. Jan. 197 KRAINIK, Etal L. Contract 8 2:28 393334 Appl: Frans 393398 Cons. A. . . . Volume 167 Page 317. 103 Jan. 8 4:15 Mildred Kunce Eugene O KUNCE, Estate Vivian Willard Bank of Prairie du Sac Assessor's Plat S 50' of Assessor's Lot No. 34 608 KRINTZ Jan. 1974 15 8:30 ec. Agmt. 393404 Pamela W. 380 149 Ralph B. Lars E. Granholm, etuk W. Deed 9:58 KRAINIK, Etal 15 ΑM Jan. Pt: NEuNE Sec. 8, TllN, R7E, Tn. Greenfield. 393610 Q.C.Deed 380 197 Lots 85 thru 89 and Lots 93 thru 105 Hiawatha KRZEMINSKI Thomas P. John Kopec, etux 31 . 8:30 AM 315 Jan. Sub. Vil. Lake Delton. Baraboo Federal Savings 280 393708 1974 and Loan Association Mortgage Feb 3:05 91 Lot 3 Blk 1 English Sub. City Baraboo. Ralph B. KRAINIK, Etal XXXXXXX MALE TOOL K K X NO K K M IK X K R XXXXXXXXXXX Mukkinxaininakeknikxx 393996 Appl.Tran. Harold W. Evelyn M. Krey KREY, Estate 12:10 PM 622 Vol. 330 page 326. t. Prop. 394166 Mar. 381 General Welephone 1971 14 381 Pt:  $SE_{4}^{1}SW_{4}^{1}$  Sec. 25, T9N, R5E, Town Troy. 8:30 AM Company of Wisconsin 15 KUHNAU Alfred Mabel Easement. Mar. 1974 394292 2:10 PM 22 92 Power of Attorney - See Record. Pr.Atty. Mar. KRAINIK Pamela W. Ralph B. Krainik Ralph B. The First National Bank 394291 1974 Pt: NW1 NW1 Sec. 9 & NE1 Sec. 8, TllN, R7E, Tn. Greenfield., etc. 495 Trust Company of Baraboo 22 2:10 PM Mar. KRAINIK, Etal Pamela W Mortgage Pamela W. 394311 1974 Land Contract Mar. 25 11:10 AM KRAINIK, Etal Ralph B. Keith M. Olson Lot 8 Block 10 Original Plat of Baraboo Parcel 48,49,50 and 51 recorded in Vol. 1, page 149 & State of Wisconsin, 394396 1974 KRAINIK, etal parcel 47, pt. parcels 44,45, & 46 rec. Vol. 1, page 150. Ralph B. Dept. of Natural Resources 27 1:20 PM 217 Option Mar. Parcel 48,49,50 & 51, Cert.Survey rec. in Vol. 1, page 149 & State of Wisconsin, 394396 1974 KRAINIK, etal by Atty. in Fact Pamela W. 27 1:20 PM parcel 47, pt.parcels 44,45 & 46 rec. Vol. 1, page 150. Dept. of Natural Resources Option Mar. 217 Connie J. 394493 1974 280 KRAYER Farmers & Merchants Bank Eugene B. 616 Land in Sec. 16, TllN, RLE, See Record. Mortgage 2 10:00 AM Apr. 381 287 Affidavit of Adverse Possession, Assessor's Lot 21 394503 1974 KROPP Bettie Bettie Kropp 2 2:07 PM Affidavit pt. Assessor's Lot 22. Village of LaValle. Apr. 381 289 394504 1974 Bettie KROPP Bettie Kropp 2:07 PM Assessor's Lot 21, pt. Assessor's Lot 22, Vill. La Valle. 2 Affidavit  $Apr_{\bullet}$ Lester Leon 394506 381 1974 KROPP, etal Junior AugustMarcella 2 2:07 PM 291 381 292 Pt. Assessor's Lot 22, Village of LaValle. Douglas C. Hahn, etal Apr. Q.C.Deed 394507 1974 KROPP, Isabelle 2 2:07 PM Pt. Assessor's Lot 21, Village of LaValle. Marcella Kropp, etal Apr. Q.C.Deed Lester Leon 381 394508 L974 Assessor's Lot 21, pt. Assessor's Lot 22, Vill. LaValle. KROPP, etal Junior August Marcella 2 | 2:07 | PM 293 381 John Manville, etux W.Deed Apr. Pamela W. (by Atty in Fact) 394555 1974 KRAINIK, Etal Ralph B. W. Deed 5 4:20 PM 323 Pt:  $SE_{4}^{1}NW_{4}^{1}$  Sec. 8, TllN, R7E, Twn. Greenfield Archie D. Dash, etuk Apr. 381 336 Greenfield etc. Pamela W. (By Atty in Fact) 394577 Land Con 8 3:12 Robert Brasile, etal Apr Ralph B. Pt:  $NE_{t}^{1}NE_{t}^{1}$  Sec. 8 &  $SE_{t}^{1}SE_{t}^{1}$  Sec. 5, TllN, R7E, Tn KRAINIK, Etal Atty. in Fact) 394631 1974 Pamela W. (by KRAINIK, etal Ralph B. W. R. Ingersoll, etux W.Deed 389 Apr. 11 11:15 AM E'z of pt. NE' Swa, Sec. 26-12-6. Pamela W. (by Atty. in Fact)Est., a Trust 394632 1974 381 KRAINIK, etal Ralph B. W.Deed Apr. 11 11:15 AM Arnold J. Utzinger Family 390 Wa of pt. NE SW4, Sec. 26-12-6. Linda 1974 394796 381 William C. Fact)Pamela W. Francis P.Bettinger, etal Baraboo Federal Savings Q.C.Deed 394820 18 KULOW 2:32 PM 281 281 Apr. 1974 Pt: NE Sec. 19, TION, R4E. (by Atty in KRAINIK, Etal Ralph B. and Loan Association Mortgage 19 3:35 PM 138 Pt: Lot 12 Blk 33 City Baraboo form Adams. Apr. Pamela W. (by tty in Fact) 394941 L.Contrac 381 Town Greenfield, etc. 1974 Ruben Granlund, etux KRAINIK, Etal Ralph B. Apr. 26 1:30 Pt: NWLNWL Sec. 9 & NELNEL Sec. 8, Tlln, R7E, 621 394990 1974 Wisconsin Finance Corporat Laura KUBALL August J. Jr. 29 2:15 PM 280 Pt: Lot 2 Block 13 Orig. Plat, City Baraboo Apr. Mortgage y Atty in Fact) Pamela W. ( 395133 382 James R. Morrison, etu 50 Pt:  $NE_{\mu}^{1}NE_{\mu}^{1}$  Sec. 8, TllN, R7E, Tn. Greenfield, etc. W. Deed 6 Ralph B. May 9:53 KRAINIK, Etol

D	LOCATE	NAME	ву	REFERENCE	то	KEYTABLE	IN	FRONT	OF THIS	SECTION

FAULTLESS RECORD INDEX					T				7	
G F SURNAME	GIVEN NAMES A TO K	GIVEN NAMES L TO Z	GRANTEE	1. NO. OF INSTRUMENT 2. KIND OF INSTRUMENT	DATE	OF R	HOUR		1. BOOK 2. PAGE	DESCRIPTION OF LANDS
KRAINIK, Etal		Pamela W. Ralph B.	Baraboo Federal Savings and Loan Association	395364 mortgage	1974 May	15	3:55	PM	l	Pt: $NE_{+}^{1}SW_{+}^{1}$ Sec. 36, T12N, R6E
KRAINIK	Jeanne A. James H.	•	Baraboo Federal Savings and Loan Association .	395394 Mortgage	1974 May	16	1	PN		Pt: Lot 8 Blk 6 Moore & Drown's Add. City Baraboo
KRAINIK	Jeanne A. James H.		John Ellington, etal	395395 Mortgage	197 May		3:30	PM		Pt: Lot 8 Blk 6 Moore & Drown's Add. City Baraboo
KRAINIK, Etal		Ralph B	William H. Koeckeritz,				2:59			Lot 3, Blk 1 English Sub. City Baraboo
KUBAJAK, Estate	Julia		Stanley Kubajak	395567 Odr.Sum.Set	1974 May	28	10:25	AM	382 407	N-SW4, Sec.4; pt.SW45W4, Sec.4; E-SW4, S-SE4, Sec.5; N-NE-NE-A, Sec.8, all 10-3. NW-NE-4, SW4NE-4, SFENW-4, 4-10
KUBAJAK		Stanley	William J. Sobr, etux	Setn.	1974 June	1 1	8:30	ΙI	282 50	Volume 238 of Mortgages on page 25.
KROGMAN	Clara EJoseph_C	anantahanna saasaana ma noo e noos sahahiini ne i shoolada	Madge F. Hardyns	396004 W. Deed	1974 June	18_	8:30	AM	383 76 383	Lots 11 & 12 Blk 7 Orig. Plat Vil. Spring Green.
_KREMSREITER	Karen A. James K.		John L. Jensen, etux	396280 W. Deed	1974 July	1_1	3:45	PM	255	Lots 1,2,3, Blk 2 C.H.Holt's Add. Vil.N. Freedom
KRAINIK, etal	ty. in Fact).	Ralph B.	Edward Rejowski, etux	396417 W.Deed	1974 July	_9	11:1	5 AM		Parcel #54 of Certified Survey Vol. 1, Page 148.
KRAINIK, Etal	ower of Atty.	Ralph B.	Ray E. Perry, etux	396435 W. Deed	197 July	10	11:56	AM	383 382	Pt: NE <sup>1</sup> <sub>4</sub> SW <sup>1</sup> <sub>4</sub> Sec. 36, Tl2N, R6E, City Baraboo
KRAINIK, Etal	By Power Atty	.) Pamela W. Ralph B.	Robert J. Sellenheim, e			10	3:30	PM	384 1	Pt: Lot 1 Blk 2 Remington, Jacobs, Thomas & Prentice e-Sub. of Remington's Add., etc.
KRULITZ	Barbara Ann George	chadro final constraint form that final control and co	Sauk_County	396476 Hwy Conv.	1974 July	12	8:30	AM		Pt: $SE_{\mu}^{1}SE_{\mu}^{1}$ Sec. 16, TllN, R3E, Tn. Washington
KUHNAU	Charlotte Derlan	N	Gordon C. Gildner, etux	396509 W. Deed	1974 July	15	2:50	PM	383 426	Pt: Lots 13 & 14 Blk 3 W.H.Jacob's Sub.City Baraboo
KRAINIK, etal (by	Atty in Fact	Pamela W. Ralph B. Pamela W.	Robert J. Sellenheim, etus				2:52			Pt. Lot 1, Blk. 2, Remington, Jacobs, Thomas & Prentice Re-Sub. of Remington's Add. City Baraboo
KRAINIK, Etal		Ralph B.	Baraboo Federal Savings and Loan Association	396658 Mortgage	1974 July		3:07		283 m	Lot6 and Pt: Lot 5 Block 3 Wallace's Addition
KRAINIK, ETAL		Pamela W. Ralph B.	Baraboo National Bank	396683 Assign.L.C.	1974		2:50	PM	383 541	Volume 380 of Deedson page 43
KUHNAU, , , , , , , , , , , , , , , , , , ,	Charlotte Dùrlan		The First National Bank Trust Company of Baraboo	396694 Mortgage	1974	4	9:50	AM	283 57	Lot 14 Hyer's Add. City Baraboo
KRAINIK, Etal	Lat	Ralph_B.	Baraboo Federal Savings and Loan Association	396699 Mortgag	1974	H	3:45	1 1	283	* ** * * * * * * * * * * * * * * * * *
KRAINIK, Etal	Annual Agency and reference descriptions and annual section of the	Ralph B. Pamela W.	Baraboo Federal Savings and Loan Association	396710 Mortgage	197 July	4 25	1:07	1 1	68	Pt: NW 1 Sec. 36, T12N, R6E, City Baraboo Lot 4 Blk 1 Hill's Add. City Baraboo being Pt: SW 1 NW 1 Sec. 1-11-6
- 1	Mrs. Ann M.	**************************************	State of Wisconsin Depart ment of Natural Resources	- 396778 Option	1974 July	1		1 1	383 602	Lot 6 Blk 1 Virgin Pine Sub. Tn. Delton Sec.31-13-
KURTZ	June M.	Richard E.	John J. Roelse, etux_	396834 W. Deed	1974 July	31	3:50		383	Pt: NW SW Sec. 3612-6 City Baraboo
KREDL, Estate	Charles	The same analysis and the same	Beatrice Kredl,	396848 Fin. Jdgmt.	1974 Aug.	1	8:30		664	Lots 5 & 6 Blk 2 Vil. Valton T13N, R2E. $S_{\overline{2}}^{1}E_{\overline{2}}^{1}NE_{\overline{4}}^{1}NE$ & $W_{\overline{2}}^{1}N_{\overline{2}}^{1}E_{\overline{2}}^{1}NE_{\overline{4}}^{1}NE_{\overline{4}}^{1}$ Sec. 32all T13N, R2E, etc.
KRAINIK, Etal		Ralph B.	Boardwalk_Construction,Ltd	397139 W. Deed	1974 Aug.	16_	2:12	PM	384	Pt: NW NW Sec. 36, Tl2N, R6E, City Baraboo
KRAINIK, Etal	y Atty in Fac	tPamela W. Ralph B.	John L. Hoffmiller, etux	397339 W. Deed	1974 Aug.	29	11:1	O AM	384 267	Parcel 55 Certified Survey No. 148 Vol. 1 Page 1
KRAINIK, Etal	Atty in Fact)	Pamela W. Ralph B.	Borje R. Skogsberg, etux		-	• 3	2:07	-	384 318	Lots 36, 37, 38 Beaver Creek Sub.
KRAINIK, Etal	· ·	Ralph B.	Boardwalk Construction, Ltd		1974 Sept.	4 AME AN AM II	2:00	PM	384 333	Pt: NW NW Sec. 36, Tl2N, R6E, City Baraboo
KRAINIK, Etal		Pamela W. Ralph B.	Baraboo Federal Savings and Loan Associat	397597 on Mortgag		. 12	2_3:15	PM	53	Pt: Lot 12 Blk 33 City Baraboo form Adams
(by KRAINIK, Etal	Atty in Fact		Gary L. Richardson, etal	397616 Amendment	197 Sept	. 13	3 1:25	PM	Marie	Amendment to Beaver Creek Restrictive Covenants Vol. 374 of Deeds on page 61-See Record.
	Dianne R. Jerry O.	WIN (NEXT.) - 2 (10) ( ) ( MINISTERIOR ) - 1 ( M A LAM AND AND MINISTER)	Farmers & Citizens Bank	397637 Mortgage	1974 Sep.	16	1:30		284	Lot 2, Blk. 4, Steidtmann's Add. Vill. Sauk City.
KREBSBACH	Hazel M.	William J.	David J. Schoepp, etux	397785 Q.C.Deed			8:30	AM	384 618	Lot 8 Original Plat of Gruber's Grove being Pt: SELSEL Sec. 24, TION, R6E
KRAINIK. Etal		Fact) Pamela W Ralph B.	Thomas B. Phelan, etux				1:32	PM	384 648	Lot 4 Blk 1 Hill's Add. City Baraboo
KRAINIK, Etal	by Atty inFac	t)Pamela W. Ralph B.	Kenneth Sim, etux	397992 Land Contr.	1971 Oct	7	2:15		385 41	Lot 4 Cedar Knoll Sub.
(by KRAINIK, Etal	Atty in Fact	Ralph B.	Frank P. Iwatiw, etux	397994 Land Contr.	1971 Oct.	7	2:15		385 44	Lots 16 & 17 Cedar Knoll Sub., Tn. Greenfield
(by KRAINIK, Etal	Atty in Fact	) Pamela W. Ralph B.	John N. Dix, etux	397996 W. Deed	1971 Oct.	1	2:15		385 46	arcel 53 Cert. Surv. Map Vol. 1, Page 148, Tn. Dello
•	E. C.	- ,	Merle A. Spencer, etux	398012 W.Deed	1974 Oct.		8:55	1	385 53	Pt. lot 9, Blk. 39, City of Baraboo, form. Adams.
KUNSTMANN, Estate		Walter B.	Jean Ann Russell .	398097 Cert.Term.	197 Oct.	4			385	Pt: Lots 1,2,3, Block 34 Vil. Lake Delton form.
KUBALL	Joan E.		James F. Gavin, etal	398164 W. Deed	1974 Oct.	18			385 184	Pt:NELSWL Sec.36,Tl2N,R6E, City of Baraboo.
KUBALL	Joan E.		Baraboo Federal Savings and Loan Association	398169 Mortgage	197 <sup>1</sup> Oct.	4	3:30		284 443	Pt: Lots 8 & 9 Blk 8 City Baraboo form. Adams.
KUEHLING .		Mary Alice	William R. Grassman, etu	398435 x W. Deed	1974 Nov.	5	8:30	1 1	385 393	$W_{2}^{1}$ Frac. 3, etc.; & $E_{2}^{1}$ Frac. 4, etc. Sec. 21, T9N, R6E
**************************************	Atty in Fact			398475 W. Deed	1974 Nov.	6	2:25	]	385 415	Lot 13 Cedar Knoll
	Atty in Fact)	Pamela W. Ralph B.	Jay M. Hanson, etux	398476 Land Contr	197 <sup>1</sup> No.	ų. 6	2:25		385 416	Lot 14 Cedar Knoll
KRAINIK	Jeanne A. James H.		David A. Tourdot, etux	398500 W. Deed	1974		9:08		385	Pt: Lot 8 Blk 6 Moore & Drowns Add. City Baraboo
	Bertha Edwin W.		Corinne B. Beard	398531 Land Cont.	1974		8:00		385 466	Nłzszswiąseł; nłzszsełąseł, sec. 33-13-6.
KUGLER (Shulka)	Antoinette C	**************************************	Emil Shulka	398544 Q.C.Deed	1974 Nov.	12	8:30		385 479	NWANEA, Sec. 29-12-4 & NWANEA, Sec. 29-11-4.
KUNOW, Estate	Irwin		Alice Kunow	398757 Cert.Term	1974 Nov.	26	8:30	1	385 647	Lot 4, Blk. 2, Mrs.V.Wheeler's add. City Baraboo.
KUBALL	August J.	Laura 0.	The Baraboo National Bank	398794 Con.R.EASE 398892		4 2'	7.1:30		285	Pt: Lot 2, Blk 13, Orig. Plat City Baraboo
(by	Atty in Fact	g	Henry S. Loncki, Jr.,	398892 etux LContr	1974 Dec	. 5	12:1	1	386	Lot 2 Cedar Knoll
KRAINIK, Etal		פת זותידהוו		1001101	IF 200	1 /		1		



26-F LOCATE NAME BY REFERENCE TO KEYTABLE IN FRONT OF THIS SECTION GRANTOR DATE OF RECEPTION **GRANTEE** DESCRIPTION OF LANDS GIVEN NAMES A TO K KIND OF INSTRUMEN HOUR . PAGE MONTH DAY SURNAME The First National Bank 398971 KRUNNFUSZ Gordon R. Lois E. & Trust Company of Barabo Mortgage Dec. 11 2:15 306 Lot 9 & Pt: Lot 8 Blk 29 City Baraboo form. Adams. 386 Barbara 399359 1975 391 Pt:  $SE_{\mu}^{1}SE_{\mu}^{1}$  Sec. 16, TllN, R3E Edna Schulz W. Deed Jan. | 14 | 8:30 KRULITZ George 386 399416 1975 8:30 AM Village of Prairie du Sac 17 Willard Esmt. KYLE, Etal Jan. Pt: S1 Lot 7 Blk 2 Saukville Add. Vil. Prairie du Sac (By Atty.) Pamela W. 1975 400005 179 286 366 KRAINIK, etal Ralph B. Richard V. Gilbertson, etux W.Deed 400108 \_11:35 AM Pt. NEANEA, Sec. 8-11-7, Town Greenfield, etc. Mar. Pamela W. The First National Bank 1975 Pt: Lot 8 all Lots 10, 9, Pt: Lot 11 Block 12 KRAINIK Ralph B. Trust Company of Baraboo 13 Mortgage Mar. City Baraboo form. Adams 400394 Elsie 387 1975 W. Deed Apr. 4 Robert D. Holum 8:59 AM 439 286 KUEHN, Etal Arthur C.  $SW_{L}^{1}$  Sec. 36, TllN, R7E Knutson Mortgage and 400537 1975 Richard Dona d Financial Corporation Apr. 11 10:50 AM 678 Pt:  $SW_{\overline{u}}^{1}SE_{\overline{u}}^{1} NW_{\overline{u}}^{1}SE_{\overline{u}}^{1}\&SW_{\overline{u}}^{1}NE_{\overline{u}}^{1}$  Sec. 23, TlON, R3E KRIPPS Antonia Rae Mortgage Baraboo Collection Point, Inc.L.Cont. 387 629 17 PM 4:25 KUNDERT H. Duane Apr. Pt: Lots 3 & 4 Blk 24 Orig. Plat Vil. Sauk City Lots 1,3,5thrul2, etc. Cedar Knoll Sub., Lots 1 thru 35 Beaver Creek Sub., etc. Assigns Vol. 368 Deeds Page 727. Vol. 381 Deeds P. 336. 400652 1975 by Pr. Atty.) Pamela W. 637 387 639 Q.C.Deed 400653 Apr. 18 4:00 PM KRAINIK, Etal Ralph B. Boardwalk Realty, Inc. 1975 Pamela W. (by Pr. Atty) 18 Vol.386 Deeds P. 16. Vol. 385 Deeds P. 44, etc. 4:00 PM Ralph B. Assign, L.C Apr. KRAINIK, Etal Boardwalk Realty, Inc. 1975 400726 Wilbur L. Johnsen, etux Land Contr 23 1:17 PM 691 Lot 12 Blk 11 Moore & Drown's Add. City Baraboo Barbara Apr KREUL 388 400821 1975 Pamela W.(Hy Pr. Atty) Ralph B. W. Deed 29 11:35 AM 29 Pt: Lot 5; Lot 6 Blk 3 Wallace's Add. City Baraboo James E. Allen, etux Apr. KRAINIK, Etal 388 401026 1975 Q.C.Deed 13 8:30 AM 164 NINWINEI Sec. 22, Tl3N, R6E KUCHARSKI Beverly Theressa(Gillen) Samuel V. Gillen, etux May 388 401422 1975 6 437 Q.C.Deed 10:00 AM Land in Sec. 1, TllN, R6E - See Record Grace Cesar City of Baraboo June KUBERRA 287 The First National Bank & 401528 1975 12 2:42 Trust Company of Baraboo June 654 Pt:  $NW_{+}^{1}SE_{+}^{1}$  Sec. 4, TllN, R7E KURTZ June M. Richard E. Mortgage 401544 ons.R.E. Sec. Agmt. Lots 1 thru 35 incl. Beaver Creek Sub. Tn. Dellona Pamela W. 287 1975 Ralph B. The Baraboo National Bank 670 Lot 56 Cert.Surv. 148 Vol. 1 Cert.Surv. Page 148, etc. KRAINIK, Etal June 13 2:05 PM Jessica 388. 1975 401815 693 389 KROPP George\_J. Ray P. Rabuck, etux Lots 20, 21, Blk. 1, Schaffer's Add. Vill. LaValle, Amend. Decl. Vol. 383 Page 695. Lots 30,29,28,27 8:30 AM W.Deed July 1 1975 .A. Verthein 401983 KURZ, Etal Leonard Construction Co., Inc. etal Amend.Decl July 10 3:00 26, 25 First Add. Hyer's Add. City Baraboo 402029 W. Deed 1975 July 389 140  $SE_{\mu}^{1}SW_{\mu}^{1}$  Sec. 3;  $NW_{\mu}^{1}SW_{\mu}^{1}$  Sec. 3 w/except; Pt:  $SW_{\mu}^{1}SW_{\mu}^{1}$ 8:30 Walter W. Fritz 15 AM Sadie KRANTZ Joseph A. Sec. 3;  $NE_{ii}^{1}NW_{ii}^{1}$  Sec. 10, T9N, R4E, etc. 402039 1975 389 State of Wisconsin(Depart 147 ment of Natural Resources W. Deed July | 15 | 9:40 AM Lot 6 Blk 1 Virgin Pine Sub. Sec. 31, T13N, R6E. KURSCHNER Ann M. Volume 242 of Mortgages on pge. 370

Lot 1 & E2 Lot 2 Blk 42 City Beraboo form. Adams.

Pt: SW1NE4 Sec. 12, TllN, R6E. 402167 288 1975 July 3:45 PM 399 KUNZELMAN E. C. Robert J. Gurske, etux Satn. 402189 1975 23 3:18 PM 409 Pt:  $SW_{\underline{u}}^{\underline{1}}NE_{\underline{u}}^{\underline{1}}$  Sec. 12, T11N, R6E Gerald L. The Baraboo National Bank Mortgage July KUNKEL Lot 14 & Pt: Lot 13, Block 1, Post & Hoxie's 402226 1975 Clara Krogman KROGMAN, Estate Joseph 379 288 Fin.Jdgt. July 25 \_\_11:15\_AM Add. to Vil. of Spring Green. Baraboo Federal Savings 402571 1975 Elizabeth J 669 5 Lot 3 Blk 2 Peck's Sub. City Baraboo w/except Aug. 14 3:40 KURTENBACH Kenneth J. and Loan Association Mortgage Dfdts 402588 1975 Volume 387 of Deeds on page 691. Lot 12 Blk. 11 KREUL, Ptff. Aug. 15 263 Wilbur L. Johnsen, etal Lis Pens. 1:25 Moore & Drown's Add. City Baraboo Barbara 402669 1975 289 KREISMAN Katrinka Marvin S. The Baraboo National Bank Aug. 20 1:50 PM Mortgage \_10 Lot 1, Blk. 5, Orig. Plat. City of Baraboo. 390 49 402756 1975 Surrender of Lessee to Lessor urr. of LeaseAug. 26 402757 1975 PM2:10 KUCHARSKI \_Marjorie\_M. Bluffview Acres, Inc. Volume 345 of deeds on page 656 402757 | 1975 | contr. of Sale Aug. 26 2:10 390 KUCHARSKI Marjorie Bluffview Acres, Inc. PM Apt. 4 Bldg. H Bluffview Courts Tn. Sumpter 51 402814 1975 289 Lot 46 Plat of John Hoppe Sub. City of Baraboo KUNKLER Thomas J. Aug. 28 1:45 PM in Pt:  $SE_{4}^{1}SW_{4}^{1}$  Sec. 26-12-6 Barbara A. The Baraboo National Bank Mortgage 133 402986 1975 390 Lot 6, Block 1, Virgin Pine Sub., KURSCHNER Ann M. Ann M. Kurschner Affidavit 8 Sec.31, T13N, R6E. Lot 14 & Pt: Lot 13, Block 1, Post and Hoxie's Sept 403044 1975 \_390\_\_ KROGMAN ||Sept. | 11 8:30 AM Clara Leon Krogman Q.C. Deed Add. to Vil. of Spring Green. 261\_ Baraboo Federal Savings 289 324 403098 1975 KRAINIK,\_etal and Loan Association Mortgage 403382 Lot 20, Hyer's Add. City of Baraboo. Ralph B. Sep. 1:40 PM 15 289 Pt: E=NE | Sec. 7-12-7 State Bank of Cazenovia Sept. 30 3:45 PM KROPP Catherine J Mortgage 522 Lester L. Selfreliance Federal Credit 403740 Pt: Lot 5, Lots 6 thru 17, Pt: Lot 18 and Pt: vacated 1975 290 KUZYK Oct. 20 9:15 AM Anna Lubomyr Union Mortgage 120 alley in Blk. 40 Orig. Plat Vil. Lake Delton. (By Atty in Fact Pamela W. 403747 975 390 KRAINIK \_ Etal Lot 14 Cedar Knoll Sub.. Ralph B. Jay M. Hanson, etux. W. Deed 20 741 Oct. 2:27 404009 1975 290 Carla A. KROHN\_ Charles M. Nov. 3 10:00 AM 342 Pt:  $SW_{1}^{1}SW_{1}^{1}$  Sec. 36, T13N, R4E Farmers & Merchants Bank Mortgage Karen A. The First National Bank & 77127 1975 1973 Ford Pinto Wagon, all per. prop. incl. furn. Filed KREMSRE ITER James -Fin. St. 7. Trust Company of Baraboo 8:30 AM appl., etc. loc. Lakeway Resort, Rt. 4, Baraboo. Nov. 404152 1975 391 252 Pt. lots 9 and 10, Blk. 2, W. J. Jacob's Sub. Marion\_L. KURZ, Estate Leonard H. Kurz .7 4:05 PM Fin.Jdgmt Nov. City of Baraboo. Charlene M. 404593 1975 James E. KRATZKE 5 Eugene K. Mowitz, etux W. Deed 8:30 AM 554 Lot 17 First Add. to Luck's Sub. Vil. Prairie du \$ac Dec. 404905 291 1975 Dale M. 415 #t: NELSEL Sec. 12, Tlln, R7E Mortgage 22 1:55 PM The Baraboo National Bank Dec. KUSHNER Burton J. Donelda L. State of Wisconsin Depart-405119 1976 Lot 22 Assessor's Plat Blackhawk, Tn. Troy w/except KUHNAU Gilbert Earl ment\_of\_Veterans\_Affairs\_ Pt: Assessor's Lot 21 Blackhawk, etc Mortgage Jan. . 5 \_11:3b AM Donelda L. 291 Lot 22 Assessor's Plat Blackhawk, Tn. Troy, w/except 592 Pt: ASSESSOR's Lot 21 Blackhawk of a 1976 Jan. 5 405120 Mortgage KUHNAU Gilbert Earl Farmers & Citizens Bank |11:30| AM | Pt:ASSESSOR's Lot 21 Blackhawk, etc. +05374 1976 100 Pt: Lot 1 and Pt: Lot 2 Block 18 City of Baraboo 124 Cert.Term. 3:50 PM Robert Margaret A. Kreul Jan. 20 KREUL, Estate. Pamela W. 405540 100 367 City Baraboo form. Vil. Adams 1976 The Baraboo National Bank KRAINIK. Ralph B. Mortgage Jan. 29 2:55 PM Pt: Lot 8; All Lots 9 & 10 Pt: Lot 11 Blk 12/ 1976 405622 George 100 Mortgage .KUZYK Feb. 3\_ 3:35 487 Pt:  $NE_{\downarrow}^{I}SW_{\downarrow\downarrow}^{I}$  Sec, 16, T13N, R6E, Vil. Lake Delton. Irene. <u>lfreliance Federal Credit</u> 1976 Feb. 10 100 596 405701 8:15 AM The Baraboo National Bank Mortgage KUNKLER Lot 46 Plat of John Hoppe Sub. City Baraboo Barbara A. Thomas J. 405851~ 1976 100 Selfreliance Federal

4:00

Mortgæge

822

KUZYK

Romana

Credit Union

- > 197

Pt:  $NE_{\mu}^{1}SW_{\mu}^{1}$  Sec. 16, T13N, R6E, Vil. Lake Delton.

DOCATE NAME	BY REFERENCE	TO KEYTABLE IN	FRONT OF THIS	SECTION.

FAULTLESS RECORD INDEX										
<del></del>	RANTOR GIVEN NAMES A TO K	GIVEN NAMES L TO Z	GRANTEE	1. NO. OF INSTRUMENT 2. KIND OF INSTRUMENT			CEPTION		1. BOOK 2. PAGE	DESCRIPTION OF LANDS
	А ТО К	L TO Z		405884	1976			OF DAT	100	
KRAHN	Ferne M.		Wisconsin Finance Corpora Atty in Fact)	ion Mtg. 405879	Feb. 1976	23 4		PM	873 100	
KRAINIK, Etal		Ralph B.	Roger N. Cole, etux	W. Deed 406095	Feb.	23 1	.: 52	PM	862 101	Pt: NW\(\frac{1}{4}\)SW\(\frac{1}{4}\) Sec. 23, Tl3N, R5E, Tn. Dellona  Amend. Cov. & Restr. Canterbury Courts Cond. lots
KURZ, Etal	Eugenia I.	Leonard H.	Paul F. Krueger, etal Baraboo Federal Savings	Amend.Cov.	1976 Mar. 1978		3:05	PN	218 101	29,28,27,26,25, First Add. Hyer's Add. City Barabo
_KRUSKO	Brian F.	Theresa A.	and Loan Association	Mortgage		15	10:30	MA C		NE 1 Sec. 11, T12N, R6E
KREISMAN	Katrinka Evelyn	Marvin S.	The Baraboo National Bank			18	4:12	PN		Lot 1 Blk. 5 Orig. Plat City Baraboo
KREY, Etal	Harold		Harold Krey, etal	Well Agmt. 406361	Mar. 197		25	AM	600 101	Lot 54 Orig. Plat Lake Redstone
KREY	Evelyn M. Elizabeth		Patrick J. Bruno	W. Deed 406503	Mar. 1976 Apr	29	9:25		602 101 816	Lot 54(Orig.)Lake Redstone Sub. Pt: $E_{\tau}^{1}SE_{\tau}^{1}SW_{\tau}^{1}$ ; Pt: $NE_{\tau}^{1}SW_{\tau}^{1}$ and $SE_{\tau}^{1}NW_{\tau}^{1}$ ; Pt: $NE_{\tau}^{1}SW_{\tau}^{1}$ Sec. 4, TllN, R7E
KRIEGEL	Joseph	Thomas	Melissa A. Keyes, etal	W. Deed. 406654	1976	• 5	2:55	PM	816 102	Sub. Dutch Hollow Lake)
KUCHARSKI	James	Rita	Vernon Electric Cooperative Baraboo Collection	Esmt. 406699	Apr.		2:30	PM	93 102	Pt: $NE_{\pm}^{1}SW_{\pm}^{1}$ Sec. 13, T13N, R2E(Lot 296 Matterhorn/
KUNDERT	H. Duane	Pamela W.	Point, Inc.	W. Deed 406798	Apr. 1976		11:40	MAC		Pt: Lots 3 &4 Blk 24 Orig. Plat Vil. Sauk City Pt: Lot 8 all Lots 9 & 10 Pt: Lot 11 all Blk. 12
KRAINIK		Ralph B. Marian	The Baraboo National Ban	C.R.E.Sec. 407018	Agt.Apr 1976		- 1	- 1	283 102	City of Baraboo form. Vil. Adams
KRATOCHWILL	And a manufacture state of the	Rudolph Theo A.	Frederick K. Kamps, etux	Land Contra 407072	t Ápr. 1976	. 29	4:12	PM	587 102	Pt: Lots 3 & 4 Blk 25 Orig. Plat Vil. Sauk City, etc.
KRETSCHMER		Richard J.	Ronald O. Rogne, etux	W.Deed	May 1976	_3   :	1:05	PM	662	Lot 28, Kingfisher Add. Lake Redstone Sub., etc.
_KREDL, Etal	Beatrice Bertha		Muriel L. Good	W. Deed 407703	June 1976	1	10:5	lb lb	679 L03	Lots 5 & 6 Blk 2 Vil. Valton
KRENZ	Edwin W.		John Ernest Nelson, etux	W. Deed 407777	June 1976	1 9	9:45	AM	667 103	Lots 19 & 20 Blk 11 Dells Manor Vil. Lake Delton
KUHNAU	Charlotte Durlan	, at the street of control the control that the control t	Harlan C. Zimmerly, etux	W. Deed 407942	June 1976		10:5	5 AM	781 104	Lot 14 Hyer's Add. City Baraboo
KRINTZ	- AND THE PROPERTY OF THE PROPERTY OF THE PA	Willard	Vivian Krintz Baraboo Federal Savings a	₩.C.Deed	June	=_11	8:30	AM	58 104	Land in Prairie du Sac- See Record
KRINTZ	Carol A.	Vivian L.	Loan Association Western Federal Savings	Mortgage 407983	1976 June 1976	-11 -	_8:30	MA C	59 104	Pt: Assessor's Lot 34 Vil. Prairie du Sac
KUHNAU .	Dwane H.		and Loan Association	Mortgage 408155	June 1976	14	10:00	MA	122 104	Pt: SW\(\frac{1}{4}\)SW\(\frac{1}{4}\) Sec. 3, T9N, R6E
KREUZIGER, Etal	Carol A.	Sylvester I	• Farmers & Merchants Bank		II * 1	21 9	:45	AM	355 104	Should be Clark County
KRAYER	Donna F.	Wilbur E. Pamela W.(by 1		.R.E.Sec.Ag		29	8:30	AM	592	$E_2^1SW_{44}^1$ & Pt: $NW_{44}^1SW_{44}^1$ Sec. 11-11-5, etc. Lots 1,3,5,thru 12,15,18 thru 22 Cedar Knoll Sub.
KRAINIK, Etal	an ar i a deman i der andem a a a s' somme en em memor		Boardwalk Realty, Inc.	Q.C.Deed 408425	July 1976	1	3:50	PM	711	Lots 1 thru 35 Beaver Creek Sub., etc.
KRAINIK, Etal			Boardwalk Construction, Ltd.		July 1976		3:50	PM	716_	Pt: $NE_{4}^{1}SW_{4}^{1}$ Sec. 26-12-6, Tn. Baraboo Lotsl,3,5,thru 12,15,18 thru 22 Cedar Knoll Sub.
KRAINIK, Etal	,	Ralph B. Merle	Boardwalk Realty, Inc. Baraboo Federal Savings	Q.C.Deed 408849	July 1976		3:05	PM	145 105	Lots 1-35 Beaver Creek Sub., etc. Lot 1 Cert. Surv. 329 Vol. 2 Cert. Surv. Page 329
KWONG		Nisbert	and Loan Association	Mortgage	July	_22_	9:00	MA	358	in $SE_{ij}^{1}SE_{ij}^{1}$ & $NE_{ij}^{1}SE_{ij}^{1}$ Sec. 4, Tlon, R7E
KREDL	Beatrice Dorothy A.	· committee an environmental of the second control of the second c	Maynard Woolever, etux	408970 Satn. 409095	1976 July 1976	28,	9:47	MA	105 - 569 105	Volume 246 of Mortgages on page 555
KUNDERT	Henry Duane	. wi will a principle of the control	Farmers & Citizens Bank Branigar Lake Properties	Mortgage 409814	Aug. 1976		10:00		742 106	Pt: Lot 2 Blk 24 Orig. Plat Vil. Sauk City, etc. Lot 868 Remington Add. Branigar's Dutch Hollow
KUEHN	James A. Karen T.	Mary Ann L.	of Wisconsin, Inc.	Q.C.Deed 410158	Sep.	3 1	0:30	AM	827	Lake Sub.,
KREY	James H.	. I a see the second se	Farmers & Merchants Bank	Mortgage 410273			8:30	MA	346 107	in $NE_{i\downarrow}^{1}NE_{i\downarrow}^{1}$ Sec. 13, T8N, R3E, &NWNW&SWNW <sub>i</sub> Sec.18-8-4
KROON	Donelda L.	Walter H.	Marlene A. Kroon	Q.C.Deed 410280	Sep. 1976		4:12	PM	500 107t	Lot 2 Regenberg Sub. Vil. Prairiedu Sac t:Lot 22 Assessor's Plat Blackhawk Tn. Troy and
KUHNAU	Gilbert Earl		Farmers & Citizens Bank The First National Bank	C.R.E.Sec.A 410629		29	8:30	AM	509 108	Pt: Lot 21 Assessor's Blackhawk(in NE <sub>4</sub> SE <sub>4</sub> Sec.8-9-5 Volume 335 of Deeds on page 723.Vol. 374 Page 306
KRAFT	Helga I.	O W MINE OF ALL ARRESS MY PROCESS ASSESSMENT AND A PROCESSOR ASSESSMENT AND A SECOND ASSESSMENT AND A SECOND ASSESSMENT AND A SECOND ASSESSMENT	& Trust Company of Baraboo First Financial Savings a	Sub. Agmt		15	3:35	PM	67 108	Lots 26,27,28, First Add. Hiawatha Sub., Tn. Delton Lake Sub.
_KUEHN	James A.	Mary_Ann		Mortgage 410685	0ct. 1976		_9:3	AM, C	95 108	Lot 838 Remington Add. Branigar's Dutch Hollow/
KRINTZ, Est.	Carl		Anna Krintz	Cert. Term. 410779			20	AM		Pt: $NW_{\overline{4}}^{1}NE_{\overline{4}}^{1}$ Sec. 10, T10N, R5E; Pt: $NW_{\overline{4}}^{1}NE_{\overline{4}}^{1}$ Sec./
KUZELKA	Howard F.	,	Howard F. Kuzelka	Affidavit 411703	0ct.		3:30	PM	264 109	Pt. Gov't. lot 2, Sec. 36-11-7. Vol. 271, Page 431.
KURTZ	June M.	Richard E.	The Baraboo National Bank	Mortgage 411880	Dec. 1976		·	PM	703 110	Pt: NW <sup>1</sup> <sub>4</sub> SE <sup>1</sup> <sub>4</sub> Sec. 4, TllN, R7E Lot 3 Blk 7 Titus Add. City Reedsburg. Pt: Lot 9
KREY, Est.	n in the state of	Lila	WilliamH. Krey Baraboo Federal Savings	Cert. Ter 412106	n.Dec.	1	3:25		110	Lot 3 Blk 7 Titus Add. City Reedsburg. Pt: Lot 9 & 10 Blk 20 Orig. Plat City Reedsburg, etc. Pt: Lots 29 and 28 Block 3 W. H. Jacob's Sub.
KRUNNFUSZ	Gordon R.	Lois E. Pamela W.	and Loan Association	Mortgage 412132	Dec. 7		12:45		324 110	City of Baraboo
KRAINIK, Etal	CONCUMBATION CHARGE WHITEHEIGHNANG CHARGE CHARGE HAS MORNE MINE	Ralph B. Pamela W.	The Baraboo National Bark	and a company company of the company		T . 10	10:5	MA O	360 110	
KRAINIK,, Etal		Ralph B.  Pamela W.	The Baraboo National Bank	Assign. L.C 412134	_Dec.	30_	10:5		36. 110	
KRAINIK, Etal		Ralph B. Pamela W.	The Baraboo National Bank	Assign. L. 412135	C. Dec.				110	Volume 385 of Deeds on page 41
KRAINIK, Etal	· · · · · · · · · · · · · · · · · · ·	Ralph_B. Pamela W.	The Baraboo National Bank	Assign. L.C 412136	Dec. 1976		LO: 50		363 110	Volume 381 of Deeds on page 621
KRAINIK, Etal		Ralph B. Pamela W.	The Baraboo National Bank	Assign. L.c. 412137	Dec.	6	LO:50		364 110 365	Volume 385 of Deeds on page 44
KRAINIK, Etal		Ralph B. Pamela W.	The Baraboo National Bank	Assign. L.C 412138	Dec.	30	10:5		110	Volume 368 of Deeds on page 727
KRAINIK, Etal	Charlotte	Ralph B.	The Baraboo National Bank The First National Bank	Assign. L.C 412246	Dec.	7	10:		110	Volume 380 of Deedson page 43
KUHNAU	Derlan L.	- in a succession of the second secon	& Trust C <b>ompan</b> y of Baraboo The <b>First</b> National Bank		Jan 1977	•5	9:45	AM	· 517 110	Lot 1 Blk 4 Victory Heights City Baraboo w/except
KRUNNFUSZ	Gordon R.	Lois E.	& Trust Company of Barabo		Jan.	13	8:30	AM	720	Lot 9 & Pt: Lot 8 Blk 29 City Baraboo form.Adams



DO LOCATE NAME BY REFERENCE TO KEYTABLE IN FRONT OF THIS SECTION.

FAULTLESS RECORD INDEX	RANTOR				DATE OF	RECEPTIO	N		
SURNAME	GIVEN NAMES A TO K	GIVEN NAMES L TO Z	GRANTEE	1. NO. OF INSTRUMENT 2. KIND OF INSTRUMENT	II	HOUR		1. BOOK 2. PAGE	DESCRIPTION OF LANDS
KUFNER	Joan Joe		The Baraboo National Bank	412664 C.R.E.S.Agt		2:50	PM	111 193	Pt: SE <sup>1</sup> 4SE <sup>1</sup> 4 Sec. 29, T12N, R5E
KRISCHAN, Etal	Kathleen M.		Mark Ross Miller, etux	412715 W. Deed	1977 Feb. 1	9:50	AM	111 263	Pt: $NW_{\overline{4}}^{1}SW_{\overline{4}}^{1}$ Sec. 36-12-6 Peck's Add. City Baraboo
KUBALL	August J.	Laura O.	Ronald C. Carpenter, et		1977 Feb. 11	4:15	PM	111 508	Pt: Lot 2 Blk 13 Orig. Plat City Baraboo
KUEHN	James P.		Steven F. Rabuck	413047 Q.C.Deed	1977 Feb. 22	2:45	PM	MANY CANA CHARACTER	Lots_25_thru_30_inclBlk_2_Dellwood_SubTnDellona
KUNZELMAN	E.C	***************************************	Richard M. Burgess .	413076 W. Deed	1977 Feb. 24	4:25	PM	111 743	Pt: Lot 3 Blk 42 City Barabooform, Adams
KUBALL	August J.	Laura O.	State of Wisconsin Depart ment of Veterans Affairs	Mortgage	1977 Mar. 1	10:00	AM	111 843	Lot 17 & Pt: Lot 1 Blk 4 Victory Heights City Baraboo
KRAINIK, Etal		Pamela W.(by Ralph B.	Power of Atty) Boardwalk Realty, Inc	413605   W• De	1977 ed Mar. 2	 ∮ 3:3	о Рм	112	Outlot 1 Plat of Cedar Knoll Sub.
KRAHN	Ferne		Wisconsin Finance Corp.	413678 Mortgage	1977 Mar. 30	10:07	AM	112 805	Pt: Wasse Sec. 3, Tiln, R4E
KURGAN .	Kathleen S.		Thomas A. Kurgan	413970 _Q.C.Deed	1977 Apr. 13	10:00	AM,	113 388	Summit Add. Lot 440 Branigar's Dutch Hollow Lake Sub.
KUWITZKY	Edwin, Jr.	LaVonne	Herbert A. Trapp, etux	414072 W.Deed	1977 Apr. 19	1:20	PM	113 _536	Pt: SE <sup>1</sup> NW <sup>1</sup> Sec.5,T12N,R6E.
KRAINIK, etal	A SHARING HELD COMMAND AND THE SHARING HEAD THE	Ralph B.	William H. Koeckeritz, et		1977 May 5	8:45	AM	114 193	Lot 3 Blk. 1 English Sub. City of Baraboo.
KUCZYNSKI	Jeanne_G	Raymond A.	Edward V. Peszek, Sr.,		1977 May 6	10:0	MAC	114 246	Lot 4 Canary Add. Lake Redstone Sub.
KUTZBACH, Est.	Edgar	Anneantainna tomatoma tomatoma tomatoma tomatoma tomatoma tomatoma tomatoma tomatoma tomatoma tomatoma tomatoma	Lydia Kutzbach, etal	414567 Ord.Sum/Ass		11:2	AM.		Pt: Lot 10 Blk 4 Mott's First Add. City Reedsburg
KURTZ	Ella L. Donald R.		Thorp Finance Corporation		1977 May 10	8:30	ΑM		Pt: N <sup>1</sup> <sub>2</sub> S <sup>1</sup> <sub>2</sub> NE <sup>1</sup> <sub>4</sub> SE <sup>1</sup> <sub>4</sub> Sec. 26, Tl2N, R6E, Tn. Baraboo
KUNTZ		Lucille L. Wesley J.	Baraboo Federal Savings and Loan Association	414856 Mortgæge	1977 May 20	11:15	AM	114 744	$W_{\geq}^{1}$ of $NE_{\mu}^{1}SW_{\mu}^{1}$ Sec. 36, T/2N, R6E
KUNTZ		Lucille L. Wesley J.	The Baraboo National Bank	415189 Mortgage	1977 June 2	4:00	PM		Lot 1 Cert. Surv. 556 Vol. 3 Cert. Surv. Page 556 being in SWuNEu Sec. 3-11-6, Tn. Baraboo
KUTZBACH, Etal	Elmer A. Edgar	Lydia	Richard Shultis, etux	415304 W. Deed	1977 June 7	10:35	ΑM	115 469	Pt: Lot 10 Blk 4 Mott's First Add. City Reedsburg
KURTENBACH	Elizabeth J. Kenneth J.		Thomas W. Pollard, etux	415630 W.Deed	1977 June 17			116	Lot 3 Blk. 2 Peck's Sub. City of Baraboo.
KRING	Edyth M.	William H.	Joseph Rex Hoy, etux	415815 W. Deed	1977 June 24	3:50	PM	116	Lot 50 Bluebird Add. Lake Redstone Sub., etc.
KRAINIK	Anna E. Myron		Steven J. Hanger	416023 Land Contrac	1977 t July 1	4:29	PM	116 634	Lot 9 Blk 40 City Baraboo form. Adams
KUHNAU, Est.		Leonhard G.	Emma Kuhnau	416219 Cert. Term.	1977 July 12	1:50	PM	116 926	$SW_{\frac{1}{4}}^{\frac{1}{4}}Sec. 26, Tl2N, R5E; NW_{\frac{1}{4}}^{\frac{1}{4}}Sec. 26, Tl2N, R5E; Pt: SW_{\frac{1}{4}}^{\frac{1}{4}}Sec. 23, Tl2N, R5E$
KRIEGL, Est.	_Elizabeth(Mrs	. Joe)	Joseph Kriegl,	416657 Cert. Term.	1977 July 29	2:04	PM	117	Pt: W2SE4SW4 Sec. 4, Tlln, R7E, etc.
CUBE	Heidi M. Frank C.	,	Farmers & Merchants Bank	416748 Mortgage	1977 Aug. 2	9: 55	MA	117 787	Lot 1 Copper Springs Sub. in SE <sup>1</sup> 4NW <sup>1</sup> 4, Sec. 7, Tl2N, R5E. Pt: SW <sup>1</sup> 4NE <sup>1</sup> 4 Sec. 7, Tl2N, R5E
KROHN	e canissani nu ♥ canissaniconsumo.	Luanne M. Martin E.	A TABLE CONTRACTOR CON	416841 R.E.Sec.Agt.	1977	8:30	AM	117	Lot 9 Blk. 5 Orig. Plat City of Reedsburg.
KROPF, Est.	Clara M.	**************************************	Edward C. Kropf	417556 Abr.Fin.Jdg	1977			119	Lot 4 Blk 15 Vil. Sauk City
RAINIK, Etal	anne ann an an an an an an an an an an an an	Pamela W. Ralph B.	Borje R. Skogsberg, etux	417609 W. Deed	1977	9:55		119	Lots 33,34,35, Beaver Creek Sub. Tn. Dellona
CURDYDYK, Etal	Emil W.	PH 4 - 17 / A - 18 - 18 / 18 / 18 / 18 / 18 / 18 / 18	Timeo Mfg., Inc.	417679 W. Deed	1977 Sep. 8		PM	119	Pt: SW4SW4 Sec. 36, TION, R6E, Vil. Prairie du Sac
CURTZ	June M.	Richard E.	The Baraboo National Bank	418108	1977		- "	119	Pt: NW <sup>1</sup> <sub>4</sub> SE <sup>1</sup> <sub>4</sub> Sec. 4, TllN, R7E
KRIER ·	Gertrude		State Bank of Cross Plain	418353	1977	10:35		120	Pt. $SE_{\overline{\mu}}^{1}NE_{\overline{\mu}}^{1}$ , pt. $NE_{\overline{\mu}}^{1}NE_{\overline{\mu}}^{1}$ , Sec. 32; pt. $SE_{\overline{\mu}}^{1}SE_{\overline{\mu}}^{1}$ , Sec. 29; pt. $NW_{\overline{\mu}}^{1}NW_{\overline{\mu}}^{1}$ , pt. $SW_{\overline{\mu}}^{1}NW_{\overline{\mu}}^{1}$ , Sec. 33, all 9-3.
KRZEMINSKI	Clarence J.	Marian	Stephen Parkinson	418381 Satn.	1977 Oct. 5			120 252	Volume 288 of Mortgages on page 397.
KROPP	Catherine J.		State Bank of Cazenovia	418718 Mortgage	1977 Oct. 20			120 723	Pt: E2NE4 Sec.7-12-7
KRAINIK, etal	*	Ralph B.	The Baraboo National Bank	418897 Mortgage	1977 Oct. 26	2:35	PM	121 32	Lots 11 & 12 Cedar Knoll loc. $SE_{\frac{1}{4}}^{\frac{1}{4}}NW_{\frac{1}{4}}^{\frac{1}{4}}$ Sec. 8-11-7 Town Green
KRAYER	Donna F.	Wilbur E.	The Reedsburg Bank	419233 Mortgage	1977 Nov. 8	10:30		121 514	$E_{2}^{1}SW_{4}^{1}$ & Pt: $NW_{4}^{1}SW_{4}^{1}$ Sec. 11, Tlln, R5E. Pt: $NW_{4}^{1}SW_{4}^{1}$ Sec. 11, Tlln, R5E, etc.
KRONFORST	**************************************	Susan Ann Paul R.	Tomah Savings & Loan Association	419256 Mortgage	1977 Nov. 9	8:30	Alv	121	Lots 25 & 26 Blk 11 Dells Manor Vil. Lake Delton
KRAINIK .	Anna E. Myron		Steven E. Conn, etux	419353 Land Cont.	1977 Nov. 14			121 692	Lot 9 Blk. 40 City of Baraboo form. Adams.
KUMMEROW		Max F.		419376 Assign.L.C.	1977	8:30		121	Volume 390 of Deeds on page 185
KUTER, M.D., etal	David P.	THE REPORT OF THE PARTY OF THE	Eugene L. Weston, etux	419968 R.E.Sec.Agt	1977	1		122 601	Lots 1 thru 11 Blk. 2 Bluffview Add. City Baraboo.
KUEHN	James A.	Mary Ann L.	Vernon Electric Cooperative	420019	1977 Dec. 16			122 683	Pt. NWWNW, Sec. 19-13-3 Town of LaValle, lot 838 Remington Add. Branigar's Dutch Hollow Lake Sub.
KRAINIK, etal		Pamela W. Ralph B.	Town of Greenfield	420056 Q:C:Deed	1977 Dec. 19			122 728	Pt. $NE_{\overline{4}}^{1}NE_{\overline{4}}^{1}$ , Sec. 8, $SE_{\overline{4}}^{1}SE_{\overline{4}}^{1}$ , Sec. 5 & $NW_{\overline{4}}^{1}NW_{\overline{4}}^{1}$ , Sec. 9-11-7 Town of Greenfield.
KUELTZ		Theresa F.	LaVerne Kueltz	420112 Q.C.Deed	1977	4:15		122 815	Pt. SW Frac. NW, Sec. 3-10-7.
KRAINIK, Etal	A Paragraphic Control of the Control	Pamela W. Ralph B.	Boardwalk Realty, Inc.	420266 Assign.L.C.	1977 Dec. 29			123 104	Volume 380 of Deeds on page 43
KUHNAU	Charlotte Derlan J.		The First National Bank and Trust Co. of Baraboo	420590 Mortgage	1978	2:45		123	Lot 12 Pine Acres Sub. Tn. Baraboo Pt:NE LSW Sec. 27-12-6
KREUL, etal	Charles B.	THE CONTRACTOR PROPERTY OF THE CONTRACTOR PROPERTY OF THE CONTRACTOR OF THE CON	John D. Taapken, etux	420654	1978	2:30		123 650	Pt. $SW_{\mu}^{1}SW_{\mu}^{1}$ , Sec. 35-12-6 City of Baraboo.
KURTZ	Ella L. Donald R.		Thorp Finance Corporation	W.Deed 420680 Mortgage	1978 Jan. 23			123 689	Pt: N\frac{1}{2}S\frac{1}{2}NE\frac{1}{4}SE\frac{1}{4}Sec. 26, Tl2N, R6E, Tn. Baraboo
KRECH	Allan Ward		Richland Center Federal Savings and Loan Associat	420729 on Mortgage	1978 Jan 24	8:30	ДМ	123 750	$N_{2}^{1}NE_{4}^{1}$ Sec. 6, T13N, R4E
4	Charlotte			420842	1978		T)3.6	123 923	
KUHNAU :	Derlan L. Bertha	- M. MAS (MIC 1000) MICROSOMO AND AND A CONTROL OF THE CONTROL OF	Glynn A. Hubka, etux	W. Deed 421054	Jan. 30 1978	2:30		124	Pt: Lot 1 Blk 4 Victory Heights City Baraboo

LOCATE NAME BY REFERENCE TO KEYTABLE IN FRONT OF THIS SECTION	I.Jo	LOCATE	NAME	BY	REFERENCE	то	KEYTABLE	IN	FRONT	OF	THIS	SECTION
---	------	--------	------	----	-----------	----	----------	----	-------	----	------	---------

FAULTLESS RECORD INDEX	LOCATE NAME E									
	RANTOR		GRANTEE	1. NO. OF INSTRUMENT	DATE	OF R	ECEPTIO		1. BOOK	DESCRIPTION OF LANDS
SURNAME	GIVEN NAMES A TO K	GIVEN NAMES L TO Z	GRAINIEE	2. KIND OF INSTRUMENT	MONTH	DAY	HOUR	PART OF DAY	2. PAGE	DESCRIPTION OF LANDS
		Pamela W.		421131	1978				124	
KRAINIK, Etal		Ralph_B	Frank W. Pirruccello, etu		Feb.		2:05	_PM	379	Pt: NEuNEL Sec. 8, TllN, R7E, Tn. Greenfield
KRUG, Est.		Margery	Justin Krug .	Appl.Trans	1978 Feb.	14	8:45	AM	124 357	Volume 231_on_page_83 Volume 345_onpage 253
		Linda M		421384	1978				124	
KRAEPLIN		Ralph W.	The Reedsburg Bank	Mortgage 421457	Feb.		9:30	AM	798 124	$W_{2}^{1}NW_{4}^{1}$ Sec. 25; $NE_{4}^{1}NE_{4}^{1}$ Sec. 26, T13N, R2E
UNKEL, Etal	Gerald L.		H.C. Braithwaite, etux	W.C.Deed	Mar.	1	2:55	PM	899	Pt: $SE_{\mu}^{1}SE_{\mu}^{1}$ NW <sub><math>\mu</math></sub> Sec. 3, Tlln, R6E
KROHN, Est.		William	Alta Krohn	421475 Ord.Sum.Set	1978 Mar		8:30	AM C	124 932	SELNEL & Pt: NELSEL Sec. 16, T12N, R4E
				421688	1978				.125	Pt: $SE_{4}^{1}Sec. 34$ , T12N, R6E, etc.
KUNZELMAN	ERnest C.		Gladys Spencer Selfreliance Federal	W. Deed 421813	Mar. 1978	9_	10:30	AM	27 <sup>1</sup> 4 125	
KUZYK		Romana	Credit Union	Mortgage	Mar.	15	12:01	. PM	448	Pt: $NE_{\frac{1}{4}}^{1}SW_{\frac{1}{4}}^{1}$ Sec. 16, Tl3N, R6E, Vil. Lake Delton
KUHNAU	Donelda L. Gilbert Earl		Western Federal Savings and Loan Association	422071 Mortga <b>g</b> e	1978 Mar.	.28	8:30	AM	125 804	Assessor's Lot 22 Blackhawk w/except. and Pt: L 21 Blackhawk in $NE_{u}^{1}SW_{u}^{1}$ Sec. 8-9-5
			Baraboo Federal Savings	422173	1978				126	The second secon
KROHM, Etal	Gregory C.	Linda M.	and Loan Association	Mortgage 422504	Apr.	8_3	11:1	5 A	126	$NE_{\mu}^{1}NW_{\mu}^{1}$ Pt: $NW_{\mu}^{1}NW_{\mu}^{1}$ Sec. 11, T11N, R7E, etc. $W_{2}^{1}NW_{4}^{1}$ Sec. 25; $NENE_{\mu}^{1}$ Sec. 26, T13N, R2E
KRAEPLIN		Ralph W.	The Reedsburg Bank	Mortgage	Apr.	17	8:30	MA	592	$NW_{4}^{1}NE_{4}^{1}$ Sec. 26, T13N, R2E
KUZNACIC	Kay L. Alan L.		Baraboo Federal Savings and Loan Association	422538 Mortgage	1978 Apr	17	2:05	PM	126 649	Lot 22 Lubec Meadows First Add. Vil. Prairie du in SE4NW4 Sec. 1-9-6
NOLINOIO	112011 25	Linda M.	First Federal Savings	423092	1978				127	
KUBALL		Ronald D.	and Loan Association	Mortgage 423197	May 197		10:30	AM	509 127	Pt: $SE_{\overline{\mu}}^{1}NE_{\overline{\mu}}^{1}$ Sec. 34, Tl2N, R6E
KUHNAU	Gilbert J.		Stephen Fichter, etux	Land Cont	r. May	12	4:10	PM	665	Pt: Lot 7 Blk 2 Camp's Add. City Baraboo
	Til			423318	197	β			127	
KRAFT	Elvin H.		Larry William Douglass, e	423543	мау 1978	ان	8:30	MA	836 128	Lot 5 Plat of Pineland Lake Add. Tn. Spring Gree
KURZ		Leonard	Robert Henry Kurz	Land Cont.	May		10:25	AM	_245	Pt. lot 10 Blk. 2 W.H. Jacob's Sub. City Baraboo.
KROON		Walter H.	Marlene A. Kroon	423631 Satn.	1978 May		1:37	PM	128 374	Unrecorded mortgage - See Record.
				423632	1978	li			128	Lot 2 Regenberg Sub. Vill. Prairie du Sac being
KROON.		Marlene A.	Walter H. Kroon, etal Baraboo Federal Savings	W.Deed 423633	May 1978	31_	.1:37.	PM.	375 128	pt. NW#NE#, Sec. 1-9-6. Lot 2 Regenberg Sub. Vill. Prairie du Sac being
KROON, etal		Walter H.	and Loan Association	Mortgage_	May	31	1:37	PM_	376	pt. NWTNET, Sec. 1-9-6.
KULICK	Bonny F.	Leland J.	The Baraboo National Bank	424083 Mortgage	1978 June	16	3:25	PM	129 153	Lot 10 First Add. Northdayl Vil. West Baraboo
				424085	1978				129	
KURTZ	Gibson C. Clara W.		Edmund A. Laube, etak	W. Deed 424106	1978		3:35		156 129	Pt: $NW_{\frac{1}{4}}^{\frac{1}{4}}NW_{\frac{1}{4}}^{\frac{1}{4}}$ Sec. 9 & $SW_{\frac{1}{4}}^{\frac{1}{4}}SW_{\frac{1}{4}}^{\frac{1}{4}}$ Sec. 4, Tlln, R7E, et
KUHNAU	Clarence H.	*	Betty J. Risley	W. Deed	June	19	10:20	MA	191	Assessor's Lot 51 Assessor's Plat Vil. Prairie du
KUHNAU	Clara W. Clarence H.	· .	Harold L. Ewing, etux	424172 _Q.C.Deed	1978 June	20	1:50	PM	129	Land in Vill. Prairie du Sac - See Record.
	Anna	-		424588	1978		,		129	
KRAINIK	E. Myron		Steven E. Conn, dux	W. Deed 424744	1978		9:45_		130	Lot 9 Blk 40 City Baraboo form. Adams Lot 3 Cert. Surv. 729 Vol. 3 Cert. Surv. Page 72
KRINTZ	Anna		Marvin W. Krintz, etux	W. Deed	July	13	8:30	AM	118	in NW LNE Sec. 10-10-5, Tn. Honey Creek
KRIENS	Joan K. Burlyn J.		Richard H. Ederer, etal	424918 Mortga ge	1978 July	20	8:30	AM	130 353	Pt: Lot 5 Blk 24 Orig. Plat Vil. Sauk City
	Connie F. Howard E.		State of Wisconsin Depart-	425121	197	3			130	
ARLENEU	noward E.		ment of Veterans Affairs	Mortgage 425213	1978		2:45	PM	130	Pt: Lots 12,3, Block 12 Orig. Plat City Reedsburg Lot 46 Plat of John Hoppe Sub. City of Baraboo
KUNKLER	Barbara A.	Thomas J.	Bette M. Wheeler	W. Deed	Aug.	2	8:30	AM	765	in SE <sup>1</sup> <sub>4</sub> SW <sup>1</sup> <sub>4</sub> Sec. 26-12-6
KRESS	James D.	·	State of Wisconsin Depart- ment of Veterans Affairs	425299 Mortgage	1978 Aug.	3	10:30	AM	130 895	Land in Village of Loganville - See Record
and the state of t		Phyllis J.		425303	1978				130	
KURTH		Oliver T.	Maurice Delmore, Jr.	W. Deed 425630	Aug. 1978	3	11:00	AM	131	Lots 17 & 18 Block 6 Dells Manor Vil. Lake Delto
KREUL, Incomp. by Gdr	ı. Barbara		Cyril J. Hoffman	Gdn. Deed	Aug.		10:20	AM		Lot 12 Blk 11 Moore & Drown's Add. City Baraboo
KUNTZ		Lucille L. Wesley J.	Baraboo Federal Savings and Loan Association	425664 Mortgage		978 • 17	7 77.	50 1	131 M 470	Pt: $NE_{4}^{1}SW_{4}^{1}$ Sec. 36, Tl2N, R6E, City Baraboo
The state of the s	Erna E.	HCBTCA 0		425730	19	78			131	Pt: Lot 17 Assessor's Plat Vil. of Black Hawk
KUHNAU ,	Henry H.		Donald R. Diske, etux	W. Deed 426198	Aug. 1978		10:50	AM	566 132	in $NE_{\mu}^{1}SW_{\mu}^{1}$ Sec. 8, T9N, R5E, Tn. Troy Pt: $SE_{\mu}^{1}NE_{\mu}^{1}$ & $NE_{\mu}^{1}NE_{\mu}^{1}$ Sec.32; Pt: $SE_{\mu}^{1}SE_{\mu}^{1}$ Sec.29 &
KRIER	Gertrude_M.	Robert M.	State Bank of Cross Plains	1	Sep.	8	10:00	AM	· · · · · ·	$NW_{+}^{\perp}NW_{+}^{\perp}$ & $SW_{+}^{\perp}NW_{+}^{\perp}$ Sec.33, T9N, R3E.
		Linda L.	State of Wisconsin, Dept.	426849	1978	1			133	Company of the second s
KULOW		William C. Linda L.	of Veterans Affairs State of Wisconsin, Dept.	Mortgage_ 426850_	_0ct.		1:55	LM		Pt. S2S2NE4, Sec. 19-10-4.
KULOW		William C.	of Veterans Affairs	Asgmt.L.C.	Oct.	5	_1:55	PM		Volume 381 of Deeds on page 513.
KRUG	Justin		Maxine Abel	426985 W. Deed	1978 Oct.	13	8:30	AM	133 516	Pt: Lots 3 & 4 and Lots 2 & 5 Block 4 Orig. Plat Vil. LaValle
	The second secon	Dama? D	State of Wisconsin, Depart ment of Veterans Affairs		1978	<b>3</b>	2:05		134	Pt: Lot 4 Blk 4 Apker's Add. Vil. LaValle, etc.
KRUCKEBERG	JoAnn M. Charlotte	Ronald R.		427894	1978	1			134	Lots 10, 11, 12 Pine Acres Sub. Tn. Baraboo in
KUHNAU, Etal	Durlin		Jerald Ennis, etal	WellAgmt.	Nov.	16	1:10	PM	936	$NE_{\mu}^{1}SW_{\mu}^{1}$ Sec. 27, Tl2N, R6E
KRINTZ		Sharon K. Marvin W.	Western Federal Savings and Loan Association	427910 Mortgage	1978 Nov.		9:30	AM	1 <b>3</b> 5	Lots 2 & 3 Cert. Surv. 729 Vol. 3 Page 729 in $\mathbb{N}_{\mathbf{u}}^{1} \mathbb{N}_{\mathbf{u}}^{1}$ Sec. 10-10-5, Tn. Honey Creek
to a control of the second control of the se	Dorothy J.	,*	United State of America	427987	1978				135	, , , , , , , , , , , , , , , , , , ,
KUHLS	Donald J.	· · · · · · · · · · · · · · · · · · ·	Farmers Home Administration by Admin.	Mortgage. 428275	_Nov.	}	_3:00	i 1	_136_ 135	Pt: Lot 8 Mott's Second Add. City Reedsburg
יייייייייייייייייייייייייייייייייייייי	Gerald L.	or are and a so read a so read on a second and a second and a	Small Business Administrati	on Mtg.	Dec.	5	8:30	AM	135 630	Pt: $SW_{\overline{4}}^{1}NE_{\overline{4}}^{1}$ Sec. 12, TllN, R6E, etc.
KUNKEL			Helen Kucher	428321 Ord Sum Set	1978	<sub>4</sub>	8:30	AM	135 708	Land in City of Reedsburg & Pt: NW <sup>1</sup> Sec.10,T12N,R4E.
KUNKEL	Charles		particular agreements . I	Ord.Sum.Set 428559				1	<b>L</b> 36	
KUNKEL KUCHER, Estate	Charles				11 —			itowi II	1770	HA INT IN PT. RASEANEA SAC 4 TION RAE
KUNKEL KUCHER, Estate KURTH		'irginia(Broas	) John Abbs, etal	W. Deed	Dec.	175	3:32	LM	179	$\frac{1}{4}$ Int. in Pt: $E_2^1$ SE $_4^1$ NE $_4^1$ Sec. 4, Tl2N, R4E
KUNKEL KUCHER, Estate KURTH	\ Charlotte	. • ,		W. Deed 428597 Mortgage	1978 Dec.	18	2:15		136 244	Lot 12 Pine Acres Sub. Tn. Baraboo
KUNKEL KUCHER, Estate KURTH KUHNAU	Charlotte Derlan Lester Charlotte D.	. • ,	) John Abbs, etal Knutson Mortgage and Financial Corporation	W. Deed 428597 Mortgage 428746	1978 Dec. 1978	18	2:15	PM	136 244 136	Lot 12 Pine Acres Sub. Tn. Baraboo
KUNKEL KUCHER, Estate KURTH KUHNAU KUHNAU	Charlotte Derlan Lester	. • ,	) John Abbs, etal Knutson Mortgage and Financial Corporation The First National Bank and Trust Co. of Baraboo	W. Deed 428597 Mortgage 428746 Mortgage 429414	1978 Dec. 1978 Dec.	18 26	2:15 3:10	PM PM	136 244 136	Lot 12 Pine Acres Sub. Tn. Baraboo  Pt: Lots 3 & 4 Blk 2 W.H.Jacob's Sub.City Barabo  Pt: Lot 2, Block 24, Orig.Plat Vil.Sauk City; S.
KUNKEL KUCHER, Estate KURTH KUHNAU KUHNAU	Charlotte Derlan Lester Charlotte D. Derlan L.	Edward	) John Abbs, etal Knutson Mortgage and Financial Corporation The First National Bank and Trust Co. of Baraboo	W. Deed 428597 Mortgage 428746 Mortgage	1978 Dec. 1978 Dec.	18 26 31	2:15	PM PM	136 244 136 464	Lot 12 Pine Acres Sub. Tn. Baraboo Pt: Lots 3 & 4 Blk 2 W.H.Jacob's Sub.City Barabo



26**-**J GRANTOR DATE OF RECEPTION воок NO. OF INSTRUMENT DESCRIPTION OF LANDS GRANTEE PART OF DAY GIVEN NAMES A TO K KIND OF INSTRUMEN HOUR . PAGE GIVEN NAMES L TO Z DAY MONTH SURNAME 429909 Volume 360 of Deeds on page 631. Lot 2 Blk 13 9:45 Laura O. Kuball 1 AM Laura Affidavit Mar. 303 Orig. Plat City Baraboo w/except. Reel 111 Im. 508 KUBALL 138 430077 1979 W. Deed 9 2:10 PM 537 Allan Ward Steven Sutor, etux Mar. KRECH  $N_{2}^{1}NE_{4}^{1}$  Sec. 6, Tl3N, R4E, Tn. Winfield 430186 138 First Federal Savings 1979 Georgene Leu Bradley D. Pt: NWLSWL Sec. 36, Tl2N, R6E, City Baraboo and Loan Association Madison Mortgage 701 KUNZE : Mar. 15 9:30 AM Pamela W. 430263 138 1979 10:45 AM ~8ō7 Archie D. Dash, etux W.Deed Mar. 20 Lot 20 Beaver Creek Sub. Tn. Dellona KRAINIK, Etal Ralph B. 140 431052 1979 Bernice R. KREFT Arthur L. Arthur L.Kreft, Trustee Q.C.Deed 37 Lot 165 Black Forest Add. Branigar's Dutch Hollow Lake Sub. Apr. Pamela W. by Atty. in Fact 431080 1979 140 30 10:17 AM Ralph\_B. .76 Lot 6 Beaver\_Creek Sub. KRAINIK, etal Roger Cole, etux W.Deed Apr. Lots 3 & 4 Blk. 4 W.H. Jacob's Sub., pt. NW LSE 1, 431111 1979 140 Farmers & Citizens Bank 3:30 PM KRUMENAUER Nancy L. Mortgage .30. 127 Sec. 1-9-6 Prairie du Sac. Apr. 140 1979 431433 The Baraboo National Bank Michael J. Mortgage 575 Land in City of Baraboo, See Record. May 10 1:55 PM KROPP, etal Susan Ann 1979 140 431497 Paul R. 2:00 PM 664. Lots 21 thru 26 Blk. 11 Dells Manor Vill. Lake Delton. W.Deed May\_ KRONFORST Harold Teubert, etux 431630 1979 140 Pt. lot 8, all lots 9 & 10, pt. lot 11 Blk. 12 Pamela W. May ] 847 City Baraboo form. Adams. Ralph B. The Baraboo National Bank KRAINIK Mortgage 1979 141 260 431816 Wanda M. LaVera M. Stittleburg May\_ Lots 1 & 2 Blk. 2 Orig. Plat Vill. Valton Town Woodland. Justin 29\_ 8:30 AM KRUG .W.Deed Elaine E. 431905 1979 \_141 9:00 AM Lot 8 School View Sub. Vill. Sauk City. John H. State Bank of Lodi R.E.Sec.Agt May 31 395 1979 141 431912 Bank of Wisconsin Dells Romana .May 31\_10:45 AM 405 Pt.  $NE_{u}^{1}SW_{u}^{1}$ , Sec. 16-13-6 Vill. Lake Delton. KUZYK R.E.Sec.Agt 432081 1979 141 Charlene M. 8:30 W.Deed AM 650 James E. Bernard A. Frey, etux June 7. Land in Sec.1, T9N, R6E. See record. KRATZKE 1979 141 432104 8 11:30 683 Lot 9 Blk. 1 Paddock's Add. City Baraboo. Jeanne A. James A. Zimmerman, etux Q.C.Deed June KURTZ, etal 142 755 Linda Ronald D. 432798 Wisconsin Finance Corporation Mortgage 10:30 AM 9 Pt; SELNEL Sec. 34, Tl2N, R6E Vil. West Baraboo July KUBALL 433075 1979 143 Judith A. 232 143 Mortgage 433086 23 10:00 S1 Lots 4 & 5 Blk 7 Orig. Plat City Reedsburg July AM armers & Mèrchants Bank KURTH Curtis G. 1979 Reel 100 Image 107 23 10:50 254 Ruth Satn. July AM Clifton T. Henke, etal KUNKEL 433221 143 Pamela W. Ralph B. 1979 2:05 PM 427 Lots 21 & 22 Beaver Creek Sub., Tn. Dellona W. Deed July KRAINIK, Etal Borje Skogsberg, etux 143 433225 1979 30 430 Affidavit July 8:30 AM Affidavit - See Record Krey Tavern, Inc. KREY 433226 Affidavit 1979 July Pt. Lots 9 & 10 Block 20 Orig. Plat City Reedsburg 143 30 8:30 AM 431 William H. Lila F. Krey Vol. 379 Page 407. Reel 110 Image 24 KREY 433227 143 432 1979 Land Contr. July 30 8:30 AM Pt. lots 9 & 10 Blk 20 Orig. Plat City Reedsburg William H. Viking Development, Inc. KREY 105228 1979 Bill of Sale July FILED William H. 30 8:30 AM Viking Development, Inc. KREY Stock, fixtures, equip. etc. 433294 1979 Undivided  $\frac{1}{2}$  int. in:  $E_{2}^{1}NW_{4}^{1}$  &  $NE_{4}^{1}SW_{4}^{1}$  Sec. 16, Mortgage 31 8:30 AM .653 Tlon, R6E; &  $E_2^1SW_4^1$  Sec. 9, Tlon, R6E, etc. KUHNAU Milton\_Zech July Lyle 1979 143 Dorothy A. 433356 Pt. lot 2 Blk. 24 Orig. Plat Vill. Sauk City. Henry Duane 1 2:25 PM 756 KUNDERT Lois I. Larson Land Cont. Aug. 143 433357 1979 Vol. 287 of Deeds, page 46. Vol. 336 of Deeds, page 81. 2:25 PM Pt. lot 2 Blk. 24 Orig. Plat Vill. Sauk City. KUNDERT Henry Duane Kundert, etux \_758 Henry Duane Affidavit Aug. \_1| 433492 1979 144 Pt.  $NW_{4}^{1}NW_{4}^{1}$  Sec. 18, T8N, R4E W.Deed 8:30 AM KRITZ Edward E. Leineweber Herb Aug. \_15  $E_{2}^{1}SW_{4}^{1}$  & Pt.  $NW_{4}^{1}SW_{4}^{1}$  Sec. 11, TllN, R5E w/except. Pt.  $NW_{4}^{1}SW_{4}^{1}$  Sec. 11, TllN, R5E, etc. 433648 144 1979 KRAYER Wilbur E. 13 1:15 PM Donna F. The Reedsburg Bank Mortgage 244 Aug. 433713 Baraboo Federal Savings 144 Lot 12 Pine Acres Sub. Tn. Baraboo in 1979 Patricia L. 361 144  $NE_{4}^{1}SW_{4}^{1}$  Sec. 27-12-6 KRINKE and Loan Association Aug. 15 2:05 PM Steven R. Mortgage 433712 Lot 12 Pine Acres Sub. Tn. Baraboo in 1979 Charlotte Derlan Lester Edward  $NL_{u}^{1}SW_{u}^{1}$  Sec. 27, Tl2N, R6E. KUHNAU 15 2:05 PM 360 W. Deed Steven R. Krinke , etux Aug. 433765 1979 144 Joan K. Burlyn J. 17 8:30 AM KRIENS Bank of Prairie du Sac 430 Pt. Lot 5 Blk. 24 Orig. Plat Vill. Sauk City. Mortgage Aug. 433908 General Telephone Dorothy M. Pt. NW4SW4 Sec. 10, TlON, R4E, Tn. Franklin 23 11:20 EM 659 KREY Company of Wisconsin . Esmt. Aug. Harley H. 434099 144 1979 938 145 Pt:  $NE_{\downarrow}^{1}NW_{\downarrow}^{1}$  Sec.27-11-7. S2NW $_{\downarrow}^{1}$ ;  $NE_{\downarrow}^{1}SW_{\downarrow}^{1}$ ;  $SW_{\downarrow}^{1}NE_{\downarrow}^{1}$ ;  $NZNE_{\downarrow}^{1}$ ;  $NW_{\downarrow}^{1}SE_{\downarrow}^{1}$ ;  $SE_{\downarrow}^{1}NE_{\downarrow}^{1}$  w/except. KURZAWINSKI, Etal Jerry E. Schave, etux L.Contr. 434164 31 2:45 PM Marie E. Aug. 1979 5 8:30 ΑM 99 Sec. 17, TlON, R6E, etc. KRUCHTEN Bernard Robert Bernard Kruchten, etal gmt. Sep Pamela W. 1979 145 434375 14 KRAINIK, etal Ralph 9:10 AM Sauk County 409 Pt. NW SW Sec. 23, Tl3N, R5E Town Dellona. Hwy.Convey Sep. Lot 8 School View Sub. Vill. Sauk City, pt. 1979 434477 145 Elaine E. Norbert F. H. Hardtke, etuk W.Deed KURT John H. 19 10:00 AM 560 Sep.  $W_{\frac{1}{2}}^{\frac{1}{2}}SE_{\frac{1}{4}}^{\frac{1}{4}}SW_{\frac{1}{4}}, Sec. 1-9-6.$ 145 740 1979 434597 Ella I. Lot 5 Blk. 8 Clark's 2nd Add. City Reedsburg. Lester L. Krey Sep. 25 10:45 AM KREY, Estate Fin.Jdgmt. 145 434720 W.Deed 1979 KURZAWINSKI Marie E. 915 Pt. NETNWT, Sec. 27, Tlln, R7E. 1 11:35 AM Jerry E. Schave, etux Oct. 146 434789 1979 65 146 KUMMEROW 2 3:10 PM Reel 129, Image 805. Kay L. Asgmt.L.C. 434984 Oct. Fred A. Kummerow, etux Kay L. 1979 Lot\_22, Lubec\_Meadows, First\_Add., Vil. L.Contr. 434986 KUZNACIC Alan L. Florence H. Petroselli 11 8:30 367 Prairie du Sac, loc. SÉ NW Sec. 1, T9N, R6E. Oct AM 1979 146 Per.Rep.Deed Oct. 11 8:30 AM 371 146 Pt: WlSEL Sec.3,TllN,R4E. KRAHN, Estate\_ Ferne by Per.Rep. Jeanette Raash, etal 1979 435014 12 416 Pt.  $E_{2}^{1}NE_{4}^{1}$  Sec. 7-12-7 Mortgage 8:30 KROPP Catherine J. Lester L. State Bank of Cazenovia Oct. AM Pamela W. 435663 147 L979 Mortgage 435782 ot 187 East Add. Yellow Thunder Valley Sub. Tn. Delton Nov. 13 2:05 PM 437 KRAINIK Ralph B. The Baraboo National Bank 147 1979 Pamela W 1:20 PM Lot 187 East Add Yellow Thunder Valley Sub In Delton 613 KRAINIK Ralph B The Baraboo National Bank Mortgage Nov 435781 R E S Agt Lucille L 1979 147 Lot 1 Cert Surv 556 Vol. 3 Cert Surv Page 556 612 Wesley J The Baraboo National Bank Nov 19 1:20 PM in  $SW_{\mu}^{1}NE_{\mu}^{1}$  Sec 3-11-6 Tn Baraboo KUNTZ 1979 Dec 436107 148 Pt Lots 3 & 4 and Lots 2 & 5 Block 4 Q C Deed 221 8:30 KRUG Justin Maxine Abel AM OrignPlat Vil LaValle Undivided 1/2 int in Lots 1,2,3,7,thru 19 incl. 23 436209 1979 148 Pamela W thru 26 incl 28 & 29 Beaver Creek Sub

W Deed

John D Jenks, etux

Ralph B

KRAINIK

Dec

10

1:25

PM

DO LOCATE NAME BY REFERENCE TO KEYTABLE IN FRONT OF THIS SECTION.

FAULTLESS RECORD INDEX	GRANTOR		GRANTEE	1. NO. OF INSTRUMENT	DATE OF	T -T	1.	. воок	DESCRIPTION OF LANDS
SURNAME	GIVEN NAMES A TO K	GIVEN NAMES L TO Z	GRANTEE	2. KIND OF INSTRUMENT	MONTH DAY	HOUR	PART 2	. PAGE	DESCRIPTION OF LANDS
	Amy L.		The Nature Conservancy	436610	1980	0 20		149	
KUMMEROW	Fred A.		of Wisconsin, Inc.	Option 436876	Jan. 7	8:30		4 149	SETNET, Sec. 7, TLON, R5E.
KUZYK		Romana	George Kuzyk	Q_C_Deed_ 436877	Jan 21 1980	8:30		370 149	Pt $NE_{4}^{1}SW_{4}^{1}$ Sec 16 T13N R6E Vil. Lake Delton
KUZYK	George		Bank of Wisconsin Dells	Mortgage	Jan   21	8:30	AM	371	Pt $NE_{4}^{1}SW_{4}^{1}$ Sec 16 T13N R6E Vil. Lake Delton
KUNTZ		Lucille L Wesley J	Frederick A Thompson, Jr, e	436901 ux W Deed	1980 Jan 22	9:25	AM	149 411	$W_{\frac{1}{2}}$ Outlot 9 & $E_{\frac{1}{2}}$ Outlot 10 Brown's Add City Bar
		-		436950	1980 Jan. 24	1		149	
KRUG	Justin L. Amy L	Wanda M.	Vilas E. Eastman, etux General Telephone	W.Deed 437133	1980	1		149	Lot 8,Blk.2,Vil.Valton,Orig.Plat, Tn.of Woodlar
KUMEROW, Etal	Fred A		Company of Wisconsin	Esmt 437384	Feb 4 1980	2:25	PM	876 150	Pt $NE_{\mu}^{1}SW_{\mu}^{1}$ Sec 8-10-5 In Honey Creek
KUZYK		Romana	George Kuzyk	Q C Deed	Feb 22	8:30	MA	353	Pt $NE_{\mu}^{I}SW_{\mu}^{I}$ Sec 16 T13N R6E Vil Lake Delton
KUMMEROW	Amy L Fred A	,	The Nature Conservancy of Wisconsin Inc	437504 W Deed	Feb 29	10:30	MA	150 524	SE <sup>1</sup> <sub>4</sub> NE <sup>1</sup> <sub>4</sub> Sec 7 TlON R5E Tn Honey Creek
KRAINIK		Pamela W Ralph B	The Baraboo National Bank	437517 R E S Agt	1980 Feb 29	1:20	PM	150 545	Lot 87 East Add Yellow Thunder Valley Tn Delto
		Linda M		437586	1980			150	
KRAEPLIN		Ralph W	John D Kinsman, etux Baraboo Federal Savings	Land Cont 437605	Mar 4	8:30 A	M	648 150	Pt N Outlot 6 Vil Ironton
KURTZ, Etal		Richard E	and Loan Association	Mortgage 437827	Mar 4	1:30	- 11		Pt Lot 2 Blk 10 City Baraboo form Adams
KREY		William H	Koch's True Value Hardware Ltd	Land Contr	1980 Mar 19	8:30	AM	151 27	Pt Lot 8 & 9 Blk 20 Orig Plat City Reedsburg,
KUBALL	Jacqueline G Donald G		Western Federal Savings and Loan Association	438132 Mortgage	1980 Apr 3	10:20	AM	_151 493	Pt. Wane 14 Sec 2, Tiln, Roe City Baraboo
	I see a suit to - annual contract of annual see against the			438354	1980			151	
KURTZ, Etal	Edward_J	Richard E. Linda M.	Wisconsin_Finance_Corp.	Mortgage 438371	Apr. 17	3:40	PM		Pt. Lot 2 Blk 10 City Baraboo form. Adams
KROTTNER		Robert	Farmers & Merchants Bank	Mortgage 438670	Apr. 18	11:15	AM	151 891	Lots 50 & 51 Ault's Add. Lake Virginia Tn. Exce.
KUHNAU	Gilbert J.		Stephen Fichter, etux	Amd.L.Cont.		2:00	PM	152 436	Pt. Lot 7 Blk 2 Camp's Add. City Baraboo
CURTZ, Etal	Edward J.	Richard E.	Baraboo Federal Savings	439016	1980 May 2	9:45		. 153 .	Pt. lot 3 blk 42 City Baraboo form . Adams
•	IMWaru Jo	The second of th		Mortgage 108444	1980		1	FILED	Lester Plastic Injection Molding Machine loc.
ROTTNER, Etal	Erna	Robert	Westinghouse Credit:Corp.	Fin.St. 439284	June 12 1980			153	R.E. Vol. 3 Cert Surv. Page 737
UHNAU	Henry H.		Duane D. Pretsch	Q.C.Deed 439384	June 1:	8:30		396 153	Pt. $NE_{ij}^{1}SW_{ij}^{1}$ Sec 8, T9N, R5E, Tn. Troy $NW_{ij}^{1}SW_{ij}^{1}$ & $W_{ij}^{2}NE_{ij}^{1}SW_{ij}^{1}$ & $W1/3SW_{ij}^{1}NW_{ij}^{1}$
KUMMEROW	Amy L. Fred A.		Max F. Kummerow, etal	Land Cont	June 20	8:30	AM	550	Sec. 8, TION, R5E
KRAINIK, Etal		Pamela W. Ralph B.	Frank P. Iwatiw, etux	439423 W. Deed	1980 June 2	3 10:0	O_AM		Lot 16 & 17 Cedar Knoll Sub. Tn. Greenfield
KUHNAU	Donelda Gilbert E.		Wisconsin Finance Corp.	439665 Mortgage	1980 July 7	9:20	AM	154   35	Pt. Assessor's lot 22 & 21 Blackhawk
KRESS	James D.		The Equitable Life Assura	nce 43976	H I			154 167	Lot 1 Cert. Surv. 812 Vol. 4 Cert. Surv. Page 8
	- Professional and Control of the Co		Baraboo Federal Savings	439813	1980		_	154	
URTZ, Etal	Edward J.	Richard E.	and Loan Association	Mortgage 439814	July 16	3:15		243 154	Pt. Lot 8 Blk 33 City Baraboo form. Adams
URTZ, Etal	Edward J	Richard E.	Harold C. Braithwaite, et	x Mortgage	July 16	3:15	PM	246_	Pt. Lot 8 Blk 33 City Baraboo form. Adams
REILKAMP	Gerard Michae	1	Aaron Asir Kreilkamp	439816 Ord.Chg.Name	11	3:20	PM	154 249	Order for Change of Name
KRATZKE	Charlene P.		Bank of Prairie du Sac	439850 Mortgage	1980 July 18	8:30		154 295	Pt. Lots 6,7,13,14 Blk 16 Orig. Plat Vil. Pr.D
	Anna	' <del> </del>		440364	1980			155	
KRAINIK	E. Myron		Victor W. Anderson, etux	Land_Cont.	Aug. 15	0:30	AM_	127 155	Pt. SwinEi, Sec. 2-11-5.
KRUMENAUER	Edward J. Jr.	. Virginia E.	James J. Rozovics, etux Baraboo Federal Savings	W.Deed 440427	Aug. 18	10:15	_ MA	_173	Pt. SEHNEH, Sec. 1, T9N, R6E Vill. Prairie du Lot 3, pt. lot 2 Blk. 8 Orig. Plat,
KRIEGL, etal	George A.	Thomas S.W.	and Loan Association	Mortgage	Aug. 18	1:20	PM	155 208	Vill. West Baraboo form. Lyons.
KUCHENBECKER	Charlene A. Jeffery L.		Western Federal Savings and Loan Association	440423 Mortgage	1980   Aug.   18	10:55	AM	155 201	Lot 14 Carriage Hill Sub. City Reedsburg.
AMBRIT (1966) AND OF THE THE FOR THE FIRST THE STATE OF T		Robert L.		440529	1980 Aug. 22			155	Pt. Lot 9 Blk 8 City Baraboo form. Adams etc.
UBALL	Joan Donna	Koperc L.	Wisconsin Finance Corporat	uon Mortgage 440572	1980		11	370 155	Lot 16 and Pt. lot 15 Oak Crest Park Sub. In.
RUSCHKE	James		Thorp Finance Corp.  Baraboo Federal Savings	Mortgage	Aug. 25	11:30	AM	436 155	Reedsburg in SE <sup>±</sup> <sub>4</sub> SE <sup>±</sup> <sub>4</sub> Sec 12 T12N, R4E
KURTZ, etal	Edward J.	Richard E.	and Loan Association	Mortgage	Aug. 29	1:00	- 11	616	$N_{2}^{\frac{1}{2}}$ lot 1 Blk. 47 City Baraboo form. Adams.
KURTZ, etal	Edward J.	Richard E.	Lloyd D. Drescher	440698 Mortgage	1980 Aug. 29	1:00	PM -	155_ 619	N2 lot 1 Blk. 47 City Baraboo form. Adams.
			Baraboo Federal Savings	440701	1980			155	
KURTZ, etal	Edward J.	Richard_E	and Loan Association	Mortgage 440702	Aug. 29			623 155 626	Lot 7 Blk. 2 Moore & Drown's Add. City Baraboo
KURTZ, etal	Edward J.	Richard E.	Lloyd_DDrescher	Mortgage 440753	Aug. 29	1:00		626 155	Lot 7 Blk. 2 Moore & Drown's Add. City Baraboo
KRUMENAUER	Edward J.Jr	. Virginia E. Pamela W.	Bank of Prairie du Sac	Mortgage	Sep. 2	2:20	PM	704	Lot 12 The Windings in Gov. Lot 2 Sec. 25-10-6
KRAINIK, etal		Ralph B.	Boardwalk Realty, Inc.	440770 Q.C.Deed	1980 Sep. 3	10:15	am 🖟	155 730	Lots 16 & 17 Cedar Knoll Sub. Town Greenfield.
KURTZ	June M.	Richard E.	First Federal Savings and Loan Association of Madis	441382 n Mortgage	1980 Oct. 6	10:15	AM .	156 807	Pt. NW4SE4, Sec. 4, Tlln, R7E, etc.
			First Federal Savings and	441483	1980			157	Reel 156, Image 807.
URTZ	June M.	Richard E.	Loan Association of Madis	441684	1980	10:45		13 157	Pt. NWHSEH, Sec. 4, Tlln, R7E, etc. Lots 3 & 4 Blk. 4 W.H. Jacob's Sub., pt. NWHSE
CRUMENAUER	tradies of shirthest confidence on an analysis and an extension of the	Nancy L.	Wisconsin Finance Corpora	tion Mtg. 441827	0ct. 20 1980			396	Sec. 1. T9N. R6E Vill. Prairie du Sac.
KREIER, Etal	Kay L.	Marie Eastman	Walter C. Eastman	W. Deed 441970	0ct. 27	11:00	AM	157 588 157	
KUZNACIC	Alan L.	Francis do Au Fair & Julius Ann W Plea (Ministrus National Annier)	Florence H. Petroselli	W. Deed	Nov. 4	9:50	- · · ·     ·	780	Lot 22 Lubec Meadows First Add. Vil. Prairie du Bac in SE NW Sec 1, T9N, R6E
KURTZ, Etal	Edward J.	Richard E.	Patrick A. Killingsworth	441983 W. Deed	1980 Nov. 4	2:15	PM .	157 805	Pt. Lot 2 Blk 10 City Baraboo form. Adams etc.
		rizonara Es	-	442216	1980			158	
KROLIKOWSKI	Arthur	1	Farmers and Merchants Banl		Nov. 17	11:15	AM	357_	Reel 144, Image 745.
	Charlotte	- commencency recovery , the recovery-constructive reconstructive		442402	1980		1	158	Unit No. 2 Krause Condominium loc. $S_{\overline{2}}^{\frac{1}{2}}$ lots 5 8 Blk. 3 W. H. Jacob's Sub. City Baraboo etc.

26-L LOCATE NAME BY REFERENCE TO KEYTABLE IN FRONT OF THIS SECTION. GRANTOR воок . NO. OF INSTRUMENT DESCRIPTION OF LANDS GRANTEE . KIND OF INSTRUMENT GIVEN NAMES A TO K GIVEN NAMES L TO Z 2. PAGE SURNAME 158 709 159 236 1980 Nov. 26 10:00 AM 442423 Wisconsin Finance Corporation Mtg. 442712 Pt. lots 8 & 9 Blk. 8 City Baraboo form Adams. Joan E. Robert L. KUBALL 1980 8:30 AM  $SE_{\mu}^{1}NE_{\mu}^{1}$  Pt.  $NE_{\mu}^{1}SE_{\mu}^{1}$  Sec 16, Tl2N, R4E Ralph A. Bindl, etal Land Contr. Dec 15 Alta KROHN 159 260 442727 1980 Lot 1 Blk 5 Orig. Plat City Baraboo Dec 15 3:00 PM Leah G. Wolcott Land Contr KREISMAN Katrinka 1980 Dec. 22 10:00 AM 1980 Dec 26 2:05 PM 442838 Land Cont. 442904 159 457 159 557 Lot 9, pt. lot 8 Blk. 29 City Baraboo form. Adams. Virgil J. Kasper, etux Gordon R. Lois E. KRUNNFUSZ Mor tgage pt.  $SW_{4}^{1}NE_{4}^{1}$  Sec 2, Tlln, R5E The Baraboo National Bank KUFNER James A. 442912 1980 159 Appl. Trans. Dec 29 9:10 AM 571 Volume 177 Page 236 Margaret Kunz KUNZ, Est. Carl

LER CO., MILWAUKEE Y-88384 GRANTOR DATE OF RECEPTION 1. BOOK GRANTEE DESCRIPTION OF LANDS GIVEN NAMES GIVEN NAMES SURNAME 2. PAGE HOUR 1966 348249 LaBOUNTY Selma Theron C. Peck, etux 10 8:30 AM 298  $E_2^1$  of the SW $_4^1$ , Sec. 5, T8N, RLE, Sauk County W.Deed Jan. 348331 1966 Pt: E2 Sec. 18, T8N, RLE, Pt: Sec. 17 T8N, RLE, Fract. Lot 5, Sec. 20, T8N, RLE, ETC. LAWRENCE Helen Marcus Peterson, etux W.Deed 17 9:30 AM \_399. Jan. 233Pt W NE Sec. 22, Tl2N RLE 348491 1966 LABANSKY Arland Mary The Reedsburg Bank 28 8:30 AM! Mortgage Jan. Part:  $SE_{4}^{\frac{1}{4}}SW_{4}^{\frac{1}{4}}Sec.$  11, T12N, RLE, Sauk County South 891 Ft. of  $W_{2}^{\frac{1}{2}}$  of  $SE_{4}^{\frac{1}{4}}SW_{4}^{\frac{1}{4}}$ .

E of Lots 4, 5 & 6 Original Town Plat of the 348534 1966 327 Vera LANGHAUS, Etal City of Reedsburg Feb. 2 9:00 AM Award 3148888 1966 328 Andrew Peterson LAWRENCE, Etal Helen 2:20 PM 291 Vil. of Spring Green. W. Deed Mar. 1966 349746. LAUDON May Marilyn A. Loft Florence\_S. Lowell R. W. Deed Lot 4, Block 8, Original Plat, City of Baraboo. (Being Part NE NE Sec. 2-11-6.) 3500年 1966 329 LAUER 26 4:10 PM Peter Joseph Soeldner etux W.Deed 695 May 329 350049 W.Deed 1966 LANGHOFF Josephine Stanley W. Albert L. Geffert, etux 27 9:30 AM May 700 Part\_SE4NW4\_Sec.\_9,\_Tl2N,\_RLE. 350447 1966 330 June 22 10:00 AM LAMBERTY Alfred R. Patricia E. Phillip D. Klemm, etux W. Deed \_395 Pt: NW SE4 Sec. 7 TllN, R7E, W of State Trunk Hwy. 113. Part NW4NW4 Sec. 17, T8N, R3E. 350715. 1966 Earl L. Loyster, etal Lowell R. LAUDON Florence M. Pl 8:30 W.Deed July Florence M. 350766 W.deed 1966 330 Part NW4NW4 and LAUDON Lowell R. 13 8:30 AM Town of Spring Green July Part\_NE NW Sec. 17, T8N, R3E. 11966 351033 LABANSKY Arland Mary Donald D. Emery, etux. 1 | 8:30 | AM Part N2 SE4SE4 Sec. 16, T12N, RLE. 186 W. Deed 351167 331 375 General Telephone Company 1966 4 8:30 AM Easement of Wisconsin Part SE4SW4 Sec. 1, T9N, R6E. LAMBERTY Theresa Aug. 351112 33**1** 273 1966 Part S NE Sec. 15, T12, R4; Goldie Northern Natural Gas Co. LAUKANT Max 4 8:30 AM Easement Aug. Production Credit 351788 1966 Agnes E. LAW Tracy E. Sept. 14 2:10 PM Part SE Sec. 26, TllN. R3E. Association of Baraboo Mortgage 351830 W.Deed 332 Hattie H. J. 1966 Millard H. Steyer, etux Sept. 19 8130 AM30 298 LANDRY Lot 30, Lake Delton Subdivision, Unit 4. 351872 1966 332 LANGHOLFF Josephine Stanley W. Albert L. Geffert, etux W.Deed Sept. 21 1:20 PM 360 Part SE4NW4 Sec. 9, Tl2N, RLE. 332 352079 1966 LARSEN Carol Ann Richard R. Bernard W. Dee, etal 6 8:30 AM 632 W.Deed Lot 8 Bluebird Add. to Lake Redstone Sub. Oct. Richland Center Federal 1966 237 Lot 3, Block 1, Hill's Addition to the Village 352142 Savings & Loan Ass'n. LANIGAN Alice M. Mortgage Octo 11 8:30 AM 287 of Spring Green, Wisconsin United States Farmers 352219 237  $NE_{\frac{1}{4}}$ ;  $N_{\frac{1}{2}}NW_{\frac{1}{4}}NE_{\frac{1}{4}}$  of  $SE_{\frac{1}{4}}$ ; All in Sec. 35, T9N, 1966 LAYTON Alvin Marian 3:50 PM Home Administration Mortgage Oct. 352347 1966 LANGDON, Estate Melvin Oct. 25 3:45 PM 198 Land in Jumeau & Sauk Co., See Record. Ora S. Snyder, By Trustees F.Jdt. 352348 333 205 333 Will, Codicil to Will and Certificate of Melvin LANGDON, Estate W-Cert-Prob Oct. 25 3:45 PM Ora S. Snyder, by Trustees Probate. Part Lot 6, Block 4, W.H. Jacob's Sub, City of Mae 352378 Janis Drullis, etux LARKIN Oct. 27 10:20 AM 241 Baraboo; being Part SW4SE4 Sec. 36, T12N, R6E. Thomas W.Deed **1**966 333° 464 9:20 AM Vera Part  $SE_{4}^{1}SW_{4}^{1}$  Sec. 11, T12N, RHE; LANGHAUS, Etal City of Reedsburg Q.C. Deed 14 Nov. Lot 3, Certified Survey 10, being a part of the 333 352604 1966 LAUDON Florence S. Lowell R. `466 John H. Lehr, etux W. Deed 14 9:45  $NE_{\frac{1}{4}}^{\frac{1}{4}}NE_{\frac{1}{4}}^{\frac{1}{4}}$  Sec. 18, T8N, R3E; Pt NENE 18-8-3. Nov. 352638. 1966 333 Kathryn E. Guy N. DeGiorgio, etux 15 4:15 Wz-SW4-Sec.20 NE4 SE4 Sec. 19-a11-T13N R2E. W.Deed -Nov. 525. PM. LAMKE, Etal Elvie E 1966 333 Lenore M. Langdon W.C.Deed Nov. 23 4:30 PM Part NE4SW4 Sec. 9, Tl3N, R3E; 635 LANGDON Ezra Wiscon in Power and 1966 352800 James V. LARIDAEN Part NW NW Sec. 23, Tl2N, RLE; 678 29 8:30 AM Light Company Easement Nov. 352809 L.Cont. 1966 Wasea Sec. 22; NEANWA NHANEA Sec. 27, All in T9N, 696 238 29 10:50 AM Ferdinand Wasner, etux Nov. LAUBMEIER Edward RLE: 1966 352882 Norma R. Baraboo National Bank 5 1:20 Dec. PM Part NEANE Sec. 35, Tl2N, R6E; LANE LeRoy C. 157 Mortgage Wisconsin Department of Norma R. 1966 238 352883 Veterans Affairs LANE LeRoy C. 5 1:20 PM Dec. 159 Part NEANEA Sec. 35, Tl2N. R6E; Mortgage 238 228 334 Lot 6 Block 1 C.A. Langdon's Addition to City Barabon 352957 Mortgage 1966 LAMBERTY Patricia E. Alfred R. Baraboo National Bank Dec. 12 10:15 AM  $NE_{\frac{1}{4}}^{1}NE_{\frac{1}{4}}^{1}$  Sec. 20, TllN, R7E. State of Wisconsin Conservation Commission ~1967 353198 Option Lots located in Lock Mirror Park Sub-division of Sec. 31 T13N, R6E Town of Delton: SeeRecord 4 8:30 AM 32<u>1</u> 335 Theodore Jan. Alma Teeple LAWS Joint School District #3; Village of Pr. du Sac etc Alfred, Patricia, Theresia Julia, Florian, Roman, 353692 W.Deed 1967 LAMBERTY, Etal 189 Was SELSWa Sec. 1, TON, R6E; 15 8:30 AM Feb. 3**53**8**31** -1967 239 194 LAWRENCE, Etal avilla Capene Earl A. Netzband, etux Satn. Feb Volume 227 of Mortgages on page 60 354170 336 Charlotte Edward J. 1967 Lot 4, Bellevue Resort, Town of Merrimac. LAD 30 1:10 PM Anthony J. Murtha, etux Q.W. Deed Mar. 336 1967 354171 Robert A. Anthony J. Murtha, etux LAD Deloris 5 239 Lot 4. Bellevue Resort, Town of Merrimac 30 1:10 PM Mar. Q.C.Deed 354318 1967 LATTON Howard W. Floyd R. Hewitt, etal April 11 10:30 AM Volume 206 of Mortgages on Page 241. Satn. 606 354468\_ 1967 Juliet C. 239 Veterans Affairs Apr 1967 April 718 240 68 20 9:45 Pt: SE's NE's Sec. 35, T12N R6E. LAWSON By Administrator Baraboo Federal Savings & Loan Association Mortgage Joel R. 354588 Mortgage Lois I. Neilus R. Lot 2, Block 1, Junge's Rodneydale Su. Vil.SaukCity 28 4:35 PM LARSON 354926 Mortgage 240 1967 Farmers & Merchants State 23 8:30 AM Margaret J. May Lot 5, Kingfisher Add. to Lake Redstone Sub. ETC... LAWRENCE 368 James Y. 355023 1967 -337 Pt: Sec. 9, Tl2N R4E, City of Reedsburg LANGHOLFF Stanley W. May... 1967 Josephine Harry I. Page, etux Q.C.Deed 29 11:35 AM -157 Pt:Plat Loch Mirror Park-Lot 12 Blk 2;Lots 5 through 18 inc.Blk 3; Lots 8 through 21 inc.Blk 8.Sec.31-13-6 (Conservation Commission) 355028 337... رد 161 337 29 1:15 PM LAWS -Alma M. Theodore \_\_ State of Wisconsin\_ May 1967 W.Deed 355045 L. Cont. 31 9:25 AM. Harley J. Vodak, etal May Land in Block 35; City of Baraboo, for Adams. LAWRENCE, Etal Lavilla Capener First National Bank and 3551.74 Part SW4 NW4 Sec. 36, Tl2N, R6E, City Baraboo. 8 3:00 PM 580 LAWRENCE B. Blake Rita A. June Mortgage Trust Company of Baraboo 1967 355238 LANDRY, Ptff. H. J. Lester E. Ebsen, etux dfdt. Lis Pend. June | 13 | 11:00 | AM 216 Part SE Cor. SE SE Sec. 33, Tl3N, R6E; 337 373 1967 355239 Katherine H. Langer, est LANGER, Estate Harold M. Part SWanE Sec. 35, Tl2N, R6E;, etc.... June 13 11:30 AM F.Jdt.

	a ()	LOCATE NAME BY RI	EFERENCE TO KEYTAE	GENERAL BLE IN FRONT OF THIS SECTION.	INDEX-	-GR	ΑIN	NIOF	Τ	1 11 VA 41 - 14 - 14 - 14 - 14 - 14 - 14 - 14	
	FAULTLESS.RECORD.INDEX									L.	H. C. MILLER CO., MILWAUKEE Y-88384
	SURNAME	GRANTOR  GIVEN NAMES A TO K	GIVEN NAMES L TO Z	GRANTEE	1. NO. OF INSTRUMENT 2. KIND OF INSTRUMENT	l	DAY	HOUR	PART OF DA	1. BOOK 2. PAGE	DESCRIPTION OF LANDS
	LAUBMEIER	Joseph F.	Rosina	Anthony Laubmeier, etux	355247 Satn• .		13	2:00	PM·	240 638	Volume 183 of Mortgages on Page 134.
	LaMAR .	Jessie		Kenneth D. Miller, etux	Satn.	1967 June		4:10	PM		Volume 221 of Mortgages on Page 353;
	LAWRENCE	James Y.	Margaret J.	Farmers & Merchants State Bank, Wisconsin Dells		1967 June 1967	27	8:30	AM	241 23 241	Lot 5, Kingfisher Add. to Lake Redstone Sub., ETC
	Labansky .		Thomas:	Farmers & Merchants Bank	355507 Mortgage 355584	July 1967	3	8:30	AM	101	N 9 rods of W 9 rods of NW NE Sec. 22, Tl2N, R4E;
	LANDRY	н. Ј.		Arthur H. Kesler, etux,	Satn	July 1967		3:00	МЧ	189	Volume 230 of Mortgages on page 552.
	LARKIN, Etal	Elizabeth H.	Mae Ida	Thomas E. Larkin	355596 Q.C.Deed			1:20_	PM.	_337 _733 _211	Life use Pt: SW SW Sec. 35 T12N R6E.
	LaBAK	Frank A.  Kathleen S.		The Baraboo National Bank Baraboo Federal Savings	355611 Mortgage 355652	July 1967	11	9:20			Part NE Sec. 10, Tl2N, R6E; ; Part NW Sec. 10 Tl2N, R6E;
	_LABEOTS	John J. Sr.		and Loan Association, Inc. Wisconsin Power & Light	Mortgage:	July 1967	_13	4:45	PM	_275_	Lot'5, Blk_4, Crawford's Add to City of Baraboo.
	LAUKANT	Goldie	Max	Company Wisconsin Power & Light	Easement	July   1967	20	8:30	ДΜ	187 338	Part E SE NE Sec. 15, Tl2N, RLE;
	LAUKANT	George	Lucille	Company	355805	1967	20			241	Part NW NW Sec. 14, T12N, RhE;
	LANDRY .	Н. Ј.		Anthony O'Toole, etux	Satn. 356133	1967		8:30		338	Volume 231 of Mortgages on Page 87.
	LAWSON, Estate.	Evelyn	Maude W.	Sauk County ,	Jdt-Sum.Set. 356205	1967		2:00		241	Part SE4 Sec. 34, Tl2N, R6E;
	LA DUE	Harold L.		The Baraboo National Bank Baraboo Federal Savings	356353	1967				. 242	Lots_6,_7,_8,_17_&_Elz_Lot_9,_Blk_42_Village_of_Delton
<u>                                     </u>		Bernice_R	Peter A. Marion G. Lemoine L.	and Loan Association Garvin R. Kowalke, etux	Mortgage 356606	Aug. 1967		_4:00	l ti	339	Add to City of Baraboo.  Part NE SW Sec. 36; T12N, R6E, City of Baraboo.
		Arthur Ella Hewitt	Tellottic Pe	NedaA. Baker, etux	W.Deed 356706 W.Deed	Sept.				339	
	LAWRENCE, Etal  LAMPHIEAR	DILL DEWILL	Sandra L. Lynn A.	Baraboo Federal Savings & Loan Association	356715	Sept.				242	Lots 1, 2, 3, Blk 6 Vil. W. Baraboo, for Lyons  Lot 61, Warren Park, City of Baraboo
	LANDRY.	. 4	н. ј.	Lester E. Ebsen, etux.	356786	1967 Sept.				242	Volume 235 Of Mortgages on Page 268
	Labansky		Thomas	Farmers & Merchants Bank	356823 Mortgage	1967 Oct.			AM	_242 _498	Part SE Cor. No NE AE AE Sec. 21; Part So No NE NE Sec. 21, T12N, RLE; and
	LARSEN	/ .	Laura B.	Paul L. Billman, etux .	356883	1967 Oct.	5		PM	242 550	Volume 191 of Mortgages on Page 80.
	LARSEN .		Laura B.	Paul L. Bialman, etux.		1967 Oct.	5	2:30	ΡM	339 520	SWAWA; SWASWA; Part SE ASWA All in Sec. 26, Tlln, R5E;
	LAYTON	Anna M. Donald J.	,	Richland Center Federal Savings & Loan Assin.	357045 Mortgage	1967 Oct•		8:30	AM		Part NW 1/4 NW 1/4 Sac. 18-8-4;
	LAUFENBERG .	James K.	Lila	Bank of Prairie duSac	357126 Mortgage	Oct	_23	.2:30	PM.		also referred to as Pt: Assessor's Lot 26 Assessor's Plat Pt: Fraction 3 Sec. 36, T10N R6E Village of Prairie du Sac.
	IAMBERTY	Alfred R.	Patricia E.	Harlan G. Fuller, etux.	357262 W. Deed	Oct.	31	9:00	AM	340 226	Pt. NE 1/2 NE 1/2, Sec. 20, T 11 N, R 7 E.
	LADD .	Douglas N.	Winifred	Upland Development Corp.		11	10	8:30	ΛM	340 39 <b>5</b>	Sta SEta Sec. 31; Wts SWa Sec. 32; All Tlon, R3E; etc
	LAPANSKY	Arland	Mary	The Reedsburg Bank			13.	_1:00_	PM	243 -295	Pt: W NE Sec. 22, Tl2N RLE.
	LATREMOUILLE, Estate	Albens .		Mae Latremouille .  Baraboo Federal Savings	Cert.Term.	• •	29_	11:10	AM	11	Part NW SE Sec. 20, Tl3N, R6E;
<b>3</b>	LACNY	Perniœ R	Peter A.	and Loan Association .	357816 _Mortgage 358080	Dec.	-8	_3:15	PM	243- 612 244	Pt: Lots 2 & 3, Blk 3, Wheeler's Add to City-Barahoo.
	LARSON	Delbert M	Rose	Caroline D. Lohr	Mortgage	Jan. 1968	2	10:26	MAC		Lot 17 & S10 ft Lot 1, all Blk 4 Victory Heights, City/ of Baraboo.
	LARGON	Delbert M		The Baraboo National Bank	Mortgage	Jan. 1968	2	10:50		95 3LI	Lot 17 & S 10 ft. Lot 1 All Blk 4 Victory Heights, City/
	LAUKANT	Janet Ann	Marvin Richard	Max G. Laukant, etux .	Q.C.Deed 358139	Jan. 1968		8:30		345 244	Sec. 24; SE SW Sec. 24; Part Wave 24; pt NEW 2512NR4E  Part SE Sec. 14; Part Waw NE Sec. 23; Part
	LAUKANT	Goldie	Max G.	The Reedsburg Bank State of Wisconsin	Mortgage 358658	11968	l i	10:00		342	Ass: Lot 183, Caty Reedsburg; TIZN RUE ETC
	LAUDON	Florence S. Beverly J. Darrell A.	Lowell R	(Conservation Commission) Richland Center Federal Savings & Loan Association	Option 358784	1968	19! 1.	2:40	M. AM	153 214 550	Pt: NE4 NW4 Sec. 17, T8N R3E.
	LAWRENCE	AND A COLUMN	Margaret J.	Henry J. Dutkiewicz, etux	1 35ชช79 1	TA00	1 1	4:00		344	Lot 2, Kingfisher Add. to Lake Redstone Sub. etc.
	LAMPERTIUS, Estate	Elvira		Carl Lampertius	358889 Cert.Term.	1968 Mar.		3:00		342	Lots 3 and 4, Block 6, Turner and Bruff's Add.  Vil. Sauk City, Being part Null Sec. 12-9-6.
	LAWSHA	Frieda L.	Reay E.	George A. McKeegan, etux	358893 W.Deed	1968 Mar.	12			342 352	Part E NW W W NW Sec. 19, Tlln, R6E;
	LATREMOUILLE, Etal		Mae	Mirror Lake Truck Sales In	358929 C W.Deed	1968 Mar.	15	1		342 388	Part NW SE Sec. 20, Tl3N, R6E;
	LaBAK	Elizabeth Frank	The state of the s	City of Baraboo, etal Av	igation Easm	1968		10:30	) Al	342	Pt: SW <sup>1</sup> NE <sup>1</sup> SE <sup>1</sup> NW <sup>1</sup> Sec. 10, T12N R6E.
	LAMPERTIUS	Carl -	:	Mrs. Frances M. Lewis	Po.ofAtty.	Mar.	26	1:30	PM	516	Power of Attorney: See Record
	LAMPERTIUS	Carl, By Att	<b>y</b> •	John M. Neumaier, etux	# 15 TO 15 T	1968 Mar.	26	1:30	PM		Iots 3 & 4, Block 6, Turner & Grubb's Add. to the Vil. Sauk City, Being part NW 14 NE 14 Sec. 12-9-6;
	LABANSKY	Jane	Thomas	Charles Burkhart, Jr. etux	359364 W.Deed 359412	1968 Apr.	18.1	11:55	A <b>M</b>	343 68	Pt: NE NE Sec. 21, Tl2N RLE.
	LAMBERT, Estate		Ruth		W-C.PF.Jdt 359587	II 1968	1 1	3:10	- 1	343 1	Pt Lots 1 & 2 Block 1, English's Second Add.  Lot 1 & 2, Certified Survey 10, being part NE NE
-	ĮAUDON .	Florence M.	Lucille	Harlow S. Roby, etux	1.Cont. 359616	May	3_	10:00		343	Sec. 18, T8N, R3E, etc
5	LA MAR	•	Vernon F. Selma	Roland LaMar, etux	W.Deed 359617	1968 May 1968		11:00		326	FPt Lots 1 & 2 Blk 15. Orig. Plat of Dell Creek.
	LA MAR		Roland Lucille	Vernon F. LaMar, etux	W.Deed 359618	1968		11:00	ĺ	327 245	Lots 6, 7, 8, E 50 ft Lots 1, 2, Blk. 15 Orig.  Plat Dell Creek Lot 3 Blk 14 Orig. Plat-Dell Creek.  Lots 6-7-8- E 50 ft Lots 1-2; Blk 15, Orig. Plat
	IA MAR		Vernon F.	Roland LaMar, etux	Mortgage_	May	6 1	11:00	AM	428	Dell Creek; Lot 3 Blk 14 Orig. Plat of Vil. Dell Creek.

DO LOCATE NAME BY REFERENCE TO KEYTABLE IN FRONT OF THIS SECTION.

	FAULTLESS RECORD INDEX										HC. MILLER CO., MILWAUKEE - Y-88757
	G SURNAME	RANTOR GIVEN NAMES A TO K	GIVEN NAMES L TO Z	GRANTEE	1. NO. OF INSTRUMENT 2. KIND OF INSTRUMENT	DATE C	DAY		N PART OF DAY	1. BOOK 2. PAGE	DESCRIPTION OF LANDS
	LANDSCHULZ	John S.	Marcie L.	First Federal Savings and Loan Association of Madiso	n Mortgage	1968 May 1	10 1	LO:10	AM	245 472	Lot 7, Lake Redstone (Original) Subdivision.
	LABANSKY	Arland	Mary	Dean Labansky, etal Reedsbur	359747 W•Deed g 359748	1968 May 1	15 8	3:30	M	148 245	Pt: NWA NEA, Sec. 21, Tl2N RLE.
·		Bonadean M. Dean		Farmers & Merchants Bank	Mortgage 359776	May 1	15	3:30 A	м		Pt: NW NE Sec. 21, Tl2N RLE.
, , , , , , , , , , , , , , , , , , ,	LAMBERTY	Charlean Howard O.	LeRoy Nora J.	Waldo Markert, etux  Harry W. Darling, etux	W.Deed 359829 W.Deed	May 1 1968		8:30		1475 3143	Lot 11, Blk 3, Steidtmann's Add-Village of Sauk City.
	LAWRENCE, Est.	James Y.	Nota 0.	Margaret J. Lawrence	W.Deed 360027 Cert. Term.	1968	$\neg$	10:40 11:50		343	Lot 11, Block 3, Cuming's Add., Vil. Pr. du Sac Lots 2 & 5, Kingfisher Add. to Lake Redstone Sub.,
	LAYTON	Anna M. Donald J.		Allied Building Supply Cor	_360051	1968	·	8:30		_246	Pt: NW4 NW4 Sec. 18, T8N R4E, Vil. of Spring Green
	LAMB	Flora Belle Jerrold E.		Baraboo National Bank	360111 Mortgage	1968   June	1		1 1	3] <sub>1</sub> 246 82 344	Part NW NE Sec. 35, Tl2N, R6E
	LABANSKY	Arland Gloria M.	Mary	John Fred Castner, etux	360316 W.Deed	1968 June 2	24	8:30	AM	344 233 246	Part NE Sec. 21, T12N, RhE;
	LA FRANCIS	Henry E.		Commercial National Bank of Berwyn, Illinois State of Wisconsin	360333 Mortgage 360344	1968 June 2	24	11:05	MA	246 249 _344	Lot 17, Tanager Add. to Lake Redstone Sub.
	LAUDON	Florence S.	Lowell R.	l	Cons.Esmt.	June 1968	25	8:30	AM	344 344	Pt: Swa Sela Sec. 8 T8N R3E Town of Spring Green. Also Pt: Nela Nela Sec. 18.
	LAUDON	Florence M.	Patricia A.	Russell G. Cleven, etux Baraboo Federal Savings	W.Deed 360496	July 1968	2	8:30	AM		Lot 1 Cert Survey 11, being Pt: NE Sec. 18-8-3.
	Lamasney	e a matematica de la constitución de la constitució	Roger A.	and Loan Association	Mortgage	July 1968	3	4:00	PM.	347 344	Land in Blk 1 Peck's Add to City of Baraboo
		Bonadean M. Dean		Mae Ida Larkin, etal Reedsburg Motors, Inc.	Q.C.Deed 360874 W.Deed	July 1. 1 968 Ju <b>z</b> y	- 1	i		345	Pt. SW4 SW4, Sec. 35, T 12 N, R 6 E. All Sec. 21, T12N, R/E; Part S2 NW4NE4; S2N2W4NE4 Pt S2N2 NENE;
	LANGDON	Delta Dewey		Elmer Molitor, etux	361080 W.Deed_	1968 Aug.				_345	Was NW4 Sec. 8, Tlln R3E.
		B. Ione		Duane Donald Soelle, etux	1 363003 1	1968 Aug. 1	- 1			~1 ~	Assessor's Lot 22 Village of Prairie du Sac.
	LANDSINGER	Dolores W. Harvey W.		James Mortimer, etux	W.Deed 361311 W.Deed	Aug. 2	20	3:30	AM	326	Part NWNW NENW Sec. 33, Tlln, R2E; etc
	LARRABEE	Bruce C.	Sara E.	Lake Redstone Dev. Corp.	36152h Mortgage	1968 Aug. 2	29	9:15	AM	518	undiv. 1/54 int. Outlotl Swallow Add., etc. Lot 10, Woodpecker Add.Lake Redstone Sub. also
•	LANGDON, By Trustees		Melvin	James W. Newlun etux	W-Deed	1968 Sept 1968	11	8:30	АМ	_345 _715 _345	SE 1 NE Sec. 8; SW NE Sec. 8, Pt: NW SE Sec. 8 all Tl3N R3E, etc.
	1	Florence S. Creola	Lowell R.	State of Wis. (Dept. of Natural Resources)	W.Deed	Sept :	11	8:30	АМ		Pt: NE NWA, Sec. 17, T8N R3E.
	•	Chester A.		Russell J. Balfanz, Jr.	W.Deed 362010	Sept. 1968	- 1		•	_248	Pt: Lot 3, Blk 6, Camp Idle Wild.
		Barbara J.	Louis L.	Lake Redstone Dev. Corp.	362290	Sept. 2			ŀ	_248	Lot 12 in Heron Addition to Lake Redstone Sub. etc. Lot 4 Langdon's Sub. of Lots 1,2, & 3 Blk 1 Langdon's
	IAMBERTY LARRABEE (Reg. of De	Alfred R. eds)	Patricia E Marion	TheBaraboo National Bank.  Karen R. Kasdorf	Mortgage 362465 Appointment	0ct 1968 0ct. 1	- 1	2:10 3:50	l il	346	Add City of Barahoo.Lot 6 Blk 1 C.A.Langdon's Add.  Appointment to Deputy Register of Deeds.
	LARRABEE (Reg. of De		Marion		362466 Appointment	1968 Oct. ]	$\neg \uparrow$			346	Appointment to Deputy Register of Deeds.
	LANE		Norma R. LeRoy C.	The Baraboo National Bank	362885 Mortgage 362901	1968 Nov. 1	12	4:40	PM	249 ]사급	Pt: NE 4 NE 4 Sec. 35, Tl2N R6E.
	LARSON	Gladys Delfina S.		George Kowal, etal United States of America,	W.Deed	1968 Nov. 1968	L3	3:45	PM	147 347 287 249	Part SE4 SW4 Sec. 9, T13N, R6E;
· · · · · · · · · · · · · · · · · · ·	LAKE	John D.	, , .	Farmers Home Ad.	362915 Mortgage 362965 W.Deed	Nov. 1	4	4:00	PM	.163 3/17	Land in Sec. 9, T8N, R3E; SW1/4 NW Fract. 1/4; N1/2 NW1/4 SW Fract. 1/4; N1/2 NE1/4 NW1/4;
	LAING	David E.	Vera L.	William J. Hughes, etux	362966	1968		8:10		347	Part NWW Fract.; All Sec. 18, Tlln, R T:  SligW Fract.; Part NW SW Fract. 7; No NE 1844;
	LAING LARSSON	David E.  George O.	Vera L.  Mildred R.	William J. Hughes, etux  Lake Redstone Dev. Corp.	Q.C.Deed 362943 Mortgage	Nov. 1 1968 Nov. 1			İ	33 <u>1</u> 249	Part NW4 NW Fract. 4; All Sec. 18, Tlin, R3E;  Lots 29-30; Canary Add. to Lake Redstone Sub.,
	LARRABEE, Estate		Lemoine L.		363032	1968	- 1		İij	_347 400	Lot 5, Blk 3 Stanley's Sub. City of Baraboo.
	LARSON, By Ad., Est			Alice Darlene Hudson etv	Jdgmt.Sum.S 363147 r Ad.Deed	Nov. 2				_347 495	Land in the Village of Spring Green; See Record.
	LA MASNEY, Etal		Patricia Roger	Baraboo National Bank		1968 Dec. 26	5	8:10	AM		Part NE SW Sec. 34, Tl2N, R6E; Vil. W. Baraboo
	IANGHUS. Etal	-	Vera _	Edward Schulz		1968 Dec. 3	30	1:05	РМ		Pt. W NE NE SW Sec. 11 T12N, RLE, Town of Reedsburg
	LARRABEE (REGISTER O	F DEEDS)	Marion	Louise Faivre	363532 Oath 363533	1969 Jan. 1969	6.	4:15	PM	348 348 348	Appointment and Oath - See Record.
	LARRAPEE ( REGISTER	,	Marion Patricia A.	Karen Kasdorf Brittingham & Hixon Lumber Co.	0ath 363685	Jan. 1969	- 1	1:15	i	126 250	Appointment and Oath - See Record.
	LA MASNEY LAUDON	Florence S.	Roger A.	Harlow S. Roby, etux	Mortgage363732	Jan. 2	i			348	
<i>'</i>		7			W.Deed	Jan. 2				303 X3\tx8	Lots1 & 2 Cert.Survey 10 being Pt: NE NE 18-8-3, etc.
	·	Minidal Andrew Program Karen M. Harold F.	_	Frank H. Beier	XXXXXexxd 363782 W.Deed	XXXXXX 1969 Jan	- 1	8:30		X\$4x\$x 348 370	NXXXXXXXXXXXXXXXXXXXXXXXXXXXXXXXXXXXXX
	LA BOUNTY	Amos		Theron C. Peck, etux	363816	1969	1	11:30		250	Volume 233 of Mortgages on page 211A.
	LACKORE		M. R.	Dells Area Building Company, Inc.	Satn. 363833 Affidavit 363837	Feb. 1969	5	8:30	AM	417	Part Sig Nig Sec. 4, Tl3N, R6E; ETC Wig Swigner; Part SEignwig; Part SEignwig;
	LAECHELT	August F.	Marlene L.	Paul Mittelsteadt Household Finance Corpor-	W.Deed 363932		5	8:30	MA	348 - 423 . _ 250	Section 2, Tl2N, R3E;
	LANIGAN	Alice M.	Robert L. Patricia	ation, Madison	Mortgage	Feb • 1				202 250	Lot 3 Blk 1 Village of Spring Green, Hiss Add
, , , , , , , , , , , , , , , , , , ,	LaMASNEY, Etal		Roger	The Baraboo National Bank	Mortgage_	Feb.	17-	8:00	АМ	-218	Pt: NW NE Sec. 35,-12-6

DOCATE NAME BY REFERENCE TO KEYTABLE IN FRONT OF THIS SECTION.

	FAULTLESS RECORD INDEX				1)	1					H. G. MILLER CO., MILWAUKEE -Y-88757	
	SURNAME	RANTOR GIVEN NAMES A TO K	GIVEN NAMES L TO Z	GRANTEE	1. NO. OF INSTRUMENT 2. KIND OF INSTRUMENT	<del> </del>	1	HOUR	PART OF DAY	1. BOOK 2. PAGE	DESCRIPTION OF LANDS	
	LAPER		Lois M. Oscar A.	Ray-Van, Inc.	364053 Land Contrac 364464 Affidavit	1969 T. Feb	24	3:40	PM	348 594 349 295	Was SE¼ Sec. 29, Tl2N R6E, etc.	
	Larowe		Myron E.	Myron E. LaRowe Inc.	Affidavit 364507	Apr. 1969	1	8:30	AM	295	SWNE; SENW; NWSW; W-SWNE 23-12-4;	
	LAYTON	Alvin T.	Marian	River Bluffs Development, Inc.	W.Deed	Apr. 1969	3	8:30	$_{\rm AM}$	349 339 349	NE4; N2NW4; NE4SE4 Sec. 35 T9N R3E; w/exceptions;	
	LAYTON	Alvin	Marian	River Bluffs Development,	Q.C.Daed	Apr.	3	8:30	AM	349 340 251	NE SE Sec. 35, T9N, R3E;	A STATE OF THE STA
	LABAK	Barbara Joseph		Baraboo Federal Savings and Loan Association	364565 Mortgage	1969 Apr.		4:00	PM	, 9	Part NW No Sec. 34, Tl3N, R6E;	
	LAWSHA	Frieda L.	Reay E.	Baraboo National Bank	364619 Mortgage			3:20	PM		N¹₂ SE⅓ Sec. 8, TllN; R6E;	
	LABANSKY	Carolyn J. Donovan F.		Reedsbur Farmers & Merchants Bank,	Mortgage	1969 Apr 1969	18	8:30	AM	251 112	Lot 3 Schiefelbein Add to City of Reedsburg.	
	LARSON	Ingeborg Arthur E.		Omer U. Gray, etux	365128 Satn•	May	13	4:55	PM	439	Volume 223 of Mortgages on Page 308.	
	LANDRY	н.Ј.		Adelbert M. Rhinehart, etw	Satn	May	15.	8:30	AM		Volume 212 of "ortgages on page 488	
	LAUBMEIER	Edward .		Ferdinand Wasner, etux	365175 W.Deed			2:30	РМ	<del>  </del>	Was SE's Sec. 22; NE's NWa & NW4 NE's Sec. 27, all T9	
	LAUVER		Ralph D.	Baraboo Federal Savings and Loan Association	365668	1969 June		7.76	DM	252 142	Pt: Lots 1 & 2 Blk 1, Thomas! Add to Baraboo.	
	LANIGAN	Alice M.	Robert L.	Madison Household Finance Corpora	Mortgage 365715	1969 June				252	The state of the s	THE RESERVE THE PROPERTY OF TH
			Thomas Gerald		_365801	1969				351	Lot 3, Blk 1, Hill Add Village of Spring Green.	A Company of the Comp
	LAUGHNA N.	Donald.F	Laura	John R. Laughnan		June 1969	25	1:30	PM	1 351	Lots 9 & 10 Blk 4h, Village of Sauk City.	and the contraction and the first and contraction and the contraction of the contraction
	LABANSKY	Jane	Thomas	John Fred Castner, etux Baraboo Federal Savings	W.Deed. 366304	July 1969		-		160 2 <b>52</b>	Pt: NE NE Sec. 21, Tl2N RLE. W 42 ft. Lot 2 & E 7 ft of Lot 3, Blk 3, Wheeler!s	
	LACNY	Bernice R.	Peter A.	and Loan Association	Mortgage		24	1:35	PM	564	Add to City of Baraboo. Pt:NE4 SW4, Sec. 34, T12N R6E also described as:	· · ·
	LaMASNEY, Etal		Patricia Roger	Richard S. Napolitano, etu	W.Deed	1969 July	24	2:20	PM	445	Lot 1 prelim.plat Westdayl Sub to Vil.West Baraboo	A fine contributed manner for the Minister Consepted Minister Consepted Minister
	LAUVER, Ptff.	Janette L.		Floyd E. Lauver, Dfdt.	366346 Judgment	July	29	8:55	AM	35 <b>1</b> 474	Pt: Lots 2 & 4 Blk 6, Orig. Plat Prairie du Sac.	
	LATKOWSKI	Edward	Leona	William B. Bettin, etux	W.Deed ·	1969 Aug. 1969	8	11:00	AM		Pt: NW4 NW4 Sec. 21, T12N R6E; Pt: SW4 SW4 16-12-6.	· · · · · · · · · · · · · · · · · · ·
-	LA PLANT, Etal	Guy	Laura	Ed Herbst, etux	366528 Asgmt Lease	Aug.		8:30	AM	351 630	Apartment 13, Building J of Bluffview Courts.	
	LAYTON	Alvin	Marian	The Farmers State Bank of Spring Green	366700 Mortgage	1969 Aug.	25	8:00	AM	253 143	Pt: N- N N Sec. 35, T9N R3E.	
	LANGER	John M.		Baraboo National Bank	366750	1969 Aug.				253		_
	LANIGAN	Alice M.		Harry S. Richards	366879	1969 Sept.	ĺ			352	Part SE N Sec. 35, Tl2N, ROE; Lot 3, Block 1, Hill's Addition, Village of Spring Green.	
	•	Clara B.	-		366943	1969				352	N's Lot 2, except 31 ft off E side of N's Lot 2,	
š ·	LAHEY	Agnes E.		Richard D. Hardy, etux.	W.Deed 366995	1969		8:30 		352	Blk 21, Reedsburg, etc.	
) ) )	LAUDON	Florence S.	Lowell R. Rosemary	Bill E. Shepherd, etal	W.Deed 367033 Mortgage	Sept 1969 Sept		8:30			Lot 3, Certified Survey 9, being Pt: NE NE 18-8-3,	,
	LA ROWE	· · · · · · · · · · · · · · · · · · ·	Myron E.	Martin Steckelberg ,	367111	1969				253	Land in Lot 1 Blk 7, Titus Add., City of Reedsburg.	
a strain or	Lamarche	Edna M.	William H. Louise Walker	Baraboo National Bank.	Mortgage 367141_	Sept.	1	10:110	MA	413 352	Part Swing NEing Sec. 2, TllN, R6E.  Lot 7, All-Brite View Sub. in Swing SEing Sec. 3, TlCN	
	LAMOND			Bernard J. Baltes, etux	W.Deed 367291	Зер 1969		8:35	AM	428	R7E	Unicidentic and record to a second of Spanish and the Control of t
	LADD	Alfie D.	Viola M.	Al Brickl, etal	W.Deed.	Sept	. 30	4:15	PM	587 352	NW 1 NW 4 W of hwy 32-9-5; SW 1 NW 4 32-9-5 NW 1 NE 4 31-9-9 Pt Lots 1,2, Blk 6, Vil. Prairie du Sac; Part Lot	
; . 	LAUVER	Floyd E.	•	Duane E. Millard, etal	367314 Q.C.Deed 367341	0ct.		11:00	AM	60 <u>1</u> 1 352	2 Blk 6; ETC	Talendaria de la composición dela composición de la composición de la composición de la composición dela composición de la composición de la composición dela composición dela composición de la composición de la composición dela composición de la composición dela composición dela composición dela composición dela composición dela composición dela compos
-	LAMPERTY	Alfred R. Genevieve	Patricia E.	Michael Chumachenko, etux	W.Deed 367371	Oct. 1969	6_	10:0	АМ	616 352	Pt:NE <sup>1</sup> 4 NE <sup>1</sup> 4, Sec. 20, TIIN R7E.	
		Edward L		John M. Horn, etux	W.Deed 367442	Oct.	8	9:15	. AN	67.9	N's SW 4 Sec. 15, T13N R2E.	
	LAUGHNAN, Estate	•	(Mrs) Lillian	A. Don F. Laughnan, etal	W-Cert.Pro.	li .	4	11:2	OAM	1 1	Lots 9 & 10 Blk 44, Village of Sauk City	
	LASCHINSKI, Estate	•		Mildred I. Wurster	367618- Cert.of Ter 367617		1	11:30	MA K	353 137	See record.	
	LARSEN	Evelyn B.	Lucille Norman	Curran C. McConville, etux The Farmers State Bank of	W.Deed	0ct. 1969	28	11:19	AM		Lot 45 First Add to Lazy Acres Sub. Town of Merrimac.	
		Ernest H.		Spring Green .	Mortgage	Nov. 1969	5	11:00	AM		Pt: SE4 Frac NW4 Sec.18, all T9N R4E.	
	LADD, Etal	Douglas N. Bernadette	Winifred A.	Gen. Telephone Co. of Wis.	367640 Esmt. 367865	Nov. 1969	12	8:90	MA	353 345 353	S SE lying S of road, 31-; SWSW 32-10-3; NWNE 6-9-	3;
	LARKIN	Frank Alfred	Patricia	Bruce C. Lindgren, etux	W.Deed 367916		12	3:50	PM	371 353	Part SELSW14; Part SW4SE14 Sec. 36, Tl2N, R6E;	
	LAMBERTY, Etal	Julia	Roman	Florian Lamberty	W. Deed	Nov.	18	9:20	AM	406 353	Block 9, Turner & Grubb's Addition, Village of Sauk Lots 1 through 16, inc., Block 9, Turner & Grubb's	
	LAMBERTY, Estate	Hattie M.	Theresia	Florian Lamberty, Etal	F. Jdt. 368113	1	25	4:45	PM	512	Add-Vil. Sauk City; E E E 3/4 W NE 14-9-6w/except. Township of Delton.	- C FA SAME A SCHOOL OF SAME COME SAME SAME SAME SAME SAME SAME SAME SA
	LANDRY	H. J.		Kenneth W. Hanson, etux	W.Deed	Dec.	5	8:30	AM		Lot 20, First Add to Hiawatha at the Dells,	
¥ 	LAIRD, Estate		Richard M. Patricia A.	Patricia B. Laird, and In Trust.	368434 F.Jdt. 368574	1970 Jan.	6	8:30	MA		NE SW 10-11-7; NW SW SE Sec. 28-11-5; NE NE SEC. 24-11-5; SENW 23-11-5; NWNE 31-11-6;	
	LaMasney, etal		Roger	Lee C. Hoppe, etux	W.Deed.	Jan.	16	2:10	PM		Pt: Nw NE NE Sec. 35, 12-6.	1
	LA BROSSE	Duvlayne B.	Patricia L.	Veterans Affairs, by Ad.	H., 4 4 .	1970 Feb.	2	1:30	PM		Part SW4 NW4 Sec. 33, Tl2N, R5E;	
**************************************	LAUKANT	Goldie	Max G.	City of Reedsburg	368796 W.Deed	1970 Feb.	10	2:30	PM	354	SWA NEA Sec. 14, Tl2N RLE except W 450 ft.	
4	LAWRENCE	Claude R.	<del></del>	Gen. Telephone Co. of Wis.		1970 Feb.		8:30	MA		Part Swasel Sec. 22, Tl2N, R3E; Town of Ironton.	
	Lamasney	,	Patricia A. Roger A.	Baraboo Federal Savings and Loan Association	368963 Mortgage	1970 Feb.	26	3:20	MA	255 <b>133</b>	Pt: NW Sec. 36-12-6	and the second s
	Lagrassa	The second secon	Patricia Thomas A.	The Baraboo National Bank	369004 Mortgage	1970 Mar.		1:30	РМ		Pt: Blk 3 Jackson's Sub to City-Baraboo; Pt: NE%_SW 36-12-6	S CONTRACTOR CONTRACTO
100	the transfer of the same	l et al	<i>i j </i>	ll .	11	<u>[1</u>	!	1		l .		

DOCATE NAME BY REFERENCE TO KEYTABLE IN FRONT OF THIS SECTION.

	FAULTLESS RECORD INDEX	RANTOR	1	GRANTEE	1. NO. OF INSTRUMENT	DATE	OF RE	ECEPTION	<u> </u>	1. BOOK	DESCRIPTION OF LANDS
	SURNAME	GIVEN NAMES A TO K	GIVEN NAMES L TO Z	ONANTEL	2. KIND OF INSTRUMENT		DAY	HOUR	PART OF DAY	2. PAGE	DESCRIPTION OF LANDS
	LANGDON	Ezra	Lenore M.	Lin Downing, etux	369199 W.Deed	1970 Mar.		9:00	AM		Part NE SW Sec. 9, Tl3N, R3E;
	LAWRENCE, Etal	Arthur Ella Hewitt		Gordon W. Hodgson, etux	_369540 W.Deed	1970 Apr.				_355 428	of <sup>L</sup> yons. Lot 6, <sup>B</sup> lk 6, <sup>V</sup> illage of West <sup>B</sup> araboo,formerly Village
·	LANGDON, Estate	Dewey		Delta Langdon	Jdgmt.S.Set	1970 Apr.	14	10:25	AM	.355 462	NE SE & E NW SE SE Sec. 7 & N SW SW Sec. 8-11-3
	IARKIN	Evelyn H. Harold W.		Wayne S. Edwards, etux	36960l <sub>1</sub> W. Deed	1970 Apr.		10:45		355	Lot 10 Block 3 Cases' Subdivision City of Baraboo.
•	LAMONT		Viola M. Lyell	Gen. Telephone Co. of Wis.	Easement		22	8:30	AH		Pt: S's SW'4 Sec. 29, T9N, R4E.
	LANGDON	Delta		Robert C. Meyer, etux	369776 W. Deed		22	4: 35	РМ	Q5T	NE4 SE4, E4 NW4 SE4 Sec. 7, N2 SW4 Sec. 8, Tlln, R3E.
	LAYTON	Alvin	Marian	Bank of Spring Green	369792 Mortgage		23	10:00	AW	11	Part: N No NW Sec. 35, T9N, R3E.
	LARIDAEN	Charles		Edward Harold Laridaen	369859 Q.C.Deed		28	10:35	ΑМ		Assessor's Lot 278 exc S 8 rd. Assessors Plat/
	LARIDAEN	Charles 😅		James Vincent Laridaen	369860 Q.C.Deed	1970 Apr.	28	10:35	AM.	355 711	Assessor's Lot 279, Assessors Plat, City of Reedsburg
	LARSON	Trene A.	Lars_	The Baraboo National Bank	1,7		5	1:20	CM		Lot 22, Hein's Add toCity of Baraboo
	LABANSKY	Jane	Thomas	Dean Labansky, etal	369989 WBbrantyDee		6	8:30	/M	131 256	Pt: NEW NEW Sec. 121, Ti2NoRLE in lieut 13 arcs/
	LANDRY	н. ј.		Allen Denman General Telephone Company	370164 Satn 370284	1970 May- 1970	- 19	2:20	PM	_256 11 356	Volume 172 of Mortgages on page 518.
	LAYTON	Alvin	Marion	General Telephone Company of Wisconsin	Easement	1970 May 2 1970	26 .	8:30	. AM	356 391 356	Pt: NE4NW4 Sec.35, T9N R3E, town of Spring Green. SE4SE4 SEC. 22 & NE4 NE4 Sec. 27 Tl3N, R2E. E2NW4
	LABANSKY, Estate	Joseph		Blanche Labansky	Jdgmt.Sum.Se 370392		2	11:45	AM	522	SEASEA SEC. 22 & NEA NEA Sec. 27 T13N, R2E. E-SNMA SEA; E-SNEASEA Sec. 22, T13N, R2E, W-SNESE Sec. 27-13-2.  NWA NWA Sec. 3; NEA NEA SEC. 4 T13N, R4E. also
	LAESEKE .	Jean	Louis S.	The Reedsburg Bank	Mortgage	June	2	8:30	AM	165	land in Juneau Co.
	Lamasney	Kathleen C.	Ronald G.	Baraboo Federal Savings and Loan Association	370487 Mortgage	1970 June	5	3:15 F	PM	256 230 256	Lot 4, Blk 1 Peck's Add to City of Baraboo
	LABAK	Casimir	Maria	Gust Leakakos		1970 June 1970	12	2:40	PM	256 282 356	Lot 27, Hiawatha Sub. at Dells; Pt: Lot 28  Hiawatha Sub. at Dells, etc.  Lots 6, 7, 8, 17, and the east 2 of Lot 9 Block
	LA DUE	Evelyn Harold L.	Track 77	Edward J. Rapee	L. Contract	June :	12	1:45	PM	679	42 Village of Delton. Lots 1,2, 4 through 12 Block 14, Lots 3, 4, 5,
1	LaMAR, Etal		Vernon F.	Riversedge, Enterprises, I	nc. W.Deed	June		2:40	l	696	Block 15 Village of Dell Creek.
	LaMAR,	Jane E.	Vernon, F.	Riversedge, Enterprises, In	c. W. Deed		15	2:40 I	PM	- 256	Pt: Lots 1 & 2; Lots 6, 7, 8, Blk. 15, Orig. Plat Vil. Dell Creek. Lot 3 Blk. 14 Vil. Dell Creek.
		John J.		l	-370690	1970 June 1970	1		1	360	Pt:Lots 1 & 2 Blk 1 Dwinnell's Add to City-Reedsburg. Harvestore structure and pole shed's located on the
	LARSEN	Howard C.	Lynden L.	of Baratoo Production Credit Associat The Production Credit	ion Fin.St.	July :	1	1:40	PM II.		N≥ Sec. 5, T13N, R7E.
<del>.</del>	LARSEN	Howard C.	Lynden L.		Mortgage 370775	July	1	1:40		433	Nz Sw4; Pt: SE4 Nw4 Sec. 5, Tl2N, R7E, etc. Lot 9 Schoolview Sub. Village of Sauk City, Being Pt:
	LAUBMEIER		i :		370775 Mortgage 370837	1970 July 1970	. 1	2:10	РМ	435 357	WE SE SE SW SW Sub. VIII age of Sauk City, Being Pt: WE SE SW Sec. 1 T9N, R6E.  Lots 9, 10, 11, Block 9; Pt: Outlot 6 Village of
	Larowe	Evelyn B.	Myron E.	Hankscraft, Inc.	Affidavit 370986	July 1970	6	8:55	AN	171	LaValle. Pt: NE NW Sec. 27, Tl3N, R3E, etc.
	LASEMAN	Ernest H.		Harry Gordon Brown, etal General Telephone Company	W.Deed 371311	July 1970	.14	4:10	PM		SW4 SW4 Sec. 7 T9N RLE.Pt: NEANW4 Sec.18, T9N RLE.
	LAWRENCE -	Claude R.	Leone E.	of Wisconsin	Easement 371336	#ug. 1970	7.	8:30	-	599 257	Was SE sec. 22, Tl2N, R3E, Town of Ironton, Pt. Was of E 76 rods Sa Na NE Ne 21-12-4 w/except.
	LABANSKY, Etal	Dean Evelyn		Farmers & PerchantsBank.		Aug. 1	10	8:30	. AM	57	Wg Pt: Ng NE4 NE4 21-12-4, etc. Lots 14,15, 16 & 17 of Blk 35, Village of Lake
	La DUE	Harold L.		The Baraboo National Bank	Mortgage 371628	Aug. 1970		2:45	li li	187	Delton, etc.
-	IARRABEE	Evelyn B.	Marion	Betty Page	0ath 371626	Aug. 1970	) [	2:30		358	Appointment and Oath - See Record. Pt: NE' NW Sec. 18; Pt: NW NE' all with exceptions
	LASEMAN	Ernest H. Bonadean		Robert L. Neuheisel	W. Deed 371690	Aug. 1970	26	1:40	i i	158 358	Sec.18, T9N, RLE.
	LABANSKY	Dean Dean		Clinton S. Churchill, etux	W. Deed 371880	Aug. 1	31	8:00	ij	21.2 358	t: Assessor's Lots 11 and 12, City of Reedsburg.
	LaBANSKY, Est. by Ad	m. Christena		Leo James LaBansky	Adm. Deed	Sept.		8:30	- 1	360 358	SE NW SE SE SE SE. 35, SW SW Sec. 36, T13N, R2E. Lot 2 Cert. Survey No. 11 recorded in Vol.1 Cert. Sur
The second section of the second section is a second section of the second section in the second section is a second section of the second section in the second section is a second section of the second section in the second section is a second section of the second section in the second section is a second section of the second section is a second section of the second section is a second section in the second section is a second section in the second section is a second section in the second section is a second section in the second section is a second section in the second section is a second section in the second section is a second section in the second section is a second section in the second section is a second section in the second section is a second section in the second section is a second section in the second section is a second section in the second section is a second section in the second section is a second section in the second section is a second section in the second section is a second section in the second section is a second section in the second section is a second section in the section is a section in the second section in the section is a section in the section in the section is a section in the section in the section is a section in the section in the section is a section in the section in the section in the section is a section in the section in the section in the section is a section in the section in the section in the section is a section in the section in the section in the section is a section in the section in the section in the section is a section in the section				LaVane R. Anding, etux Reedsburg	W.Deed 372251	Sept. 1970				1,55 257	page 11; Pt:NE4NE4 Sec. 18, T8N R3E. Pt: St Nt NE4 NE4 Sec.21-12-4. Pt: Nt NE4 NE4
		Dean	,	Farmers & Merchants Bank,	Mortgage 372319	0ct. 1970	6	8:30	ΔМ	689 358	Sec. 21-12-4.  Lot 4, Cert. Survey 8, Pt: NEW NEW Sec. 18 & NW NW
*	, , , , , , , , , , , , , , , , , , , ,	Florence S.		ClarenceH. Lewison, etux	W.Deed	Oct.				. 710	Sec.17, T8N R3E; Pt: NE NE Sec.18 Pt: NW NW Sec.17  Lot 7, Block 31, City of Baraboo, formerly Adams,
*****	LARSON	Fredrick&C.		The Baraboo National Bank State of Wisconsin	372567	1970 Oct. 1970		1		258	except the East 10 feet thereof.  Lot 7, Block 31, City of Baraboo, formerly Adams,
	LARSON	Fredrick C.		Department of Veterans Affa	irs Mortgage	e Oct.		2:30	1	177	except East 10 feet thereof.
	•	Anna M.		1	Cert.Term. 373041	Dec.	l	10:50	l l	258	Pt: NW4 NW4 Sec. 18, T8N R4E Vil. of Spring Green.
	LADRON	George A.	Virginia M. Norma R.	Howard Heller, etux Homemaker's Finance	Mortgage 373053	Dec. 1970		8:30		542 258	Pt: SE Sec. 9, Tl2N RLE.
	LANE		LeRoy C.	Service, Incorporated	Mortgage 373239	Dec.		8:30		552 359	Pt: NE A NE Sec. 35, Tl2N, R6E.
· · · · · · · · · · · · · · · · · · ·	·	Arland		Reedsburg Motors, Inc.	Q.C.Deed	Dec.			ΑМ	653	Pt: S'z NWa NE'a, S'z N'z NWa NE'a; Pt:S'z N'z NE'a NE'a 21-12
The state of the s	and the second constant of the second contrac	Jane A.	Thomas	Milton Koenecke Reedsburg		Jan. 1971		.8 <b>:</b> 30-	- ∦.	83 259	Pt: NWA NEA Sec. 22, Tl2N R4E.
		Jane	Thomas	Farmers & Merchants Bank,	Mortgage 373462	Jan. 1971		8:30 A		113 360	Pt: SW4 NW4 & NW4SW4 Sec. 14, T12N R4E.
	LARRABEE		Marion	Karen Kasdorf	0ath 373463	Jan. 1971		3:50	- T.	360	Appointment and Oath - See Record.
•	LARRABEE		Marion Sylvia	Betty Page	0ath 373471	Jan.	İ	3:50	ı	91 90	Appointment and Oath - See Record.  SW SE' NE' SE' SE' Sec. 12; NE' NE' SE' NW
	LAUBME IER		Wilbert	Leon Kindschi	Land_Cont.	Jan.	_8	1:25	PM.	99 .	NE Sec. 13, T9N, RhE; Pt:NM SW4; SW Sec. 7-9-5
11						<u> </u>				- 11	

=	FAULTLESS-REGORD-INDEX	DANTAR		ABLE IN FRONT OF THIS SECTION.	1 :			F655-	.		N. C. MILLER-CO., MILWAUKER-Y-88757
	SURNAME	GIVEN NAMES A TO K	GIVEN NAMES L TO Z	GRANTEE	1. NO. OF INSTRUMENT 2. KIND OF INSTRUMENT	MONTH	OF R	ECEPTIO HOUR	PART OF DAY	1. BOOK 2. PAGE	DESCRIPTION OF LANDS
		Donna J.		Baraboo Federal Savings	373506	1971				259	
	LANTZ	Howard J.		and Loan Association .	Mortgage	4371		2:25	1 1	145	Pt: SE   NE   Sec. 16, T13N, R6E, Village of Lake Delton.  Amended Agreement and Amended Certificate of
	LAABS,General Partner	etal Ervin,		Laabs and Associates . A	m.Agmt.Am.Ce	Jan. 1971	15	8:30	1	. 441	Limited Partnership. See record.
.	LARSEN	Howard ,	Lynden	Association of Baraboo	Fin; St	Feb.	3	2:30	PM		SE'4 West of Hwy. Sec. 5, Tl2N, R7E.
	LAUDON	Florence S	Lowell R.	David B. Hurst, etux	373791 W. Deed	1971 Feb.		8:30	AM	. 360	Iot 2, Certified Survey 9, being Pt: NEANE Sec. 18, T8N, R3E; Pt: NEANE Sec. 18.
	LANZILLO	Ardis C.	Raymond C.	Herbert E. Rex, etux	373799 W. Deed	1971 Feb.	5	1:35	PM	360	Iot 31, First Addition to Sugar Bowl Retreat Sub. in Government Lot 2, Sec. 14, T13N, R6E.
	LAUER, Estate	•	Robert K.	Edna Lauer	_373988 Cert.Term:	1971 Feb.		11:20		360	
	LAESEKE .	Jean	Louis S.	The Reedsburg Bank	_374025 Mortgage	1971 Feb.	·	1:50		259 550	Pt: SW: NE Sec. 1-9-6. Also land in Juneau County. NW: NW: Sec. 3; NE: NE: Sec. 4, T13N RLE
		Bonnie	Hours 5.	State of Wisconsin	374304	1971				360	
	LABANSKY, Etal	Dean		Department of Transportati	374546	Mar. 1971		10:35		361	Undivided 1/9 int in Lot 5 Blk 2 Brown's Add to
	LAFLEUR	er form and open companies on color of	Sheilah	Kevin Brooks General Telephone	W.Deed 374676_	Apr.				361	Village of Baraboo, now City of Baraboo
	LARIDAEN	· · · · · · · · · · · · · · · · · · ·	Louis	Company of Wisconsin	Easement 374791	Apr. 1971	21	8:00	AM	260	t: W-s NE- Sec. 6, Tl2N, RhE, Town of Reedsburg.
	LAUBSCHER	A 14 14 14 14 14 14 14 14 14 14 14 14 14	Verona T.	Michael L. Swanson	Satn. 374918_	Apr. 1971	27	2:25	PM		Volume 249 of Mortgages on page 659.  Was SE Sec. 22 w/except. T12N R3E
	LAWRENCE, Estate	Leone E.		Claude R. Lawrence	Jdgmt Sum S	et.May	5	11:50	AM	449	Pt:NE SE Sec. 22, Tl2. R3E.
	Ladue	Evelyn Harold L.		Edward J. Rapee	Agmt Mod.	May	17	8:00	l fl	.580	Agreement Modifying Land Contract on: Lots 6, 7, 8, 17 and E of Lot 9, Block 42, Village of Delton.
	LADDU .	Jayashree Atul R.		Branigar Lake Properties of Wisconsin, Inc.	375189 Mortgage		21	10:05	AM		Lot 89 Staghorn Addition of Branigar's Dutch
	LANGENHAN, Estate by	Elta M. Exec.		Lem ron Enterprise , Inc.	375519 Exec. Deed	1971 June	8	1:30	PM	362	Lot 6 and N 15 feet of Lot 7, Block 1 Mackeys Fourth Addition City of Reedsburg.
	LA NOCH		Martha M.	Myrtle A. Meyer	375667 W. Deed	1971 June				362	
	Labak	Elizabeth H Frank A.		Kenneth W. Hanson, etal	375781 W. Deed	1971 June			M	362 414	Lot 10, Block 11; South Park Addition City of Reedsburg.  Lots 79 & 80, Mirror Lake Park; being Pt: NEWE   10, 10, 10, 10, 10, 10, 10, 10, 10, 10,
			1.11 1.0 1		375793	1971	- 1			362	State Sec. 31, & Waswa Sec. 32 all Tlon, R3E; Navea
	LADD	Douglas N.	Winifred	Upland Development Corpora	375944_	1971				362	Sec. 6; NW4NW4 Sec. 5; Pt: SE4NE4 Sec. 6; Pt: SW4NW4 Sec. 5-9-3.
.	LABANSKY	Blanche		Stephen E. VanWoert, etu:	W. Deed 376152	July   1971	2	10:45	AM	552 362	SE' SE' Sec. 22 & NE' NE' Sec. 27, all Tl3N, R2E.
-	LAMPMAN .	Frances E.	Maurice H.	Merle Newton	W. Deed 376163	July 1971	13	2:35	P	1 737 261	Pt: SW Sw Sec. 6, T8N, Rue.
	1	Dean		The Reedsburg Bank	Mortgage		14	8:30	AM	720 363	Was Lots 4 & 5 Blk 8, Mott's First Add City of Reedsburg.
` ∥	LAMB, Etal	Anna I.		Chester E. Lamb, Est.	Affidavit	July	명	9:40	AM	31	Affidavit - See Record.
	LAMB, Etal	Anna I.		William M. Simpson	376193 W. Deed	19 <b>7</b> 1 July	15	9:40	AM	363 32	Lot 4, Beich's Addition Bellevue Resort, being Pt: Fraction 1, Sec. 36-11-7
	LAUR	Audrey E.	Robert J.	Branigar Lake Properties Wisconsin, Inc.	of 376231 Mortgage	1971 July	16	8:30	AM		Lot 3 Dutch Hollow Addition of Branigar's Dutch Hollow Lake Sub.
:	LABAK	Barbara Joseph	,	Baraboo Federal Savings and Loan Association	376547	1971 July	- 1	1:55	- 1	.26 <b>2</b> .259	Pt: NW NW Sec. 34, T13N R6E
	LAMB, Etal	Anna I.		William M. Simpson	376558 W. Deed	1971 Aug.		8:30		363	Lot 4, Beich's Addition to Bellevue Resort, being Pt: Frac. 1, Sec. 36-11-7, Town of Merrimac.
	ч				376606	1971				363	
	IA DDENDECKER	Connie R.		Edward T. Choate, etux Baraboo Federal Savings	W. Deed 376711	Aug.	3	10:05	AM 	357 -262	Pt: Frac. 3, Sec. 34, Tl3N, R7E.
	LAUVER	Connie L.	Lonny D.	and Loan Association	Mortgage		9	3:00	PM		Pt: N SW Sec. 35, Tl2N R6E. Mutual Cancellation Agreement.
	LAMPMAN	Frances E. Fotoula	Maurice H.	Cities Service Oil Company	Mut.Cancel. 376746	Aug. 1971	11	8:30	AM		Volume 246 of Deeds on page 524 Easement for a sewer line in NE SE Sec. 9, T13N
	LASKARIS .	Demitrios Dolores W.		City of Wisconsin Dells	Q.C.Deed 377038	Aug. 1971	ᄁ	8:30	M	452	R6E, etc.
		Harvey W. Evelyn	, <b>.</b>	James Mortimer, etux	W.Deed	Aug.	27	1:05	PM.	363 . 643	Pt: NW NW & NE NW Sec. 33, T13N R2E.
	LA, DUE	Harold		Phillip N. Curalli, etux	W.Deerd	1971 Sept	3	3:05	PM		SW4 SW4 Sec.16,T13N R6E Vil.Lake Delton Lots 7 & 8 Blk 11 Dells Manor Unit #1, a part of/
	LADD	Donald A. M Alfie D.	arilyn, Paul I Viola M	Keith H. Rundell, etal	377207 W. Deed		. 7	8:30 A	M	364 62	State State
	ARRABEE	Esther		Lucille Herritz, etal		1971 Sept.	8	3:35	PM	364 126	Outlot number 14 Brown's Add Village now City of Baraboo, etc.
		Karen . Harold F.	Nora	The Federal Land Bank of Saint Paul	377478 Mortgage	1971	i	ĺ		263	SWA SELA; WE SELA; SWA NEA; WA SELA NEA all Sec. 29-T13N R2E.All Blks 12 & 13 Orig Plat Village of Walton
	ANGSTRAAT	Karen K.	Dhala- T	The First National Bank &	377938	1971				263	(Being Pt: SW4 SE4 Sec. 25-12-6)
.		rarell V.	Philip L. Norma	Trust Company of Baraboo Homemakers Finance	378034	1971	.	1:45	- 1	263	Lot 5 Carriage Hills Estates, City of Daraboo
.	LANE	Florence S.	Leroy	Service, Incorporated	378095	1971		8:30	- 1	365	Pt: NEANE Sec. 35, Tl2N R6E  Lot 1 Cert. Survey 9 being Pt: NEA NEA Sec. 18, Ten
	LAUDON	• ' -	Lowell R.	Milford W. Anderson etux	W.Deed 378410	0ct. 1971	.	8:30		365	R3E; Pt: NE4 NE4 Sec. 18, T8N R3E. Lot 20 Block 3, Stanley's Sub. City of Baraboo, etc.
	LANGNER	Becky M.(Gets Evelyn B.	cnman)	Anthony G. Simon, etux	W. Deed 378422	Nov. 1971	4 2	2 <b>:</b> 45 <b>:</b>	M	385 365	
$\parallel$	LASEMAN	Ernest H.		Fred S. Wirtz, etux United States of America	L. Contract	Nov.	5	11:10	AM	701	Pt: NWANE Sec. 18, T9N, RhE, Town of Franklin. crops livestock supplies farm products farm & other equip.etc.
3		John L.	Roger A. Satricia A.	Farmers Home Administration Baraboo Federal Savings	li6730 Fin.St. 378812	1971 Nov. 1971	16	12:20	РМ	LITED	NWA Frac NWA Sec. 3, T13N RAE & NEX Frac NEA Sec. 4, 113N RAE
.   1	A MASNEY	Kathleen C.	Ronald G.	and Loan Association	Mortgage	Nov.	29	1:05	PM	264 489 _366	Lot 3 Blk 1 Peck's Add City of Baraboo Lot 13, Raven Estates a Sub. located in SELVEL
	LAPER		Lois M. Oscar A.	Ray-Van, Inc.	378829 W. Deed	1971 Nov.	30	2:55	PM	33	Sec. 32, & SW4NW4 & NW4SW4 Sec. 33 all Tl2N, R6E.
	LACY, Etal	Josephine F.	Thomas E.	Robert H. Dicks, etal	378879 L.Contract	1971 Dec.	3	9:30 A	м.	366	Wig Nwiz Sec. 25 lying South of Highway; NE Sec. 26 South of Hwy. all T9N, R5E.
	LARSON	lice M.	Lawrence	Steven H. Hamm. etux	378911 W.Deed	1971		3:35		366	Lot 10 & S Lot 11 & N 5 ft W Lot 9 Blk 6 Vil. Spring Green.
	LAESEKE .	Jean	Louis S.	The Reedsburg Bank	379043_	1971 Dec.	.		ı	264	
	LAMBERTY, Estate	Florian	10010 U	Helen Petersen, etal	379249 Fin. Jdgmt.	1971 Dec	28	3:25	РМ	366 391	NWaWa Sec. 3; NEANE Sec. 4, T13N, RhE. Lots 1, 2, & 3 Pt: Lot 4, Blk. 9, Turner & Grubb's Add.
	Section of the sectio				organo	<b>200.</b>		ן כניינ	11	J/ ±	Lots 1, 2, & 3 Pt: Lot 4, Blk. 9, Turner & Grubb's Add. Vil. Sauk City Pt:Lot-4/25, 6, 8 Blk. 9, Turner & Grubb's Add. Vil. Sauk ity, undivided 1/5 int. etc.
18.0			II.	1			- 1	ļ	Jł.	]	, , , , , , , , , , , , , , , , , , ,

	FAULTLESS RECORD INDEX									H. C. MILLER.CO., MILWAUKEE Y-88757
		RANTOR  GIVEN NAMES A TO K	GIVEN NAMES L TO Z	GRANTEE	1. NO. OF INSTRUMENT 2. KIND OF INSTRUMENT	DATE O	1	EPTION HOUR PART OF DAY	1. BOOK 2. PAGE	DESCRIPTION OF LANDS
	LABANSKY	Blanche		Edward A.Sensnovis, etux	379499 W.Deed	1972 Jan.	18 8	8:30 AM	_366 _570	NE SE SE SE SE SEC. 22, TI3N R2E
	LA MARCHE, ESTATE	Edna M.		William H. LaMarche	379958 Cert. Term	1972 Feb. 2	1	10 PM	367 231	Pt: SWANE Se . 2, Tiln, RoE. Also Land in Juneau Co. Lot 3, Certified Survey 8, being Pt: NWANWA Sec. 17,
	LAUDON	Florence S. E. Lynne	Lowell R.	Fred J. Schoepp, Jr., etux	ii	1972 Mar. 1	.3 8	30 AM	266	T8N, R3E; also Pt: NW4NW4 Sec. 17, etc.
	LAWRENCE	Bruce A.		Farmers & Citizens Bank;	Mortgage 380368	Mar. 1972		:35 PM	256 367	Lot 8, Blk 3 Schwarz's Add Village of Sauk City Lot 1, Certified Survey 8, being Pt: NWANWA Sec.
	LAUDON	Florence S. Florence S.	Lowell R.	Marcia M. Harrington  Catherine E. Ahren	380369	Mar. 28 1972 Mar. 28			367	17, T8N, R3E; Pt: NWaNWa Sec. 17  Lot 2, Certified Survey 8, being Pt: NWaNWa Sec.
	LAPER, Etal		Lois M. Oscar A.	Kenneth L. Leathers, etux	380604 W. Deed	1972 Apr. 1		:50 AM	56	17, T8N, R3E; Pt: NWAN Wa Sec. 17 Lot 8 Certified Survey 98 located in SEANE Sec. 32-12-6, Town of Baraboo.
. Company of the contract of t	IAMB	Flora Belle Jerrold E.		The Baraboo National Bank	380732_ Mortgage	1972 Apr. 2		.:50 PM	266_ _522	Pt: NWANE Sec. 35-12-6.
	LAPER		Lois M. Oscar A.	Ray-Van, Inc.	380745 W. Deed 380781	1972 Apr. 2	1 1	:20 PM	368 158 _368_	Lot_21 Raven_Estates, a Sub. located in SEANE Sed. 32 & SWANWA NWASWA Sec. 33 all Tl2N, R6E, Tn Baraboo. Lots_6, 7, 8, and Was Lot_5, Block_1, English's
<u> </u>	LA NŒR	John M.		Leo Bronkalla, etux General Telephone Company	W.Deed 380935	Apr. 2		:40 PM	188	Addition to City of Baraboo, etc.
	LAUKANT	,		of Wisconsin General Telephone Company	Easement	May 2	- 1	8:30 AM	368	Pt: El NW4 Sec. 13, TllN RuE In of Westfield
	LAUKANT LABANSKY, Etal	Janet Dean	Marvin	of Wisconsin Reedsbur Farmers & Merchants Bank,	Easement 380968 Mortgage	1972		8:30 AM :30 AM	_266	Pt: SE'z SE'z SW'z Sec.12, TllN RLE Tn of Westfield Pt: NE'z NE'z SE'z NE'z, SW'z NE'z 21-12-4 Tn of Reedsburg.
	LAPER .	-	Lois M. Oscar A.	Ray-Van, Inc.	381572 W. Deed	1972 May		2:10 PM	368 734	Lot 3, Raven Estates a Sub. in SEANE Sec. 32. & SWANN & MISSE Sec. 33, T12N, R6E, Tn Baraboo.
	LAYTON	Alvin .	Marian		381583 R.E.Sec.Agmt	1972 May		3:30 AM	267 4կ8	Pt: N N NW Sec. 35, T9N R3E
	LARSON	Irene A.	Lars	Jerome H. Peterson, etux Branigar Lake	381665 W.Deed 381908	1972 June 1972	1 3:	30 PM	369 57 267	Lot 22 <sup>H</sup> ein's Add City of Baraboo Lot 135 Staghorn Addition of Branigar's Dutch
	LARIMER	David E.	Miyako	Properties of Wisconsin,	nc. Mortgag 381974 W. Deed	June 1			688	Hollow Lake Sub.
	LAWVER	Iros A.	Virgil E.	Thomas F. Sprecher, etux	382292	1972		L:30 AM	268	Pt: Lots 67 & 68, Warren Park Add. City Baraboo.
	LANSIN IA RSON	James Edward Herman (Form	,	The Baraboo National Bank Reuben Ederer, etux	Mortgage 382442 Satn.	1972		9:50 AM :55 PM	268	Lot 3 Blk 8 that part City of Baraboo, formerly Adams.  Volume 186 of Mortgages on page 250.
		Elaine	Roger	Thomas E. Ziemann, etux	382660 W.Deed	1972 July 1		.0:45 AM	369	Lot 7, Plat of Happy Acres a sub-in SE4-NW4, Sec. 8
	LAUDON		Lowell R.	Jerome D. Kessenich, etw	382774 W. Deed	1972  July   2		30 AM	370 49	Lot 1, Plat of Laudon Flowage, Tn. Spring Green.
·	LANGHUS, Etal		Vera	Edward J. Schulz Branigar Lake Properties	383043	1972 Aug. 1972	3 .8	3:30 AM	370 199 269	Www. Wight we with the second of the Wight Sec. 11, T12N, Rue.  Assessor's Lot 204 we we have a second of the seco
and the second s		Claudine L.	. •	of Wisconsin, Inc.	Mortgage 383304 Q.C. Dead	Aug.		1:50AM D:55 AM	236 370	Lake .Sub •
	LAMBERTY, Etal  LAWRENCE	Alfred B. Blake	Patricia F Rita A.	. Roman Lamberty The First National Bank & Trust Company of Baraboo	Q.C. Dead 383532 Mortage	1972		D:55 AM	269	E's of E3/4 of W's of NE's Sec. 14, T9N, R6E, w/except/
2 1 2 2 1 2 1 2 1 2 2 2 2 2 2 2 2 2 2 2	LABANSKY	Clarence	Velma	State Bank of Cazenovia	383557 Mortgage	1972		30 AM	269.	Pt: SWANWA Sec. 36, Tl2N, R6E, City Baraboo.  NEA SEA N hwy Sec.17, Pt: SEA NWA Sec.17; SE SEA  NEA Sec.17 & Pt:: SWA NEA Sec.17, Tl2N R3E.
the property of the second sec	LAESEKE	John L.	2	United States of America Farmers Home Administration		1072		0:50AM	FILED	Crops, livestock, farm products, farm & other equip. etc. on N'z SE'z & SE'z SE'z; Sec.10 N'z Sz Sec.11,T13NRLE
· · · · · · · · · · · · · · · · · · ·	LANGNER	Charlotte J.	Ted F. Jr.	Branigar Lake Properties of Wisconsin, Inc.	383600	1972 Aug. 2	8 1	.0:15AM	269 598	Lot 511 Netherlands Add Branigar's Dutch Hollow
		Ella Hewitt Joan E.		Homer A. Heslep, etux Branigar Lake Properties	Mortgage -384006 W. Deed -384063	1972 Sept. 1972	14 9	Э:40 AM	270	Lots 11 and 12, Block 6, Village of West Baraboo, formerly Lyons  Lot 364 in Sioux Trails Addition of Branigar's
	LAY	J. Robert	, , , , , , , , , , , , , , , , , , , ,	of Wisconsin, Inc.	Mortgage384153-	Sept. 1972	- 1	11:30 AN	233	Dutch Hollow Lake Sub:
	LARSON	Alice Alice M.	Lawrence	Delbert R. Ferguson, etux Herman H. Lins, etux	W.Deed 38h176	Sept 1972		:30 AM	371	Pt: NWA Sec. 18, T8N RLE, etc. Pt: NWA Sec. 18, T8N, RLE
	LARSON	Bina S. Irving C.		Dora J. Bartow,	384339 Satn•	1972	` [	1:25 AM	270	Volume 113 of Mortgages on page 100 Undivided int. in: WaNE4; E-XW4; SW4W4 Sec. 1, The
	LAABS	Ervin E.		Laabs & Associates	384430 Q.C. Deed	1972	- 1	:15 PM	371 393	Undivided int. in: WanE4; E-MI4; SWAW4 Sec. 1, The TI2N, R7E. Frac. 2 & 3 Sec. 36, T13N, R7E.
	LAABS	Ervin E.		Laabs and Associates	384432 Assign.L.C. 384538	Sept. 2	29 2:	:15 PM		Assigns Vol. 371 of Deeds, on page 394.
	LAUDON		Lowell R.	Paul T. Davenport	W. Deed. 384660_	0ct. 5		:30 AM	449	Lot 2, Plat of Laudon Flowage, Town Spring Green. Pt: Lot10, Pt: Lot 11 etc. all Blk 33, City of
	LAMB, Etal	Jerrold E.		The Baraboo National Bank Linda L. Larson	Mortgage 384732	0ct. 1 1972		:40 AM	720 371	Baraboo formerly known as Adams.
	LAMARCHE	Eugene J.	William H.	Thomas L. LaMarche, etux		0ct. 1 1972 0ct. 17		2:20 PM 2:50 PM	371	Power of Attorney - see record.  Pt: SwanE Sec. 2, Tlln, R6E,
	LaMARCHE	Jo Ann W.	Thomas L.	The Baraboo National Bank	384839 Mortgage .	1972 Oct. 1		2 <b>+</b> 50 PM	271 119	Pt: SWANE Sec. 2, Tlln, R6E.
	Lamarche	Jo Ann W Evelyn	Thomas L.	State of Wisconsin, Depart- Veterans Affairs	Mortgage	1972   Oct.   1   1972	.7   1	.2:50 PI		t: SWANE Sec. 2, TllN, R6E.
- /	Ladue	Harold L.		Harold Eickelmann, etux Empire Credit Company Div		0ct19		):40 AM	-3/1 716 -FILED-	ots 6, 7, 8, 17 & E Lot 9 Blk 42 Vil Lake Delton.  1 Crop Drying Bin with equip. parts & accessories
	LAUKANT	Jerry C.		of Sioux Steel Co	Fin.St. 385188	1972		30 am	271	on NE NW Sec. 13 Twp llN RLE.  Lot 5 Blk 10 Vil of West Baraboo, formerly Lyons.
	LAMPHTEAR  LAMMERT, Etal	Harold C.		The Baraboo National Bank George A. Rozanowski	Mortgage 385598_ Land Cont.	1972		:55 AM :30 AM	_372	Pt: SE <sup>1</sup> 4 SW <sup>1</sup> 4 Sec.15, Tl3N R2E
	LADRON	George A.		The Reedsburg Bank	385758 Mortgage_	1972		8:30 AM	272	Second Add City of Reedsburg. N 76 ft Lot 1 E 4 ft N 76 ft Lot-2 Blk 11 Clark's
· · · · · · · · · · · · · · · · · · ·				_	]			-   -		

DO LOCATE NAME BY REFERENCE TO KEYTABLE IN FRONT OF THIS SECTION.

	(28 <b>-F</b> )	LOCATE NAME BI	REFERENCE TO KETT	ABLE IN FRONT OF THIS SECTION.							N. C. MULEP CO. MUMATIKEE V.98757
	G SURNAME	RANTOR GIVEN NAMES A TO K	GIVEN NAMES L TO Z	GRANTEE	1. NO. OF INSTRUMENT 2. KIND OF INSTRUMENT	H	OF RE	HOUR	PART OF DAY	1. BOOK 2. PAGE	DESCRIPTION OF LANDS
	IAPER, Etal		Lois Oscar	Dean Bretsch, etux	385848 W. Deed	1972 Dec.	1	1:25	PM		ots 3 & 4 Certified Survey No. 99.
	LAYTON	Alvin	Marian	Bank of Spring Green	386081 Mortgage	1972 Dec.	12	10:45	AM		Pt:N½ NW4 Sec.35, T9N R3E
	LAMPHIEAR		Sandra L.	Lynn A. Lamphiear	3861,57_ Q. C. Deed	Jan.		2:35			Lot 61, Warren Park City of Baraboo
	IABAK	Casimir	Maria	Bank of Wisconsin Dells	386550_ Mortgage	1973 Jan.					Lot 27 and Pt: Lot 28. Hiawatha Sub. at Dells. Lots
	IA UKANT	Goldie .	Max G.	Richard Laukant, etux	386604_ Land Contra	1973 ct Jan	. 12	8:30	AM	373 353	Włswaseł; Nwaseł; Elskawaswa & Selaswa Sec. 24; Pt. Włswa Sec. 24; Pt. Włswa Sec. 24; Pt. Selawa Sec. 24-12-4.etc.
	LABANSKY	Clarence	Velma	Edward Kraemer & Sons, Inc.	38681,7	1973 Jan.			ı	. 373 (	Vol. 366 on page 505) Vol. 287 page 183. W M M M M M M M M M M M M M M M M M M
	Larowe		Rosemary Myron E.	The Reedsburg Bank	387.094			11:15		273	Land in Lot 1, Blk. 7, Titus: Add. City Reedsburg.
	IA BANSKY	Clarence	Velma	The Sauk Corporation	Mortgage 387231 W. Deed	1973 Feb.				374	Want Sec. 16; & Pt: NEasea; & Sanea Sec. 17;
	LAMBERTY, Etal	Former Judith (Markle	ly	Lawrence I. Marklein, etux	387391	1973 Mar.		1:20		374	SW4 SE4; SE4 SW4; NW4 SW4 Sec. 35, T10N, R4E; N2 NW4 NE4 Sec. 2, T9N, R4E, etc.
	LAMMERT, Etal	Harold C.		John B. Leonard, etux	387504 W. Deed	1973 Mar.		8:30		374	
•	LAMMERS:	Judy D.	Richard L.	First Federal Savings &	_387889	1973		9:35		274	Lot 5, Gruber's Grove, Town of Sumpter.
		oudy De	Redonna	Loan Assin. of Madison State Bank of Wonewoc	Mortgage 388095 Mortgage	1973		9:15		274	Pt: Wanela Sec. 8-13-2; Elanela Sec. 8, Tl3N, R2E.
	LANKEY		Richard Jr. Sharon A.		388179			10:10		2714 1714	Lot 9 Assessor's Plat of Village of Prairie du
٠	LAWTON	,	Patricia A.	Bank of Prairie du Sac Baraboo Federal Savings	Cons.Mtg. 388321	1973				274	Sac w/except.
	LA MASNEY	Kathleen C.	1	& Loan Association	Mortgage	1973		4:00		581 274	Lot 2, Block 1, Peck's Add. City Baraboo. Pt: SW Sec. 11, T12N, RuE being Lot 223 Assessor's
	LAUKANT	George	Lucille	The Reedsburg Bank	ons. mtg.	Apr.		10:05		612	Plat City Reedsburg.
	LA MASNEY, Estate			Walter M. LaMasney	388484 Cert. Term. 388489	1973		2:25		375	Lot 11, Blk. 1, Wallace's Add. City Baraboo.
	LANDSINGER		Nora Yvette C.	Albert D. Rathman, etux United States of America	Q.C. Deed	May	1	2:55	PM	,	Pt: SwaNwa Sec. 28, Tl3N, R2E. Crops, Livestock, farm prod. equip, supplies, inv. etc.
	LARSON	17	Lars F.	Farmers Home Administration	Fin. St. 388584	1973 May 1973	3.8	3:30	AM	FILED 5	SELSEL Sec. 4 & Pt: SWASWA Sec. 3, T13N, R2E
	LASEMAN, Ptffs.	Evelyn B. Ernest H.	Selma	Fred S. Wirtz, etux, Dfdt	s. Lis Pens.	May	4   <del>1</del>	11:15	AM	247 275	Pt: NW NE Sec. 18, T9N, RuE, Twn. Franklin.
	LaMAR		Roland	Vernon F. LaMar, etux	388671 Part.Rel.		9	4:10		88	Blk. 11 & E's Lots 1 & 2 w/except. Orig. Plat Vil. Dell Creek, etc.  N 76 ft of Lot 1, and E 4 ft of N 76 ft Lot 2, Block
	LADRON	George	Virginia	Gladys Kapelke	388673 W. eed	1973 May	10	8:50	AN		11 Clark's Seconda Add. City Reedsburg.
	LAPER		Lois M. Oscar A.	Ray-Van, Inc.	388964 W. Deed.	1973 May	23	12:35	PM	375 551 375	All of Lot 16 in Plat of Raven Estates, a Sub.located in SEA NEA Sec.32 & SWANWA & NWASWA Sec.33, T12N, R6E, Town Baraboo.
	IACY, etal	Josephine F.	Thomas E.	Robert H. Dicks, etal	389016		29	8:30	AM	575	Pt. Swanea, Sec. 26, T9N, R5E.
	Labansky	Daniel Jon		Farmers & Merchants Bank	389145 Mortgage	1973 June	4	10:10	   A	275 1 494	Pt: Wane a Sec. 31, Tl2N, R5E.
) ; \	LaMAR		Selma M. Roland F.	Vernon F. LaMar, etux	389150 L.Contr.	1973 June	4	11:15	AM	375 671	Pt: E-NE- Sec. 3, Tl2N, R6E
	LADRON	George A.	Virginia M.	The Reedsburg Bank	389237 Mortgage	1973 June	7	10:15	AM	275 566	Lot 2, Block 6, Ellinwood and Stone's Addition to City of Reedsburg.
i James	LANGER	Katherine H.		John M. Langer	389338_ Power Atty.	1973 June				376	Pt. SW-NE-2, Sec. 35, T12N, R6E.
, 	LANGER by Atty. in F	,	• • •	John A. Hoppe, etal	389339 W. Deed	1973 June		· [	i i	376	Pt. SW4NE4, Sec. 35, T12N, R6E.
9	IAMPHIEAR				389434	1973			İ	376	Lot 61, Warren Park, City of Baraboo.
	IAKY	Ethel	Leo	J. Adrian Pfeiffer, etux Thomas L. Adelman, etux	W. Deed 389484 W. Deed	1973 June	19	3:45 10:2	H	376	Pt: Outlot 114 Assessor's Plat City Reedsburg in SW4NW4 Sec. 10, T12N, R4E.
;	LARSON	Cynthia Curtis		Sherman Larson, etux	389768	1973		3:25		276	Lot 5, Lubec Meadows, located in SEANWA, Sec. 1, T9N, R6E, Village of Prairie du Sac.
	LATALLA	Joanne L. Gregory J.		The Baraboo National Bank	Mortgage 389901 Mortgage	1973	3	8:15	1	276	Lot 3, Indian Trail Parkway Sub.
	, , , , , , , , , , , , , , , , , , , ,		Toute	France Tools Tools Dog	390097	1973				376	$NW_{\frac{1}{4}}^{\frac{1}{4}}NW_{\frac{1}{4}}^{\frac{1}{4}}$ Sec. 4 all Tl3N, R4E,
,	LAESEKE, Ptff.	7 T-	Louis S.	Emma Jean Laeseke, Dfd	390134	1973	}			638 376	also Land in Juneau Co. $NW_{\overline{4}}^{1}NW_{\overline{4}}^{1}$ Sec. 3 & $NE_{\overline{4}}^{1}NE_{\overline{4}}^{1}$ Sec. 4, Tl3N, R4E
	LAESEKE	Emma Jean	•	John L. Laeseke	Q.C. Deed 390165	1973		8:30	- 1	376	
	LAUTERBACH	Carol J.		Shay Ray Enterprises, Inc.	390299	1973		l	-	691 276	Pt: NE SW Sec. 16, T13N, R6E.  Lots 3 and 4, W of Lot 2, Block 8, Original Plat.
	LAMPHIEAR		Iynn	The Baraboo National Bank	Mortgage 390700	<b>July</b> 197	3 I	1	- 1	377	Village of West Baraboo, formerly Lyons.  Town Reedsburg.
	LAUKANT	Goldie	Max	Cityof Reedsburg	L.Contract 390701 W. Deed	Aug. 1973 Aug		-	AM	377	Pt: $NW_{\overline{\mu}}^{1}NW_{\overline{\mu}}^{1}$ , $SW_{\overline{\mu}}^{1}NW_{\overline{\mu}}^{1}$ $SE_{\overline{\mu}}^{1}NW_{\overline{\mu}}^{1}$ & $SW_{\overline{\mu}}^{1}NE_{\overline{\mu}}^{1}$ Sec. 14, Tl2N, R4E/
	LAUKANT	Goldie	Max Ronald G. Patricia A.	City of Reedsburg Baraboo Federal Savings	390806	197	}	8:30	ll l	277	Lot 2 Block 1, Peck's Add/ City of Baraboo.
	LeMASNEY	Kathleen C .	Patricia A. Roger A. Sylvia	and Loan Association	Mortgage 390976	1973		11:15	i		Lot 3, Block 1, Peck's Add. City Baraboo.
	LAUBMEIER		Wilbert	Ronald Laubmeier	W. Deed 390977	Aug. 1973				377	Pt:NWa Swa Sec.12, T9N, RuE, Town of Troy.
	LAUBMEIER :		Ronald	Clarence F. Volz	L.Contract	Aug. 1973		.	- 1	377 534 377	Pt:NW4 Sw4 Sec.12, T9N, RhE, Town of Troy. An undivided 1/7 int. of an undivided 13/42 int. in
	LAUX	• .	Robert	James A. Hulberg, etux	W. Deed 391167	Aug. 1973			- 1	377	Pt. SanElaSwa, Sec. 19, Tl2N, Rue.
	, <b>LAW</b>	Agnes E.	Tracy E.	Vernone E. Mitchell, et	391335	1973		j		649 3 <b>7</b> 8	Pt: SET Sec. 26, TIIN, R3E  NWANWA, Sec. 3; NEANE Sec. 4, 211 TI3N, R4E. Vol. 322
	LAESEKE	Emma Jean		Emma Jean Laeseke	Affidavit 391339	1973		•	- 1	378	page488, Vol. 356, page509, Vol. 376, page638&676.
-	LAESEKE	Emma Jean Emma Jean		John L. Laeseke United States of America	Q.C.Deed 391340	Sept. 1973				277 613	Sec.4, all Tl3N, RiE. (Juneau Co.) (SWASWA, Sec.34, Tlin, RhE.) NWANWA, Sec.3 and NEANEA.
" ""	IA ESEKE	John L.	Victoria	Farmers Home Administrati	on Mtg. 391460	Sept. 1973				277	Sec.4, all TI3N, RhE. (Juneau Co.)
	LANE, etal		Scott	The Baraboo National Bank		Sept.	20	3:40	PM		E 1/3, Outlot 3, Vill. Litchfield, now City Baraboo.
	•	,		1	2	и. І	. 1	. 1	11		# # # # # # # # # # # # # # # # # # #

H.C. Miller Company	Milwaukee, Wisconsin	- :

FAULTLESS RECORD INDEX	GRANTOR	,—————————————————————————————————————	GRANTEE	1. NO. OF INSTRUMENT	T [	OF P	RECEPTION	,II 1	1. воок	DESCRIPTION OF LANDS
SURNAME	GIVEN NAMES A TO K	GIVEN NAMES L TO Z	GRANIEL	2. KIND OF INSTRUMENT	8 1	DAY	HOUR PA	PART 2 OF DAY	2. PAGE	DESCRIPTION S. L
LAUGHERY		Norma J. Larry L.	Bank of Spring Green	3914 <b>7</b> 2 Mortgage 391611	1973 Sept. 2	21	8:30 A	AM	277 730 378	Pt. SE4, Sec. 2, T8N, R3E. Unidivided 1/7 of undivided 13/42/int. in: Pt:
LAUX		Robert	James A. Hulberg, etux	W. Deed	1973 Oct. 1	1	8:30 A	MA	216	NE <sub>4</sub> SW <sub>4</sub> Sec. 19, T12N, R4E.
LAUKANT	George F.	Lucille E.	The Reedsburg Bank	391794 Mortgage 392050	1973 Oct.	. 8	10:15	AM_	278 205 378	Pt: NWLNWL Sec. 14, Tl2N, R4E. ENDEDNELNEL S
LANDSINGER, Estate	August W. Flora B.		Bernice Landsinger	392050 Ord.Sum.Set 392276		23	10:15	AN ز	378 533 278	Pt: $NW_{\perp}^{1}NW_{\parallel}^{1}$ Sec. 14, T12N, R4E. Pt: $SE_{\perp}^{1}SE_{\perp}^{1}SE_{\perp}^{1}$ Sec. 29, T13N, R2E; $E_{2}^{1}N_{2}^{1}E_{2}^{1}NE_{\perp}^{1}NE_{\perp}^{1}$ Sec. 14, T12N, R2E; $E_{2}^{1}N_{2}^{1}E_{2}^{1}NE_{\perp}^{1}NE_{\perp}^{1}$ Sec. 28, T13N, R2E; $W_{2}^{1}SW_{\perp}^{1}SW_{\perp}^{1}$ Pt: $NE_{\perp}^{1}SW_{\perp}^{1}SW_{\perp}^{1}$ Sec. 28, T13N
LAMB, Etal	Flora B. Jerrold E.	I II	Farmers & Citizens Bank	392276 Mortgage 392338	0et.	31	3:15		278 556 278	Lot 9 Blk 33, City Baraboo form Adams w/except.
LA_BANSKY	Ella		Allen Recob, etux	392338 Mortgage 392378	Nov.	. 5	8:45	MA	278 619 378	Lots 3 & 4 Blk 6, Vil Cazenovia - Richland Co
LAWRENCE	Claude		Willard H. Thies, etux	W. Deed	Nov.	6	10:15	, AM	378 1 748 379	Pt: NELSEL Sec. 22-12-3.
LAWRENCE	Claude R.		B. Blake Lawrence	392417 Option 392441	1973	73	10:45 A		379	$NE_{\mu}^{1}NE_{\mu}^{1}$ Sec. 21, Tl2N, R3E.
LANSIN	James Edward	rd Theresa N	M. Patrick J. Schultz, etu		Nov. 1973	8	2:55 I		379	Lot 3, Blk 8, City Baraboo form. Adams.
aBROSSE	DuWayne B.	Patricia L.	Roger W. Berndt, etux	W. Deed	Nov.	14	11:00	AM	99	Pt: $SW_{4}^{1}NW_{4}^{1}$ Sec. 33, Tl2N, R5E.
LAYTON	J. Rozann Donald J. Carolyn J.	ļ!	Bank of Spring Green	392871 Cons. R.E. Sec. Agmt.	1973 Dec.	6_	8:30 A	AM .	279 267 379	Pt: NW1 NW1 Sec. 18-8-4
LABANSKY (* Transky	Donovan F.		Norman L. Ahlstrom, etux	and the second section of the second	1973 Dec.	7	8:30	АМ		Lot 3 Schiefelbein Add. City Reedsburg. being Pt: SE <sup>1</sup> <sub>4</sub> SW <sup>1</sup> <sub>4</sub> Sec. 9-12-4.
LANGSTRAAT , MODERN		Philip L.	The Philip L. Langstraat Family Estate(A Trust) eta		ist Jan	2	9:22	_ AM	379 743	Declaration of Trust - See Record.  See Recor
ADD, Etal		Paul L.	Ladd's Color Center	393228 Cert.	1974 Jan. 2	e I	3:50 I	PM	15 115	See Recor Certificate of Formation of Limited Partnership
	Carolyn J. Donovan F.		Norman L. Ahlstrom, etux	393351 W.Deed	1974 Jan.	10	8:30	MA	380 113 38	9-1 Lot 3. Schiefelbein Add. City Reedsburg, pt.SE Lot 4 and All Lot 5 Blk 1, Miller's Add.
ANDSINGER	Bernice	at the state of th	Earl M. Landsinger, etu	393407 ux W. Deed	Jan.	15	10:45	5_AM	152	Village of Valton.
ARSEN	Howard		AgriStor Credit Corp.	63299 Fin. St.	1974 Jan. 1	15	9:52		FILED	20' Goliath Harvestore Unloader on $NW_{4}^{1}NE_{4}^{1}$ Sec. 8, Tl2N, R7E
LARSEN		Leif	George Manteufel	Q.C.Deed	1974 Jan.	7421			380 201	
LAWRENSON	Genevieve C.		Gerald Bernet	393573 Affidavit		29	11:28	AM		Lot 5 & 6 Blk 3 Vil. Lyons now Vil. West Barab
LAPER	P	Lois M. Oscar A.	Ray-Van, Inc.	393574 W. Deed	Jan.	29		PM		R6E; Pt: NW NE Sec. 32, Tl2N, R6E, etc.
LASEMAN, PTFTS.	Evelyn B. Ernest H.		Fred S. Wirtz, etux, D:	393794 order 394214	197# Feb.	<u>†</u> 8	4:05 I	PM	380 456 381	Order Dismissing Action and Release of Lis Per Volume 5 of Lis Pendens page 247.
LAABS	Ervin E.		Ralph W. Behling, etux	394214 W. Deed	Mar.	19	8:30 A	AM	381 49 381	Lots 23 & 24 Block 10 Dells Manor Unit No. 1 Town of Delton.
ARSON	Irene	Walter A.	Dairyland Power Cooperativ			26	8:30 A	AM	144	Pt: S <sup>1</sup> / <sub>2</sub> NE <sup>1</sup> / <sub>4</sub> Sec. 11, T13N, R <b>2</b> E
LANKEY, etal	1	ReDonna Richard	Dairyland Power Cooperative	394326 Easement	1974 Mar. 2	26	8 <b>:</b> 30 A	AM	381 128 381	WinEi, Sec. 17-13-2.
LAMBERT	Geneva	Peter	Leslie L. Pallin, etux	394841 W. Deed	1974 Apr.	22	2 11:05		381   4 547	Lot 5 Blk 4 Peck's Sub. City Baraboo.
LA BANSKY	Daniel Jon	as the subsectional entered discontinuous as as as as as as as assumed	Charles Marking, etal	394848 W. Deed	1974 Apr. 2	22	2:55	PM		
DaBANSKY	Daniel J.	Paula	Farmers & Merchants Bank	395062 Mortgage	1974 May 2	2 :	10:00 A		281 328	
LAUGHERY	, , , a was mu ma w	Norma J. Larry L.	Martin Homes, Inc.	395156 Mortgage	1974	.			281 388	Land in Sec. 2-8-3, See Record.
LaTOTZKA	Herman	Madelene_	Ruth Lauree Hoadley	395410 W. Deed	May	<del> </del>	8:30	.	.382	Land in the City Reedsburg - See Record.
LaMAR	Josephine Clifford	annual control of the	The Baraboo National Bank	395668 Mortgage	1974 May	31	3:05 I		281 728	Lot 9 Unit 4 Lake Delton Sub. Lake Delton.
LANDRY		A second of the second second of the second	Theodore L. Bernhard, eta	395960 Satn.	1974 June	17	8:30		282	Volume 256 of Mortgages on page 236
LABANSKY	Bonadean Dean		Charles P. Blue, etal	396172 W. Deed	1974 June 2	74 26			383 205	
LAWRENCE	B. Blake Claud R.		Earl Speich, etux	396363 W. Deed	1974 July	5	10:00		383 324	Pt: $NE_{+}^{1}NE_{+}^{1}$ Sec. 21, T12N, R3E
LAUBMEIER, Etal	Diane T.	V H	Bank of Prairie du Sac	396540 Mortgage	1974 July	16	5 11:50	], [	282 669	Assessor's Lot 14 Blackhawk Assessor's Plat Tn
LAMBERTY	Alfred R.		E. The Baraboo National Bank	396655 k Mortgage	1974	4	11:45		283	Lot4 Langdon's Sub. of Lots 1,2,3,4, Blk 1 Lan Add. City Baraboo, etc.
LANE	VALL & II MINISTERNAL AND AND A TOTAL OF THE STATE OF THE	Norma R. LeRoy C,	The First National Bank and Trust Company of Barab	67880 po Fin. St.	1974 Aug.	1 1			FILED	Camper, all furniture, fixtures, appliances, equipment, etc See Record
Labak	Elizabeth H. Frank A.		Michael A. Custer, etux	396889 W.Deed	1974 Aug.	2.	1:50 P	l H	383 694	Elenela, Sec. 10-12-6, Town of Delton.
LAWRENCE		Robert Micha		397038 e Q.C.Deed	1974 Aug. 1	12		.	384 49	Lot 4 Falcon Add. to Lake Redstone Sub., etc
LAWRENCE		Robert Michae		397039 Q.C.Deed	1974 Aug.	4 [			384 50	Lot 6 Falcon Add. to Lake Redstone Sub.,etc
LAMBERTY, Etal	Alfred Julia	Patricia Roman	Daniel Crosby, etux	397063 W. Deed	1974 Aug. 1	13	11:35		384 62	Pt: Lots 5, 6, 7, Block 9 Turner and Grubb's Add. to Vil. Sauk City
LADD, Estate	Alfie D.	) ·		397192 Ord.Sum.Sett	1974 tt. Aug. 2		11:25		384	Pt: Lots 1 & 2, Block 2, Kelsey's Add.,
LANDRY	H. J.		Walter B. Kunstmann, etu	397606 ux Satn.	1974 Sept.	13	8:30		284 64	Volume 225 of Mortgages on page 525
	Kenneth L.	)	Bank of Spring Green	397744	1974	23	3 8:30 A	l {	284	l l
LARSON	1	Lawrence	Alice M. Larson		1974 Oct.	1		AM	4 139	) SWtSWt Sec. 31, T9N, R4E
LARSON Estate					- 41-	1 .	1.50	. h	11	$SW_{\mu}^{1}SE_{\mu}^{1}$ ; & $W_{2}^{1}SE_{\mu}^{1}SE_{\mu}^{1}$ Sec. 29 T13N, R2E; $SW_{\mu}^{1}NE_{\mu}^{1}$ ;
		Mrs. Nora	Harold Landsinger, etux		1974 Oct. 2	1 در ا	11:20	·w	385 329	$SE_{\downarrow}^{1}NE_{\downarrow}^{1}$ Sec. 29 T13N, R2E, etc.
LARSON, Estate	Flora Belle Jerrold E.	Mrs. Nora		W. Deed 398365 R.E.Sec.Agmt	0ct. 2	29_ 31	11:20	1 1	329 284	SE HNE Sec. 29, T13N, R2E, etc.  Pt: NW HNE Sec. 35-12-6 City Baraboo

LOCATE	NAME B	Y REFERENCE	то	KEYTABLE	IN	FRONT	OF THIS	SECTION

	LOCATE NAME E	REFERENCE TO KE	TYTABLE IN FRONT OF THIS SECTION.	·						<u>(28-I)</u>
FAULTLESS RECORD INDEX  G I	RANTOR			1. NO. OF INSTRUMENT	DATE	OF R	ECEPTIO	N	1. BOOK	DECORPORATE AND A STATE OF THE
SURNAME	GIVEN NAMES A TO K	GIVEN NAMES L TO Z	GRANTEE	2. KIND OF INSTRUMENT	MONTH	DAY	HOUR	PART OF DAY	2. PAGE	DESCRIPTION OF LANDS
LADD, Etal	. 1	Paul L.	Ladd's Color Center	402481 Cancellation	1975 Aug.		9:00	AM	16 143	Cancellation of Cert. of Limited Partnership.  Volume 15 of Corp. on page 115
LARSON	Howard	Lynden	Production Credit Association of Baraboo	75394 Fin. St.	1975 Aug.		2:20		FILED	all machy-equip-livestock- 20x70 Harvestor & pole shed on $N_2^1$ Sec. 5, T13N, R7E
Lamasney	Kathleen C.	Patricia A. Ronald G. Roger A.	Baraboo Federal Savings and Loan Association	402872 Mortgage	1975 Sept. 1975	2_	1:50	PM_		Pt: NW SW Sec. 36, T12N, R6E and Pt: NW Sw Sec. 36, T12N, R6E.
ANGDON	Jeanette A. James L.		Farmers & Citizens Bank	402890 Mortgage	Sep	•3	2:15	PM		Pt: $NE_{4}^{1}NW_{4}^{1}$ Sec. 19-10-5 & Pt: $NE_{4}^{1}NW_{4}^{1}$ Sec. 19-10-5 and Pt: $NE_{4}^{1}NW_{4}^{1}$ Sec. 19-10-5, etc.
AWINGER	<del></del>	Sheila A. Richard A.	Bank of Spring Green	403061 Sec.Agmt.	1975 Sep. 1975	12	8:30	AM	289 301 390	Pt. SW4SE4, Sec. 24-9-3, Town of Franklin. Sec.25-12-6
ANGSTRAAT, The Phil		y Trustees Estate a Trus	t Benjamin H. Reid, Jr., Baraboo Federal Savings	403303 tux W. Deed 403376		. 26	11:20	р ам		Lot 5 Carriage Hill Est. City Baraboo Pt:SW4SE4/
ANDRUM	Janet	Larry L.	and Loan Association	Mortgage 403443	Sept 1975	. 30	3:00	PM		$NE_{4}^{1}NE_{4}^{1}$ Sec. 7, Tl2N, R6E.
BELLE	Darrelle_R	. Vicky L.	Farmers & Citizens Bank State of Wisconsin Depart	Mortgage	0ct.	3	9:40	ΑM	572 289	Pt: Lot 3 Blk 3 Keysar's Sub. Vil. Prairie du Sac
BELLE	Darrelle R. Jean Rozann		ment of Veterans Affairs Richland Center Federal Sa	Mortgage	Oct.	3_	9:40	AM	574 290	Pt: Lot_3_Blk_3 Keysar's SubVilPrairie_du_Sac_
AYTON	Donald J.		and Loan Association	Mortgage 403692	0ct 197		8:30	AM	10 29 <del>0</del>	Pt: NWHNWH Sec. 18-8-4
LANDSINGER		Nora	Farmers Etate_Bank,Hillsbo			16	1:22_	PM.	88 39 <b>1</b>	Pt: $SW_{\downarrow}^{1}NW_{\downarrow}^{1}$ Sec. 28; Pt: $SE_{\downarrow}^{1}NE_{\downarrow}^{1}$ Sec. 29 T13N, R2E, etc.
LAMMERS	Judith D.	Richard	Raymond J. Theine, etux	W.Deed 404373	_Nov.	18_	11:27		364 391	Lot 5, Gruber's Grove Plat. now Vil. Lake Delton.
aMAR, Estate	Clifford M.	Rose M.	Josephine LaMar	Cert.Term.	Nov. 1975				391	Lot 9 Unit No. 4 Lake Delton Sub. Tn. Delton/
M		Lane L. Susan M.	Angelo J. DiGiovanni, etu The First National Bank	404463	Nov 197	5	8:30		291	Lot 2 Blk 2 Moore and Drown's Add. City Baraboo;
ARSON	Barbara		& Trust Company of Baraboo Baraboo Federal Savings	404522	197	5	3:40		291	Lot 27 First Add. Happy Acres Pt:SE NW Sec.8-12-6
ABAK	Joseph	Rosemary	and Loan Association .	Mortgage 404692	Dec.				291	Pt: NW4NW4 Sec. 34, Tl3N, R6E
JaROWE		Myron E.	The Reedsburg Bank	Mortgage 404839	Dec. 1975		a d da an d danagener affect to the		391	Land in Lot 1 Blk 7 Titus Add. City Reedsburg Lot 4 Langdon's Sub. of Lots 1,2,3,4, Block 1
AMBERTY	Alfred R.		Jeffrey D. Sprecher	W. Deed 405104	1976		3:20		291	Langdon's Add. City Baraboo
AWTON	Clifford C.	Sharon A.	Bank of Prairie du Sac	Mortgage 405105	1976		10:30		291	Pt: Sanwukeneuswike Sec. 12, Tlon, R5E Tn. Honey Cree Pt: Sanwukeneuswike Sec. 12, Tlon, R5E Tn. Honey Cre
AWTON	Clifford C.	Sharon A.  "Jr. Sharon A.	Robert F. Gulbrandsen, e Daniel R. Heffron, etal	405106 W.Deed	Jan. 197 Jan.	6	10:30		392	Sac Pt: Assessor's Lot 9 Assessor's Plat Vil. Prairie du
AWRENCE, Estate	TO THE PARTY OF TH	Margaret J.	Marilyn J. Bishop Faul, et	405141	1976				392	Lot 5, Kingfisher Add., Lake Redstone Sub., etc.
ANKEY	Arlene K.	Wayne_K.	Ronald_DBell.e_tux	405266 W. Deed	1976		9:10		392	Land in Sec. 2, TllN, R5E, Vil. North Freedom
ARSON	Alice M.		Kaaren Larson	405368 W. Deed	1976		1:27		100	$SW_{u}^{1}SW_{u}^{1}$ Sec. 31, T9N, R4E
AUTHER	Helen		Clarence Weinke	405590 Mortgage	197 Feb.	6	12:20		100	Pt: Lot 11; Lot 12 Blk 2 Vil. Merrimac. Outlot 20 Vil. Merrimac; Pt: Lot 15 Blk 1 Vil. Merrimac, etc
abansky	Daniel J.	Pau <b>l</b> a	Paul DeLuca, etux	405755 W.Deed	1976 Feb.	12	10:20	AM	100 675	Pt. NE-2SW-2, Sec. 13-12-3.
ASKARIS	Fotoula Demetrios		The Baraboo National Bank	405764 Asgmt.L.C. 406171	1976 Feb.		1:40	PM		Volume 354 of Deeds on page 576.
abansky	Daniel J.	Paula	The Reedsburg Bank	Mortgage	197 Mar.	15	10:0	O AN		Land in Titus Add. City Reedsburg=See Record.
LAUBMETER	Joseph F.	Rosina	William Popp, etux	406251 Land Contr.	1976 Mar.	18	2:00	PM	101 441 101	NELSEL Sec. 8, TON, R4E w/except.; SELSEL Sec. 8, TON, R4E; NWLSWL Sec. 9, TON, R4E, Tn. Franklin
LaROWE	Barbara	Myron E.	Cady Farm Investments	406303 Mortgage	1976 Mar.	23	12:55	PN	515	Pt: NWLSWL Sec. 12, Tl2N, R4E being Lot 1 Cert. Surv. 339 Vol. 2 Page 339
ABAK	Joseph	p disconnections character pay annuals are yet a management of the	Bank of Wisconsin Dells	406311 Assign.L.C.	1976 Mar. 1976	24	8:30	AM	101 534 101	Volume 380 of Deeds on page 293
LAUDON	THE REAL PROPERTY OF THE PROPERTY OF PROPERTY OF THE PROPERTY OF	_Lowell_R.	John Lowell Laudon	406351 W. Deed 406425	Mar. 1976	29	8:30	AM	II -:-	Lot 14 Plat of Laudon Flowage
Labansky	Arland	Mary	Rose-Val Farms, Inc.	W. Deed 406440	Apr. 1976		8:30	AM		Pt: $W_{2}^{1}NE_{4}^{1}$ Sec. 22, Tl2N, R4E
ARSON	Dorothy	Vernon O.	The Baraboo National Bank	C.R.E.S.Agt	Apr.	1	10:55			Lot 3, Blk 3 Stanley's Sub. City Baraboo, etc.
AUDON		Lowell R.		406427 W. Deed 406428	Apr.		8:30	AM	101 718 101	Lot 3 Plat of Laudon Flowage Tn. Spring Green, etc.
AUDON		Lowell R. Lela G.	Paul T. Davenport	W. Deed 79793	Apr. 1976	1	8:30		719	Lot 4 Plat of Laudon Flowage, Tn. Spring Green, et
ATORRI, Etal	COLUMNIA DE LA SALE SER SERVICIO DE PROPRETA DE LA SALE SER SERVICIO DE LA SALE SER SER SER SER SER SER SER SE	Phillip LuAnn C.	Eleanore C. Little	Fin. St. 406846	Apr. 1976	9	8:30		FILED 102	Furniture, fixtures, equipment located in Tn. Bara
AUBMETER	and the state of t	Rudolph A. Selma	Bank of Spring Green	Mortgage 406920	Apr. 1976	21	8:30		35 <sup>1</sup> 4 102	Lot19 & Pt: Lot 20 Westbrook Sub., Vil. Plain W1/2 form. Platted Lots 1 & 2 Blk 15 Plat of Dell
aMAR	and the second of the second of the second	Roland Richard	Vernon LaMar, etux General Telephone	Land Contr. 406902	1976		1:30		102	Creek in Sec. 15, T13N, R6E
UKANT	Alice Anna	Max	Company of Wisconsin State of Wisconsin Depart ment of Natural Resources	Esmt. 406996	Apr. 1976		_8:30		102	Pt: $NE_{H}^{1}NW_{H}^{1}$ Sec. 25 & Pt: $SE_{H}^{1}SW_{H}^{1}$ Sec. 24, Tl2N, R4E
BBIANCO .	Alphonse Bernice	N•	Baraboo Federal Savings	407520	Apr. 1976		4:30		103_	NE <sup>1</sup> <sub>4</sub> NW <sup>1</sup> <sub>4</sub> & NW <sup>1</sup> <sub>4</sub> NW <sup>1</sup> <sub>4</sub> Sec. 21, TllN, R7E.  Lot 10 Blk 15 Vil. West Baraboo form. Lyons
ADCON	Fletcher_W.	Tinda V	and Loan Association  Baraboo Federal Savings and Loan Association	Mortgage 407669	1976 May	1	3:40		103	
ARSON	Alan D.	Linda K. Susan Terry M.	Jerry L. Bindley, etux	Mortgage 407760 Land Contr	May 197 June	б	2:30 1:40		103	Sauk City 8-12-6, Tn. Delto Lot 27 First Add. Happy Acres Sub. in SEL NW Sec./
LAMPHIEAR	Jerry C.		The second section is a second section of the section of the	407785 W. Deed	1976 June		3:35		103	Pt: Lot 1 Sec. 2, TlON, R7E Vil. Merrimac & Pt: Frac. 1 Sec. 2, TlON, R7E Vil. Merrimac, etc.
adue	Harold L.	Myrtle E.	Louis M. Sylvester, etux Lawrence F. Godlewski etux	407808	1976 June		3:12		103	Pt. lots 14,15,16,17 Blk. 35 Vill. Lake Delton, etc.
4.DUE: .		. 1					ڪنده ر .	4	V4.L	

416142

W. Deed

Gerald W.Brunken, etux

1977

8.

8:30

116

799

Lot 17 Tanager Add. Lake Redstone Sub.

Gloria M.

Henry E.

LaFRANCIS

LOCATE	NAME	BY	REFERENCE	TO	KEYTABLE	IN	FRONT	OF THIS	SECTION.

	20 200/12 1/1/11/2	HY REFERENCE TO K	EYTABLE IN FRONT OF THIS SECTION.							( 28-K )
FAULTLESS RECORD INDEX	GRANTOR			1. NO. OF INSTRUMENT	DATE	OF F	RECEPTION	ON	1. BOOK	
SURNAME	GIVEN NAMES A TO K	GIVEN NAMES L TO Z	GRANTEE	2. KIND OF INSTRUMENT	MONTH	DAY	HOUR	PART OF DAY	2. PAGE	DESCRIPTION OF LANDS
•		Susan M.	Baraboo Federal Savings	416286	1977	+			117	
LARSON		Terry M.	and Loan Association · First Federal Savings and	Mortgage 416417	July 1977	14:	<b>2:22</b> _	PM	71	Lot 8 Blk. 19 Peck's Add. City Baraboo
LAFFOON	Dennis D.	Sharon E.	Loan Association of Madiso			20	9:30	AM_	260	Lot 4 Blk. 1 Victory Heights Add. City Baraboo.
LAUGHNAN	John R.	Constitution and Constitution of Constitution	Lynette M. Laughnan	W.Deed	July	22	8:30	AM	117 396	Lots 9 & 10 Blk. 44 Vill. Sauk City.
LAWLER		Robert E.	Robert E. Lawler, etal	416578 Affidavit		26	10:30	AM_	117 543	Lot 39 Canary Add. Lake Redstone (Original)
LAWLER	Betty L.	Robert E.	Charles H. Kellner, etux	416579 W.Deed	1977 July	26	10:30	AM	117 544	Lot 39 Canary Add. Lake Redstone Sub., etc.
LAWRENCE .	Carol J.	Mike A.	Michael L. Sosinsky, etux	416672 W. Deed	1977 Aug.		8:30	АМ	117 680	Lot 2 Oak Ridge Sub. Tn. LaValle
LAYTON	Finas	Marian	Bank of Spring Green	416679 Mortgage	1977 Aug.	1	8:30		117 689	E1 Lot 7 and L1 Lot 8 Block 1 Orig. Plat Vil. Spring Green
The control of the co	entremone entremone en en en en en en en en en en en en e	be an an incidental and an inc		416820	1977	1	1		117	Apr. 8 Bldg. I Bluffview Courts Tn. Sumpter, et.
LaMERE, Est. by Per	`		Marvin W. Zahn, etux	Bill of Sal 417288	1977		10:00		118	
ARSON	Dorothy	Vernon O.	The Baraboo National Bank	Mortgage 417396	Aug. 1977		3:56	PM	564 118	Lot 3 Blk 3 Stanley's Sub. City Baraboo, etc.
LA BIANCO	Albert C.		George Burke, etux	Assign.L. 417516		. 2	6 2:30	O PN	730 118	Assigns Volume 383 of Deeds on page 452
LARABEE	James	. manner ment or do to the manhance or distinct help they berland on to	armers & Citizens Bank	Mortgage	Sep.	1	10:10		905	Pt: SE <sup>1</sup> 4NW <sup>1</sup> 4 Sec. 15, T1ON, R5E Lot 2 "Parcel Seven" In. Excelsion in SE <sup>1</sup> 4NE <sup>1</sup> 4
LA BANSKY	Daniel J.	e concentra disanti disa manischian diadag disantina disantina di	Wayne P. Decot, etux	417616 W. Deed	1977 Sep.		10:1	AM		Sec. 7, Tl2N, R5E
LANDSINGER	Earl M.		Farmers & Merchants Bank	417656 C.R.E.S.Agt	1977 Sep.	8	8:30	AM	119 164	E1 Lot 4 all Lot 5 Block 1 Miller's Add. Vil. Valton
LA MARCHE		Linda Thomas L.	The Baraboo National Bank	417848 Mortgage	1977 Sep.			PM	119 417	Pt: $SW_{\overline{u}}^{1}NE_{\overline{u}}^{1}$ Sec. 2, TllN, R6E
	A7 W	Paul D.	Baraboo Federal Savings	417858	1977	1			119	
LANTZ	Alene M.		and Loan Association	Mortgage 417850	1977	1	3:50		119	Pt: SE4NW4 Sec. 36, Tl2N, R6E Lot 3 Stanley's Sub. Block 3 City Baraboo and N
LARSON	DorothyC.	Vernon O.	The Baraboo National Ban	k Mortgage 417886	Sep.		3:20	PM		vacated alley $E^{\frac{1}{2}}$ Lot 4 all Lot 5 Block 1 Miller's Add. Vil.
LANDSINGER	Barbara J.	LIS TUTO (APPRICATE INSUSTRICATIONS AND AND AND AND AND AND AND AND AND AND	Earl M. Landsinger	Q.C.Deed 417959	Sep.	16	8:30	AM	119 472 119	Valton
LANGDON	Delta	er der derekkenderne deg der, is der jose omsteders <b>ags</b> freiselsselsselsbesonder de omstede.	James J. Horkan, etux	Satn	Sep.		11:30	MA p	584	Volume 256 of Mortgages on page 170
LA ROWE .		Myron E.	Victor E. Miller, etux	418026 Affidavit	1977 Sep.	20	3:50	Pl	119 696	Pt: Lots 11 & 12 Blk 3 W.H.Jacob's Sub. City Ba
LAWRENCE	Joseph	Yvonne C.	United States of America Farmers Home Administration	418115 n Mortgage	1977 Sep.	26	8:05	AM	119 8 <b>32</b>	Lots 1 & 12 and Pt: Lots 2 & 11 Block 5 George Sanford's Add. Vil. LaValle
Labansky	Daniel J.	Paula	Ralph W. Thompson, etal	418375 W.Deed	1977 Oct.	5	9:40	AM	120 240	Pt. lot 6 Blk. 7 Titus! Add. City of Reedsburg
Lawsha	Freida L.	Reay E.	The Baraboo National Bank	418410 R.E.Sec.Agt	1977	1			120	$N_{2}^{1}SE_{4}^{1}$ , Sec. 8-11-6.
LaBUDDE, Etal	Gretchen G.	a constitutional a state. We see a see a second resource see section .	Bank of Spring Green	418435 Mortgage	1977 Oct.			1 1	120	
	Grecchen G.	. Office the state of the stat	* Marine 1 1 2 Conference control of the control of	418567	1977	1			120	Pt: $SW_{\frac{1}{4}}SE_{\frac{1}{4}}^{\frac{1}{4}}$ Sec. 7, T8N, R4E, Vil. Spring Green Pt: $SW_{\frac{1}{4}}^{\frac{1}{4}}NW_{\frac{1}{4}}^{\frac{1}{4}}$ Sec. 28; Pt: $SE_{\frac{1}{4}}^{\frac{1}{4}}NE_{\frac{1}{4}}^{\frac{1}{4}}$ Sec. 29;
LANDSINGER	Karen M.	Nora	Harold Landsinger, etux Paul		0ct.		2:2		120	T13N, R2E, etc. Pt: $SW_{4}^{1}NW_{4}^{1}$ Sec. 28; Pt: $S_{2}^{1}NE_{4}^{1}$ , $SW_{4}^{1}SE_{4}^{1}$ , $W_{2}^{1}SE_{4}^{1}SE_{4}^{1}$
LANDSINGER	Harold F.		he Federal Land Bank of Sa	418715	0ct.	-	2:27	PM	504 120	
LAWRENCE .	Joseph Karen M.	Yvonne C.	Arthur W. Rudy, etux	W. Deed	Oct.		8:30	AM	720	The second control of the second control of
LANDSINGER	Harold F.	a totale agget engineering on the sea to the sea Talance engineering across to	Production Credit Association of Baraboo	418894 Mortgage		26	2:10	PM_	28	Pt. S $3/4$ SW $\frac{1}{4}$ NW $\frac{1}{4}$ , Sec. 28; pt. SE $\frac{1}{4}$ SE $\frac{1}{4}$ NE $\frac{1}{4}$ , Sec. pt. S $\frac{1}{2}$ NE $\frac{1}{4}$ , Sec. 29-13-2, etc.
LANAVILLE		Larry	Virgil L. Greenwood, etux	418954 W.Deed	1977 Oct.	28	1:40	PM	121	Lot 29 Oak Crest Park Sub. Town of Reedsburg.
LAUKANT	Goldie	Max	City of Reedsburg	419109 LandContr	1977 Nov.	3	8:30	АМ	121 342	Assessor's Lot 184 City Reedsburg
LAYTON	Jean Rozann Donald J.	ле, на на <b>Г. М. А.</b> и, начаванизация вы	Thorp Finance Corporation	419332 Mortgage	1977	١.	8:30	1 1	121	Pt. $NW_{4}^{\frac{1}{4}}NW_{4}^{\frac{1}{4}}$ , Sec. 18-8-4.
				419529	1977				121	
LARSON	Alan D. Fotoula	Linda K.	Patrick J. Imhoff, etux	W.Deed 419552	Nov. 1977	r)			919 121	Iot 12, No lot 11 Blk. 9 Vill. Sauk City.
LASKARIS	Demetrios	Yvette C.	Bank of Wisconsin Dells United States of America,	Assign.L.C. 419595	Nov.	22	8:30	AM	945 122	Assigns Volume 354 of Deeds on page 576
ARSON	1704 - N. H. H. H. H. H. H. H. HANNAN HANNAN HANNAN H. J. H. H. H. H. H. H. H. H. H. H. H. H. H.		Farmers Home Administratio			23	9:23	AM .	50 122	Pt. $SW_{\overline{+}}SW_{\overline{+}}$ , Sec. 3; $SE_{\overline{+}}SE_{\overline{+}}$ , Sec. 4-13-2.
ADISA			Warren R. Schultz, etux	Mortgage	Dec.	6	10:00	MA	386	Lot 14 1st Add. Meadow View Est. Sub. Vil. La
ARSON .	Gloria J. Donald L.		Bank of Spring Green	419835 Mortgage		6	2:27	PM	122 419	Lot 8 Pleasant Acres Add. Vil. Spring Green
LAHEY, Est.	Clara B.		Agnes E. Lahey	419869 Fin.Jdgmt.	1977 Dec.	7	1:57	PM	122 461	Pt: Lot 13 Blk 5 Orig. Plat City Reedsburg
LAMPMAN ·	James C.	Marilyn E.	Wayne R. Nemitz, etux	419929 Land Cont.	1977	1	1:35	1 1	122 545	$SE_{\Psi}^{1}NE_{\Psi}^{1}$ , Sec. 1-13-3 Town of LaValle.
and a rectification of the second sec	time of a first state of the st	TO AT LONG OF MANAGEMENT AND AT ANY AND AT LONG OF THE	7	420183	1977	'	-		122	Lot 4 Blk 3 Mott's Add. City Reedsburg
AMKE	Donald J. Frances Fern	Lorrain J.	Farmers & Merchants Bank	Mortgage 420178	1977	'	10:00		122	
aPointe	Frank A.	a termenaturan da anticipa de la companya de la com	The Baraboo National Bank	Mortgage 420240	Dec.	27	9:30	1 1	918	Lot 5 Krueger's Sub. Vil. West Baraboo
aMAR .	`	Roland	Vernon F. LaMar, etux The First National Bank	Satn. 420235	Dec.	28	_3:50	PM	123 66 123	Volume 245 of Mortgage son page 428  Lots 3 & 4 and Pt: Lots 13 & 14 Turner and Gru
AUBMEIER	THE RESIDENCE OF THE PERSON AND ADMINISTRATION OF THE PERSON AND A	Margaret Ronald J.	and Trust Company of Barabo	Mortgage	De	c.	282	<b>:</b> 20 <b>:</b>	M 59	Add. Vil. Sauk City all Blk. 16
AUBMETER		Margaret M. Ronald J.	Frank H. Kirchstein, Jr.	420236 Mortgage		28	2:20	PM	1	Lots 3 & 4 & Pt: Lots 13 & 14 Blk. 16 Turner & Grubb's Add. Vil. Sauk City
AY	Bambi L. Edward O.		Edward O. Lay, etal	420245 Q.C.Deed	1977	1	8:30	1 1	123	Undivided one-half int. in Lot 1008 Blue Ridge Branigar's Dutch Hollow Lake Sub.
Labak	Elizabeth H. Frank A.		Kenneth L. Holt, etux	420309 W.Deed	1977		3:00	1 1	123	Pt. $W_{2}^{1}NE_{4}^{1}$ ; pt. $NW_{4}^{1}$ , Sec. 10-12-6.
		T a		420337	1978				123	Lots 12 and 13 First Add. to Baumgarten's Add.
LAMKE	Donald	Lorrain	John A. Lehman, etux	W. Deed 420599	1978	1	9:30		209 123	
La BANSKY	Daniel		The Reedsburg Bank	Mortgage 421133	Jan. 1978		<b>9:</b> 55	AM	573 124	Lot 26 Matousek's Add. City Reedsburg
LaMARCHE	JoAnn W.		Thomas L. LaMarche	Q.C.Deed	11 -	1	2:15	DM PM	381	Pt: $SW_{\frac{1}{4}}NE_{\frac{1}{4}}^{1}$ Sec. 2, Tlln, R6E



LOCATE NAME BY REFERENCE TO KEYTABLE IN FRONT OF THIS SECTION 28-L AULTLESS RECORD INDE GRANTOR DATE OF RECEPTION NO. OF INSTRUMENT BOOK GRANTEE DESCRIPTION OF LANDS KIND OF INSTRUMENT GIVEN NAMES A TO K GIVEN NAMES 2. PAGE SURNAME Volume 351 of Deed onpage 1. Lot 9 & 10 Blk. 44 421175 1978 16 9:50 ~441 Vil. Sauk City. Vol. 353 on page 8 Donald F. Laughnan, etal Affidavit Feb. LAUGHNAN John R. 421240 1978 124 599 20 8:30 Land Contr. Feb. Lot 2 Cert. Surv. 339 Myron E. David Mundth LaROWE 421291 1978 124 The First National Bank Margaret M. Lot 64 Yellow Thunder Valley Sub. Tn. Delton nd Trust Company of Barabop Mortgage Feb. 21 3:40 PM 673 Ronald J. LAUBMEIER Lots 9 and Pt: Lot 10 Blk 9 Turner and Grubb's 421406 1978 124 8:3d Ronald F. Dederich, etal W. Deed Feb. 28 AM 832 LAMBERTY, Etal Alfred Roman Add. Vil. Sauk City 125 46 1978 421521 Mar. 3 9:45 AM W. Deed Lynette M. Kenneth A. Friou, Sr., etuk Lots 9 & 10 Blk 44 Vil. Sauk City LAUGHNAN 421587 Esmt. 1978 Mar. 125 134 dams Marquette Electric Cooperative Elizabeth H Frank A. 6 1:45 PM Land in Sec. 10, Tl2N, R6E, Tn. Delton-See Record Pt: Assessor's Lot 183 City Reedsburg in  $SE_{\frac{1}{4}}^{1}SE_{\frac{1}{4}}^{1}$ LABAK 421840 1978 125 Mar. 1978 16 Sec. 10, Tl2N, R4E LAUKANT Land Contr 10:25 AM Goldie Winfried Bartz, etux 421996 23 Mar. 3:10 701 Lot 15 1st Add. Meadowview Est. Sub. Vil. Lake Delton Vincent Warren R. Schultz, etal Mortgage LADISA 125 819 126 46 1978 Carolyn 422082 Lot 2 Schiefelbein Add. City of Reedsburg W.Deed 422204 Howard S. Phillips, etux LABANSKY Donovan Mar. 29 9:45 AM being pt.  $SW_{4}^{1}SE_{4}^{1}$ , Sec. 9-12-4. 1978 Wananel Net Sec. 20, Tlln, R6E G.A.Greenwood Forest Products, W. Deed 4 2:30 PM Apr. Bronson C LaFOLLETTE 422235 126 1978 6 Reel 124 Image 599 8:30 Myron E. The Reedsburg Bank Assign.L.C. 97 LaROWE Apr. 126 324 422359 1978 Apr. 12 Esmt. 8:30 AM City of Reedsburg Daniel Pt: Lots 3 & 4 Blk 12 Mott's 1st Add. City Reedsburg LABANSKY Paula 126 422541 Baraboo Federal Savings 1978 LAUDER Lorraine J. 654 Lot 4 Blk 3 Vil. West Baraboo form. Lyons and Loan Association Mortgage · Apr. 17 2:05 PN 423214 197B 127 689 1:10 PMTracy E. Barbara E. Mitchell W. Deed Pt:  $SE_{\overline{u}}^{1}$  Sec. 26, TllN, R3E LAW, Est. by Per. Rep. May 15 1978 The Home Savings 128 423472 Lots 5 & 6 Blk. 2 J.M. Clifford's Sub. Blk. 1 LANIUS Charles A. Susan C. 8:00 AM and Loan Association Mortgage May Riverside Sub. Vill. Prairie du Sac. 423605 1978 128 Roger A. Lamasney, etal Ronald G. Pt. lot 3 Blk. 1 Peck's Add. City Baraboo form. Adams. 30 3:07 PM 336 Ronald G. LaMasney, etux W.Deed May\_ 1978 128 423698 Victoria A. Scott A. Richard P. Wolkowski, etux 3:40 PM 470 LANE, etal W.Deed June 1 Pt. Outlot 3 Vill. Litchfield now City Baraboo. 423971 1978 128 Norma R. The Baraboo National Bank Pt. NETNET, Sec. 35-12-6. LeRoy C. Mortgage June 13 2:45 PM\_ 932 LANE Lots 1 thru 4 Blk 16 and lots 27 & 28 Blk 15 Dells Manor Unit 1 Vil. Lake Delton, etc. 424047 1978 129 W. Deed June 16 9:50 AM 103 Ervin E. Joseph Pelczyk, etal · LAABS 424048 W. Deed 424049 129 104 1978 June 16 Lots 1 thru 7 Blk 16; Lots 27 & 28 Blk 15 9:50 Dmytro Ovcharchyn, etal MA Dells Manor Unit 1 Vil. LakeDelton, etc.
Lots 1 thru 8 Blk 15 & N2 vacated alky Dells Manor LABAK, Etal Casimir Maria 129 June 16 9:50 AM 105 Dmytro Ovcharchyn, etal Land Contr Casimir Maria LABAK, Etal Unit 1 Tn now Vil. Lake Delton Knutson Mortgage and 424161 1978 Mortgage June 20 9:45 AM 272 Pt. lots 7 & 8 Blk. 13 Orig. Plat Vill. Spring Green. Jerome Daniel Financial Corporation. Susan K. LAMB 424233 W. Deed 1978 June 22 10:30 Lot 1 Parcel 7 Tn. Excelsior in  $SE_{\overline{\mu}}^{1}NE_{\overline{\mu}}^{1}$  Sec. 7 T12N, R5E 129 372 LABANSKY AM Paula Daniel G. Laufenberg, etux Daniel Lot 1 Parcel 7 Tn. Excelsior in SELNEL Sec. 7 424234 Deborah M. 1978 LAUFENBERG Daniel G. June 22 10:30 AM 373 Tlan, R5E Farmers & Merchants Bank Mortgage Lot 4 Blk 1 Young, Perry and Stewart's Add. 424375. 197B 129 Robert W., Sr Helene Susan Nelson Full 558 W. Deed June 28 10:3b City of Reedsurg LAISE, Etal 424391 1978 Victoria A. June 28 581 Scott A. 2:15 PM Lot 4 Blk 12 Moore & Drown's Add. City Baraboo LANE The Baraboo National Bank Mortgage 424410 1978 129 Lot 5 Liegel's Woods In. Spring Green being Pt: S時 Jean Rozann Donald J 8;30 AM Mortgage June 29 612 LAYTON State Bank of Lone Rock  $NE^{\frac{1}{11}}$  Sec. 6-8-4 424478 197B 129 Lila Phillip  $W_2^{\dagger}NW_{\overline{1}}^{\dagger}NW_{\overline{1}}^{\dagger}$  Sec. 13, Tlln, R6E July 3 1978 July 3 8:00 AM 705 LATORRI Eleanore C. Little Q.C.Deed 129 706 Lila MA 00:8 Wanwinwi Sec. 13, Tlln, R6E Eleanore C. Little ffidavit Phillip LATORRI 424672 1978 130 Pt:  $E_2^1 N E_4^1$  Sec. 3, T12N, R6E 2:00 31 LaMAR W. Deed July 10 Roland F. Vernon F. LaMar, etux 424756 1978 130 Pt:  $SE_{4}^{1}NW_{4}^{1}$  Sec. 15, TION, R5E Farmers & Citizens Bank LARRABEE 8:45 AM James. Mortgage July 13 133 1978 July 20 10:30 AM 360 424922 Jean Rozann Pt:  $NW_{4}^{1}NW_{4}^{1}$  Sec. 18, T8N, R4E LAYTON Donald J. Robert E. Ferguson, etux W. Deed 425180 1978 130 Aug. 1978 Vol. 364 Page 126 Lucille Herritz LARRABEE, Est. Esther Appl.Tran. 1 10:30 AM 725 .30 Linda 425259 3 8:30 AM 838 Land in Village of Spring Green - See Record Mortgage LATHROP Bank of Spring Green Roger Aug. 425381 1978 131 Lot 5 LaBansky Sub., NE4SW4, Sec. 12-12-4 Town Reedsburg. Labansky Michael J. Hineman, etux 7 9:55 AM 70 Dan W.Deed Aug. 425500 1978 131 W. Deed 425530 235 131 286 Terrance P. Ryczek, e tux Mutual Savings and Loan 10 8:48 Aug. 1978 Lot 30 Matousek's Add. City Reedsburg. LA BANSKY Daniel. AM Mary A. 11 8:30 AM Lots 165 & 166 Hiawatha at the Dells Sub. LAke Delton Association of Wisconsin Aug. Marvin E. ATSCH Mortgage +25596. 131 373 1978 Aug. 15 1978 Land Contr. 8:30 AM Pt:  $NE_{4}^{1}SE_{4}^{1}$  Sec. 36, T13N, R5E LANDON, Etal Coleen Helmuth Warns 425825 131 708 Aug. 25 9:50 Daniel, Jeffrey P. Steel, etux W. Deed AM Lot 27 Matousek's Add. City Reedsburg LA BANSKY, Etal The First National 1978 425983 131 Pt:  $SE_{4}^{1}NE_{4}^{1}$  Sec. 33, Tl2N, R6E James W. LaFLEUR 8:30 AM 922 31 Bank of Portage Mortgage Aug. 1978 Vol. 279, page 200. Vol. 279, page 435. Pt. SE4S 4 & Trustees 426028 132  $SW_{\mu}^{1}SE_{\mu}^{1}$ , Sec. 18-8-4, Tn. Spring Green, etc. LAMB, etal, Trustees Herbert A. Jr. Arthur O. Armstrong, etal/ Sep. 1978 ssignment 3:00 PM 41 Pt.  $SE_{\mu}^{1}SE_{\mu}^{1}$  &  $SW_{\mu}^{1}SE_{\mu}^{1}$ , Sec. 18 &  $NE_{\mu}^{1}$  & Gov't. lots 1 Trustees 426029 132 Arthur O. Armstrong, etal/ LAMB, etal, Trustees Herbert A. Q.C.Deed Sep. 3:00 PM Sec. 19 & Gov't. lot 6, Sec. 20-8-4 In. Spring Green. Trustees 426030 1978 132 98 Herbert A. Jr. Asgmt.Mtg. LAMB, etal, Trustees Arthur O. Armstrong, etal/ Sep. 3:00 PM Volume 279 of Mortgages on page 200. 132 105 426031 1978 Arthur O. Armstrong, etal/ LAMB, etal, Trustees Herbert A. Asgmt.Mtg. 3:00 PM Iowa County - See Record. Sep. 132 135 126048 1978 Pt: Lot 1 Blk 3 Clark's Add. City Reedsburg 8:30 AM. LA\_BANSKY Sep Farmers & Merchants Bank Jane A. Thomas A C.R.E.s.Agt 132 426104 197 LAMBERTY, eta/ Pt:Lot 2, Assessor's Plat #1, Vil. Sauk City. Sep. 1978 .6.. 8:30 AM 207 LeRoy Donald\_G.\_Johnson Lease 426445 An\_undivided jt. tenancy int. in: 132 LA FLEUR

W.Deed

677

Pt.  $SE_{11}^{1}NE_{11}^{1}$ . Sec. 33-12-6

James W. LaFleur

Barbara A.

13	LOCATE	NAME	BY	REFERENCE	то	KEYTABLE	IN	FRONT	OF THIS	SECTION.

FAULTLESS RECORD INDEX					<u> </u>			· · · · · · · · · · · · · · · · · · ·		(_28 <b>-</b> M)
	GRANTOR		GRANTEE	1. NO. OF INSTRUMENT	DATE O	F REC	EPTIO	_	1. BOOK	DESCRIPTION OF LANDS
SURNAME	GIVEN NAMES A TO K	GIVEN NAMES L TO Z	ONANTEL	2. KIND OF INSTRUMENT	MONTH D	PAY	HOUR	PART OF DAY	2. PAGE	
				426451	1978				132	
A BANSKY	Arland		Jay E. Taylor, etux	Land Cont.	_Sep. 1	9 8	8:30	MA		Pt. $SW_{\frac{1}{4}}^{\frac{1}{4}}$ , Sec. 11-12-4.
ANDRUM		Larry	Commodity Credit Corporati		1978 Sep. 2	0 10	0.25	ΛM	Filed	One 961 Bu. galvanized crib, etc. loc. $NE_{u}^{1}NE_{u}^{1}$ , Sec. 7-12-6 Delton Twp.
	Adjustic	LIGHT Y	Sauk Co. ASCS Office Western Federal Savings	Fin. St. 426490	1978	(O T	U: 35	AM	132	MEHNEH, Sec. (-12-0 Detton Twp.
AUKANT, etal	Katherine S.	*	and Loan Association	Mortgage	Sep. 2	20. 1.	1:30	AM_		Lot 2 Blk. 5 Mott's 1st Add. City Reedsburg.
A MACINITIVE	Kathleen C.	Ronald G.	Baraboo Federal Savings	426496	1978	0 7	0. 50	TOM	132	Lot 4 pt. lot 3 Blk. 1 Peck's Add. City Baraboo
A MASNEY	Rathreen C.	· · · · · · · · · · · · · · · · · · ·	and Loan Association	Mortgage 426597	Sep. 2	20. 12	2:50	PM	753 132	LOC. 4 pt. 100 S Bik. 1 Feck s Add. City Baraboo
LABANSKY	Daniel		Ray G. Martin, etux	W.Deed_	Sep. 2	25 10	0:10	_AM_	897	Lot 26 Matousek's Add. City Reedsburg.
LAUNDRIE .	Frank H.		Duane C. Deering, Jr., etc	426868 x W. Deed	1978 Oct.	6	10:00	MA C	314	Lot 17 & E1 Lot 18 Lower Dells Sub.
THOUSE THE	4 1 1 1 1 1 1 1 1 1 1 1 1 1 1 1 1 1 1 1	e des ectres d'en un et comme une experçes des establicies des des des des des des des des de la comme		426944	1978		I		133	
LA BANSKY	Daniel	· · · · · · · · · · · · · · · · · · ·	The Reedsburg Bank	Mortgage	0ct. 1 1978	וין	8:30	AM	449	Lot 7 Matousek's Add. City Reedsburg
LAUKANT, Etal	Alice M.		Marian Patterson	427492 W. Deed	Nov. 2	2 1	.:30	PM	134 332	Pt: $NW_{\mu}^{1}NW_{\mu}^{1}$ Sec. 10 and $NE_{\mu}^{1}NE_{\mu}^{1}$ Sec. 9 and Pt: N $NE_{\mu}^{1}$ Sec. 9, Tl2N, R5E
THE CHARLES AND A STATE OF THE STATE OF THE CHARLES AND A		Susan M.	Baraboo Federal Savings	427491	1978				134	
LARSON	Bonadean	Terry M.	and Loan Association	Mortgage 427731	Nov. 2	2 1	.0:30	AM	329 134	Lot 8 Blk 19 Peck's Add. City Baraboo
LABANSKY	Dean		Farmers and Merchants Bani		Nov.	13 1	0:30	AM	663	Pt: Sananeunei Sec.21, T12N, R4E, etc.
or Andreadd Constitution and Constitutio				427737	1978			`	134	
LARSON	Howard C	de mandrodamo MMCCO desidantiberradori debiddishte Mrcandiscoloristicaliste un c	Sauk County Highway Committee	Hwy.Conv. 427932	Nov. 1978		.0:30	AM		Pt: SELSEL Sec. 5, T12N, R7E, Town Fairfield.
LAYTON	Jean Rozann Donald J.		State Bank of Lone Rock	Mortgage	Nov.	20 8	3:30	АМ	135 45	Lot 5 Liegel's Woods Tn. Spring Green in SE1 Sec. 6-8-4
#6+46-4; #4. #47 , ₹4 9	AMERICAN PROPERTY OF THE PROPE		tate of Wisconsin Dept.Tra	de 428026	1978				135 241	$SE_{\downarrow}^{1}NW_{\downarrow}^{1}$ & $NE_{\downarrow}^{1}SW_{\downarrow}^{1}$ Sec. 12, TllN, R4E w/except. $W_{\geq}^{1}N$
LAUKANT, Etal	Janet	Marvin	& Cons. Protect., etal	Farm Pres.		22 8	3:30	AM		ElNW ; NW ; NW ; Sec. 13, Tlln, R4E, etc.
LANGER	John M.		Cyril J. Hoffman	428077 W. Deed	1978 Nov. 2	2 8:	:20	PM	.35 312	Pt: SELNWL Sec. 35, Tl2N, R6E. Lots 1,2,3 Blk. Paddock's Add. City Baraboo
THE TAXABLE COLUMN AND A SECURE OF THE PROPERTY OF THE PROPERT	AD AND	and supplies on a see such as a see such as a see such		428033	1978				135	$W_{\overline{c}}^{1}NE_{\overline{u}}^{1}$ ; $E_{\overline{c}}^{1}NW_{\overline{u}}^{1}$ ; $NW_{\overline{u}}^{1}NW_{\overline{u}}^{1}$ Sec. 13 and $NE_{\overline{u}}^{1}NE_{\overline{u}}^{1}$ Sec. 14
LAUKANT	Janet		Small Business Admin. by Ad		Nov. 2	2 8	3:30	_AM	249	Pt: SELSW Sec. 12, TllN, R4E
LARSEN	Eugene C.		The Federal Land Bank of Saint Paul	428463 Mortgage	1978 Dec. 1	2 1	0:10	АМ	135 937	Pt: $W_{\overline{c}}^{1}$ Frac $SW_{\overline{c}}^{1}$ & $SE_{\overline{c}}^{1}SW_{\overline{c}}^{1}$ , $W_{\overline{c}}^{1}SW_{\overline{c}}^{1}SE_{\overline{c}}^{1}$ w/except. Sec. Pt: $NW_{\overline{c}}^{1}$ Sec. 30, Tl2N, R7E
THUDDEN.	TenRerie 0.	A MAN ANAMAMATAMA (TATATOR) ARATEMATIKAN A	United States of America	428465	1978			1	135	Pt: Waswisei Sec. 19; Waswisei Sec. 19 w/except.
LARSEN		Mona C.	Farmers Home Administratio	n Mortgage	Dec.	12 1	ro:10	AM	941	Pt: NW Sec. 30, Tl2N, R7E,
LAUFENBERG	Deborah M. Daniel G.		Thomas R. Minnich, etux	428672 W. Deed	1978 Dec.	20 1	L:55_	PM	136 365	Lot 1, Parcel 7, Tn. Excelsior, loc. $SE_{\frac{1}{4}}^{\frac{1}{4}}$ Sec. 7, T12N, R5E.
TWÓC EMPERG	Jacqueline A.		- 10 - 10 - 10 - 10 - 10 - 10 - 10 - 10	428759	1978				136	,
LANGNER	Kenneth J.	e dollarindrodesiadolista de cresto, de de destrucción de contracto de	Robert G. Sigrist, etux	Land Contr.		7   8	3:30	AM		Pt: $NW_{+}^{1}NW_{+}^{1}$ Sec. 27, Tl2N, R6E, Tn. Baraboo
LaROWE		Myron E.	Reedsburg Country Club, In	428764	1978 Dec. 2	7 8	3:30	AM	136 489	Lot 73 Plat of Fairway Add. Reedsburg Country Cl
Datoni			riccustate notation, class, in	428766	1978		***************************************	CASCAMATA PARAMETERS CO.	136	
LAUBE, MARIE	Alfred J.	O THE ST AMERICA OF THE ST TOPS AND A STANDARD CONTRACT CONTRACT OF THE STANDARD CONTRACT OF THE	Stuart Thayer	W. Deed	Dec. 2	7_ <b>β</b> :	30	MA	493	Lot 53 Eagle Add. Lake Redstone Sub., etc.
LAIN	Bernice Fletcher W.		Paul T. Quinn	428798 W. Deed	1978 Dec. 2	8 R:	:20	PM	136 539	Lot 10 Blk 15 Vil. West Baraboo form. Lyons
as and annitro) are interpretable and a company of the company of	Minimulation removement for product half the controllational floor controllation (floor controllation) and controllation floor	CONTRACTOR OF THE CONTRACTOR O	The state of the s	428866	1979				136	
LAFFOON	Dennis D.	Sharon E.	Robert L. King, etux	W.Deed 429169	Jan. 1979	2   3	3:30	PM	629 137	Lot 4 Blk 1 Victory Heights City Baraboo
ABANSKY	Dean		LaValle Telephone Cooperati			.7   8	8:30	AM		Land in Sec. 35, Tl3N, R3E
	THE AMERICAN AND MELTING PARAMETER OF THE PROPERTY AND THE PROPERTY AND THE PARAMETER AND THE PARAMETE	PORMULARMINE PRINT RESIDENT O PRINT REPORTED THE INTERPRETATION AND RESIDENCE AND RESI		429170	1979				137	
AECHELT	August		LaValle Telephone Cooperati		Jan. 17	8:	:30	AM		Land in Sec. 34, Tl3N, R3E
aROWE		Rosemary Myron E.	The Reedsburg Bank	429263 Mortgage	1979 Jan. 2	2 0	9:30	AM	137 301	Pt: Lots 11,12,13 Blk 20 Orig. Plat City Reedsbur
	· · · · · · · · · · · · · · · · · · ·			429385	1979				137	& 13
Larowe	· · · · · · · · · · · · · · · · · · ·	1		Assign.&Cons 429452	ent Jan	30 8	3:30	AM		Pt: Lots 11 & 12/Blk 20 Orig. Plat City Reedsbin
LARSON		Yvette C. Lars F.	United States of America Farmers Home Administration		1979 Feb.	2   8	3:10	АМ	137 561	Pt: $SW_{i_1}^1SW_{i_1}^1$ Sec. 3, T13N, R2E, and $SE_{i_1}^1SE_{i_1}^1$ Sec. 4, T13N, R2E
A STREET, AND A				429522	1979				137	
LAMB, Etal	Jerrold E.	OFFICE AND ADDRESS OF THE PARTY	Patrick E. Weiland, etux	W. Deed 429511	Feb.	6   2	2:10	PM		Pt: Lots 10 & 11 Blk 33 City Baraboo form. Adam
LANTZ	Alene M.		Harry Wirth, etux	W. Deed	Feb.	6   8	3:30	AM	137 659	Pt: $NE_{4}^{1}SW_{4}^{1}$ Sec. 15, T12N, R5E, etc.
		NT	First Federal Savings	429734	1979				138	Lot 33 Lubec Meadows First Add. Vil. Prairie du
LAUBMETER	John W.	Nancy G.	and Loan Association of Ma	dison Mtg. 429795	Feb. 1	۶   د	9:30	AM.	12 138	Sac in $SE_{\frac{1}{4}}^{\frac{1}{4}}NW_{\frac{1}{4}}^{\frac{1}{4}}$ Sec. 1-9-6
LAUKANT	Janet	Marvin	Marvin Laukant, etux	Q.C.Deed	Feb. 2	22   8	8:30	AM		Pt: $SE_{\mu}^{1}NW_{\mu}^{1}$ & $NE_{\mu}^{1}SW_{\mu}^{1}$ Sec. 12, TllN, R4E
			*************************************	429796	1979	~ [ ·	· [	[	138	Wanel: & Eanwh; & NWhnwh Sec. 13; & NELNEL Sec.
LAUKANT	Janet	Marvin	Marvin Laukant, etux	Q.C.Deed	Feb. 2	22	<b>8:30</b>	AM		& SELSW Sec. 12 w/except., TllN, R4E
LaBELLE	Darrelle R.	Vicky L.	Ernest E. Fuchs	429824 W. Deed	1979 Feb. 2	23   8	8:30	AM	138 181	pt: Lot 3 Blk 3 Keyser's Sub. Vil. Prairie du Sa
v . r		- M (M (1005 / 4) 7 / 1000 1000 / 1992		429826	1979		. ,,	]	138	Lot 2 and Pt: Lot 3 Block 3 Keyser's
LaBELLE, Etal	Darrelle R.		Michael G. Maier, etal	Esmt.	Feb. 2	23   8	<b>8:30</b>	MA		Sub. Vil. Prairie du Sac
LAWINGER		Sheila A. Richard A.	Bank of Spring Green	429930 Mortgage	1979 Mar.	ء   و	3:30	Ам	138	NELNEL & NZSELNEL Sec.25, T9N, R3E.
7,000,000,000	Mary , C. 7. 7. Annual Management of the Principle of the Company	Sheila A.	<u> </u>	429931	1979				339 138	
LAW INGER	a a a a a a a a a a a a a a a a a a a	Richard A.	Bank of Spring Green	Mortgage 429977	Mar.	2 8	3:30	AM	341 138	Pt:SW $\frac{1}{4}$ SE $\frac{1}{4}$ Sec.24,T9N,R3E, Tn.of Franklin.
LaMASNEY, Est. by	Per. Rep.	Walter M.	Martin D.Horkan, etux	Per.Rep.De	1979 d Mar	5 6	9:30	AM	130 414	Lot 11 Blk 1 Wallace's Add. City Baraboo
and the second s		Sheila A.		430195	1979	I			138	The state of the s
LAWINGER		Richard A.	Bank of Spring Green	Mortgage	Mar.	16 8	8:30	AM	714	Pt: $SW_{\mu}^{1}SE_{\mu}^{1}$ Sec. 24, T9N, R3E, Tn. Franklin
LAMKE	George R.		Elvie E. Lamke, etux	430221 W.Deed	1979	ء ا ہ	8.30	Δм	138 751	Pt. lot 1 Rik 11 Witne Add City Reedehung
*			•	430255	Mar. 1 1979	-7	ري	TATE	138	Pt. lot 1 Blk. 11 Titus Add. City Reedsburg. Lot 33 Lubec Meadows First Add. Vil. Prairie du
LAUBMEIER	John W.	Nancy G.	John W. Laubmeier, etux	Q.C.Deed	Mar.  2	20   2	g:30	AM	794	Sac in SELNWL Sec. 1-9-6
LARSON	Cynthia M. Curtis S.		Farmers & Citizens Bank	430545 C. R.E.S.Ag	1979 • Apr 3	3   8	8:30	<sub>AM</sub>	139 233	Lot 5 Lubec Meadows in SE <sup>1</sup> <sub>4</sub> NW <sup>1</sup> <sub>4</sub> Sec. 1, T9N, R6E Vil. Prairie du Sac
TO THE PARTY OF TH		. NOT 1 A TOMORDO AND AND AND AND AND AND AND AND AND AND		430621	1979				139	
LAUKANT	. George		Lucille Elaine Laukant	W.C.Deed		5   8	8:30	MA	330	Assessors Lot 223 Assessors plat City Reedsburg
LAUKANT		Lucille Elain	George Laukant	430655 Q.C.Deed	1979 Apr.	ء ا ء	3:30	DM	139 382	Pt. NW4NW4, Sec. 14-12-4.
		THRCTTTE THEIL	George Tament	430656	1979	د ا ع	∪ر.ر	  - 141	139	14-12-
LAUKANT		Lucille Elain	George Laukant	Q.C.Deed	Apr.	6_ 3	3:30_	PM_	<u>38</u> 3	Pt. SETNWT & pt. SWT, Sec. 14. NZNZNWTSWT; pt.
LAUKANT	Ceores		The Reedsburg Bank	430657	1979	۷ .	امدء		139 384	THE BUILDING CO. 1): 10 h
TWO VALLE	George		THE VEGRENMER BRUK	Mortgage 431030	Apr. 1979	0 3	3:30	LW .	139 139	Pt. NW INW I, Sec. 14-12-4.  Lot 27, pt. lot 28 Hiawatha Sub. at the Dells.
	i e		_			- 1	i	. 1	iーンフ	



FAULTLESS RECORD INDEX				11	1				
G	RANTOR  GIVEN NAMES A TO K	GIVEN NAMES L TO Z	GRANTEE	1. NO. OF INSTRUMENT 2. KIND OF INSTRUMENT	DATE OF	HOUR PA	- 11	BOOK PAGE	DESCRIPTION OF LANDS
LABANSKY, etal	Dean	,	Myron B. Stork, etux	431076 Land Cont.	1979 Apr. 30	8:30 A	м 📗	140 71	Cert. Survey 905 loc. $NW_{\mu}^{1}SE_{\mu}^{1}$ , Sec. 35-13-3 In. Lavalle
LaMAR		Roland	Earl A. Lyon, etux	431159 Satn.	1979 May 1	2:22 F	M	140 191	Volume_133_of_Mortgages_on_page_490.
LaMAR		Roland	Vernon LaMar, etux	431160 W.Deed	1979 May 1	2:22 F	11	140 192	Sec. 15-13-6.  W\frac{1}{2} \text{ form. platted lots 1 & 2 Blk. 15 Plat Dell Creek.}
AUGHNAN		Lynette M.	Farmers & Citizens Bank	431325 Mortgage		3:40 P	4 4	140 117	Lot 7 Countryside Sub. Vill. Sauk City.
LANDSINGER, Estate		Nora	Leo W. Landsinger, etal	431339 Fin.Jdgmt.	1979 May 8	9:25 A	1 4	140 146	Pt. SW4NW4, Sec. 28-13-2.
LAUKANT	Goldie	Max	Winfried Bartz, etux	431356 W.Deed	1979 May 8	2:35 PM		140 173	Pt. Assessor's lot 183 City Reedsburg. Pt. SE <sup>1</sup> <sub>u</sub> SE <sup>1</sup> <sub>u</sub> , Sec. 10-12-4.
LA BANSKY	Arland	Mary	General Telephone Company of Wisconsin	431802 Easement	1979 May 25	.	∥.1	: -	Pt. NWHNEH, Sec. 22-12-4 Town Reedsburg.
ATSCH		Mary A. Marvin_E.	Mutual Savings & Loan Association of Wisconsin	431821 Mortgage	1979 May 29	j	1	141	Lot 165 Hiawatha at the Dells Sub. Lake Delton.
AUBMETER	•	Margaret M. Ronald J.	The First National Bank and Trust Co. of Baraboo	431976 Mortgage	1979	2:50 P	1	141	Lot 64 Yellow Thunder Valley Sub. Town Delton.
ARSEN .	Howard C.	Lynden L.	Howard C. Larsen, etux	432018 Q.C.Deed	1979	8:30 AI	i	141 557	Pt. $E_2^1 S E_4^1 S E_4^1$ , Sec. 5-12-7. Pt. $SW_4^1 SW_4^1$ , Sec. 4-12-7.
ARSEN	Howard C.	Lynden L.	Howard C. Larsen, etux	432019 Q.C.Deed	1979	8:30 A	11 -		$N_{2}^{1}SW_{4}^{1}$ ; pt. $SE_{4}^{1}$ , Sec. 5-12-7. Pt. $SW_{4}^{1}NE_{4}^{1}$ ; pt. $SE_{4}^{1}NE_{4}^{1}$ ; pt. $E_{2}^{1}SE_{4}^{1}$ , Sec. 5; $NW_{4}^{1}NE_{4}^{1}$ , Sec. 8-12-7 e
	T. T. S. S. S. S. S. S. S. S. S. S. S. S. S.			432092	1979		1	L41	
AUKANT			e_George_FLaukant	Q.C.Deed_ 432093	1979	3:15 P	1	41	Pt: NW + Sec. 14, T12N, R4E. Pt: SE + N + Pt: SW + Sec. 14; N + N + N + N + N + SW + & Pt:
AUKANT		-	e George F. Laukant Western Federal Savings	Q.C.Deed 432162	1979	3:15 P	17	41	$SW_{\overline{4}}^{1}NW_{\overline{4}}^{1}$ Sec. 14, T12N, R4E. Pt. $SE_{\overline{4}}^{1}SW_{\overline{4}}^{1}$ , Sec. 3-12-4, being pt. Assessor's
10 All All All All All All All All All Al	David A.	Susan G.	and Loan Association .	Mortgage 432706	June 11 1979		1	64 142	Lot No. 41 City Reedsburg. Lot 6 Labansky Sub. Tn. Reedsburg
BANSKY	- Dan :	,	Kevin Jerome Pisha, etux	W. Deed 433005	July 3				in NE <sup>1</sup> <sub>4</sub> SW <sup>1</sup> <sub>4</sub> Sec. 12-12-4 Outlot 3 & lot 9 Plat of Sunrise Shore Tn. Merrima
AUTHER	HELEN	. At all all and a second and a	Dorothy Weinke	Q.C.Deed	July 18	12:20	PM		Lot 14 Pt. Lot 13 Blk 1 Vil. Merrimac, etc.  L.C. int. in: Pt. lots 3 & 5, lot 4 Blk. 2
AUFENBERG, Estate		Peter C.	Gertrude J. Laufenberg	433037 Fin.Jdgmt. 433191	July 20	9:30 A		183	Cummings' Add. Vill. Prairie du Sac.
LAMOND		Louise Walker Ralph Jr.	Bernard J. Baltes, etal	Satn.		10:50 VI	м∥ 3	392	Lot 7 All-Brite View Sub. in Gov. Lot 5 Sec. 10 & SW4SW4 Sec. 3, TION, R7E
AUFENBERG	Gertrude_J.		Steven M. Voss, etux	433454 W. Deed		9:30 A	M   9	11	t.Lots 3 & 5 all Lot 4 Blk 2 Cummings Add. Vil. Prairie
BANSKY	Jane A.	Thomas A.	Arland LaBansky, etux	433521 W. Deed	1979 Aug. 7	1:37 P	M 7		Pt. Lot 1 Blk 3 Clark's Add. City Reedsburg
	Ernest Harold F.	Leo W., Marvin	I. Earl Norton, etux	433532 Q.C.Deed.		8:30 AI	M	85	Pt. $SW_{\mu}^{1}NW_{\mu}^{1}$ Sec. 28, T13N, R2E
AUTHER .	Helen	Donald C	Dorothy Weinke	_433570 Satn.	1979 Aug. 9	2:15 P	и   1	L44 L35	Volume 289 of Mortgages on page 176
MASNEY	Kathleen C.	Ronald G. Patricia A. Roger A.	LaMasney Brothers, etal	433571 Assign.L.C.	1979 Aug. 9	3:05	PM	144 136	Volume 387 on page 445
AMASNEY	Kathleen C.	Ronald G. Patricia A. Roger A.	LaMasney Brothers, etal.	433572 W. Deed	1979 Aug. 9	3:05		144 137	Lot 2 Blk 1 Peck's Add. City Baraboo. Pt. Lot 1 Blk 1 Peck's Add. City Baraboo
MASNEY, Etal		Roger A. Ronald G.	LaMasney Brothers, etal.	433573 W. Deed	1979 Aug. 9	3:05 PI	1	L44	Lot 3 Blk 1 Peck's Add City Baraboo
MASNEY, Etal		Roger A. Ronald G.	LaMasney Brothers, etal	433574 W. Deed	1979 Aug. 9	3:05 PI	ı	L44 L39	Pt. NEuseu Sec. 36, Tl2N, R6E, City Baraboo
		Linda	The First National Bank	433610	1979		1	144 188	Pt. $NE_{\mu}^{1}NW_{\mu}^{1}$ Sec. 26, Tl2N, R6E.
AMARCHE, Etal		Thomas L.	and Trust Company of Barah	433639	1979		1	L44	Pt. SWunEu Sec. 2, Tlln, R6E
* Acomposite and a second and a	Arland '		Patricia A. Halloran Commodity Credit Corporati		Aug. 13		₩.	231 'iled	Pt. Lot 1 Blk 3 Clark's Add. City Reedsburg One Duncan cribmaster, etc. loc.
ARSON	COMMISSIONAM INSTITUTOR OF THE VENEZUE SEPTEMBERS (SERVICES SERVIC		Sauk County ASCS Office Baraboo Federal Savings	Fin.St. 433720	Aug. 14		1	<u>1</u> 44	SE共SE中, Sec. 4, T13N, R2E, Woodland Township.
WRENCE	David B.	*	and Loan Association	Mortgage. 433758	Aug. 15	2:35 P		372 144	Pt. NW <sub>4</sub> SW <sub>4</sub> Sec. 36-12-6
ARSON	Irene R.		The Baraboo National Bank	Asgmt.L.C. 433853	Aug. 16	3:10 P	M L	420 L44	Reel 144, Image 418.
MASNEY, Etal	** ** ** ** **************************		The Baraboo National Bank	453055 Mortgage 433924	1979 Aug. 21	1:30 P		571 14	Pt. $NE_{\mu}^{1}SE_{\mu}^{1}$ Sec. 36, Tl2N, R6E, City Baraboo, etc.
ATORRI,	Transference and a supplemental of languages at the case of the	Lila Phillip	Wisconsin Finance Corporat	on Assign.M			ผ ∥68	31	Reel 129 Image 707
A PORTA .	Anthony B.	. , , , , , , , , , , , , , , , , , , ,	Rita E. Schoeneman	434002 Q.C.Deed .	1979 Aug. 28	10:35 AI		300	Undivided ½ int. in Pt. Gov. Lot 2 Sec. 14, T13N R6E, etc.
RSON		Susan M. Terry M.	Joseph M. Aragon, etux	434013 W. Deed	1979 Aug. 28	2:35 P		AND DESCRIPTION OF THE PARTY OF	Lot 8 Blk 19 Peck's Add. City Baraboo
AUKANT G	eorge Fred	Patricia M.	George F. Laukant, etux	434171 W. Deed		8:30		L45 L09	Pt. NW <sup>1</sup> <sub>4</sub> NW <sup>1</sup> <sub>4</sub> Sec. 14, Tl2N, R4E
BANSKY	Daniel		Eugene A. Degner, etux	434270 W.Deed	1979 Sep. 10		ľъ	L45 244	Lot 7 Matousek's Add. City Reedsburg.
	Anthony P. Jr	•	etal Frank A. Schoeneman, Jr./	434316 Q.C.DEED	1979 Sep. 12		- 11	145	Lots 44,45 & 46 2nd Add. Sugar_Bowl Retreat_Sub
,	harles A.	Susan C.	Bank of Prairie du Sac.	434327	1979 Sep. 12		1	145 338	Lot 5 Blk. A Carlyn's Sub. Vill. Prairie du Sac.
UGHERY		Norma J. Larry L.	Bank of Spring Green	Mortgage 434451 Mortgage	1979 Sep. 18		1	L45	Pt. SEL, Sec. 2, T8N, R3E.
BANSKY	Bonadean Dean	Antonia e e e e e e e e e e e e e e e e e e e	Rick N. Holtz	434491	1979		1	145	
BANSKY	Daniel J.		The Reedsburg Bank	W.Deed 434867 Mortgage	Sep. 19 1979 Oct. 5	10:00 A	֓֞֓֓֓֓֓֓֓֓֓֓֓֓֓֓֓֓֓֓֓֓֓֓֓֓֓֓֓֓֓֓֓֓֓֓֓	584 146 175	W <sup>1</sup> / <sub>2</sub> lots 4 & 5 Blk. 8 Mott's 1st Add. City Reedsburg. Pt. Lots 3 & 4 Blk 12 Mott's First Add. City Reedsburg
ARSEN	Howard C.		Commodity Credit Corporations Sauk County ASCS Office	on 105954	1979	8:30 AI	737	LTED	Harvestore, etc. on $SW_{\frac{1}{4}}^{\frac{1}{4}}Sec. 5$ , Tl2N, R7E, Tn. Fairfi
TO COMMUNICATION OF THE PARTY O	Howard C.	Nailus P		434923 Abr.F.Jdt.	1979 0ct. 9		"∥ 1	146	
ARSON, Est.		Neilus R,	Lois I. Larson	435360	1979		1	259 L46	Lots 2 Blk 1 Junge's Rodneydale Sub. Vil. Sauk City
e BERGE		. Mary	John Onsager, etux	Land Contr 435399	1979		_1	932 L47	Lot 3 Orig. Plat Vil. Sauk City
AKY	Ethel	**************************************	Sheldon Lee	Pr.of Atty 435488	0ct. 31 1979	1	<b>АМ</b>	34 147	Power_of_Attorney See_record
LA BANSKY	Dan	Paula	James C. Schroeder, etux	W. Deed	Nov 2	10:00 A	M/	167	Lot 11 and 12 Labansky Sub. Tn. Reedsburg

13	LOCATE	NAME	BY	REFERENCE	то	KEYTABLE	IN	FRONT	OF	THIS	SECTION.
~ -											

	RANTOR		GRANTEE	1. NO. OF INSTRUMENT	DATE OF	1		1. BOOK	DESCRIPTION OF LANDS
SURNAME	GIVEN NAMES A TO K	GIVEN NAMES L TO Z	STARTER	2. KIND OF INSTRUMENT	MONTH DAY	HOUR	PART OF DAY	2. PAGE	
LAMB, Etal	Flora B. Jerrold E.	-	Farmers & Citizens Bank	435536 R.E.S.Agt.	1979 Nov. 6	8:30	AM	147 246	Pt. Lot 9 Blk. 33 City Baraboo form. Adams
Laberge		Mary .	John Onsager, etux	435617 Land Contr	1979		AM	147 361	Lot 3 Blk 18 Orig. Plat Vil. Sauk City
aberge	Karen M.	Mary .	The Federal Land	435643	1979			147	Pt.S3/4SW-NW- Sec. 28: Pt. S-NE- SW-SE- W-S
ANDSINGER	Harold F.	• птомминитоткироваты пункарыная перетоватоватынай перетоватоватын профессор	Bank of Saint Paul .	Mortgage 435879	Nov. 1 1979	8:45	AM	1400 147	Sec. 29; T13N, R2E. All Blk s 12 & 13 Orig. Plan
A MARCHE .	- Version produpated of Management with the Parties in American Advanced International American Advanced International American Advanced International American Advanced International American Advanced International American	Thomas L	Dennis J Jackson, etux	W Deed 435957	Nov 21	11:1	5 AM	753	Pt SW <sup>1</sup> <sub>4</sub> NE <sup>1</sup> <sub>4</sub> Sec 2 TllN R6E Pt Lot 2 all Lot 3 Blk 4 W T Kelsey's Add Vil
AUFENBERG	Betty	Milton	Kirchstein Realty Inc	W Deed	1979 Nov 27	8:30	AM	147 885	Prairie du Sac in SWHNEH Sec 1-9-6
AUDER	The state of the s	Lorraine J	Borden Inc	436018 Mortgage 436085	1979 Nov 2	10:3	MA _	148 52 148	Lot 4 Blk 3 Vil West Baraboo form Lyons
ARSEN	Edward H Jr	'Rita M	Bank of Prairie du Sac	R E S Agt	1979 Dec 3	1:55	PM	178 148	Pt SZNWLNWL Sec 15 Tlln R6E
ANGER	Kathryn Gilbert	* Hanta utilano-anoanaminintanoanaminin aniania. 74 dalahinintana	Richard C Schultz, etux	436384 Land Contr	1979 Dec 2	2:15	PM	612	$NE_{\frac{1}{4}}^{\frac{1}{4}}NW_{\frac{1}{4}}^{\frac{1}{4}}$ , $SE_{\frac{1}{4}}^{\frac{1}{4}}NW_{\frac{1}{4}}^{\frac{1}{4}}$ Sec21 T13N R2E
A BANSKY	Dan		William P Imhoff, etux	436422 W Deed		10:0	ф Ам		Lots 1 & 2 Labansky Sub in Tn Reedsburg in $NE_{4}^{\frac{1}{4}}$ Sec 12-12-4
LAUTHER, etal	Helen	T ANGENIC MENTAL PROPERTY ELECTRIC EL TELEM SELLAMINE TELEM PER PER CAMPALITATIONS A	Helen Lauther, etal	436434 Afdvt.Rel.	1979 Dec. 26	1:35	PM	148 689	Reel 103, Image 812. Pt. lot 11, lot 12, Blk. Vil. Merrimac. Pt. lot 15 Blk. 1 Orig. Plat Vil
AUDON		Lowell R	Thomas S Laudon, etal	436468 Q C Deed	1979 Dec 28			148	NW Sec 17 T8N R3E Tn Spring Green
AMPHIEAR	Jerry C	Myrtle		436748 W Deed	1980	2:30		149 194	Lots 26 & 27 Sunrise Shore Sub (Pt Frac 3 36-1
The related to 2007 of the proposed and the community of		MALCIE	United States of America	436836	1980			149	
AESEKE	Elgie A	. поставляющий объектирующего меня или и так пам на патистин дага	Farmers_Home_Administration	436912	1980	8:30		149	$NW_{\frac{1}{4}}^{\frac{1}{4}}NW_{\frac{1}{4}}^{\frac{1}{4}}$ Sec 4 Tl3N R4E Pt $NW_{\frac{1}{4}}^{\frac{1}{4}}NW_{\frac{1}{4}}^{\frac{1}{4}}$ Sec 9 Tl3N R6E City Wisconsin Dells:
A_FAVE, Etal	Edward J Jr	THE REAL PROPERTY OF THE PROPE	Carl C Johnson, etal	Q C Deed 436915	1980				Cert Surv Map 350
A FAVE, Etal	Edward J Jr	,	Holidel, Inc.	Q C Deed 437010	Jan 23	8:30	AM	149 432 149	Pt $NW_{44}^{1}NW_{44}^{1}$ Sec 9 Tl3N R6E City Wisconsin Dells
ARSEN	Howard C	. 1 is also 11 11 11 states at minimizer improprient the last are are brokening.	Adams Marquette Electric Cooperative	Esmt	Jan 28	1:00	PM.	679	Pt SW4SW4 Sec 4 Tl2N R7E
AUKANT	Goldie	Max G	Richard Laukant, etux	436985 Land Cont	1980 Jan 28	8:30	AM	649	$E_{2}^{\perp}NE_{4}^{\perp}NW_{4}^{\perp}$ Sec 23 & $NW_{4}^{\perp}NE_{4}^{\perp}$ Sec 23 & $SE_{4}^{\perp}NE_{4}^{\perp}$ w/exc Sec 15 & Pt $SE_{4}^{\perp}SE_{4}^{\perp}$ & $SW_{4}^{\perp}SE_{4}^{\perp}$ Sec 14-12-4, etc
BORENZ, Etal	Astrid B		Arthur C Kurth, etux	437132 ] W Deed	1980 Feb 4	1:55	PM	149 875	Lot 1 Cert Surv 1029 Vol 4 Page 1029 in $NE_{4}^{1}SE_{4}^{1}$ Sec 2TllN R7E Tn Greenfield
LA BANSKY	Daniel J	A CONTROL OF THE PARTY OF THE P	Keith C Krueger, etal	437150 W Deed	1980 Feb 5		:	149 909	Pt Lot 8 Ulrich's Add City Reedsburg
ABORENZ, Etal	Astrid B	with a maked to a new organism of America Artificial Anti-America Anti-America and America and America and America Anti-America and America Anti-America and America Anti-America Anti-America and America Anti-Ameri	Douglas W Caves, etal	437159 W Deed	1980 Feb 5	2:45		149 922	Lot 2 Cert Surv 1029 Vol 4 Page 1029 in $NE_{\mu}^{1}SE_{\mu}^{1}$ Sec 2 TllN R7E In Greenfield
A_FAVE,_Etal	Edward J Jr		Carl C Johnson, etal	437279 W. C Deed	1980	3:30		150	Pt NWLNWL Sec 9 Tl3N R6E City Wis Dells
·	Edward J Jr	о поменьности имперено уполительностических почет импер	1 7 70 7 1 1 1 1 1 1 1 1 1 1 1 1 1 1 1 1	437280 Q C Deed	1980 Feb 1			150	Pt NW LNW Sec 9, Tl3N R6E City Wis Dells
A FAVE, Etal		, ar man ar ar anticompression on a f as an one on the contract to	Holidel, Inc Wisconsin River Developmen	t 437314	1980			150	Volume 5of Lis Pens on page 269 and Volume 5 of
LA RUE, Etal Int Ptf	A STANDARD REPORT OF THE PROPERTY OF THE PROPE	o antisether-concretium interestration between two success encountermonograms is	Corporation, etal Dfdts	Order 437403	Feb 18		AM	150	Lis Pens on page 277
AMB	Jerrold E	Linda K.	Roger R Ystad	Land Contr 437616	1980	3:39	PM	150	Pt Lot 8 Blk 23 City Baraboo form Adams
LAMARCHE		Thomas L.	The Baraboo National Bank Commodity Credit Corp	R.E.Sec.Agt. 107592	Mar. 5	9:15	AM		Pt. NETNWT, Sec. 26, Tl2N, R6E. Madison silo on
AUKANT	and the state of t	_Marvin	Sauk County ASCS	Fin St 437747	Mar 13	9:20	MA	FILED	$NE_{+}^{1}NW_{+}^{1}$ Sec 13 TllN R4E Tn Westfield
AUDON	a province and the second seco	Lowell R	Thomas S Laudon, etal	Q C Deed	Mar 14	8:30	AM	877	NW Sec 17 T8N R3E In Spring Green
AUDON	a ; managerousperson standard man are managed and any part upon an and a companie a	Lowell R	Thomas S Laudon, etal	437748 Q C Deed		8:30	MA	150 878	NW <sup>1</sup> / <sub>4</sub> Sec 17 T8N R3E Tn Spring Green
ABANSKY, Etal	Dean	No. we assume the content of the con	Boyd J Potter, etal	437853 L Contr 437869	1980 Mar 20	8:30	AM	151 72	Pt Wasel Sec 35, Ti3N, R3E, etc
ANGNER, Ptff.	Jacqueline A Kenneth J		Robert G Sigrist, etal Dfd		1980 Mar 21	8:30	AM	309	Reel 136 Image 481 Pt NW4NW4 Sec 27 Tl2N R6E Tn Baraboo
LARSEN	Eugene		Commodity Credit Corp Sauk County ASCS	107653 Fin St	1980 Mar 21			FILED	Harvestore, etc on SW SW Sw Sec 19-12-7 In Fair
LADRON	- ALL-MILLIAN E MILLEN CONTROL OF MANAGEMENT AND MA	Virginia	Roger H. Gehrke, etux	438095 Land Contr	1980			151 436	Pt SE Sec 9, Tl2N, R4E ( Pt. Assessor's lot 2 & 261 City Reedsburg)
LADRON	George	ATL8TITA		438083	1980			151	
LANGHAMMER	Harold		Richard M. Rhey, Jr State of Wisconsin Depart-	Affidavit 438331	Apr   1   1980 _			421 151 837	Lot 9 Blk 24 City Baraboo form. Adams Pt. $NE_{+}^{1}SE_{+}^{1}$ Sec 8, T9N, R4E. $SE_{+}^{1}SE_{+}^{1}$ Sec 8, T9N, $NW_{+}^{1}SW_{+}^{1}$ Sec 9-9-4, tn. Franklin, etc.
AUBMEIER, Etal	Joseph F.	Rosina	ment of Agri, Trade, etc, eta State of Wisconsin Depart	438332	Apr. 17		1	837 151	NWLSWL Sec 9-9-4, tn. Franklin, etc. Pt. NELSEL Sec 9, T9N, R4E. SELSEL Sec 8, T9N,
AUEMEIER, Etal	Joseph F.	Rosina	ment Agri, Trade, etc etal	Farm Pres 438378	Apr. 17	***************************************		151	Pt. NELSEL Sec 9, TON, RHE. SELSEL Sec 8, TON, NWLSWL Sec 9-9-4, etc Tn. Franklin Pt. Lot 29 Assessor's Plat Vil. Lime Ridge in
LADIKA	Joseph	Marie	State Bank of Cazenovia	430370 CRES Agt 438379	Apr. 21	8:30	AM		Pt. W2SW4SE4 Sec. 32, T12N, R3E Undivided 2 int in Pt. NW4SW4 Sec 12, T12N, R4
LA_ROWE	To the set of a success of the set of the se	Myron E.	Kenneth J. Brenner, etal	W. Deed	Apr. 21	. 8:30	MA	11	(Lot 1 Cert. Surv 339 Vol. 2 Page 339, etc.)
ANTZ	Alene M	Paul D.	State of WIsconsin Depart- ment of Veterans Affairs	438710 Mortgage		.a9:4	AM		Pt. $SE_{4}^{1}NW_{4}^{1}$ Sec 36, Tl2N, R6E
AKY	Florence Ann	Leo J.	Stephen R. Dott, etux	438949 Land Cont	1980 May 2	27 12:	+5 F	152 м 867	Pt. NW <sup>1</sup> <sub>4</sub> SE <sup>1</sup> <sub>4</sub> Sec 21, T13N, R6E
amasney	Kathleen C.	Roger A., Pat Ronald G.	ricia A. The Baraboo National Bank		1980 May 27	1:45	PM	1 <i>5</i> 2 875	
aMASNEY, Etal		Ronald G Roger A.	Baraboo Federal Savings and Loan Association	439006 Mortgage	1980		Φ.PM	153	Pt. NW4SW4 Sec 36, T12N, R6E
LAKE	Bernice B	,	Community Development Auth. of The City Baraboo	439075 Mortgage	May 29 1980 June 3	9:45	1	153	Pt. Lot 4 all Lot 5 Blk 13 Orig. Plat City Bar
LARSON	Alan D.	Linda K.	Western Federal Savings and Loan Association	439632 Mortgage	1980 July 3	10:0		153	Lot 51 Huntington Park Add. City Reedsburg in NW1 Sec 11-12-4
A FAVE, Etal	Edward J.,J	- INCLUS AND ALLIES A RESPONSE AND AND PROPER AMERICAN AND PROPERTY.	Holidel, Inc.	439757 Esmt.	1980 July 14	3:35	1	154	Lot 1 Cert. Surv. 1024 in $NW_{\overline{4}}^{1}NW_{\overline{4}}^{1}$ Sec 9, T13N, R6E, City Wisconsin Dells
	Gloria J. Donald L.		Bank of Spring Green	439843 Mortgage	1980 July 1		o PM	154	Lot 2 Cert. Surv. 1065 Vol. 4 Page 1065 in
LARSON	PORTO TO	Ruthann M.		439875	1980		***************************************	154	$SW_{+}^{1}SW_{+}^{1}$ Sec 6-8-4
LAWRENCE	C. ANNOUNCED TO SERVICE OF THE SERVICE STATE OF THE	Raymond E. Yvette C.	The analysis and the consistent consistent of the absolute of the constant of	439909	1980	기 9:15		340 154	Pt. $NE_{\mu}^{1}NE_{\mu}^{1}$ Sec 11, Tl2N, R7E,
LARSON		Lars F.	Town of Woodland	Q.C.Deed	July 22	9:40	AM		Pt. $SE_{\mu}^{1}SE_{\mu}^{1}$ Sec 4, Tl3N,R2E

DOCATE NAME BY REFERENCE TO KEYTABLE IN FRONT OF THIS SECTION.

FAULTLESS RECORD INDEX										
G	GIVEN NAMES A TO K	GIVEN NAMES L TO Z	GRANTEE	1. NO. OF INSTRUMENT 2. KIND OF INSTRUMENT	DATE		HOUR	PART OF DAY	1. BOOK 2. PAGE	DESCRIPTION OF LANDS
		Sharon D.H.	Baraboo Federal Savings	440067	1980		<u> </u>		154	
LANTIS		Larry R. Yvette C.	_and_Loan_Association	Mortgage_ 440057	1980		10:05	AM		Pt. SE <sup>1</sup> <sub>4</sub> SE <sup>1</sup> <sub>4</sub> Sec 34-13-7
LARSON		Lars F.	Town of Woodland	Q.C.Deed	July	7 30	8:30	AM	154 590	Pt. SE <sup>1</sup> <sub>4</sub> SE <sup>1</sup> <sub>4</sub> Sec 4, T13N, R2E.
LaROWE		Rosemary Myron E.	James P. Gerlach, etux	440124 W. Deed	1980 Aug.	.  1	8:30	AM	- 154 - 683	Undivided 1/2 int. in: Lots 11,12, & 13 Blk 20 Orig: Plat City Reedsburg
A AND CONTROLLED	Karen		Production Credit Assoc. of Baraboo	440198 Mortgage	1980		2.20	) IDM	154 798	Pt. $SW_{\overline{4}}^{1}NW_{\overline{4}}^{1}$ Sec. 28; Pt. $S_{\overline{2}}^{1}NE_{\overline{4}}^{1}$ Sec. 29, T13N, R2E. All Blks 12 & 13 Orig. Plat Vil. Valton, etc.
ANDSINGER	Harold	· contribution of food administrators of antient many street thanks are so, y one say	Baraboo Federal Savings	440260	Aug 1980	I	2;30		154	
ANTZ	Alene M.	Paul D.	and Loan Association	Mortgage 440475	Aug.		10:3	.5 Al		Pt. $SE_{\overline{4}}^{1}NW_{\overline{4}}^{1}$ Sec 36, Tl2N, T6E Pt. Lot 1 and $N_{\overline{2}}^{1}$ Lot 2 Blk 10 Orig. Plat
_LARSON	Arthur R.	Vera K.	Robert B. Radcliffe, etux	Land Contr	Aug.	20	8:30	AM	155 278	Vil. Spring Green Lot 2 Blk I Peck's Add. & Lot 3 Blk 1 Peck's Add.
LA MASNEY, Etal	İ	Roger A. Ronald G.	Roger A. LaMasney	440802 W. Deed	1980 Sep		2:05	PM	155 774	Lot 2 Blk I Peck's Add. & Lot 3 Blk 1 Peck's Add. City Baraboo, etc.
•	. In considerate the Arthurstandontologic than to their town a set of the control	Roger A.		440804	1980	) [	1		155	
A MASNEY, Etal	- Alice v. v. v. Alice Condition v. Marco, and al. v. v. v. v. v. v. v. v. v. v. v. v. v.	Ronald_G Roger A.	Ronald G. LaMasney	W. Deed 440803	Sep.		2:05		11	Pt. $NE_{\frac{1}{4}}^{1}SE_{\frac{1}{4}}^{1}$ Sec 36, Tl2N, R6E, City Baraboo
A MASNEY, Etal		Ronald G.	Roger A. LaMasney	Assign.L.C.	Sep.	4	2:05	PM		Volume 387 of Deeds on page 445
LaROWE, etal		Rosemary Myron E.	City of Reedsburg	440879 Mortgage	1980 Sep.		8:00	AM	155 941	Pt. lots 11 & 12 Blk. 20 Orig. Plat City Reedsburg.
LaROWE, etal		Rosemary Myron E.	City of Reedsburg	440880 Sec.Agmt.	1980 Sep.	0 10	8:00	AM.	156	See Record.
TOTIONTIS COURT		Rosemary		_440881	1980	d			156	
LaROWE, etal		Myron E.	City_of_Reedsburg	Asgmt.Rents	_Sep		8:00	AM	14	Pt. lots 11 & 12 Blk. 20 Orig. Plat City Reedsburg,
LaROWE, etal		Rosemary Myron E	The Reedsburg Bank	440882 R.E.Sec.Agt	n -		8:00	AM	156 23	Pt. lots 11,12,13 Blk. 20 Orig. Plat City Reedsburg.
·	,	Rosemary	The Reedsburg Bank	109255	1980		8:00		Filed	All office equipment, etc. loc. Pt. lots 11 & 12
LaROWE, etal		Myron E. Patricia A.	Baraboo Federal Savings		_Sep.				156	Blk. 20 Orig. Plat City Reedsburg. Lot 1 blk 1 Peck's Add. City Baraboo being
A MASNEY		Roger A.	and Loan Association	Mortgage	Sep	17	10:55	AM	316	pt. NW\(\frac{1}{4}\)SW\(\frac{1}{4}\) Sec 36-12-6
A MASNEY	A MICH CHRONOLERICO OF THE MICHIGAN AND AND AND AND AND AND AND AND AND A	Ronald G.	The Baraboo National Bank			22	3:20	PM	156 450	Pt. NEuseu, Sec. 36, Tl2N, R6E City Baraboo, etc.
AUBMEIER	John W.	Nancy G.	Mitchell P. Benson, etux	441405 W.Deed	1980 Oct.	)	9:15		156	Lot 33 Lubec Meadows 1st Add. Vill. Prairie du Sac.
				441432	1980	)   	<b>i</b>		156	Pt. SWINEI, Sec. 16-13-6.
ARSEN	James E.	_Suzanne_S	Daniel J. Witecha, etal	W.Deed 441527	_0ct。 1980	. _8	9:45	AM	157 157	Lot 4 Country Estates Sub. Vill. Lake Delton
A BANSKY	Daniel J.		The Reedsburg Bank	Mortgage	_Oct.	13	10:30	AM	78	Pt. lots 3 & 4 Blk. 12 Mott's 1st Add. City Reedsbur
AKS, etal		Rachel	Gertrude Sadoff	441661 Q.C.Deed	1980 Oct.		2:20	PM	157 364	Lot 7 Blk. 1 Bluff View Add. City Baraboo.
	Gloria J.			441793	1980 Oct				157 538	
LARSON	Donald L.	Sheila A.	Bank of Spring Green	Mortgage 441916	198	d			157	Pt. SW4SW4 Sec 6, T8N, R4E, Tn. Spring Green
LAWINGER	and of the control of	Richard A.	Kevin J. Bauer, etal	W. Deed	Nov.	3	8:30	AM	1	$NE_{4}^{1}NE_{4}^{1}$ & $N_{2}^{1}SE_{4}^{1}NE_{4}^{1}$ Sec 25, T9N, R3E
AUTENBACH	Idelle J.	Richard L.	Baraboo Federal Savings and Loan Association	442007 Mortgage	1980 Nov.	1 5	10:45	AM	157 839	Pt. SETNET, Sec. 22, TllN, R3E etc. Pt. lots 1 & 2 Blk. 2 English's 2nd Add. City Barabo
LANDMEIER	Ellen M.		Wayne L. Landmeier	442122 Q.C.Deed	1980		8:30		158	Lot 11 Owl Add. Lake Redstone Sub., etc.
	LELLEN, M.		-	442211	1980	) "			158	Vol. 260, page 547 & Vol. 326, page 285 except
LANGHOLFF, Estate		Stanley W.	Josephine Langholff App.T		Nov.		8:30	AM		Vol. 337, page 157, Vol. 329, page 700 & Vol. 332,
LANE		Scott A.	Victoria A. Lane	442254 Q.C.Deed	Nov.	18	11:30	AM	158 417	Lot 4 Blk. 12 Moore & Drown's Add. City Baraboo.
LA_MARCHE		Linda Thomas	Wisconsin Finance Corp.	442376 Mortgage	1980		9:40	Ам	158 647	Pt NELWE Sec 26, T12N, R6E
Per.Rep.		Inomas	_	442386	1980	1		/	158	
LA BIANCO, Estate by/	Anna		Richard T. Vogel Production Credit	Per.Rep.Deed 442430	Nov. 1980	. 24	3:05	PM_	658 1 <b>5</b> 8	Pt Assess.Lot 30 Vil Merrimac, TlON, R7E.
LABUS	Jean M.	William C.	Association of Baraboo	Mortgage	Nov.	26	2:00	PM		Pt. SEuswi, Sec. 29, Tl2N, R4E, Tn. Reedsburg.
LARSON	Cynthia Curtis		Alan W. VonBehren, etal	442443 W.Deed	1980 Nov.		10:40	AM	158 731	Lot 5 Lubec Meadows loc. SE填NW填, Sec. 1, T9N, R6E Vill. Prairie du Sac.
r.41(7)	73.2.5			442517	1980				_158	
LAMB, etal	Jerrold E.		Roger A. LaMasney	Land Cont.   442561	Dec. 1980	2	10:35	AM	852 158	Pt. lots 8 & 9 Blk. 33 City Baraboo, form. Adams.
Lamasney		Roger A:	The Baraboo National Bank	CRES Agt	Dec	4	1:25	PM	923	Lots 2 & 3 Blk 1 Peck's Add. City Baraboo
LARSON .	Crisella P.		Curtis Larson, etux	442599 Satn.	1980 Dec.		11:30	ДМ	159 51	Volume 276 of Mortgages on page 196.
The minimum properties and suppliers from a supplier of the state of t	*	M		Satn. 442653	Dec. 1980				159	Pt
LA RUE .	Cecelia	Maurice W.	Ralph Hearn, etux United States of America	Q.C.Deed 442695	Dec 1980		10:3		159	$SW_{\mu}^{1}SE_{\mu}^{1}$ Sec 9, Tl2N, R3E
AUTENBACH	Deborah J.		Farmers Home Administration	n Mortgage	Dec	11	3:50	PM	204	Lot 4 Blk 5 Case's Sub. City Baraboo
ARSON, Estate	<i>.</i>	Sherman	Crisella Larson	442830 Fin.Jdgmt.	1980 Dec.	. 19	4:25	PM	159 <sub>-</sub> 447	Final Judgment - See Record.
LANDER, Etal		Robert	BMKM Properties	Fin.Jdgmt. 442841 Amend. Agt.	1980				19	
MARIE MARIE		Redonna	State of Wisconsin Depart.	442937	1980		10:15		159	2nd Amend. Limited Partnerhsip Agmt.  Elone   Elone
ANKEY, Etal	e regge com ou man man man man manadefunktive-delet have themptoods to a tables seek	Richard	Agri. Trade, etc, etal	Farm. Pres. 442962		30	8:30	AM	617	$NW_{\frac{1}{4}}^{\frac{1}{4}}NE_{\frac{1}{4}}^{\frac{1}{4}}$ , $SW_{\frac{1}{4}}^{\frac{1}{4}}NE_{\frac{1}{4}}^{\frac{1}{4}}$ Sec 8-13-2
AMPMAN	James C.	Marilyn E.	Wayne R. Nemitz, etux	W. Deed	Dec		2:45	PM	159 661	$SE_{4}^{1}NE_{4}^{1}$ Sec 1, Tl3N, R3E, Tn. LaValle
					<b></b>	-				
				-						
T MANIFEST IN MINISTER SECURITY AND SECURITY										
The state of the s				er som sekkontrinskrinkrinkrinkrinkrinkrinkrinkrinkrinkrin						
	•									
N. W. (1997) C. P.							- , 1			
										,
		,					,			
	t and the little and the same time are an experience and the little and the property and the little and the lit					†				
				!				- 1		·

GENERAL INDEX—GRANTOR

FAULTLESS RECORD INDEX

GRANTOR

GRANTOR

CRANTEE

1. NO. OF INSTRUMENT DATE OF RECEPTION

	FAULTLESS RECORD INDEXG	RANTOR		GRANTEE	1. NO. OF INSTRUMENT	DATE	OF RECI		1. BOOK	DESCRIPTION OF LANDS
	SURNAME	GIVEN NAMES A TO K	GIVEN NAMES L TO Z	GRANTEE	2. KIND OF INSTRUMENT	MONTH	DAY H	OF DA	2. PAGE	
	LEISTER	Henry		Durward V. Savage, etux	31,8205 W.Deed	1966 Jan.	552	35 P	327 1 245	Part: $SE_4^{\frac{1}{4}}$ $NW_4^{\frac{1}{4}}$ and $NE_4^{\frac{1}{4}}$ $NW_4^{\frac{1}{4}}$ of Section 12, T9N, R6E.
	LEYKAUF, Etal	Edna	Nagaran ngahir nga nagaran ngangan panggan ngangang Ninth Arabita ngangan nagaran ng		348381 Scenic Esmt.	1966	1 1		327	Pt: $SW_{\frac{1}{4}}^{\frac{1}{4}} NW_{\frac{1}{4}}^{\frac{1}{4}} \& \text{ the } NW_{\frac{1}{4}}^{\frac{1}{4}} \text{ of Sec. 3, T8N, R5E,}$
	LEYKAUF, Etal	DUIG	Walter		348382 Scenic Esmt.	1966			327	Sauk County, Etc. Part: SW4 NW4, Section 3, T8N, R5E, Sauk County,
		Hazel L.		City of Baraboo	348459	1966	.		327	Pt. SW SE Sec.27 T12N R6E etc.
_	LEONARD	_Eldan_L	III The Terine	a municipal corporation William H. Mueller, etux	W. Deed	1966		00 PM	327	
	LINDLOFF	-	Wilhelmina	* *	W.Deed 348531	Feb. 1966		35 PM		Lot 5, Block 2, Lieder's Add. to North Freedom.
	LITZ, Estate		Pansy Rosa	James Edward Litz	CertTerm. 348576	Feb.	1_3:	20 PM		Pt: NW of Sec. 27, Tl3N, R5E.
	LIESSMAN		Otto F.	Edward F. Schrank, etux	Satisfaction 348901	n Feb.	88	30_AM	233 441 328	Volume 141 of Mortgages on page 391 Lot 6, Block 7, Post & Hoxie's Addition to the
	LIVINGSTON, Etal	Dojer F	Marie	Clara Hanke, etal	Q.C.Deed 348935	Mar. 1966	7_8	30_AM		Village of Spring Green.  Part: NE <sup>1</sup> / <sub>4</sub> NW <sup>1</sup> / <sub>4</sub> Sec. 17, T9N, RSE.
	LEYKAUF	Daisy E. Earl E.	by a grant course for the manager controller course controllers. The first controllers	Farmers State Bank	Mortgage 349170	Mar. 1966	9 8	30 AM	22	NWANWA Sec. 3; Part SWANWA Sec. 3; Part NEANEA
	LEYKAUF	Edna		Clifford Kaufman etal	W.Deed	Mar.		1:00 PM	Ia .	Sec. 3 T9N R5E etc.
	LEEHR .	*	Mary A. Norman H.	The Baraboo National Bank	349368 Mortgage		8 1	1:30_A	234 M_387	Pt: NW4 Sec. 19, Tl2N R7E £7C.
	LEVY	Charlotte S.	Marion I.	John C. McKenna, Jr.	349432 W. Deed:	1966 Apr.	15.8	:30_AM	329	Lot 28, Lot 35, Lot 38, Lot 39, & Lot 40, Plat of Pineland, Unit Two, Town of Spring Green
	LEVY	Charlotte S.	Marion I.	John C. McKenna, Jr. etal	349589 W.Deed	1966 Apr.	27 8	3: 30 AM	329 249	Lot 37, and Lot 42, Plat of Pineland, Unit Two, Town_of_Spring_Green
	LEINENKUGEL, Estate	Harold		Ethel Leinenkugel	349645 Jdgmt.Sum.Se	1966	29 2	:00 PM	329 311	Lot 3 Block 38, Village of Sauk City.
	LENERZ	Irene		A. J. Wetzel, Jr., etux	350066 Satn.	1966 May	27 3	3:05 PM	235 236	(Lot 10 Blk 6, Steidtmann's Add-Vil. Sauk City.)
	LICHTENWALNER	Bennie E. Harley J.		Farmers & Citizens Bank	350068 Mortgage	1966		ĺ	235 237	Lot 10, Block 6, Steidtmann's AddVil. Sauk City.
· · · · · · · · · · · · · · · · · · ·	LICHTENWALNER	Bennie E. Harley J.	,	Wisconsin Department of	350069 Mortgage	11 TOKA	1 1		1 23E	il e la companya di managara di managara di managara di managara di managara di managara di managara di managar
				Veterans Affairs	350264	1966		}	1.330	E'z NE'z Sec.16 T10N R3E. S'z NE'z; N'z SE'z; Pt: NE'z
	_LEHNER,_etal	Alois Eleanore C.		Delia Keegan	25027.2	17.066		1	1 219 ·· 330	
	LITTLE	Allan James	1.7.7.7.4	Russell C. Miller, etux	W.Deed 350333	June 1966	14 -	10:25AI	1 281 330	Pt: NE <sub>4</sub> Sec. 34 T12N R6E. Part of NE <sub>4</sub> NE <sub>4</sub> Sec. 12, T9N, R6E, located in the
	I.EAHY .		William E.	Village of Sauk City	350441	1966		30 AM	330	Village of Sauk City.  Part Block 14, Mott's First Add. City of Reedsburg.
- And the second	LINDOW, Estate	A. H.			d.F.Jdt. 350581	1966		1	389_ 330	Lots 1, 2, 3, and 4, Block 3, Dells Manor Unit
	LINDSAY	Beth, By Ad. Irene M.		Clarence A. LePage, etux	Ex.Deed 350619	July 1966	1 8	30 AM	521 330	No. 1, Village of Lake Delton.
	LEMM	Carl W.		Vilas E. Craig, etux	W.Deed350748			30 AM	557 330	All of Lot 8, & Pt: Lot 9, Blk 14, Village of Pr.du
	LINDLOFF, Estate	Albert		Ethel Lindloff	Cert-Term.	July 1966	12_1:	1:30 Al	1 649 236	Lots 1, 2 and 3, Block 8, Dells Manor Unit No. 1, nowin the Village of Lake Delton.  NW4 NE4 Sec.4, T13N R3E. Sh NW4 subject to Easement;
	LEBER	Daniel J.	Olive E.	State Bank of Cazenovia	350844 Mortgage 351512	July 1966	19	8:30 A	97 332	Swa NEw Sec. 4, T13N R3E.
	_ LEIST	Charles F.	Yvonne	Theo J. Molzahn & Sons	W.Deed 351560	Aug. 1966	24 8	30 AM	12 236	Part Block 23, Original Plat, City of Reedsburg.  Part NW4Corner NW4SW4 Sec. 27, TllN, R5E;
	LENKE	- Marine - Marine Marine and Constitution of the Constitution of t	William J.	Bank of North Freedom	Mortgage   351867	Aug.	29	8:30 A1	575_	Part NE Corner NW4SW4 Sec. 27, TllN, R5E;
	LEATHERBERRY	David A.	about the same and	Baraboo National Bank	Mortgage		20 1	1:00 PI		Lot 14, Ritz Corners Sub., Vil. WestBaraboo.
	LEISER	Edith Gary R.	Telepor ( Allendrick), agranication agrangements in the colors of database company	Farmers & Citizens Bank	352068 Mortgage			  :30 PM		Wa Lots 1 & 2 Blk 9 Village of Sauk City.
ž.	LESTER	Gladys M.	,	Lloyd D. Drescher	352113 Po.Of Atty.	1966 Oct.	7 3	:45 PM	332 678	Power of Attorney, See Record
	LIESSMAN, Estate		Otto	Robert H. Liessman etal	352155 F.J.dt.	1966 Oct•	11 2	2:00 RI	332 726	El Lot 6 Block 3, City of Reedsburg.
	LEBER	Daniel J.	Olive E.	Thomas R. Mihm, etal	352241	1966		8:30 A1	333	NW4NE4 Sec. 4, Tl3N, R3E; Part NE4NW Sec. 4, Tl3N, R3E;
	LEWIS	Erna	Orville L.	Daunene Shaw	352563	1966		:30 A	333	NW+NW+: Part SW+NW+ Sec. 28: NE+NE+ Sec. 29:
,	LEAKAKOS	Gus	Marge	Thomas J. Murray, etal	W.Deed 352581 Mortgage	11966	1		237	W\frac{1}{2} SE\frac{7}{2} NW\frac{1}{4} Sec. 21, All in Tl2N, R7E;  Lot 27, Part Lot 28, Hiawatha Sub. at the Dells;  Lots 41-42-43-44-45-48-49-50-51-52 of above Sub.ETG
	LINDLOFF	Elmer	Lucille	Gerald Sosinsky, etal	352598	1966		:30 A	237	Volume 230 of Mortgages on Page 302.
			Robert M.		352822	1966			238	
	LEONE		MAKAKANBY* Barakanby*	Ranadan: Nahiring hydrik *	# hmagga	VIKOVAR	1 .			Volume 223 of Mortgages on Page 81.
	I ANE		Nona and	Weschest Henry West Xol *	X*X*XEXEX*X X352d6X*X*	XIIX66	*X*X**	SE WAY	2384	·X+Rond xubinbix obe b+ 35 X+Nexny +X6N; (#
0	CONTRACTOR OF THE PROPERTY OF	and the Committee of the State	Transity XoXx	Netichaus-Xa-Kauine	353024	1966	1 1	1	# 238	
	LECHNER	Joseph	Leona	Richard J. Meixelsperger,	353376	1967		- 1	238	Volume 222 of Mortgages on page 山地。
	LE MOINE	H erbert G.	Marilyn J.	State Bank of Platteville	Mortgage 353747	1967			335	ENERSEZ; SERSEZ Pt. SWRSEZ Sec. 18, Tlan, RSE, ETC.
	LEOPOLD MEMORIAL TR	UST, Aldo, by	Trustees	Nature Conservancy, Inc.	W.Deed· 353771	Feb.	20 8	8:30 A1	265 239	NW SW Sec. 1 TION, R5E; According to Gov't Survey Pt: SW SE Sec.16, TION R5E; SE SW Sec.16; NW NW
	LITSCHAUER	Jack!	······································	Frank Litschauer	Mortgage	Feb.		L:35 PM		Sec.21; Pt: NE NW Sec.21 Pt: SW NW Sec.21, etc.
	LEINENKUGEL,	Harold Sr.		Ethel Leinenkugel	353867 Rel.G.Tax	1967 Mar.		00_AM	406_	Lot 3 Blk 38, Village of SaukCity.
	LEINENKUGEL	Ethel	and the second s	Norbert 4. Baier, etux	353868		2 9	CO AM	407	Lot 3 Blk 38, Billage of Sauk City. SE NH 3; Part SE NE 4; Part SwaNE 4; part NE SWA
3 "	LeMOINE	Gaylord H.	Iorraine V.	Walter P. Meyer	Mortgage			20 P	ř.	All Sec. 20, T12N, R5E;
	LEHNER	Joseph	Leona	Edward Prem, etux	Land Cont		238			Pt: NWA NE 28-10-4; RX: St NWA; NWA NWA SWA Sec. 28 Na SEA; Pt: SWA NEA; Pt: NEA SWA Sec. 29-10-4; etc.
	LECHNER	Joseph	Leona	Raymond Brickl, etux	354180 W.Deed	1967 Mar.	30 4	:45 PI	3 <b>3</b> 6	SWA SWA, NA SWA, NEW SWA, SEA NWA, all in Sec. 13.
				A CONTRACTOR OF THE PROPERTY O	11	li .	1		1 -0	The state of the s

FAULTLESS RECORD GRANTOR DATE OF RECEPTION 1. BOOK GIVEN NAMES A TO K GIVEN NAMES L TO Z GRANTEE DESCRIPTION OF LANDS SURNAME . KIND OF INSTRUMEN DAY HOUR 2. PAGE MONTH Irene M. 354543 48 336 LEMM Bank of Prairie du Sac-26 10:50 Pt: Lot 3, Blk 6, Original Plat, Vil. Prairie du S Lot 2, Block 1, Junge's Rodneydale Subdivision to Carl W. **Mortgage** 354587 1967 Florina M. Neilus R. Larson, etux 28 4:35 453 LENERZ Howard John PM the Village of Sauk City. W. Deed April Lots 12, 13, 14,15, W Lot 16; Lots 143-144-145-146-336 568 1967 354695 LITTLE Allan J. Eleanore C. Little 9 8:30 ΑM W. Deed 147-148-149-150-151-152 to 160 inclussive-Hiawatha at the Dells May Florina M. 354728 1967 240 Lots 35 and 36, Block Three (3), W. H. Jacob's LENERZ Howard J. Baraboo Fed. Savings & Loan \_Mortgage 354884 158 Subdivision, Village of Prairie du Sac May 1967 10 4:20 Marie E. State of Wisconsin 337 Lot 1, Block 4, Edna Park Sub., TllN, R6E; Sec. 24; William E. Conservation Commission IE IDHOLDT 19 10:45 Option May A south shore leashold parcel-expires 1971. 354915 .W.Deed 1967 337 Lots 9 and 10, Block 3, Owen's Subdivision, LEY Ivan Theon J. Keller, etux 22 9:30 May Village of Prairie du Sac. E 45 feet of W 90 feet of Lot 6, Block 40, in 37 337 78 1967 354941 Johanna Wendelin J. Coenen, etux LINDEMER May 23 | 11:55 AM the Village of Sauk City. W.Deed 355099 1967 337 (Mykola Petrasz, etal) LITTLE Allan J. Eleanore C. Little 225 sgmtL.Cont. June 2 8:30 Volume 288 of Deeds on Page 627 Lots 12-13-14-15-W 16- & Lots 143 - 160, inclusive; Plat of Hiawatha at the Dells Town Delton 355261 1967 337 LITTLE, Ptff. Eleanore C. Allan J. Little, dfdt. 14 8:30 AM 395 Judgment June 355401 1967 337 LENTZ Ervin Joint School Dist. #1. 26 9:40 Part SE NW Sec. 14, TllN, R3E; Affdt June 241 .355394. 1967 Volume 233 of Mortgages on Page 40. Lots in Delwood Subdivsion, See Record: Satn. 355569 2**6** 8:30 AM LINHART Esther Paul W. Penshorn, etux June 1967 337 713 Jack Lebro, etal LEBRO John 6 4:15 W.Deed July PM Being part NE 4 Sec. 36, Tl3N, R5E; 355921 1967 241 28 9:00 LEWIS Thomas R. Lewis, etux, Mortgage July 470 Part Fract. NE NE Sec. 12, T9N, R6E, Gary R. Ruthanne S. 338 399 Marion I. Robert L. 355999 1967 Ransom C. Holzhauer, etux LINDENAU Aug. 3 2:00 PM Lot 5, Block 6, Moore & Drown's Add.-City Barabod. W.Deed 356022 1967 338 423 LEAKAKOS Gus Marge National Bank of Austin Lot 27 Hiawatha Sub. at the Dells, etc.... rust Deed 7 8:30 Aug. 356094 338 1967 Lot 7, Blk 4, Edna Park Sub. Sec. 24, TllN, R 6E. State of Wisconsin 489 Option 14 10:40 Mrs. Evelyn Aug. AM LEVINSON (Conservation Commission) Marie E. 356525 1967 - 339 164 State of Wisconsin Conservation Commission LEIDHOLDT William E. QWC.Deed 12 8:30 Lot 1 Block 4, Edna Park Sub. Sec. 24-11-6; Sept. 356565 339. 1967 LIPERT Ann Millard Harding Jr. etux 🛚 and Cont. Sept 13 4:25 PM 190\_ N\_111\_ft.\_Lot\_12\_Blk\_3, W.H.Jacob's\_Sub\_Cityof\_Baraboo 356706 W. Deed 339 334 Bernard R. Effie Hewitt 1967 Lots 1, 2, & 3, Block 6, Village of West Baraboo, 22 1:45 PM LENIHAN, Etal Ned A. Baker, etux Sept. Formerly Village of Lyons. 356805 339 1967 Leona Ti a i Robert H. LIESSMAN Alma Soergel Gould 1,31 Q.C.Deed 29 9:20 Lot 2, Block 1, Loch Mirror Park Sept 242 Maria 196 Selfreliance Federal 356858 526 LEHENKYJ Lot 5, Block 1, Kingsley's Sub., Vil. Lake Delton Stefan Credit Union Mortgage Oct. 4 8:30 Lot 25, Plat of Pineland, Unit Two, Town of 357015 1967 339 LEVY Charlotte S. Marion I. Walter L. Tempel, etux 16 8:30 AM W.Deed Oct. 624 Spring Green. Blk\_2 Pt: Lots 5 & 6, Mrs. V. Wheeler's Add to City of -357357-1967 340 LEATHERBERRY Eva Bernard E. Harding, etux Land Cont. Nov... 3 10:40 AM 309 Lot 2 Blk 2, Woodruff's "dd to Village of Sauk City ..357479 .... 1967 340 Dorothy\_ LEYKAUF, Estate. \_Nov. 14 1:30 PM 438. Lots 2 & 3, Blk 6 Woodruff's Add to Village of Sauk City Walter\_Leykauf\_ ert.of Term'. Florina M. Baraboo Federal Savings 243 357502... 1967 Lots 35 & 36, Blk 3, W.H. Jacobs Sub to Village of LENERZ Howard J. Nov. and Loan Association <u>Mortgage</u> 335 Prairie du Pac. ...357623.. Lots 2 & 3. Blk 6. Woodruff's Add Vil. of Sauk Gty .-340 1967 LEYKAUF Walter Gaige O. Dickerson, etux W.Deed: Nov. 27 8:00 AM (Being part of NE WW Sec. 12-9-6) Kristi -357699. 1967 --340 Pt: NE SW Sec. 15, Tl3N R5E. Also W SE, Sec. 15 LaVerne C.Molburg, Sr. etu LEFFINGWELL Charles G. Nov. 30 8:30 AM W.Deed ..637.. T13N R5E. & SE4 NW4-15-13-5.Also-Pt NE4-NW4-15-13-.357869. 1967 .341 Olive E. Daniel J. Edwin A. Maxant, etux . 1411:40 AM W.Deed SW. NE Sec. 4, TI3N R3E.Pt: SE4 NW 44-13-3 Tn. Lavalle LEBER Dec. 341. .357897... 1967 LIETZAU, Etal Gustav C. W.Deed 18 9:30 AM 109 341 No SE SW Sec. 1, TILN R3E. Margaret Robert J. Kaeprel, etux Deç. 3584**6**8 1968 Part Lots 9 and 10, Block 47, Original Plat, Vil. **IEIS** Carl E. Becker Louanna 6 Feb. 11:00 AM Sauk City; being part MM NE Sec. 12-9-6; Q.C.Deed Part Lots 9 and 10, Block 47, Original Plat, Vil. 358474 1968 LEIS Francis Leo Q.C. Deed 6 11:0d Sauk City; being part W NE Sec. 12-9-6; Rosemary A. Carl E. Becker Feb. AM 716 358521 Mortgage 1968 LEWIS ' 8 4:20 Baraboo National Bank James M. Nancy J. PM Feb. Part SWNE SENW Sec. 1, Tlln, R6E, City Baraboo 342 358701 W.Deed 1968 Lot 29 & 30, Plat of Pineland, Unit II, Town of Charlotte S. 26 8:30 AM Feb. 19**68** LEVY 198 Marion I. Glen H. Morgan, etux Spring Green; 342 290 358814 5 LITZ, Estate James Edward Floyd R. Litz 4:30 PM Fart NW Sec. 27, Tl3N, R5E; Mar. F.Jdt. 1968 300 8:30 Part NW4 Sec. 27, Tl3N, R5E; W. Deed Mar. LITZ Floyd R. Shirley R. Floyd R. Litz, etux .359003 1968 342 Pt: NE' NW Sec. 28, T12N R5E.
East 10 acres of the Southwest 1/4 of the 21 3:00 LINK W.Deed 475 Arthur Joseph P. Karsten Mar. Yvonne Getche. 342 580 359135 1968 LENKE William John Northwest 1/4 of Sec. 22, TllN, R7E; Robert W. Kent, etux. l 1:20 PM W. Deed Apr. 1968 343 359552 LINDLOFF Dorothy Richard Edward J. Miller, etux. Lot 8, Block 8, Clark's Second Add., City Reedsburg. 2 8:30 AM 267 W.Deed May 245 582 359835 1968 LE MOINE Francis Orrin Roslyn Rita Baraboo National Bank 21 10:45 AM Mortgage May Part E SE4; Pt SE4NE4; Sec. 33, Tl2N, R5E; 245 359836 Mortgage 1968 586 LE MOINE LaVerne Schroeder 21 Francis Orrin-Roslyn Rita 10:45 May Part E SE ; Pt SE NE; Sec. 33, Tl2N, R5E; 359869 W.Deed. 1968 <u> 343</u> May 23 10:50 AM LEVY Charlotte S. Marion I. Frank E. Selden, etux. Lot 43, Plat of Pineland, Unit II, Tn of Spring Green 246 360100 1968 **IEIDIG** Karen Ann Robert V.-Bank of Prairie du Sac Mortgage 360352 75 Part SE SW Sec. 34, TlON, R6E; Town Prairie du Sac June 7 11:00 AM 1968 344 ert.Heirship June 25 11:30 AM 266 Lot.2, Blk.1, Hill's Add to Village of Spring-Green LIMMEX, Estate Marie Limmex, etal Jerome 360392 344 1968 Claude L. Margaret M. Pe Aldo Carl, Dr. Estella Eloisa Aldo Starker Estella Bergere, Luna Bergere LEWIS Petro Pihaniuk, etal sa Aldo Leopold Sand County Trust, by Trustee W.Deed June 27 2:55 PM 315 Lots 14, 15, & 16 Unit #4, Lake Delton Sub. 360日5 1968 344 LEOPOLD, Etal 28 8:30 Q.C.Deed June 333 Parcels of land in Tl3N, R7E; Town of Fairfield etc. 360584 1968 344. LEWIS Claude L. Margaret M. Petro Pihaniuk, etal W.Deed 360891 July 1968 315 Lot 13, Unit 4, Lake Delton Sub.
Lots 1,2,3,4,5,6,46,47,48, Blk 1; Lots 11,12, Blk 9 11:15 AM LEBRO Sally P. Jack Lebro, etal Q.C.Deed July 24 1:00 PM 2; Lots 27,28,29,30,31,32,33, Blk 3-Dellwood Sub.

	FAULTLESS RECORD INDEX										H. C. MILLER CO., MILWAUKEE -Y-98757
	G	GIVEN NAMES A TO K	GIVEN NAMES L TO Z	GRANTEE	1. NO. OF INSTRUMENT 2. KIND OF INSTRUMENT	DATE	OF R	ECEPTION HOUR	PART OF DA	1. BOOK 2. PAGE	DESCRIPTION OF LANDS
	LITCHFIELD	Beverly J. Donald H.		The Reedsburg Bank	361150 Mortgage	1968 Aug.	7	8:30	M/	247 157	Pt: Assessor's Lot 3, City of Reedsburg
	LITCHFIELD	Beverly J. Donald H.		The Reedsburg Bank	361151	1968 Aug 1 968		1	- 11	21.7	Pt: Lot 3 Assessor's Plat, City of Reedsburg
	LIDDICOAT	Clinton L.		Marieta Liddicoat	Mortgage 361298 W.Deed			4:30		159 345 314	Undivided one-half interest as joint tenant: Lot 7, W 26 ft. Lot 8 Block 18 Peck's Add-Baraboo.
	LEPPIA, Estate	•	Lewis J.	Leona L. Leppla	361597 Jdgmt.Sum.S	1968 t Sep	3	2:50	PM	345 581	Pt: NE NE Sec. 35, T12N R6E, etc.
	LeMOINE .	Francis Orrin	Roslyn Rita	Gale I. Getschman, etux	361750 W.Deed	1%8 Sept	11	10:10		31.5	Pt: SE' NW Sec. 35, Tl2N R6E, City-Baraboo for.Adams
	LEWIS	James M.	Nancy J.	The Baraboo National-Bank	361881 Mortgage	1968 Sept		1:15	PM	_248 77	Lots 7 & 8 & E 1 rod Lot 6 Blk 19, City of Baraboo
	LEWIS	James Michae Clydee Fred P.	l Nancy J.	Elmer Swanson Jr. etux First National Bank and Trust Company of Baraboo	361882 Mortgage 362108	1968 Sept	19	1:15	РМ	248 218	Lots 7 & 8 & E 1 rod Lot 6 Blk 19, City of Baraboo.  Lots 7 & 8 & E 1 rod Lot 6 Blk 19 City of Baraboo.  Pt: SW4 NE4 & SE4 NW4 Sec. 1, Tll R6E, City of Barab
	LINK	Fred P.		Trust Company of Baraboo	Mortgage	Sept.		1:35		-249	Part NE SE Sec. 34, Tl2N, R6E;  Baraboo.
	LEATHERS		Marilyn Jo Ann		362141 Mortgage 362152	1968 Det. 1968	1.	10:25	AM	248 280_ 248	Pt: Lots 3 & 4, all Blk 2 W.H.Jacob's Sub.City of
	LEISER	Hazel	R. D.	John Abbs, etux  Lake Redstone Development	Satn	0ct. 1968		9:40	M	288	Volume 240 of Mortgages on Page 471.  Lots 26,27, 28 & 30 Meadowlark Add to Lake Redstone
	Lefever	Kathleen_E	Richard L. Marlene M.	Corp.  Lake Redstone Development	Mortgage 362171	0ct. 1968		3:1 <sub>1</sub> 5 F	М -	310	Sub., etc. '29
	LEWIS	CARLORDO SE CONTROL O SECULO DE COMO DE LA CONTROL DE CONTROL DE CONTROL DE CONTROL DE CONTROL DE CONTROL DE C	Rona ld L.	Corp	Q.C.Deed	0ct.	l I	3:45	li li	33 <u>L</u> 346	Lot 2 Grouse Add to Lake Redstone Sub., etc.  Lots 3 & 4 Blk. 13, Orig. Plat, Vil. Pr. du Sac
	LEINDORF, Etal	Agnes	LeRoy A., Mar	Harold F. Leindorff, etux		0ct. 1968	10	9:50	AM.	472 248	
	LEINDORFF LEINDORFF	Harold F.		Bank of Prairie du Sac Harold F. Leindorff, etal	Mortgage			9:50		248 414 346	Iots 3 & 4, Blk 13, Orig. Plat, Vil. Pr. du Sac.
	•					0ct. 1968	ŁΤ	8:30	AM	633 347	Lots 3 & 4, Block 13, Original Plat-Vil. Pr du Sac.
7	LEVY .	Charlotte S.		John R. Wing, etux	W.Deed 362728	0ct. 1968		8:30	1	347	Lot 47, Plat of Pineland Unit II Tn. Spring Green
	LIESSMAN		R. H. Leona	Lillian Rabuck Liessman	<b>Q. C. Deed</b> 362826	1968				145 347	Elg Lot 6 Block 3, City of Reedsburg.
,	LIESSMAN LE CRAND	Bertha	Robert H	John M. Gavin, etux	W.Deed. 362912	Nov. 1968		8:30		347	Els Lot 6, Blk 3, City of Reedsburg.
	LEVY .	Charlotte S	Marion I.	Merrill V. Bonnevier, etu Donald E. Evans, etux	W.Deed 363041 W.Deed	Nov. 1968	1 1	2:00 8:30		294 347 412	Lot 70, Second Add to Lazy Acres SubTown Merrimac.  Lot 34, Plat of Pineland, Unit II, Town Sp.Green.
		Eleanore C.	-	Jurko Kowal, etal	363404 W•Deed	1968 Dec.		8:30		348	Lots 12,13,14 & 15 & W Lot 16, also lots 143 thru 160, plat of Himwatha at the Dells.
	LEVY	Charl otte	S.Marion I.	Bertil O. Johnson, etal	363637 W.Deed	1969 Jan.	20	8:15	- 1	14 348 201	Lot 55, Plat of Pineland, Unit II, Town Sp.Green.
	LEARMAN, Estate	Carol C.		Russell M. Learman	363667 Jdt-Sum.Set		21	10:45	AM	_ 348 _ 228	Lot 1, Block 16, Orig. Plat, City Reedsburg.
	LEVY	Charlotte S.	Marion I.	Charles W. Boyce, etux	363700 W.Deed	1969 Jan.	23	8:30	AM		Lot 26 Plat of Fineland Unit II Tn of Spring Green.
	LEVY	Charlotte S.	Marion I.	Elise R. Fry	363720 W•Deed	1969 J <sub>an</sub> .	27	8:30	AM	348 291	Lot 52 Plat of Fineland Unit II Tn of Spring Green
	LEVY	Charlotte S.	Marion I.	Edward L. Scykes, etux	363753 W•Deed	<b>}1</b>		8:30	AM		Lot 51 Plat of Pineland, Unit II Tn Spring Green.
-	LEVY	Charlotte S.	Marion I.	Edwin C. Williams, etux	363764 W:Deed 363867	1969 Jan. 1969	30	8:30	AM	348 349 250	Lot 36 Plat of Pineland Unit II Th Spring Green. City of Baraboo.
				The Baraboo National Bank	Mortgage	Feb.		11:25		. 115	Pt: Lot 4 & Pt Lot 3 Blk 2, W.H.Jacob's Sub/
	· · · · · · · · · · · · · · · · · · ·	Genevieve	Walter	Donald Giebel, etal	363912 Pt.Release 363969	1969		8 <b>÷</b> 30		348	Pt: NW <sub>1</sub> NE <sub>1</sub> Sec. 1, T12N n5E, Tn.of Excelsior. Was Lot 5, Blk 17, City of "eedsburg
	LEAKEY Estate LEWIS	Howard R. Arlene E. Kenneth L.		Lila E. Leakey  Sauk City Farmers & Citizens Bank	Cert. of Ter 364008	1969		8:30		250_	Volume 157 of Deeds on page 388.
	LEVY	Charlotte S.	Marion I.	etux Robert Allen Mulkins,	Mortgage 364465 W.Deed	1969	1 1	9:25 8:30	H	349	Pt: Es St NE NW Sec. 3, TION R6E.  Lot 41, Plat of Pineland, Unit II, Town Sp. Green.
	LINDEMER, Etal	Ann Arthur, Fran		Raydean A. Knuth, etux	3614490	1969		1:40		349	N 40' Lot 5; Lot 6 Blk 1 Cummings Add-Vil.PrDuSac; N 40' Lot 17; Lot 18 Blk 6 WTKelseys Add-Pr Du Sac.
	LIPPERT		Marilyn N. Lloyd E.	Bank of Prairie du Sac	364593	1969		10:25	i	251 30	Village of Prairie du Sac. Siz Lot 14; All Lot 15 Block 2, Cumming's Addition;
* Market 11 20 Market 17 Market 20 Market 19 M	LIPPERT		Marilyn N. Lloyd E.	State of Wisconsin, Dept. of Veterans Affairs	Mtg• 364594 Mortgage	1969	1 1	10:25	11	251 32	Village of Prairie du Sac. S'z Lot 14; All Lot 15, Block 2, Cummings Add.,
	LINDLOFF	Catherine	Norman M.	Duane Junge, etux	364793 L.Cont.	1969 Apr.	23	8:30	MA	349 573	NESW; Nanwsw; Wasawsw; All 24-12-4;
	IEWIS	Claude L.	Margaret M.	Petro Pihaniuk, etal	364836 Satn•	1969 Apr.	25	9:45		251 211	Volume 246 of Mortgages on Page 292.
	LEATHEREERRY	Eva		Bernard E. Harding, etux	364920 W.Deed	.,	<u></u> β0_	2:25	PM	•	Pt Lots 5 & 6, Block 2, Mrs. V. Wheeler's Add., City of Baraboo.
· · · · · · · · · · · · · · · · · · ·	LEVY	Charlotte S.	Marion I.	Werner B. Feiler	365203 W.Deed	1969 May 1969	19	8:00	AM	_350 206 251	Iot 45, Plat of Pineland, Unit II, Town of Spring Green.
	LEHENKYJ	Toro 3f	Maria Stefan	Selfreliance Federal Credit Union	365399 Mortgage 365596	1969 May 1969	29	10:10	AM	665	Lot 5, Block 1, Kingsley's Sub., Vil. Lake Delton
	LEIGH	Iva M. Charles H. Deloris E.		Elizabeth C. McConnell	W.Deed 365651	June 1969		3:35	PM		No of Outlot 2, Brown's Addition, City of Baraboo, Except the West 55 feet thereof.
,	LEATHEREERRY	David A.		Ray Allen Getschman, etux	W.Deed. 365747	June 1969	16	4:15			Lot 14, Ritz Gorners Sub., Vil. West Baraboo.
	LEBER	Daniel J.	Olive E.	Edwin A. Maxant, etux	W.Deed		23	8:00	AM	350 657 252	Part St NW1 Sec. 4, Tl3N, R3E;
	LIPKA	Adam	_Loie	Luther C. Lipka, etux	Satn. 365958	July 1969		3:55		381 351	Volume 209 of Mortgages on page 11
	LIPKA	Kathleen R.		Jerome L. Ganser, etux	W.Deed 365959	July 1969		3:55		99 351 101	Pt: NW NET Sec. 1, TON REE VIL Proinic du Sec
	LIDKA	Kathleen R. Ethel	Luther C.	Jerome L. Ganser, etux General Telephone Company	Q.C.Deed 366031			3:55		357	Pt: Nul Ne Sec. 1 T9N R6E Vil. Prairie du Sac.
	LEIDIG	Ĵohn A.		of_Wisconsin	_Easement_	July	1_10	1.8:30	AM.	_167	Pt: SW4 NW4 & NW4 NW4 Sec.7, T10N R6E, Tn of Sumpter.

30**-**B

LOCATE NAME BY REFERENCE TO KEYTABLE IN FRONT OF THIS SECTION.

_	EALL TIESS DECORD INDEX	> LOCATE NAME BY	REFERENCE TO KEYT	ABLE IN FRONT OF THIS SECTION.						H. G. MILLER CO., MILWAUKEE - Y-89757	
	SURNAME	RANTOR GIVEN NAMES A TO K	GIVEN NAMES L TO Z	GRANTEE	1. NO. OF INSTRUMENT 2. KIND OF INSTRUMENT	DATE OF		N PART OF DAY	1. BOOK 2. PAGE	DESCRIPTION OF LANDS	
	LEATHERBERRY		Theresa	David Leatherberry, etux	_366092 W.Deed.	1969 July 14	1:20	PM	351 206	Pt: NE' NW Sec. 26, Tl2N R6E.	
	LEATHERBERRY	Deloris David		The Baraboo National Bank	366093 Mortgage	1969			252	Pt: NE NW Sec. 26, Tl2N R6E.	
	LIVINGSTON		Marie	Rita Massey	366122 W.Deed	July 14 1969 July 16			351 252	Lots 4,5,6, Block 7, Post and Hoxie's Addition, Village of Spring Green.	
	IEIDIG	Karen Ann	Robert V.	Bank of Prairie du Sac	366299	1969			252	Part SE' SW Sec. 34, TlON, R6E; Town Pr. du Sac.	
			100010 4		Mortgage 366403 W.Deed	July 24 1969			351	Part Lot 6, Block 23, Part Lot 7, Block 23, Original Plat, City of Reedsburg.	
	LINDLOFF	Ethel	Nordahl H. Shirley A.	Harold Hamburg First National Bank In	366825	Aug. 1 1969	8:30		529 253	Lot l, Certified Survey No. 46, this is part of	
-	LERUM			Viroqua	Mortgage 366955	Sept. 3	8:30	AM	216 352 249	SWANE 12-13-3; Town of LaValle.  Lots 1 to 8, Block 20, Norris Add., Vil. Newport	
1	LINDLOFF,	,	Minnie	Orin A. Lindloff, etal	W.Deed		3:20	PM	249 352	Part SE4 W4 Sec. 16, Tl3N, R6E;	
	LIPERT	Ann	Madeline	Millard Harding Jr. etux		Sept. 24 1969	. 8 <b>*</b> 35	АМ	127. 352	N 111 ft Lot 12 Blk 3, W.H.Jacob's Sub.City of Barak	000.
	LEONHARD	The We hadden in the total the second	L. J.	First Nat'l. Bk. & Tr. Co.	Q.C.Deed	Sept. 26	4:40	PM	477 352	NESW 9-13-6; Pt SESW 9-13-6; w/ exceptions.	NA NA NA NA N
	LEGMER, Etal	,	Lucille H.	Josef Legner, Jr., etux	W.Deed	Oct. 2	10:25	AM	598 E	ENER; Pt NENE 31-11-5;	<u> </u>
	LEWIS	James D.	Marlene M. Ronald L.	Baraboo Federal Savings and Loan Association	367588 Mortgage	1969 Oct. 24	4:00	PM		ot 2 Grouse Add to Lake Medstone Sub. etc.	
	LESIAK	Helen M.		Helen M. Lesiak, etal	367591 W.Deed	1969 Oct. 27	8:30	AM	353 . 106	Lot 9 Killdeer Add to Lake Redstone Sub.	rain and control to the control of t
	LEWIS		Virginia Leon A.	The Reedsburg Bank	367636 Mortgage	1969 Oct. 29	1:55	PM	254	SW <sup>1</sup> 4 Sec.: 14, Tl2N R3E.	
	LEONARD .	Donald R.		Bank of North Freedom .	367810	1969			254	SW4 SE4 Sec. 20, TllN R5E	
	LEHR	Georgianna John H.		Alvin A. Knigge, etux .	Mortgage 367820 W.Deed	1969 Nov. 10	9:25	PM	353 326	Lot 4. Plat of Pineland, Unit One, a part SW4 SE4 Part M SE4 Sec. 7-8-3; Town Spring Green.	AND THE RESIDENCE OF THE PROPERTY OF THE PROPE
			Shirley		367841	1969			353 347		. •4
·	LINGARD, Etal		Louis	Gen. Telephone Co. of Wis.	368046	Nov. 12 1969		l ii	353	N= NW Sec. 6, T9N, R3E; SW SW Sec. 31-10-3;	A CALL COMMENSACION STATE OF THE STATE OF TH
	LIPKA	Kathleen R.	Luther C	Denman Kramer, etal	W.Deed. 368395	Nov. 28	2:40	PM	354	Pt: NW4 NE4 Sec. 1, T9N R6E Vil. Prairie duSac.	
	LEARMAN		Russell M.	J. Robert Fusch, etux	W.Deed 368424	1970	8:30		103 254	Lot 1, Blk 16, Orig. Plat, City of Reedsburg.  SEA NWA; Pt:SEA NEA, SWA NEAPt; Pt: NEA SWA All sec. 20, Tl2N, R5E.	•
•	LeMOINE	Gaylord H.	Lorraine V.	Farmers State Bank .		Jan   5 11970	3:10		354		
-	LEHNER, Etal	Joseph	Leona .	Gen. Tel. Co. of Wis.	Esmt 368437_	1970	.8:30	H	35).	NESW 29-10-4; Town of Franklin.	
	LEHNER, Etal	Joseph Arlene E.	Leona	Gen. Tel. Co. of Wis.	Esmt. 368558	Jan. 6	8:30	AM	354	SWNE 29-10-4; Town of Franklin	
	LEWIS	Kenneth L. Clydee	· ·	Wilbert Roesler, etux . The First National Bank &	L.Cont. 368621	Jan. 15	8:30	MA	254 254	Part. E S NE NE NE NE NE NE NE NE NE NE NE NE NE	
	LINK	Fred P.		Trust Company of Baraboo	Mortgage 368987		10:30	AM	62lı 35lı	Pt: NE SE Sec. 34, Tl2N R6E.	······································
	LEATHERS	Kenneth L.	Marilyn Jo A	n William J. Gaddis, etux	W.Deed		8:30	AM	615 355	SW SW Sec. 6, Tl2N R3E/also land in Richland Co.	maker in the same of the contract of the contr
-	LEWIS	Kent F. Bernard R.	<u> </u>	Kent F. Pagel	Petition/Oro 369540	er Mar 3	2:45	PM	310 355	Order & Petition to change name.  Village of Lyons.	
- Land	LENIHAN, Etal	Effie Hewitt		Gordon W. Hodgson, etux	W.Deed 369809		2:00	PM.		Lot 6 Blk 6, Village of West Baraboo, formerly/ Lots 1, 2, & 3, Block 8, Dells Manor, Unit No. 1,	
	LINDLOFF	Ethel		Oliver B. Tufts, etal	L.Cont. 369832	Apr. 24	8:30	AM	6կ <b>7</b> 355	Village of Lake Delton.	
	LITSCHAUER, Estate	Anna	· ·	Irene Miller		Apr. 27	10:00	AM	667 256	Part Lot 6 Block 10 Original Plat Vill. Sauk City. State Lots 5,6, & It: State 7, Blk 28, City of Reedspu	ire
·	LeMOINE	Evelyn	Virgil C.	Farmers & Merchants Bank/	Mortgage	May 25	8:30	AM	83. 356	w/except.Pt: Assessor's Lot 142 City Reedsburg. Lots 5 & 12, Blk 25, Turner & Grubb's Add to	
	LEIDIG, Estate	Arthur J.		Cecelia Leidig	Cert.Term.	May 26	9:30	AM	1:08	Village of Sauk City.	
	LESIAK	Albert J. Helen M.	,	The Reedsburg Bank	Mortgage	1970 June 1	8:30	AM	256 140	Lot 9 Killdeer Addition to Lake Redstone Sub.	
	LEATHERBERRY	Donna M. Dale V.	, , , , , , , , , , , , , , , , , , , ,	Harvey + Luebke, etux	371055 Mortgage	1970 July 20	2:15	PM	256 631	Lots 7 &8 Blk 10, Village of West Baraboo, formerly known as Lyons etc	The state of the s
	LEACH	Caren Frank Dameror	Jr.	Bank of Spring Green	371601	1970	8:30		257	N's Lot 9, Blk 11, Village of Spring Green.	
	LITTLE	Eleanore C.		Baraboo Federal Savings and Loan Association	371738	1970	3:50		257	We Note Note Sec. 13, Thin Rose.	
<i>!</i>	•	Eleanore C.		Baraboo Federal Savings and Loan Association	38051 Fin.St.	1970	3:50		חים דים	Personal property (See Financing Statement) on Was NWA Sec. 13. TllN R6E	
2		•	Monda - T		371849	1970			358 ′	Ela Nela Sela; Sela Sela; Pt:SWla Sela; all Sec. 18, Tl2N	
	LEWISON	Dianne M.	Marilyn J. Rickie L.	Ernest D. Bohl, etux Baraboo Mutual Fire Insurance Co.	372096	1970	1:10		257	Outlots B & C Rolling Meadows Sub, City of Baraboo; Lots 3 & 4 Blk 10 except E 51 Ft. Jacob's Add, City F	Barahoo
1.0	LEWIS				372237	1970			257		7a1 ab 00   1   1   1   1   1   1   1   1   1
	LEIDIG	Cecelia	Louren L.	The Reedsburg Bank		1970	8:30		_ 358	Lot 12, Block 25, Turner& Grubb's Addition to the	
	LEWIS	James M.	Nancy J.	Joseph L. Schwarz, etal	.372668	1970	11:00	.	359.	Village of Sauk City.  Pt: Swa NE & SE NW 1-11-6 City of Baraboo.	
,	LINDSAY	Dennis J.	Winifred M.	Alfred B. Kinney, etux Baraboo Federal Savings an	11 * '	1970	9:35		. 258.	Pt: SW Frac. NW Sec. 1, TllN R6E, described as:	
1	LEONARD .	Donald R.	Phyllis	Loan Association Frank Svoboda, etux	Mortgage 372845 W.Deed	Nov. 17 1970 Nov. 18	10:45	1 1	.359	What Pt: Swally Sec.1-11-6 Hill's Add City of Baraboo Pt: Swa SE Sec. 20, Tlln, R5E, with exceptions.	The second of th
	LITZ	Floyd R.	Shirley R.	Donald W. Wilson, etal	11	1970	9:40		359	Pt: NW4 Sec. 27, Tl3N, R5E.	· · · · · · · · · · · · · · · · · · ·
,	LIPKA	Kathleen R.	Luther C.	Denman Kramer, etal	373368 Q. C.Deed	1970	4:30		360,	Pt: NW NE Sec. 1, T9N, R7E, Vil. Prairie du Sac.	, , , , , , , , , , , , , , , , , , ,
1 2 24 45	LEVY	Charlotte S		Willard G. Coy, etal	373717 W. Deed	1971	8:30		360	Lot 56, Plat of Pineland, Unit II  Town of Spring Green.	The second secon
	LINCICUM	Clara H. Kenneth C.		Branigar Lake Properties of Wisconsin, Inc.	373794 Mortgage	1971	10:30		259	Lot 159 in Black Forest Addition of Branigar's Dutch Hollow Lake Sub.	a
	LEMM	Irene		Dorothy Jasper	373828 W.Deed	1971	9:55		360	All in Village of Sauk City.	The second of the second secon
	The state of the s		\ \ \ \ \ \ \ \ \ \ \ \ \ \ \ \ \ \ \ \	Casper			1,1,00	zu1.	44	int in Lot 6 Blk 29 except 10 ft in width on S sid	ie · · · · · · · · · · · · · · · · · · ·

ightharpoonup locate name by reference to keytable in front of this section.

	FAULTLESS_RECORD_INDEXG	RANTOR	•			DATE	F RECE	PTION		Hr Gr MILLER GOR MILWAUKER-Y-88757
	SURNAME ·	GIVEN NAMES A TO K	GIVEN NAMES L TO Z	GRANTEE	1. NO. OF INSTRUMENT 2. KIND OF INSTRUMENT	<del> </del>	$\neg$	OUR PART	1. BOOK 2. PAGE	DESCRIPTION OF LANDS
	LENHERR	Alfred		Roy E. Carpenter, etux	373854 L. Contract	1971 Feb. 1	.0 4:	25 PM	360 369 XXXXX	Lot 15, Block 1, Victory Heights Addition to the City of Baraboo.
	XXXXXXXXXXXXXXXXXXXXXXXXXXXXXXXXXXXXXXX	EXXEXES EXXES		HWWXHXXHXMXXXXXXXXX	X 90 X M = X X X X 374027	1971	BX 8X	XXXXXX	XXXXX	INMININX FRONK I SAX II SAX RÉXX INWAX MIX DE LINX REXX SAX XXII XXX XX XX XX XX XX XX XX XX XX XX
	LINDLOFF	Elmer	Lucille	Gertrude Schneider	W.Deed ·	Feb.	26 3:	30 PM	526	277 of City of Reedsburg.Pt: Assessor's Lot 277 Rdsb
,	LEATHERS	Kenneth L.	Marilyn Jo	The Production Credit Association of Baraboo	374471 Mortgage	1971 Apr.	7 2:	40 PM	260 156	All lands in E NW4 7 lying N of N line St. Hwy 58 etc.
- · · · · · · · · · · · · · · · · · · ·	LESCHER	Hazel N.		Bradford F. Lescher	374835 Q.C.Deed	1971 Apr. 3	0 8:	30 AM	361 371	Lot 16 Chickadee Addition to Lake Redstone Sub.,etc.
	LITSCHEIM	nazer N.	Ruth V. Lloyd O.	Nicholas G. Hahn, etux	374996_ W. Deed	1971 May		40 PM	361 504	Pt: SW14 Sec. 2, T10N, R7E, Village of Merrimac.
	LIPKE		Ramona E.	Russell E. Fenske, etux	375270 Satn.	May 2	5 4:	50 РМ	261 5	Volume 207 of Mortgages on page 185.
	LEBER	Duane M. Jes Daniei J.	nne M. Olive E.	Billy D. Maybee, etux	375423 W. Deed	1971 June 3	8:	30 AM	362 130	SE WW lying East of Baraboo River; She w/except; Pt: NSE Sec. 20; Pt: NSE W Sec. 21-13-3
	LIPKA	Kathleen R		Denman Kramer, etal	375ЦЦ8 Affidavit	1971 June	3 3:	30 PM	362 147	Pt: NW NEW Sec. 1, T9N, R6E, Vil. Prairie du Sac Vol. 299 of Deeds page 21; Vol353 p. 527; V. 360 p30
	LEVY	Charlotte S	Marion I.	Charles A. Lindell	375544	1971 June	0 8.	30 AM	362_	Lot 33 Plat of Pineland Unit II Town of Spring Green
		Catherine			375615	1971			362	Signer NE 4; Signer Sec. 8, Tion R3E, Pt: Swia Swia
Annual and the first of the fir	LEHNER	Alois B.	A STATE OF THE STA	Norbert F. Nelson, etux	Land Cont. 375730	June 1			362	
1 man day 100 mm of 100 mm	LEIGH, Estate	Charles H.	e en demignologique (clare : martin e in il en alternativo de encola anti-	Iva M. Leigh Baraboo Federal Savings	Amend Ord Sum Set.	June 2	22   03	30 AM	261_	Baraboo Cemetery, being in City of Baraboo.
A STATE OF THE PARTY OF THE PAR	LEWIS		Leland D.	and Loan Association	Mortgage		28 2	:30 PM		Pt: Lot 1 Blk 7 Titus Add to City of Reedsburg. known as Ableman
	LE MOINE	Edythe	Linford L.	Ernest Schrank, etux	W.Deed	July 1	3 2	:15 PM	735	Lots 8 & 9 Blk 9 Village of Rock Springs formerly/
	LINDGREN	Bruce	Patsy	Richard L. Smith	376330 W.Deed	1971 July 2				Pt: NE Sw Sec. 36, T12N R6E City of Baraboo
	LINTL	Ferry	Margaret	Bank of Prairie du Sac	376452 Mortgage		26 10	.55 AM		SSE4; Pt: NW SE4; Pt: NE SE4; Pt: SE4NE4 all Sec. 22, TlON, R5E; WSW4; Sec. 23, TlON, R5E, etc.
	LEVY, Etal	Adele J. Donald		Baraboo Federal Savings and Loan Association	376458 Mortgage	1971 July	26 2:	30 PM	262 188	Lot 2 Blk 4 Dells Manor Unit 4 Town of Delton
	LEVY	Adele J. Donald		Floyd G. Miller, etal	376466 Agreement	1971		:05 AM	363	Lot 2, Block 4 Unit #4 Dells Manor Subdivision.
	- sales com conductor of the strategic or a second formation delegated in the 1901 of	-	M		376497	1971			363	
,	LEVY	Charlotte S. Deloris David	Marion I.	Gerald W. Feiler, etux	W.Deed 376506	1971		:30 AM	262	Lot 46 Plat of Pineland, Unit 2 Town of Spring Green.
`	LEATHERBERRY	David .		The Baraboo National Bank	Mortgage376514	1071	1.	:25 PM	363	Pt: NEW Sec. 26, Tl2N, R6E.
	LEVY	Charlotte S.	cille, Ruth W	Joseph E. Selden, etux	W.Deed 376584	July 1971	29 8	:30 AM		Lot 44 Plat of Pineland, Unit 2 Tn of pring treen Pt: SE4 NW4 Sec. 16, T13N, R6E. Pt: SE4 NW4
·	LINDLOFF, Etal	Le Le	o H. Orrin.A.	George J. Edler, etux	L. Contr.	Aug. 1971	3 8	30 AM		Sec. 16, T13N, R6E.
	LINDLOFF, Etal	T D	Leo H.	O.A.Lindloff,	Revocation	Aug.	9 8:	30 AM	420	Revocation of Power of Attorney - see record.
	LELONEK	Irene B. John R.		Branigar Lake Properties of Wisconsin, Inc.	376689 Mortgage	1971 Aug.	<u>ا</u> و	3:00AM	262 379	Lot 27 Dutch Hollow Add Branigar's Dutch Hollow Lake
	LEWIS	Gary R.	Ruthanne S.	Bank of Prairie du Sac	376864 Mortgage	1971 Aug.	16 1:	25 PM	262 539	Pt: Fractional NET NET Sec. 12 TON ROE Vil Sauk City.
·	LIEBHABER	Frederick	J. Linda J.	The Baraboo National Bank		1971 Aug. 2	3   11	.55 AM	262 616 263	Pt: Sw Nw Sec. 9- Tlln, R7E.
	LEWIS	· ··· · · · · · · · · · · · · · · · ·	Marion Z. Thomas R.	Gary R. Lewis, etux Branigar Lake Properties	377220 Satn.	1971 Sept.	78	:30 AM	68	Volume 241 of Mortgages on page 470.
	LEY	Helen J		of Wisconsin, Inc.	Mortgage	1971 Sept	15 9	:45 AM	263 2 <del>0</del> lı	Lot 148 Black Forest Add Branigar's Dutch Hollow Hak
	LITTLE	Grace H. Blair F.		Richard L. Rowe, etux	_377441 W.Deed	1971 Spt. 1	- 1	1	-364 257	Lot 1 & 2 Hiawatha Sub. Lake Delton
	LINDQUIST, Etal		LaDonna	Fred W. Zantow, etux	377463 W. Deed	1971	l.	L: 30 A	36Ц	Lot h. Blk. 45, City of Baraboo, form. Adams, W/except
		Geraldir	e M.	Branigar Lake Properties of Wisconsin, Inc.	377686 Mortgage	1971		0:25 A	263	Lot 84 Staghorn Addition of Branigar's Dutch Hollow Lake Sub.
	LEASE	Charles I		Branigar Lake Properties	377689	1971	Ï	]	263	Lot 360 Sioux Trails Addition of Branigars Dutch
	LEVERENZ	Deloris	Wayne P.	of Wisconsin, Inc.	Mortgage	Sept. 1971	- 1	i		Hollow Lake Sub.  18' x 60' Ribstone Silo on NE NW Sec. 26, Baraboo
	LEATHERBERRY	David	Theresa	Commodity Credit Corporations	on⋐ Agmt.	1971	- 1	30 AM	263	township (Sub. Fin.St. Doc.#44915)
· · · · · · · · · · · · · · · · · · ·	LEUTH	Charles E.	Rose M.	and Loan Association	Mortgage	0ct. 1971	8  1:	30 PM	571 365	Lots 17 & 31 Oak Crest Park Sub. Town of Reedsburg
	LEVY	Charlotte S.	Marion I.	Burton F. Sipple	378041 W.Deed	Oct.	19 8	:30 AM	46	Lot 54, Plat of Pineland, Unit 2, Town of Spring Green.
	LEISER	Hazel	R.D.	John Abbs, etux	378087 Satn. 378615	1971 Oct. 1971	0 2:	10 PM	263 715 2264	Volume 248 of Mortgages on page 289. Lot 4, Block 9, of that part of the City of
	LEATHERBERRY	Donna Dale		Baraboo Federal Savings and Loan Association	Mortgage	Nov.		:40 PM		Baraboo, formerly Adams.
	•	Gaylord H.	Lorraine V.	George Melvin Spahn, etux	379253	1971	-	30AM	366	SE'A NWA; SE'A NE'A w/except.; SWA NE'A w/except; Pt: et NE'ASWA w/except; all Sec.20, Tl2N R5EPt: NE'A NE'A 2912
	LEONARD	Hazel Eldan		-	379298 Mortgage	1972		:55 AM	265	Lots 9 & 10 Blk. 10, Original Plat City of Baraboo
			3		379597	1972			366	Green.
	IEVY	Charlotte S. Agnes 0.	Marion I.	Herbert J; Bowers, etal	W. Deed 379638	1972		30 AM	366	
	LEINDORFF .	Harold F. Bennie E.		Terry Cairns, etux	W. Deed 379681	Jan. 2	27   23	00 PM	_367	Prairie du Sac being Pt: NE Sec. 1-9-6
	LICHTENWALNER	Harley J.	<b>,</b> , , , , .	Joseph W. Wipperfurth, etux	W.Deed 379872	Feb. 1972	1 10:		367	ot 10, Blk 6 Steidtmann's Add Village of Sauk City NEな NEな SEな NEな NEな NEな NEな NEな NEな NEな NEな NEな N
12	LIGMAN, Etal		Mercedes	Horace Clark, etux Lake Redstone	W.Deed 380006	1972	- 1	20 PM	367	Lots 26, 27, 28, 29, 30 Meadowlark Addition to
	Lefever	Kathleen E	. Richard I	. Development Corp.	W. Deed	11		LO PM	i	Lake Redstone Sub., etc.
	LEVY	Charlotte S	. Marion I.	Jeral Mernack	380013 W. Deed 380146	1972 Feb. 29	9   8:	30 AM	367_ 278 367	Lot 32, Plat of Pineland Unit II, Tn. Spring Green.
	LIGMAN .	August J.	Mercedes M.	Raymond A. Lentz, etux	Land Contra	ct Mar.	93	50 PM	419 _	Slaswa Sec. 11, Nanwa Sec. 14, all Tl3N, RLE.
	LEWIS	Arlene E. Kenneth L.		Wilbert Roesler, etux	380204 W. Deed	# 1	_4.1	0:10 A	367 M-461	Pt: ElssanElanula Sec. 3, Tlon, R6E.
		· ·		1		II .	1			

LOCATE NAME BY REFERENCE TO KEYTABLE IN FRONT OF THIS SECTION.

	FAULTLESS-RECORD-INDEX					11			11	H. G. MILLER CO., MILWAUKEE - Y-89757
		RANTOR GIVEN NAMES A TO K	GIVEN NAMES L'TO Z	GRANTEE	1. NO. OF INSTRUMENT 2. KIND OF INSTRUMENT	DATE	OF RE	CEPTION HOUR PART	1. BOOK 2. PAGE	DESCRIPTION OF LANDS .
	IEVY		Marion I.	Clarence H. Ibe, etux	380260 W. Deed		17	8:30 AM	367 511	Lot 60, Plat of Pineland, Unit III, Town Spring Green.
	LEISTIKOW, Estate	Emil C.	,	Dorothy J. Leistikow	380 377 Ord. Sum. Set	1972 . Mar.	28	10:00 A1	618	Homestead: Lot 1, Baker's Add Vil Spring Green, etc.
	LEATHERS	Kenneth L.	Marilyn J.	Millard Harding, Jr.,etux	380605 W. Deed	1972	13	8:50 AI	368 58	Pt: SElNE Sec. 32, Tl2N, R6E.
•	LENOVICH	,	Ruth E.	Bank of Wisconsin Dells	380949 Mortgage	1972 May		8:30 AM	266	Pt: SE4 SW4 Sec. 16, T13N R6E
	LIGMAN	August J.	Mercedes M.	Raymond A. Lentz, etux	380971	1972		11:05AM	368	Sh SW Sec. 11; Nh NW Sec. 14, all Tl3N R4E.
		Frank D.,	r.	•	W.Deed 381034	May 1972 May		8:30 AM	267	Lot 6, Blk. 18, Village of Spring Green. Pt: SE4NW4
	LEACH	Caren Carawa	<b>37</b>	Bank of Spring Green	Mortgage	1972			368	
	LEIDIG, Estate	John M.	, ,	Johanna Leidig	Cert.Term. 381525	May 1972		3:30 AM	368 1	recorded in Volume 254 page 235 on 12-20-65 Vendor's Int. in Land Contract dated 12-18-1965 recorded
	LEIDIG, Estate	John M		Johanna Leidig	Petition 381766_	1972 May 1972	26 []	11:35 AM	369	12-20-1965 V. 327 P. 76 pur. 12-5-50, recorded 12-13-50
	LIPPITT.	Amy	Reginald A.	David L. Lippitt, etux	W.Deed 382017_	June 1972	7	8200 AM	127	W 40 ft ot 5 Blk 27 Vil of Delton, Town of Delton
	TEAX		Marion I.	leo C. Schmidt, Sr. etux	W. Deed	June		8:30 AM	273	Lots 65 & 66, Plat of Pineland, Unit: III Town of/
	LIESSMAN .		Lillian Rabud	   Edwin A. Ward, Sr., etu			20 8	8:45 AM	369 288	Assessor's Lot #159 City of Reedsburg.
	LEUTH	Charles		General Telephone Company of Wisconsin	382095 Easement	1972 June	21	8:30 AM	369	Pt: SE <sup>1</sup> 4 Se <sup>2</sup> 4 Sec. 12, Tl2N R4E Tn of Reedsburg
	LEHNHERR	Hogo's T		Steve Seipp	382251_ Land Cont.	1972		1:45 PM	369	Pt: Lot 4 Blk 5 Baraboo, Original Platt
		Hazel L.	Rudolph R.	,	382264	1972			369	Land Contract interest in
	LENHERR, Estate	Alfred C.	The man is a service of the service	Burnell W.Lenherr, etal	Abridg F.J. 382484	1972	.,	8:30 AM	369	
-	LEVY	Charlotte S.	Marion I.	Lester Mernack, etux	W.Deed 382802	July 19 <b>7</b> 2		11:50 AN	590	Lot 31 Plat of Pineland Unit 2 Town of Spring Green Pt: SE SW4 Sec. 5, TlON, RLE, Town Franklin Pt: SE
	Lebansky	Clifford 0.	Marie V.	Phillip Stearns, etux	W. Deed 382806 Mortgage	July	24	9:55 AM	71	SW Sec. 5, TION, RAE, Town Franklin.
	LIEBHABER	Frederick J.	Linda J.	The Baraboo National Ban				10:55 A		Pt: SW4NW4 Sec. 9, TllN, R7E.
	LENTZ	Ervin		Joint School District No. Town of Washington, etal	383133 Affidavit	1972 Aug.	8	2:40 PM		Pt: SW4NE4 Sec. 3, TION, R3E.
	LICHTENWALNER	Bennie E. Harley J.		First Federal Savings and Loan Association of Madiso	. 383259 n Mortgage	1972 Aug		11:50 A	269 I 284	S 10 ft of Lot 5; all Lot 4, Blk. 4, Steidtmann's Add. Vil
	<u>eathers</u>	Kenneth L.	Marilyn J.		383538	1972		3:30 AM	551	Sauk City, Being Pt: SElaSE Sec. 1-9-6. Pt: Lots 4 & 3 all Block 2, W. H. Jacob's Subdivision City of Baraboo.
				Reedsburg	3837.74	1972			270	S 120 ft E 119.5 ft Assessor's Lot 38 City of Reedsburg.
			Mildred A.	Farmers & Merchants Bank	Mortgage 383964 W. Deed	Sept 1972		8:30 AM	371	
	LINDELL	Charles A.		Donald E. Evans, etux First Federal Savings and	383970	Sept 1972	. 12	8:30 A	270	Lot 33, Plat of Pineland Unit 2, Town of Spring Green. Lot 7 & Pt: Lot 8 Blk 47 Orig lat Vil Sauk City
	LEESE	Earl G.	Linda L.	Loan Association of Madison Commodity Credit Corporati	on 52656	Sept. 1972	1	10:05 AN	161 FILED	Pt: SE4 SW4 Sec. 24, T9N R5E Town of Troy One Propane Portable Dryer etc., Security Interest
,	LINDLOFF, Etal	Effie Hewitt	Roger	Sauk County ASCS Office	Fin. St. 384006	Sept. 1972	12 1	L:25 PM	371	Swanela Sec. 30 Pr. du Sac TION, RôE.  Lots 11 and 12, Block 6, Village of West Baraboo
-	LENIHAN, ETAL	Bernard R.	Laura Jane	Homer A. Heslep, etux	W. Deed 384221	Sept. 1972		9:40 AM	133	formerly Ivons
¥	LEWIS		Richard A.	Real Estate Corp.	Assignment	Sept.	21,	10:30 A	11	
	LEWIS		Laura Jane Richard A. F	arkland Real Estate Corp.	384222 Assignment	1972 Sept.		LO:30 AM		Volume 350 of Deeds on page 81 & 84. Lots 17 & 25 in Robin Add. to Lake Redstone Sub.
•	<b>IEV</b> Y	Charlotte	Marion I.	Wisconsin Power and Light Company	384304	1972		3:30 AM	371	NELSEL Sec. 7, T8N, R3E, Town Spring Green.
,	LENOVICH	John B.	Ruth E.		384379	1972		3:30 AM	270 491	Pt: SE4SW Sec. 16, T13N, R6E.
	LENERZ, Etal	,, Joint 2,		Sauk City	_384572	1972	·		270	1 1 1 1 1 1 1 1 1 1 1 1 1 1 1 1 1 1 1
		T73	Larry A.	Farmers & Citizens Bank, State of Wisconsin(Depart-	Mortgage384577	0ct. 1972		0:25 AM	371	Lots 1 & 2 Blk 20 Turner & Grubbs Add Vil of Sauk City
* .	LINDSTROM, Etal Co-Ex	ec., Elsa	Marie E.	ment of Natural Resources	Option	0ct. 1972		1:10 P	371.	Lot 10 Blk 7 Virgin Pine Sub. Sec.31, Tl3N R6E
. 3	LEIDHOLDT .	, ,	William E. Marcella M.	Jimmy C. Hall, Sr., etux  Branigar Lake Properties	W. Deed 384986		19.   9	9:10 AM		Pt: SE4NW4 Sec. 35, Tl2N, R6E.
	LEPPIEN			of Wisconsin, Inc. Branigar Lake Properties	Mortgage 384989_	Oct.	20.	11:05 AM	II , .	Lot 701 Rhine Add Branigar's Dutch Hollow Lake Sub
,		Judith A. Grace		of Wisconsin, Inc.	Mortgage	Oct.	20 1:	1:05 AM	247	Lot 728 Green Knoll Add Branigar's Dutch Hollow Lake Sub.
-	_	Blair		Robert Dougherty	385427 Assign Mtg.	Nov.	10	8:30 AM	271 617	Volume 263 of "ortgages on page 236.
4	LEIKNESS	Anna Mae David H.		First Federal Savings and Loan Association of Madiso	n Mortgage	1972 Nov.	13	10:45 AM	271 627	Pt: NW SE Sec. 8, T9N, R5E.
	LEON	,	Mary Louise Silvino	Pauline M. Eckert	385853 W. Deed	1972 Dec.	<sub>1</sub>	4:25 P	372	Lot 67 Lake Redstone (Original) Sub.
	LEON	, ,	Maria Louis Silvino	11	385854 W. Deed	1972 Dec.		4:25 PM	372	
3. 3	,		Representative		386158	1972		İ	373	
	LEATHERPERRY, Estate			Hilbert M. Leatherberry, et	386171	1972		٠	373	Lot 5 Blk 2 Mrs. Wheeler s Add City of Baraboo w/except NE W Sec. 35; NE SW4; SE SW4 Sec. 26; Pt: NW SW4
	LINTL	Ferry	Margaret	Harry C. Steuber	LandContrac 386549	1973			11	Sec. 26 all Tio, R5E.
* # T	LEAKAKOS by Gen. Gdn.	Gust		Casimir Labak, etux	Satn. 386629	Jan. 1973	10	8:30 A	ii 373 .	Volume 256 of Mortgages on page 282.  Lot 5, Block 25, Turner & Grubb's Add., Village
-1-2	IEIDIG, Incompetent/	Cecelia Frances		Anna E. Pierce	Gdn. Deed. 387065	Jan. 1973	15	8:30 AM	372 - 273	of Sauk City.
1	LIETZ	Earl		Farmers & Merchants Bank	Mortgage	Feb.	. 8	9:15 AM	336	Rtx Sware & Nwase Sec. 25, T13N, R2E, w/except. NEaswa; Nwase ; Pt:Swase 4; Pt:Sease 4 & Pt: Nease 4 Sec. 31-13-3
÷	LIPPITT	David L.	Roberta A.	Pamrickachar Developers,Ir		Feb.	8 :	8:30 AM	743	W 40 ft Lot 5, Blk. 27, Vil. of Delton, Tn. Delton.
19.0	<b>IETTOW</b>	Josephine M	. William G.	Farmers & Merchants Bank		1973 Feb.	15 8	3:30 AM	273 410	Lot 33, Hiawatha Subdivision of Lake Delton, etc.
	LEWIS	James D.		Ralph W. Boegel, Jr.	387635 WDeed	1973 Mar.		8:30 AM	374 469	Lot 2 Grouse Add. to Lake Redstone Sub., etc.
	LIESSMAN		Lillian Rabuck	Gerald R. Steinhorst, eta	387730	1973		10:30 A	374	
	A A A A A A A A A A A A A A A A A A A	و مساوه و مستوند و ما در الاستوند و الاستوند و الاستوند و الاستوند و الاستوند و الاستوند و الاستوند و الاستوند				= •				

Σ	
H.C. Miller Company	

FAULTLESS RECORD INDEX		<del></del>			<del> </del>					
SURNAME	RANTOR GIVEN NAMES	GIVEN NAMES L TO Z	GRANTEE	1. NO. OF INSTRUMENT 2. KIND OF INSTRUMENT	1	DAY	HOUR	PART OF DAY	1. BOOK 2. PAGE	DESCRIPTION OF LANDS
JUNIAME	A ТО К	L 10 Z		297072	1072		<u>,,,,,,,,,,,,,,,,,,,,,,,,,,,,,,,,,,,,,</u>		271.	
INTL	Ferry	Margaret	Harry C. Steuber	387913 W. Deed 387920	1973 Mar. 1973	.30_	4:10	PM	374 627 271	Pt: SE4SW4 Sec. 26, & NE4NW4 Sec. 35, TION, R5E Excelsior.
MOINE	Gaylord H.	Verna L.	Monroe Finance Corporation First Federal Savings and	Mortgage 387955	Apr. 1973	2	8:30	AM	274 250 274	Name Sec. 20 & NE NW Sec. 20, Tl2N, R5E, Tn/ Lots 1 and 2 Block 20, Turner and Grubb's
ENERZ ·	Cheryl A. Florina M.	Larry A.	Loan Association Madison Baraboo Federal Savings	Mortgage 388001	Apr. 1973	.3	10:15	AM_	_293_ 27h	Addition to Vil. Sauk City. B/K.3  Lot 1 and St Lot 2. Blk. 2 Steidtmann's Add.
ENERZ	Howard J.	•	and Loan Association	Mortgage 388341	Apr. 1973				331 375	Lot 1 and St Lot 2, Blk. 2 Steidtmann's Add. Vil. Sauk City, Lots 35 & 36 W.H. Jacobs Sub. Vil Pt: Lot 49 and all of Lot 50, Plat of Pineland, Unit 2, Town of Spring Green.
EVY	Eleanor M.	Marion I.	Richard L. Viviani	W. Deed 388419	Apr. 1973		_		L 27止	Lots 441, 483, 484 & 488 Summit Add. of Braniga
ITTIE	Clarence W.		Marshall & Ilsley Bank	Mortgage 388778	1973		8:30	i	375	Dutch Hollow Lake Sub.
EGNER, Estate	Josef, Jr. Florina M.		Lucille H. Legner	Cert.Term 388933	1973		10:55		375	ELELANDANELA; & Pt:NELANELA Sec. 31, Tlln, R5E
ENERZ	Howard J.	`	Robert R. Markee, etux	W. Deed 388986	May 1973				275	Land in Sec.6, T9N, R7E.  Lots 7 and 8, and E 1 rod of Lot 6, Block 19
LEWIS	James M.	Nancy J.	The Baraboo National Bank	Mortgage 389139	1973		10:00		- 375	City of Baraboo, form. Adams.
LEVY		Marion I.	Jon K. Mehus, etux	W. Deed 389140 W. Deed	June 1973		_8:30		375	Lot 49 & 48 Plat of Pineland Unit II Tn. Spring
LEVY .		Marion I.	Cecil I. Young, etux	WDeed389179	June 1973 June	_4 _			375	Lot 68 Plat of Pineland Unit III Tn. Spring Green.
LEVY		Marion I.	Donald B. Sipple, etux	389226	197	3	8:30		375	Lots 57 & 58 Plat of Pineland, Unit II, Tn.Sprin Lot 67, Plat of Pineland, Unit III, Town of
LEVY	,	Marion I.		W. Deed 389365	_June 1973		8:30	1	376	Spring Green
LEVY	Catherine A.	Marion I.	Lester D. Young, et al	W. Deed 389611	June 1973				376	Spring Green.
EHNER	Alois B.		Herbert Harold Treptow, et	389677	June 1973 June					Pt: Lot 1, Block 3, Apker's Add. Vil. LaValle.  NE W Sec. 28, T12N, R5E w/except.
LINK	Arthur H. Florina M.		Armold V. Schneider, et al	W. Deed 389723	1973				. 376	Lots 35 & 36, Block 3, W. H. Jacobs Sub-Divisio
LENERZ	Howard J.		Rudolf F. Sirny, etux	W. Deed 390278	June 1971	29 3			342 377	to the Vil. of Prairie du Sac.
LINK		Mary Ann	Arnold V. Schneider, eta	390318	1973				276	Pt: NE <sup>1</sup> / <sub>4</sub> NW <sup>1</sup> / <sub>4</sub> Sec. 28, Tl2N, R5E, Town Excelsior.
EOPOLD	Donna M.	Robert F.	Farmers & Merchants Bank	Mortgage 390350	1973		8:30		377	Lot 3, Block 2, Wilke's Add. to City of Reedsbu
LEATHER BERRY	Dale V. Frances		Clarence DeMars, etux Western Tele=Communications, Inc.	L.Contr. 390379 Lease Agmt.	Aug. 1973 Aug.			o PM	377	E 3/4 Lot 5, Block 9 City Baraboo form. Adams.
LIETZ	Earl R.	T.o. III	Branigar Lake Properties	390454 W. Deed	197 Aug.			1	377 138	Pt: NWLSWLNEL Sec. 25, Tl2N, R4E.  Lot 148 Black Forest Addition of Branigar's  Dutch Hollow Lake Sub., etc.
LETDIC et al	Helen J.	Leo W.	of Wisconsin, Inc. Cepitol Indemnity Corp.	390557 Agreement	1973		8:3		377	Pt: $SE_{+}^{1}SW_{+}^{1}$ Sec. 34, TlON, R6E, Cert. Surv. No. Pt: $SE_{+}^{1}SW_{+}^{1}$ Sec. 34, TlON, R6E, Town Prairie du
EIDIG, etal	Karen A.	Robert T	Baraboo Federal Savings &	390735 Mortgage	1973		2:0		277	The second secon
LINDQUIST	Judith K. Eleanor M. Clarence W. Ji	Robert T.	Loan Association  Parvus Terra Corporation	390743 W. Deed	1973 Aug.				377	Lot 441, 483, 484, and 488, all in Summit Add.  Branigar's Dutch Hollow Lake Sub.
				390789	1973	:			377	Lots 79 & 80, Eagle Add. to Lake Redstone Sub.
ESKE, Estate		Robert J.		Fin.Jdgmt.	1973			1	377	1/5 int. in Lct 21, Eagle Add. Lake Redstone Sul Lots 1 & 2 Block 20, Turner & Grubb's Add. to
ENERZ	Cheryl A.	Larry A.	David A. Seyler, etux Richard F. Sarocka, etu	391195	Sept. 19 Sept	73	İ		∥ 377	Village of Sauk City  Lot 11 Lake Redstone Sub., etc.
LENTZ	Charles G	AND HELDER A SECOND THE PRODUCTION OF THE PRODUC		391232	1973 Sept.	I			277	Lot 7; Clemens Sub. to Village of Prairie du S loc. in NW25W2, Sec. 1, T9N, R6E.
LENERZ	Cheryl A.	Larry A.	Farmers & Citizens Bank Arthur H. Link, Jr., Etal	Mortgage 391652 Abr. Order of Sum Assgn	1973	_	11:55		378	Pt: NEW NWW Sec. 28, T12N, R5E, Town of Excelsion.
LINK, Estate LEYKAUF	Arthur A., Sr Edna	•	Edna Leykauf	391857 Affidavit	1973	8	1:50	***	378 394	Pt: Land in Sec. 35, T9N, R5E.
EVY	Edito	Marion I.		392005 W. Deed	1973		8:30		378	
LIEN	Alan T.	Mary A:	Bank of Prairie du Sac	392087 Mortgage	1973 Oct.	24	10:		278	Lot 4 & Pt: Lot 5, Simon's Add. Vil. Prairie du
and the second s	as a consideration and a second and a constant and	2 mar a normalis and a market on the contraction of	Matt C. Lentz							Lots 7 and 8, Block 27, Turner & Grubb's Add. Village of Sauk City.
LENTZ, Estate EATHERS	ا د	L. Marilyn J.	Sparta Federal Savings and Loan Association	392297 Mortgage			8:30	i	278 570	Lot 1 Certified Survey Number 129 Pt: of A.L. 274 in $SW_{u}^{1}SE_{u}^{1}$ Sec. 9, Tl2N, R4E, City Reedsburg
LITTLE	Eleanore		Jurko Kowal, etux	392359	197	3 5			278	Volume 249 of Mortgages on page 173.
LENERZ	Cheryl A.	Larry A.	Farmers & Citizens Bank	Satn. 392455 Cons.R.E. Sec.Agmt.	1973		8:30		278	Lot 7 Clemens Sub., Vil. Prairie du Sac in NW4 SW4 Sec. 1, T9N, R6E
LEATHERS	Kenneth L.	Marilyn J	Millard Harding, Jr.	393162 W. Deed	Nov. 1973 Dec.	1	3:30	İ	379	Lot 8 Certified Survey No. 98, being in the SELNEL Sec. 32, 12-6, Town Baraboo.
LEHN	Gregory J		LaFarge State Bank	393167 Mortgage	1973 Dec	ļ .	8:30		279	Pt: NW\(\frac{1}{4}\)SW\(\frac{1}{4}\)Sec. 36, T13N, R3E
LINK	Frederick W		The First National Bank & Trust Company of Baraboo		197 Jan.	† 28	3:0	1	279 718	Pt: $NE_{\mu}^{1}SW_{\mu}^{1}$ Sec. 15, Tl2N, R5E, Tn. Excelsion
LINK	Frederick W.	Sandra K.	State of Wisconsin, Depart		197	4	3:0		279	Pt: $NE_{1}^{1}SW_{1}^{1}$ Sec. 15. T12N, R5E, Tn. Excelsion
EVY		Marvin A.	Marvin A. Levy, etux	393664 Q.C.Deed	1974 Feb.	İ	8 : 30	1	380 366	all I Shawa, Sec.29, Pt.NEh,Wha, Sec.32; Pt.Whaneh, Se
EVY	Josephine M.	Marvin A.	Dennis M. White, etux	393665 Land Cont.	1974		8:30		380 367	słswi, Sec.29, Pt.NEinwig, Sec.32; Pt.Nwigneig, Sec.
ITTLE, Etal	Eleanor M. C. W., Jr.		M&I Marshall & Ilsley Bank	393787 Mortgage	1974 Feb.		10:15		280	Iots 441, 483, 484 and 488 in Summit Add. of Branigar's Dutch Hollow Lake Sub.
LEATHERS	Kenneth	Marilyn J.	Shirley Angus	394252 W. Deed	197 Mar.	21	8:20	1	381 64	Lot 1 Certified Survey Number 129 in SW <sup>1</sup> <sub>4</sub> SE <sup>1</sup> <sub>4</sub> Sec. 9, Tl2N, R4E, City Reedsburg
	Dorothy J.	cr TTAIT 0 0		394375	1974				280	Land in Village of Spring Green - See Record.
LEISTIKOW	Potonia 9.		Bank of Spring Green General Telephone Company of Wisconsin	Mortgage 394703 Esmt	Mar. 197	4		MA	1 30T	The same and the s

LOCATE NAME BY REFERENCE TO KEYTABLE IN FRONT OF THIS SECTION 30 F GRANTOR DATE OF RECEPTION GRANTEE DESCRIPTION OF LANDS GIVEN NAMES A TO K KIND OF INSTRUMEN HOUR PART монтн . PAGE DAY SURNAME 394693 1974 General Telephone 16 B:30 438 Pt:  $SE_{4}^{1}SW_{4}^{1}$  Sec. 16, T10N, R5E Company of Wisconsin Esmt. Apr. AM Jack LITSCHAUER, Etal 394832 1974 381 W. Deed 540 Lots 73 & 74 Plat of Pineland Unit 3 Tn. Spring Green. LEVY Marion I. Nathaniel F. Cox, etux 22 8:3q AM Apr. 281 Pt: Lots 2 all Lot 3 and Pt: Lot 4, Block 12 394891 1974 Turner & Grubb's Add. to Village of Sauk City. 24 10:30 201 Farmers & Citizens Bank Mortgage Jack M. Apr. LIND 394909 381 1971 Lots 70 & 71/Plat of Pineland, Unit 3 Tn. Spring Green. 601 W.Deed 25 8:30 AM Marion I. William E. Halverson, etux Apr. LEVY 394997 Cons. Agmt. 281 197 Farmers & Citizens Bank 284 Pt: SELSW Sec. 34, TION, ROE, Tn. Prairie du Sac Karen Robert 8:30 LEIDIG Apr. 382 49 395132 W. Deed 1974 May 8:30 William B. Maciuk, etu AM Pt: Lot 6 Blk 5 Clark's Add. City Reedsburg LEHNER Jos eph Leona 395224 197 28 Jeanne C. Bank of Spring Green 8:30 Pt: N2SW1 Sec. 20, T9N, R4E Mortgage May 9 AM 435 LINDGREN Jack L 395226 197 382 Olive E. Roger Pfluger, etux W. Deed 9 10:10 AM 118 Pt:  $S_{2}^{1}NW_{4}^{1}$  Sec. 4, T13N, R3E LEBER Daniel J. May American Menomonee 1974 Lot 2, Certified Survey No. 133 as recorded in Cent. 395300 281 13 10:10 AM LEIBUNDGUT Geraldine Russell Mortgage Falls Bank May 481 Surv. Vol. 1, p. 133, located in NW INE 15-11-7. In Greenfield. 395421 W. Deed 38 298 1971 May 20 8:3d Oliver B. Tufts, etal Lots 1.2,3, Blk 8, Dells Manor Unit No. 1 Vil. Lake Delton. LINDLOFF Ethel 395467 281 588 1974 LECHNER Edward Wittmann. etux Joseph Leona 21 2:22 PM Volume 188 of Mortgages on page 299. Satn. May 395637 1974 382 An undivided 2/5 interest in: LENHERR Clarence Robert Roy E. Carpenter, etux W.Deed May\_ 30 4:20 PM 468 Lot 15, Blk. 1, Victory Heights Add, City Baraboo. 395639 382 An undivided 1/5 interest in: 1974 LENHERR. Burnell W. Roy E. Carpenter, etux W.Deed 4:20 PM 470 Lot 15, Blk. 1, Victory Heights Add, City Baraboo. 30. 395698 282 Pt: SW Sec. 11, Pt: NE NW Sec. 14, T13N, R4 The Reedsburg Bank 11:14 AM 22 Billie D. Raymond Mortgage June LENTZ 395710 1974 382 Branigar Lake Properties Lot 360 Sioux Trails Add. Branigar's Dutch Hollow Lake Sub. of Wisconsin, Inc. W. Deed LEVERENZ June Wayne P 282 Ruth 395980 1974 Pt:  $NW_{\overline{1}}^{1}NW_{\overline{1}}^{1}$  Sec. 21, Tl2N, R6E. & Pt:  $SW_{\overline{1}}^{1}SW_{\overline{1}}^{1}$  Sec. 16, Tl2N, R6E. 239 282 June 17 10:00 AM LINDLOFF O.A. Scott A. Scheer, etux Satn. Assessor's Lot 26 Black Hawk being Pt: NEL SWI Baraboo Federal Savings 396179 1974 Mortgage and Loan Association 26 2:00 PM372 Sec. 8, T9N, R5E. LEATHERBERRY June Carolyn Edith 396258 1974 July 1 459 Lots 1 & 2 Blk. 18 Turner & Grubb's Add. Vil. Sauk City Mortgage\_ 10:55 AM Farmers & Citizens Bank LEISER Gary R. Linda 1974 396413 282 LINTL Steven Bank of Prairie du Sac. Mortgage July 9 10:40 AM 567 Pt. SE3NW3, Sec. 15-10-5. State of Wisconsin Depart \_396532 1974 Pt: SW 1 NW 1 Sec. 18, T11N, R7E
Pt: Gov. Lot 2 Sec. 14, T13N, R6E, Tn. Delton.Pt: Gov. ment of Natural Resources Option July 16 10:31 Melvin E LEMON-Jeanne N 396605 1974 \_19|8:30 AM Lot 1 and Lot 1 Sugar Bowl Retreat Sub. Sec. 14-13-6, etc. . Deed July LENCZYCKY Roman Roman Lenczycky, etux 283 1974 396762 8:30 122 Pt: Frac.  $NE_{\mu}^{1}NE_{\mu}^{1}$  Sec. 12, T9N, R6E, Vil. Sauk City July 29 AM Mortgage LEWIS. Gary R. Ruthanne S. Bank of Prairie du Sac Marion I. Per.Rep. 1974 Aug. 384 15 396975 Esmt. 8 8:30 ΑM LINDENAU, Etal Robert G. Thomas B. Ramsay, Est. by Pt:  $SE_{\overline{\mu}}^{1}NE_{\overline{\mu}}^{1}$  Sec. 13, Tlln, R7E Pt:  $NW_{\overline{\mu}}^{1}NW_{\overline{\mu}}^{1}$  Sec. 24, Tl3n, R2E Lot 92 Staghorn 381 191 397248 1974 23 9:45 AM Vernon Electric Cooperative Esmt. Richard J Sub. Dutch Hollow Lake LENARZ Aug. 284 397542 197 10 3:58 PM LTPPERT 19 Volume 276 of Mortgages on page 461 Leslie J. Gerald L. Matthews, etux Satn. Sept Mrs. Karen J. 384 General Telephone 397562 1974 LIETZ Jewel R. Sept. 12 8:30 AM 439 Company of Wisconsin · Esmt .. Pt: SE4W4 Sec. 15, Tl2N, R5E Tn. Excelsion: 1974 Sept. 69092 Fin.St. LaValle, etc. FILED 8:30 LEEDS . Etal State Bank of Cazenovia 20 MA Harold All fixtures & equip. & inv. in Granys Pantry Rest. 197 384 397776 606 24 9:45 ΑM Land in Peck's Add. City Baraboo-See Record LENIHAN, Estate Daniel Lenihan, etal. Fin. Jdgmt. Sept. James\_A. Edith \_397872 W. Deed 676 197 30 11:00 AM Judson Olsen, etux LEISER Gary Sept. Wa Lots 1 & 2 Blk 9 Vil. Sauk City 1974 397883 384 Virginia 683 Pt:  $NW_{4}^{1}SW_{4}^{1}$  Sec. 14, T12N, R3E tux W. Deed Oct. 1 8:30 EWIS Robert E. Krueger, Sr., 398344 1974 Blaine C. Leum Apt. 1 Bldg. F Bluffview Courts, Tn. Sumpter LEUM, Estate Lucile M. Cert.Term. 30 9:35 AM 335 Oct. 398451 1974 Roberta C. 5 2:15 PM  $N_{2}^{1}NE_{4}^{1}$  Sec. 19;  $SE_{4}^{1}SE_{4}^{1}$ ;  $E_{2}^{1}SW_{4}^{1}SE_{4}^{1}$  Sec. 18, T10N, R6E LIPKA, Etal Farmers & Citizens Bank 679 Ronald E. Mortgage Nov. 398621 1974 285 LEWIS Thorp Finance Corporation Leland D. Mortgage 398683 18 8:30 AM Pt. Lot 1, Blk. 7, Titus' Add., City of Reedsburg, NELNWL; NWLNWL; SELNWL Sec. 26, TllN, R5E; & NELNBL, NWLNEL E of Hwy Sec. 27, TllN, R5E. Nov. 18 285 197 LESTIKOW, Etal Mortgage Nov 20 12:40 PM 93 285 Ronald L. The Reedsburg Bank 398810 1974 Pt: Lots 10 & 11 Blk. 2, Hubbard's Add. to Village LIEN 29 10:00 AM 190 Alan T. Bank of Prairie du Sac Nov. of Prairie du Sac Mary Mortgage 285 Lots 2 Cert.Surv. 205 in  $NE_{4}^{1}NE_{4}^{1}$  Sec. 10, T12N, R4E, United States of America 399045 1974 18 8:45 AM 362 Reedsburg, etc. LEWIS Douglas L Patricia A Farmers Home Administration Mortgage Dec 285 610 1975 Baraboo Federal Savings 399429 LINDSAY Dennis J. Winifred M. Jan. 17 1:00 PM and Loan Association W2 pt. Sw4NW4, Sec. 1-11-6. Mortgage DorothyM. Pt:  $SW_{\frac{1}{4}}^{\frac{1}{2}}SE_{\frac{1}{4}}^{\frac{1}{2}}Sec.$  7, TlON, R5E &  $NE_{\frac{1}{4}}^{\frac{1}{2}}SE_{\frac{1}{4}}^{\frac{1}{4}}Sec.$  7, TlON, R5E  $SW_{\frac{1}{4}}^{\frac{1}{4}}SW_{\frac{1}{4}}^{\frac{1}{4}}Sec.$  8, TlON, R5E; &  $SE_{\frac{1}{4}}^{\frac{1}{4}}SE_{\frac{1}{4}}^{\frac{1}{4}}Sec.$  7, TlON, R5E. 399787 1975 386 LEHR Kenneth M. 18 8:30 AM Fred A. Kummerow, etux land cont Feb. 733 Abriord.Sum 1975 387 LEHNHERR, Estate 18 4 Pt: Lot 1 Blk 37 City Baraboo form. Adams. etc. Rudolph R. 11:10 AM Hazel L. Lehnherr Feb. 399836 W. Deed 1975 Feb. 21 8:30 AM Marion I. Arthur L. Kurzrock, etux LEVY Lot 27 Plat of Pineland Unit II Tn. Spring Green Farmers & Merchants Bank. 1975 400063 LEVY, etal Harold J.  $SW_{4}^{1}W_{4}^{1}$  &  $NW_{5}^{1}W_{4}^{1}$ , Sec. 28-9-3, etc.  $NE_{4}^{1}SW_{4}^{1}$ ;  $N_{2}^{1}NW_{4}^{1}SW_{4}^{1}$ ;  $W_{2}^{1}S_{2}^{1}NW_{4}^{1}SW_{4}^{1}$ , all Mortgage Richland Center 11 340 Mar. 8:30 AM 400388 1975 387. 435 387 Norman M, LINDLOFF Catherine . Duane Junge, etux W. Deed. 3 2:15 PM. Sec.24, T12N, R4E. Apr. 400544 1975 Adams-Marquette 564 LEATHERBERRY Electric Cooperative Esmt. 11 11:00 AM  $NE_{4}^{1}NW_{4}^{1}$  Sec. 26, Tl2N, R6E Jesse Theresa . Apr. Deloris E. United States of America 72874 1975 Farm & equip-supplies-inventory, etc. on SENW and ILED Apr. 24 LEATHERBERRRY. PM David A. Farmers Home Administration Fin. St. 4:22 Pt: NWNE Sec. 26, Tl2N, R6E 388 9 400802 1975 8:40 David Westerman, Jr., etuk Per.Rep.D ΑM eedsApr.29 Pt: Land in Blk 1 English's Sub. Sec. 35, T12N, R6 LEISER, Est. by Per. Rep. Alice 400875 1975 Pt: Lot 4 Block 47 City Beraboo form Adams; Lot 4 2:35 William Country Candle Store, Inc. PΜ LEONHARDT Land Contr. May Blk 1 Orig. Plat\_City Baraboo,etc. State of Wisconsin(Depart 400887 1975 388

Pt:  $SW_{\mu}^{1}NW_{\mu}^{1}$  Sec. 18, Tlln, R7F

ment of Natural Resources)

LEMON .

Jeanne N.

Melvin E.

W. Deed

10:15

73

DO LOCATE NAME BY REFERENCE TO KEYTABLE IN FRONT OF THIS SECTION.

G	RANTOR		GRANTEE	1. NO. OF INSTRUMENT	DATE OF	RECEPTION	$\overline{}$	1. BOOK	DESCRIPTION OF LANDS
SURNAME	GIVEN NAMES A TO K	GIVEN NAMES L TO Z	GRANIEE	2. KIND OF INSTRUMENT	MONTH DAY	HOUR	PART OF DAY	2. PAGE	DESCRIPTION OF LANDS
LIEBICH	Herman J	•	Francis O. LeMoine, etux			10:40	AM	388 222	$SE_{4}^{1}NE_{4}^{1}$ & Pt: $NE_{4}^{1}NE_{4}^{1}$ Sec. 29, TllN, R5E.
LEHNER	Joseph	Leona	Edward Prem, etux	401252 W. Deed	1975 May 28	2:05	i pm	388 328	Pt: NWINE Sec. 28, TION, RAF
LESTIKOW ·	COSOPII	Ronald L.	Gary L. Richardson, etal	401248	1975	1:05		388	Pt: $NW_{\mu}^{1}NE_{\mu}^{1}$ Sec. 28, TION, $R^{1}E$ $NE_{\mu}^{1}NW_{\mu}^{1}$ ; $NW_{\mu}^{1}NW_{\mu}^{1}$ ; SE $_{\mu}^{1}NW_{\mu}^{1}$ Sec. 26, TIIN, $R^{5}E$ ; $NE_{\mu}^{1}NE$ $NW_{\mu}^{1}NE_{\mu}^{1}$ E of Hwy Sec. 27, TIIN, $R^{5}E$ .
	Karen Jean	a dia diagnospia de de descripto de de descripto de descr		401329	1975			287	
LIETZ	Jewel R.	Leona M.	Farmers & Merchanta Bank	Mortgage 401537	1975	10:00	1	519 388	Pt: $SE_{\mu}^{1}NW_{\mu}^{1}$ Sec. 15, Tl2N, R5E, Tn. Excelsion
LEBAN	-	Michael	James R. Bickley, etux	W. Deed 401668	June 13	9:38	AM	534 288	Lot 1 Pheasant Add. to Lake Redstone Sub., etc.
LEWISON	Dianne M.	Rickie L.	The Baraboo National Bank	Mortgage 401705	June 19	2:45	PM	. 26 388	Lot 15 Walnut Hill Sub. City Baraboo
LEATHERBERRY, Estate		Vera Wilma J.	Frank Leatherberry Baraboo Federal Savings and	Cert.Term.	June 24	9:35	AM	645 288	Lots 9 & 10, Block 10, Village of Tronton. Pt: S2 Lots 11 & 12, Block 13, Plat of Lyons now
EONARD		Marvin B.	Loan Association	Mortgage	June 25		PM	87	Vil. West Baraboo
LERUM	AND AND AND AND AND AND AND AND AND AND	Shirley A. Nordahl H.	Edward Walter Kotas, etux	401894 W.Deed	1975 July 3	3:55	PM	389 15	Lot 1, Certified Survey No. 46.
LEMIEUX, Ptff.	Donald J.		Vianney Lemieux, Dfdt.	402706 Divorce Jdg	nt.Aug. 22	2:00	PM		Pt: $NE_{4}^{1}SE_{4}^{1}$ Sec. 19, T13N, R6E, Tn. Delton.
LITCHFIELD	Beverly J. Donald H.		Harold_J. Kraemer,_etux	402981 W. Deed	19 <b>7</b> 5 Sept. 8	10:0	5 AM	390 191	Pt:Lot 3, Assessor's Plat, City of Reedsburg; Pt:I Assessor's Plat, City Reedsburg, loc. No. 12-12
LEMM .	Irene M. Carl W.		Robert A. Grimes, etux	403185	1975			390	Pt. lot 9, all lot 10, pt. lot 11, Blk. 14, Orig. Plat, Village of Prairie du Sac.
PENIM	The second secon			Land_Cont. 403503	1975			369 390	SINELNEL; SINEL 8-10-3; pt. SWISWI, 4-10-3. Pt
LEHNER, Estate	Alois	Valerie Ann	Catherine Lehner (	rd.Sum.Set. 403583	0ct. 7	10:35	AM	_580_ 390	$SE_{\mu}^{1}SW_{\mu}^{1}$ , 4-10-3; $NW_{\mu}^{1}$ ; $N_{2}^{1}SW_{\mu}^{1}$ ; $SW_{\mu}^{1}NE_{\mu}^{1}$ , 9-10-3, etc Vil. Rock Springs
LEZALA			rd Evan E. Holtz, etux	Q.C.Deed	Oct. 10	4:15	PM	635	Pt: $SE_{+}^{1}NW_{+}^{1}$ & $NE_{+}^{1}SW_{+}^{1}$ Sec. 33, Tl2N, R5E/
LEIKNESS	Anna Mae David H.	•	James A. Wilson, etux	403592 W. Deed	1975 Oct. 13	<b>8:</b> 30	Am	390 641	Pt: NW\(\frac{1}{4}\)SE\(\frac{1}{4}\) Sec. \(\theta - 9 - 5\)
LEMM	Irene M. Carl W.		Miles H. Sorenson	403823 Land Contr	1975 Oct. 23	9:40	AM	391	Pt: Lot 3 Blk 6 Orig. Plat Vil. Prairie du Sac
1179 N 201 V Y M W 4s INSTRUMENTAL SMA M M to N CONT MATERIAL SMALL STATE	A CALLET A CONTROL OF	Linda J.		404357	1975 Nov. 19			32 290 719	Lot 53 First Add to Lubec Meadows Vil. Prairie d
eMOINE	o wassunggamen , or all other had not dillow or may administrative or so.	. Richard D.	Farmers & Citizens Bank	Mortgage 404496	1975			291	
IDY£	Charles E	. Manager states of the consequence at a separate to consequence on the con-	Vincent Drzewiecki	Mortgage 404531	Nov. 28			291	Lots 30 & 31 Eagle Add. to Lake RedstoneSub.
ENERZ	John E.	Mary Kay	The Baraboo National Bank	Mortgage 404674	Dec. 1			13 <sup>1</sup> 4 391	Lot 12 John Hoppe Sub., City Baraboo Pt: NW4SW4 Sec. 36, T12N, R6E. Pt: Lot 13 Blk.
LEISER, Estate	Alice		Ronald Leiser, Etal	Fin.Jdgmt	Dec. 10	1:55	PM	603	Moore & Drown's Add. City Baraboo Lot 7, Clemens Sub., Vill. Prairie du Sac
ENERZ	Cheryl A.	Larry A.	Terry_JMaschman,_etux	W.Deed 404894	Dec. 16	.8:30	AM.	39 <b>1</b> 686 291	loc. NW45W4, Sec. 1-9-6.
LEWIS	James M.,	M.D. Nancy J.	Wisconsin Finance Corpora	ion Mortga	ge Dec. 2	ļ 11:1	D AM	402	Lot 7 & 8 Pt: Lot 6 Blk 19 City Baraboo
IEWIS	e do descripcioniscophicas acidentismiscophicas s'acidentismiscophic	Leland D.	Thorp_Finance_Corporation		1976 Jan. 6	8:30	AM		Pt. lot 1, blk. 7, Titus Add., City of Reedsbur
LITTLE	Karen A. A. Jeffery	. At the , , , & 1 Marchane page to the constitutions for the most	The Baraboo National Bank			2:55	PN	100 400	Pt: SW Sec. 35-12-6
EHNER	Catherine A	•	Herbert Harold Treptow,		·	3:2	PN		Pt: Lot 1 Blk 3 Apker's Add. Vil. LaValle
EISER	Kenneth	•	Ronald Leiser	405707 Q.C.Deed	1976 Feb. 10	8:45	AM	100	Pt: $NW_{\mu}^{\frac{1}{2}}SW_{\mu}^{\frac{1}{2}}$ Sec. 36, Tl2N, R6E, etc. Pt: Lot 13 Blk. 16 Moore & Drown's Add. City Baraboo
LEISTER	Diane K.	Patrick H.	United States of America Farmers Home Administration	405868 Mortgage	1976 Feb. 2	) 0_2:05	PM	100 847	Lots 8 & 9 Blk 16 Vil. Prairie du Sac
LEWIS .	James M.	Nancy J.	The Baraboo National Ban	405959	1976	1		101	Lots 7 & 8 Pt: Lot 6 Blk 19 City Baraboo form. Ac
имания и и и и и на и и на положения и на Ангендо-Ангендородо иманания од фолоции стали из положения и	Deloris	Name y	W.R.DuBois & Son; Inc.	406124 Min. Lease	1976	0.26	ΔM	101 265	,
EATHERBERRY	David A.	a alakanaan maa ka Maamerden on oo noo ahe as araanaan	7.7	406121	1976	İ		101	$SE_{\pm}^{1}NW_{\pm}^{1}$ Sec. 26, T12N, R6E $W_{\pm}^{2}NE_{\pm}^{1}NE_{\pm}^{1}$ Sec. 31, T13N, R3E; $NW_{\pm}^{1}NE_{\pm}^{1}$ Sec. 31, T13
eMOINE	Ella Mae Emma K.	Lyle G.	Lyle G. LeMoine, etux	ष्.C.Deed 406288	Mar. 11 1976	8:30	MA	259 101	$R3E; SE_{ij}^{1}NE_{ij}^{1}$ Sec. 31, T13N, R3E, etc.
LINDLOFF	Herbert H.	· · · · · · · · · · · · · · · · · · ·	Marvin_Laukant, etux	Land Contr.		8:30	AM	497 101	$SE_{\overline{4}}^{1}NW_{\overline{4}}^{1}$ & $NE_{\overline{4}}^{1}SW_{\overline{4}}^{1}$ Sec. 12, TllN, R4E w/except
LITTLE	Eleanore C		Smith Realty Co., Inc.	Mortgage	Mar. 30	8:30	AM	622	$W_{2}^{1}NW_{4}^{1}NW_{4}^{1}$ Sec. 13, TllN, R6E
LEATHERBERRY	Deloris E. David A.	and the second section of the second section s	The Baraboo National Bank	406470 C.R.E.Sec.A	1976 gt.Apr. 2	2:58	PM	101 771	Pt: $NW_{\frac{1}{4}}^{\frac{1}{4}}NE_{\frac{1}{4}}^{\frac{1}{4}}$ Sec. 26, Tl2N, R6E.
INDGREN	Bruce C.	Patsy J	he Baraboo National Bank	406625 C.R.E.Sec.A	1976 gt.Apr.12	4:20	PM	102 51	Pt: $SE_{\overline{\mu}}^{1}SW_{\overline{\mu}}^{1}$ & $SW_{\overline{\mu}}^{1}SE_{\overline{\mu}}^{1}$ Sec.36, Tl2N, R6E, City Bare
eMOINE	Ella Mae		VernoneElectric Cooperativ	406655	1976 Apr 13		1 1	_102 _94	Pt: $NW_{4}^{1}NE_{4}^{1}$ Sec. 31, T13N, R3E
EMIEUX	Donald		Michael Feliw, etux	406635 W. Deed	1976 Apr. 13	1	1 1	102	Pt: $NE_{4}^{1}SE_{4}^{1}$ Sec. 19, T13N, R6 Tn. Delton
IETZ	Francis E. Earl P.	a tada salahan padanan pada tari i sara sarri i a par i i a i a i a i a i a i a i a i a i a	Vernon Electric Cooperativ	406656	1976 Apr. 13	2:30	PM	102	Pt: $NW_{4}^{1}SE_{4}^{1}$ & Pt: $N_{2}^{1}SW_{4}^{1}$ $SE_{4}^{1}$ Sec. 31, T13N, R3E
ink	Arthur H.		State Bank of Cazenovia	406813 Mortgage	1976 Apr. 20			102 305	Pt: NW4SE4 Sec. 15, T12N, R5E
AND COLORS CO. OR BEAUTY OF PRINCESSES AND PRINCESS	A ANALONS CONTROL OF THE PARTY	Mond I T-		406914	1976			102	Pt: $E_2^1NW_{4}^1$ ; Pt: $E_2^2NW_{4}^1$ ; Pt: $NE_4^1NW_{4}^1$ Sec. 7, ETCSee Rec
EATHERS	Kenneth L.		nn Linus M. Zinthefer, e	407069	1976	ĺ	1 1	102 659	
LIPMAN		Marianne	Robert F. Lipman	Q.C.Deed 407605	1976	8:30		103	
IEBHABER, Etal	Frederick J.	Linda J.	Hank W. Lee, etal	Agmt. 407814	May 25	1	PN	16	
LEVITT, Etal	Jack	Sandr <u>a</u>	B M K M Properties	lst Amend. Gert Ltd.Ptn 407814 Ist Amend. Gert Ltd.Pts	June 7 1976	,	1 1	16	1st Amended Cert. Limited Partnership-See Record
LIEBERMAN, Etal	Carol E.	Dr. Morris E		IL TOOUT!	11 TA 10 I	8:30		104	1st Amended Cert. Limited Partnership-See Record
LETTER	Donald K.	·	Jerrold F. Johnson, etal	Land Cont. 408055	June 15	11:15	AM	104 165	Land in Sec. 14-13-6, Town of Delton, See Record All interest inland to Lot 10, Blk. 13, Orig.
LEICHTLE, etal	Jean		David Burmester Mutual Savings and Loan	Q.C.Deed 408106	June 16 1976	11:22	AM_	214 104	Plat, Vill. Westfield now Vill. Loganville.  Lake Sub.
ENARZ		Richard J.	Association of Wisconsin			9:45	AM		Lot 92 Staghorn Add. Braniga'rs Dutch Hollow /
LEVY	Josephine	Marvin A.	Kenneth E. Wells, etu	1	June 29	8:30	AM	597	Lot 10 Matousek's Add. City Reedsburg



30-H GRANTOR DATE OF RECEPTION NO. OF INSTRUMENT GRANTEE DESCRIPTION OF LANDS GIVEN NAMES PART OF DAY . PAGE GIVEN NAMES A TO K HOUR MONTH SURNAME 408352 rd.Chg.Name 104 619 29 2:50 PM Ferry Lintl June Xaver LINTL Order for Change of Name - See Record 105 +08616 1976 Florina M. Baraboo Federal Savings 12 11:15 322 and Loan Association Mortgage July Lot 1 & S1 Lot 2 Blk 2 Steidtmann's Add. Vil.SaukCity Howard J. LENERZ Pt: Lot 5 all Lot 4 Block 4 Steidtmann's Add. Village Sauk City being Pt: SE4SE4 Sec. 1-9-6 408698 1976 Bennie 160 8:30 .R.E.Sec.Agt.July Farmers & Citizens Bank 15 LICHTENWALNER Harley J. 408701 1976 Lots 17 and 31 Oak Crest Park Sub. in  $SE_{ij}^{1}SE_{ij}^{1}$ gt.July 15 8:30 AM 165 Charles E. Rose M. The Affiliated Bank of MadisonC.R.E.S.A Sec. 12, T12N, R4E, Tn. Reedsburg LEUTH 1976 July 105 604 One-third Interest in Vol. 371 Page 117 Lot 50 408994 29 3:05 PM Vaughn Claire Lindahl Nicholas C. Assign.L.C Kingfisher Add. Lake Redstone Sub. Carrie L. LINDAHL 105 924 409241 1976 LEVY Marion I. Lot 59 Plat of Pineland Unit III Town of Spring Green. David F. Cramer, etux W.Deed Aug. |10 8:30 AM Pemela A. 409368 1976 106 Western Federal Savings Pt:  $SE_{u}^{1}NW_{u}^{1}$  Sec. 12, Tl2N, R4E LEXOW Warren J. Aug. 16 10:00 AM 173 and Loan Association Mortgage 1976 ug. 18 409419 237 W. Deed 8:30 AM Lot 61 Plat of Pineland Unit III Tn. Spring Green Marion I. George J. Young Aug. LEVY Trustee 409466 1976 106 Raymond Herbert LeShane/ 19 8:30 AM 310 Trust agreement, see record Raymond Herbert Trust Agmt. LeSHANE Aug. Trust by Trustee 409467 1976 106 Aug. 19 8:30 324 Jessie A. Raymond H. Raymond Herbert LeShane Q.C.Deed AM Lot 12 Goldfinch Add. Lake Redstone Sub. LeSHANE 106 545 409619 W. Deed 1976 Pt:  $N_2^1 N W_{11}^1$  Sec. 14, T13N, R4E Aug. 26 8:30 AM Billie O. Raymond A. Lentz LENTZ 409640 106 1976 W. Deed 26 10:15 AM 575 Pt: SWLSWL; SELSWL Sec. 11, Pt:NELNWL Sec. 14, T13N, R4E Raymond A. Billie O. Billie O. Lentz Aug. LENTZ 409641 1976 106 Aug. 26 Pt: NaNW Sec. 14, Tl3N, R4E, Tn. Winfield W. Deed. 10:15 AM 576 Billie O. Billie O. Lentz, etal LENTZ 106 577 409642 1976 26 Billie O. Lentz, etal W. Deed 10:15 AM Pt: NanWil Sec. 14, Tl3N, R4E, Tn. Winfield Billie O. LENTZ Aug. 409643 106 578 1976 Aug. 26 10:15 Pt:  $SW_{\underline{u}}^{1}SW_{\underline{u}}^{1}$  Sec. 11 and  $NW_{\underline{u}}^{1}NW_{\underline{u}}^{1}$  Sec. 14, TI3N, R4E W. Deed AM Billie 0. Billie O. Lentz, etal LENTZ 409644 106 1976 26 W. Deed 10:15 AM 579 Pt: SW Sw Sec. 11 & NW NW Sec. 14, T13N, R4E Billie O. Lentz, etal Billie O. Aug. LENTZ 409645 1976 106 Pt:  $SW_{\frac{1}{4}}^{\frac{1}{4}}SW_{\frac{1}{4}}^{\frac{1}{4}}$  Sec. 14, T13N, R4E Billie O. Lentz, etal 58 W. Deed Aug. 26 10:15 AM Billie O. LENTZ 409747 106 Lot 1081 Hunt Club Add. Branigar's Dutch Hollow Lake Sub. 1976 Sept. 1 8:30 AM Pt:  $SW_{4}^{1}NE_{4}^{1}$  Sec. 23, T13N, R2E Tn. Woodland Esmt. 735 Vernon Elec. Coop. LEVERENZ Wayne Paul Baraboo Federal Savings 409780 1976 106 PM .779 Pt:  $NE_{\mu}^{1}SE_{\mu}^{1}$  Sec. 16, T13N, R6E Brian J. Mortgage 2:35 LITTLE and Loan Association Sept. 1 409822 106 836 Baraboo Federal Savings 1976 3 2:05 PMLot 10 Blk 29 City Baraboo form. Adams Mortgage Sep. LENERZ John E. Mary K and Loan Association 409869 106 910 1976 9:15 Lots 4,5,6, Wren Add. Lake Redstone Sub..etc. AM Greta R. Louren L. The Reedsburg Bank Mortgage Sep. LEWIS 410257 1976 107 LINDLEY, Est. by Per.Rep. Amelia W. Marlene M. 28 467 Pt: NW SW Sec. 36, Tl2N, R6E, City Baraboo 10:35 AM Charles G. Beaty, etux W. Deed Sep. 410346 W. Deed 606 1976 Ralph W. Boegel, Jr., et al PM 1:32 Ronald L. Oct. Lot 2 Grouse Add. Lake Redstone Sub., etc. LEWIS, Etal 1976 Pamela A. Western Federal Savings 10' 680 410400 9:30 AM and Loan Association Mortgage Oct. Pt:  $SE_{u}^{1}NW_{u}^{1}$  Sec. 12-12-4 Warren J. LEXOW 1976 410432 107 6 714 Volume 265 of Mortgages on page 404 8:30 ΜA LINDLOFF Lucille Owen Manville, etux . Oct. Satn. Elmer 410422 197þ 107 6 8:30 AM 702 Herbert A. Elliott, etux Oct. Erna L. Robert E. Mortgage LEWIS Sec. 22, Tl3N, R5E Tomah Savings and Loan Association 410421 107 1975  $N_{2}^{1}N_{2}^{1}NE_{4}^{1}NE_{4}^{1}$  Sec. 26, T13N, R5E; Pt:  $S_{2}^{1}N_{2}^{1}NE_{4}^{1}NE_{4}^{1}$ iortgage 6 701 8:30 AM Robert E. Oct. Sec. 26, T13N, R5E LEWIS Erna L. 410499 1976 107 8 10:00 AM 814 Farmers & Citizens Bank  $N_2^1 E_2^1 N E_4^1 N E_4^1$  Sec. 8, T10N, R5E, Tn. Honey Creek Randall C. Mortgage Oct. LEAKE 410577 1976 Richland Center Federal 107 Pt.  $SW_{\overline{\mu}}^{1}NW_{\overline{\mu}}^{1}$ , Sec. 20-10-3. Pt.  $SW_{\overline{\mu}}^{1}SW_{\overline{\mu}}^{1}$ ;  $SE_{\overline{\mu}}^{1}SW_{\overline{\mu}}^{1}$ , Sec. 11;  $NE_{\overline{\mu}}^{1}NW_{\overline{\mu}}^{1}$ ; pt.  $NW_{\overline{\mu}}^{1}NW_{\overline{\mu}}^{1}$ , 14 8:30 AM 947 LEACH Anna K. Savings & Loan Association Oct. Mortgage 1976 108 Western Federal Savings 410710 LENTZ Billie O. Raymond A. 20 10:00 and Loan Association AM 168 Mortgage Oct. Sec. 14; all 13-4. Caren 410718 108 1976 8:30 AM  $N_{2}$ , lot 9, Blk. 11, Village of Spring Green. LEACH Frank Dameron Dennis Pearson W.Deed Oct. 21 181 410840 1976 108 Oct. 27 4:25 PM พรกพน้าพน้, Sec. 13-11-6. LITTLE 356 Richard Jessen, etal Eleanore C. Land Cont. Anchor Savings and 411129 1976 108 Lot 24 First Add. Luck's Sub. Vil. Prairie du Sac LINDQUIST Donna J. Roy G. Mortgage 411155 Nov. 1976 9 10:00 AM Loan Association 806 108 etux W. Deed 10:25 AM 843 Pt:Assessor's Lot 38 City Reedsburg Robert C. Klestinski, Nov. 10 LENTZ Ervin P. Mildred A. 1976 Nov. 15 11:50 AM \_108 942 411218 Pt: SELSWL & SWLSEL Sec. 36, Tl2N, R6E, City Baraboo Patsy J. W. Deed LINDGREN Bruce C. Esther L. Osmer 411239 109 1976 Caren Caraway Lot 6 Blk 18 Vil. Spring Green Mortgage Nov. 16 |8:30 AM 35 Frank D., Jr Bank of Spring Green LEACH 109 296 411407 1976 11:25 AM LINDLOFF, Est. Genevieve I Walter F. Lindloff Fin.Jdgt. Nov. 23 Lot 292 Assessor's Plat City Reedsburg Pt: Lot 2 all Lot 3 and Pt: Lot 4 Blk 11 Turner and Grubb's Add. Vil. Sauk City James 411449 1976 109 Gloria J. Bank of Prairie du Sac Nov. 24 LEISTER 2:45 PM 355 Mortgage 411451 1976 109 8:30 Nov. 26 358 Volume 265 of Mortgages on page 404 Lucille AM Owen Manville, etux Satn. LINDLOFF Elmer 109 411499 1976 Florina M. Lots 1,2,3, Blk 2 Steidtmann's Add. Vil. Sauk City 30 8:30 418 R.E.S.Agt Nov. ΜA LENERZ. HowardJ. Farmers & Citizens Bank Pt:  $SE_{\overline{u}}^{1}SE_{\overline{u}}^{1}$  &  $SW_{\overline{u}}^{1}SE_{\overline{u}}^{1}$  Sec. 1, T9N, R6E Vil. Sauk City 411546 1976 109 Florina M. Dec. 1 1:00 PM 488 Lot 4 Cert. Surv. 454 Vol. 3 Cert. Surv. Page 454 Mortgage LENERZ Howard J. Farmers & Citizens Bank 411727 W. Deed 109 735 1976 Dec. 10 2:25 Darrell R. Klingenmeyer LINK Arthur Jr. PN Pt:  $NW_{\mu}^{1}SE_{\mu}^{1}Sec.$  15, Tl2N, R5E 110 412090 1976 8:30 29 MA 306 LEIST Charles F Lester C. Leist W. Deed Dec. Pt: Assessor's Lot 274 City Reedsburg Deloris 412205 1977 110 C.R.E.S.Agt. Jan. 3 PM 1:05 456 Pt:  $NE_{4}^{1}NW_{4}^{1}$  Sec. 26, 112N, R6E David The Baraboo National Bank LEATHERBERRY 412184  $SE_{4}^{1}NE_{4}^{1}$  and  $N_{2}^{1}NE_{4}^{1}$  Sec. 4, T9N, R6E and  $W_{2}^{1}NW_{4}^{1}$ 110 Mortgage 412166 B: 35 LEIDIG Karen Robert Farmers & Citizens Bank Sec. 3, T9N, R6E Assessor's Lot 119 City Reedsburg being Pt: SW Jan. 3 8:30 Virgil C. Philip W. Gnatzig W. Deed AM 400  $NW_{\overline{4}}^{1}$  Sec. 10, Tl2N, R4E, City Reedsburg Evelyn J. LeMOINE Florina M. 412369 110 Lot 1 and Pt: Lot 2 Block 2 Steidtman's Add. 1977

W. Deed

Francis E. Kurt, etux

LENERZ

Howard J.

Jan. 12 | 10:15 AM

707

Vil. Sauk City

LOCATE N	NAME BY	REFERENCE	то	KEYTABLE	IN	FRONT	OF	THIS	SECTION.

FAULTLESS_RECORD INDEX								7	
	RANTOR	GIVEN NAMES	GRANTEE	1. NO. OF INSTRUMENT 2. KIND OF INSTRUMENT	DATE	OF RECE	OUR PAR	1. BOOK 1 2. PAGE	DESCRIPTION OF LANDS
SURNAME	GIVEN NAMES A TO K	GIVEN NAMES L TO Z	•				OF D		
LEWIS	.Erna	Orville L.	Daunene Shaw	412415 Satn.	1977 Jan.	7	30 AM	110	Volume 237 of Mortgages on page 708
AND THE RESIDENCE OF THE PROPERTY OF THE PROPE	Bennie E.	CONTRACTOR OF THE PARTY OF THE		412456	197	7		110	Pt: Lot 5 all Lot 4 Blk 4 Steidtmann's Add.
LICHTENWALNER	Harley J.	-	Jon P. Caflisch, etux	W. Deed 412498	1977	18 2	7 27 7 20 20 20 20 20 20 20 20 20 20 20 20 20	PN 823 110	Vil. Sauk City being Pt: SE <sup>1</sup> <sub>4</sub> SE <sup>1</sup> <sub>4</sub> Sec. 1, T9N, R6E
LESIAK, Est.	Helen M.		Albert J. Lesiak	ert. Term. 412535	Jan. 197	**************************************	): 50 AM	4 879 110	Lot 9 Killdeer Add. Lake Redstone Sub.  NEUNU Sec. 35; NEUSWU; SEUSWU Sec. 26; Pt: NWUSWU
LINTL	Ferry	Margaret	Harry C. Steuber	W. Deed	Jan.	21 2:		PM 933	Sec. 26, TION, R5E
LE GEUNE	Evelyn F. George	•	Franklin D.Brander	412635 Land Cont			3:30 AM		$SW_{\frac{1}{4}}^{\frac{1}{2}}$ Sec. 4, T8N, R3E
LIEBHABER		J. Linda J	The Baraboo National Bank	412723 Mortgage	197 Feb.			111 PM 274	Pt: $SW_{\underline{u}}^{\underline{l}}NW_{\underline{u}}^{\underline{l}}$ Sec. 9, TllN, R7E
	AMMANDATION OF THE STATE OF THE	· · · mai i mai in manoni mai mai i ma garanno minar mai · · · · · · · · · · · · · · · · · · ·		413484	1977			112	Pt. lot 2 Blk. 10 Titus' Add. City of Reedsburg.
, , , , , , , , , , , , , , , , , , , ,	Jack M. Deloris E.	_Marie	Clinton Phillips, etux	W.Deed 413576	1977		:30 PM	112	
LEATHERBERRY	David A. Emma K.	article of the Admittal Admitt	W.R. Du Bois & Son, Inc.	Min.Lease 413617	Mar. 1977	, , , , , , , , , , , , , , , , , , ,	:25 PM	112	SE $\frac{1}{4}$ NW $\frac{1}{4}$ , Sec. 26-12-6, w/exceptions.
LINDLOFF	Herbert H.	з <del>иссомостомными принципальной принципальной постор</del> итими с з м на тог	Marvin Laukant, etux	Q.C.Deed	Mar XXXXXX		30 AM	4 717 1XX	Pt: NE <sup>1</sup> <sub>4</sub> SW <sup>1</sup> <sub>4</sub> Sec. 12, TllN, R4E, Tn. Westfield
RXWMANXXXXX	ANGUNKX		XWKXKXXXXXXXXXXXXXXXXXXXXXXXXXXXXXXXXXX	XXXXXXXXXXXXXXXXXXXXXXXXXXXXXXXXXXXXXXX	XXXXXX	<b>XXXXXX</b>	XXXXXXXX	MXXXXXX	XXXXXXXXXXXXXXXXXXXXXXXXXXXXXXXXXXXXXX
LINDLOFF		Lucille Ruth, Leo H., Orrin A.	George J. Edler, etux	415096 W. Deed	1977 May	31 11	L: 30 AI	M 115 M 157	Pt: $SE_{4}^{1}NW_{4}^{1}$ Sec. 16, T13N, R6E, etc.
LISTON	-	Sara T. Patrick: J.	Baraboo Federal Savings a	nd 415239 Mortgage	1977 June	Ì		115 M 372	Pt: NEuNeu Sec. 35, Tl2N, R6E, City Baraboo
•		TO OF TORVE OF	State of Wisconsin,	415476	1977			115	
LINDSEY, etal	Debra E.  June R.		Dept. of Veterans Affairs State of Wisconsin Depart-	Mortgage 415712	June 197		3:00 A	740	Pt. SEuswu, Sec. 29-12-6. Lots 3 & 4 Block 2 J.M. Clifford's Sub. of Blk. 1
LEMM	Fred J.		ment of Veterans Affairs	Mortgage 415670	June 1977		:05 P		Riverside Sub. by W.H.Jacobs Vil. Prairie du Sac
LINNIHAN	Beverley L.			Mortgage	June	21 8:	: 06 A	м 87	Pt: Assessor's Lot 21 Assessors Plat Vil. Merrimac
ITVIAK	Claire Pauline John E.		Richland Center Federal Savings and Loan Associati	415687 on Mortgage	1977 June	21 B:3	30 AM		Tn. Spring Green Lot 28 Plat of First Add. Monument Plantation/
LESTIKOW	nifembolus as as 17 A ≥ minimipulas actor    villat i stoccidate una A ;	Ronald L.	Wayne W. Wegner, etal	415794 W. Deed	1977 June	211 7	11:15	116 281	Lot 29 & 30 Oriole_Add. Lake_Redstme_Sub.,etc
THE SECTION ASSESSMENT	A 2 7		State of Wisconsin Depart-	415840	1977			116	
LINCOLN	Gilman E., Jr	KODIN A.	ment of Veterans Affairs	Mortgage 416141	June 1977			116	Pt: SE <sup>1</sup> <sub>4</sub> NW <sup>1</sup> <sub>4</sub> Sec. 26, Tl2N, R6E
LEPPERT	Henry	Wanda	Marvin E. Schmitt	W. Deed 416153	July 1977	8	3:30 A	798 116	Pt: Lots 5 & 6 Blk 19 Orig. Plat City Reedsbrg Outlots B & C (Lots 3 & 4) Rolling Meadows Sub.
LEWISON	Dianne M.	Rickie L.	The Baraboo National Bank	C.R.E.S.Agt	. July	8 2:	20 P	м 819	Outlots B & C (Lots 3 & 4) Rolling Meadows Sub. Pt: NW4NE4 Sec. 35-12-6, etc.
IPKA, etal		Roberta C. Ronald E.	Farmers & Citizens Bank	416407 R.E.Sec.Agt	1977 July	20, 8	:30 AM		$N_{2}^{\frac{1}{2}}NE_{4}^{\frac{1}{4}}$ , Sec. 19; $SE_{4}^{\frac{1}{4}}SE_{4}^{\frac{1}{4}}$ ; $E_{2}^{\frac{1}{2}}SW_{4}^{\frac{1}{4}}SE_{4}^{\frac{1}{4}}$ , Sec. 18-10-6.
LEWIS, Ancillary Tru	stee, etal	Roger	The Baraboo National Bank	416512 Mortgage	1977 July	22 3	:30 PM	117	Pt. NWHNEL & pt. SWHNEL, Sec. 13-11-6.
LEHR	Dorothy M.	OME IN IN THESE MESTICS AND AND AND ASSESSMENT IN	Dennis G. Maki, etal	416969 Land Contr.	1977			118	$SW_{\frac{1}{4}}^{\frac{1}{4}}SE_{\frac{1}{4}}^{\frac{1}{4}}$ Sec. 8; & $NW_{\frac{1}{4}}^{\frac{1}{4}}NE_{\frac{1}{4}}^{\frac{1}{4}}$ Sec. 17, TlON, R5E, Tn./
The state of the s	Kenneth M.	ACCOMMENDATION AND ACCOMMENDATION OF PARTICIPATION AND ACCOMMENDATION OF PARTICIPATION AND ACCOMMENDATION ACCOMMENDATION AND ACCOMMENDATION ACCOMM	The state of the same and individual to a second state of the state of	416973	1977			118	
LEWIS	Jack M.	Marie	Clinton Phillips, etux	W. Deed 416991	1977			118	Pt: Lots 1 & 2 Blk 10 Titus' Add. City Reedsburg
LEPIC		Wendell L.	Violet M. Lepic	<b>W.C.</b> Deed 91055	Aug 1977	. 12 8	3:30 A		Lot 3 Bob-O-Link Add. Lake Redstone Sub. etc Tn. Baraboo
EATHERBERRY	David	(II) HITTING IP , AND AN BORNE ON P , AND AND E SUPPRIMENTAL MARKET	Commodity Credit Corp. Sauk County ASCS	Fin.St.	Aug.	15 2:	40 P	M FILED	Ribstone Silo, etc on $NE_{\frac{1}{4}}^{\frac{1}{4}}NW_{\frac{1}{4}}^{\frac{1}{4}}$ Sec. 26, Tl2N, R6E/
LIEN	Alan T.	Mary A	Bank of Middleton	417032 Mortgage		15 8:	: 30 A	~ n 1 n n n	Lot 4 and Pt: Lot 5 Blk 1 Simon's Add. Village of Prairie du Sac
LINDGREN	Jeanne C. Jack L.		Dennis M. Sovcik, etux	417183 W.Deed	1977 Aug.	200000000000000000000000000000000000000	30 AM	118 423	Pt. N2SW4, Sec. 20-9-4.
. I si institutivationalistativativa valualitativativativativativativativativativat	The state of the s	Linda S.	Baraboo Federal Savings	417310	1977			118	
LESTIKOW	THE PROPERTY OF THE PROPERTY O	Ronald L Linda K.	_and_Loan_Association	Mortgage 417515	1977		:00 PN	118	Pt. SELSWI, Sec. 22-11-7 Town of Merrimac.
INTL		Steven L. Shirley	James Larrabee	W. Deed 417649	Sep. 1977	10:	10 A	M 904 119	Pt: $SE_{4}^{1}NW_{4}^{1}$ Sec. 15, Tion, R5E $SW_{4}^{1}NW_{4}^{1}$ Sec. 32-10-3; $NE_{4}^{1}$ Frac. $NW_{4}^{1}$ , N3/4 $NW_{4}^{1}$ Frac.
LINGARD	NOON AND THE COURT OF THE PARTY	Louis	Louis Lingard, etux	W.C.Deed	Sept	. 7 3:	05	PM 154	
EWIS	Betty F. Carl B.	2 M	The Reedsburg Bank	417720 R.E.S.Agt.	1977 Sep.	12 8:	30 A	119 M 243	Pt: NE <sup>1</sup> Sec. 20, Tl3N, R5E
LEHR	Dorothy M. KennethM.	TO THE PROPERTY LIES COME	Farmers & Citizens Bank	417890 C.R.E.S.Agt.	1977 Sep	16 8:	30 4	119 M 483	Pt: SWinEi Sec. 1-9-6 Vil. Prairie du Sac
	"" PCIMIC OITHIO	Virginia Leon A.		417943	1977			119	Pt: SW1 Sec. 14, T12N, R3E
LEWIS	M AND AND RECOGNISHMENT AND AND AND AND AND AND AND AND AND AND	Virginia	Dean M. Clute, etal	Land Contr 418046	1977		:30 AM	119	
LEWIS		Leon A.	The Reedsburg Bank	Mortgage 418048	Sep. 1977	21 10:	:00 AM	724	Pt. NW TNW T, Sec. 21-13-3 Town of LaValle.
LEATHERBERRY	Jesse	Theresa	David Leatherberry, etux	Land Cont.	Sep.	21 10	:21 AM	727	SwitsEi, Sec. 23 & NEiNwit, Sec. 26-12-6 w/excep.
LENARTZ	Kevin G.	_Victoria_E	First Wisconsin National Bank of Madison	418342 Mortgage	1977 Oct.	4 8	:30 AM	120	Pt. $SW_{4}^{1}NE_{4}^{1}$ , Sec. 1-9-6.
LEHR	Dorothy M. Kenneth M.	#	Harry D. Morey, etux	418474 W. Deed	1977		):15 A	120	Land in Cummings Add. Vil. Prairie du Sac-See Reco
	AND THE RESIDENCE AND ADDRESS OF THE PARTY ADDRESS OF THE PARTY ADDRESS OF THE PARTY ADDRESS OF THE PARTY ADDRESS OF THE PARTY ADDRESS OF THE PARTY ADDRESS OF THE PARTY ADDRESS OF THE PARTY ADDRESS OF THE PARTY ADDRESS OF THE PARTY ADDRESS OF THE PARTY ADDRESS OF THE PARTY ADDRESS OF THE PARTY ADDRESS OF THE PARTY ADDRESS OF THE PARTY ADDRESS OF THE PARTY ADDRESS OF THE PARTY ADDRESS OF THE PARTY ADDRESS OF THE PARTY	us communication reconstruction and the contraction of the contraction		418507	1977			120 M 424	
JINTL .	Ferry .	Margaret Linda K.	Steven L. Lintl, etux	W. Deed 418508	0ct. 1977			120	
INTL		Steven_L	Bank of Prairie du Sac Baraboo Federal Savings	Mortgage 418544	0ct.	11 2:	30 P	M 425 120	Page 627 Tn. Honey Creek  Lot 4 Blk 9 City Baraboo form. Adams. Pt: SE <sup>1</sup> / <sub>4</sub> SE <sup>1</sup> / <sub>4</sub>
EATHERBERRY	Dale		and Loan Association	Mortgage 418700	Oct. 1977	12 2	2:35	PM 467	Sec. 2, TllN, RoE, City Baraboo Volume 380 of Mortgages on page 367
EVX	Josephine M.	Marvin A.	Commodity Credit Corporat	on Sub. Agt.	Oct.	19 11	1:45 A	м 703	Silo, etc. on Pt: SW <sup>1</sup> <sub>4</sub> SW <sup>1</sup> <sub>4</sub> Sec. 29, Tl3N, R2E
INDLOFF .		Walter	Richard Lindloff	418696 Pr. Atty.	1977 Oct.	19   10	D:00 A	120 M 694	Power of Attorney - See Record/
	Material Companies, as the 12 material amount as to a - an attended and -	Walter	Richard W. Lindloff	418697 W. Deed	1977		D: 00 A	120	Lot 292 Assessor's Plat City of Reedsburg
TNDIATE By Do A++		11 CT 0 CT	LIMOLOGICA TIO MANIMACIAL .			/_  ^	y n	120	The standard of the standard of standard of the standard of th
		T T ANDROIS TO SERVICE ATTRIBUTE ATT		418698	1977		_ا_ م		Tot 200 Aggoggonta Plat Ofter Pandahura
		Richard W.	Farmers & Merchants Bank United States of America	418698 C.R.E.S.Ag 418784	t. Oct 1977			AN 698 120	Lot 292 Assessor's Plat City Reedsburg
LINDLOFF, By Pr. Att LINDLOFF LEAKE	Howard, Jr.	Richard W.	L	C.R.E.S.Ag 418784	t. Oct 1977			AN 698	Lot 292 Assessor's Plat City Reedsburg  Pt: Block 12 Mott's First Add. City Reedsburg

GENERAL INDEX-GRANTOR 30-J LOCATE NAME BY REFERENCE TO KEYTABLE IN FRONT OF THIS SECTION FAULTLESS RECORD IN GRANTOR DESCRIPTION OF LANDS **GRANTEE** GIVEN NAMES GIVEN NAMES A TO K KIND OF INSTRUMEN . PAGE HOUR MONTH DAY Baraboo Federal Savings 418967 LeMOINE Mortgage 419091 139 121 Pt. E2SE4; pt. SE4NE4, Sec. 33-12-5 Francis Orrin Roslyn Rita and Loan Association 28 Oct. 2:20 PM Deloris Nov. 2 11:36 318 Pt:  $NE_{\overline{1}}^{1}NW_{\overline{1}}^{1}$  Sec. 26, Tl2N, R6E, Tn. Baraboo  $S_{\overline{2}}^{1}NE_{\overline{1}}^{1}NE_{\overline{1}}^{1}; S_{\overline{2}}^{1}NE_{\overline{1}}^{1}$  Sec. 8, TlON, R3E; Pt:  $SW_{\overline{1}}^{1}SW_{\overline{1}}^{1}$ commodity Credit Corporation n Mortgage LEATHERBERRY David 121 419074 Rep. r. Catherine 1977 Norbert F. Nelson, etux 289 Nov. 2 8:30 AM Sec. 4, TION, R3E, etc. LEHNER, Est. by Per. W. Deed 1977 419075 121 Nov. 2 291 Norbert F. Nelson, etux **8:30** ΜA Pt:  $NW_{+}^{1}SW_{+}^{1}$  Sec. 9, TlON, R3E LEHNER, Est. by Per.Rep. Catherine Claire J. W. Deed 121 345 1977 419111 Lot 41 Plat of 1st Add. Monument Plantation Corey Hewn Log Cabins, Inc. W. Deed Nov. Tn. Spring Green John E. LITVIAK 419168\_ 121 1977 Lot 12 John Hoppe Sub. City Baraboo 422 4 12:01 Mary Kay W. Deed LENERZ  $_{ t John\_E}$ John A. Hoppe Nov. SELNWL; pt. SELNEL; pt. SWLNEL; pt. NELSWL; 419193 1977 121 The Baraboo National Bank LeMOINE Gaylord H. Lorraine V. 456 121 R.E.Sec.Agt 419237 8:30 AM Rock Springs Branch all Sec. 20-12-5. Nov. 197 Sara T. Patrick J. Baraboo Federal Savings Pt: NEINE Sec. 35, Tl2N, R6E, City Baraboo 8 11:37 AM 524 LISTON Mortgage Nov. and Loan Association\_\_\_ Donna Baraboo Federal Savings 419265 562 LEATHERBERRY Dale 9 2:30 PM and Loan Association Mortgage Nov. Lot 4 Blk 9 City Baraboo form. Adams, etc. Lot 3 Cert. Surv. 209 in Vol. 2 Cert. Surv.page 209 being Pt:  $NE_{\overline{4}}^{1}NE_{\overline{4}}^{1}$  Sec. 16-12-4 Baraboo Federal Savings and Loan Association +19387 1977 Carole C. 736 15 10:25 AM Mortgage Glen W. Nov. LIND Elisabeth 1977 Nov. 121 899 419511 18 4:20  $SW_{u}^{1}SE_{u}^{1}$  Sec. 26, TllN, R5E Robert A. Lee, etux W. Deed LIBLANG akob 419499 1977 881 Linda J. Nov. 18 3:00 PMLots 1 & 2 Cert. Surv. 666 W. Deed Warren Brokaw, etux LIEBHABER Frederick J Karen Jean 419478 1977 121 Nov. 18 855 10:00 AM Jewel R. Farmers & Merchants Bank Pt:  $SE_{4}^{1}NW_{4}^{1}$  Sec. 15, Tl2N, R5E, Tn. Excels ior Mortgage LIETZ Personal Representative 1977 419521 121 Volume 239 of Mortgages on page 138. Unit 4 Westwood Park Cond. in Pt:  $SW_{\overline{4}}^{1}NW_{\overline{4}}^{1}$ Jack Litschauer 21 8:30 AM LITSCHAUER, Estate by/ Frank Satn. Nov. 914 1977 Linda S. Baraboo Federal Savings 122 419722 and Loan Association 241 3 3:55 Ronald L. Mortgage Nov. Sec. 35-12-6, City Baraboo LESTIKOW 419768 122 1977 Charles T. Keiken, etux 313 Lots 7 & 8 Blk 27 Turner & Grubb's Add. Sauk City 2 2:30 PM Matt W. Deed Dec. LENTZ 419774 122 Linda S. 1977 325 2 PM Mortgage 2:55 Ronald L. John A. Hoppe Dec. Lot 25 John Hoppe Sub. City Baraboo LESTIKOW. 419888 1977 122 489 Mortgage 8 9:45 AM Dec. Waswit Sec. 1, Tl3N, R5E LIMBRUNNER, ETAL Clinton Wood Joseph 1977 Lot 4 & 5, N2 lot 10 & 11 Blk. 7 Orig. Plat 419947 122 tate Bank of Cazenovia Eleanor M. 564 LITTLE 13 8:30 AM. Vill. LaValle w/exceptions. Mortgage Dec. 419968 1977 122 601 LEWIS, M.D., etal 13 Lots 1 thru 11 Blk. 2 Bluffview Add. City Baraboo. James M. Eugene L. Weston, etux E.Sec.Agt 3:50 PM Dec. The First National Bank 419999 1977 122 LINK Sandra K. 652 Frederick W. and Trust Co. of Baraboo 15 2:16 PM Pt. NE4SW4, Sec. 15-12-5 Town of Excelsior. Mortgage Dec. Lot 4 & Pt: Lot 5 Simon's Add. Vil. Prairie du Sac Pt: Lot 11 & 10 Blk 2 Hubbard's Add. Vil. prairie du Sac 420253 123 1977 Dec. 29 9:45 AM 85 LIEN Bank of Prairie du Sac Mortgage Alan T. Mary A. 420358 123 1978 ssign.Mtg. 239 8:30 AM Reel 121 Image 292 Jan. LEHNER, Est. by Per. Rep. Catherine Robert Lins, Trustee 420866 124 1978 14 4:28 Pt: Sase Sec. 20, Tlon, RoE, Tn. Sumpter LINDLOFF, Etal Roger W. Gregory A. Nolden W.C.Deed Jan. |31  $\mathbf{P}$ 420948 1978 124 138 3 8:30 MA. Lot 1 Baker's Add. Vil. Spring Green LEISTIKOW Dorothy J Bank of Spring Green R.E.S.Agt Feb. 124 420953 1978 Linda S. 12:05 PM 141 Benjamin H. Reid, Jr., etal R.E.S. Agt. 3 Pt: Lots 11 & 12 Blk 39 City Baraboo form. Adams LESTIKOW Ronald L. Feb. 420952 1978 Linda S. Ronald L 140 3 12:05 PM Reel 109 Image 497 Feb. LESTIKOW, Etal Ronald L. Lestikow, et al Assign.L.Q. 420984 1978 8:30 AM 184 LINDH, Etal Edward Kraemer & Sons, Inc. W. Deed Pt. SW Sec. 12, T9N, R3E Mary Ann Feb. Lot 1 Cert. Surv. 688 Vol. 3 Cert. Surv. Page 688 421125 1978 & Pt: Esmt. NW2SE4 Sec. 20, Tlon, R6E, Tn. Sumpter 368 124 LINDLOFF, Etal David Baumgarten W. Deed Feb. 10:00 AM Roger W. 421167 Lot 1 Cert. Surv. 691 in Vol. 3 Page 691 in SELNW Howard J., Jr 1978 Farmers & Citizens Bank Larry A. 16 8:30 Howard J. Mortgage Feb AM &  $NE_{u}^{1}NW_{u}^{1}$  Sec. 12, T9N, R6E LENERZ Lot 4 Cert. Surv. 454 Vol. 3Cert. Surv. Page 454 in Pt: SELSEL &SWLSEL Sec. 1, T9N, R6E Florina M. 421168 1978 C.R.E.S.Adt. Feb. 16 8:30 AM Farmers & Citizens Bank LENERZ Howard J. Vol. 42 Deeds on page 154. Vol. 301 Deeds on page 95 421331 1978 Feb. LENTZ Affidavit 23 2:42 727 Ervin PM Vol. 350 on page 589. Pt: SWINE Sec. 3, TION, R3E, etc. Paul H. Durst, etal. 421354 1978 124 Donna M. Lots 7 & 8 Blk 10 Vil. West Baraboo form. Lyons **LEATHERBERRY** .Dale V. The Baraboo National Bank C.R.E.S.Agt. Feb 24 3:10 PM 760 421342 1978 124 24 8:30 AM Thorp Finance Corporation Feb. 742 Pt: Lot 1 Blk 7 Titus Add. City Reedsburg LEWIS Leland Mortgage 421540 1978 125 Deloris Reel 119 Image 727 LEATHERBERRY David 76 The Baraboo National Bank 3:03 PM Assign.L.C. Mar. Pt:  $NW_{4}^{\frac{1}{4}}$  Sec. 19, T12N, R7E; Pt:  $NE_{4}^{\frac{1}{4}}$  Sec. 24, 421953 1978 125 642 Mar. 21 LEEHR, Est. 4:25 PM Mary A. Norman H. Leehr Cert. Term T12N, R6E 1978 422120 125 871 LE MOINE Roslyn R. Billie C. Thomas, etux. Francis O. Mar. 30 1:35 PM Land Cont. Lot 2 Cert.Survey No. 707, rec. Vol. 3, page 707. Donna M. 125 873 126 50 422122 1978 LEATHERBERRY Dale V. Clarence DeMars, etux 30 3:40 PM Pt. lot 5 Blk. 9 City of Baraboo form. Adams. W.Deed Mar. 422208 1978 andContr. 3:20 PM Apr. |4Lot 1 Cert. Surv. 707 Vol. 3Cert. Surv. Page 707 LeMOINE Roslyn R. Francis O. Lloyd O. Koeppel, etux 422361 Esmt. 1978 126 332 Shirley J. City of Reedsburg 12 8:30 LEAKE MA Pt: Lots 1& 2 Blk 12 Mott's 1st Add. City Reedsbur 422362 Mary A. 1978 126 Robert . 8:30 AM Apr. |12 336 LEOPOLD Lot 3 Blk 2 Wilke's Add. City Reedsburg City of Reedsburg Esmt. Deloris 422674 1978 126 846 21 2:45 LEATHERBERRY David The Baraboo National Bank Assign.L.Q Apr PM Assigns Volume 381 of Deeds on page 553 422769 127 1978 W. Deed William Country Candle Store, Inc. LEONHARDT 2:15 PM 24 Apr. 27 Pt: Lot 4 Blk 47 City Baraboo form. Adams, etc. 422788 1978 Apr. 28 Pr. Atty. 11:00 AM 52 LEIFER Leon J. Bernard L. Reinfeldt Power of Attorney - See Record 422789 1978 127 28 11:00 Berndard C. Reinfeldt, .W. Deed AM 53 LEIFER, By Pr. Atty Leon J. Apr. Lot 11 Blk 3 Vil. North Freedom

197 May

1978

May | 10

Cert. Term.

W. Deed

423134

John B. Leonard

Frank J. Doerre, etal

LEONARD, Est.

LEACH

Josine M.

Caren Caraway

8:3d AM

10:45

346

127

Pt:  $SE_{\overline{4}}^{1}SW_{\overline{4}}^{1}$  Sec. 15, Tl3N, R2E, Tn. Woodland

Lot 6 Blk 18 Orig. Plat Vil. Spring Green

1				
1.	~~		45	
١.	≺U	_	ĸ	

FAULTLESS RECORD INDEX	23 EOGATE NAME I	ST REFERENCE TO RE	YTABLE IN FRONT OF THIS SECTION.						(30-K)
	RANTOR		GRANTEE	1. NO. OF INSTRUMENT	DATE OF	RECEPTION		1. BOOK	DESCRIPTION OF LANDS
SURNAME	GIVEN NAMES A TO K	GIVEN NAMES L TO Z		2. KIND OF INSTRUMENT	MONTH DA	Y HOUR C	PART OF DAY	2. PAGE	
	Gwen		Mh - Doodehuur Doole	423128 Verstrage	1978	9:35	AM	127 566	$SE_{\mu}^{1}SE_{\mu}^{1}$ Sec. 6; Pt: $NE_{\mu}^{1}SE_{\mu}^{1}$ Sec. 6; Pt: $NW_{\mu}^{1}SW_{\mu}^{1}$
ENNON	David P. Gwen		The Reedsburg Bank	Mortgage 423129	1978	-		127 568	Sec. 5, TlON, R4E, Tn. Franklin $SE_{\mu}^{1}SE_{\mu}^{1}$ Sec. 6; Pt. $NE_{\mu}^{1}SE_{\mu}^{1}$ Sec. 6; Pt. $NE_{\mu}^{1}SW_{\mu}^{1}$ Sec. 5, TlON, R4E, Tn. Franklin
ENNON	David P.		Frank E. Grogman, etux	Mortga <b>g</b> e 423311	May 1	0 9:35	M	568 127	Sec. 5, Tion, R4E, Th. Franklin Lot 1 Cert. Surv. 727 Vol. 3 Cert. Surv. 727
EACH	Frank D.		Bank of Spring Green	Mortgage	May 1	8:30	AM	826	being Pt: NEuNEu Sec. 18, T8N, R4E
INDSAY	James R.	Nancy L.	The Baraboo National Bank	423416 Mortgage	1978 May 2	3 10:00	AM	128 40	Lot 6 Birnam Woods Sub. Tn. Baraboo in $NE_{\mu}^{1}SW_{\mu}^{1}$ Sec. 26-12-6
	odmes It.	·	J-171	423475	1978			128	$W_{2}^{1} = \frac{1}{2} W_{4}^{1}$ , $W_{2}^{1} = \frac{1}{2} W_{4}^{1}$ , Sec. 7-10-6.
LEIDIG	Johanna Ann		John A. Leidig	W.Deed 423800	May 29			125 128	EŻSWĖNEĖ, Sec. 31-10-6. SWĖNEĖ; Pt: NWĖSEĖ; Pt: SEĖNWĖ; Pt: NWĖNEĖ Sec.
EIŞTER .	Floyd		Jerry Leister .	Land Contr	June 6	6 8:30	AM	615	Pt: $SW_{4}^{1}SE_{4}^{1};NW_{4}^{1}SE_{4}^{1}NE_{4}^{1};W_{4}^{1}NE_{4}^{1}Sec.$ 26, TlON, R5
LINNIHAN	Beverly_L.	Terence M.	Farmers & Citizens Bank	424175 Mortgage	1978 June 20	0 1:50	PM	129 295	Pt. Frac. 4, Sec. 13-9-6.
LINNIHAN .	Beverly L.	Terence M.	Farmers & Citizens Bank	424176 R.E.Sec.Agt	1978	0 1:50		129	Pt. Assessor's lot 21 Vill. Merrimac.
		-		424240	1978		- 1	129 382	Pt: $NW_{\overline{1}}^{1}NE_{\overline{1}}^{1}$ Sec. 28-10-4. Pt; $S_{\overline{2}}^{1}NW_{\overline{1}}^{1}; NW_{\overline{1}}^{1}NW_{\overline{1}}^{1}SW_{\overline{1}}^{1}$ Sec. 28; & Pt: $N_{\overline{2}}^{1}SE_{\overline{1}}^{1}; \&SW_{\overline{1}}^{1}NE_{\overline{1}}^{1}$ Sec. 29-10-4, etc.
LEHNER •	Joseph	Leona	Edward Prem, etux	W. Deed 424341	June 22 1978	1:02	PM	129	
LENERZ, Etal	Howard, Jr. Howard	Larry	Robert R. Block, etux	W. Deed .	June 2'	7 2:25	PM	514	Lot 46 Lubec Meadows First Add. Vil. Prairie du
LINDSAY	James_R	Nancy L.	Thomas C. Groeneweg, etux	424360 Well Agt.		10:1	MA S	129 537	Lots 5 & 6 Birnam Woods Sub. Tn. Baraboo
TOOTE	Floanova	C	Phillip Latorri, etal	424480 Mortgage	1978	8:00	<b>ДМ</b>	129 707	$W_{\overline{2}}^{1}NW_{\overline{4}}^{1}NW_{\overline{4}}^{1}$ Sec. 13, TllN, R6E
LITTLE	Eleanore			424556	1978			129	
LITTLE	Eleanore_C.	e mandratrisseries eranogalesse distributionalizações e etro > citor e s acesticativasticame es	Donald W. Strohbeen, etal	Land Cont.		11:55	MA	815 129	$W_{\overline{2}}^{1}NW_{\overline{4}}^{1}NW_{\overline{4}}^{1}$ Sec. 13, T11N, R6E
LIEBHABER	Frederick J.	Linda J.	The Baraboo National Bank	Mortgage	July	6 3:30	PM	872	Lot 5 Cedar Knoll Sub. Tn. Greenfield
LESSARD		Ricky Joseph	Ricky Joseph Davidson	424719 Chg.Name	1978 July 12	1:40 F	PM	130 86	Order for Change of Name - See Record
	מו			424776	1978			130	
LITTLE	Eleanore C	. AMERICAN SO AS MARION SO SOC AC. AND AND AND	Smith Realty Co., Inc.	Mortgage 424872	1978	14 8:30	AM	130	$W_{2}^{1}NW_{4}^{1}NW_{4}^{1}$ Sec. 13, T11N, R6E $NE_{4}^{1}$ Sec. 19; $E_{2}^{1}SW_{4}^{1}SE_{4}^{1}$ ; & $NE_{4}^{1}SE_{4}^{1}$ Sec. 19, T11N,
LEATHERBERRY, Est.	Hilbert M.	CONTEST OF A CONTEST AND AND AND AND AND AND AND AND AND AND	Genevieve Leatherberry	Abr.Fin.Jd 424936	July :	18 2:2	5 म		R6E; Pt: SELSEL Sec. 19, Tlln, R6E, etc.
LINDLOFF		Timothy Brue	e The Reedsburg Bank	Mortgage	July 2	1 8:30	AM	384	E1 Lot 2 Blk 3 Clark's Add. City Reedsburg
LEAL	Elvira Alfred		Richland Center Federal Savings and Loan Association	425165 n Mortgag	1978 Aug. 1	8:30	АМ	130 702	Pt: $E_2^1NW_4^1$ Sec. 7, Tl2N, R3E
,	AND THE PARTY AND AND AND AND AND AND AND AND AND AND			425225	1978			130 783	
LEISER .	Hazel	R.D.	John Abbs, etux Commodity Credit Corporat	Satn. on 99014	Aug. 2			талта	Volume 263 of Mortgages on page 716
LEWIS	Dan	. No hai may ke na na nasantsananaha e sar ke e na ke ka ka ka kanana may e	Sauk_County_ASCS	FinSt.	Aug.	2 10:2	3 AM		Grain Bin, etc. $SW_{\overline{\mu}}^{1}NE_{\overline{\mu}}^{1}$ Sec. 20, Tl3N, R5E, Tn. D
LECOMETROS	Bessie		Craig S. Smith, etux	425535 W. Deed	Aug.	9:00	AM	131 291	Pt: Blk l Jackson's Sub. City Baraboo
LEITNER	Helen Frank		Adolph Leitner, etal	425824 W. Deed	H -> -1	5 9:45	- 11	_	Lots 65 & 66 Wren Add. Lake Redstone
онивом поставления поставления поставления в поста	A MATERIAL PROGRAMMENT AND THE PROGRAMMENT AND	<b>D</b>		425827	1978			131	
LEWIS, ETal Anc. Tru	stee ,	Roger	The Baraboo National Bank		1978	5 10:30	AM	131	Pt: $NW_{\overline{u}}^{1}NE_{\overline{u}}^{1}$ & Pt: $SW_{\overline{u}}^{1}NE_{\overline{u}}^{1}$ Sec. 13-11-6 Pt: $SW_{\overline{u}}^{1}NW_{\overline{u}}^{1}$ Sec. 3, T8N, R5E.
LEYKAUF, Est.	Dorothy		Walter Leykauf	425831 Ord Amend Cert Term	Aug. 2	5 1:43	PM		Land Contr. Vol. 225 Page 325
LEMERY	Jean M. Bruce A.		Farmers & Merchants Bank	426118 Mortgage	1978 Sep.	6 10:20	ΔМ	132	Lot 23, Matousek's Add. City of Reedsburg.
			_	426092	1978	1 1		132	Lot 4 Plat of Zander Farm in Gov. Lot 1 Sec. 25
LENERZ, Etal	Joan		Mary Breunig	Q.C.Deed 426093	1.978	8:30	- 11	132	Tn. Prairiedu Sac, etc. Lot 1 Plat of Zander Farm in Gov. Lot 1 Sec. 25
LENERZ, Etal	Joan		Judy Elsing	Q.C.Deed 426094	Sep 6	8:30	AM	191 132	Tn. Prairie du Sac, etc. Lot 2 Plat of Zander Farm in Gov. Lot 1 Sec. 25
LENERZ, Etal	Joan	`	Harold Zander	Q.C.Deed	Sep   6	8:30	AM	192	In. Prairie du Sac, etc.
LENERZ, Etal	Joan		Ervin Zander	426095 Q.C.Deed	19 78		AM	132 193	Lots 6, 8, 9 & 10 Plat of Zander Farm in Gov. L 1 Sec. 25, In. Prairie du Sac, etc.
				426090	1978			132	Lot 7 Plat of Zander Farm in Gov't. lot 1
LENERZ, etal	Joan	A SALAK BU M SERVININ I I MENUNUNUNUN M JOH JOHNSON I 1920	Eugene Zander	Q.C.Deed 426091	1978	6 <u>8:30</u>		132	Sec. 25, Tn. Prairie du Sac, etc. Lot 5 Plat of Zander Farm in Gov't. lot 1
LENERZ, etal	Joan	A	Rose Zander Dahl	Q.C.Deed	Sep. 6	8:30	Ам.		Sec. 25, In. Prairie du Sac, etc.
LEATHERBERRY,	David	^	Commodity Credit Corporat Sauk County ASCS	Fin. St.	1978 Sep. 7	11:3	5 AM	FILED	Grain Bin, etc. NEuNW Sec. 26, Tl2N, R6E
LEATHERBERRY	David		Commodity Credit Corporat Sauk County ASCS		1978 Sep. 7	1 1		13 TT 1310	2 Cribs, etx. $NE_{4}^{1}NW_{4}^{1}$ Sec. 26, T12N, R6E
ROMANIANIO MIRANIA II AI ARI-MATORIOANIA I THE ARITOR. 21 ARY TIME MOME I IMPLEMENTATION - NO. 18 AB I ROMA I	de. E de F.L. Marie de Data (Marie Ambresano de F. de De De De De Marie de Marie de Marie de L			426163	1978			132	
LE MOINE	Kenneth W. Howard J.	Patsy R.	Central State Bank	Mortgage 426157	Sep 7	10:45	MA	293 132	Lot 57 Chickadee Add. Tn. LaValle Covenants and Restrictions of Plat of Water Tow
LENERZ, Etal	1	r. Larry A.	Daniel Ballweg, etal	Cov.&Restr.	Sep 7	8:30	AM	282	Heights in Vil. Sauk City
LENERZ, Etux		Larry	Sauk City Electric and Water Department	426178 Esmt.Agmt.	1978 Sep. 8	8:30	AM	132	Pt: Lots 4 & 5, Water Tower Heights Plat.
,			Sauk City Electric and	426179	1978	- 1	i	132	MILETON SHIPS SHIP
LENERZ, Etux	A se analysis and the second control of the	Larry	Water Department Commodity Credit Corporation	Esmt.Agmt.	Sep. 8	8:30	MA	312 Filed	Pt: Lots 9 & 10, Water Tower Heights Plat. One Model FX15A 12'8" Dia o/all, etc. loc.
LE MOINE		Lyle_G.	Sauk Co. ASCS Office	_Fin. St.		0 10:35	AM		$SW_{\mu}^{1}SW_{\mu}^{1}$ , Sec. 32-13-3 LaValle Twp.
ENERZ	Howard J. Jr Howard J.	Larry A.	Farmers & Citizens Bank	_426549 _Mortgage	_Sep. 2	2 _8:30	MA	833	Lot 9 Water Tower Heights Plat Vill. Sauk City Pt. lot l Cert. Survey 691 rec. Vol. 3, page 69
(Harakit, dan Aparica) part dipanaki (Matadan Aparica) (Matada Kariba) (Matada Kariba) (Matada Kariba) (Matada Matada Kariba)			Western Federal Savings	426607	1978			132	Lot 6, pt. lot 5 Blk. 2 C. H. Holt's Add. Vill.
LEIFER	Jerald A.	Yvonne M.	and Loan Association	Mortgage 426855	1978	5 10:10		133	North Freedom loc. $SE_{\frac{1}{4}}^{\frac{1}{4}}NW_{\frac{1}{4}}^{\frac{1}{4}}$ , Sec. 2-11-5. $S_{\frac{1}{2}}^{\frac{1}{2}}NE_{\frac{1}{4}}^{\frac{1}{4}}SE_{\frac{1}{4}}^{\frac{1}{4}}$ , Sec. 27; $S_{\frac{1}{2}}^{\frac{1}{2}}NW_{\frac{1}{4}}^{\frac{1}{4}}SW_{\frac{1}{4}}^{\frac{1}{4}}$ ; $Pt. NE_{\frac{1}{4}}^{\frac{1}{4}}SW_{\frac{1}{4}}^{\frac{1}{4}}$
LEYKAUF	6 AMAZINDANINANINANINANINANINANINANINANINANINA	Walter	_Clifford_B. Kaufman	W.Deed 426862	0ct.	5 4:42		297 133	Sec. 26-9-5. Pt. $SW_{\mu}^{\frac{1}{2}}W_{\mu}^{\frac{1}{2}}$ , Sec. 3-8-5.
LEBICA	a di maga-anno si ma a ma a ma a ma a ma a ma a ma a m	Marion L.	Jerome J. Lebica	Q.C.Deed	0ct. 6	8:30	AM	306	Lot 12 & Pt: Lot 11 Blk 8 Orig. Plat Vil. Pr.Du
LEND		Raymond Arti	ur Village of Sauk City	427031 W. Deed	1978 Oct.	16 8:30	AM	133 586	Pt: SE <sup>1</sup> 4NW <sup>1</sup> 4 Sec. 12, T9N, R6E
W / / // II W / I I II / ADMINISTRAÇÃO INCONTRONOU HANTIN ALBON ARTINA AN TANO AMBINA SA TANO	autil 2 is notice embracion moral. If	Pamela A.		427060	1978			133	
LEXOW		Warren J.	Darrell L. Fobes, etux	W. Deed 427105	1978	7 8:30		133	Pt: SE <sup>1</sup> 4NW <sup>1</sup> 4 Sec. 12, Tl2N, R4E Lot 1 Cert. Surv. 829 Vol. 4 Cert. Surv. Page 8
LIMBRUNNER, ETAL	Joseph Ann		John H. Simon, etux	Land Contr.		8 1:15	PM	691	in $NW_{4}^{1}SW_{4}^{1}$ Sec. 1-13-5, Tn. Dellona
			General Telephone	427306	u 10'/XI		1	134	Pt. SEunwi, pt. Neunwi, Sec. 26-10-5 Town Honey



W. Deed

July

10 12:15 PM

821

Lot 26, Water Tower Heights, Vil. Sauk City.

LENERZ, Etal

Howard J.

Larry A.

Thomas A. Alt, etux

D LOCATE NAM	ME BY REFERENCE	E TO KEYTABLE I	N FRONT OF	THIS SECTION.

G	RANTOR				DATE OF	F RE	CEPTION	1		
SURNAME	GIVEN NAMES A TO K	GIVEN NAMES L TO Z	GRANTEE	1. NO. OF INSTRUMENT 2. KIND OF INSTRUMENT		AY			1. BOOK 2. PAGE	DESCRIPTION OF LANDS
	-			105028	1979	_			TILED.	Harvestore Structure and unloader on SW1NE1
LEISTER	COLUMN THE REAL PROPERTY AND AND AND AND AND AND AND AND AND AND	Terry	Agri Stor Credit Corp.	Fin. St. 432901	July :	11 :	11:15	AM		Sec. 26, TION, R5E Release of Repurchase rights
LENERZ		Larry A. Linda S.	Howard J. Lenerz & Sons, Inc.	Rel.Repur. 432922	July 12 1979	2 2	2:30	PM		Lot 13 Water Tower Heights Vil. Sauk City
LESTIKOW	- Management Representation	Ronald L.	LaMasney Construction Co.	, W. Deed	July 1	3 :	11:50	AM	14	Lot 25 John Hoppe Sub. City Baraboo
LINTL, Est.		Margaret		433011 Abr.Ord Sum.Sett.	1979 July 18	8_ 2	2:55	PM.	143 _141	S $\frac{1}{2}$ SE $\frac{1}{4}$ Sec. 22; Pt. NE $\frac{1}{4}$ SE $\frac{1}{4}$ Sec. 22; Pt. NE $\frac{1}{4}$ SEc. 22, TlON, R5E, etc.
LEATHERBERRY	Deloris E. David A.		The Baraboo National Bank	433095 R.E.S.Agt.	1979 July 2	3 2	2:45	PM		Pt. $SE_{\mu}^{1}NW_{\mu}^{1}$ , Pt. $NW_{\mu}^{1}NE_{\mu}^{1}$ Sec. 26, Tl2N, R6E,
EBICA		Veronica	John L. Bebica	433285 Q.C.Deed	1979 July 30	ر ا ه	4:20	PM	143 615	Lot 9 Blk 4 Case's Sub. City Baraboo
LEATHERBERRY	Deloris David		Commodity Credit Corporation Sauk County ASCS		1979 July		- 1		143	Pt; $NE_{\frac{1}{4}}^{\frac{1}{4}}NW_{\frac{1}{4}}^{\frac{1}{4}}$ Sec. 26, Tl2N, R6E Tn. Baraboo
LINDSAY	Dennis J.	Winnifred M.	Baraboo Federal Savings	433426 Mortgage	1979 Aug.	3	11:40	AM	143	Pt. SWunwu Sec. 1, Tlln, R6E
		WINNIII CA MA			1979				143	Lot 12 & Pt. Lot 11 Blk 8 Orig. Plat Vil. Prairi
EBICA	Jerome J.		William K. Campbell First Federal Savings	433493	1979				144	
CINEWEBER	Edward E. Deloris		and Loan Association of Ma	433608	Aug. '				144	Pt. $NW_{\frac{1}{4}}^{\frac{1}{4}}NW_{\frac{1}{4}}^{\frac{1}{4}}$ Sec. 18, T8N, R4E
EATHERBERRY	David		Phomas L. LaMarche, e tux	W. Deed 433603	Aug. 10	0 2	2:50	PM		Pt. $NE_{\mu}^{1}NW_{\mu}^{1}$ Sec. 26, T12N, R6E Volume 231 on page 58.
EATHERBERRY .	Jesse	Theresa		Affidavit	Aug.	10 2	2:50	PM	181	Pt. $NE_{\overline{u}}^{1}NW_{\overline{u}}^{1}$ Sec. 26, Tl2N, R6E
EATHERBERRY, Etal	Jesse	Theresa	The First National Bank and Trust Company of Barab			10	2:50	Pl	188	Pt. NETNWT Sec. 26, T12N, R6E. Pt. SWTNET Sec. 2, T11N, R6E
INHART	Joyce J.	LaVada H.	Richland Center Federal Savings and Loa n Associati	433631 nn Mortgage		3	8:30	AM	212	Lot 33 Chickadee Add. Lake Redstone Sub.
LITTLE	Hope C.		Robert J. Coomer, etux	433627 W. Deed	1979 Aug.				144 207	Lot 3 Bobwhite Add. Lake Redstone Sub.
				433628	1979				144	Pt. $SW_{4}^{1}SE_{4}^{1}$ Sec. 16, TlON, R5E; $SE_{4}^{1}SW_{4}^{1}$ Sec. 16; $NW_{4}^{1}NW_{4}^{1}$ Sec. 21; Pt. $NE_{4}^{1}NW_{4}^{1}$ Sec. 21-10-5, etc.
ITSCHAUER,	Jack R.		Opal M. Litschauer	Rel.Gift Ta 433663	1979				144	Pt, $S_{\mu}^{1}S_{\mu}^{1}$ , Sec. 16, TlON, R5E; $S_{\mu}^{1}S_{\mu}^{1}$ , Sec. 16
LITSCHAUER	Jack	Annual section of the	Opal M. Litschauer, etvir	0.C.Deed 433721	II 1979 I	- 1	8:30	- 1	l 144	NWANWA, Sec. 21; Pt. NEANWA, Sec. 21-10-5, etc. Lots 3 thru 8 Block 7 C. of Court Vol. 5 p. 24
JE DESMA	Daniel J.	Linda S.	Denise Freeman	Q.C.Deed 433722	Aug. 1979			/	144	Vil. Rock Springs
E DESMA	Daniel J. Howard J. Jr.	Linda S.	Denise Freeman	Q.C.Deed 433806	Aug. 1	5	3:00	PM	376 144	Plat Lot 1 thru 5 Blk 5 Vil. Rock Springs
ENERZ, etal	Howard J.	Larry A.	James W. Crowley, Jr., etu		Aug. 2				499	Lot 7 Water Tower Heights Vill. Sauk City.
LEGLER	Dorothy A. Karl P.		Baraboo Federal Savings and Loan Association	Mortgage	Aug. 3 1979	1	2:40	PM	935	Lot 1 & Lot 2, Block 26, Turner & Grubb's Add., Vil. Sauk City, w/except.
LEITNER		Marjorie G.	Mark M. Schroeder, etux	434133 W. Deed	sep (	4 1	0:00	AM	42	Lot 64 Wren Add. Lake Redstone Sub., etc.
LIEBHABER	Frederick d	J. Linda J.	Richland Center Federal Savings and Loan Associati	434116 on Mortgage	1979 Sep	4	8:30	AM	145 22	Lot 5 Cedar Knoll Sub. Tn. Greenfield
LEITNER ·	Anthony	,	Marjorie G. Leitner	434226 W.Deed	1979 Sep. '	7	1:15	PM	145 187	Lot 64 Wren Add. Lake Redstone Sub. etc.
LENERZ, etal	Howard J. Jr. Howard J.	Larry A.	Susan M. Taggart	434260 W.Deed	1979 Sep. 1		- 1		145	Lot 30 Water Tower Heights Vill. Sauk City.
-			Wis. Dept. of Agriculture,	434368	1979		- 1		145	SELNWL; pt. SELNEL; pt. SWLNEL; pt. NELSWL; Sec.
LE MOINE, etal	Gaylord H.		Trade & Consumer Prot., et General Telephone	434395	1979		- 1		397 145	Tl2N, R5E & $NE_{\mu}^{I}NE_{\mu}^{I}$ , Sec. 29, Tl2N, R5E, etc.
LE BANSKY, etal	Clifford 0.	Marie V.	Company of Wisconsin	Easement 434518	Sep. 11	ı	1		439 145	Pt. $S_2^1SW_4^1$ , Sec. 6, TION, R4E Town Franklin.
JINNIHAN	Beverly L.	Terence M.	Robert Wiederhold, etux	W.Deed434644	Sep. 20	0 10	0:00	AM_	627 145	Pt. Assessor's Lot 21 Vill. Merrimac. Pt. lot 1 Blk. 6 Vill. LaValle Orig. Plat, pt.
LEEDS	Harold F. Jr.		State_Bank_of_Cazenovia	Mortgage 434759	Sep. 2'	7.	8:30	AM	810 146	$NW_{\mu}^{1}NW_{\mu}^{1}$ , Sec. 27-13-3 etc.
INDQUIST	Judith K.	Robert T.	Charles Orrico, etux	W.Deed 434820	0ct. 1979	1	3:15	PM		Pt. NWuNwu, Sec. 36, Tl2N, R6E. Volume 346 of Deeds on page 177.
EVERENZ	Albert		Albert Leverenz, etux	Affidavit	Oct.	3 .	3:50	PM	110	Pt. NW4SW4, Sec. 9, Tl2N, R6E Town Delton.
EVERENZ	Emma Albert		Raleigh G. Ramsey, etux	434821 W.Deed	1979 Oct.	3	3:50	PM.	146 112	Pt. NW4SW4, Sec. 9, Tl2N, R6E Town Delton.
LENERZ, Etal	Howard J., Jr Howard J.	Larry A.	John: A. Marx, etux	435049 W. Deed	1979 Oct. 1	.5	8:30	AM	146 474	Lot 29 Water Tower Heights Vil. Sauk City
LINTL	Ferry		Kenneth H. Hanusa	435077 Q.C.Deed	1979 Oct. 1				146	Pt. $NE_{\underline{u}}^{1}SW_{\underline{u}}^{1}$ Sec.23, TlON, R5E
. Almost and the state of the s	Emma			435306	1979 Oct. 2	5	8.30	AM	146 847	Pt. NWHSWH, Sec. 9, Tl2N, R6E Town Delton.
LEVERENZ	Albert	Linda Marie	Harley E. Leverenz	W.Deed 435322	1979			İ	146 _	An undivided 1/3 int. in:
LINDAHL		Rodney V.	Harold W. Lindahl, etux	Q.C.Deed 435421	0ct. 2 1979			ĺ	874 147	Lot 50 Kingfisher Add. Lake Redstone Sub.
ESSARD	Geraldine M.	Laura Lei	Laura Lei Davidson	Ord.Chg.Nam 435606	e Oct. 3				72 147	Order for Change of Name - See record.
LEONHARDT	Dennis J.	·	Bank of Wisconsin Dells	Assign.L.C 435601		).	1:40	PM		Volume 375 of Deeds on page 325
LIPMAN	ar a see and state that the state of the state of the second	Robert F	Alfred G. Zantow, etal	W.Deed	Nov. 9		11:30	AM	342	Pt. $NE_{\frac{1}{4}}^{1}NE_{\frac{1}{4}}^{1}$ & Pt. $NW_{\frac{1}{4}}^{1}NE_{\frac{1}{4}}^{1}$ Sec. 28, Tlln, R6E
ENTZ		Russell L.	Joseph G. Michels, etux	435671 W. Deed	1979 Nov. 1	3	3:40	PM		Pt. $SW_{\mu}^{1}NW_{\mu}^{1}$ Sec. 18, Tl2N, R6E, Tn. Delton
LITVIAK	Claire J. John E.		William B. Nolan, etux	435680 W. Deed 435878	1979 Nov. 1 1979	L4 E	3:30	MA	147	Lot 39 Plat of Monument Plantation, 1st Add., Tn.
EATHERBERRY	Jesse	Theresa	Jesse Leatherberry, etal	Affidavit	1979 Nov 2		11:15		752	Pt SWINE Sec 2 TIIN R6E Reel 144 Image 188
ENERŽ, Etal	Howard J Jr	Larry A	Albert J Wetzel, etux	435851 W Deed	1979 Nov 21	_	1		147	Lot 1 Water Tower Heights Vil Sauk City
JEN	Alan T	Mary A	Betty Risley	435975 Land Cont	1979	1	4:00		147	Pt Lot 11 & 10 Blk 2 Hubbard's Add Vil. Prair
		1		436230	1979				148	Pt NE'SE' Sec 16 T13N R6E
ITTLE	Brian James		Richard C Novak, etal	W_Deed 436272	1979	- 1	11:30	- I	148	
IND		Minnie	Harold J Machtan, etal	Land Cont	Dec 1979	±3	1:30	PM	459 148	Lot 1 Blk 1 Mrs Wheeler Add City Baraboo  Volume 275 on page 487; Volume 363 on page 53;  Vol 366 on page 732 Pt SE L Sec 33-12-5, etc.
EARMAN	Ione		Charles W Faber etux	Affidavit		21	12:0	5 0		Vol. 366 on page 732 Pt SE-W- Sec 22 10 5 -+-



GENERAL

30-N

DESCRIPTION SECTION.

TLESS RECORD INDEX

FAULTLESS RECORD INDEX	DANTOR						\		11	
SURNAME	GIVEN NAMES A TO K	GIVEN NAMES L TO Z	GRANTEE	1. NO. OF INSTRUMENT 2. KIND OF INSTRUMENT	MONTH	DAY	HOUR	PART OF DAY	1. BOOK 2. PAGE	DESCRIPTION OF LANDS
LEIGH, Etal	Jean S	Wilford H .	Bank of Spring Green	436490 W Deed		31	8:30	AM	148 763 148	E1 Lots 7,8, 9 Blk 9 Vil Spring Green
LESTIKOW		Linda S Ronald L	Baraboo National Bank	436543 Assign LC	1980 Jan	2	8:30	AM	847	Reel 109 Image 497
LIPKA		Roberta C. Ronald E.	James A. Breunig	436609 Land Cont.	1980 Jan.	7	8:30	AM		Lot 2 Cert. Survey No. 1011 rec. Vol. 4, page 1011 pt. SEUSEU, Sec. 18-10-6 & NEUNWU & NEUE, Sec. 19-10-6 etc
LEAVITT	Barbara E	•	David E Nelson	436682 Option	1980 Jan		8:30	AM		Land in Sec 26 TllN R3E
LEBICA, Etal	Jerome J.		William K. Campbell & Associates, etal	436803 W.Deed	1980 Jan.		8:50	АМ	149 266	Lot 12 & pt. Lot 11, Block 8, Orig. Plat, Vil. Prairie du Sac, Reel 143, Image 939.
LEAKEY	,	Lila E	Thomas D Steinhorst, etux	436864 W Deed .	19		11:00		149	W½ Lot 5 Blk 17 Orig Plat Vil now City Reedsburg
LEATHERBERRY	David	The second secon	Adams Marquette Electric Cooperative	437011 Esmt	1980 Jan		1:00	PM	149 680	$SW_{\overline{4}}^{1}SE_{\overline{4}}^{1}$ Sec 23 & $NE_{\overline{4}}^{1}NW_{\overline{4}}^{1}$ Sec 26 Tl2N R6E w/except
LINDLOFF, Etal	Elmer G		Gerber Products Company	437120 W Deed	1980 Feb		11:1		149	Lot 1 Cert Surv 1031 Vol 4 Page 1031 in SE <sup>1</sup> / <sub>4</sub> NW <sup>1</sup> / <sub>4</sub> Sec 10 T12N R4E & Blk 14 Orig Plat City Reedsburg
LEACH	Dana J	Thomas E	State of Wisconsin Depart- ment of Veterans Affairs	437117 Mortgage	1980 Feb		10:00	AM	149 853	Lot 20 Blk 3 Stanley's Sub City Baraboo etc.
LEHNHERR	Hazel L	to the test mode estates ever to	Steve Seipp	437218 W Deed	198 Feb		3:40	PM	150 61	Pt Lot 4 Blk 5 Baraboo, Orig Plat.
LEHNHERR, Etal	Donald E	,	High Ridge Inc	437370 Assign Lc	1980 Feb	21	8:30		150 326	Assign Reel 145 Image 892
LIBERIO	Donna	Leo	Gerald L Cherwin	437542 W Deed	1980 Mar		10:00		150 575	Lot 2 Plat of Country Est Vil. Lake Delton
LINDEMANN	Jane C	Peter 0	Farmers & Citizens Bank	437656 C R E S Agt	1980		8:30		150	Lot 18 Lubec Meadows Vil Prairie du Sac
/ ox all olders demonstrate considerate in the control of the cont	Jane C	A W AMPRIANCE OF ECONOMY AND INCOMPANIANCE OF CONTRACTOR O		437806	1980			,	150	
LINDGREN	5	Martha E	Arnold S Peterson, etux	Satn437807	Mar 1980				941 150 942	Volume 219 of Mortgages on page 562
LINDGREN		Martha E	Arnold S Peterson, e tux	Satn 437833	1980	***************************************	8:15		151	Volume 209 of Mortages on page 135
LIEN	Alan T	Mary A	Gary J Jensen	W Deed. 437850	1980		8:50		38 151	Lot 4 & Pt Lot 5 Simon's Add Vil Prairie du Sac
	Joseph Debora S	er or or or	John_H_Simon,_etux	L Contr 437896	1980	l . I	8:30		151	Pt NW <sup>1</sup> <sub>4</sub> SW <sup>1</sup> <sub>4</sub> Sec 1,T13N,R5E, Tn of Dellona
LIESENFELD	Bill J		IDL Mortgage Corporation	Mortgage 437959	Mar 1980		9:00		151	Pt SWLSEL Sec 34 Tl2N R6E
LINDLOFF, Etal	· - THE PROPERTY AND ADDRESS OF THE PROPERTY O	Roger W	Hatz_Farms, Inc	Assgn L C 437960	Mar 1980	26	8:30	AM	230 151	Volume 367 page 417
LINDLOFF, Etal	Dehore S	Roger	Hatz Farms, Inc	Assgn L C 438010	Mar 1980	26	8:30	AM	231 151	Volume 389 page 116
LIESENFELD	Debora S Bill J	· · · · · · · · · · · · · · · · · · ·	IDL Mortgages Corporation State of Wisconsin Depart-	Mortgage		28	11:10	AM	299 151	Pt SW\(\frac{1}{4}\)SE\(\frac{1}{4}\) Sec 34, Tl2N R6E, etc SW\(\frac{1}{4}\)SE\(\frac{1}{4}\) Sec 23 & NE\(\frac{1}{4}\)NW\(\frac{1}{4}\) Sec 26 Tl2N R6E w/except.
LEATHERBERRY	Deloris David, Jess	Theresa	ment of Agri Trade, etc, eta	l Farm Pres. 438165	Mar 1980	31	8:30	AM	151 328 151	$SW_{\frac{1}{4}}SE_{\frac{1}{4}}^{\frac{1}{2}}$ Sec 23 & $NE_{\frac{1}{4}}^{\frac{1}{2}}NW_{\frac{1}{4}}^{\frac{1}{4}}$ Sec 26 Tl2N R6E w/except. Pt. $NW_{\frac{1}{4}}^{\frac{1}{4}}NE_{\frac{1}{4}}^{\frac{1}{4}}$ Sec 26, Tl2N, R6E
JIEBMAN, Etal	**************************************	Martin	Green Spring Farms, Etal	Land Contr. 438320	Apr 1980	7	8:30	AM	551 151	$W_{2}^{\frac{1}{2}}SW_{4}^{\frac{1}{4}}$ & $SE_{4}^{\frac{1}{4}}SW_{4}^{\frac{1}{4}}$ Sec 33, T9N, R3E
LEYKAUF, Est. by Per	.Rep. Edna	A MATTHE OF THE CONTRACT AND A STATE OF THE CONTRACT AND A	Thomas L. Kaufman The First National Bank &	Per.Rep.Dee			3:00	PM	825 151	Pt. $SW_{4}^{1}SW_{4}^{1}$ Sec 35, T9N, R5E, Tn. Troy
EPLEY .	Jeffrey P.			Mortgage	Apr.	17	2:20	PM	. 863	Pt. Lots 5,6, Blk 2 Peck's Add City Baraboo form Adams
EIDIG	Johanna		John A. Leidig, etal	438381 Q.C.Deed			8:30	AM	1	
EIDIG	John A.	**************************************	John A. Leidig, etal	438382 Q.C.Deed		21	8:30	AM	151 910	WZEZNWL & WZNWL Sec 7, TION, R6E  EZSWLNEL Sec 31, TION, R6E  Release of Gift Tx In-Zint.WZEZNW, WZNWL Sec 7,
LEDIG	John A	a compare for the same of the	Ethel M Leidig	438521 Rel Tx Ln	1980 Apr	29	8:30	MA	152 179	Release of Gift Tx In-zint.WzEzNW;, WzNW; Sec 7, TION, R6E, EzSW; Sec 31, TION, R6E, Tn Sumpter
EYKAUF, Est. by Per.	Rep. Edna	,	Daniel L. Woll, etux	438958 Per.Rep.De	1980 d May	27	2:00	PM	152 882	TlON, R6E, E2SW1NE1 Sec 31, TlON, R6E, The Sumpter S1 Lot 21 all Lot 20 N2 Lot 19 Rlk 1 J.M. Clifford's Sub. Vil. Prairie du Sac in NE1SE1 Sec 1-9-6
LEACH	Frank D.		Bank of Spring Green	438963 Mortgage	1980 May	28	8:30	AM	152	Lot 1 Cert. Surv. 727 Vol. 3 Page 727 in NE NE Sec. 18-8-4 & Lot 3 Cert. Surv. 1053 Vol. 4 Page 1053, etc.
LEINEWEBER	Edward E.		Thorp Finance Corporation	439168 Mortgage	1980 June		8:30		153 258	Pt. NWHNWH, Sec. 18, T8N, R4E.
LEINEWEBER	Edward E.		Thorp Finance Corp.	439304 Mortgage	1980 June		8:30		153 428	Pt. $NW_{\mu}^{1}NW_{\mu}^{1}$ Sec 18, T8N, R4E
LENERZ	Howard J., Jr		Mark J. Ganser, etux	439385 W. Deed	1980		8:30		153	Lot 4 Water Tower Heights Vil. Sauk City
LENERZ	Howard J., Jr Howard J.		Albert J. Wetzel, etux	439386 W. Deed	1980		8:30		153	Lot 1 Water Tower Heights Vil. Sauk City
LEATHERBERRY	Deloris David	= ~ J E, •	Du Don Construction Compa	439436	1980				153	pt. SelNW Sec 26, Tl2N, R6E, Tn. Baraboo
LENERZ, etal	Howard Jr. Howard	Larry	Martha A. Fenske	439410 W. Deed	1980 June		8:30			Lot 11 & Pt. 12 Clemen's Sub. Vil. Pr. du Sac
LEPLEY	Jeffrey P.		Western Federal Savings and Loan Association	439532 Mtg.& Assign			11:0		11 123	Pt. Lots 5 & 6 Blk 2 Pecks Add. City Baraboo
LITTLE	Eleanore C.		Allen R. Baade	439524 W. Deed	198	<b>b</b> 1	8:30	· N 2844 / 644	153	The state of the s
LESTIKOW	Prediote C	Ronald L.	Mary Jo Powers	439604 Affidavit	1980 July	1 1	11:30		153	Pt. NE <sup>1</sup> <sub>4</sub> SE <sup>1</sup> <sub>4</sub> Sec. 16, Tl3N, R6E Offer and refusal to purchase Unit 2 Madison Street Condominium, Baraboo
LEISTER	Jerry	LORENTA DO	Commodity Credit Corp.	108669	1980				המדד הח	Grain Bin, etc. S2SW2NE2 Sec 26, TlON, R5E, Tn. Honey Cre
			Sauk County ASCS	Fin. St. 439687	Jul 1980		10:00		154	
LINDNER	Gregory L. Clydee	Penny L.	The Baraboo National Bank Frederick W. Link, etal	439690	July 1980		3:30		72 154 77	Lot 4 Carriage Hills Est. Sub. City Baraboo
LINK	Fred P.	Mabel	<u></u>	W. Deed 439718	July 1980	-	8:45		154	Pt. NELSEL Sec 34, Tl2N, R6E  Pt. Lot 8 Blk 2 Apker's Add. Vil. LaValle
LEIGH	Due de la la	Leslie	Advent Christian Church, Lat	439902	1980		1:20	****	154	
LESCHER	Bradford F.	AND AND A A MAN OF COMMISSION PROPERTY OF STREET AND AND AND AND AND AND AND AND AND AND	Harlen C. Olson, etux	W. Deed 440088	July 1980		8:30	' '	154	Lot 16 Chickadee Add. Lake Redstone Sub., etc.  Reedsburg
LeMOINE, Etal		Virgil C.	City of Reedsburg	_440343	July 198	þ	8:30 3:45			Lot 6 & Pt. Lot 7 Blk 1 Mackey's Fourth Add, City
LEWISON	Dianne M.	Rickie L.	The Baraboo National Bank		Aug. 1980 Aug.	<b>1</b> 3	3:45	PM	75 155 M 58	Lot 15 Walnut Hill Sub. City Baraboo
JE BANSKY, Etal	Clifford O.	Marie V.	General Telephone Company	Esmt.	Aug.	13	11:4	+フ A	M 70	Pt. SlSW1 Sec 5 TLON, R4E, Tn Franklin

	RANTOR			1. NO. OF INSTRUMENT	DATE C	F REC	CEPTION	1. BOO	אר	
SURNAME	GIVEN NAMES A TO K	GIVEN NAMES L TO Z	GRANTEE	1. NO. OF INSTRUMENT 2. KIND OF INSTRUMENT	MONTH	PAY	HOUR PAI		DESCRIPTION OF LANDS	
WITCON .	Diama W	Dieleie T	Tolon D. Toulos advers	740454	1980	18 1	1:45 A	15 M 20	Outlots B & C Rolling Meadows Sub. City I	
EWISON	Dianne M Deloris	Rickie_L	John D. Jenks, etux	W.Deed 440443	1980			15	55	•
EATHERBERRY	_ David		The Baraboo National Bank	440464	1980		3:20 P	159	5	000,
EISER	Hazel Karen A.	Ronald	David Westerman, Jr., etu	440487	1980		1:35 A	]	155	and of not additionable a partner of
ITTLE	Karen A. A. Jeffrey	,	Eleanore C.Little	W. Deed 440718	Aúg. 1980	20	10:00		5	
ETSER		Ronald	Wayne L. Wright, etux	Land Cont.	Aug. 2	9_1	4:00 PM			ty Bar
IND		Minnie	Harold J. Machtan, etal	W. Deed	Sep 1980	4 3	12:55 E			Barabo
ENERZ	John E.	Mary K	Charles Orrico, etux	440918 W.Deed	Sep.	10,	4:05 P	15 M 12	O Lot 10 Blk. 29 City Baraboo form. Adams.	F
NDLOFF, By Atty i	n Fact	Walter	Donald_Giebel,_etal	441230 Setn.	1980 Sep 2	99	9:45 AM	156 577	7    Volume_201 of Mortgages on_page_554	
ONS		Lois M. Lilbern L.	Baraboo Federal Savings and Loan Association	441265 Mortgage		0 ]	11:3¢ A	м 63	56   39   Lot 12 & Pt. Lot 11 Blk 3 Baraboo form.	Adams
NDLOFF		Richard W.	Louis M. Raupp, etux	441548 W.Deed	1980 Oct. 1	4 11	1:15 AM	157 112   1		tyRe
Wis	Greta R.	Lauren L.	Ray Zobel & Sons, Inc.	441670 Land Cont.	198d	- 1	8:30 A	15		
	Joan E.	Transen II.		441772	1980			157	7	
WIS	Dean R.	Antiversitation to restaure response manners a communication and description is	The Reedsburg Bank	Mortgage 441809 Abr. Ord. Sum.Set.	1980	3_  3	3:40 PM	1 513 157	Lot 6 and Pt. Lot 5; Lot 7 and Pt. Lot 8	Blk
MKE, Est.	Ferdinand E		Blythe M. Lemke Baraboo Community Develop	Sum.Set.	0ct. 2 1980	7 8	8:30 AM	1 56 15	61 Cummings Add. Vil. Prairie du Sac	latifiers which desirands and amount
DDICOAT		Marieta	Auth. of City Baraboo	Mortgage	Oct. 2	9	3:00 F	и 65	Lot 7 & Pt. Lot 8 Blk 18 Peck's Add City	Barab
MOINE, Etal		Virgil C.	Hamld Frank, etux	441914 W.Deed	1980 Oct. 3	1	3:50 F		99 Lot 4 Blk 5 Clark's Add. City Reedsburg	
NERZ	Howard J.,	Jr. Larry A.	Ivan P. Hanson, etal	441947 W. Deed	1980 Nov. 3	2:	:15 F	157 M 745	Lot 3 Water Tower Heights Vil. Sauk City	
NERZ	John E.	Mary K.	Baraboo Federal Savings and Loan Association	442043 Mortgage	1980		3:05 PM	157	7 Lot 8, Tara Heights Sub. City Baraboo in	
HR	Dorothy M.	J		442096 Land Cont	1980			158	3	+on
to controverselectualistic controllectualistic data i mare i me no i me no i me no in i no no in i no none controllectualistic		MARIA C 80 CM CCC	Michael Ladisa, etux	442123	1980		/	158	$S = \frac{1}{4}NE_{\frac{1}{4}}^{\frac{1}{4}} & \frac{N^{\frac{1}{2}}NE_{\frac{1}{4}}^{\frac{1}{4}}}{N^{\frac{1}{2}}NE_{\frac{1}{4}}^{\frac{1}{4}}}$ Sec 4, T9N, R6E; $\frac{N^{\frac{1}{2}}NW_{\frac{1}{4}}^{\frac{1}{4}}}{N^{\frac{1}{2}}NE_{\frac{1}{4}}^{\frac{1}{4}}}$	
EIDIG	Karen	Robert	Farmers & Citizens Bank	CRES Agt 442315	1980		8:30 AM	15	8	· · · · · · · · · · · · · · · · · · ·
WISON	Dianne M. Howard J. Jr	Rickie L.	The Reedsburg Bank	Mortgage 442399	Nov. 1980	19 1	O:40 A	M _ 56	4 Lot 70 Plat Buckhorn Properties.	
NERZ, etal	Howard J.	Larry A.	Vernon A. Breunig, etux	Q.C.Deed 442399	Nov. 1	25	8:30 A	м . 67° 158	7 Land in Sec. 12, T9N, R6E - See Record.	NT.71 N
TZ, Minors, by Gdr	Carla R., Chan, Jeremy R.	rles L. Lonni Michael A.	e S. Phillip E. Craker, , et	al Pet.Conf.	Dec.	1   3	3:20 PM	ı 📗 812	2   Sec. 14, T13N, R4E, etc.	
TZ, Etal	Billie O.	Raymond A.	Phillip E. Craker, etux	442494 W. Deed	1980 Dec.	1 3	3:20 F		21   w/except. Tl3N, R4E, etc.	
TZ, By Gdn.Etal	Jeremy R., Cha Carla R.	rles L.Michae Lonnie S.	A. Phillip E. Craker, etux	442494 W. Deed	1980 Dec.	1 3	3:20 F	м 15 м 82	Pt. $SW_{\overline{+}}^{1}SW_{\overline{+}}^{1}$ ; $SE_{\overline{+}}^{1}SW_{\overline{+}}^{1}$ Sec 11; $NE_{\overline{+}}^{1}NW_{\overline{+}}^{1}$ ; PtNW $_{\overline{+}}^{1}N$ PtNW $_{\overline{+}}^{1}N$	W <u>‡</u> _Se
AKE		Shirley	Thorp Finance Corporation	442570 Mortgage	1980 Dec.	5	8:30 AI	159 M		See See
EBE	Beverly N.			442711	1980		3:30 A	15	59	ecus.
W J 1 P No. New 25 Mil Methodological Materials & Materials I No. 10 P F S Tribbon	Deloris	a and made being the side page. Design is a second of the sec. In the	Detlef A.F. Liebe, etux	Assign.L.C.	1980			File	Harvestore structure w/sweep auger, etc.	loc.
ATHERBERRY	David Deloris	e homosowa one one on man married suppose to or e homosom and	Agristor Leasing	Fin.St. 110185	Dec. 2	2 9 8	8:30 AM	I File	Sec. 26-12-6 Baraboo Township.	loc.
ATHERBERRY	David		Agristor Leasing	Fin.St. 442841	Dec. 2	2   8	8:30 AM	1 19	Sec. 26-12-6 Baraboo Township.	**
EBERMAN, Etal	T P MR A MAN PROMOBERATION SINCE THE THE THE MAN WHITE THE THE MAN WE WINDOW	Dr. Morris E	BMKM Properties	Amend.Agt. 442841		2   1	LO:15 A	M 45		
eberman, Rev. Trus	by Tr.	Morris E.	BMKM Properties	Amend.Agt.	Dec.	22 1	LO:15 A	M 45	22 2nd Amend. Limited Partnership Agt.	
EBERMAN, Tr.	M. Um to the Management collection that the United States in the Section 2.	Dr. Morris E.	_BMKM_Properties	Amend.Agt.	Dec	22 1	LO:15 A	11	**************************************	gt.
/ITT, Etal	Jack	Sandra	BMKM Properties	442841 Amend.Agt.	1980 Dec.	22 1	LO:15 A	∥19 M∥452	2 2nd Amend. Limited Partnership Agt.	
/ITT, Etal	Jack	Sandra	BMKM Properties	442842 Amend. Agt.	1980		LO:15 A	19	3rd Amend. Cert. Limited Partnership Agt.	
rrr, modr.		, Dunus u		лшени. про-		_   _	1	m +7		
	, and second and assist assistance a like the dispect of a 2 to 19	THE BOY FIRST SAME NAME OF				.   -		***		~ · · · · · · · · · · · · · · · · · · ·
	i	ł			l I	- 1			li .	
			- · • · · · · · · · · · · · · · · · · ·							* P P P P P P P P P P P P P P P P P P P
								-		to a shorter to a success
										to a shorter to a success
			- · · · · · · · · · · · · · · · · · · ·				-			NO 6 AAA-FAAM NA P SUAANAMA
							-			to a shorter to a success
							-			to a shorter to a success
							-			Me i Adrian de y social
										No 6 DATES NO 9 STANSON
										No 6 DATES NO 9 STANSON
										to a shorter to a success



H, C. MILLER CO., MILWAUKEE Y-88384

# GENERAL INDEX-GRANTOR

	FAULTLESS RECORD INDEX				.1				1		H, C, MILLER CO., MILWAUKEE Y-88384
	SURNAME	GRANTOR  GIVEN NAMES A TO K	GIVEN NAMES L TO Z	GRANTEE	1. NO. OF INSTRUMENT 2. KIND OF INSTRUMENT	MONTH	DAY	HOUR C	PART F DAY	1. BOOK 2. PAGE	DESCRIPTION OF LANDS
	LOHR		Lois Walter J.	John M. Lohr, etux		1966 Jan.	12	8:30	AM	327 347	$W_{\frac{1}{2}}$ SW $_{\frac{1}{4}}$ NE $_{\frac{1}{4}}$ NE $_{\frac{1}{4}}$ NE $_{\frac{1}{4}}$ NE $_{\frac{1}{4}}$ NW $_{\frac{1}{4}}$ , SE $_{\frac{1}{4}}$ NW $_{\frac{1}{4}}$ , NE $_{\frac{1}{4}}$ SW $_{\frac{1}{4}}$ , Sec. 4, T9N, R5E. ETC.
	n-n	Herbert M.	May V.	Philip E. Reikow, etux	348484 W.Deed 348856	1966 Jan. 1966	27	3:20	PM	327 576 328	Pt SE $\frac{1}{4}$ NE $\frac{1}{4}$ Sec. 5, TlON, R7E, Town of Merrimac. S $\frac{1}{2}$ of SE $\frac{1}{4}$ of Sec. 23 & the NW $\frac{1}{4}$ NE $\frac{1}{4}$ of Sec. 26,
	LOUGHNEY	Frank P. Eugenia P.	•	Wilbert G. Roecker, etux Green	L.Cont 349251	Mar. 1966		.8:30		254 234	All Tl2N, R3E.  Part: N N N SE ; Pt: NE all in Sec. 4 T8N R3E
	LOYSTER	Earl L.	· •	Farmers State Bank Spring Farmers & Citizens Bank	349339	Mar. 1966	31	4:00		287 234	Lot 9 & N 19 feet of Lot 10 Block 6, Turner &
	LOY	Duane J.	Neah J. Robert Alferd	Sauk City, Wis. Farmers & Merchants Bank	Mortgage 349768	Apr. 1966 May		8:45 8:30		362 <b>23</b> 4 7 <b>17</b>	Grubb's Addition, Village of Sauk City.  SE\(\frac{1}{4}\)SE\(\frac{1}\)SE\(\frac{1}{4}\)SE\(\frac{1}{4}\)SE\(\frac{1}{4}\)SE
	LOCHNER	2	Victor N.	Richard W. Yanke, etux	Mortgage 349831 W.Deed	1966		2:15		329	NW NE All in Sec. 6, Tl2N, R6E; SW SE 31-13-6.  Lot 11, Block 3, Original Plat, Vil. Sauk City.
	LOESER	Johanna K.		LaVerne Luck, etal	349970 W.Deed	1966		2:30		329	Part Lot 2, Block 5, Plat of Dells Manor, Unit No. 4. Also Part Lot 2, Block 5 Dells Manor.
	LOYSTER	Eugenia P. Earl L.		John C. McKenna Jr.	350239 W.Deed	1966 June	9	8:40		330 160	S½ SW¼, Sec.8, T8N R3E.
	LOYSTER, Etal	Eugenia P. Earl L.		Town of Spring Green	350765 W.Deed	<del></del>		8:30	AM	330 67B	Part NW <sup>1</sup> / <sub>4</sub> NW <sup>1</sup> / <sub>4</sub> Sec. 17, T8N, R3E.
	LONG, Etal	Bonnie L.	Mary Jane	James Kast, etux	350893 W.Deed	1966 July 1966	23	8:30	AM	331 57 331	$W_{\frac{1}{2}}^{\frac{1}{2}}$ SE $\frac{1}{4}$ ; Part E $\frac{1}{2}$ SW $\frac{1}{4}$ ; All in Section 31, TllN, of R3E. Pt. SW $\frac{1}{4}$ SE $\frac{1}{4}$ SE $\frac{1}{4}$ Sec. 1, T9N, R6E; Lots 12, 13, 14,
	LOCHNER, Etal	·	Rauls	Catherine Rauls Pings	350957 W.Deed.	11	27_	1:00	PM	109 331	15 & 16 Block 2, Junge's Rodneydale SubVil.SaukCit Lots 12,13,14,15,& 16, Blk. 2 Junge's Rodneydale
	LOCHNER, etal	Mary Jane Rat		Catherine Rauls Fings Wisconsin Power and Light	_W.Deed	Aug	1	8:30		643	Sub. Village of Sauk City. (Pt: SE SE SW SW SE 1-9-6
	LOFT		Marilyn Rita S.	Company  Riverview Boat Line	Easement	Aug.		8:30		332	Part NE 1/4 NE 1/4 Sec. 18; T8N, R3E.
·	LOOFBORO, Etal Poz	Hazel M.	- DE DUTT	Theodore C. Baum, etux	351813	Sept. 1966 Sept.				230 237 · 67	See Volume 273 of Deeds Page 303.
		Eugenia P. Earl L.		John C. McKenna Jr.		1966 Sept.					Volume 214 of Mortgages on Page 247.  1/2 Int: Lots 11 and 16, Plat of Pineland, Lake Addition, Town of Spring Green.
·	LOUGHNEY, Etal	Jane		Wis. Power & Light Co.	352015 Easement						Part NE4NW4 Sec. 26, T12N, R3E; Part SE4 NW4 Sec. 26, T12N, R3E.
	LOHR, Estate		Pauline	Edward Lohr	352268 F. Jdt.	1966 Oct.				333 119	Parcel of land in Sec. 1, T9N, R6E; all in the Village of Prairie du Sac.
	LOCHNER	Kenneth N.	Mary J.	Farmers & Citizens Bank	352669 Mortgage			10:10	AM	i	Village of Sauk City.  Lot 11 S <sup>1</sup> / <sub>2</sub> Lot 10 Block 5 Turner & Grubb's Add.
•	LODDE .	Hazel M.		Elvin L. Carlow, etux	352701 W. Deed 352796	1966 Nov. 1966		8:30	AM	.333 .590 333	Siz, Lot 10; also part Lot 9, Block 7 Orig. Plat, Village of Sauk City.
	LORENZEN, Est.	Bernice M. Katherine N.		H oward L. Lorenzen	F.Jdt			8:30_		: 668 334	Part_NE <sup>1</sup> / <sub>4</sub> SW <sup>1</sup> / <sub>4</sub> Sec. 15, T13N, R6E;
	LOYSTER .	John M. Eugenia P. Earl L.		Sauk County John C. McKenna, Jr.	Hwy. Conv. 353623			10:00 8:30	AM-	511	Pt: NV4 SE4 Sec. 5 T9N R5E Undivided 1/2 Int: Lot 21, Plat of Pineland,
		Eugenia P.			W.Deed	1967		8:30 8:30		.113 335 116	Lake Addition, Town of Spring Green. / an undivided 's interest in Lot 1, Plat of Pineland
	LOYSTER : LOCHNER	Earl L. Kenneth	Mary Jane	John C. McKenna, Jr.  James Rauls	W.Deed 354248 Mortgage	Mar. 1967 April	7	1:55		239	Lake Add, Town of Spring Green.  Part Lot 3 & Lot 4 and Lot 5; Block 25, Sauk City.
	LOCHNER	Elaine E. Jerome V.		Henry Duane Kundert etux	354253 W.Deed	1967 April		3:50		336 81	Part Lot 2 Block 24, Original Plat, Sauk City;
	LOYSTER	Eugenia P. Earl L.		John C. McKenna, Jr.	354359 , W.Deed		13	8:30	AM	336 189	unidvided 1/2 Int: Lot 18, Plat of Pineland, Lake Addition, Town of Spring Green.
	LOCHNER	Elaine E. Jerome V. Elaine E.		Robert F. Straub	354437 W.Deed 354524	1967 April 1967		2:05	PM	336 274 240	Part Lot 2 Block 24, Original Plat, Sauk City.
	LOCHNER	Jerome V.  Eugenia P.	-	Farmers & Citizens Bank,	Mortgage 354558			11:40	AM		Ints 4, 5 & 6, Except S 5 ft. of Lot 4, Block 42, Original Plat of Sauk City. Undivided int in Lot 15, Plat of Pineland, Lake
-	LOYSTER	Earl L.		John C. McKenna, Jr.	W.Deed	Apr. 1967	1	.8:30-		<u>l</u> 111 _ 337	Add. Town of Spring-Green.
_	LOYSTER	Eugenia P. Eugenia P.		Earl L. Loyster	W. Deed	11967	1	9:30	1	337 279	Part St Sw Sec. 8, T8N, R3E; undivided 1/2 int: Lot 7, Plat of Pineland, Lake
	LOYSTER LOYSTER	Earl L. Eugenia P. Earl L.		John C. McKenna, Jr. John C. McKenna, Jr.	355203	1967	'	8:30		337 333	Addition, Town of Spring Green. Undivided 1/2 interest: Lot 17, Plat of Pineland, Lake Addition, Town of Spring Green.
	LÓOMIS	Effie	Ren D.	Dennis Lange, etux	W.Deed 355373 W.Deed	1)	r	8:30 1 2:30	1 1		Lot 3, Block 10, Village of Lyons, in Township of Baraboo, now being the Vil. of West Baraboo.
	LO PORTO		Rose	William Roberts Amey	355593 W.Deed	1967	7	11:35		337	Pt: SE'4 NW'4 NE'5 Sec. 11 Tiln R6E, etc.
		Eugenia P. Earl L.		John C. McKenna, Jr.	355626	1967 July	12	8;30		338	Undivided interest in Lot 26, Plat of Pineland North Lake Add, Town of Spring Green.
are an amount and a second and a second and a second and a second and a second and a second and a second and a	LOUGHNEY		Thomas Paul	Jane Lough ney	356395 W.Deed	1967 Sept	11	. 8:30.	M		Pt: Lot 1 Blk 1, City of Reedsburg.
		Jane Eugenia P.		Thomas Paul Loughney	356396 rortgage 356399	1967 Sept 1967	11	8:30	AM	146 242	Pt: Lot 1 Blk 1, Vity of feedsburg.  Green.
		Earl L.	Lois	Donald A. Chartier, etux	W. Deed 356523		11	8:30	AM	51 339	Lot 60 Plat of Pineland North Lake -dd, Tn Spring/
	·LOHR		Walter	Rodney L. Premo, etux	Q.C.Deed 356570	Sept 1967	11 -	4:00 -		160 339	W <sub>2</sub> W <sub>2</sub> NE¼ Sec. 16, TION R6E.
	LOHR,	07:n+on	Lois Walter J.	John M. Lohr, etux  Rock Springs	Q.C.Deed 356695	1967		B 87 1		242	Part EW4 Fractional NE4 Sec. 5, T9N, R5E;
5	LOGELIN	Clinton  Donald X	Lois M.	Farmers State Bank Judy A. Rabuck	Mortgage 357352 W.Deed	1967		8:30		340	Lot 2, Block 2, Vil. North Freedom, etc  Part Assessor's Lot 283, City Reedsburg.
		Eugenia Earl L.	- '\	Farmers StateBank of Spring Green.	357569 Mortgage	1967				243 385	Part: Assessor's Lot 203, City Reedsburg.  Part: .Start Sec. 10-8-3; SENE 8-8-3;  Part: Swa Sec. 5, T8N, R3E;
	LOHR, Estate	Harvey N.		Caroline D. Lohr	357669 JdtSum.Set	1967 Nov.	7 28			340 611	City of Baraboo Lot 17, Part Lot 1, Block 4 Victory Heights ETC.
	LOHR	Caroline .		Sylvester Breunig, etux	357670 W.Deed	1967 Nov.	28	1:45	PM	614 614	Part NE. Cor. NW NE Sec. 2, T9N, R5E; etc
	LUNA	Carorrie .		Sylvester Breunig, etux	II III	1107	120	1 - 42	1 1 1	014	rart No. Cor. NWanda Sec. 2, Tyn, Rys; etc.

				GENERAL	INDEX-	-GR	AN	110	K		
	( <u> </u>	LOCATE NAME BY R	EFERENCE TO KEYTAE	BLE IN FRONT OF THIS SECTION.							
	FAULTLESS RECORD INDEX				, , , , , , , , , , , , , , , , , , ,	<del></del>					H. C. MILLER CO., MILWAUKEE Y-86384
		GRANTOR	. COVEN NAMES	GRANTEE	1. NO. OF INSTRUMENT	DATE	OF R	ECEPTIO	N	1. BOOK	DESCRIPTION OF LANDS
l	SURNAME	GIVEN NAMES A TO K	GIVEN NAMES L TO Z	GNANTEL	2. KIND OF INSTRUMENT	MONTH	DAY	HOUR	PART OF DA	2. PAGE	
) <del>-  </del>					357705	1967				340	
	LOOFBORO,,		Rita_Stanton_	Riverview Boat Line .	W.Deed	Nov.	1 1	8:30	AM_	646	Part Fraction 2 Sec. 9, Tl3N R6E, Etc.
İ	LOOMEG		Margaret	N	357785	1967		0.20		243	
	LOOMIS		Roy L.	Nationwide Development Cor	358078	_Dec.		8:30	AM_	lt -	Lot 8 Blk 2 Post & Hoxie's Add Village of Spring Green Lot 17 & S 10 ft. Lot 1, all Blk 4, Victory Heights
	LOHR	Caroline_D	a de la company company de la	Delbert M. Larson, etux		Jan. 1968		10:50	A'M	312	City of Baraboo City and Dik 4, Victory neights
	LOETHER		Marie A. Ronald W.	Farmers & Citizens Bank	358808 Mortgage	1968	1 1	11:50	1 1	2/1/1	City of Baraboo Lot 7, South 39 feet of Lot 8, Block 47, Original
	BOBILLE	Eugenia	Ttorial a vi		358864	1968		TT:00	PITI	2111	Plat, Village of Sauk City.
İ	LOYSTER	Earl L.		Farmers & Citizens Bank	Mortgage	Mar.	11	10:3	AM	596	Sec. 6, T9N, R6E; SElaSela Swasela Part Nelaswa; Except S 10 Acres NESW
	LOYSTER	Eugenia Earl L.	•	Wismar Forest	358866	1968	77	30.2		2111 598	SEISE4, SWISE4, Pt NEISWIA, Except S 10 acres of
├ <i>─</i> -	TOTOTOR	Eugenia P.		Plantations, Inc.	Mortgage 359245	Mar. 1968		10:3	U AI	342	NESW; All_Sec6, T9N, R6E; Town of Spring Green.
	LOYSTER	Earl L.		Eugene F. Wilson, etux	W.Deed .	Apr.	9	8:30	MA	671	Lot 13, Plat of Pineland, Lake Addition,
					359615	1968 May		30 Z0		245	Na Lot 2 Blk 2 Rem. Jacobs-Thomas & Prentice Re-Sub.
	LOWNIK, Etal		Leo	Baraboo National Bank	Mortgage.		6	10:50	AM		of Rem. Add. City Baraboo; Pt SWSE 36-12-6;
	LOUGHNEY	Jane		Robert Speich, etux		1968 May	176	9:00	ΔМ	343 465	NA Sec. 26, Tl2N R3E.
i ii	a seminate of the management with the most entered that the	Eugenia P.	THE PERSON NAMED OF COLUMN TWO PROPERTY.		359865	1968			1 1	343	
	LOYSTER, Etal .	Earl L.		Roger M. Brenz, etux	W.Deed	May 1968	23	8:30	AM		Lot 28, Plat of Pineland, North Lake Add. Tn Spring Green.
	LOWNIK, Etal		Leo .	Jerrold E. Lamb, etux	359883 W.Deed .	Mav	23	2:00	PM	343 _564	Part NE Sec. 35, Tl2N, R6E, City of Baraboo.
.		Eugenia P.	· .		W.Deed . 359896	May 1968	= -			343 582	
	LOYSTER .	Earl L.		William F. Homan, etux	W⊕Deed.			8:30	MA	·	Lot 4, Plat Pineland, Lake Addition, Town SpGreen
	LOYSTER	Eugenia P. Earl L.		Robert L. Huff, etux	359976 W. Deed	1968		_8:30	L <sub>M</sub>	343 651	Lot 58, Plat of Pineland, North Lake Addition, Town of Spring Green.
	OVCORD	Eugenia P. Earl L.	<u> </u>		360117	June 1968				344	
	OYSTER	·		Donald E. Risler, etux.	W.Deed_			8:30	AM	62	Lot 19, Plat of Pineland, Lake Add., Town Sp. Green.
	LOYSTER, Etal	Eugenia P. Earl L.		Adolph J. Miglio .	360131 W.Deed	1968		8:30	L <sub>M</sub>	3lılı 70	Lot 27, Plat of Pineland, North Lake Addition, Town of Spring Green.
	<u> </u>		_		360237	1968		-		344	No Lot 2 Block 2 Rem. Jacobs Thomas & Prentice Re-
	IOWNIK, Etal	D.	Leo	Jerry L. Soenksen, etux	W.Deed	June	17	4:00	PM	161	Sub. of Rem. Add. City Baraboo; Pt SWSE 36-12-6;
	LOYSTER	Eugenia P. Earl L.		Armand E. Ditman, etux.	360285 ₩•Deed •	1968 June	20.	8:30	ДМ	. 508 3111	Lot 9, Plat of Pineland, Lake Add., Town Sp. Green.
					360713	1968			1	344	Village of Sauk City.
	LOY .	Duane J	Pearl Marie	Duane J. Loy, etux .	Q.C.Deed		16	9:00	AM	600.	Village of Sauk City. Lot 9 Pt. Lot 10 Elk 6; Turner & Grubb's Addition,
	T OV	Duama I	Doom? Nomice	Former & Citizens Benk	360714	1968	76	0.00	A-34	246 520	Iot 9, Part Iot 10, Block 6, Turner & Grubb's Add
	LOY	Duane J. Eugenia P.	Pearl Marie	Farmers & Citizens Bank	Mortgage 368741	July 1968	10	9:00	AM		Village of Sauk City.  Lot 22, Plat of Pineland, Lake Addition, Town of
	LOYSTER	Earl L.		Melvin L. Fewell, etux	W.Deed	July		8:30	MM	3141 619	Spring Green.
	LOYSTER	Eugenia P. Earl L.		Fmil & Honold other	360753 W.Deed	1968		8:30	A.M.	344	Lot 10, Plat of Pineland, Lake Add., Town Sp.Green.
-	TOTOTER	<b>i</b> ;		Emil A. Herold, etux	360812	1968	10	0:50	All	344	Lot 47, Plat of Pineland, North Lake Addition,
	LOYSTER, Etal	Eugenia P. Earl L.		Elmer F. DeLongk etux	W.Deed	July	23	8:30	AM	683	Town of Spring Green.
	LOYSTER, Etal	Eugenia P. Earl L.		Maltam I Walls ature	3609146	1968		0 20		345	Lot 48, Plat of Pineland, North Lake Addition,
	MISIER, EVAL	Eugenia P.		Walter J. Volk, etux	W.Deed 361056	July 1968	29	0:30	AMI	345	Town_of_Spring_Green.
	LOYSTER	Earl L.		Elvin H. Kraft	W.Deed_		1	8:30	AM		Lot 5 Plat of Pineland, Lake AddTwon Sp.Green.
	LODGE	Judith Ann		v	361077	1968				247	
	LODGE	John A. Eugenia P.		Mortgage Associates, Inc.	Mortgage 361101	Aug . 1968	2	8:30	AM	97 345	Pt Lots 5 & 6, Blk 1, Orig. Plat City of Reedsburg.
	LOYSTER, Etal	Earl L.		Robert L. Rinehart, etux		Aug.		8:00	MA	172	Lot 43, Plat of Pineland, North Lake Addition, Town of Spring Green.
	A CENTER OF THE SECOND STREET OF THE SECOND	Eugenia P.			_ 361209	1968		,		345	Town of Spring Green.
	LOYSTER, Etal	Earl L.	* * *	Charles J. Baker, etux	W.Deed	Aug	12	8 <b>:</b> 30_	AM_	243_	Lots_61 & 62, Plat of Pineland, North Lake Add.,/
	LOOMIS, Estate	Alma O.		Perry L. Loomis	361233 Cert. Term.	1968 Aug.	73	9:30	AM	345 262	Lots 7 & 8, Block 11, Vil. Lyons, Now Vil. W. Baraboo
\	ne ner ette fin er er er er f Henrich engrig <u>medice</u> de e energementen en e	Eugenia P.	The source above the above the second		361269	1968	1 1			345	
	LOYSTER, Etal	Earl L.		Harry L. Schnitzler, etux	W.Deed	Aug.		৪ <b>:</b> 30	MA		Lot 33, Plat of Pineland, North Lake Add. Tn. Spring Green
	LOYSTER, Etal	Eugenia P. Earl L.		Roger W. Knott, etux	361585 W.Deed	1968 Sept		8:30	A 3.6	- 345 - 566	Lot 53, Plat of Pineland North Lake Add, Tn. Spring Green.
		Eugenia P.		•	361625	1968				345	
	LOYSTER, Etal	Earl L.		Wesley R. Bessert, etux	W.Deed	Sept.	4	8:30	AM		Lot 51, Plat of Pineland, North Lake Add-Tn Sp.Green.
	LOVE, Incompetent, By	Gerl - Gdn.	Thomas	Theodore J. Lins, etux	361676 J	1968		8.20	<b>,</b> ,,	345 - 645 - 346	Undivided 1/2 interest in:
	TOAT THOOMBOOMIO	Gorre Guire	1110/1220	THOUGHT OF STIES COUR	Gdn's Deed 361767		9	8:30	7 : ;;	-346 <sup>5</sup> -	Pt: NE NW Sec. 18, T8N R4E
	LOVE, Incompatent, By	G <b>John</b> da.		Theodore J. Lins, etal	W. Deed 361768	1968 Sept.	12	8:30	AM		Undiv. int in Pt. W 18-8-4. Spring Green according to the recorded platetc.
		Eugenia P.				H T 200	li		1 11	)40	
	LOYSTER, Etal	Earl L. Earl L.	The section of the Control of Control of Control	Harry A. Sweger, etal	W. Deed	· · · · · · · · · · · · · · · · · · ·	12	8:30	H.M.	346	Lot 57, Plat of Pineland, North Lake Add., Town of
	,	Earl L. Eugenia P.	,	Lloyd W. Keltner, etux	361814 W.Deed	1900 Sept.	16	8:30	Ам	الرار ا	Lot 35, Plat of Pineland, North Lake Addition, Town of Spring Green
					361892	1968				346	Lot 7 & N 25 ft of Lot 8, Blk 4, Steidtmann's Add
	LOCHNER	Betty M.	_Victor N	Gregory A. Mulcahy, etux	W.Deed	Sept.	19	.2:30	PM.	118	to Village of Sauk City.
		Eugenia P. Earl L.		Chanles Coreshables -	361895 W.Deed	1968 Sept	20	8:30	AM	1.20	Lots 55 and 56, Plat of Pineland, North Lake Add, Town of Spring Green.
· 11	1			Charles G. Schebler, etux	362118	Sept 1968		2.20			
	LOHR	Caroline D.	of the time of the same of the	Delbert M. Larson, etux	Satn.	Sept.	1 1	00:5	PM	•	Volume 214 of Mortgages on Page 97.
	LOYSTER, Etal	Eugenia P. Earl L.		Stanley L. Krambeck, etux	362494 W.Deed	1968 Oct.	<u> </u>	8:30	AM	346 631	(Town of Spring Green) Lot 24, Plat of Pineland, North Lake Addition,
	The same of the sa	Eugenia P.			362557	1968	1				
1	LOYSTER, Etal	Earl L.	1 1	Donald O. Brace	Q.C.Deed	Oct.	23	8:30	AM		Lots 11,31, 36 & 47 Plat of Wismar Forest, Town of Spring Green, etc.
	LOHR		Walter J. Lois	Lois Lohr	362637 Q.C.Deed	1968 Oct.	29	3:55	PM	-347 69	W'z SWINEL; E'z Frac. NEL NWZ; Sec. 5, T9N R5E, etc.
	e de la Constantina de Mandretta de la compositión del compositión de la compositión de la compositión de la compositión de la compositión de la compositión de la compositión de la compositión de la compositión de la compositión de la compositión		Lois		362638	1968	11			3),7	
	LOHR	?	Walter J.	Walter J. Lohr	Q.D.Deed	Oct.	29	3:55	PM	70	Pt: NE NI 3-10-5. Pt: SE Sec. 36-10-5. Etc. (Undivided one half interest)
	LOYSTER	Earl L		John C. Marriera	362733 Q.C.Deed	1968 Nov.	1.	8:30	hw.	347 148	(Undivided one half interest)
-		Clara D.		John C. McKenna, Jr.	362828	1968	-4	0130	HLI	249	Part SESW Sec. 8, T8N, R3E; Town Spring Green;
<u> </u>		Donald K.	🛊 un la la la martina de la la la la la la la la la la la la la	International Homes, Inc.		N988	8.	8:30	l.AM	87	Pt: NW4 NE4 Sec. 10, T12N R5E Town of Excelsior.
	LOEHNDORF	· ··	Nancy L. Richard D.	Lake Redstone Dev. Corp.	Mortgage 362946 Mortgage	1968	18	8:00		2/19	Lots 61, 62, Goldfinch Add to Lake Redstone Sub. etc
			TOTALGE IN		363301	1968				2/19	W 36 ft Lot 2, Lots 3,4,5, & 6, Blk 76, Village of
1	LONETREE	Ann	Sam	Bank of Wisconsin Dells	Mortgage 363426	Dec.	12	_8:30	AM	183 249	Lake Delton, formerly Norris
	LOWNIK, Etal		Sandra A. Leo P.	Baraboo National Bank .	363426 Mortgage	11			1 11	1	Part NE Swa Sec. 34, Tl2N, R6E; Vil. W. Baraboo.
	was a second		Teo Le	SOUTH TOTAL DELIK	INT OF UP	, De C •		0:10	P171		1 TO THE A DOOR DAY THEN, HOE; VIII. W. DAI'RDOO.

	FAULTLESS_RECORD_INDEX					<del>,                                     </del>					H. C. MILLER CO., MILWAUKEE Y-88757
	G SURNAME	RANTOR GIVEN NAMES A TO K	GIVEN NAMES L TO Z	GRANTEE	1. NO. OF INSTRUMENT 2. KIND OF INSTRUMENT	H	OF R	ECEPTION HOUR P.	1. BOC ART 2. PAG		DESCRIPTION OF LANDS
	LOWE, Estate	Cecil N.		Mary Ellen Lowe	363742 dmmt.Sum.Se	1969	28	11:25 A	— 34 М 31		Land in Litchfield Add, City of Baraboo.
	LOCHNER, Etal	Betty M.	Victor N.	Hazel M. Lodde	-363991 W.Deed	1969 Feb.	19.	2:40 I	34 24 M	8_	S 25. ft Lot 9 & Lot 10 Blk h, Steidtmann's Add_to Village. of Sauk City.
	LOETHER		Marie Ronald	Joe L. Schwarz, etal	364275 Q.C.Deed	1969 Mar.		2:55 I	M	49 92	Lot 3 Nz Lot 2 Block 1, Woodruff's Add-Vil. S.City
	LODGE	Judith A. John Kuxektxxx		Charles F. Luce	361,632 W.Deed	1969 Apr.	15	11:25 A	м   - Д	49 46	Part Lot 6, Part Lot 5; Blk 1, Orig. Plat-Reedsburg Part Lot 5 Block 1, City Reedsburg;
	LOXSTER-XEXEXXXXXXX	*Kakax		* * * .	* 	1969		SF	349		***************************************
	LOYSTER, Etal	Eugenia P. Earl L.	Margare t	Samuel E. Jenkin, etux General Finance Loan	W.Deed 364795		23	8:30 A	м    575 1 253	5   L	Lot 9, Plat Monument Plantation, Town Sp. Green.
	LOOMIS	Eugenia P. Earl L.	Roy L.	Company of Madison  John Ramirez, etux	Mortgage 365164 W.Deed	ii 1969	1 1	8:30 A	M	3   0	Lot 8 Block 2 Post & Hoxie's Add-Vil. Sp. Green.  Town of Spring Green.  Lot 30, Plat of Pineland, North Lake Addition;
	LOYSTER, Etal	garage the second contract open special particles		Wisconsin Fower & Light	365316	1969		8:30 A	35	0_	
	LOVE	John	Thomas Fearl Marie	Company Farmers & Citizens Bank,	Easement	1969	1	_8:00 A	25	2	Pt: NE NW Sec. 18, T8N R4E.  Lot 9 & N 19 ft of Lot 10 Blk 6, Turner & Grubb's  Addition, Village of Sauk City.
	TOANIK	Duane J.	Sandra A. Leo P.	Sauk City National First Mortgage Co	Mortgage 365590 P Mortgage	1969		10:55	252		1 Lot, Block 3, Vil. of Litchfield, now Baraboo.
e	LOYSTER, Etal	Eugenia P. Earl L.	The second secon	Thomas C. Tague, etux	365682 W.Deed	1969 June		8:30	350	[	Lot 13, Plat of Wismar Forest, Town of Spring Green.
	LOYSTER, Etal	Eugenia P. Earl L.		Otto F. Dobrovolny, etur	365756 W.Deed	1969 June	23	8:00 A	M 664:		Lot 12, Plat of Wismar Forrest, Town Spring Green.
Academic - Marie - Mar	LOFT		Marilyn A.	Capron State Bank	365775 Mortgage	1969 June	24	10:00		2	Lot 1, Certified Survey No. 12, Vol. 1 Page 12; Part NE 1/4 NE 1/4 Sec. 18, T8N, R3E
	LOOMIS	Clara		Marie K. Stone	365809 Satn.	**	26	8:30 A		3	Volume 244 of Mortgages on Page 235.
	LOOMIS	Clara Eugenia P.		Charles E.Stone, etux	365908 Satn. 365938	1969 July 1969	11	2:25 P	25; M 34;	7-	Volume 225 of Mortgages on page 495.  Town of Spring Green
	LOYSTER, Etal	Earl L.		Clifford C. Nicholson, etux	365938 W•Deed 365977			8:30	35 M 8 35	39.	Lot 29, Flat of Pineland, North Lake Addition/ Lot 25, Plat of Pineland, North Lake Addition,
12 - 2000 - 2000 - 1000	LOYSTER, Etal	Eugenia P. Earl L. Fugenia P.		Jack N. Marshall, etux	W.Deed 365997	July 1969		8:30 A	м  1. 35:	18 1	Town of Spring Green
	IOYSTER, Etal	Earl L. Eugenia P.		Leroy F. Emford, Jr., etal	365998	1969		8:30 A	35	1	Lot 40, Plat of Pineland, North Lake Addition.  Lot 39, Plat of Pineland, North Lake Addition,
	LOYSTER, Etal	Earl L. Eugenia P.		Durene Haynes, etux	W.Deed 365999	July 1969		8:30 A 8:30 AM	35.	1	Town of Spring Green.  Lot 38, Plat of Pineland, North Lake Addition,  Town of Spring Green.
	LOYSTER, Etal	Earl L.		United States of America Farmers Home Administration	W.Deed 366072	1969		3:30 PM	25		Pt: NE' NW4; Pt: SE' NW4; NW4 NE' Sec.6, T12N R6E SW4 SE' 31-13-6. Pt: SE' SE' Sec.1 T12N R5E.
	,	Gerald M.	Magdalene M.		366245 Esmt.	1969	1 1	8:30 AM	<b>∥ 351</b>		Part SWSE, 32-10-4; SESW 32-10-4;
	LOMASNEY	Gerald	Magdalene	Gen. Telephone Co. of Wis.	366205 Esmt.	1969	i i	8:30 A	ii 353	l	SWEE & NWSE Sec. 32, TION, RHE;
	IOX SXEN ; XEVL SIL -X +X+X	*X*X** *	* *	* *	*	-		*	an at the	*	* · · · · · · · · · · · · · · · · · · ·
	LOWNIK, Etal		Sandra A. Leo P.	Richard S. Napolitano, etux			24	2:20 P	41	5.	Pt:NE4 Sw4 Sec. 3h, Tl2N R6E also described as Lot 1 prelim plat Westdayl Sub. Vil.West Baraboo.
· • · · · · · · · · · · · · · · · · · ·	LOYSTER, Etal	Eugenia P. Earl L.		Leo A. Pizzolato, etux	366369 W.Deed	1969 July	30	8:30 A		7	Lot 36, Plat of Pineland North Lake Add, Tn. Spring
	LOYSTER. Etal	Eugenia P. Earl L. Eugenia P.		David Richard Gray, etux	36647 <b>1</b> W• <sup>D</sup> eed 366596	1969 Aug. 1969		.8:30 A	M595 35		Lot 37, Plat of Pineland, North Lake Add, Tn. Spring
	LOYSTER, Etal	Earl L. Eugenia P.		Lawrence L. Fransen, etux	W.Deed 366685	Aug 1969	15	8:30 A	M 67		Lot 44 Flat of Pineland, North Lake Add. Tn of Spr. dr. Lot 34, Plat of Pineland, North Lake Addition
	LOYSTER, Etal	Earl. L. Eugenia P.		Joseph A. Pizzolato, etux	W. Deed 366702	1969		8:15 A	. 35	2	Town of Spring Green.
		Earl L. Eugenia P.	. <u>.</u>	Harold F. Beaty, etux	W-Deed 366768	<b>1969</b>	1 1	8:00 A	352	2	Lot 10, Plat of Monument Plantation, Tn. Spring Green. ot 46, Plat of Pineland North Lake Add, Tn. Spring Green.
	LOYSTER, Etal	Earl L. Eugenia P. Earl L.	, .	Kenneth R. George, etux Rollin J. Stupka, etux	W•Deed 367152 W•Deed	1969		8:30 A	35	2	Lot 15, Plat of Wismar Forest, Town of Spring Green.
	**************************************	ENGERAL XXXXX	*	* * *	*	*		*	*		** * * * *
	LOYSTER, Etal	Eugenia P. Earl L.		Harold H. Halgrimson, etux		.11		8:00 A		0	Lot 11, Plat of Wismar Forest, Town of Spring Green
70	LOYSTER, Etal	Eugenia P. Earl L.		Edward W. Elliott, etux	367201 W.Deed	1969 Sept.	29	10:30 A		1	Town of Spring Green. Lot 31, Plat of Pineland, North Lake Addition.
	LOPAU, Estate	Albert		Elsa Lopau	367276 F.Jdt. 367325	1969 Sept.	30	11:20 A	M 56	2	Lot 12 Block 12 Orig. Plat, City of Reedsburg.
en en e	LOYSTER, Etal ·	Eug <b>enia</b> P. Earl L. Eugenia P.		John W. Winkler, etux	7.Deed 367375	0ct 1969	3	8:30 A	м∥ 60	8	Lot 38 Plat of Wismar Forest, Town of Spring Green.
·	LOYSTER, Etal	Earl L. By Gdn.		Thomas J. Nielsen, etux	W.Deed 367579	0ct.	9	8:30 A	35 M 65 35	3	Lot 1, 1 lat of Pineland, North Lake Add, Tn. Spring
	LOUGHNEY, Incompeten		uardain	Leon A. Lewis, etux I.	367635			11:35		27	SW4 Sec. 11, T12" R3E also land in Juneau County.
	LOUGHNEY, Incompetent	/Frank P.	Lois Walter J.		Gdn's Deed 367772	0ct. 1969		1:55	рм 15 3!	53	SW <sup>1</sup> 4 Sec. 14, T12N R3E.
	LOHR LOYSTER, Etal	Eligenia P. Earl L.	Marcar 1.	Gen. Telephone Co. of Wis Charles A. Balles, etux	367824	Nov. 1969	<b>Y</b>	8:30 A	35		Part NE   Sec. 22-10-6; Lot 42, Plat of Pineland, North Lake Addition,
	LOYSTER, Etal	Eugenia P. Earl L.	The second section of the section of the sect	Harry A. Sweger, etux	W.Deed 367868 W.Deed	1969		8:30 A1 8:30 A	35	3 <u> </u>	Town of Spring Green.  Lot 37 Plat of Wismar Forest Tn of Spring Green.
	LOETHER	Priscilla Earl		Donald Johnson, etux	_368043 W.Deed	1969		10:15	353	3	N 29 Lot 8; All Lot 9, Block 1, Replat of W. H. Jacobs Sub., Vil. Prairie du Sac.
	LOYSTER, Etal	Eugenia P. Earl L.	4	Charles W. Gibson, etux	368318 W.Deed	1969 Dec	22	_8:30. A	354 M 46		Lot 52 Plat of Pineland North Lake Add Tn.SpringGree
	LOYSTER,	Eugenia P. Earl L.		Riley E. Hollingsworth, etu	368335	∥ 1969		8:30 A	354		Lot 23 Plat of Pineland Lake Add, Tn of Spring Green
					11	11	1 1	ı Î	.		The state of the s

	FAULTLESS-RECORD-INDEX	RANTOR			1	DATE	OF R	ECEPTIO	N		H, C, MILLER CO, MILWAUKEE -Y-89757	
	SURNAME	GIVEN NAMES A TO K	GIVEN NAMES L TO Z	GRANTEE	1. NO. OF INSTRUMENT 2. KIND OF INSTRUMENT	MONTH	DAY	HOUR	PART OF DAY	1. BOOK 2. PAGE	DESCRIPTION OF LANDS	
	ł	Eugenia P. Earl L.	Marcella B.	William C. Sabin, etux	368376	1969 Dec.	30	8:30	AM	354 82 254	Lot 49, Plat of Pineland, North Lake Addition, Town of Spring Green.	
	LOCKE	Eugenia P.	Peter W.	Bank of Wisconsin Dells	Mortgage	Jan. 1970	20	8:30	AM	597	Pt: NW Sw Sec. 2, Tl2NR6E.	
· ^	LOYSTER .	Earl L.		Erich Mueller, etux	W.Deed 368863	Feb. 1970	10	8:30	AM	354 433 255	Lot 20 Flat of Pineland, Lake Addition, Tn of Spring	Green.
	LOETHER	Larl Eugenia P. Earl L.	Priscilla	Farmers & Citizens Bank	Mortgage 368865	Feb.	17	lı:10	PM	82 354	Pt: Lots 2,3, & 4 Blk 25, Orig Plat, Village of Sauk	City.
	LOYSTER	Earl L. Cecelia		Joseph Traina, etux	W.Deed 368972	Feb.	18	8:30	AM	496 354	Lot 14, Plat of Pineland, Lake Add. Tn. Spring Green	n.
	LONG	John P.		Louis Karr, etal	0.C.Deed 369401	Feb.		11:35	AM	. 600 255 F	Pt: NWASWA & NEASW Sec. 29, T13N R6E, Tn Delton.	
	LOVELL	Joynelle Varn Eugenia	es	The Reedsburg Bank	Mortgage 370227	Mar. 1970				356 .	Lot 3 & Pt Lot 4, Blk 1 Dwinnell's Add to City-Reeds	sburg
	LOYSTER	Earl L. Eugenia P.		Howard W. Drescher, etux	W.Deed 370600	May 1970	.25	10:20	AM	331 <b>356</b>	Pt: SW SE 6-9-6 Town of Prairie du Sac.	THE RESIDENCE OF THE PROPERTY COMES OF THE PROPERTY OF THE PRO
	LOYSTER, Etal	Earl L.		LeRoy C. Blankenheim, etux Khankankankankankankankankankankankankanka	W.Deed	June	16	. 8:30	AM	708	Lot 32 Plat of Pineland North Lake Add Town Spring	Green.
		X*X <del>EXFX</del> *X*X*X* Eugenia P.	X*X*X*X*X*X*		1	* 7070	*	*	$\left\  \cdot \right\ $	* 2€7	* * * * *	*
	LOYSTER, E <sup>T</sup> al	Earl L.		William A. Van Raalte, Jr.		ā July 1970	13	8:30	ΑM	2857 357	Lot 44, Plat of Wismar Forest, Town of Spring Green. NE NE Se 36-10-5; SE 36-1	
*	LOHR	Eugenia P.	Lois	Walter Lohr		July 1970	15.	8:30	AM		36-10-5; W <sub>2</sub> SW <sub>4</sub> 31-10-6; Pt: NE <sub>4</sub> SW <sub>4</sub> 36-10-5.	
	LOYSTER	Earl L.		William C. Frost, etal	W.Deed	July 1970	15	8:30	AM	313	Lot 45, Plat of Pineland North Lake Add. Tn. Spring G	reen.
	LOHR	Caroline D.	Toda	Sylvester Breunig, etal	Satn.	July	20	8:35	AM	624	Volume 216 of Mortgages on page 14.	and the specific property control of the specific specifi
	LOHR .		T	Melvin Lohr	Land. Cont	1970 July		8:30	AM		Pt: NE NW 3-10-5; Pt: SE 36-10-5; SE 5W 36-10-5	
	LOHR		Neah J. Robert A.	United States of America Farmers Home Administration		1970 Aug		2:05	PM		Pt: SE4 SE4 Sec. 1, T12N, T5E; Pt: NE4 NW4; Pt: SE4 W4; NW4; NE4 all Sec. 6, T12N, R6E; SW4SE4 Sec. 31-13	
	LODGE, Estate	and the second of the second o	William A.	Iva J. Lodge	371922 Will,Cert.P:	ro.Sep	t 14	8:30	'AM		Will, Certificate of Probate - see record	er n. r Nerson og averdensk og averdenske strædenske
	LODGE, Estate		William Andrey	Iva J. Lodge	371923 Amend.F.J,	Sept.	14	8:30	AM	358 387	Amended Final Judgment Pt: SE NWa, Sec. 34, T13N R4E, Tn. of Winfield.	
	LOYSTER, Etal	Eugenia P. Earl L.		Kenneth R. George, etal	W.Deed	1970 Sept.	16	8:30	AM	358 407	Lot 43 Plat of Wismar Forest, Town of Spring Treen.	· · · · · · · · · · · · · · · · · · ·
	LOYSTER, Etal	Eugenia P. Farl L:		Kenneth 3. George, etux	371946 W.Deed	1970 Sept.	16	8:30	AM_	358 108	Lot 40 Plat of Wismar Forest, Town of Spring Green.	
	LODGE	Iva J.	; 	John Lodge, etux	W. Deed	1970 Oct.	2	8:30	AM		Pt: SE NW Sec. 34, Tl3N, R4E, Township of Winfield	l
	LODGE	Judith A. John		Iva J. Lodge	372212 Mortgage 372268	1970 Oct. 1970		8:30	ам	257 664 257	Pt: SE WE Sec. 34, Tl3N, RLE, Township of Winfiel	Ld
	LOETHER	Earl	Priscilla	Farmers & Citizens Bank,	Mortgage	Oct.		1:35	PM	699 ·	Pt: Lots 2, 3, 4 Block 25, Original Plat,/Sauk City.	
	LOGELIN	Donald X. Eugenia P.	Lois M.	The Reedsburg Bank	Fin. St.	1970 0ct. 1970	22	8:30	AM	FILER	Continuation Statement of Doc. 2357. Pt: NE SEL	
	LOYSTER	Earl L.		General Telephone Company of Wisconsin	Easement		25	8:30	MA		Pt: NE Sec. 4, T8N, R3E, Town of Spring Green.	
	LOOMIS			Darleen Blaser	373156 W.Deed	1970 Dec.	11	2:40	PM		Lot 8, Blk 11 Village of West Baraboo formerly Lyons	The second secon
7	LOETHER	to the contract of the contrac	Marie A. Ronald W.	Farmers & Citizens Bank	373875 Mortgage	1971 Feb. 1971	12	11:39	AM	158 259	Pt: SE SW Sec. 24, T9N, R5E Town of Troy, etc.	W 01 17 00 of an add and 1 c and a c of a finite control of an add and a finite control of a distance of a distanc
· • •	TOA	Duane J.	Pearl Marie	Farmers & Citizens Bank Sauk City Electric and Wat		Mar.	5	11:15	AM	259 611 361	& Grubb's Addition, Village of Sauk City.  Turner and Grubbs Addition	
	LOCHNER	Kenneth N.	Mary J.	Dept. of Village of Sauk Ci Sauk City Electric and Wat	ty Easement	Apr.	14	8:30	AM		E 10 ft of S <sub>2</sub> Lot 10 & E 10 ft Lot 11 Blk 5/ Turner and Grubbs Addition	
	LOCHNER	Betty M. Elaine E.	Victor M.	Dept. of Village of Sauk Ci	ty Easement 374752	Apr.	14	8:30	AM		W 10 ft N Lot 2 & W 10 ft Lots 3 - 5 inc. Blk 5/ The North 55 ft. of Lot 2, and the South 55 ft. of	
÷	LOCHNER	Jerome V.		Riverside Shopping Center,I	nc.W.Deed	Apr.	26	2:10	PM	305 <b>x3xx1</b> x x	Lot 3, all in Block 42, Original Plat Vill. Sauk City.	
4	. PREXMEXICALIX	XXXXXXXXXXXXXXXXXXXXXXXXXXXXXXXXXXXXXX	,.	XXXXXXXXXXXXXXXXXXXXXXXXXXXXXXXXXXXXXX	xxxxxxxxxxxxxxxxxxxxxxxxxxxxxxxxxxxxxx	XXXXXXX	x xxxx	<b>XXXXX</b>	XXX	361	XPOVANX XVXXXXXXXXXXXXXXXXXXXXXXXXXXXXXXXXX	
	LOYSTER, Etal	Eugenia P. Earl L.		Frank T. Christie, etux United States of America	W. Deed 374892	1971 Apr. 1971	30	8:30	AM		Lot 45, Plat of Wismar Forest, Town of Spring Green.	•
	LOY	Carolyn M. James L. Eugenia P.		Farmers Home Administration		May 1971	4	10:40	AM	452 362	Pt: SWASE Sec. 8, TIIN RLE	
	LOYSTER, Etal	Earl L. Eugenia P.		Robert L. Titus, etal.	W.Deed	June	$\overline{}$	8:30	1 1	298	Lot 22 Plat of Wismar Forest Town of Spring Green.	
	LOYSTER, Etal	Earl L.		Thomas F. Stout, etux Bank of Prairie du Sac &	375750 W.Deed 375998	1971 June 1 <b>97</b> 1	23	8:30	AM	362 380 261	Lot 23 Plat of Wismar Forest Tn of Spring Green. N 5' of Lot 3 & Lots 4, 5, 6, Block 42, Original	
	LOCHNER	Jerome V.	Noot 7	Farmers & Citizens Bank United States of America	Mortgage	July 1971	6	1:20	PM		Plat Village of Sauk City.	· · · · · · · · · · · · · · · · · · ·
	LOHR		Neah J. Robert A.	Farmers Home Administration	,		. 8	1:35	PM		R6E; SWaSE4 Sec. 31, T13N, R6E, etc.	
*	LONG, Etal	Carol A.		Chester E. Lamb, Estate	Affidavit 376193			9:40	ΑM		Affidavit - See Record. Lot 4, Beich's Addition Bellevue Resort, being Pt:	
	LONG, Etal	Carol A. Eugenia P.	Roger V.	William M. Simpson	W. Deed 376263	July 1971	15	9:40	AM	.32 .363	Fraction 1, Sec. 36-11-7, Town of Merrimac.	
( )	LOYSTER, Etal	Earl L. Eugenia P.		Robert L. Ourth, etux .	W.Deed 376272	July 1971	19	8:00	AM	88 363	Lot 5 Plat of Monument Plantation	
	LOYSTER, Etal	Earl L. Eugenia P.		Vernon E. Clark, etux	W.Deed	July 1971	19	8:30	АМ		Lot 46 Plat of Wismar Forest. Town of Spring Green.	
	LOYSTER, etal	Earl L. Eugenia P.		Marvin A. Book, etux	W. Deed 376518	July 1971	21.	. 8 : 30	MA	167 363	Lot 6, Plat of Monument Plantation	
7	LOYSTER, Etal	Earl L. Judith A.		Kenneth R. George, etal The Production Credit	W. Deed	July 1971	29	8:30	AM	363 299 262	Lot 39 Plat Wismar Forest Town of Spring Green.	
		John .		Association of Baraboo:		July 1971	30	2:10	PM		E 20 acres of SE's NW Sec. 34, Tl3N Rue In of Winfield Lot 4, Beich's Addition to Bellevue Resort, being	d.
1	LONG, Etal	Carol A. Bugenia P.	Roger V.	William M. Simpson	W. Deed .	Aug.	[	.8:30	1 1	318	Pt: Frac. 1, Sec. 36-11-7, Town of Merrimac.	and the state of t
		Earl L.		Salvatore V. Fontana, etux	376861 W.Deed.	Aug.	16	1:25	PM	519	Lots 7 & 8 Plat of Monument Plantation	
,,,			<u> </u>		······································		. !		. · ·		# •	

	FAULTLESS-RECORD-INDEX-									H. C. MILLER CO., MILWAUKER_Y.88757
	GURNAME	GIVEN NAMES A TO K	GIVEN NAMES L TO Z	GRANTEE	I. NO. OF INSTRUMENT 2. KIND OF INSTRUMENT	<del>                                       </del>	OF RE	CEPTION HOUR PART	1. BOOK 2. PAGE	DESCRIPTION OF LANDS
	LOYSTER, Etal	Eugenia P. Earl L.		Howard L. Haralson, etux	376984	1971 Aug.	24	8: 30 AM	_363_ 600	Lot 2 Plat of Monument Plantation
,		Eugenia P. Earl L.	•	Carlos J. Zillhart, etux	377093 W. Deed	1971 Aug.	1 1	8:30 AM	363	Lot 3, Plat of Pineland, Lake Add. Tn. Spring Green.
	LOVELL	Joynelle Vari	ies	Alan T. Brekke, etux		1971 Sept.		:10 PM	364	Pt: Lot 4 Blk 1 Dwinnell's Add City of Reedsburg.
	LOYSTER, Etal	Eug <b>a</b> nia P. Earl L.		Esbon Y. Titus, etux	377396 W.Deed	1971		30 AM	364_	Lot 20 Plat of Wismar Forest Town of Spring Green
u u	LOYSTER, Etal	Eugenia P. Earl L.		Charles Ellison, etux	377439 W.Deed	1971	1 1	8:30 AM	364	Lot 4 Plat Monument Flantation.
	LOYSTER, Etal	Eugenia P.			_377617	1971			364	
	Gen LOPAU, Incomp. by/Gdr	•		Raymond L. Westbury, etux  Alan T. Brekke,	W.Deed 377640 Gdn. Deed	1971		3:30 AM 3:30 PM	I 361⊾I	Lot 3 Plat of Monument Plantation.  Lot 12, Blk. 12, Original Plat, City of Reedshurg.
		Ellen		Farmers State Bank of	377694	1971			263	
	LOMBARD.	Clinton Eugenia P.		Rock Springs	Mortgage 378089	1971	1 1	1:35 AM	365	ot 2 Blk 2 Village of North Freedom, etc.
	LOYSTER, Etal	Earl L.		Robert E. Boekholder, etux	378119	1971		3:30_AM	365_	Lot 50 Plat Pineland North Take Add Tn Spring Green.
		Hilda Eugenia P.		Gregory M. Schmitt, etux	W.Deed 378279	0ct. 1971		2:00 PM	365	Lot 1 Blk 28 Turner & Grubbs Add Village of Sauk City Lots 16, 17, 18, Plat of Wismar Forest, Town of
	LOYSTER, Etal	Earl L. Eugenia P.	AND AND AND AND AND AND AND AND AND AND	Peter Swistowicz, etux	W. Deed 378,384	Nov.	1	8:30 AM	365	Spring Green.
	LOYSTER, Etal	Earl L. Eugenia P.		Roland L. Cunningham, etux	W. Deed 378513	Nov.		8:30 AM	365	Lot 19 Plat of Wismar Forest, Town of Spring Green.
	LOYSTER, Etal	Earl L. Eugenia P.		Howard L. Haralson, etux	W.Deed 378516	Nov. 1971	10 8	30 AM	500 365	Lot 1 Plat of Monument Plantation
	LOYSTER, Etal	Earl L. Eugenia P.		Frederick R.Scholler, etux	W.Deed	Nov.		30. AM.	501	Lot 25 Plat of Wismar Forest, Town of Spring Green.
	LOYSTER, Etal	Earl L. Eugenia P.	·	Marvin A. Book, etux	378734	Nov.		MA 06:8	676 365	Lot 12, Plat of Monument Plantation.
	LOYSTER, Etal	Earl L. Eugenia P.		Joseph R. Tatar, etux			24	8:30 AM		Lot 24 Plat of Wismar Forest Town of Spring Green.
		Earl L.		George Bachmann, etux Wisconsin Power and	W.Deed 379288	Dec. 1972		8:30 AM		Lot 11 Plat of Monument Plantation Lot 1, 2, 4, 11, 12, & 13, Plat of Monument
,	LOYSTER, Etal	Earl L.	,	Light Company	Easement 379333	Jan. 1972	3 8	: 30 AM	419	Plantation Town of Spring Green. Lots 9 & 10 Blk 14 Dells Manor, Tn of Delton (Being-
	LONG		Mary M.	George WilliamMiller,etux	W.Deed 379412	Jan. 1972	5.8	:30 AM	455 366	Pt: SW4 Sw4 Sec. 16-13-6). Now in Vil Lake Delton
	LORENZEN, Etal			Jack Hipke	W.Deed 37.9417_		11 2	2:10 PM	508_	NW SW4; SW4 SW4; Sec. 30, T11N R6E. Pt: Wa Ela NE4; NW4 NE4 w/except; SW4 NE4; Sec.8,
	LORENZEN		Patricia C.	Richard J. Bender, etux	Q.C.Deed _379847		11 }	:40 РМ	513	TIIN R6E.
	LOPER	Charles C.	Wilma	The Reedsburg Bank	Mortgage 379880	Feb.	1 1	1:15 PM		Wasela; Selasela; Pt:Nelasela all Sec.3, Tl2N R3E.
	LOUGHNEY, Estate	Frank P.		Jane Loughney, etal	Fin. Jdgmt380118_	Feb.	15  8 	30 AM	182 367	MWISSELSWISSELSX SEE EXXXXXXXXXXXXXXXXXXXXXXXXXXXX
		Clara	Victor F.	Robert McCutchin, etux	. W.Deed	Mar		3:40 PM	392	Pt: NE% SW% Sec. 7, T8N R4E.
`	LOYSTER, Etal	Earl L.		Frederick R. Scholler, etu Sauk City	380285 W.Deed 381288	1972 Mar. 1972		8:30 AM	367 541 267	Lot 26 Plat of Wismar Forest Town of Spring Green  Vil. of Sauk City
A	LOCHNER	Kenneth N. Eunice P.	Mary J.	Farmers & Citizens Bank	Mortgage	May 1972	16	9:10 AM		Lot 11 & St Lot 10 Blk 5 Turner & Grubb's Add/
	LOOMANS	Dale C.		James P. Horkan, etux River Oaks Development	Mortgage		23	8:30 AM	173_ 369_	t: NWA NWA Sec. 6, T12N R5E Tn of Excelsior, etc.
	LOONEY, Etal	<del>-</del> ***	Michael	Co. Inc.	W.Deed 382455	July 1972		8:30 AM	521 369	'A" 2nd Add Sugar Bowl Retreat Sub. etc.
	LOYSTER, Etal	Earl L.		Joseph L. Lashua, etux	W. Deed 382524	July 1972		8:30 AM	369	Lot 21, Plat of Wismar Forest Town Spring Green.
والمراجعة والمراجعة والمراجعة والمراجعة والمراجعة والمراجعة والمراجعة والمراجعة والمراجعة والمراجعة والمراجعة	IOYSTER, etal	Earl L.	Marion	Thomas C. Tague, etux	_W. Deed 382546	1972	1 1	0:45 AM	61) <sub>1</sub> 369	Iot 13, Plat of Monument Plantation, Town Spring Gree Pt.SE W. Sec. 8, Ti2N, R6E, T. Delton; Pt. NE NW 4, Sec. 8, T12N, R6E, T. Delton;
	LONG		Lucille	Stanley R. Dodd, etux	W. Deed 382685	July 1972		2:50 PM.	369	
	LOYSTER, Etal	Earl L.		Otto F. Dobrovolny, etux	W. Deed 383110	July 1972	18 8	:30 AM	713 370	Lot 13, Plat of Wismar Forest, Tn. Spring Green.
`. •	LOOMIS, Estate		Roy L.	Margaret Loomis	Cert.Term 383585	Aug.	8	9:35 AM	254 370	Lot 8 Blk 2 Post & Hoxie's Add Village of Spring Green
	LOOMIS		Margaret	Charles H.Cosper, etux	W.Deed 383659	Aug. 1972		8:30 AM	575 370	Lot 8 Blk 2 Post & Hoxie's Add Vil of Spring Green. Land Contract Int. in Vol. 328 page 254. Style
	LOUGHNEY, Estate .	Eugenia P.	Paul T	Jane Loughney	Fin.Jdgmt. 383714	Aug. 1972		11:115 A)	4 62 <u>1</u>	Sec. 23; NW NE Sec. 26, Tl2N, R3E. ( Int.), etc.
	LOYSTER	Earl L.	'	Simon H. Kluver, etux	W.Deed 383810	Sept 1972	1 8	3:30 AM	678 270	Lot 8 Plat of Pineland Lake Add., Town of Spring Green
	LOBENSTEIN .	Dennis <sup>M</sup> .	Marcella B.	Bank of Spring Green . Union State Bank,	Mortgage 383913	Sept 1972		8:30 AM	36	Lot 7 Pleasant Acres Add Village of Spring Green. Lot 15 Indian Trail Parkway Sub.Tn Delton. Pt:NWa
	LOCKE		Peter W.	Wautoma	Mortgage383932	.Sept		10:50AM	108	SW4 Sec.2, Tl2N R6E
	LOYSTER, E,al	Earl L.		Diana Becker Commodity Credit Corporati	W.Deed	1972 Sept 1972	11 8	3:30 AM	ll :	Lot 41 Plat of Wismar Forest Town of Spring Green One 24x7 Gsl Bin etc. NW4SE4 Sec. 36, TlON, R5E,
	LOHR	Doris E.	Marie A.	Sauk County ASCS Office	Fin.St.			3:45 AM	FILED 371	Honey Creek, Security Int., etc.
· · · · · · · · · · · · · · · · · · ·	LOETHER		Ronald W.	Earl G. Leese, etux	384900	Oct.	2	1:45 AM	409 371	Pt: SEA SWA Sec. 24, T9N R5E Town of Troy Lot 5, Lake Delton Unit No. 4, Vil Lake Delton; &
	LOMBARDO, Etal	Frank David	÷	Frank David Lombardo, eta	385179	1972 0ct. 1972		3:30 PM	372	t: Lot 4, Lake Delton Unit No. 4, Vil Lake Delton. Undivided 1/2 int in Pt: NE NW Sec. 18, T8N R4E.
	LOVE, Estate	- John		Thomas Love	Final Jdgmt 385224	0ct. 1972		ļ	133 372	
	LOYSTER, Etal	Earl L. Eugenia P.		Paul W. Rasmussen, etux	W. Deed 385287	Nov.	2.	8:30 AM	156 372	ot 42 Plat of Wismar Forest, Town Spring Green
	LOYSTER	Earl L.		David J. Grosse, etux	W.Deed 385359	Nov. 1972		8:30 AM	192 372	Lot 2 Plat Pineland Lake Add Tn of Spring Green. Restrictions on Plat of 1st Add. Monument Plantation
	LOYSTER, Etal	Earl L.	Sandra A.	John C. McKenna, Jr., eta		ns No 1972	v.7	3:15 PM	37.2-	Tract of Land in SWASEA &SEASEA Sec. 10, T8N, R3E
	LOWNIK	•	Leo P.	Dale A. Thomas, etal	W.Deed\	Nov.	_16_	3:35 PM	360-	One lot in Blk 3 Village of Litchfield

	FAULTLESS-RECORD INDEX										H G. MILLER CO. MILWAUKEE - Y-88757	
	G I SURNAME	GIVEN NAMES A TO K	GIVEN NAMES	GRANTEE	I. NO. OF INSTRUMENT 2. KIND OF INSTRUMENT	<del>!!</del>	1 1	ECEPTIO HOUR	PART DF DAY	1. BOOK 2. PAGE	DESCRIPTION OF LANDS	
	LOGELIN	Donald X.	Lois M.	The Reedsburg Bank	385665 Mortgage 385722	1972 Nov. 1972	22	10:2	A	` '	Pt: NE% SE% Sec.8, Tl2N R5E Town of Excelsor	
,	LOYSTER, Etal	Earl L.		John E. Litviak, etux	W.Deed	Nov.	27	8:30	AM	200	Lot 11, Plat of 1st Add Monument Plantation, Tn Spr	ing Green.
	LOYSTER, Etal	Earl L.		David Wills, etux	385790— W.Deed	1972 Nov.	29	8:30	AM	475	Lots 27 & 28 Plat 1st Add Monument Plantation Tn.S Town Spring Green	pring Green
	LOYSTER, Etal	Earl L.		Eileen Mills, etal	385865 W. Deed	1972 Dec.		8:30	ΑM	372 525 372	Lot 37, Plat of 1st Add. to Monument Plantation / Lot 38, Plat of 1st Addition to Monument	
	LOYSTER, Etal	Earl L.		Adolph Fudacz, etal	385866 W. Deed	Dec	4	8:30	AM	526	Plantation, Town of Spring Green.	
	LOYSTER, Etal	Earl L.		Plat of 1st Addition to Monument Plantation	385913_ ! Easements		5	8:30	AM	596	Dedication of Easements in the Plat of 1st Add. to Monument Plantation in the Town of Spring Green.	
	LOYSTER, Etal	Earl L.		James K. Maeda	385911 W. Deed	1972 Dec. 1972	5	8:30	АМ	372 597	Lots 42 and 43, Plat of 1st Add. to Monument Plantation, Town of Spring Green. Lots 29 and 40, Plat of 1st Add. to Monument	
	LOYSTER, Etal	Earl L.	,	Mariano Cortez, etux	385915 W. Deed 386163	Dec.	5.	8:30	AM	372 598 373	Plantation, Town of Spring Green.  Town of Spring Green.	
	LOYSTER, etal	Earl L.		William Ramsden, etal	W. Deed 386164_	Dec.	18	. 8:00	AM	30	Lot 31, Plat of 1st Add. to Monument Plantation,/ Lot 32, Plat of 1st Addition to Monument Plantation	were described a season of an experimental deleteration of the described described as the control to the control of the contro
	Loyster, Etal	Earl L.		Sandra Ramsden, etal	W. Deed 386167	Dec.	18	8:00	AM	31	Town of Spring Green. Lot_20, Plat_of lst_Addition_to Monument_Plantation	
	LOYSTER, Etal	Earl L.	in the common man	Roy Vetzner, etux Ruth Louise Johnson, by	W. Deed 386424			8:30	AM	34	Town of Spring Green Volume 372 of Deeds on page 64. Volume 243 of	The second section of the second seco
	LORTON, etal	Constant of the Constant of th	Rhoda E.	Trustee for Trust	Asgn.REMtg.	Jan.	3	8:30	АМ		Mortgages on page 509. See Record.	
	LOUGHNEY	Jane	a ex anne b do do do do do constitue en	James A. Roecker	386486 W. Deed 386494	Jan. 1973	5	3:00	PM		State Sec. 23; & NWANE Sec. 26, T12N, R3E  Lot 23, Plat of First Addition to Monument	
	LOYSTER, Etal	Earl L.		ARCO Enterprises, Inc.	W. Deed 386495	Jan. 1973	8_	8:30	AM	248		A Section of the Control of the Cont
-	LOYSTER, Etal	Earl L.		Arnold N. Ols, etux	W. Deed	Jan	ļ <u>. 8</u>	8:30	AM	249	Plantation, Town of Spring Green.	
	LOYSTER, Etal	Earl L.		Roy Vetzner, etux	386551_ W. Deed	1973 Jan. 1973	10	8 <b>:3</b> 0.	A			
	LOYSTER, Etal	Eugenia P. Earl L.		Stanley E. MacDonald, etux				10:30	AM	373 311	Lot 59 Plat of Pineland, North Lake Addition	
	LOHR	Edward		Robert B. Hohneke, etux			10	1:05	PM	321	Land in the Village of Prairie du Sac, See Record. Lots 33 and 34, Plat of 1st Addition to Monument	
	LOYSTER, Etal	Earl L.		Howard L. Haralson, etu		Jan.	12	8:30	AM	352		
	LOYSTER, Etal	Earl L.	Marie A.	Patrick J. Police	W. Deed 386717	1973 Jan.	16	8:30	AM		Plantation, Town of Spring Green.	
	LOETHER	Eugenia P.	Ronald W.	Farmers & Citizens Bank	Mortgage	11	18	9:50	A	1 127	Pt: SE SE Sec. 9, T9N, R6E	
	LOYSTER	Earl L.		Fred Peck, etux	387149 W. Deed 387524	1973 Feb.	ונ	8:30	AM	374 86 374	Pt: NaNWaSE Sec. 4, T8N, R3E Lot 35, Plat of 1st Addition to Monument Plantation	
	LOYSTER, Etal	Earl L.		Howard L. Haralson, etux		Mar . 1973		8:30	AM	372 375	Town of Spring Green.  Lot 30, Plat of 1st Addition to Monument	
	LOYSTER, Etal	Earl L.	e management of the control of the c	Lawrence D. 0°Connell	W. Deed 388506	Apr.		8:30	AM		Plantation, Town of Spring Green.	
	LOGELIN	Donald X. Eugenia P.		Ronald L. Wagner, etux	Satn.	1973 May 1973	2	9:55	_AM	722	Volume 241 of Mortgages on Page 238.	
-	LOYSTER	Earl L.		Edward G. Alverson, etux	388523 W. Deed 388582	May 1973	3	8:30	AM	1	Lot 6 Plat of Pineland, Lake Add. Tn. Spring Green	
	LOOMIS	a see see see see see see see see see se	Leona M.	Ruby Harmon (Mason)	W. Deed388618	May 1973	4	11:19		375	Pt: Lots 8 & 9 Blk. 13, Vil. of Lyons, etc.	
	IOVE, Esta <b>te</b>		Thomas	Anna E. Fohey, etal	Fin. Jdgmt. 389474	May 1973	8.	.8:30		376	Pt: NE NA Sec. 18, T8N, RLE	
	LOOFBORO, Etal		Rita Stanton	City of Wisconsin Dells	Easement	June 1973	19	8:30	AM	159	Pt: Frac. Gov. Lot 1, Sec. 9, T13N, R6E.	
	LOOFBORO, Etal	• • •	Rita Stanton	City of Wisconsin Dells	389475 Easement 389944	June 1973 July	19	8:30	AM	376 376		
<u> </u>	LOONÉY, Etal		Michael R.	Richard S. Cline, etux	W. Deed 390127	197	3	1.		376	pt: Gov. Lot 4, Sec. 15, T13N, R6E, Town of Delton. Lot 39, Plat of 1st Addition to Monument Plantatic	
	LOYSTER, Etal	Earl L.		John E. Litviak, etux	W. Deed 390128 L.Contrac	July	23	8:30 8:30		671	Town of Spring Green.	and the second s
	LOYSTER	Earl L.		Lorin C. Litscher	L.Contract 390412 Assign. L.C.	** .	1 1	I		377	Pt: S\frac{1}{2}SE\frac{1}{4} Sec. 6, T9N, R6e, Tn. Prairie du Sac.	, un la la la
	LOCHNER	Kenneth			390737	1973		4:00		277	Volume 336 of Deeds on page 78.	and the second of the second o
	LOUCK	Edna	Lloyd	Thorp Finance Corporation	Mortgage 60428	197	3		1 1	तवापन	Pt. SEINE, Sec. 2, TllN, R6E.  Harvestore Structure-Unloader- Steel Floor on	
	LOHR .		Melvin	AgriStor Credit Corp.	Fin.St. 391051	1973		3:00		277	SE <sup>1</sup> / <sub>4</sub> Sec. 36, Ton. Honey Creek  Lot 13, Lubec Meadows Sub., loc. SE <sup>1</sup> / <sub>2</sub> NW <sup>1</sup> / <sub>2</sub> , Sec. 1,  T9N, R6E, Village of Prairie du Sac.	
? ?	LORENZ	Gregory C.	Linda	Farmers & Citizens Bank C	391056	t.Sep. ∥ 1973	4	8:30		424 377 593	Let 44, Plat of 1st Add. to Monument Plantation,	
	LOYSTER, etal	Earl L.		James E. Drake, Sr., etux	WDeed 391516	Sep. 1973	≹ . ∣	8:30		278	Town of Spring Green.	
	LOUIS	Clara Eugenia P.	Victor	Anthony M. Gruber, Jr., e	391608	Sept.	B	3:55 8:30		378	Volume 255 of Mortgages on page 397.	
	LOYSTER	Earl L. Andrea H.		Bernard V. Guedes, etux The First National Bank &		1973				278	Lot 12 Plat of Pineland Lake Add. Town Spring Gree	110
) }	LOMBARD	James Clara D. Donald K		Trust Company of Baraboo  Wisconsin Finance Corpor	Mortgage 391943	19'	73	2:15 7 10:5		278	Pt: $SE_{\mu}^{1}SW_{\mu}^{1}$ Sec. 35-12-6. Pt: $NW_{\mu}^{1}NE_{\mu}^{1}$ Sec. 10, Tl2N, R5E.	
	LOMBARD LOOFBORO, Etal	DOUGIG K	Rita S.	Riverview Boat Line	392107 W. Deed	197	3	8:30	Ιİ	378	An undivided $\frac{1}{2}$ int. in: Pt: $NW_{\frac{1}{4}}^{\frac{1}{4}}NE_{\frac{1}{4}}^{\frac{1}{4}}$ being Pt: Frac. Lot 1, Sec 9, T13N, R6E, City Wisconsin Dells, etc	
	LOGELIN	Donald		Donald X. Logelin, etux	392278	1973	<b>a</b> ∣	8:30	1 1	378	Pt: Lot 4, Plat of Logelin's Add. City Reedsburg.	
(m. m.)	LOEFFLER	Dennis A.	Patricia E		392433 W. Deed	12.	1 .	10:0	1	379	Lot 33 Mourning Dove Add. Lake Redstone Sub.,etc.	
	LOOFBORO, Etal		Rita S.	Riverview Boat Line	393542 W.Deed	Jan.	74 28	8:30		380 249	Undivided 1 Int. in: Pt: Frac. Gov. Lot 1, Sec. 9,	<b>}</b>
,	LOBAUGH 1 (ART)	John P.		The John P. Lobaugh Family Estate(A Trust) 11, etal		1974		1:52	Ιi	380		
		. / /	Maries, 11 Maries, 11		· · · · · · · · · · · · · · · · · · ·							

I.	LOCATE	NAME	BY	REFERENCE	то	KEYTABLE	IN	FRONT	OF	THIS	SECTION

FAULTLESS RECORD INDEX  G F	RANTOR			1. NO. OF INSTRUMENT	DATE C	OF RE	CEPTION		1. BOOK	
SURNAME	GIVEN NAMES A TO K	GIVEN NAMES L TO Z	GRANTEE	1. NO. OF INSTRUMENT 2. KIND OF INSTRUMENT	MONTH	DAY	HOUR O	PART F DAY	2. PAGE	DESCRIPTION OF LANDS
LONETREE	Ann	Samuel	Lawrence Hengel, etal	393829 W. Deed 393938	1974 Feb. 2	20	8:30	AM	380 506 380	Pt: Lots 2, 3, 4, 5, and 6 & incl. $E_{\overline{2}}^{1}$ vacated Dodge St. Blk 76 Vil. Lake Delton.
LOETHER, ETAL		Priscilla	James Raymond Berlin	₩.C.Deed		28	8:30	AM		$NW_{\frac{1}{4}}^{\frac{1}{4}}NE_{\frac{1}{4}}^{\frac{1}{4}}$ Sec. 3, T8N, R5E.
- and the state of	-		Production Credit Associa-		1974				381	Walter 257 of David on David July
LOHR	Doris Ellen	Melvin	tion of Baraboo	Assgn.L.C. 394827	Apr. 1974	16	1:55	PM	474 281	Volume 357 of Deeds on Page 454.
LOMBARD	Clinton		The Reedsburg Bank	Mortgage	Apr.	22	8:30	AM	. 146	Lot 2 Blk 2 Village of North Freedom, wtc.
	Eugenia P.	•	Arthur B. Camelin	394973 W.Deed	1974 Apr. 2		0.17	M/	381 650	Spring Green. Lot 64 Plat of Pineland, North Lake Add. Tn./
LOYSTER, Etal	Earl L.			395141	1974				382	
LOYSTER	Earl L.		Richard L. Ellestad, e	tux W.Deed 395529	May 1974	6	10:53	MA	56 382	Lot 1 Cert. Surv. Vol. 2 Page 188
LOYSTER	Earl L.		Douglas Simmons, etal	WDeed	May 1974	24	8:30	_ AM		Lot 2 Cert. Surv. Vol. 2 P. 192, etc.
LOYSTER	Earl L.		Jerome F. Koczan, etal	395592 W. Deed		29	8:30	АМ		Lot 1 Cert. Surv. Vol. 2 Page 192
			,	395597 W. Deed	1974 May 2	20	10.33	ΔМ	382 441	Iot 2 of a Certified Survey recorded in Vol. 2,
LOYSTER	Earl L.		James A. Vande Hey Baraboo Federal Savings	395695	1974				.282	page 188, Document #394775 of Cert.Surveys.
LOMBARDO, Etal	Frank David		and Loan Association	Mortgage	June	_3 :	10:50	AM	16 382	Plat of Lake Delton, etc.
LOGELIN	Donald X.	Lois M.	Richard H. Stevenson, Jr.,	395759 etux L.Conti	1975 June	_5.	8:30	AM	551	Lot 2 Logelin's Add. City Reedsburg
TOYOTTO EL. 1			Wesley R. Winch, etal	395919	1974 June :	10	10:35	ΔМ	383	Land in Sec. 6, T9N, R6E. Volume 320 on page 563 etc. See Record.
LOYSTER, Etal	Earl L.		westey n. winding eval	395927	1974				383	
LOYSTER	Earl L.	as as not of the artifetical control of the artifetic control of the ar	Howard W. Drescher, etu	x W. Deed 396456	June 1974	.13	8:30	MA	36 282	Pt: $SW_{\mu}^{1}SE_{\mu}^{1}$ Sec. 6, T9N, R6E
LOWERY, Etal		Mary Ellen	Farmers & Merchants Bank	Mortgage	July	11	10:00	MA C	598	Pt: SE <sup>1</sup> <sub>4</sub> SW <sup>1</sup> <sub>4</sub> Sec. 35, Tl2N, R4E
_		, -		396638	197 <sup>4</sup> July	22	8.30	MA	.383 508	Outlot 1, Plat of Logelin's Add. to
LOGELIN	Donald X.	Lois M.	J. C. Puhl Construction, In	396704	1974				. 383	
LOYSTER	Earl L.		Richard L. Schwalbach, e The John P. Lobaugh Famil	tux W. Deed	_July 1974	_25	10:0d	AM	553 383	Lot 2 Cert. Surv. Vol. 2 page 196 of Cert. Surv. Volume 380 of Deeds on pages 350 to 357 incl.
LOBAUGH FAMILY ESTATE	(A TRUST) JOHN	P., By Trust	The John P. Lobaugh Family ees Estate (A Trust)	Term.of Trus	t July	29	8:45	AM	591	Termination of Trust and Notice thereof
			OswaldJ. Keller, etux	396764 W. Deed	1974 July 2	- 1	- 1	ll ll	383 590	Lot 1 Certified Surv. Vol. 2, Page 196 Cert. Surv.
LOYSTER	Earl L.		4	396956	1974				384	
LOYSTER	Earl L.	ı	Thomas C. Halvorsen, et	x W. Deed 396957	Aug. 1974	-7-	8:30	MA	_3_ 384	Lot 4 Cert. Surv. Vol. 2 Page 196 Cert. Sürv.
LOYSTER	Earl L.		Thomas C. Halvorsen, etux		Aug.	7	8:30	AM	4	Lot 3 Cert. Surv. Vol. 2 Page 196 Cert.Surv.
LOFT		Marilyn A.	Richland Center Federal	397099	1974	15	8:30	ΔМ		Lot 1 Cert. Surv. 12 Vol 1 Cert.Surv. P. 12; also Pt: NEuNEL Sec. 18-8-3
And the second s	AND AND AND AN ARROWS HAVE A SECOND HOLD AND A SECOND HOLD AND A SECOND HOLD AND A SECOND HOLD AND A SECOND HOLD AND A SECOND HOLD AND A SECOND HOLD AND A SECOND HOLD AND A SECOND HOLD AND A SECOND HOLD AND A SECOND HOLD AND A SECOND HOLD AND A S	Marjorie E.	-Savings-and-Loan Associat	397285	1974	4		- 1	384	Pt: $SE_{u}^{1}NW_{u}^{1}$ & $NE_{u}^{1}NW_{u}^{1}$ Sec. 34, T12N, R6E
LOSCH	a manufactura de la manufactura personalismo a manufactura de la manufactura del manufactura de la manufactura de la manufactura de la manufactura de la manufactura de la manufactura de la manufactura de la manufactura de la manufactura de la manufactura de la manufactura de la manufactura de la manufactura de la manufactura de la man	William R.	Sauk County	W. Deed			9:35		223 XXXXX	[ · · · · · · · · · · · · · · · · · · ·
XXBAXKHXXXXXXXXXXXXXXXXXXXXXXXXXXXXXXXXX		AND ROLL OF BRIDGHOUSE ON THE AT A MADE BY AN A MADERICAN	AxxoddxXxXVXxixxx		XXXXXXX	OSS	xxexxex	xXX	CXXX <del>2</del> XXX 284	XX XVISXXXXXXXXXXXXXXXXXXXXXXXXXXXXXXXXX
LODGE	Judith A. John A.		The Federal Land Bank of Saint Paul	397707 Mortgage	1974 Sept	.19	2:30	PM.	148	$E_{2}^{1}SE_{4}^{1}NW_{4}^{1}Sec/34$ , T13N, R4E
- Annualities				397708 Satn.	1974 Sept.	10	3.30	ъм	28 <u>4</u> 150	Volume 257 of Mortgageson page 664
LODGE	Iva J.		John Lodge, etal	398041	1074				385	
LOYSTER, Etal	Earl L.		Michael Frangella, etal	Land Contr.	2021			MA	281.	Pt: $SW_{\overline{4}}^{1}$ Sec. 5, T8N, R3E
LONG		Marcella Verne M.	The Reedsburg Bank, Lime Ridge Branch	398259 Mortgage	1974 Oct. 1974	25	8:30	AM.	51.7 284	Pt. NE Swa, Sec. 14-11-3, Town of Washington. Lot 7 & Pt: Lot 8 Blk47 Orig. Plat Vil. Sauk City
LOETHER		Marie A. Ronald W.	Farmers & Citizens Bank	Mortgage 398440 Cons.R.E. Sec. Agmt.			8:30			Pt: $SE_{\frac{1}{4}}SE_{\frac{1}{4}}$ Sec. 9, T9N, R6E
		Konaru_w•		Tosed .	11974	- 1	-		385	CONTROL OF THE STATE OF THE STA
LOPP	Gladys I.		Minnie Hartje	<b>398626</b> 399036	Nov. 1974	18	8:30	AM	<b>556</b> 386	Pt. lots 3 & 4, Blk. 6, Orig. Plat, Village LaValle
LOVESEE, Estate		Minnie	Dorothy E. Munz	Domic.Ltrs.		17	2:30	PM	109 386	Domiciliary Letters-See Record.
LOYSTER	Earl L.		Donald H. Dressler, etu	399361 W. Deed	1975 Jan.	14	8:30	AM	392	Parcel 3 Vol. 2 Cert. Surv. P. 199, etc.
Assistant Assist				399393	1975				386	Dr. Cull Can 5 mgm Dan
LOYSTER, Etal	Earl L. Clara D.	- M	Michael Frangella, etal	W. Deed 399738	Jan. 197	<u>Б</u>	8:30		286	Pt: SW <sup>1</sup> Sec. 5, T8N, R3E
LOMBARD	Donald K.		The Reedsburg Bank	Mortgage		13	8:30	ΑM	108 387	Pt: NW <sup>1</sup> <sub>4</sub> NE <sup>1</sup> <sub>4</sub> Sec. 10, Tl2N, R5E Vil. Spring Green
LOVESEE, Est. by Pe	er.Rep.	Minnie	John A. Baryenbruch, eta	399970 L Per.Rep.I	eed Ma		8:30	AM	136	Lot 5 & Pt: Lot 6 Blk 1 Lesson & Parr's Add./
,,,,,,,,,,,,,,,,,,,,,,,,,,,,,,,,,,,,,,,	The second section of the second section of the second section of the second section s	Trudy J. Neil W.	United States of America armers Home Administration	400315	1975		11:35	l	286	Lot 6 Timber Gate Tn. Delton Sec. 19, T13N, R6E
LOOMIS		MCTT M.	Baraboo Federal Savings	400456	1975				286_	Lot 13 in Lubec Meadows, located in the Vil. of
LORENZ	Gregory C.	Linda Noch T	and Loan Association	Mortgage 400674	Apr. 1975	8	1:37	PM	625 287	Prairie du Sac being Pt:SELNL Sec.1,T9N,R6E. Pt: NELNL; Pt: SELNL; NWL, Sec. 6, T12N, R6E
LOHR		Neah J. Robert A.	Bank of Prairie_du_Sac	Mortgage	Apr.	22	8:30	MA	16	$SW_{\pm}^{1}SE_{\pm}^{1}$ Sec. 31, T13N, R6E.Pt: $SE_{\pm}^{1}SE_{\pm}^{1}$ Sec. 1, T12N,
LOHR	Barbara A. David D.		Walter Lohr, etal	400738 Mortgage	1975 Apr.		10:15	ļ	287	S Lot 6, Blk. 1, J.M. Clifford's Sub. Vill. Prairie
Australization (Strictles Aug. and and Australization (Strictles and Australization and Australization Aug. and Australization (Strictles and Australization Aug. and Australization Aug. and Australization Aug. and Australization Aug. and Australization Aug. and Australization Aug. and Australization Aug. and Australization Aug. and Australization Aug. and Australization Aug. and Australization Aug. and Australization Aug. and Australization Aug. and Australization Aug. and Australization Aug. and Australization Aug. and Australization Aug. and Au	A ANNANCIA MAR AND AND THAT ANNA AND AND ANNA ANNA ANNA ANNA ANNA	A ST P CHARGE TO A COLOR AND A		400800	1975	1	·	İ	l 388	du Sac
LOEB	Harry N.		Stanley Marx Rock Spring	Affidavit s 400870	Apr. 1975	29	8:30	MA	287	Pt: Assessor's Lot 16 Assessor's Plat Vil. Prairie
LOGAN	Jean D.	Robert D.,	r. The Baraboo National Ba	nk Mortgag	e May	1	1:30	PM	166	Lots 29,30,31,32 Blk 6 Unit #1 Dells Manor
	Frank David		Stephen M. Banaszak, etux	400919 W. Deed	1975 May	5	LO:45	AM	388 95	Lot 4 pt; Lot 5 Lake Delton Unit No. 4
	. TIETH DEVIL	1	United States of America Farmers Home Administrati	73137	1975				FILED	Farm and equipsupplies inventory, etc. $S_{\overline{2}}^{1}SE_{\overline{4}}^{1}SE$ $SW_{\overline{4}}^{1}NWSE_{\overline{4}}^{1}$ Sec. 36, Tion, R5E, etc.
_LOMBARDO, Etal			" "ammana yama Administrati	pn rin. St.	May 1		10:50	AM	388	$SW_{\overline{+}}^{-}NWSE_{\overline{+}}^{-}Sec.$ 30, Tion, R7E, etc. $E_{\overline{+}}^{-}NE_{\overline{+}}^{-}SE_{\overline{+}}^{-}$ & $SE_{\overline{+}}^{-}NE_{\overline{+}}^{-}$
	Doris_E.	Melvin_K.	Farmers Home Administrati	401258	1975					
_LOMBARDO, Etal		Melvin_K.	Richard M. Rhey, etal	Affidavit	May	29	8:30	MA	333	Sec. 12, T11N, R7E, Tn. Greenfield
LOMBARDO, Etal	Doris_E.	Melvin K.  Victor		Affidavit 73945 Fin. St.	May 1975 June	29		AM PM	333 FILED	Sec. 12, T11N, R7E, Tn. Greenfield
LOMBARDO, Etal LOHR LOGAN LÒNG	Doris E.  David A.  Carol A.	Victor	Richard M. Rhey, etal Rex R. Hendrickson	Affidavit 73945 Fin. St.	May 1975 June <b>197</b> 5	29 11	4:10	PM	333 FILED	Sec. 12, T11N, R7E, Tn. Greenfield  Furniture-fixtures, etc.
LOMBARDO, Etal LOHR LOGAN	Doris E.  David A.  Carol A.	Victor	Richard M. Rhey, etal  Rex R. Hendrickson	Affidavit 73945 Fin. St. kols98x kraxsvaxx 401860	May 1975 June 1975	29 11 8XXX	4:10 X <b>XXX</b>	PM CANX	333 FILED x388x XX578XX	Sec. 12, T11N, R7E, Tn. Greenfield  Furniture-fixtures, etc.
LOMBARDO, Etal LOHR LOGAN LÒNG	Doris E.  David A.  Carol A.	Victor	Richard M. Rhey, etal Rex R. Hendrickson	Affidavit 73945 Fin. St. kol598x	May 1975 June <b>197</b> 5	29 11 8XXX	4:10	PM CANX	333 FILED x388x xxxxxxx 386 728	Sec. 12, T11N, R7E, Tn. Greenfield  Furniture-fixtures, etc.

FAULTLESS RECORD INDEX				· · · · · · · · · · · · · · · · · · ·	1					(32-1)	
SURNAME	GRANTOR  GIVEN NAMES A TO K	GIVEN NAMES L TO Z	GRANTEE	1. NO. OF INSTRUMENT 2. KIND OF INSTRUMENT	l	DAY	HOUR	т —	1. BOOK 2. PAGE	DESCRIPTION OF LANDS	•
LOGELIN	Donald X.	Lois M. Marjorie	The Reedsburg Bank	402224 Mortgage	1975 July	25	10:00	AM		Pt: NE <sup>1</sup> / <sub>4</sub> SE <sup>1</sup> / <sub>4</sub> Sec.8,T12N,R5E, Town_of_Excelsior.	
LOSCH		William R.	Marion L. Losch, etal	402697 W. Deed	1975 Aug.	22	9:35	AM	390 1	Pt: E2NW4 Sec. 33, Tl2N, R6E, Tn. Baraboo	
LOSCH	dar de 1884 mad Mindae prinse engenisphinghungsversterstersterstersterstersterstersterst	Marjorie William R.	Mathias Braun, etux	402698 W. Deed		22	9:35	AM	390 2	Pt: $NE_{\frac{1}{4}}^{\frac{1}{4}}NW_{\frac{1}{4}}^{\frac{1}{4}}$ Sec. 3, TllN, R6E, Tn. Baraboo	
LOYSTER, etal	Earl L.	,	Frank E. Hill, etal	402743 W.Deed	1975 Aug.	26	8:30	AM	390 39	Lot 26, Plat Monument Plantation, 1st Add. Town Spr	ing Green. etc.
LOSCH		Marjorie E. William R.		402782			8:30 11:05		390 77	tot 26, Plat Monument Plantation, 1st Add. Town Spr $E_{2}^{1}NW_{+}^{1}$ ; Pt: $NE_{+}^{1}SW_{+}^{1}$ ; Pt: $SW_{+}^{1}NE_{+}^{1}$ & $NW_{+}^{1}SE_{+}^{1}$ ; $NE_{+}^{1}NE_{+}^{1}$ ; Pt: $SE_{+}^{1}NE_{+}^{1}$ ; Sec. 33-12-6; w/except, etc.	
LOYSTER, etal	Earl L.	WILLIAM No	Richard C. Nelson, etux	403001 W. Deed	1975 Sep.	9	8:30		390	Lot 63, Plat of Pineland, North Lake Add., Town of Spring Green.	
LOYSTER, etal	Earl L.		Harold H. Chrisop, etux	403149 W.Deed	1975	:	8:30	1	390	Lot 25 Plat Monument Plantation 1st Add. Town Spri	ng Green.
LOBAUGH	John P.	Thelma L.	The Baraboo National Bank	W.Deed 403311 Mortgage	197 Sept	5 <sup>-</sup> 26	3:40	PM	339 289 463	Pt: $NW_{u}^{1}NE_{u}^{1}$ Sec. 36-12-6	
LOYSTER	Earl L.		Joseph Klopack, etux	403466 W. Deed	1975 Oct				390	Lot 2 Cert. Surv. Vol. 2 Cert. Surv. Page 232	
LOYSTER	Earl L.		Roger S. Offerdahl, etux	403494 W.Deed	1975 Oct.	5	8:30		390	Parcel 1, Vol. 2 Certified Surveys, page 199, etc.	
LOYSTER	Earl L.		Howard W. Drescher, etux	403509 W.Deed	1975 Oct.	5			390 592		
				W.Deed 403588	1975 Oct.	1 7	11:25		390	Pt. S <sup>1</sup> <sub>2</sub> SE <sup>1</sup> <sub>4</sub> , Sec. 6-9-6, Town of Prairie du Sac. Lot 1 Certified Survey in Volume 2 of Certified	
LOYSTER	Earl L.		George W. Young, Jr., etux	403889	1975	j	8:3		290		
LOUCK	Edna M.	Lloyd L. Neah J.	Harold E. Machtan United States of America,	Mortgage	Oct.	27	3:05	PM	231 <b>2</b> 90	Pt: ENET Sec. 2, Tlln, R6E Pt. SELSEL, Sec. 1-12-5; Pt. NELWA, pt. SELWA,	
LOHR	· Months manifestation transfer and transfer	Robert A.	Farmers Home Administration		1975 Nov. 197	17	4:07	PM	675 291	NWANEA, Sec. 6-12-6.	
LOUIS, Etal	Clara C.	Victor	Bank of Spring Green	Mortgage		26	2:00	PM		Land in Village of Spring Green-See Record	
LONG	Carol A.	Victor	Beverly A. Glasser	Land Cont.	Dec.	29	<sub>.</sub> 9:20	AM		Pt: Lot 4 Blk 5 City Baraboo Old Plat	
LOYSTER	Earl L.		Town of Prairie du Sac	405011 W. Deed	1975 Dec	30	9:26	AM	124	Parcel Land Volume 2 Cert. Surv. Map 196-Town Road	•
LOYSTER	Earl L.		Larry R. Enerson, etux	405332 W. Deed	1976 Jan.	19	8:30	AM	100 72	Lot 3 Cert. Surv. Vol. 2 page 232	
LOWERY, EST.	George A.		Wayne Lowery	405341 Fin. Jdgmt.	1976 Jan.	19	9:25	AM	100 87	Pt: Assessor's Lot 98 and Assessor's Lot 102 City Reedsburg, being Pt: NW1 Sec. 10, T12N, R4E	
LOYSTER	Earl L.		John C. McKenna, Jr.	405445 W. Deed	1976 Jan.		8:30		100	Undivided ½ int. in Lots 15,16,19,36 Plat of Monument Plantation1st Add. Tn. Spring Green	
LOYSTER	Earl L.		John C. McKenna, Jr.	405446 W. Deed	107	7K	8:30		100	Undivided ½ int. in Pt: SW\(\frac{1}{4}\)SE\(\frac{1}{4}\) Sec. 10, T8N, R3E, Tn. Spring Green	
LOYSTER	Earl L.	a consequent and a cons	John C. McKenna, Jr.	405447 W. Deed			8:30			Undivided ½ int. in Lots 27,28,29,30 Plat of Wismar Forest, Tn. Spring Green	
)K	man esta de sale de la companya de l	Marjorie E. William R.	The Baraboo National Bank	405850	1976	5			100	ENW; Pt: NE; SW; Pt: SW; NE; NW; NW; NE; NE; NE; Pt;	
LOBALIGH	T _ 1 **			406148	197	76			101	SE <sup>1</sup> / <sub>4</sub> NE <sup>1</sup> / <sub>4</sub> Sec. 33-12-6, etc.	
_LOBAUGH	John P.	Thelma L.	The Baraboo National Ban	406489	gt.Mar 1976	5			101		
LOYSTER	Earl L.		Clarence V. Lemanski, et Baraboo Federal Savings	406535	Apr. 197 Apr.	76	9:55		101	Lot 4 Cert. Surv. Vol. 2 Cert. Surv. Page 232 Lot 13 Lubec Meadows Vil. Prairie du Sac being	
LORENZ	Gregory C.	Linda Lois	and Loan Association	Mortgage 407749	11		1:25		871	Pt: $SE_{\frac{1}{4}}^{\frac{1}{4}}NW_{\frac{1}{4}}^{\frac{1}{4}}$ Sec. 1, T9N, R6E $SE_{\frac{1}{4}}^{\frac{1}{4}}SW_{\frac{1}{4}}^{\frac{1}{4}}$ Sec. 16, T1ON, R6E. $NE_{\frac{1}{4}}^{\frac{1}{4}}NE_{\frac{1}{4}}^{\frac{1}{4}}$ ; $NW_{\frac{1}{4}}^{\frac{1}{4}}NE_{\frac{1}{4}}^{\frac{1}{4}}$ Sec. 21	
LOHR		Walter .	David D. Lohr, etux.	Land Contr.			8:30	AM		TION, R6E. $N_{2}^{1}NE_{4}^{1}$ & $N_{2}^{1}NW_{4}^{1}$ Sec. 22, TION, R6E.	
TTOAD	Engage - D	Virginia_M	Frederick J. Blasing, etw		1976 June	4.4	8:30	AM	103 795	Lot 19, Morning Dove Add. Lake Redstone_Sub.	
LOYSTER	Eugenia P. Earl L.	•	Dean L. Faulks, etal .	407892 W. Deed	197 June	9	8:30	MA	103 936	Pt: NE <sup>1</sup> Sec. 4, T8N, R3E	
LOCKE, Estate	Bernice M.		Peter W. Locke App.Tr	408063 ans.Jt.Prop.		:  16	4:20	·PM	104 226	Volume 315 Deeds page 17. Reel 100, Image 907.	
LOYSTER	Earl L.	an annual annualmentura suchitristicipii sii din on wheres se secundore	David L. Wilberg, etux	408595 W. Deed	197 July		8:30	AM		Lot 2 Cert. Surv. 199 Vol. 2 Cert. Surv. Page 199	
LOGELIN	Donald X.	Lois M.	Richard Streich, etux	409530 W. Deed		23	8:30	AM		Lot 1 Plat of Logelin's Add. City Reedsburg	
LOETHER, da/	Earl	Priscilla	Farmers & Citizens Bank	409599 Mortgage	197	<b>7</b> 6	11:00		106		
LONGO	Bethel F.	Rosario J	Baraboo Federal Savings and Loan Association	409692 Mortgage	197	76 I	1:55		106 652	Pt: Lots 2,3,4, Blk 25 Orig. Plat Vil. Sauk City Lot 27 Lubec Meadows FirstAdd. in SE <sup>1</sup> / <sub>4</sub> NW <sup>1</sup> / <sub>4</sub> Sec. 1, T9N, R6E, Vil. Prairie du Sac	
LOPRESTO .	Toomer L.	Martin D.	David E. Gugger	409859 Q.C.Deed	19	176			106	Pt: Lot 3 Blk 5 Titus Add. City Reedsburg	
	Pan Allan D		Frederick J. Blasing, etu	410474	1976 Oct.	-	*		107	Lot 19 Mourning Dove Add. Lake Redstone Sub.	
LLOYD, Est. by Per.	Helen Frank J.		Robert D. Taylor, etux	410531	197	76	3:37		107	The state of the s	
) тимпологияти портого по в подерен и от одно на достуду и услоси да от се от о <del>м</del> естосности се се се се	- the final of functional and the state of t	Tois W	1 (11)	410767	1976				108	Lot 2 Bobwhite Add. Lake Redstone Sub.	
LOGELIN ,	Donald X.	Lois M.	Richard H. Stevenson Jr. 6	411381	0ct. 1976	.	8:30		247 109	Lot 2 Plat of Logelin's Add. City of Reedsburg.  now Vill. of West Barab	
LOOMIS.		Martha Leona	Robert A. Kirchoff, etux	W.Deed 412011	Nov. 1976	22	3:30	PM	249	N≥ lots 11 & 12 Blk. 13Vill. Lyons Town of Baraboo	<b>,</b> /
LOUCK	Edna M.	Lloyd L.	The Baraboo National Bank	413530	Dec.	23  7	3:47	PM	211 112	Pt: Lot 11 Blk. 5 City Baraboo form. Adams	-
LOCH		Virginia M.	Wilbert F. Roesler, e	413816	197	77	2:00		113	Pt: S2SW4SW4 Sec. 6, Tlln, R7E, etc.	
LOMBARD, Est.	Donald .	a santana sarahaniananananananananananananananananana	Clara D. Lombard	Ord.Sum.Set 414188	Apr. 197	5 7	1:32		165 113	Pt: $NW_{\overline{4}}^{1}NE_{\overline{4}}^{1}$ Sec. 10, Tl2N, R5E, Tn. Excelsion	
LOUCK	Edna M.	Lloyd L. Nancy L.	William G. Bletsch, etal	U		25	12:0	7. F		Pt: $SE_{\mu}^{1}NE_{\mu}^{1}$ Sec. 2, TllN, R6E	
LOEHNDORF		Richard D.	The Reedsburg Bank	Mortgage	Apr. 1977	26	9:37	AM	763 114	Lot 3 Goldfinch Add. Lake Redstone Sub.	
LOGELIN	Donald X.	Lois M.	David C. Schmidt, etux	W. Deed 414948	May 1977	16	8:30	AM	527	Lot 3 Logelin's Add. City Reedsburg	
LOBAUGH	Deborah S.	Mark E.	The Baraboo National Bank	Mortgage	May	24	2:20	PM		Pt: Lot 2 Blk 24 City Baraboo form. Adams	
LOMBARD	Clara D.		William Van Wormer	415063 Land Contr	1977 • May	31	8:30	Ам	115 112	Pt: NW <sup>1</sup> <sub>h</sub> NE <sup>1</sup> <sub>h</sub> Sec. 10, Tl2N, R5E	
										, теп, кун	

SURNAME	GIVEN NAMES A TO K	GIVEN NAMES L TO Z	GRANTEE	1. NO. OF INSTRUMENT 2. KIND OF INSTRUMENT	DATE OF F	T 1	PART OF DAY	1. BOOK 2. PAGE	DESCRIPTION OF LANDS
LOUCADO	Arlene L.	William R.	George H. Samuel Jr., etux	415342 W. Deed	1977 June 8	9:30	AM	115 526	Lot 45 Chickadee Add. Lake Redstone Sub.,etc.
LOHR	AND ADDRESS OF THE PARTY OF THE	Neah J. Robert A.	United States of America Farmers Home Administratio	416012 n Mortgage	1977 July '1	3:40	PM		$SE_{\mu}^{1}SE_{\mu}^{1}$ Sec. 1, T12N, R5E w/except. Pt: $NE_{\mu}^{1}NW_{\mu}^{1}$ ; Pt: $SE_{\mu}^{1}NW_{\mu}^{1}$ ; $NW_{\mu}^{1}NE_{\mu}^{1}$ Sec. 6, T12N, R6E
LOUGHNEY, Estate by/	Personal Repr	resentative	Tim I. Berube	416445 P.R.Deed	1977 July 21	9:45	ам	117 299	Pt. lot 1 blk. 1 City of Reedsburg.
andre and the state of the stat	a state of reference and refer	Dohout D	The Provident Savings and Loan Association	416611 Mortgage	1977 July 28			117 589	Lot 37 "The Windings" in Gov. Lot 2 Sec. 25, TION, R6E, Tn. Prairie du Sac
LOCHNER	Jean C.	Robert B.		416690	1977			117	
LOWERY	Irma	Wayne G. Sandra A.	Farmers & Merchants Bank	C.R.E.S.Ag 416874	t. Aug. 1	8:30	MA	706 118	Lot 8 Seymour's Add. City Reedsburg
LOWNIK		Leo P.	Dale A. Thomas, etux	Satn.	Aug. 8	17:15	AM.	118	Reel 115, Image 417.
LONGSETH	John M.	Pamela C.	State of Wisconsin, Department of Veterans Affairs	Mortgage	Aug. 26	8:30	АМ	667	Lot 14 Fairview Terrace Add. Vil. Spring Grean
LOMBARD	Ellen Clinton		The Reedsburg Bank	417721 C.R.E.S.Agt	1977 . Sep. 12	8:30	AM	119 245	Lot 2 Blk 2 Vil. North Freedom, etc.
LOGAN	Jean D.	Robert D.,Sr.	The Baraboo National Bank	417892 C.R.E.S.Agt		8:30	AM.		Lots 29 thru 32 incl Blk 6 unit 1 Dells Manor
LOVELL	Eldoris		Eldoris Lovell	418340 Affidavit	1977 Oct. 4	8:30	AM	120 187	Pt. $SW_{1}^{1}NE_{1}^{1}$ , Sec. 1-9-6.
LOVELL .	Eldoris	Lawrence E.	Kevin G. Lenartz, etux	418341 W.Deed	1977			120 188	Pt. $SW_{\overline{u}}^{1}NE_{\overline{u}}^{1}$ , Sec. 1-9-6.
FOARTIT .	EIGOFIS	hawrence h.	Nevill G. heliarcz, ecax	418511	1977	8:30		120	Lot 50 lst Add. Lubec Meadows Vil. Prairie du Sa
LOVELL	Eldoris	Lawrence_E.	_Farmers_&_Citizens_Bank	Mortgage 418865	_0ct11 1977	2:30	PM	429 120	in SW4NW4 Sec. 1, T9N, R6E
LOGELIN	Donald X.	Lois M.	Harold J. VanDuser, etux	W.Deed	Oct. 26_	8:12	AM _	924	Lot 4 Logelin Add. City of Reedsburg.
LOVE	Janene John V.		Vincent O. Love, etux	419258 W. Deed	1977 Nov. 9	10:15	AM	121 555	Pt: Gov. Lots 1 & 2 Sec. 35, T13N, R7E, Tn. Fair:
LOWERY	Irma	Wayne G.	Patrick J. Anderson, etux	419307 W.Deed	1977 Nov. 14	8.10	ΔМ	121 629	Lot 8 Seymour's Add. City of Reedsburg.
		wayne G.		419502	1977			121	
LOBAUGH	John P.		John Erickson	Affidavit 419790	Nov1	B_3:40	_ PM	886 122	Affidavit - See Record
LOOMIS, Est.	**************************************	_Pearl_C	Marvin L. Loomis	Ord.Sum.Set 419949	Dec. 5	9:15	AM	347	Pt: Lot 10 Blk 13 Vil. Lyons now Vil. West Barab
LOESER, Estate	Johannah Kat	herine	Robert Albert Loeser, etal	Fin.Jdgmt.	Dec. 13	8:30	AM_	570	Land in Sec. 19-9-6, See Record.
LOGELIN	Donald X.	Lois M.	The Reedsburg Bank	420536 Mortgage	1978 Jan. 12	10:00	AM	123 491	Pt. $NE_{4}^{1}SE_{4}^{1}$ , Sec. 8-12-5 Town of Excelsion.
LODGE .	Judith A. John A.	·	The Federal Land Bank of Saint Paul	420651 Mortgage	1978   Jan. 19	2:07	PM	123 646	$E_{2}^{1}SE_{L}^{1}NW_{L}^{1}$ , Sec. 34-13-4.
LOBAUGH	John P.	Thelma L.	Arnold J. Utzinger	420859 Land Contr.	1978			123	Undivided one-half int. in: Pt: NWHNEH Sec. 36, T12N, R6E, City Baraboo
Annual and a simple of the second find the second and an angular physicist deliberation of the second and the s	Elaine E.	e regarquequequesamentem manion a the tor our al-oblituation of managage of	Farmers & Citizens Bank	420932 Mortgage	1978 Feb. 2	1:05		124	Pt: Gov. Lot 8 Sec. 19, TlON, R7E,
LOCHNER	Jerome V.	T AMERICAN METABOLISMAN AND AND AND AND AND AND AND AND AND A		421207	1978 Feb. 17	1			7 AM AND THE STATE OF THE STATE
LONGLEY	Dale M. Elaine E.	Mary Ann	Farmers & Merchants Bank	Mortgage 421235	1978	11:30	AM (	124	Lot 10 Conlin's ASub. City Reedsburg  Lots 5 and 6 and Pt: Lots 3 and 4 Block 42
LOCHNER	Jerome V.	Marjorie E.	Farmers & Citizens Bank	Mortgage 421287	Feb. 20	8:30	AM	592 124	Orig. Plat Vil. Sauk City
LOSCH		William R.	The Baraboo National Bar	k C.R.E.S.A	t. Feb. 2	1 2:29	PM	668	Pt: $NE_{\frac{1}{4}}^{1}NW_{\frac{1}{4}}^{1}$ Sec. 3, TllN, R6E, etc.
LOCHNER	Dennis	Sharon	Farmers & Citizens Bank	421535 Mortgage	1978 Mar. 3	2:46	PM	125 67	Lot 6 Country Side Sub. Vil. Sauk City
LOBAUGH	John P.	Thelma L.	Arnold J. Utzinger	421538 W. Deed	1978 Mar. 3	2:46	PM	125 74	Undivided one-half int.: Pt: NWHNEH Sec. 36, T12N, R6E, City Baraboo
LOBAUGH, Etal	John P.	Thelma L.	S.C. Dental Associates of Barab	421539	1978 Mar. 3	2:46	PM	125 75	Pt: NWuNEu Sec. 36, Tl2N, R6E, City Baraboo
atherines to representativativational of a sea discovered province little-situation and the communicativativation of	a mare reconstructures des automorpes des reconstructions de l'automorpes de l'	A AMERICA CARREST AND THE PROPERTY AND A STATE OF THE PARTY CARREST AND A STATE OF THE PARTY CARRES		421829	1978			125	1 1 1 1 1 1 1 1 1 1 1 1 1 1 1 1 1 1 1
LOESER	- жет-чений мененунгинді мұндыңдарын айчені летентелері, қатаны же ме	Russell M.	_Alberta_LHildebrandt_	0.C.Deed 421830	1978	8:30		465 125	23% Pt: Sec. 19, T9N, R6E - see record
LOESER		Robert Albert	Alberta L. Hildebrandt	Q.C.Deed 422064	Mar. 16	8:30 A	M	466 125	3% Pt: Sec. 19, T9N, R6E - see record
OOMIS	Forest L.	Marjorie A.	The Baraboo National Bank	Mortgage 422102	Mar. 27	2:45	PM	795 125	Lot 6 Blk 11 Vil. West Baraboo form. Lyons
LOGELIN	Donald X.	Lois M.	Arthur F. Cady	W.Deed	Mar. 30_	8:30	AM.	847	Lot 5 Logelin Add. City of Reedsburg.
LONG	Carol	Victor	Robert W. Pikel	422397 Land Cont	1978 r. Apr. 1	2 8:45	AM	126 451	Pt: Lot 4 Blk 5 City Baraboo Old Plat
I PARAMENTE I NOR O PROBLEMENTA REPUBLICA DEL PROPRIO	Bonnie J. Kenneth L.		First Federal Savings and Loan Association of Madis	422528	1978	10:30		126	Pt: $NW_{\mu}^{1}NW_{\mu}^{1}SE_{\mu}^{1}$ Sec. 15, TlON, R5E
LOETHER		T - 1 - 36	The second secon	422515	1978			126	
LOGELIN	Donald X.	Lois M. Marcella	William E. Streicher, etux	422498	Apr. 17	9:45	AM	126	Lot 7 Logelin Add. City Reedsburg
<b>LONG</b>	· restrictivospolations traditificantelesanos, reportes 20, 40 III II el 15 III	Vern M.	The Reedsburg Bank	C.R.E.S.Ag 422825	t. Apr. 1 1978	7 8:30	AM	586 127	Pt: $NE_{\mu}^{1}SW_{\mu}^{1}$ Sec. 14, TllN, R3E, Tn. Washington
LOGELIN	Donald X.	Lois M.	Timothy A. Moe, etux	W. Deed	May   1	8:15	AM	100	Lot 6 Logelin Add. City Reedsburg
LOGAN	Jean D	Robert D.,Sr	The Baraboo National Bank Rock Springs	422954 Mortgage	1978 May 4	10:40	AM		Lots 29 thru 32 Hock 6 Unit 1 Dells Manor
LOOYE	Ethel M. Adrian		Ethel M. Looye	422936 W. Deed	1978 May 4	8:30	AM	127 287	$SW_{4}^{1}NE_{4}^{1}$ ; $NE_{4}^{1}SE_{4}^{1}$ w/except. Sec. 10, T13N, R3E, e/c
LOVE	Janene John V.	AND THE PROPERTY AND THE PROPERTY OF THE PROPERTY AND THE THE THE THE THE THE THE THE THE THE	Vincent O. Love, etux	423014 W. Deed	1978 May 5	3:25		127	Pt: Gov. Lot 1 & 2 Sec. 35, T13N, R7E Tn. Fairfield
				423063	1978		_	127	Undivided $\frac{1}{2}$ Int. in: Pt: $NW_{\frac{1}{4}NE_{\frac{1}{4}}}^{\frac{1}{4}}$ Sec. 36-12-6
LOBAUGH	John P.	Thelma L.	Arnold J. Utzinger Dental Associates	W. Deed 423064	May 8			127	
LOBAUGH, Etal	John P.	Thelma L.	of Baraboo, S.C.	W. Deed 423213	May 8 1978	1:25		469 127	Pt: $NW_{\mu}^{1}NE_{\mu}^{1}$ Sec. 36-12-6
LOOMIS	Charlotte	J. Lillie V.	Gordon N. Karstetter, etux	W. Deed 423877	May 15 1978	11:50	MAC		Pt: Lot 11 Blk 1 Plat of Litchfield City Baraboo
		Neil E.	Evelyn J. Screnock	W. Deed 424086	June 8	12:5	PM		Pt: Lots 1 & 2 Blk 11 City Baraboo form. Adams
LONG					11 . 4. ** * * * * *		- 11		
LONG	Edna M.	Lloyd L.	Edward R. Pike, etal	Agmt.	June 16	3: 55	PM	158	Pt: ENET Sec. 2, TIIN, Ros. Reel 113 Image 707 Volume 290 page 231
ACCIDIONATION E TO P 10 TOTAL PROGRAMMENTAL PROGRAMMENT ACCIDITATION FOR EACH POR A SERVICE CONTRACTOR OF SERV	Edna M.  Jocelynn J.	Lloyd L. William C.	Edward R. Pike, etal  Baraboo Federal Savings and Loan Association	N .				158 130	



	GRANTOR		GRANTEE	1. NO. OF INSTRUMENT	DATE OF RECEPTION	1. BOOK	DESCRIPTION OF LANDS
SURNAME	GIVEN NAMES A TO K	GIVEN NAMES L TO Z		2. KIND OF INSTRUMENT	MONTH DAY HOUR PART	2. PAGE	
LOUCK	Edna M.	Lloyd L.	Pacific Finance Loans	425324 Mortgage	1978 Aug. 4 8:30 AM	130 930	Pt: Lotll Block 5 City Baraboo form. Adams
as a data and pearly year. A is an increase and increase an increase and increase a	· · · · · · · · · · · · · · · · · · ·		Commodity Credit Corp.	99074	1978	FILED	
LOHR		Melvin	Sauk County ASCS Baraboo Federal Savings	Fin. St. 425579	Aug. 8 11:15 A	131	Silo, etc. $SW_{\frac{1}{4}}SE_{\frac{1}{4}}$ Sec. 36, TlON, R5E, Tn Honey Creek Lot 1 Cert. Surv. 780 Vol. 4 Page 780 in $SW_{\frac{1}{4}}SW_{\frac{1}{4}}$
ONG, Etal		Mary Dell M.	and Loan Association	Mortgage	Aug. 14 3:23 PM	353_	Sec. 24, Tl2N, R5E
LOCY		Mary Jean Thomas J.	Farmers & Merchants Bank	425602 Mortgage	1978 Aug. 15 9:30 AM 1978	131 380	Cert. Surv. Map 422 Vol. 2 Page 422 w/except. being Pt: SELSW Sec. 21-12-4, Tn. Reedsburg
LOY	Ellen Frederick	· ·	Arthur A. Pape, etux	425626 W. Deed	1978 Aug. 16 9:45 AM	131	Pt: Lot 8 and Lot 7 Blk. 49 Orig. Plat Vil. Sauk City
	110401104	Marjorie E.	Arthar A. Tape, cour.	426648	1978	133	Lot 1 C.S. No. 248 rec. Vol. 2, page 248. Lot 1 C.S.
LOSCH	Ellen	William R.	Duane D. Hanusa, etux	Land_Cont. 427113	Sep. 26 3:45 PM	10	Lot 1 C.S. No. 248 rec. Vol. 2, page 248. Lot 1 C.S. No. 716 rec. Vol. 3, page 716 loc. NE <sup>1</sup> / <sub>4</sub> NW <sup>1</sup> / <sub>4</sub> , 3-11-6 Tn. B
·	Frederick		Farmers & Citizens Bank	Mortgage	Oct. 18 1:42 F	705 N	Lots 7 & 8 Blk 16 Turner & Grubb's Add. Vil. Sauk City
OFGREN	Bonnie Joy	Richard G.	Burlington Marine Bank	427435 Mortgage	1978 Nov. 1 10:00 AM		Lot 26 Mourning Dove Add. Lake Redstone Sub. etc.
OOFBORO, Etal		Rita S.	Riverview Boat Line	428125 W. Deed	1978 Nov. 28 8:30 AM	135 374	Undivided \frac{1}{2} Int. in: Frac. Lot 1 Sec. 9, T13N, R6E, City Wis. Dells
or bono, Etal		(Delmore)	KIVETVIEW DOA'D DITTE	428617	1978	136	The state of the s
OOMIS	<u> </u>	Sandra L.	The Reedsburg Bank	Mortgage 428929	Dec. 19 9:30 AM	1 275 136	Lot 4 Blk 20 Plat of Norris now Vil. Lake Delton, etc.
OFGREN	Kurt	Susan R.	Capitol Marine Bank	Mortgage	1979 Jan 5 10:30 Al	- <b>41</b>	Lot 38 Chickadee Add. Lake Redstone Sub., etc.
LOYSTER	Earl L.	•	Howard Haralson, etux	429718 Land Contr.	1979 Feb. 19 8:30 A	137 4 937	Pt: SELSEL Sec. 10, T8N, R3E; Tn. Spring Green
				430279	1979	138	
LOKAY, Est.	Delma	A MARTIN THE SAME HARROW, IN CONTROL THE SAME HARROW, IN CONTROL THE SAME HARROW, IN CONTROL THE SAME HARROW,	Laurel Lynn Lokay Allen, eta)	430280	Mar. 21   1:37   Pi		Pt: Lot 15 Camp Lake Tn. Merimac
LOKAY	Joseph		Laurel Lynn Lokay Allen	Q.C.Deed 430281	Mar. 21 1:37 PM	138 833 138	Pt: Lot 15 Camp Lake Tn. Merrimac
LOKAY		Laurel Lynn 1/3	Laurel Lynn Allen, etal	Q.C.Deed	1979 Mar. 21 1:37 PM		Pt: Lot 15 Camp Lake Tn. Merrimac
LOEDING	Christine Dennis		Northwest Indian	430616	1979	139	Pt: Gov. Lot 3 Sec. 4, Tl3N, R6E, Tn. Delton
`∩ĒጥŦ <i>i</i> //Ġ	Deimits	THE STREET OF THE STREET	Trading Post, Inc.	Q.C.Deed 430634	Apr. 5 8:30 AM	139	
OYSTER	Earl L.	to the hard strategy to proceed per too trace or the or given any harmonical property designation	James D. Gaulke, etux. First Federal Savings and	W.Deed 431578	Apr. 6 8:30 AM		Lot 24 Plat of Monument Plantation 1st Add.
OBAUGH	Debroah S.	Dr. Mark E.	Loan Association of Madiso	n Mortgage	May 17 9:45 AM	764	Lots 2 & 3 Birnam Woods loc. $NE_{\mu}^{1}SW_{\mu}^{1}$ , Sec.
LOHR	Doris E.	Melvin K.	United States of America Farmers_Home_Administration	431971	1979 June 1 2:08 PM	141	Pt. $NE_{\frac{1}{4}}^{1}NW_{\frac{1}{4}}^{1}$ , Sec. 3-10-5. Pt. $SE_{\frac{1}{4}}^{1}$ , Sec. 36-10-5. $SE_{\frac{1}{4}}^{1}SW_{\frac{1}{4}}^{1}$ , Sec. 31-10-6, e.g.
	Clinton	Me I v III II •	· ·	432410	1979	142	II
LOMBARD	Ellen Elaine E.		The Reedsburg Bank	C.R.E.S.Agt 432563	1979	142	Pt. lot 3 and lots 4,5,6, blk. 42 Orig. Plat
LOCHNER	Jerome V.	A ME OF MANY IN CONTROL OF SECURIOR OF SECURIOR	Farmers & Citizens Bank	. Mortgage 432615	June 27 9:45 Al	4 372 142	Vil. Sauk City
LONIELLO		Nicholas J.	Perma Coatings, Inc.	Affidavit	June 29 8:30 A	II	Pt: SW <sup>1</sup> NE <sup>1</sup> Sec. 36, Tl2N, R6E
LOEDING	Christine Dennis		Bank of Wisconsin Dells	433745 Mortgage	1979 Aug. 16 10:50 AM	144	Pt. Gov't. lot 3, Sec. 4, Tl3n, R6E, Town Delton.
III II 7	A TOTAL CONTROL OF THE PROPERTY OF THE PROPERT	T 2 - 3 - A	Western Federal Savings	433847	1979	144	
LONEY	David F.	Linda A.	and Loan Association	Mortgage 433843	Aug. 21 10:30 At	4 557 144	Pt. Blk 6 Mott's First Add. City Reedsburg Undivided one-half int. in Pt. Gov. Lots 1 & 2
LOVE .		. Vincent O.	Yvonne C. Love	W. Deed.	Aug 21 10:20 Al	1 553 144	Sec. 35, T13N, R7E, Tn. Fairfield
LOVE		Yvonne C. Vincent O.	John V. Love	433844 W. Deed	1979 Aug. 21 10:20 AM	554	Lots 1 & 2 Cert. Surv. 801 Vol. 4 Page 801
·	^	Neah	General Telephone	434223	1979	145	Di aplazil a (i miov par miov par miov
LOHR		Robert A.	Company of Wisconsin	Easement 434249	Sep. 7 12:20 PM	145	Pt. $SE_{\mu}^{1}NW_{\mu}^{1}$ , Sec. 6, Tl2N, R6E Town Delton.
LORENZ	Gregory C.	Linda	Farmers & Citizens Bank	434373	Sep. 10 8:30 AM	215 145	Lot 13 Lubec Meadows Vill. Prairie du Sac.
LORENZ	Gregory C.	Linda	Farmers & Citizens Bank	Mortgage	Sep. 14 8:30 AM	406	Lot 13 Lubec Meadows_Vill. Prairie du Sac
LONCKI	Henry S.	Margaret A,	The Baraboo National Bank	434466 Mortgage	1979 Sep. 18 12:55 PM	145 547	Pt. SELSWL, Sec. 4, Tl2N, R7E Town Fairfield.
ODALIGII		Mark E.	Howhout A Cougles In at	434782	1979	146	Management and the second and the se
OBAUGH .	Deborah S.	Metr E.	Herbert A. Garske, Jr, et	W.Deed434827	Oct. 2 10:00 AM	54 146	Pt. lot 2 Blk. 24 City Baraboo form. Adams.
LOUCK	Edna_M.	Lloyd L.	Pacific Finance Loans	Mortgage	Oct. 4 8:30 AM	120	Pt. lot 11 Blk. 5 City Baraboo form. Adams.
LOPER	Charles C.	Wilma	The Reedsburg Bank .	435202 R.E.S.Agt.	1979 Oct. 22 8:30 AM	143 690	$W_{2}^{1}SE_{\mu}^{1};SE_{\mu}^{1}SE_{\mu}^{1};$ Pt. $NE_{\mu}^{1}SE_{\mu}^{1}$ Sec. 3, Tl2N, R3E Lot 1 Cert. Surv. 248 Vol. 2 Page 248 in $NE_{\mu}^{1}NW_{\mu}^{1}$
LOSCH		Marjorie E. William R.	Duane D.Hanusa, etux	435211 W. Deed	1979 Oct. 22 10:30 A	146	Lot 1 Cert. Surv. 248 Vol. 2 Page 248 in NE LINW L
NOLIMITATI PROPENIE IL INTERNATIONALI INTERNATIONALI IL PROPENIE PROPERIO ANALI INTERNATIONALI IL PROPERIO ANA	A CANADA	Trudy J.		435397	979	147	Sec. 3, TllN, R6E, Tn. Baraboo, etc.
LOOMIS		Neil W.	William C. Adair, etux	W. Deed	Oct. 30 3:00 P		Lots 5 & 6 Timber Gate Tn. Delton
LONEY, etal	David F.	Linda A.	Robert Scott, etal	435556 Agreement	1979	147 273 147	Land in Blk. 6 Mott's 1st Add. City Reedsburg.  Land in Blk. 4 Titus' Add. & Blk. 6 Mott's Add. See Rec
LOMBARD	James M	- a a all and a 12 th communication constitute	Earl K Wichern	435770 W Deed	1979 Nov 19 9:30 AM	588	Lot 1 Cert Surv 548 Vol 3 Page 548 in SE <sup>1</sup> <sub>4</sub> SW <sup>1</sup> <sub>4</sub> Sec 25-12-6 City & Town of Baraboo
. II NO 2 EE NOV NI 2 MET E ANGLES PROPERTIES AND THE ENGLISH STANDARD COMMUNICATION C	Andrea H.	TOUR PROBABILITIES THE BUTCH PROPERTY SHOULD A SHOULD A MAKE SHOULD SHOULD SEE THE	The First National Bank & Trust Co of Baraboo	435894	1979	147	
LOMBARD	James	W Mr. AM MANY, AND DESIGNATION AND DESIGNATION OF THE CONTRACT	& Trust Co of Baraboo	Mortgage		. 11	Pt SE <sup>1</sup> / <sub>4</sub> SW <sup>1</sup> / <sub>4</sub> Sec 35-12-6 Lot 1 Cert Surv 985 Vol <sup>1</sup> / <sub>4</sub> Cert Surv Page 985 in
LOWE, Etal	many com as at all anticomposes of rise on room of Addition-Confession-Confes	Mary	Robert J Supernaw, etux	435915 W Deed	1979 Nov 23 11:40 AM	. II	$W_2^{\perp}SE_4^{\perp}$ Sec 23-11-7 Tn Merrimac
OCY		Mary Jean Thomas J.	Farmers and Merchants Bank	435979 R.E.Sec.Agt	1979	147 935	Certified Survey Map No. 422 rec. Vol. 2, page 422 loc. SEUSWU, Sec. 21-12-4 Town Reedsburg.
	Judith A	A COMPLETE OF	The Federal Land Bank	1136203	1070	11,8	
ODGE	John A	. O H MINISTER METERS	of Saint Paul	Mortgage 436282	Dec 10 9:55 AM	363 148	$E_2^1SE_4^1NW_4^1$ Sec 34 T13N R4E Lots 9 & 10 Peaceful Acres Sub in $NW_4^1SW_4^1$ Sec 9
OHRY, Est	Alvin W	to 19 to to to to the control of the	Elizabeth M Lohry	Certn Term	Dec 13 4:25 PM	472 148	T12N R6E In Delton & Lot 26 First Add Happy Acres Sub
OURIM		Timothy E	IDL Mortgages Corporation	436321 Mortgage	Dec 17 2:10 P	528	Lot 2 Cert Surv 719 Vol 3 Page 719 in NE <sup>1</sup> <sub>4</sub> NW <sup>1</sup> <sub>4</sub> Sec 18 T12N R4E Tn Reedsburg
LOURIM, Etal		Timothy E	Lawrence R Blackwell, etal	436364	1979 Dec 20 8:30 AM	148	Lots 1 & 2 Cert Surv 719 Volume 376 on page 596 & Reel 136 Image 813
and the same of th		TAMOULY E		436365	1979	148	Lot 2 Cert Surv 719 in NELNWL Sec 18 T12N R4E
LOURIM, Etal		Timothy E	Lawrence R Blackwell, etal	Agmt 436399	Dec 20 8:30 AM	591	Vol 376 on page 596 & Reel 136 Image 813
OCHNER, Etal	Jerome V		Village of Sauk City	Esmt	Dec 21 8:30 A	148 636	981 Vol 4 Page 981 & 982
Minimis noor				436538	1979 Dec 31 4:15 PM	Harris	Pt $NW_{\downarrow}^{1}NW_{\downarrow}^{1}$ Sec 33, Tl3N, $R_{0}$

DO LOCATE NAME BY REFERENCE TO KEYTABLE IN FRONT	OF THIS SECTION.
--	------------------

FAULTLESS RECORD INDEX	GRANTOR				DATE	OF F	RECEPTIO	<sub>N</sub> T		
SURNAME	GIVEN NAMES A TO K	GIVEN NAMES L TO Z	GRANTEE	1. NO. OF INSTRUMENT 2. KIND OF INSTRUMENT	l— <u>·</u> —	DAY	HOUR	PART OF DAY	1. BOOK 2. PAGE	DESCRIPTION OF LANDS
LOHR		aleri n	Commodity Credit Corp Sauk County ASCS	106867 Fin St	1980 Jan	),	1:25	DM	FILED	Drying Bin, etc NW4SE4 Sec 36 T10N R5E Tn Honey C
		Lois	David D. Lohr, etux	II	1980	16			149 243	Volume 287 of Mortgages on page 69.
COHR		Walter Marjorie E William R		437391	1980		8:30		150	
OSCH		Rachel	Sauk County	W Deed 437389	1980	22	10:3		150	Pt NE L Sec 34 Tl2N R6E Vil West Baraboo
OSCH	Christine	Marion C	William R Losch, etux	Q C Deed 437546	Feb 1980	22	10:3	D AM	363 150	Pt NE <sup>1</sup> <sub>4</sub> NW <sup>1</sup> <sub>4</sub> Sec 3 <sup>1</sup> 4 Tl2N R6E Vil West Baraboo
OEDING	Dennis		Bank of Wisconsin Dells	Mortgage 438127	Mar 1980	3	11:30	MA ¢	579 151	Pt Gov Lot 3 Sec 4T13N R6E Tn Delton
LOUCK	Edna M	Lloyd L	Thorp Finance Corp	Mortgage	Apr X980	3_	8:30	AM	490	Pt. Lot 11 Blk 5 City Baraboo form. Adams
REXEX	XXXXXXXXX	KXXXXXXXXX	XXXXXXXXXXXXXXXXXXXXXXXXXXXXXXXXXXXXXXX	WXXXXXX 438272	<b>XXX</b> X	XX	20 X X X X	XX	XXX X 848 151	EKXXKRKXXXXXXXXXXXXXXXXXXXXXXXXXXXXXXXX
LOOMIS	Forest L	Marjorie_A	Randy L Webster, etux	L Contr	Apr 1980	14	1:30	PM	712	Lot 6,Blk 11, Vil West Baraboo, form Lyons
LODGE	Judith A. John A.		Paul P. Demler, etux	438353 W. Deed	Apr. 1980	17	2:25	PM		Lot 2 Cert. Surv 1035 Im $SE_{4}^{1}NW_{4}^{1}$ Sec 34-13-4
LOSCH		Marjorie E. William R.	The Baraboo National Bank		Apr.	24	9:00	MA	152 74	Reel 119 Image 229
OSCH		Marjorie E. William R.	The Baraboo National Bank	438460 RES Agt	1980 Apr	24	9:00		152 75	Pt. NEuNwu Sec 3, TllN, R6E
LOSCH		Marjorie E. William R.	Sauk County Farmers Union Cooperative Supply Company	438896 Assign.L.	1980 . May		2:40	PM	152 784	Reel 123 Image 147
LODGE	Judith A. John A.		The Federal Land	439089 Ream. Agmt.	1980		1:35		153 144	Reel 148 Image 363
		a		439112	1980	ļ			153	THE PART OF THE PA
LOBITZ, Etal	Heinz Christine	Sabine H.	Angelo D. Crisafulli	Land Contr 439448	1980		10:0		153	
LOEDING	Dennis		Thorp Finance Corporation	Mortgage 439617	June 1980	-	8:3	Ф АМ	153	pt. Gov. Lot 3 Sec. 4, Tl3N, R6E, Tn. Delton
LOWELL, Etal	Florence	an are business a arm and dissentantiness remainstrational mission or an extension of the second	Florence Lowell, etal	Q.C.Deed 439707	July 1980	y_3_	8:15	AM	900 154	Pt. $SE_{4}^{1}SW_{4}^{1}$ Sec 25-12-6 $W_{2}^{1}SE_{4}^{1}$ ; $E_{2}^{1}SW_{4}^{1}$ Sec 32, TlON, $R^{1}E$ ; $E_{2}^{1}SW_{4}^{1}NE_{4}^{1}$ &
LOMASNEY	Gerald M.	Magdalene: M.	Gerald M. Lomasney, etux	Q.C.Deed 440069	July 1980	99.	8:30	AM	101	$NW_{\overline{4}}^{1}SE_{\overline{4}}^{1}$ Sec 25, TlON, R3E Lots 2 & 3 Birnam Woods in $NE_{\overline{4}}^{1}SW_{\overline{4}}^{1}$ Sec 26, Tl2N,
LOBAUGH	Deborah S.	Mark E. Marion C. Ra	The Baraboo National Bank	C.R.E.S.Ag	July	<b>y</b> 30	10:3	MA	604	R6E Tn. Baraboo, etc.
LOSCH		Marjorie E. William R.	The Federal Land Bank of Saint Paul	440590 Mortgage		_26	12:30	PM	464	Pt $NE_{\downarrow}^{1}NW_{\downarrow}^{1}$ Sec 3,Tlln,R6E; pt $SE_{\downarrow}^{1}SW_{\downarrow}^{1}$ , pt $SW_{\downarrow}^{1}SE_{\downarrow}^{1}$ , SE $_{\downarrow}^{1}SE_{\downarrow}^{1}$ Sec 28, pt $NE_{\downarrow}^{1}NE_{\downarrow}^{1}$ , pt $SE_{\downarrow}^{1}NE_{\downarrow}^{1}$ Sec 33-12-6
LOVE	John V.		The Bank of Laramie	440762 Mortgage	1980 Sep.	_3_	8:00	AM		Lots 1 & 2 Certified Survey No. 801, rec. Vol. 4, page 801.
LOSCH		Marjorie E. William R.	Miriam Barnhart	440940 Assign.L.	1980 • Sep	11	10:0	MA Q	156 157	Reel 123 Image 147
LOUIS	Barbara A. Joseph F.		Bank of Spring Green	441185 Mortgage	1980 Sep	25	8:30	AM	156 511	Pt. $NE_{u}^{1}SE_{u}^{1}$ Sec 12, T8N, R3E
LOWE, Etal		Mary Ellen	etal Boardwalk Construction, Li	441257	1980 Sept		9:45		156 623	
	Donald T	A MANAGEMENT AND ADDRESS OF THE COLUMN TWO COLUMNS OF THE COLUMN T		441486	1980				_157_ 20	
LONEY	David F.	. I sign. sittly militaring allered villabellities distribution and an anamer.	Linda A. Loney	Q.C.Deed 441512	0ct.		1:05		157	Pt. Blk. 6 Mott's lst_AddCity Reedsburg
LOHRY	Elizabeth M.		Clarence Kurth, etux	W.Deed 441854	0ct.	,	3:45		157	Lot 9 Peaceful Acres Sub., NW SW , Sec. 9-12-6 Lot 1 Cert. Surv. Vol 2 Page 188 Tn. Prairie du
LOYSTER	Earl L.		Richard L. Ellestad, etal	Affidavit 442415	0ct.	~ 1000	10:4	+5A)	1 619	Pt. $SE_{4}^{1}SE_{4}^{1}$ Sec 6-9-6. Vol. 382 Page 56 Lots 7 & 8 & 9 Blk. 13 Vill. West Baraboo form
OOMIS		Marvin L.	Michael L. Holverson, etu		Nov. 1980	25	.3:50	.PM	700	Lyons. Pt. SW中医士, Sec. 34, Tl2N, R6E West Bary Wasser; Easw中 Sec 32, Tl0N, R4E; Easw中 Nutser; NW中 Sec 32, Tl0N, R4E; Easw中 Nutser; NW中 Sec 32, Tl0N, R4E; Easw中 Nutser; NW中 Sec 32, Tl0N, R4E; Easw中 Nutser; NW中 Sec 32, Tl0N, R4E; Easw中 Nutser; NW中 Sec 32, Tl0N, R4E; Easw中 Nutser; NW中 Sec 32, Tl0N, R4E; Easw中 Nutser; N
LOMASNEY	Gerald M.	Marie A.	Magdalene M. Lomasney	Rel.Gift Ta 442790		9	8:30	AM_	79 159	Sec 25, TION, R3E
LOETHER		Ronald W.	Bank of Prairie du Sac	Mortgage	Dec 1980	17	4:05	PM	466 159	Lots 7 & 8(pt)Blk 47 Orig. Plat Vil. Sauk City
LOETHER		Ronald W.	Farmers & Citizens Bank	Q.C.Deed	Dec.	18	3:00	PM	422	Pt. SETSET, Sec. 9, T9N, R6E.
LONG	Carol	Victor R.	Robert_W. Pikel	142887 L.C.Amend.	1980 Dec.	23	1:45	PM	159 536	Reel 126, Image 451. Pt. lot 4 Blk. 5 City Baraboo Old Plat.
		***			ACRESSION A PAR ANNAL OF				, pass	
				- AND NO. P					- marsa s s s =	
	- 100 Aug (1 - 1 )	ANALOGOUP I I NO MONOCOMENTALO I I I I NOCOMOR AS P 10 -								
e e e managamenta anno anno anno e e anno e anno e anno e e e e e e e e e e e e e e e e e e		. I FORD ANGENIN TORMS I REMINES ME P P ME COMMENT ME								
						<del> </del>				
				S control and to the Collection of Collection of		ļ				
		,								
		to the second se	A THE STATE OF THE PARTY OF THE	A STATE OF THE STATE OF THE STATE OF THE STATE OF THE STATE OF THE STATE OF THE STATE OF THE STATE OF THE STATE OF THE STATE OF THE STATE OF THE STATE OF THE STATE OF THE STATE OF THE STATE OF THE STATE OF THE STATE OF T			-			
								,		
										,,, and an extra contract to the second seco
		are the second and the second of the contractive property and the second of the second		, , , , , , , , , , , , , , , , , , ,						
					1	-				
					-	├		-		
	1	1	I		li .	ı	I .	1	I	II

DE LOCATE NAME BY REFERENCE TO KEYTABLE IN FRONT OF THIS SECTION LER CO., MILWAUKEE Y-86364 GRANTOR DATE OF RECEPTION NO. OF INSTRUMENT 1. BOOK DESCRIPTION OF LANDS GRANTEE GIVEN NAMES 2. PAGE KIND OF INSTRUMENT SURNAME MONTH HOUR L TO Z 348195 1966 327 William H. LUTTERMAN John Schirmang, etux 8:30 AM W. Doed 5 239 City of Reedsburg, in Sec. 9, Tl2N, RhE. Jan. Part of Assessor's Lot 1, City of Reedsburg. 348963 1966 328 (Being Part SW4SW4 Sec. 2, Tl2N, RLE. LUEDTKE, By Ex. Adolph Carl G. Matousek, etux Mar. 1966 Q.C.Deed 11 9:25 AM Lots 1 and 2, Block 4, A. C. Tuttle's Subdivision to City of Baraboo. 349236 Richard 0. Baraboo National Bank LUNDHOLM Carol J. Mar. 30 3:20 PM 272 234 Mortgage Part: Lot 1, Block 3, Cumming's Addition to the Village of Prairie du Sac. 1966 349373 LUHER: Karen M. Merlin L. Bank of Prairie du Sac 8:10 AM 392 Apr. 11 Mortgage. Georgia A. 349491 329. South Half of Lots 5 and 6 Block Eleven City of. 1966 Donald T. LUNDE Donald A. Wolterstorff. W.Deed 160 Baraboo, formerly Adams. Apr 349533 329 198 1966 LUETKENS, By Adm. Elizabeth Joseph E. Gehrmann, etux 22 | 1:30 PM Part: NW SEZ Sec. 2, TllN, R5E. Ad. Deed Apr. 349756 Doranna Part of Lots 1 & 2, Block 55, Original Plat 1966 6 | 3:30 PM - 419 LUCEY Bernard Daniel R. VorWald, etux W.Deed Village of Sauk City. May 350116 Lot 9, Block 12, Clark's Second Addition to the 1966 235 8:30 AM Farmers & Merchants Bank ·1 Blanche Rueben M. Mortgage June 279 LUEDERS City of Reedsburg. Lorenz 350326 1966 235 Donald J. Schultz, etux LUETKENS, Etal Arthur Milda Satn. 8:30 AM 421 Volume 218 of Mortgages on Page 115. June Bonnabel Donald R. 351161 General Telephone Company 1966 LUDER of Wisconsin. 8:30 AM Part SW Sec. 18 NW NET Sec. 19, T9N, R6E. <u>Easement</u> Aug. 351241 33**1** 438 1966 LUETKENS, Est. Nellie A. Luetkens Ervin 9 3:30 PM Part NE 4SW 4 Sec. 35-12-6. F. Jdt. Aug. W 56 feet of Lot 2 Block 25, of that part of the Baraboo Federal Savings Phyllis L. ..351399. 1966 .236 Aug. **1**966 City of Baraboo, formerly Adams. LUKE Roy E And Loan\_Association Satisfaction Sept Kenneth Greenwood, etux LYCKBERG Darleen M. 6 2:00 PM 673 Volume 193 of Mortgages on Page 49. Doranna Lot 5, Block 2, Schwarz's Addition to the Village of Sauk City. 351747 Bernard J. LUCEY Joe L. Schwarz, etal 12 8:30 AM 10 Mortgage Sept. Wisconsin Department of Veterans Affairs 351748 Mortgage Lot 5, Block 2, Schwarz Addition to the Village 237 12 1966 Doranna 8:30 AM 12 Sept. of Sauk City. LUCEY Bernard J. 1966 332 351837 LUSBY, Estate Lulu Marie Sept. 19 8:30 AM Sauk County 306 333 Sum.Set-Jdt. Part of Sec. 35, Tl3N, R7E. 352201 W.Deed 1966 Nancy M. Lawrence F. 13 3:25 PM Patt SW NW Sec. 1, TllN, R6E. LUEDTKE Oct. Claus Ropers, etux 352474 237 Dolores T. 1966 Part Government Lot 2, Sec. 14, T13N, R6E; The Baraboo National Bank AM ~53**1** LUCE Mortgage 9:45 John H. Nov. 238 1966 352900 LUEBKE Harvey H. Luebke, etux Jiohn 6 1:45 PM  $17\mu$ Part SE $\frac{1}{4}$ NW $\frac{1}{4}$  Sec. 36, Tl2N, R6E; Mortgage Dec. Pt. of alley between Blk 2 of Young, Perry & Stewart 1966 334 352924 Irene Add. to City Rdbg. abutting on Lots 1-2-3-4, ETC...
Com. SW Cor. SW NW Sec. 9, TllN, R7E LUEDTKE Roger A. Friede, etal 8 8:30 AM Q.C.Deed Dec. 335 353563 196 Selma Town of Greenfield LYNCH Q.C.Deed 4:00 PM ∥Feb• (Conveyance for road purposes) 335 450 NE SE Sec. 31, T13N, RhE; SE SE SE Sec. 31, T13N 196 353906 Esther William William J. Luedtke, etux RLE; Part W2SE4 Sec. 31-13-4; LUEDTKE L.Cont. 2:25 PM 6 Mar. 1967 239 Selfreliance Federal 353998... Mortgage 345 LUSZCZAK, Etal Sophia 15 John 8:40 AM Part NWANWA NEWN Sec. 16, Tl3N, R6E; Mar Credit\_Union 196 336 354215 Lot 8 Block 1, Mrs. Wheeler's Add., City Barabook LYLES Stella A. Kowalke, etal Q.C.Deed 4 2:00 | PM 62 Glorianne Apr. 354290 336 1967 Lydia LUETKENS Gilbert E. Schroeder, etux W. Deed 10 11:30 111 Part SE' NE' Sec. 21, TllN, RLE; April 3**3**6 354466 1967 W.Deed 9:45 AM 20 304 LUEBKE Pt: SE NE Sec. 35, T12N R6E. Apr. Harvey Margie. John R. Prosser, etux. -354786. 1967 .240. Lot 6, Luebke's Add to City of Baraboo May 1967 4:00 PM 224-LUEBKE Pt.Rel Volume\_172\_of\_Mortgages on page\_438 12. Margie E. Ivan Accola, etux Harvey Eleanor E. 355079. Donald N. Herbert R. Harms, etux Mortgage 518 Part SWNE SENW, Sec. 9, TllN, RAE; LUEHRSEN 1 10:00 AM June 355500 337 1967 LUEHRSEN 3 | 8:30 AM 643 Donald Luehrsen, etux Albert W. L. Cont. || July Part\_SE4SE4 Sec. 15, TllN, RLE;, etc.... 338 355613 1967 Gerald G. Haskins, etux Lot 10 Block 2, Moore & Drown's Add. City Baraboo. LUEBKE Margie E. 11 10:10 AM 12 W.Deed Harvey July 338 355642 1967 July 13 11:00 AM LUEDTKE, Est. By Ex. Adolph City of Reedsburg Ex.Deed 64 Part Sw Sw Sw Sec. 2, Tl2N, RE, City of Reedsburg. Pt: NE NE Sec. 35 Tl2N R6E Lois A. 355742 || 1967 241 Mortgage Associates Inc. William W. July 19 2:45 PM Pt: NE NE Sec. 35 T12N R6E LUETHY Mortgage 326 Lot 4 & Pt Lot 5, 6, 7, 8 Blk 11 Village Logarville .338 \_356130. 1967 PtNW cor. SW4 SW4 Sec. 9 TllN R4E Albert Luehrsen LUEHRSEN, Estate Amanda dgmt.Sum.Selt\_Aug | 15 | 11:45 | AM | -539 formerly Lyons. 242 687 340 --357031----1967 The Baraboo National Bank Georgiana M. Hughes, Marvin O. Lot 3 & W Lot 2, Blk 1, Village of W.Baraboo,/ LUEBKE Mortgage 1967 16 -2:40 PM 357425 Hwy • Conv William H. Jr. Sauk County 9 1:05 37**3** Part SE4 SE4 Sec. 29, Tlin, RLE; LUTTERMAN Nov 340. -357515 1967 1479 243 Pt: NW4\_SW4\_Sec.\_20,\_T13N\_N6E Chester A. Lois Wisconsin Power & Light Co 1987 17! 8:30! AM LUKE, Etal Zasement 357605 HOWARD B. Lois M. Mayme L. Raschein, etal Mortgage United States of America 357778 Farmers Home Administration Mortgage LUNDGREN 3:15 PM 414 Nov. 21 NW NE W WENE WE Sec. 25-10-5; etc.. 243 583 1967 Richard A. Part SE1 NW Sec. 18, T13N, RhE; Town of Winfield. 6 | 11:15 AM LUEBKE Dicy Ruth Dec. 357828 1967 341 Dec. W.Deed 11 2:20 PM . 49 Lot 4, Blk 3, Stanley's Sub City of Baraboo LUCE, \_Etal Raymond H. Jahn, etux Dolores. Eleanor 357921 1967 341 Pt: SEA SWA & SWA SWA Sec. 6 TIIN RLE LUEHRSEN Donald W. Howard F. Prather, etux 128 244 SE's Sec. 9 % SW NEW PtSE NW all Sec. 9, Till Ru Lot 6, Part X Lot 5, Block 7, Titus' Addition to Land\_Cont Dec Eleanor 358116 1968 LUEHRSEN Donald W. Farmers & Merchants Bank Mortgage 4 8:30 AM Jan. \_ 126 City of Reedsburg. .3586661 1968 342 LUEHRSEN, Estate Albert Luehrsen Amanda 20 10:45 AM .165. Pt: NW. cor SW4 SW4 Sec. 9 TllN RhE Town Westfieldet Am. Jdgmt. Sum. Set .Feb 358939 W.Deed 1968 342 398 West 78 feet of Assessor's Lot 238, City Reedsburg. LUEPKE Dicy Ruth Arthur Nachtigal, etux 18 8:30 AM Richard A. Mar. 246 15 1968 Nancy M. 360032 First National Bank and 4 | 3:15 PM Part Lot 8, Block 40, City of Baraboo, for. Adams Mortgag**k** June LUEDTKE Lawrence F. Trust Company of Baraboo 744 1450 1968 360539 W.Deed 8 10:45 AM Part SE SW Sec. 35, T12, R6E; Judith Ann Annabelle V. July Theodore S. Hegley, etux LYONS, Etal 1968 246 360835 Lake Redstone Dev. Corp. LURGIO 610 Edward A. July\_ 23 1:30 PM Iot 15, Grouse Add. to Lake Redstone Sub., etc... Mortgage 1968 Cecile, Eugene, 345 360938 LUSBY, Etal Charles I., Donald, Gilda A. Gladwyn H. Daines, Etux W.Deed 26 Pt NE NE Sec. 35, Tl2N R6E, City of Baraboo 3:00 PM July

	هـ ()	LOCATE NAME BY RE	FERENCE TO KEYTAE	BLE IN FRONT OF THIS SECTION.							·
	FAULTLESS, RECORD INDEX	GRANTOR			1. NO. OF INSTRUMENT	DATE	OF R	ECEPTIO	N	1. BOOK	N. C. MILLER CO., MILWAUKEE Y-B0304
	SURNAME	GIVEN NAMES A TO K	GIVEN NAMES L TO Z	GRANTEE	2. KIND OF INSTRUMENT	MONTH	DAY	HOUR	PART OF DA	П :	DESCRIPTION OF LANDS
1	TIICA G E+7	Evelyn	,	Michael Kozak	361137 Q.C.Deed	1968	6	ויַחר	РW	345 200	Pt: NE NW Sec 33, SE SE, NE SE, NE SE, SW SE & NW SE SE Sec 28, all Tl3N R6E, etc.
	LUCAS, Etal LYONS, Etal	James	Linda	D. J. Meyers	361235 Mortgage	1968	ر اء	1 • O ピ	PM	247 .224	Part NE NW Sec. 13, TllN, R6E;
	LYNK	Jeanette R.		Lake Redstone Dev. Corp.	361535	17068		9:15	i i	247	Lot 4 in Cert. Sur. #45 according to the survey.
	LUKES		Mae	Geraldine L. Erickson .		11968				346	Undivided 2/3 interest in:
		Katherine M.	riae	Lake Redutone Dev. Corp.	362222	Sept.	1 1		1 1	l 2h8 l	Pt: SW4 Sec. 15, T13N R6E
		David E. Esther A.		Monroe Finance Corporation	362444	0ct. 1968				248	Lot 42, Catbird Add to Lake Redstone Sub., etc.
-	LUKE .	Gerald_E•_•		of Reedsburg, Wisconsin	362747	0ct. 1968			1 1	347	Lot_10_Blk_2, South Park Add to City of Reedsburg
-	LYBEK, Etal	Alice.		Lloyd R. Marklein, etux	W.Deed. 363021	1968				157 249	Part NW Cor. Fraction 4, in Sec. 13-9-6; Volume 172 of Mortgages on page 438
-	LUEPKE	Harvey •	Margie_E.	Ivan Accola, etux	Pt.Release _363328	Nov.	20_	9 <b>:</b> 55_ <i>l</i>	M_	252	Lot_8_Luebke's_Add_to_City_of_Baraboo/Abo_Lot_7_Luebke's_Add.
'	LUEBKE	Harvey Eleanor	Margie	William M. Mistele, etux	Satn	Dec.			1 1	500	Volume 228 of Mortgages on page 418 with exceptions.
$\parallel$	LUEHRSEN	Donald W.		Farmers & <sup>M</sup> erchants Bank	Mortgage 364267	Feb. 1969	18	8:30	AM	236 250	Eot 6 & E 88 ft Lot 5, Blk 7 Titus Add City-Reedsburg/
_	LUEBKE	Harvey H.	Margie E.	John Luebke	Satn	Mar. 1969	74	8:35	AM	525	Volume 238 of Mortgages on Page 174.
_	LUEBKE_Estby_Exec.	_John		Marvin Dale Ulrich, etux		Mar.	20_	_8:30.	MA		Pt: SE' NW Sec. 36 Tl2N R6E Pt Lots 5 & 6,
_	LUCE ,	Charles Frank		Mortgages Associates, Inc	<ul><li>Mortgage</li></ul>	Apr.	15	11:25	AM	66	Block 1, Mrigr City of Reedsburg.
	LURVEY		Mildred A. Lester M.	Federal Land Bank	364636 Mortgage	1969 Apr.	15	2:45	PM		NE NW Sec. 2, Tlln, R7E; Pt Fract Lot 4 Sec. 34; Pt S SEM; NWNWSW; E SWSW; SWSW ETC 12-7;
	LUKE		Phyllis L. Roy E.	Ralph A. Hanke, Jr. etux	364822 W. Dee d	1969 Apr.	214	1:45	РМ	349 599	W 56 ft of Lot 2, Blk 25, City of Baraboo, formerly Adams.
	LYBEK	Edward G.	Lucy M.	Dean M. Clute, etux .		1	30	8:30	AM	349 679	SWIAWIA: NWIASWIA Sec. 19, TION, RLE; NEIGHE EZ NWIA SEIA Sec. 24, TION, R3E;
	LUCE	Joneph E.	Nancie L.	Baraboo_National_Bank	365093 Mortgage 365094	1969 May 1969	12	2:45	PM	251 404	Part Lots 9 and 10, Block 2, Peck's Subdivision, City of Baraboo.
	LUCE ,	Joseph E.	Nancie L.	Veterans Affairs, State of Wisconsin	Mortgage	May	12	2:45	PM	406	Part Lots 9 and 10, Block 2, Peck's Subdivision, City of Baraboo.
	LUKE	Esther A. Gerald E.	•	The Reedsburg Bank .	365549 Mortgage	1969 June	10	.8:30	ΛМ	252 21	Lot 10, Block 2, South Park Add, City Reedsburg.
	UEBKE	Harvey H	Margie E.	George A. Templin	366306 Land Contrac	1969				351	Pt: Blk 15, Moore & Drown's Add to City of Baraboo.
	UETKENS		Verna D		366314 Mortgage	1969				252	Pt: SE' SW'; Pt: SE'SW', all Sec. 19, Tl2N RLE.
- 11		Harvey H.	Robert L Margie E.	The Reedsburg Bank Douglas A. Ormond, etux.	366351	1969	1			252	
	anders de 1998 - Fredhirthers dags - Andrew Headers off near the speedings and page year sections of the States (1988). By the	Edith	TOTAL STATE	· ·	Satisfactio	1969				351	Volume 214 of Mortgages on page 283.
	na-mana nikao dhinababbilaka sum maanagaaysa daya dhiiba aabaa ahaa yaaggan uusa sabaang daa i sadhiibiin s	Clifford L.		:	Esmt.Agmt	1969				253	Land in Blk 25, Orig Plat Village of Sauk City.
		Gale P.	Marvin 0.	The Baraboo National Bank	Mortgage 366841	Sept. 1969	l Ì		1 1	253	Pt: NW NE 2 22-12-5
	LUEBKE	Georgiana M. 1		Baraboo National Bank	Mortgage 366890	Sépt.				253	Lot 3, Wa Lot 2, Vil. West Baraboo, formerly Lyons.
	UEBKE	Harvey	Margie E.	Ivan Accola, etux	Satn. 366936	Sept. 1969	8.	10:20		26L 352	Volume_172 of Fortgages on page 438.
	UEBKE - By	John Administrator		Harvey Luebke, etux General Telephone Company	Rel.Life_Est 367233	Sept.	10	_2:00_	PM		_Volume_204_of Deeds_on_page_548
	LUTTERMAN, Estate, Et		W. H.	of Wiscors in	Easement	Sept.	-29	:1 <b>:1</b> 5-	_PM		-NF1 -SF1 & -SI Town of Westfield.
	LUNDGREN	Howard .	Lois	Isidore_Raschein,_etux	W.Deed	Sept	29_	2:45_	PM		Pt: NW4 NW4 Sec. 11; T10N R5E.
	LUETH	Aileen K.	Richard D.	Lillian H. Prosek	367242 Land Cont	1969 Sept	29	3:15	РМ	352 534	W 59 ft Lot 8 Blk 39 City of Baraboo formerly Adams.
	LUTTERMAN, Estate		William H.	Esther Fuller, etal	V.C-P.F.Jdgm		.25	.9 <b>:</b> 45	AM		N1 SE1; SE1 SE1 29-11-4 sub.to Lease.N2 SW4 SE1 29-11-4.
		Edith M. Clifford L.		Earl Loether, etux	368119 L.Cont.	1969 Dec.		10:50		353	Part Lots 2, 3, 4, Block 25, Original Plat, Vill. of Sauk City.
	LUEHRSEN, Etal	Albert		General Telephone Company of Wisconsin	368453 Easement	1970 Jan.		8:30	AM	354 160	E.1 rod of W 3 rods of Es SEs Sec.9-11-4 Tn.Westfield.
	UEPKE	Carol	Walter K.	The Reedsburg Bank	368479 Mortgage	1970 Jan.	.8.	_10:30		254	<b>∥</b>
	LUCE	Charles F.		Administrator of Veterans Affairs, Vets. Ad.		1970 Mar.	1 1			355 224	Lots lh & 15, Blk l Friede's Add to City of Reedsburg.  Part Lot 5, Block l, Part Lot 6 Block l, All in City of Reedsburg.
	LUTTIG:		Loraine	Merl Brown, etal	370407 W. Deed	1970		11:05		356 521	W <sub>2</sub> Lots 6 and 7 Block 1 Village of Ironton and Pt: Lots 8 and 9 Block 1 Village of Ironton.
i i		Harvey H.	Margie	Dale V. Leatherberry, etu	370444	1970 June		11:50		356	E3/4 of Lot 5 Block 9, City of Baraboo For. Adams.
	A by paying and the first description of the forms of the property of the first of		her. Ste		370479	1970				356	Undivided one-half int: St SW Sec. 4, & SE SE SE
		Alta	t de tenendemakanski op tok de beke dejente ide de.	John Vanderveer	370581	June 1970		3:10.		356	
,		Esther A.		Arthur W. Zinkie, etux.	W. Deed	June 1970				256	
		Gerald E.	. ,	The Reedsburg Bank	Mortgage371885	July 1970		1:25		257	Lot 10 Blk 2 South Park Add to City of Reedsburg.
	By E	Harvey H	Margie	Byron B. Bible, etux	Satn. 372224	_Sep <b>t</b> 1970	11	_10:10		358 .	Volume 197 of Mortgages on page 479  Lots No.1 & 2 & strip 1 rod wide off N side Lot 3
	LUEDIKE, Estate/	Irene		Gerald F. Faga, etux		1970				359	Rlk 2 Young, Perry, & Stewart's Add City Rdsburg(Pt: E4 10-12-4)
	LUETKENS	The same and recommend of the same and the same same and the same same and the same same and the same same and the same same and the same same and the same same and the same same and the same same and the same same and the same same and the same same and the same same and the same same and the same same and the same same same same same same same sam	Nellie A.	Ralph John Eichman, etux General Telephone Company	W.Deed.	0ct.	14_	2:55	PM.		Pt: Outlot 1 Brown's Add to City of Baraboo.
	UEDTKE, Etal		Olive G	of Wisconsin	Easement	1	. ,	8:30	AM	56	Pt; SW NE NE SE Sec. 9, T13N, RHE, Town of Winfield.  Undivided one-half int: Pt: NE NE Sec. 35,
4	LUSBY, Estate	Charles I.		Cecile A. Lusby, otal	din. Jdgmt.	<b>Oct</b> 1970	19	9:00	АМ		Tl2N, R6E, English's Subdivision, City of Baraboo, 26c.
	UNDE		Maude	Margaret_Claybaugh The Production	Q.C.Deed 374011			8:30_	<b>4</b> м_		Lot 3 Rlk 20 Village of Spring Green.
	IYON	Jeanene	Obert R.		Mortgage	Feb.		2:10	PM	539	NW 14 NE 14; NE 14 NW 14 Sec. 28, Tlln, R5E.
:: <b>!</b> ‡-		g ng	l .	H (	!		. 1			15	" "

	FAULTLESS RECORD INDEX	RANTOR			<u> </u>	DATE	OF PF	ECEPTION	7		Hr. Cr. MILLER, COrr. MILWAUKEE - Y-88787
	SURNAME	GIVEN NAMES A TO K	GIVEN NAMES L TO Z	GRANTÉE	1. NO. OF INSTRUMENT 2. KIND OF INSTRUMENT	1	DAY			1. BOOK 2. PAGE	description of lands
		Bonnabel S.	,		_374020	1971	#		$\dashv$	360	NW4NW4; NE4NW4; NW4NE4,/Sec. 20; SE4SW4;SW4SE4;
	LUDER	Donald R Arlene	., .	John Wachter, etal .	L. Contrac 374206	t Feb. 1971	26	Ø <b>:</b> 30 │	AM	523 <b>\$</b>   360	E4SE4 Sec. 18; SE4NE4; NE4SE4; E4SWANE4 Sec. 19-9-6, etc Sta Sw4 Sec. 30, Tlln, Rue; Eta Se4 Sec. 25,
	LUETKENS	Emil		Norman Westedt, etux	W. Deed	Mar.		8:30	AM	651 361	Tiln, R3E.
a super a superior	LUTZ		William H.	Richard C. Schultz, etux	374505 L. Contra		. 9			128	Pt: E SW Sec. 16, T13N, R2E.
	LUSBY, Etal	. Cecile A.		Jon W. Schulze, Etux .	374518 W. Deed	1971 Apr.	12	1:25	PM	361 147	Pt: NE Sec. 35, Tl2N, R6E, City of Baraboo.
	,	Gilda A., Euge Donald	ene	Jon W. Schulze, etux	3745 <u>17</u> W. Deed	1971				361	Pt: NE 4 NE 4 Sec. 35, Tl2N, R6E, City of Baraboo.
		Erma Harold		Fred W. Wilke, Sr., etux	374612 L.Contract	1971		8:30		361	W 20 feet of Lot 10 & E 13 feet of Lot 11, Block 20, City of Reedsburg.
	LUETÆ NS, Etal		Mom34 T	Bank of Prairie du Sac	375369	1971				261	Pt: Lot 1, Block 3, Cumming's Addition to the
	LUHER	Karen M. Diane Glen David	Merlin L.	Theodore Martin, etux	Mortgage 375466 W. Deed	June 1971 June	1	3:00 I		362	Village of Prairie du Sac.
	LUKES	Esther A.			376021	1971			-	362	Pt: Swaswa & SEaswa Sec. 15, T13N, R6E, Town of Delta
	LUKE	Gerald E.		Loren H. Bagley, etux	W.Deed 376653	July   1971		8 <b>÷</b> 30 A		363	Lot 10 Blk 2 South Park Add City of Reedsburg.
	LUETKENS, Estate		Martha Alma	Harold Luetkens, etal	Final Jdgm:	tAug.	5	9:40	AM_	394 262	W 20 ft Lot 10 & E 13 ft Lot 11 Blk 20 City-Reedsburg
	LUKE	Chester A.	Lois M.	The Reedsburg Bank The Production Credit	Mortgage	Aug.	9	8: 3	MAC	389	Pt: NW4 SW4 Sec. 20 T13N R6E Ek NW4; NE4 SW4 w/except.; Pt: SE4 SW4 all 18-13-4
	LUEBKE	Dicy Ruth	Richard A.	Association of Baraboo	376821 -Mortgage		13	2:35	PM.	497_	Pt: NE4 Sec.18; Wa NW4 Sec.17 T13N RLE, etc.
	LYON, Etal	Betty J.		Baraboo Federal Savings and Loan Association	376859 Mortgage		16	1:15	PM	1 H	Lot 15 Flat of Westdayl, Village of West Baraboo.
	LUEDERS	Gale P.	Mary Ann	August F. Eilken, etux General Telephone	376869 W.Deed	1971 Aug.	16	3:20	PM	363 _524	Pt: NW4 NE4 Sec. 22, TL2N R5E
<b>.</b>	LUEHRSEN, Etal	Al(bert)		General Telephone Company of Wisconsin	Easement	1971 Aug.	26	8:30		-6363	Westfield. Pt: SEANWA & SWANE Sec. 9, Tiln, RhE, Town of/
	LYNCH .	Juliana M.	Robert T.		377851 LCont.	1971		3:45		364	Lot 1, Blk. 9, Case's Sub. City of Baraboo.
				KKKK XAGK KKKAA X KK KAKKAK YA KKAKKA	XXX XXXXX XXX	XXXXXX	XX	İ		XXXXX	
		XXXXXXXXXXXXXXXXXXXXXXXXXXXXXXXXXXXXXX		X AXXXXXXXXXXXXXXXX	377.902_	1971				364	Antex 17x4x 81x Perx Crestx Portx Subxx Toxinxorx Receivables
	LUNDHOLM, Estate		Richard 0		rd.Sum.Set.	1971				365.	Lots 1 & 2 Blk. 4, A.G. Tuttle's Sub. City of Baraboo
	LUTZ, Etal	Elizabeth by General G	pardian		Land Cont.	0ct. 1971		1:05		_ 6ц / 366	W 38 ft Lot 3 Blk 18: City of Baraboo formerly Adams.
	LUNDHOLM, Incompetent				Gdn's Deed	Dec.		3:35		107 388X	ots 1 & 2 Blk 4 A.G.Tuttle's Sub.to City of Baraboo
	ENETKENSXXENEEEX	KWXX	·	XXXXXXXXXXXXX	28888888888888888888888888888888888888		XXXX	WKXXXX	XXX		IXINXXXXXXX Section of the section
	LUSZCZAK, Etal	John	Sophia	Village of Lake Delton	Easement	Feb.	2 3	3 <b>:1</b> 5.	PM	58	Pt:NWa NWa, NEW NWa Sec.16, T13N R6E Town of Delton
	LYNCH		Selma	Cimberlin Enterprises,Inc	379713 W.Deed 379811	1972 Feb. 1972		2:20	РМ	367 40 265	N SW4 & Pt: SE4 NW4 Sec.9, TilN R7E Baraboo Baraboo
	LUETHY		Lois A. William W.	The Baraboo, National Bank		Feb	10	1:45		536,	NE 4 Sec. 35, T12N, R6E, English's Sub. City of
	LUETKENS	Ferdinand Donald		Lydia Luetkins	48474 Fin.St.			3:40	PM		Livestock, Machinery, equip. SwasEa Sec. 16; Pt: East Sec. 16; Pt: SEaNE Sec. 21 all Tlln, Rhe, etc.
	LUEBKE	Georgianna M	Marvin 0.	Household Finance Corporat Reedsburg	380810	1972 Apr.	27	8:30	AM	266	Lot 3 and Wag of Lot 2, Block 1, Village of West
	LUEPKE		Walter K.	Reedsburg Farmers & Merchants Bank,	381145 Mortgage	1972 May	10	8:20	AM	70	Lots 14 & 15 Blk 1 Friede's Add City of Reedsburg.
	LUNDE, Etal		Theodore	Charles A. Starkey, etux	381437	1972		10:45		267_	
	LYNCH	Georgia S. Julianna M.		Russell P. Kehl, etux	381189 Assign Acce Consent of	1972v	26	8:30	AM AM	347 368 660	Volume 227 of Mortgages on page 43. Assign. Acceptance & Consent of Lease - Bill of Sale Apt. 3, Bldg. I, Bluffview Courts, Tn. Sumpter, etc.
	i '	Kathleen A.		Baraboo Federal Savings and Loan Association	381964	1972		4:10	1 1	267	Pt: SW-NE Sec. 2. TION. R7E. Vil. Merrimac.
	,	Arthur F.		Oenecelix Weixenbooex Xompenix X	XXX 2888925XXX	x <del>3</del> xxxxxx				x369x	
	DEFICIENT					1972				.369	Lot 15, Block 11, Clark's Second Addition to the
	LUETKENS		Milda	Jerrell E. Schuette, etal	W. Deed 382910	July 1972		11:55	1 1	5 <b>13</b> 370	City of Reedsburg. Lot 3 & W2 Lot 2, Block 1, Village of West
	LUEBKE	Georgiana M. Anna M.	Hughes	Duane R. Manglos, etux	W. Deed	July		11:40		130 370	Baraboo formerly Lyons. Pt: SWAN Sec. 2, TION, R7E, Village of Merrimac
	LUKENS	Carl J.		Roger J. Harmon, etux Sauk City	383440 ". Deed 383590	Aug. 1972	18	3:30	PN		Outlot 8, Assessor's Plat Vil, Merrimac w/except, etc. S 45.6 ft Lot 13 & N 34.2 ft Lot 14 Blk 8, Turner
	LUKENS	David E.		Farmers & Citizens Bank/	Mortgage	Aug.		9:35	AM	588	
	LUKES	Emil	Mae	Patrick Fleming, etux	W.Deed	1972 Sept		1:30	РМ	371_	Lots 36 & 37 Unit 2 Lake Delton Sub.
	Lueth		Richard	Aileen K. Lueth		1972 Sept	7	2:55	PM	40	Undivided 1/2 int in E SE Sec. 13, T13N R3E; SW NW Sec. 18, T13N R4E.
	LUSBY	Cecil A.		Virginia E. Kozial, etal	383931 W.Deed	1972 Sept	וו	8:30		371 80	Lot 3 Blk 1 English's Sub. of Pt: Sec.35, Tl2N R6E
	I.ECHT+X+		X-ST-iX-i R		X + X + X + X + X + X + X + X + X + X +	*X9X9X	k*x		1 1	*X%\\X*X ** X%\\X\*X	SELAULAN SEEN & BANAMENSEEPH: NELSEEN SEEN & BANAMEN SEEN SEEN SEEN SEEN SEEN SEEN SEEN S
	LUEHRSEN	Donald W.,Ele	eanor	Howard F. Prather, etux	384578	1972		2:50	1 1	371	SW/a SW/a & Pt: SE/a SW/a Sec.6, TllN RLE.
	LUNDGREN, Etal	David		Farmers & Citizens Bank	384630	1972 Oct.				- '.'	Pt: NW Swa Sec. 12, T9N, R6E, Vil Sauk City.
		David Harold, Estate	by Per Pon	J. Robert Fusch	384758_	1972				371	No Lot 1; No E 31 ft Lot 2, all Blk 21 City of
					W.Deed 385626	1972		8:30		372	Reedsburg w/except re common driveway, etc.  Affidavit Changing Name of Sidney Eugene Gray III
	LUKE			Jr. Sidney Eugene Gray Branigar Lake Properties	III Affidavi 385933	t Nov.		1		272	to Sidney Eugene Luke - See Record. Lot 735 Green Knoll Add. Branigar's Dutch Hollow
	LUDWIG,		Norman F., Jr.	of Wisconsin, Inc.	Mortgage	Dec. 1973		10:00		303	Lake Sub., Pt: Lot 3 and Pt: Lot 2, Block 3, Cummings
	LUSBY, Estat e	George		Barbara Lusby	Cert.Term. 387105_	Jan. 1973	9	11:45		277 374	Addition, Village Prairie du Sac.
	LUNDGREN	Howard B.	Lois M.	Ronald J. Fonder, etux	W. Deed 387391	Feb.	12	11:00	1 1	59 374	Pt: SEINE Sec. 25, TION, R5E SWASEA; SE SWA; & NWASWA Sec. 35, TION, RLE; NANWA
	LYBECK, Etal A	lice Marklein		Lawrence I. Marklein, etu		Mar.	1	1:20	PM	282	NE Sec. 2, T9N, RLE, etc.
		1			1	1	$oxed{oxed}$	<u> </u>		1	

34-B DOCATE NAME BY REFERENCE TO KEYTABLE IN FRONT OF THIS SECTION FAULTLESS-RECORD-ING GRANTOR DATE OF RECEPTION воок NO. OF INSTRUMENT DESCRIPTION OF LANDS GRANTEE KIND OF INSTRUMEN GIVEN NAMES A TO K GIVEN NAMES DAY HOUR 2. PAGE Pt. SwanE4, Sec. 2, TlON, R7E, Vill. of Merrimac; pt. SwanE4, Sec. 2, TlON, R7E. Kathleen A. 387760 1973 LUEDTKE 2:00 PM Arthur F. Mar. Raleigh F. Prothero W. Deed 536 22 1973 SWA NWA; SEA NWA; SWA NEA; NEA SEA; Pt: NWA SEA, all Sec. 9, T13N, RLE. 387868 Olive LUEDTKE, Etal W. Deed Richard F. Stalzer, etal Mar. 29 10:00 AM 602 375 40 388188 1973 W. Deed Daniel W. Licht IYON Obert R. 17 Jeanene A. 10:10 AM Wanela & Nelanwa Sec. 28, Tiln, R5E. Apr. 388312 \_\_\_\_ W. Deed Was Lot 5 and all Lot 6, Block 7, Village of West Baraboo, form. Lyons. 375 121 973 24 LUEBKE 11:05 AM Walter G. William E. Bonnell, etux Clara L. Apr. 388488 W. Deed 375 238 1973 May 1 Galen A. Luebke, etux 2:45 PM LUEBKE Margie SWaNWa Sec. 1. TllN. R7E. Harvey 388652 1973 W. Deed Pt: SWASWASE' Sec. 26, Tl2N, R6E. AM LUSBY Hilda Rollo Henry Meyer, etux 8:45 May 388660. 1973 Selfreliance Federal LUSZCZAK Sophia Pt: NWAWA & NEAWA Sec. 16, T13N, R6E, Town Delton. John 12:45 PM 85 Credit Union Mortgage May 388918 Mortgage 1973 May 275 308 LUNDGREN, Etal David Farmers & Citizens Bank 22 10:30 AM Pt: NW SW Sec. 12, T9N, R6E, Vil. Sauk City. ISAKOI XXXX BIS PARKXXM knkkr RXXX XXX XXXXX XX INXXX AM MAI LHKEXDEKKOKX .389094. Pt: Lot 3 and Pt: Lot 2, Block 3, Cumming's Add. 197 375 31 10:15 LUSBY Raydean A. Knuth, etux W. Deed May to Vil. of Prairie du Sac. Barbara 389101 1973 375 LUKES Emil Mae Daniel J. Reidy, etux 31 10:45 AM W. Deed .641 Lot 12 & Lot 11, Unit No. 2, Lake Delton. May 389152 1973 375 2:25 PM Earl M. Lutz. etal ssign.L.C. LUTZ, Etal Elizabeth .4 674 Volume 365 of Deeds on Page 64. June 390089\_ Lot 11 Blk. 5 City Reedsburg being Pt: SW 1NW Sec. 10-12-4 1973 \_376 July 18 PM Erma Luetkens, etal Fin.Jdgmt. 4:20 Lot 8 Baumgarten's Add. City Reedsburg, &. Harold 629 LUETKENS, Estate 390375 1973 Pt: Lot 2, Blk. 4, Clark's Add. City Reedsburg, etc LUEDTKE, Estate William Cert. Term . 2. 85.. Esther Luedtke 11:15 AM Aug. Lots 3, 4, 5, 6, 7, & 8 Block 7, Original Plat 390502 1973 249 Village of Ableman, now Vil. Rock Springs arold J. Vest. etal Dfd 9 9:50 Lis Pens. LUKES, Ptff Claudia Mae Ward Aug. 390912 1973 Marvin Dale Ulrich, etal Volume 250 of Mortgages on page 557 LUEBKE . Harvey H. Margie E. Aug. 27 314 Satn. 2:25 PM 277 410 391040 Pt: SEANEA, Sec. 18, TI3N, ROE. 1973 Baraboo Federal Savings 31 Mortgage 1:20 PM Pt: Lot 1, Certified Survey #108 LUDVIGSON Gary C. and Loan Association. 277 391270 |13 | 1:30| PM 579 Volume 241 of Mortgages on page 252. Gerald G. Haskins, etux Satn.  $\mathtt{Sept.}$ Harvey Margie E. LUEBKE 391434. 378 1973 91 Lot 11, Lake Virginia Sub., Township of Excelsior. LUX Harold A. Viola E. John C. Armitage, etux . W. Deed Sept. 20 10:05 AM 378 391682 1973 243 Bt: Gov. Lot 2 Sec. 14, T13N, R6E Dolores T. Luce Ord.Sum.Set Oct. 2 LUCE, Estate John H 378 391809 1973 350 379 36 Land Contr. Oct. LUETH Aileen K. Richard Johnnie Leo Wegner, etux 8:40 AM  $E_{2}^{1}SE_{4}^{1}$  Sec. 13, T13N, R3E;  $SW_{4}^{1}NW_{4}^{1}$  Sec. 18, T13N, R4E. 392438 1973 LYNCH, Est. by Per.Rep. Catherine W. 2:45 PM Pt:  $E_{2}^{1}SW_{1}^{1}NE$  Sec. 30, Tl2N, R7E. Robert H. Litscher, etux Per Rep Deed Nov. 379 392615 1973 Pt:  $E_{2}^{1}SW_{1}^{1}NE$  Sec. 30, Tl2N, R7E. 214 Robert H. Litscher, etux Per.Rep.Deed Nov. LYNCH, Est. by Per Rep. Catherine W. 19 2:15 379 392904 1973 LYNCH, Estate Catherine W. Dec. 450 Domiciliary Letters - See record. Richard S. Jenks PM 2:50 Lot 6 & Pt: Lot 5 Block 7, Titus' Addition 393400 1974 279 Eleanor Donald W. to City Reedsburg w/except Farmers & Merchants Bank 8:30 609 LUEHRSEN Mortgage Jan. N. E. Isaacson 394129 1974 etal LUETKENS, Est. by Per. Rep., Harold & Associates Incorporated W. Deed Mar. 13 8:30 AM Pt: Lots 10 & 11 Blk 20, City Reedsburg. Pt:  $SE_{4}^{1}NW_{4}^{1}$ ; and Pt:  $NE_{4}^{1}NW_{4}^{1}$  Sec. 25, T1ON, R5E, 394167 General Telephone 1974 Mar | 15 8:30 Town of Honey Creek. LUNDGREN Company of Wisconsin Easement ΑM Howard Lois 280  $SW_{4}^{1}SE_{4}^{1}$  Sec. 16, T11N, R4E &  $SE_{4}^{1}SE_{4}^{1}$  Sec. 16, T11N 394284 197 487 R4E;  $SW_{4}^{1}NW_{4}^{1}$  Sec. 22, TllN, R4E, w/except.x PM Ferdinand Luetkens, etal 22 1:30 LUETKENS Mortgage Mar. Lydia 281 The First National Bank 1974 394740  $\|Pt: SW_{\cdot\cdot\cdot}^{\perp} SE_{\cdot\cdot\cdot}^{\perp} Sec.21$ , T12N,R6E. LYBERG Lucille Mortgage James & Trust Company of Barabod Apr. 16 2:05 PM 70 1974 Baraboo Federal Savings 394843 Robert L. LUCE, Etal Lot 5 Blk 4 Peck's Sub., City Baraboo and Loan Association Apr. 24 LUETKENS 10:00 AM 191 Pt: Lots 2 & 3 Holt Pine Acres, Tn. Delton. Karen Lee Allen Wisconsin Finance Corporation Mortgage  $E_{2}^{1}SE_{4}^{1}$  Sec. 13, T13N, R3E; &  $SW_{4}^{1}NW_{4}^{1}$  Sec. 18, T13N, R4E Apr. 25 10:05 AM LUETH Aileen K. Richard Johnnie Leo Wegner, etux W. Deed 605 395030 381 691 ₽Ņ Eugene L. Mueller, etux Per.Rep.Deed May 1 2:27 Pt:  $E_{2}^{1}NE_{4}^{1}SE_{4}^{1}$  Sec. 36, Tl2N, R6E, etc. LYNCH, Est. by Per Rep. Catherine W. 395526 1974 One-Half Int. Pt: Lote 14 Blk 7 S. Park Add. City Reedsburg Norbert F. Luetkens W. Deed 8:30 AM 385 LUETKENS May Lorenz A. 281 395527 1974 Pt: Lote 14 Blk 7 S. Park Add. Ctty Reedsburg 632 LUETKEN Mortgage May Norbert E Lorenz A. Luetkens 383. 395962 1974 17 8:30 AM 55. Pt:  $SW_{44}^{1}$  Sec. 15, T13N, R6E LUKES Glen Emil Lukes, etux Q.C.Deed Lois June 383 1974 Diane Marie . 395963 17 8:30 Pt:  $SW_{4}^{1}$  Sec. 15, T13N, R6E Q.C.Deed AM 57. LUKES David Glen Emil Lukes, etux June Catherine T 282 396176 PM Mortgage 26 1:45 Farmers & Citizens Bank June Pt: Gov. Lot 6, Sec. 10, TlON, R7E, Tn. Merrimac, etc. LUCIN Anthony J. 396289 282 197 9:45 ΑM 489  $SE_{\mu}^{1}NE_{\mu}^{1}$ ; & Pt:  $NE_{\mu}^{1}SE_{\mu}^{1}$  Sec. 30, T13N, R4E LUEDTKE 2 Delores R. William J The Reedsburg Bank Mortgage July Pt:  $SE_{\frac{1}{4}}^{1}NE_{\frac{1}{4}}^{1}$  Sec. 18, T13N, R6E, being Pt: Lot 1 384 397175 197 Dennis M. Kay, etux W. Deed 20 8:30 140 LUDVIGSON Cert. Surv. 108 397263 Pt:  $NW_{\mu}^{1}SW_{\mu}^{1}$  Sec. 20, T13N, R6E 10:00 AM Chester A. Gilbert E. The Reedsburg Bank LUKE . Lois M. Mortgage Aug. 23 397413 W. Deed 384 321 1974 William H. Geisser, etuk Pt: Lot 3 Blk 18 City Baraboo form. Adams LUTZ, Etal Earl M. 4:07 | PM Sept. 3 397843 197# Ronald J. Fonder, etux Lots 13,14, & Pt: Lot 15 Blk 8 Vil. Plain LUNDGREN Land Contr. Sept. 27 3:45 Howard 386 8 398878 1974 8:30 AM LUTZ W.Deed 4. Pt. E 5 3 2. Sec. 16-13-2. William H. Dec. Richard C. Schultz, etux 285 Baraboo Federal Savings 399091 1971 David D. LUETKENS Pt: SELSWL Sec.24, Tl2N, R5E Louvenia ean Association <u>Mortgage</u> Dec 399092 State of Wisconsin, Depart 197H LUETKENS David D. Pt:  $SE_{4}^{1}SW_{4}^{1}$  Sec. 24, T12N, R5E. Louvenia Mortgage 399298 2:18 PM 395 ment of Veterans Affairs Dec. 20 Florence 1975 Pt:  $NW_{+}^{1}SW_{+}^{1}$ ; Pt:  $NW_{+}^{1}$  Sec. 29, Tl2N, R5E; Pt:  $E_{2}^{1}NE_{+}^{1}$ LUEHRS Richard A. Wheeler, etux Land Contr. Jan 9 10:00 AM Alvin W. Sec. 30, T12N, R5E; Pt:  $SE_{4}^{\perp}SE_{4}^{\perp}$  Sec. 19, T12N, R5E, etc

·----

LOCATE NAME BY REFERENCE TO KEYTABLE IN FRONT OF	OF THIS	SECTION.

FAULTLESS RECORD INDEX				T	1					
G F SURNAME	GIVEN NAMES A TO K	GIVEN NAMES L TO Z	GRANTEE	1. NO. OF INSTRUMENT 2. KIND OF INSTRUMENT	DATE	OF RE	HOUR		1. BOOK 2. PAGE	DESCRIPTION OF LANDS
	Florence	2 10 2		399606	1975				386	
LUEHRS	Alvin W. Florence		Marvin E. Holtz, etux	Land Contr 399607	1975		8:30	· I	607 386	Pt: $NE_{\frac{1}{4}}^{\frac{1}{4}}NE_{\frac{1}{4}}^{\frac{1}{4}}$ Sec. 30, T12N, R5E Pt: $NW_{\frac{1}{4}}^{\frac{1}{4}}SW_{\frac{1}{4}}^{\frac{1}{4}}$ & Pt: $NW_{\frac{1}{4}}^{\frac{1}{4}}$ Sec. 29, T12N, R5E; Pt: $E_{\frac{1}{2}}^{\frac{1}{2}}$
LUEHRS	Alvin W.		Richard A. Wheeler, etux etux	Land Contr 399783	Feb. 1975				609	$NE_{1}^{\perp}$ Sec. 30, Tl2N, R5E, etc.
LUKE	Katherine M.	Thomas Alfred	Jr. Thomas Alfred Luke,J	A DECEMBER OF THE PARTY OF THE	Feb. 1975	17	1:50	PM	386 728 387	Pt: $NW_{4}^{1}SE_{4}^{1}$ Sec. 21, T13N, R6E, etc.
LUTZ, Etal	David E.		Geoffrey E. Rockelman, e	al W. Deed	Feb.		11:55	_MA	107	Lot 43 Catbird Add. to Lake Redstone Sub., etc.
LUEBKE	Harvey H.	Margie E.	Harold E. Luther, etux	399951 Satn.	1975 Mar.	3	8:30	AM	286 261	Vol. 224 of Mortgages on page 642.
LUETKENŞ, Estate		Leonard	Marie Luetkens	400083 Cert.Term. 400117	1975 Mar. 1975	12 8	3:35	AM.	387 223 387	Assessor's Lot 210 Assessor's Plat City Reedsbur
LUNDE, Etal	Georgia .		Larry L. Landrum; etux.	,W.Deed 400262		14	12:1	) PM		NE <sup>1</sup> <sub>4</sub> NE <sup>1</sup> <sub>4</sub> Sec. 7, Tl2N, R6E Unit No. 6 Canterbury Courts Condominium on Lots
LUETH	AileendK	Richard_D.	Glen C. Drake, etux	W. Deed 400893	4 1	25	10:30	O_AN		30,29,Pt: Lot 28 First Add. Hyer's Add. City Bare
LYNCH	Gladys	William_T.	Michael R. Rockhill, etux		May 197		3:45	PM	75 388	Lot 1 Blk 14 Vil. West Baraboo, form Lyons
LUNDGREN, Etal	Howard		Steve E. Durbin, etux	W. Deed 401635	May 1975		2:05	PM	327	Lots 13 & 14 Pt: Lot 15 Blk 8 Vil. Plain
LUTTERMAN	Hannah	Walter	Marvin Meyer, etux	W. Deed 401643	June 1975		10:25	. AM	603 288	Pt: $SW_{\mu}^{1}NE_{\mu}^{1}$ , & $NW_{\mu}^{1}SE_{\mu}^{1}$ Sec. 15, Tlln, R4E
LUEHRS	Alvin	- Manual Carlotte Control of Carlotte Control of Carlotte Control of Carlotte Control of Carlotte Carlotte Control of Carlotte	Arnold Gade, etux	Satn.	June 1	18 3	3:20	PM	5	Volume 236 of Mortgages on page 256 Volume 222 page 249. Vol. 380 P.646. Lots 3 & 4
LYON	Clifford		Dean P. Caflisch, etux	401655 Affidavit		<u>-</u> 19	10:40	MA C	388 614	21 Turner & Grubb's Add. Vil. Sauk City
LUBBERS	Clarence	professional and authorities can be at a 1 cm and a 100 feeting a second contraction.	John C. Hauth, Jr., etux	401781 W. Deed	1975 June	30	8:30	AM		Parcel 23 Cert. Surv. Vol. 1 Cert. Surv. Page 20
LUCKHARDT, etal		Mary D.	Stonehedge, Ltd.	401884 Agreement	1975 July	_3_	2:55	PM_	389	Partnership agreement, See Record.
LUCKHARDT, etal	2004 6 10 to AMERICAN ST 76 7 80 100 100 100 11 10 7 80 10 10 10	Mary D.	The First National Bank & Trust Company of Baraboo	LiO1885 Mortgage	1975 July	_3_	2:55	PM	288 228	Pt. Swaswa; Seasela; Swasela, Sec. 13; Nwanela, Sec. 24; Seasela, Sec. 14, all 11-5.
LUTHER	Jeanette Alan		Alan Luther, etal	402220 Affidavit	1975	·	.		389 3 <b>7</b> 5	Pt:W1 Sw1 Sec.6, T8N, R4E, Town of Spring Green.
LUETKENS	James H.	Yvonne M	United States of America	402422	197	75	1	1	_288	Pt: Lot 6 Blk 33 City Baraboo form. Adams
LUNDE	Georgia		The Baraboo National Bark	402527	1975 Aug.			li li	389 615	Volume 378 of Deeds on page 57. Volume 369 of Deeds on page 689.
LUNDE	Georgia		The Baraboo National Bank		1975 Aug.		2:20	li li	American Company of the Company of t	Volume 378 of Deeds on page 57. Volume 368 of Deeds on page 222
LUEDTKE	to gas completely used attraction of the complete of the same functions	Olive G. Lester F.	Karen K. Indre, etal	402833 W. Deed	1975 Aug. 2	29_	3:20	PM	390 104	Pt: SW <sup>1</sup> / <sub>4</sub> Sec. 3, Tl2N, R4E
LUTZ	according to the states when the statement of the stateme		North-West Telephone Company	402902 Esmt.	1975 Sept.	. 4	8:30	AM	390 148	Pt: E3SW1 Sec. 16. T13N. R2E
	Albert W.	was an annual contract and a superior and a superio	Donald Luchrsen, etux	403038 W. Deed	19 <b>7</b> 5 Sept.		- 1		390 255	Pt: NEt SEt; SEt SEt Sec.9,Tlln,R4E; Wz SEt Sec.   Tlln.R4E: SWt NEt & SEtNUt w/exceptSec.9.Tlln.
LUEHRSEN	Eleanor Donald_W		Howard F. Prather, etux	403039 W. Deed	1975 Sept.		4:02		_390 _257	Pt:NELSEL; SELSEL Sec.9, TIIN, R4E; WESEL Sec.9, TIIN, R4E; WESEL Sec.9, TIIN, R4E; WESEL Sec.9, TIIN, RL
LUEHRSEN	Albert W.	•	Donald Luehrsen	403047 W. Deed	1975 Sept.	11	8:30	AM		Pt:SE $\frac{1}{4}$ Sec.15,TllN,R4E;Pt:NW $\frac{1}{4}$ NW $\frac{1}{4}$ Sec.17,TllN,
LUCZAK	The six super to Appen by the six of the six	Virginia Robert I.	Harold E. Schneider, etal		1975 Sep.	17.		- 1	289 360	w/exceptions. Lot 1, Cert. Survey Map 264, Vol. 2, page 264,/
LUCE, Est. by Per.Rep	. Dorothy M		Robert L. Luce	403837 Q.C.Deed	1975 Oct. 2	23 2	2:25	PM	391 44	Pt: Lot 1 Block 2 Moore and Drown's Add. City Baraboo being Pt: NE <sup>1</sup> <sub>4</sub> SW <sup>1</sup> <sub>4</sub> Sec. 35-12-6
LUCE	Karen M.	Robert L.	Rodney K. Kopecky, etu	403838_ W. Deed	1975 Oct.		2:25	PM	391 45	Pt: Lot 1 Block 2 Moore and Drown's Add. City Baraboo being Pt: NE <sup>1</sup> <sub>4</sub> SW <sup>1</sup> <sub>4</sub> Sec. 35-22-6
LUCCHESE	, , , , , , , , , , , , , , , , , , ,	Rosalia(Klepal	) Anna Pihaniuk	403959 W. Deed	1975 Oct.	31 ]	10:15	AM		Lots 13,14,15,16, Unit No. 4 Lake Delton Sub.
LUCCHESE	Charles	Jan Take Car	Anna Pihaniuk	403960 Q.C.Deed	1975 Oct.	_31	10:15	AM		Lots 13,14,15,16 Unit No. 4 Lake Delton Sub.
LYCKBERG	and it will be desirable to the same and the	Richard Jon	Lawrence G. Frank, etu		1975 Nov.	12 8	3:30	AM		$E_{2}^{1}SE_{4}^{1}NE_{4}^{1}Sec. 34, T13N, R3E$
LUCEY	Bernadette	М.	Farmers_&_Citizens_Bank	404278 Mortgage	1975 Nov.	17 3	11:00	MA	651	Lots 5 and 6 Block 18 Turner & Grubb's Add. Vil. Sauk City
LUETH	Aileen K.	Richard D.	Robert J. Wedekind, etu		1975 Dec.		10:15	MA		$W_{\overline{2}}^{1}$ Lot 6 also Lot 7 Blk 5 Moore and Drown's Add. City Baraboo.
LUEDTKE	Helen Eugene R.	· · · · · · · · · · · · · · · · · ·	Farmers & Merchants Bank	405454 Mortgage		26	10:10			Pt: Lot 4 Blk 8 Titus Add. City Reedsburg
LUETKENS	Karen	Lee Allen	Wisconsin Finance Corporat				9:00	AM	100 265	Pt: Lots 2 & 3 Holt Pine Acres, Tn. Delton.
LUEBKE	Dicy Ruth	Richard A	Farmers & Merchants Bank	405550 Assign/L.C.	1976 Jan.	30 8	3:30	АМ	100_	Assigns Volume 324 of Deeds on page 247
LUSZCZAK	John	Sophia	Selfreliance Federal Credit Union	405717 Mortgage	1976		1:55	· .	100	Pt: $NW_{\frac{1}{4}}^{\frac{1}{4}}NW_{\frac{1}{4}}^{\frac{1}{4}}$ & $NE_{\frac{1}{4}}^{\frac{1}{4}}NW_{\frac{1}{4}}^{\frac{1}{4}}$ Sec. 16, T13N, R6E, Tn. Delt
LUETKENS	Jean A. Dennis H.		United States of America Farmers Home Administration	405778	1976	6			100	Lot 3 Blk 14 Clark's Second Add. City Reedsburg
LUEBKE	Dicy Ruth	Richard A.	Farmers & Merchants Bank	406024	1976		11:00		101	Finw: Pt: NFisw: Pt: SFisw: Sec. 18-13-4. SW
LUDER	Bonnabel S. Donald R.	Charles and the secondary controllers have a secondary or secondary of the	John Wachter, etal	406017 W. Deed	1970 Mar.	6	0:00	AM	110	Sec. 17, T13N, R4E, etc.  NELSEL Sec. 19; ElNWLSEL Sec. 19; SLESWLNEL Sec. 19 T9N, R6E, etc.
	Esther		William J. Luedtke, etux	406456 W. Deed	1976 Apr.		- 1	il	752	$NE_{4}^{1}SE_{4}^{1}$ Sec. 31, T13N, R4E. $SE_{4}^{1}SE_{4}^{1}$ Sec. 31, T13N, Pt: $W_{2}^{1}SE_{4}^{1}$ Sec. 31, T13N, R4E
	TIP OTICE			406541	1976		:30	MA	101	$NE_{1}^{1}SE_{1}^{1}$ ; $SE_{1}^{1}SE_{1}^{1}$ ; Pt: $W_{2}^{1}SE_{1}^{1}$ Sec. 31, T13N, R4E
LUEDTKE .	Esther		William J. Luedtke, etux	W. Deed	b			il.		
LUEDTKE		Mary D.	The Production Credit	406868	1976		1:20	PM	102 383	$SE_{\frac{1}{4}}SE_{\frac{1}{4}}$ Sec. 14, TllN, R5E
LUEDTKE LUEDTKE LUCKHARDT, Etal LUEBKE		Mary D.		406868 Mortgage 407356 Satn.	1976 Apr. 1976 May	22 : 14 :	1:20 1:50	· ·	102 383 103 126	SE <sup>1</sup> / <sub>4</sub> SE <sup>1</sup> / <sub>4</sub> Sec. 14, Tlln, R5E Pt: SWSW; SE <sup>1</sup> / <sub>4</sub> SW <sup>1</sup> / <sub>4</sub> ;SW <sup>1</sup> / <sub>4</sub> SE <sup>1</sup> / <sub>4</sub> ;Sec.13;NW <sup>1</sup> / <sub>4</sub> NE <sup>1</sup> / <sub>4</sub> Sec.24/ Volume 234 of Mortgages on page 440
LUEDTKE LUEDTKE LUCKHARDT, Etal	Esther Harvey	Margie	The Production Credit Association of Baraboo M. W. Million, etux	406868 Mortgage 407356 Satn. 407538	1976 Apr. 1976 May 197	22 : 14 :	1:50	PM	102 383 103 126 103	SELSEL Sec. 14, Tiln, R5E Pt: SWSW; SELSWL; SWLSEL; Sec. 13; NWLNEL Sec. 24/ Volume 234 of Mortgages on page 440
LUEDTKE LUEDTKE LUCKHARDT, Etal LUEBKE	Esther		The Production Credit Association of Baraboo	406868 Mortgage 407356 Satn. 407538 Mortgage 467651	1976 Apr. 1976 May 197	22 : 14 : 5 24	1:50 10:4	PM O AN	102 383 103 126 103 418 103	SE $\frac{1}{4}$ SEc. 14, Tlln, R5E Pt: SWSW; SE $\frac{1}{4}$ SW $\frac{1}{4}$ SE $\frac{1}{4}$ ;Sec.13;NW $\frac{1}{4}$ NE $\frac{1}{4}$ Sec.24/



(3½-D)	> LOCATE NAME	BY REFERENCE TO K	GENERAL  EYTABLE IN FRONT OF THIS SECTION.					mpc annother of means on		
FAULTLESS RECORD INDEX  G	RANTOR				DATE	OF R	ECEPTION	)N		
SURNAME	GIVEN NAMES A TO K	GIVEN NAMES L TO Z	GRANTEE	1. NO. OF INSTRUMENT 2. KIND OF INSTRUMENT	MONTH	DAY	HOUR	PART OF DAY	1. BOOK 2. PAGE	DESCRIPTION OF LANDS
LUKAS	Juliette Henry A.		Robert E. West, etux.	407718 Mortgage	1976 June	1	11:00	AM	103 695	Pt: SW4SW4 Sec. 21, T13N, R6E, Vil. Lake Delton.
LUETKENS, Etal		Paula L. (Rol	de) Dennis J. Luetkens ,e	408117 ux W. Deed	1976 June				I Commente not require the times.	Pt: $NE_{\frac{1}{4}}^{\frac{1}{4}}SE_{\frac{1}{4}}^{\frac{1}{4}}$ Sec. 9, T12N, R6E, Tn. Delton
LUETKENS	Dennis J.	Paula L. Lois A.	The Baraboo National Ban Baraboo Federal Savings	408118 Mortgage 408705	1976 June 1976	18	3:50	PM	104 300 <b>105</b>	Pt: NELSEL Sec. 9, T12N, R6E, Tn. Delton.
LUETHY		William W. Lois A.	and_Loan_Association	Mortgage 408713	July		10:40	AM	170	Pt: SW4SE4 Sec. 34, T12N, R6E
LUETHY .		William .W.	Eugene E. Robkin, etux	W. Deed	July	15	2:10	PM	105 181 105	Pt: $NE_{\frac{1}{4}}^{1}NE_{\frac{1}{4}}^{1}$ Sec. 35, Tl2N, R6E
LUEBKE	Harvey H.	Margie	Rose M. Messer	408740 W. Deed			11:1	7 AM	218	Lots 3 & 4 Blk 43 City Baraboo form. Adams
LUEBKE	Dicy Ruth	Richard A.	Steven R. Jones, etux	409238 Land Cont. 409327	1976 Aug. 1976	10_	8:00	AM	105 922 106	Pt. SEANWA, Sec. 18-13-4, Town of Winfield.
LUSTY, Estate	Beverly B.		Gordon C. Lusty	Cert.Term, 409508	Aug. 1976	12_	3:30	PM_	116	Pt. lots 4 & 5 Blk. 10 Turner & Grubbs Add. Vill. Sauk C. Pt: Lots 4 and 5 Block 10 Turner and Grubb's
LUSTY, Est. by Co-	er.Rep. Gorde Edith M.	h_C.	William J. Cody, etux				9:0	ф_АМ		Add. Village of Sauk City
LYON, Etal	Clifford L.		Farmers & Citizens Bank	Mortgage	Aug. 1976	<b>25</b>	11:00	AM	521	Pt: Lots 2,3,4, Blk 25 Orig. Plat Vil. Sauk City
UEDERS, Est. by Per	Rep. Alma_		Ronald K. Nelson, etux	W. Deed	Sep 19		. 9:1	5 AM		Lot 12 Blk 5 Orig. Plat City Reedsburg(SE NW Sec. 10-12
LUNDGREN, Etal	David		Farmers & Citizens Bank	409752 Mortgage 410289	Sept.	1	8:30	AM		Pt: $NW_{\overline{\mu}}^{1}SW_{\overline{\mu}}^{1}$ Sec. 12, T9N, R6E
LUEBKE	. Dicy Ruth	Richard A.	Gary K. Ekes, etal	Land Cont	. Sep	. 29	10:1		521	Lot 1 Cert. Surv.Map 430 Vol. 2 Cert. Surv. Page 1 30
LYNCH	Juliana M	GROWNERS HEREOGRO A HARVEST STORM TO THE STORM OF THE STO	T. Dale H. Hinz, etux	410617 W. Deed 410950	197 Oct.		2:30	PM	108 53 108	Lot 1 Blk . 9 Case's Sub. City Baraboo  Lot 13 Blk 4 Victory Heights Add. city of Baraboo
LUSBY		Mary E. Richard D. Mary E.	Patrick E. Stone, etux	W. Deed 411018	Nov. 1976	1	2:25	.PM	517 108	w/except.  Blk. 4
USBY	C	Richard D.	Patrick E. Stone, etux	W.Deed	Nov.	3	10:50	ΜĄ	633	Pt. lots 13 & 14/Victory Heights Add. City Baraboo.
YON, etal	Clifford L.		Daryl Fredine, etux	411002 W. Deed 411213	1976 Nov. 1976	3	8:30	AM	108 607 108	Pt. NEuseu, Sec. 10-9-6, Town of Prairie du Sac, etc.
UEBKE	Dicy Ruth	Richard A.	Stanley D. Price, etal	Land Contr 411295		15	9:40	MA		Pt: SE4NE4 Sec. 18, T13N, R4E
UEDTKE	Helen Eugene R.	Albertalis disconnected of the control of the contr	Farmers & Merchants Bank	Mortgage 411356	Nov.	18	10:30	AM	125	Pt: Lot 4, Block 8, Titus Add.City of Reedsburg. Pt: NW\(\frac{1}{4}\) Sec. 18, T13N, R4E, Tn. Winfield. Pt: SW\(\frac{1}{4}\) SENE, NE\(\frac{1}{4}\) NE\(\frac{1}{4}\) Sec. 18, T13N, R4E
UEBKE	Dicy Ruth	Richard A.	John Winkler, etux	Land Contr			4:20	PM	209	Pt: $SW_{\overline{4}}^{1}NE_{\overline{4}}^{1}$ , SENE, $NE_{\overline{4}}^{1}NE_{\overline{4}}^{1}$ Sec. 18, T13N, R4E
LUEBKE	Dicy Ruth	Richard A.	Arah R. Leonard, etux	411630 Land Contr 411649	197 Dec. 1976	6	1:30	PM	109 615 109	Pt: $SW_{4}^{1}NW_{4}^{1}$ Sec. 17, T13N, R4E, etc.
LUEBKE	Dicy Ruth	Richard A.	William M. Metcalf, etux	Land Contr			2:30	PM		Lot 1 Cert. Surv. 457
JUEBKE	Dicy Ruth Kathy	Richard A.	Frank P. Scamardi, etux	Land Contr. 411783	Dec.		8:30	AM	816 109	Cert. Surv. 448 in $SW_{\overline{\mu}}^{1}NE_{\overline{\mu}}^{1}$ Sec. 18, T13N, R4E Undivided int. in $E_{\overline{\nu}}^{1}NW_{\overline{\mu}}^{1}$ & $NW_{\overline{\mu}}^{1}NE_{\overline{\mu}}^{1}$ Sec. 10,
UTZ	Ernst	ANTONIA MARKANIA MARK	Hans A. Rass	W. Deed 411820			8:30	_AM		T13N, R4E w/except
LUEBKE	Dicy Ruth	Richard A.	William M. Metcalf, etux	Land Contr 412047	Dec.		11:3	AM	872 110	Lot 1 Cert. Surv. 459
LUCE, Etal	e. 10 MPTRTSSREEM Manuscribus no 200 de dissaurantssreemententistische	Robert L.	Curt Page, Jr., etux	W. Deed 413387	Dec.2	7	3:07	PM		Lot 5 Blk 4 Peck's Sub. City Baraboo Lot 1 Blk 4 Mott's Addition to Reedsburg being
LYCKBERG	Freda	· A ANDOOR OF THE THE AND ALL ALL AND AND ALL A	Freda Lyckberg, etal .	W. Deed . 413571	Mar. 1977	15	8:30	AM	378 112	Pt: SWHNEH Sec. 10-12-4 Volume 177 of Deeds on page 536.
LUEDTKE, Estate	- Annual Chicago (10 to 10 to	Paul B.	Iona Luedtke App.Tr	ans.Jt.Prop. 414017	Mar.	24	8:30	ΜAΩ	647	Pt. NW4SE4, Sec. 9-12-4.
LUEBKE	Harvey	Margie E.	Gerald G. Haskins, etux	Satn. 414063	Apr.	15	2:30	PM	455 113	Volume 277 of Mortgages on page 580  Lot 1 Cert.Map #264 recorded in Vol.2 Cert.Surveys
LUCZAK.		Virginia Robert I.	William O.Jones, etux Western Federal Savings	L.Contract 414257	Apr. 1977		9:55		524 113	on page 264, w/except. See record.
UETKENS	Karen	Lee Phyllis L.	and Loan Association .	Mortgage 414582	Apr. 1977				820	Pt: Lots 2 & 3 Holt Pine Acres, Tn. Delton
UKE	and the Supplications and the second of the	Roy E.	Sauk County Highway	Hwy Conv. 414649	Маў 1977	9	3:17	PM	114 328 114	Pt: $NW_{\mu}^{1}SW_{\mu}^{1}$ Sec. 7, T13N, R6E, Tn. Delton
UEBKE	Dicy Ruth	Richard A.	William M. Metcalf, etux	Land Cont 414823	r. May 197	7	10:2	i l	114	Lot 1 Cert. Surv. 449 Vol. 2 Cert. Surv. Page 449
LUEBKE	Georgiana M.		Duane R. Manglos, etux	W. Deed 415197	May 197	19 7	10:1	1 1	1 776	Lot 3 & Pt: Lot 2 Blk 1 Vil. West Baraboo form.Lyons
LUEPKE	Carol	Walter K.	Farmers & MerchantsBank	Mortgage 415295	June 1977	3	8:30		115	Lot 14 & 15 Blk 1 Friede's Add. City Reedsburg Pt: NEuswu Sec. 10-12-4(Assessor's Plat Lot 135
JUEPKE	Carol	Walter K.	Farmers & Merchants Bank	Mortgage 415511	June   1977				t- ·	City Reedsburg) Lots 3,4,5,6,7,8 Blk. 7 Orig. Plat Vill.
LUKES .	Claudia Mae W	ard	Daniel LeDesma, etal.	W. Deed 416246	June 197	14 7	2:00		117	Ableman now Vill, Rock Springs.
LUEBKE	Harvey Florence		John E. Roche, etux	Satn. 416472	July 1977	13	11:5	AM	25 117	Volume 180 of Mortgageson page 406
LUEHRS	Alvin W.	· Allen Basse sid as a since single program are major for a since side of the	Marvin E. Holtz, etux	W.Deed 416593	July 1977	22	9:27	1 1	401 117	Pt. $NE_{4}^{1}NE_{4}^{1}$ , Sec. 30-12-5.
LUEBKE	Dicy Ruth	Richard A. Theresa	Steven R. Jones, etux The First National Bank	W. Deed 416761	July 1977	27	SERVICION DEL COMPANI		117	Pt: NE <sup>1</sup> <sub>4</sub> SW <sup>1</sup> <sub>4</sub> Sec. 18, Tl3N, R4E, Tn. Winfield
LUCHYN	. a manufacturation and discontinuous and account of the section of section o	Nicholas Phyllis L.	and Trust Company of Barab General Telephone		Aug.		-	l 1	803 118	Lot 7 Blk 35 City Baraboo form. Adams, etc.
LUKE	modeladosamos que comenciamento de constitución de el comencia de comencia de comencia de comencia de comencia A	Roy E.	_Company_of Wisconsin	Esmt. 417404	Aug. 1977	ŀ			75 118	Pt: Frac. W2SW4 Sec. 7, Tl3N, R6E, Tn. Delton
YCKBERG, Est.	. Freda		Amber Viola Reierson	Appl.Trans	Aug. 1977	29	8:30	AM	119	Reel 112 Image 378
LUEBKE, Est.		Walter G.	Clara L. Luebke	0rd.Sum.Set 418149	1977		7.2		119	
LUETKENS	Dannis J.	Paula L.	Lynn E. Turner etux	W. Deed 418236	Sep.				120	Pt: NE <sup>1</sup> / <sub>4</sub> SE <sup>1</sup> / <sub>4</sub> Sec. 9, T12N, R6E, Tn. Delton Pt: Assessor's Outlot 71 Vil. Merrimac being
LYON, Receiver	_Clifford	Virginia	Bartlett A. Olson, etux	Q.C.Deed 418486	Sep. 1977	29	1:30	PM	41 120	in Pt: NW4SE4 Sec. 2, TlON, R7E  Lot 1 Cert. Surv. Map 264 Volume 2 Cert. Surv.
LUCZAK		Robert I.	William O. Jones, etux	W. Deed	Oct.	10	1:15	PM	396	on page 264

FAULTLESS RECORD INDEX			EYTABLE IN FRONT OF THIS SECTION.							(34=E)
	RANTOR GIVEN NAMES A TO K	GIVEN NAMES L TO Z	GRANTEE	1. NO. OF INSTRUMENT 2. KIND OF INSTRUMENT	I	OF R	ECEPTIC HOUR	┯┥	1. BOOK 2. PAGE	DESCRIPTION OF LANDS
			Tomah Savings and	418472	197	7 ,	1200	E AN	120	
LUKE	Debra(Abbeduto	) LeRoy	Loan Association	Mortgage 421504	1978		10:3	[	125_	Lot 1 Cert. Surv. 587 Vol. 3 Cert. Surv. Page 587 Lots 11 thru 14, 50 thru 53, 57 thru 60 Dells
LUX, Est.	Joseph B.		Bernardine Thorson	Appl.Tran. 421932	Mar. 1978	_3_	8:30	AM	24 125	Manor Unit 3 Tn. Delton, Vol. 310 Page 495  Volume 256 of Mortgages on page 631. E3/4 Lot 5
LUEBKE,	Harvey H.	Margie E.	Dale V. Leatherberry, etux J. A. Verthein		Mar. 197	21 8	10:5	MA o		Block 9 City Baraboo form. Adams Lots 19 thru 23 and Pt: Lot 24 First Add. Hyer'
LUSBY, Etal		Mary E. Richard D.	Construction Co., Inc., eta		. Mar.	21	11:3	MA P	606	Add. City Baraboo
LUETKENS, Etal		Norbert	The Reedsburg Bank	Mortgage	Apr.	11	8:45	AM	126 225	Lot 1 Cert. Surv. 352 Vol. 2 Cert. Surv. Page 352 being Pt: Lots 5,6,7 Blk 2 Logan's Add. Vil. SWLSWL Sec. 13 w/except; SELSWL Sec. 13; LoganVill SWLSEL Sec. 13; NWLNEL Sec. 24; SELSEL Sec. 14-11
LUCKHARDT, Etal	Approximate as collecte with the Association collected and association collected association and association collected association and association and association association and association associa	Mary D.	Production Credit Association of Baraboo	422627 Mortgage	1978 Apr.	19	1:55	PM	126 777	SWESWE Sec. 13 W/except; SEESWE Sec. 13; SWESKE Sec. 13; SWESEE Sec. 14-11
LUNDE	Julane T. George M.		State of Wisconsin Depart- ment of Veterans Affairs	422869 Mortgage	May 7	2	8:30	AM	127 170	Pt: $SE_{\mu}^{1}NE_{\mu}^{1}$ Sec. 13, Tl3N, R3E
LUNDE			State of Wisconsin Depart- ment of Veterans Affairs	422913 Mortgage	1978	- 1	LO: 55		127	Pt. lot 13, lots 11 & 12 Klotz's Sub. Vill. Praindu Sac, pt. SE <sup>1</sup> 2NW , Sec. 1-9-6, etc.
LUEDTKE		Nancy M. Lawrence F.	Dale_ESchultz,_etux	422915	1978		L:35		127 243	Pt. lot 8 Blk. 40 City Baraboo form. Adams.
LUCIN	Catherine T. Anthony J.	1 7	Cal's Inc.	W. Deed W. Deed	May 1978 May	1	3:10	AM	127	Lot 4 Indian Heights Sub. in Gov. Lot 6 Sec. 10- 10-7 Tn. Merrimac
LUEDTKE		Nancy M. Lawrence F	The First National Bank and Trust Co. of Baraboo	423260 Mortgage	1978 May	3		PM	127 750	Lot 8 Rolling Meadows Sub. City Baraboo being Pt: NWWNEW Sec. 35-12-6
LUCKENSMEIER, Est.	Fred		Anna A. Banks	423860 Cert.Descen	197	3	1:30		128	
1 / Salate 1 / H   International P of the Salate Sa	rreu	Lois A.		424207	1978		3:15		129 M 339	
LUETHY		William W.	-	424303	1978				129 M 470	
LUEBKE	Dicy Ruth	Theresa	Arah R. Leonard, etux The First National Bank	W. Deed 424769	1978	26		1. ^	130 150	SWHNWH Sec. 17, T13N, R4E, etc.
LUCHYN		Nicholas (	nd Trust Co. of Baraboo	Mortgage 425038	1978		3:40		130	Pt: Lot 7 & 8 Blk 35 City Barabo form. Adams  Lot 2 & W <sup>1</sup> <sub>4</sub> Lot 1 Block 5 Village of North Freedo
LUND, Est. by Per. Re	p. George O.		Dawn R. Fuller	Per.Rep.Dee	1978				132	ete
LUKE	Debra Dorothy C.	LeRoy	Wisconsin Savings Associat		Sep 1	L3	8:30	MA	518 132	Lot 1 Cert. Surv. 587 Vol. 3 Cert. Surv. Page 58
LUETKENS	Kenneth_	·	Kenneth Luetkens, etux estern Federal Savings	Q.C.Deed 427066	Sep.	18	8:15	AM.	614	Pt. NELNWI, Sec. 1-11-6 City Baraboo.
LUCE	Charles F.			Mortgage 427457	0ct.	17	9:30	MA C	133 634	Pt: SET Sec. 34, T12N, R6E, Vil. West Baraboo
LUCKHARDT, etal		Mary D. Mark A.	and Trust Company of Barat Circle Pines	oo Mortgage	Nov. 1978	_1	2:21	PM.	134 274 136	Pt. SW\(\frac{1}{4}\)SE\(\frac{1}{4}\); SE\(\frac{1}{4}\)SW\(\frac{1}{4}\)SE\(\frac{1}{4}\), Sec. 13; NW\(\frac{1}{4}\)NE\(\frac{1}{4}\), Sec. 14, all 11-5.
LUTE	Helen E.	Paul D.	Dairy Farm, Inc.	Assign.L.C. 429007	Dec.	18	3:20	PM	249 136	Reel 118 Image 779
UEDERS	Blanche M.	Rueben M.	Richard L. Grover	W. Deed 429308	Jan. 1979	10	10:0	ф Ам		Lots 8 & 9 Blk 12 Clark's Second Add. City Reed
LYON, Est.	Emily R.		Douglas L. Lyon	Cert. Ter. 429748	Jan. 2	24	11:10	MA_D	371_	Lot 970 Hidden Spring Add. Branigar's Dutch Holl
LUEDIKE	Delores R.	William J.	William J. Luedtke, etux	W. Deed	Feb.	20	8:30	AM	138 42	$SE_{\mu}^{1}NE_{\mu}^{1}$ ; Pt: $NE_{\mu}^{1}SE_{\mu}^{1}$ Sec. 30, Tl3N, R4E
LYNCH	Evelyn J.	William N. II	Louis Barreau, Jr., etux	430149 W.Deed	Mar.	14	9:00	AM	138 _639	$NE_{\mu}^{1}SW_{\mu}^{1}$ , $SE_{\mu}^{1}SW_{\mu}^{1}$ ; $SW_{\mu}^{1}SE_{\mu}^{1}$ , Sec. 27-12-7 In. Greenfi
LUETKENS	The second secon	Verna D.	Robert L. Luetkens	430812 Q.C.Deed	1979 Apr.	17	8:30	AM	139 618	Pt: $SE_{\mu}^{1}SW_{\mu}^{1}$ & Pt: $SE_{\mu}^{1}SW_{\mu}^{1}$ Sec. 19, T12N, R4E
LUETKENS	The contraction of contraction where the contraction of the contractio	Robert L.	The Reedsburg Bank	430859 Mortgage	1979 Apr.	18.	10:0	MA O		Pt: SE <sup>1</sup> <sub>4</sub> SW <sup>1</sup> <sub>4</sub> Sec. 19, Tl2N, R4E
LUEHRS, Estate	_Alvin_W,	- partings galabity was commonwed trims , makedy support or 500 600, f. f. s.	Florence Luehrs	430924 Fin.Jdgmt	1979 Apr.	20	3:20	PM	139 800	Lot 3 Baumgarten's 1st Add. City Reedsburg.
LUNDE		Rachel I. Steven H.	Larry C. Roelke, etux	431395 Q.C.Deed	1979 May	9	2:25	PM	140 530	Pt. lot 12, lot 11 Klotz's Sub. Vill. Prairie du Sac, pt. SE <sup>1</sup> 4NW <sup>1</sup> 4, Sec. 1-9-6.
LUEBKE, Plaintiffs	Dicy Ruth	Richard A.	Defendants William M. Metcalf, etal,	431736 LisPens	1979 May	24	8:30	MA		Lot 1 Cert. Survey No. 449, rec. Vol. 2, page 44
LYON	John	Marylee	Bank of Prairie du Sac	432006 Mortgage_	1979 June	4	1:40	PM	141 539	Lot 16 Grandview Plat loc. $SW_{\mu}^{1}SW_{\mu}^{1}$ , Sec. 1-9-6 Vill. Sauk City.
4	Erma	The second second	June E. Albertus	432211 Land Cont.	1979				539 141 836	Lot 11 Blk. 5 Orig. Plat City Reedsburg.
LUEDTKE, etal	Le	ster F. Olive Laurence F.	G. Roger W. Birdsill, etux	432231 W.Deed	1979	12			141 860	Pt. SW4, Sec. 3-12-4.
LUEBKE, Plaintiffs	Dicy Ruth	Richard A.	Defendants William M. Metcalf, etal/	432510 Lis Pens	1979 June	- 1			5 300	Pt. NE4SW4, Sec. 18-13-4. Lot 1 Cert. Survey No.
LUEBKE, Plaintiffs	A SECRETARIAN SEC. SEC. SEC. SEC. SEC. SEC. SEC. SEC.	Richard A.	Defendants William M. Metcalf, etal/	432511 Lis Pens	1979 June				5	Pt. NE4SW4, Sec. 18-13-4. Lot 1 Cert.Survey No.
And the second s	Dicy Ruch	Theresa		432675	1979	- 1			142	
LUCHYN	Esther A.	Nicholas	James R. Ford, etal		IF6.65	1	12:3 8:30		142	Pt: Lots 7 & 8 Blk 35 City Baraboo form. Adams Pt: SELNW Sec. 29, Tl4N, R4E, Juneau County
LUKE	Jerry E.	Theresa	The Reedsburg Bank The First National Bank &	Mortgage 432743	July 1979				142	
LUCHYN	and the state of t	Nicholas	Trust Co. of Baraboo	Mortgage 432760	July 1979		3:30		142	Pt: NW NET Sec. 2, Tlln, R6E, City of Baraboo.
LUNZMAN	Evelyn A.		Jeffrey B. Haertlein, etux	433384	1979			50 AI	143	
LUETHY, Est.	Ernest		Charlotte Luethy	Ord.Sum.Set 433769	1979		10:0		144	Pt. SE <sup>1</sup> <sub>4</sub> SW <sup>1</sup> <sub>4</sub> Sec. 6, TllN, R7E, Tn. Greenfield Parcel, 4 Cert. Survey No.15 rec. Vol. 1, page 15
LUETH	Aileen K.	Richard D. Theresa	Guy L. Merkel, Sr., etux	W.Deed 433881	Aug. 1979	٠ ا		i	436 144	pt. NW\(\frac{1}{4}\)NW\(\frac{1}{4}\), Sec. 18-8-3.
LUCHYN	sonal Represer	Nicholas	Daniel E. Edwards, etux	Q.C.Deed 434383	Aug. 1979	22	10:5	5 AM	616 145	Pt. NWHNEH Sec. 2, TllN, R6E, City Baraboo
LUECK, Estate by/	Edna O. sonal Represer		Robert W. Lang, etal	Cont.Sale 434384	Sep. 1979	14	10:55	AM	420	Apt. 3 Bldg. D Bluffview Courts Town Sumpter.
LUECK, Estate by/	Edna O.	200 0TAC	Robert W. Lang, etal	434364 Asgmt.Lease 436195		14	10:55	AM	145 422 148	Assignment of 50 yr. Lease, See Record. Lot 4 Cert Surv 45 in Vol. 1 Cert Surv Page 45
LYNK	Jeanette R	William G	Leslie M Klingberg, etux	W Deed	Dec 1980	10	8:30	AM		in $NW_{\mu}^{1}NW_{\mu}^{1}$ Sec 12-13-3 Tn LaValle  Lake Sub
LUDWIG	Carol O.	- saint riskin- annantina rakonharinakoakoakoakoakoakoakoakoakoakoakoakoakoa	Norman F. Ludwig, Jr.	437412 0.C.Deed 438233	Feb. 1980	25	8:30	AM	395 151	Lot 735 Green Knoll Add. Branigar's Dutch Hollow
LUETH	Aileen K.	Richard D.	Lillian H. Prosek	W. Deed		10	2:30	PN		Pt. Lot 8 Blk 39 City Baraboo form . Adams

34-F GRANTOR DATE OF RECEPTION NO. OF INSTRUMENT GRANTEE DESCRIPTION OF LANDS HOUR PART GIVEN NAMES A TO K GIVEN NAMES KIND OF INSTRUMEN 2. PAGE MONTH DAY SURNAME Pt.  $SW_{4}^{\frac{1}{4}}SW_{4}^{\frac{1}{4}}$  Sec 13;  $SE_{4}^{\frac{1}{4}}SW_{4}^{\frac{1}{4}}$  Sec 13;  $SW_{4}^{\frac{1}{4}}SE_{4}^{\frac{1}{4}}$  Sec 13;  $NW_{4}^{\frac{1}{4}}NE_{4}^{\frac{1}{4}}$  Sec. 24,  $SE_{4}^{\frac{1}{4}}SE_{4}^{\frac{1}{4}}$  Sec 14, T11N, R5E 439914 Production Credit 22 1:40 PM Mary D. LUCKHARDT, Etal Association of Baraboo Mortgage July 439981 William M. Metcalf, etal, Ifdt. Pischens 1980 154 Volume 5 of Lis Pens on page 298 Dicy Ruth Richard A. LUEBKE, Ptff. 28 8:30 AM 489 July 1980 July 28 8:30 AM 154 490 439982 Lot 1 Cert. Surv. 449 in Vol. 2 Page 449 William M. Metcalf, etux W. Deed LUEBKE : Dicy Ruth Richard A. 440090 1980
William M. Metcalf, etal, Dfdt. Lfghfens. July 31 8:30 Lot 1 Cert. Surv. 457, & Lot 1 Cert. Syrv. 459 154 Dicy Ruth Richard A. LUEBKE, Pttf. Vol. 5 of Lis Pens on page 300 \_635 154 738 440159 1980 LUEBKE Dicy Ruth Richard A. William M. Metcalf, etux W. Deed 11:15 Lot 1 Cert. Surv. 457 Vol. 2 Page 457 Aug. 154 Volume 5of Lis Pens on PAge 300.  $E_2^{\frac{1}{2}NE_{\frac{1}{4}}SW_{\frac{1}{4}}}$  Sec 18, T13N, R4E &  $W_2^{\frac{1}{2}NE_{\frac{1}{4}}SW_{\frac{1}{4}}}$  Sec 18, T13N, R4E 440256 Dfdts. 440256 William M. Metcalf, etal, Dschg.L.Pen 1980 Aug. 8 8:30 AM 890 LUEBKE, Ptff. Richard A. Dicy Ruth 440445 1980 Lot 10, pt. lot 9 Blk. 14 Vill. Lyons, LYBEK, Estate Edward G. Ord.Sum.Set. 440726 18 3:25 PM 23<sup>1</sup>4 155 Lucy M. Lybek Aug. 1980 now Vill. West Baraboo. John Dankert, etal Mortgage 8:30 AM 658 p.t Lot 10 blk 3 Vil. Prairie du Sac, LUKENS, Etal Carole J. Sep. 2 155 797 440823 1980 2:00 PM William M. Metcalf, etux LUEBKE Dicy Ruth Richard A. W. Deed Sep 5 Lot 1 Cert. Surv. 457 Vol. 3 Page 457, Pt. Frac. 4, Sec. 34, Tl2N, R7E; pt. SZSETNWT; NWTSET;
NWTNWTSWT; EZSWTSWT; EZNWTSWT; NETSWT, Sec. 35-12-7w/excep. etc. 441078 1980 156 Lester M. Lurvey 1:40 349 LURVEY, Estate Mildred\_A. Cert.Term. Sep. 441935 1980 ₽er. Rep.DeedNov.3 157 727 E1/3E $\frac{1}{2}$ W $\frac{1}{2}$ NE $\frac{1}{4}$  Sec 25, Tl2N, R6E. E $\frac{1}{2}$ W2/3E $\frac{1}{2}$ W $\frac{1}{2}$ NE $\frac{1}{4}$  Sec 25, Tl2N, R6E 1:30 PM LUSBY, Est. Alta Roger M. Hillmer, etux 1980 158 442414 Q.C.Deed\_ 442504 3:40 PM LYNCH Thomas J. Laura C. Lynch Nov. 25 .699. NEUNEU, Sec. 34, Tlln, R5E Town Freedom. Pt  $NW_{\overline{L}}^{1}NW_{\overline{L}}^{1}$  &  $NE_{\overline{L}}^{1}NW_{\overline{L}}^{1}$  Sec 27, T13N, R5E, pt  $NW_{\overline{L}}^{1}NW_{\overline{L}}^{1}$  Sec 27, pt  $NW_{\overline{L}}^{1}NW_{\overline{L}}^{1}$ , &  $SW_{\overline{L}}^{1}NW_{\overline{L}}^{1}$  Sec 27-13-5. 1980 158 8:30 Leon K. Miller 2 MA Bernadine L. Thomas J. Land Contr Dec. 834 LYNCH 1980 442850 159 475 LUETKENS Dennis J. Dec. 22 2:45 PM Paula L. The Baraboo National Bank Asgmt.L.C. Reel 141, Image 367.

IP LOCATE NAME BY REFERENCE TO KEYTABLE IN FRONT OF THIS SECTION LER CO., MILWAUKEE Y-88384 DATE OF RECEPTION GRANTOR 1. BOOK DESCRIPTION OF LANDS GRANTEE GIVEN NAMES GIVEN NAMES KIND OF INSTRUMENT 2. PAGE HOUR A TO K L TO Z 348243 1966 233 HOUSEHOLD FINANCE CORPORATION Kenneth J. Ender, etux Jan. 10 8:30 AM 202 Volume 228 of Mortgages on Page 377 Release 348930 1966 234 Vernon M. Faber, etux Release 8:30 AM 17 329 Volume 230 of Mortgages on Page 266.

Lots 16, 17, 18, 19, Rivercrest Subdivision to City of Baraboo. (Subject to Restricted Covenants) Mar. 349525 W.Deed State Historical Society of Wisconsin 1966 HISTORIC SITES FOUNDATION, INC. Apr. 21 | 1:45 PM 191 349704 1966 329 HILLTOP MOTEL, INC. Sha Ray Enterprises, Inc. 8:30 AM Part: NE4SW4 Sec. 16, T13N, R6E. L.Cont. May 376 Village of 349766 1966 Lake Delton, Etal HOUSE OF EMBERS, INC., Etal 8:30 AM 9 May Parcel of Land in Plat of DellsManor, Vil. Delton. Lis Pen. 207 349941 Release 1966 235 HOUSEHOLD FINANCE CORPORATION Hermine C. Nimmow 19 8:30 AM Volume 228 of Mortgageson Page 130. May 329 .349968. 1966 State Historical HISTORIC SITES FOUNDATION, INC. Part NEANWA Sec. 1, Tlln, R6E, City of Baraboo. May 20 11:30 AM \_\_636 Society\_of\_Wisconsin,Inc W.Deed. 1966 .350161 \_235. HOME OWNERS! LOAN CORPORATION Mrs. Paul Karll, etal Satisfaction June 2 4:10 PM .325. Volume\_100\_of\_Mortgages\_on\_page\_77 350215\_ 1966 ..235 Release HOUSEHOLD FINANCE CORPORATION Lester E. Ebsen, etux. June 8 8:30 AM ..: 368... Volume 232 of Mortgages on page 436. 350247\_ 1966 .330... .Pt: NE4 SW4 Sec.16, T13N R6E. HILLTOP MOTEL, INC. Village of Lake Delton Easement <u>June</u> 176 350444 Mortgage 235 1966 Part of Lots 6 and 7, Block 2, Clark's Addition HAGEN OIL CO., Etal Farmers & Merchants Bank June | 22 8:30 AM | 516 to\_the\_City\_of\_Reedsburg。\_ 350846... ..331 Lot 3 Certified Survey #4, in SE4 SW4 Sec. 14, 1966 July 19 8:30 AM T13N\_R6E. HELVAR, INC. Ernest C. Rangus, etux W.Deed \_16. Baraboo Federal Savings .332. 351572-1966 HOUSEHOLD FINANCE CORPORATION Lot 9, Blk 2, Crawford's Addition to City of Baraboo & Loan Association Sub.Aomt. \_63-Aug. .351573: 1966 236 HOUSEHOLD FINANCE CORPORATION .585. Release. 29 4:30 PM Volume 207 of Mortgages on page 310 Charles E. Doro, etal Aug. 351574 .236. 1966 HOUSEHOLD FINANCE CORPORATION Volume 213 of Mortgages on page 175 586 Charles 🖒 Doro, etal Release 351575 1966 236 HOUSEHOLD FINANCE CORPORATION Charles L. Doro, etal -587-Release 351737 29 4:30 PM -Volume\_216\_of\_"ortgages\_on\_page\_319 236 712 1966 HOUSEHOLD FINANCE CORPORATION Victor H. Wedekind, etux 9 8:30 AM Volume 234 of Mortgages on Page 632. Release Sept. 351751 1966 332 238 Laura Bohen King, Dfdt. Stipulation Sept. 12 9:05 AM HARPER METHOD, Etal, Ptffs. See\_Record 351752 \_332 \_239 1966 HARPER METHOD, Etal, Ptffs. Laura Bohen King, Dfdt. Sept. 12 9:05 AM (Order of Dismissal and Discharge) Order 351783 237.... **1**966 Sept. 14 8:30 AM .HOUSEHOLD FINANCE CORPORATION Charles E. Doro, etux Volume 228 of Mortgages on Page 36. Release Pt: Lot 32 Blk 8, S.Park Add City of Reedsburg. Pt: NE | NE | Sec. 15, T12 N R | E. 352030. 1966 332 3 8:30 AM W.Deed City\_of\_Reedsburg & RETIREMENT FUND
HIGHWAY PAVERS INC. EMPLOYEES' PROFIT SHARING 352225 333 William J. Ryan, etux McDeed 17 8:30 AM 58 Part  $E_2^1$  NE $\frac{1}{4}$  Sec. 3, Tl2N, R6E. Oct. 333 1966 Part SE corner Sec. 2-11-6; Part NE corner Sec. 11-352309 21 9:45 AM HERFORT CANNING COMPANY, INC., FRANK Lawrence Herfort 157 11-6; ETC.... Oct. W.Deed 237 464 352355 Release 1966 Oct. 26 8:30 AM HOUSEHOLD FINANCE CORPORATION Volume 233 of Mortgages on Page 21. Elmer Hissey, etux 1966 333 352397 HERFORT CANNING COMPANY, INC., FRANK City of Baraboo Part NW4NE4 Sec. 2, TllN, R6E, City Baraboo. 28 10:20 Oct. Easement 352497 Part NE4NE4 Sec. 8, Ton, RLE; Part NE4NE4 Sec. 8 333 1966 H. J. R. INC. 362 237 606 Delmar Ring, etux T9N, RhE: ETC. Assignment of Real Estate Mortgage W.Deed 4 3:10 PM Nov. 352559 1966 Volume 236 of Mortgages on Page 485 AM, Asgmt Mtg. 10 9:30 HANKSCRAFT COMPANY PENSION PLAN TRUST, By Tr. Nov. The Reedsburg Bank 237 Assignment of Real Estate Mortgage 352560 1966 HANKSCRAFT COMPANY PENSION PLAN TRUST, By Tr. The Reedsburg Bank 608 Volume 236 of Mortgages on Page 223 10 8:30 AM Asgmt. Mtg. Nov. 353149 11966 334 Edwin Krenz, etal Part NE SW Sec. 16, Tl3N, R6E 30 9:20 AM W.Deed Dec. 286 HILLTOP MOTEL, INC. ~353<u>1</u>199 1967 334 Jan. 4 Warn Enterprises, Inc. 8930 greement HILLTOP MOTEL, INC., Etal AM Land in the Village of Delton: See Record 326 353305 1967 238 Vernon M. Faber, etux HOUSEHOLD FINANCE CORP. Jan. 16 8:30 AM Volume 233 of Mortgages on page 665. Release 538 1967 Jan. 30 8:30 AM 641 Powerof Attorney:
Part SW Cor. SW4NE4 Sec. 29, Tl3N, R6E;
Part SE4NW4 Sec. 29, Tl3N, R6E, ETC..... HOUSEHOLD FINANCE CORPORATION B. J. McGettigan 238 Feb. Mortgage 3 1:15 PM E. E. Berkley HOFFMAN'S ISHNALA, INC. 696 1967 State Historical Society 353976 335 of Wisconsin State Historical Society Pt: NW NW Sec. 1 TllN R6E. Mar 1967 503 335 W.Deed 354022 HISTORIC SITES FOUNDATION, INC. 2:30 PM Mar. 16 1:45 PM HISTORIC SITES FOUNDATION, INC. of Wisconsin 551 Part SW Cor. NW NW Sec. 1, Tlln, R6E; W.Deed \_354097. 1967 335 HILLTOP MOTEL, INC., Etal . Warren R. Schultz, etux 649 240 Mar. 23 8;30 AM Land Cont. Pt: NE4 SW4 Sec. 16, T13N\_R6E. 354997\_ 1967 Hermine C. Nimmow HOUSEHOLD FINANCE CORPORATION Volume 220 of Mortgages on Page 54 2**6** 9:15 AM 442 May 1967 Release 240 354998 Hermine C. Nimmow 2669:15 AM HOUSEHOLD FINANCE CORPORATION 243 Volume 221 of Mortgages on Page 394 May Release 1967 354999. HOUSEHOLD FINANCE CORPORATION Hermine C. Nimmow 444 Volume 223 of Mortgages on Page 252 26 | 9:13 AM Release 355000 Release 240 26 9:15 AM Hermine C. Nimmow 445 HOUSEHOLD FINANCE CORPORATION May Volume 226 of Mortgages on Page 312, 240 446 355001 1967 Release Volume 235 of Mortgages on Page 119. HOUSEHOLD FINANCE CORPORATION Hermine C. Nimmow 26 | 9:15 AM May State Historical Society of Wisconsin 355184 W.Deed 1967 337 9 11:55 AM HISTORIC SITES FOUNDATION, INC. June 314 Part NW Sec. 1, TllN, R6E; 337 1967 355185 State Historical Society Lot 5, Mrs. H.H. Potter's Second Add., City Baraboo 9 11:55 AM HISTORIC SITES FOUNDATION, INC. W.Deed June 316 of Wisconsin Lot 2 Certified Survey #4, in SE SW Sec. 14, 355319 1967 337 Ernest C. Rangus , etux W.Deed June 19 8:30 AM 461 T13N R6E. HELVAR, INC. 355418 Release 1967 241 HOUSEHOLD FINANCE CORPORATION Laura R. Koch 27 8:30 AM June 20 Volume 230 of Mortgages on Page 287 241 355815. 1967 HOUSEHOLD FINANCE CORPORATION Satn. 355816 379 Volume 217 of Mortgages on page 461. Victor H. Wedekind etux July 24-11:00-AM .241. Satn. Victor H. Wedekind etux July 24 11:00 AM \_\_380 | Volume 230 of Mortgages on page 623 HOUSEHOLD FINANCE CORPORATION

		LOCATE NAME BY RE	EFERENCE TO KEYTAE	BLE IN FRONT OF THIS SECTION.		and galance before the service of th	The second second	er out/ . e i		the property of the second contract of the	
	FAULTLESS RECORD INDEX	GRANTOR			1. NO. OF INSTRUMENT	DATE	OFR	RECEPTION	N	1. BOOK	H. C. MILLER CO., MILWAUKEE Y-88364
	SURNAME	GIVEN NAMES A TO K	GIVEN NAMES L TO Z	GRANTEE	2. KIND OF INSTRUMEN	MONTH	DAY	HOUR	PART OF DA	2. PAGE	DESCRIPTION OF LANDS
	HOUSEHOLD FINANCE CO	RPORATION		Victor H. Wedekind, etux	355817 Satn.	1967 July	211	11:00	MAC	241 381	Volume_212_of_Mortgages_on_page_142.
	HUMANE EQUIPMENT CO	RPORATION	The second arrange to the second arrange to	James F. Isenberg, etal	356011 W.Deed	1967 Aug.		1:30		338	Part Block 3, Original Plat, City Baraboo.
	HOUSEHOLD FINANCE CO	RPORATION	3	Victor_H. Vedekind, etux_	356070	1967		,		241	Volume 236 of Mortgages on page 633
	HOUSEHOLD FINANCE C	THE THE TY AS NOTICE ON THE SAME BOOK I WASHINGTON OF THE	erin sidertina urine is rismon inferensiaminanteraryo at apapapar a arang a	Victor H. Wedekind, etux	Pt.Release 356111 Pt.Rel.	1967	170	-2:15. 2:30	1 1	241	Pt: SE NE Sec. 13, T12N R6E Town of Fairfield Volume 236 of Mortgages on Page 633.  Part SE NE Sec. 13, T12N, R6E;
-	HOUSEHOLD FINANCE CO	MATON GOOGG			356329	1967		A		242	
				Jack L. Ramsey, etux	Release 356419	Aug. 1967				90 339	Volume 239 of Mortgages on page 191
	HILLTOP DAIRY, INC. HOUSEHOLD FINANCE C		•	Harold C. Gruber, etal Victor H. Wedekind, etux	Land Cont. 356552 Pt. Rel.	Sept. 1967	1 1	4:00_	1 1	2h2	Pt: NE SE Sec. 2, TIIN R6E Part SWNE 113-12-6; Part SENE 13-12-6;
	HOUSEHOLD FINANCE C		ar formalist i Advision in Francisco de arrivar de arrivar de alguno mano. Par agramma de arrivar de arrivar d	Victor H. Wedekind, etux	357005	1967				242	Volume 236 of Mortgages on Page 633
	HILLPOINT COOPERATIV		3.	Wisconsin Dairies Coop.	Pt.Rel. 357227	0ct.				_340	Part SE NE Sec. 13-12-6; Vol. 236, Page 633.
	HILLPOINT COOPERATIV	The second secon	A 19th April 19 Committee - Element Manday I Allinday you agreen a religion of pages.	Wisconsin Dairies Coop.	Q1C.Deed 357228	1967		-		340	Part NW SW Sec. 10, T12N, RhE; City Reedsburg.  Lots 12 & 13 Blk 7 South Park Add. City Reedsburg
$\dashv$	HOUSEHOLD FINANCE CO				W.Deed 357776	0ct. 1967				243	Iots 19-20-21-Pt 18 Blk 6 South Park Add. etc
	•			Clarence A. Neitzel, etux	357892	Dec.					Volume 239 of Mortgages on Page 633.
	HOUSEHOLD FINANCE CO		NTV	Caroline A. Miller	Release 357956	Dec. 1967		-		12	Volume 231 of Mortgages on page 648  Joint Plan and Agreement of Merger:
	HARBISON-WALKER REFR		71/1	Dresser Industries, Inc.	358172	Dec.				244	Merger: See Record
- ii	HOUSEHOLD FINANCE CO	JKPOKA'IT ON		William M. Heike, etux The First National Bank	_Release358260	_Jan. 1968			l U	172 2111 228	Volume 239 of Mortgages on page 595.  Lots 1,2,3,4,5,6,7,8,9,10,11,12 Blk 2 Dells Manor.  Blk 1 Unit 1 Dells Manor Village of Delton, etc.
	HOUSE OF EMBERS, INC.	· · · · · · · · · · · · · · · · · · ·		and Trust Company of Barah	oo Mortgage 358483	Jan.			1 11	01.1.	
il.	HOUSEHOLD FINANCE CO			June A. Dahler	_Release 358870	Feb 1968	-7_	.8:30.	АМ	362 2111	Volume_211_of_Mortgages_on_page_343.
	HOUSEHOLD FINANCE CO		,	Jack L. Ramsey, etux	359338	Mar. 1968				245	Volume 242 of Mortgages on Page 52.
! -  -		RPORATION		Caroline A. Miller	Release 359721	Apr. 1968	16	L1:35	AM	203 245	Volume 243 of Mortgages on Page 661.
* -	HILLTOP MOTEL, INC.	THE STREET OF THE STREET COURSE AND ADDRESS OF THE STREET COURSE AND ADDRESS OF THE STREET COURSE AND ADDRESS OF THE STREET COURSE AND ADDRESS OF THE STREET COURSE AND ADDRESS OF THE STREET COURSE AND ADDRESS OF THE STREET	***************************************	Edwin Krenz, etux	Asgmt. Mtg. 359989	May 1968	_14	8:30	A	502 245	Volume 232 of Mortgages on Page 523.
-	HOFFMAN ENTERPRISES,			Bunnell M. Page	Satn	June					Volume 230 of Mortgages on page 411
	HISTORIC SITES FOUN	DATION, INC.		Baraboo National Bank	3601 13 Mortgage 360914	June 1968	7	3:45	PM	84 345	Part NE <sub>4</sub> NW <sub>4</sub> Sec. 1, TllN, R6E; Lot 3 Blk 1 City Baraboo; Pt. Lot 3, Block 47,
	HAWES & CO., INC., C	. W		J-W Realty .	W.Deed · 362064	July 1968	25	9 <b>:1</b> 0	AM		Baraboo, For. Adams.
	HOUSEHOLD FINANCE CO	DRPORATION	• • • • • • • • • • • • • • • • • • • •	Victor H. Wedekind, etux	Release 362065	Sept.	27	8:30.		205 248	Volume 236 of Mortgages on Page 633.
·	HOUSEHOLD FINANCE C	DRPORATION	A THE STATE OF THE	Manuel Tobias, etux	Release 362067	Sept.	27	8:30	AM	206 248	Volume 244 of Mortgages on Page 363.
	HOUSEHOLD FINANCE C	DRPORATION .		Roger A. Tormey, etal		Sept.	27	9:30 .	AM	208 346	Volume 238 of Mortgages on Page 695.
	FRANK HERFORT CANNIN	G COMPANY, IN	C	Lawrence H. Herfort .	W.Deed	1968 Oct.	14	3:45	PM	_555	Pt: NW NE Sec. 2 Tll R6E.
	HOUSEHOLD FINANCE CO	RPORATION _ F	ortage	Charles Doro, etux	Release	1968 Oct.	29 8	3:30	7.	653	Volume 236 of Mortgages on page 634.
	HOFFMAN'S MIRROR LAN	E LAMDING, INC	,	The Baraboo National Bank	Mortgage	1968 Nov <b>1968</b>	26	9:50 <sub>- 1</sub>	AM	249 333 249	Lots 1 thru 6 inc. Plk 73; Lots 1,2,3,4,5,10,11,12 13,14,15,16,17,18,19 & 20 Blk 68 Vil.Delton, etc.
<b>.</b>	HOUSEHOLD FINANCE CO	ORPORATION .	28   1 Professional Association (1978) for the construction of transaction of	Henry R. Kluender, etux	Release	Dec.	10	8:30	AM	449	Volume 237 of Mortgages on Page 165.
	HOUSEHOLD FINANCE C	ORPORATION		William M. Heike, etux	363682 Release	1969 Jan•.	22	8:30	AM	250 11	Volume 244 of Mortgages on Page 173.
	HISTORIC SITES FOUND	ATION, INC.		State Historical Society of Wisconsin	363705 W.Deed	1969 Jan.	23	10:20	AM	348 282	Pt: NW NW Sec. 1 Till R6E City of Baraboo.
	HOUSEHOLD FINANCE CO			Margaret b. Moldenhauer	363708 Relea_se	1969 Jan		ļ		250	Volume 243 of Mortgages on page 438.
	OFFMAN.ENTERPRISES,	A STATE OF THE PARTY OF THE PAR		Hoffman Enterprises, Inc.	363714 Q.C.Deed	1969=			_	348.	Lot 8 & Eg vacated alley on W line in Blk 68, Village of Delton, now Village of Lake Delton.
ļ	HOFFMAN ENTERPRISES,	INC.		Hoffman's Mirror Lake Landing, Inc.	363715	1 T AO A L	1		- 11	37,18 11	High B & Fre wagged allow on Miling in Dil 40
H	HOUSEHOLD FINANCE CO		·	Harold J. Schwartz, etux	364061 Release	1969 Feb. 2	6	8:30	MA	250 376	Village of Delton, now-Village of Lake Delton.  Volume 243 of Mortgages on Page 662.
,	HOUSEHOLD FINANCE CO	PORATION (PO	ortage Branch)		204207	1969 Mar. 2	- 1	I	- 11	250 591	Volume 248 of Mortgages on Page 122-123; Part NENE & NWNE Sec. 13, T12N R6E; Town Fairfield;
]	OUSEHOLD FINANCE CO	,		Clarence A. Neitzel etal	*****	1969				251 46	Volume 243 of Mortgages on page 582.
:	HISTORIC SITES FOUNDA			Appendix of the second of the	365424 Smortgagelt.	1969	1		- 11	251 680	Lot 1 Mrs H H Potters Second Add-City Baraboo.
	HILLTOP DAIRY, INC.			Joseph Guillaume	365625	1969 June			1	350 561	City of Baraboo.  19.54% int in Lot 11 Blk 4 First Add to Victory Heights,
	SUSEHOLD FINANCE CORP	PORATION		Robert L. Lanigan, etux	366388	1969 July 3				252 628	Volume 250 of Mortgages on page 202
	OUSEHOLD FINANCE COR			Caroline A. Miller	366823	1969 Sept.				253 214	Volume 250 of Mortgages on Page 661.
	IOUSEHOLD FINANCE COR	and the control of the interest and Office the Marketonia	n advicamentalis processor and the second se	Ernest A. Paukstat, etux	366824	1969		8:30		253 215	
		ivision of Dre	esser Industri		366938	1969	ĺ			-352	Volume 243 of Mortgages on Page 689.  NWA SWA, Pt: SWA NWA. Pt: SEANWA, all Sec. 22,
. 11	OUSEHOLD FINANCE COR			First National Bank and	366947	Sept.			-	253	Tiln R5E, etc. Pt: E Outlot 5, Litchfield, City of Baraboo.
	OUSEHOLD FINANCE COR	to distribution that the company of		Trust Company of Baraboo Robert L. Lanigan, etux	_ 366940	Sept. 1969		ĺ		253	
	OUSEHOLD FINANCE COF		#1	First Nat'l. Bk.& Tr. Co.	266078	Sept 1969 Sept			1	30l 253 332	Volume 252 of Mortgages on Page 700
.    -	OME MODERNIZER SERVI	Address of a substitution of the substitution		Glen Jewell, etux	367320 Satn.	1969 Oct.	i			253 512	Volume 250 of Mortgages on Page 700.  Volume 251 of Mortgages on Page 247.
	The second secon				De 011•	0000	- 4	- 642	11	عدر	AOTHUR COT UNI ORAGED OIL LARGE CITTO

FAULTLESS RECORD INDEX

	FAULTLESS RECORD INDEX	RANTOR		·		DATE	OF R	ECEPTION	.		H. C. MILLER CO., MILWAUKEE Y-88757.
			GIVEN NAMES	GRANTEE	I. NO. OF INSTRUMENT 2. KIND OF INSTRUMENT	MONTH	DAY	<del></del>	[	1. BOOK 2. PAGE	DESCRIPTION OF LANDS
	SURNAME	GIVEN NAMES A TO K	GIVEN NAMES L TO Z						F DAY		
						1969				253	
	HOUSEHOLD FINANCE COR	PORATION		Herman G.Hehenberger, etux	Release	Oct.	7	8:30	AM	527	Volume 252 of Mortgages on page 216
	HOUSEHOLD FINANCE COR	PORATTON		Manuel Tobias, etux	.367352 Release	1969 Oct.	7	8:30	am	253 - 528	Volume 248 of Mortgages on page 207.
e ne e e e e e e e e e e e e e e e e e					367437	1969				253	
	HOWARD'S MOTEL INC.	,		Zeone Howard	Mortgage			10:50	AM	586	Pt: NE' NW Sec. 21, Tl3N R6E.
	HILLTOP MOTEL, INC.		,	   Sha Rav Enterorises, Inc.	367475	1969		0.20		- 353	Pt: NE SW Sec. 16, T13N 16E
			-	Sha Ray Enterprises, Inc.	368251	1969	TO	8:30	AM		
	HOUSEHOLD FINANCE C	ORPORATION		Margaret E. Moldenhauer	Release			8:30	AM	342	Volume 250 of Mortgages on Page 10.
	HOUSEHOLD FINANCE C	OR POR A TTON		Caroline A. Miller	_368252 Release	1969		8:30	M	254	Volume 253 of Mortgages on Page 132.
					368307	1969		l {	- 11	2544	
	HOME INSULATION & RO	ofing $\omega_{\bullet}$		Mortgage Associates, Inc.		1	19	8:30	AM	388	Volume 254 of Mortgages on Page 387.
· •	HOUSEHOID FINANCE C	ORPORATION		Leo J. Heiser, etux .	368360 Release	1969 Dec.	29	8:30	AM	254 420	Volume 250 of Mortgages on Page 570.
AND THE PROPERTY OF THE PROPER					368406	1970	-			254	
Secretaria de la compansión de la compan	HELVAR INCORPORATED			Bank of Wisconsin Dells	. "ortgage	Jan.		8:30	AM	461	Pt:SE4SW4 Sec. 5, T13N R6E Pt: SE4 Sec.5-13-6.
	HOUSEHOLD FINANCE COR	₩₩₩₩₩₩₩₩₩₩₩₩₩₩₩	· •	Charles Loro, etux	368784 Release	1970		8:30	436	255	Volume 248 of Mortgages on page 554.
	HOODENOUD TENANON OO	U OILITION		ond ios or or our	368785	1970	1	الكوفا	AIVII	-255	volume 240 of hor deages on page 554.
	HOUSEHOLD FINANCE CO	RPORATION _		Hermine C. Nimmow	Release	Feb.		8:30	AM	30	Volume 240 of Mortgages on page 343.
,	HOHERHOLD ETMANCE CO	MO TO A OO O		Manuel Tobias, etux	368786	1970		9.30		255	V-7
wayakan dhu san xay esab esab e har warsham halamahan u dayn esagan ya gosar maad hahann g	HOUSEHOLD_FINANCE_CO	LFORATION	Landa Color and Color Color (Color C	ranuel Toolas, etux	Release	Feb.	T.A	8:30	AM	255	Volume 253 of Mortgages on page 440.
and the second s	HOUSEHOLD FINANCE CO	RPORATION	an density on the data is not a site continuous of a site of a site.	Harold W. Armbruster, eta	Release	Mar.	24	-8 <b>:</b> 30	AM	317	Volume 217 of Mortgages on page 285.
	HOUSEHOLD ETMANCE COL				369452	1970		•		255.	7.3. O.O. O. V.
And A STATE OF THE	HOUSEHOLD FINANCE CO	u OILMITON		Vernon M. Faber, etux	Release	Apr. 1070	1.	לב:נ.	rM	1	Volume 238 of Mortgages on page 539.
	JOHN I. HAHN CO. OF	BARABOO, INC.		Bernard Gussel, etux	_369965 W.Deed	1970 Ma y	5	8:30	M	. 356 101	Pt: Lot / Blk 6 Orig Plat City of Baraboo, etc.
	,				370216					- 256	
A CONTRACT OF A SECOND A SECOND ASSESSMENT A	HOUSEHOLD FINANCE COR	PORATION		Francis H. Lee, etux	Release	May	25	8:30	AM	95	Volume 248 of Mortgages on page 284.
	HOUSE OF HARMONY INC.			Kenneth E. Kautzer, etux	.370595 W.Deed	1970	15	4:30	M.	356_ 704	Lots 18 & 19 Oak Crest Park Sub. Town of Reedsburg being Pt: SE SE Sec. 12, T12N RLE.
· management of the second of	HOODE OF THE HOOF				371043	1970		4.70		357	Lots 9,10 & 11 Blk 9 Orig Plat Vil.LaValle; Pt:
	HANKSCRAFT COMPANY			ZYX Daining Corporation	W.Deed	July	20	8:30	AM		Outlot 6 Orig.Plat Vil.LaValle;Pt:NE4 NW4 27-13-3.
. •	HANKSCRAFT COMPANY			ZYX Daining Corporation	371044 W.Deed	1970	20	8:30	ΔМ		Lots 1 thru 14 & Pt: Lot 15 Blk 6 South Park Add_City. Reedsburg; Lots 22,23,24 Blk 7, etc. City Rdsbg.
The second secon	HANNSCHAFT CONFANT.			Zix Daining corporation	371045	1970	1		.	357	City of Reedsburg
	HANKSGRAFT COMPANY			ZYX Daining Corporation	Q.C.Deed	July		8:30	AM	_352	Pt:NE NE Sec. 15-12-4 & in Lot 32 Blk 8 South Park Ad
	HOME MODERNIZER SERVI	ਾ ਯ+ਤੀ	,	Mortgage Associates, Inc.	371158	1970	28	8:30	м	256 691	Volume 237 of Mortgages on page 519.
	HOPES HODERINIZER, DEREVE	on, Moar	· · · · · · · · · · · · · · · · · · ·	ŕ	371814	1970		[	l l	. 257.	
	HILL, MILLER, QUALE &	HARTMANN		Casper Kahn, etux	Satn.	Sept 1970	4	2:15	™	369	Volume 254 of Mortgages on page 157.
,	HOUSEHOLD FINANCE COR	ጋ በ ይለ ጥፒ በ እና		William M. Heike, etux	371886 Release	Sept		10:15	AM	413	Volume 250 of Mortgages on page 12.
,	HOODINGED TIMANOE CON	OIMITON		·	372327	1970				258	<u></u>
graphic a control of the model of the first time of the action of the action of the control of t	HOUSEHOLD FINANCE COR	PORATION		Roger Tormey, etal	Release	Oct.		10:45	AM	20	Volume 248 of Mortgages on page 428.
	HOUSEHOLD FINANCE CO	RPORATT ON		Leo J. Heiser, etux	372518	1970	27	8:30	ΔМ	136	Volume 254 of Mortgages on page 362.
			· · · · · · · · · · · · · · · · · · ·		Release .372951	1970	<u> </u>	-0-50		359	
	HENNEPIN COUNTY, DIS	TRICT COURT,	TINNESOTA	Betty J. Hyames(Klemp)/	Divorce Judgment			1:15	PM	. 1	Lot 11, Block 1, City of Reedsburg.
	HADDIG Monmous Tour	TOTAL TOTAL COLUMN	COMPANY	Ghara Taulananlai	373075 lelease of Assign Rent	1970	,	8.20	474	359 540	Volume 358 of Deeds on page 66 & 67. Lot 37 Oriole
	HARRIS MORTGAGE LOA	N. CORP. BY TRU	STEE	Steve Jankowski	Assign Rent	1970		0130	AIT	258	Addition to Lake Redstone Sub., etc.  Volume 257 of Mortgages on page 129. Lot 37 Oriole
A Park in the Art of Ar	HARRIS MORTGAGE LOAN	OORP.		Steve Jankowski	Rel. Mtg.	Dec.	7	8:30	/M -	569	Addition to Lake Redstone Sub., etc.
	HKIJHKEHIKEUE BURDAN ATAK PACIA	<b>TOPOSONO STRUCTURO V</b> OSA VOSA V	*X*X*X*X*X*X*	Lecks-XX-Ks-XX-ks-Ks-XX-Xs-Xs-Xs-Xs-Xs-Xs-Xs-Xs-Xs-Xs-Xs-Xs	C: X:X:3E-XX:X X::::::X:X:3E-XX:X	CANONIA - Dechi	X-XX-	X X X X X X X X X X X X X X X X X X X	AXXXX	(* <i>1</i> 091)X *	Volume 257 of Mortgages on page 129. Lot 37 Oriole Addition to Lake Redstone Sub., etc.  Ptx: The fix hat hat xx 5x * A in x hit find y * X in x of * X * X * X * X * X * X * X * X * X *
	TOO SEED IN THE SEED OF THE SE	IAAUGGALAHAA AZAZ			\$36322 X X	: <b>1.9</b> 70X	*X*	%X*X*	(*X	ŧХ÷ <b>Х</b> ЗБ <b>Х</b> °ŧХ	Prentation of Caradan and Secretary Secretary Secretary Secretary
	HOUSENDED: PEXNANCE: XO	GEOFASTON*X*X*	X*X*X*X*X*X	Andrew American description of the Anna Anna Anna Anna Anna Anna Anna Ann	**************************************	XXXXXXXX	XXX:	(水水水	exxx)	•X•XX•X	***X**X*ZX**X*X*X*X*X*X*X*X*X*X
-	HOUSTHOLD FINANCE CO	RPORATTON	`	Clarence A. Neitzel, etal		1971 Jan.	27	8:30	AM	259_ 274	Volume 250 of Mortgages on page 700.
	AND AND ATTACKED TO THE COLUMN OC	<del></del>		. Same Silve in increase is left	373673	1971			1	259	
	HOUSEHOLD FINANCE CO	RPORATION		Hermine C. Nimmow	Rel. Mtg.	Jan.		8:30	AM		Volume 254 of Mortgages on page 520.
	HISTORIC SITES FOUN	DATTON TAG		State Historical Society of Wisconsin	373726	1971 Feb.	,	11:40	۸.\ ا	360 271	Volume 254 of Mortgages on page 520. Pt: NW No Note: Till, Roe, City of Baraboo. Lot 3, Blk. 1, Mrs. H. H. Potter's Add. City Baraboo.
		·		State Historical Society	W. Deed 373830	1971	-	144	. <del></del> .	360	orange in no rotter's radd. Olty Barabod.
a see frameworks and a second popular	HISTORIC SITES FOUNDA	TION, INC.		of Wisconsin	W.Deed	Feb.		11:45			Pt: NW NW Sec. 1, TllN R6E City of Baraboo
		mrov		State Historical Society	373831 W.Deed	1971		11:45	A M	360 348	Land in the City of Baraboo- see record.
	HISTORIC SITES FOUNDA	TION, INC.		of Wisconsin State Historical Society	W.Deed 373833	1971			1	360	
· · · · · · · · · · · · · · · · · · ·	HISTORIC SITES FOUND	ATION, INC.		of Wisconsin	W.Deed	Feb.	9	4:20	PM	351	Pt: NEWW Sec. 1 T11N R6E
	,			tate Historical Society	373834	1971			1	360 l	
the contract of the contract o	HISTORIC SITES FOUND	ATLON, INC.		of Wisconsin State Historical Society	W.Deed 373835	Feb. 1971	9	4:20	PM	353 360	Pt: NE% NW% Sec. 1 TllN R6E
	HISTORIC SITES FOUND	ATION, INC.		of Wisconsin	W.Deed	Feb.	9	4:20	PM	355 <b>259</b>	Pt:NEW Sec. 1-11-6 Pt: NEW NW Sec. 1-11-6.
	•		İ		373870	197	l l		1	259	
	HILL, MILLER AND HIL	L	[	Alfred Lenherr, etux	Satn. 373976	Feb.		11;10	AM ii	457 259	Volume 127 of Mortgages on page 133.
	HOUSEHOLD FINANCE CO	RPORATION, Por	tage, Wis.	Leo J. Heiser, etal	Release	Feb.	23	8:30	AM	521	Volume 258 of Mortgages on page 119.
					375068	1971				260	
	HOUSEHOLD FINANCE CO	RPORATION		Margaret E. Moldenhauer	Release	May	13	8:30	∥ M#		Volume 254 of Mortgages on page 279
	HOUSEHOLD FINANCE CO	RPORATION		Lyle Greendeer, etal	375069 Release	1971 Mav	<sub>]13</sub>	8:30	AM	260. l 581 l	Volume 258 of Mortgages on page 692.
					Release 375140	1971		ĺ	- 1	260	
The state of the s	HOFFMAN'S ISHNALA, I	NC•		The Baraboo National Bank		May	18	1:20	PM		Land in the Village of Delton, See Record.
	HEDGE OF BARABOO			The Baraboo National Bank	375587 Mortgage	1971 June	10	3:30	PM	261 252	Pt: W NE Sec. 36, T12N, R6E.
		,	- A C A A A A A A A A A A A A A A A A A		376247	1971				262	
·````	HOUSEHOLD FINANCE COR	PORATION	- ·	Rolf P. Smerling, etal	Release:	July 1971	_16	1:05	PM	- 40	Volume 256 of Mortgages on page 650.
	HILLSBOROUGH COUNTY,	COUNTY COURT.	FLORIDA	Michael William Minieri Es	376270 t. Order			8 <b>:</b> 30	AM	ا دور   93	See Record. Order Approving Accounts and Directing Distribution
THE ALL THE RESIDENCE AND THE CONTROL OF THE PROPERTY AND ADMINISTRATION ASSESSMENT ASSE	The second secon	Andrewson the same of the same		The state of the s	376959	1971	1 1		- 11	363	Lot 13 Lake Virginia_Sub., Town of Excelsior.Outlot
	HOUSING MART, INC.,	HEATT, A.J.		Donald H. Schroeder,	WDeed	Aug.	2	11.5	AM	1583_	Lot 13 Lake Virginia Sub., Town of Excelsior.Outlot 1 & 13 Lake Virginia Sub. located in SWANWASWA Sec. 8 & SEANEA Sec. 7-12-5, Tn. Excelsior
· · · · · · · · · · · · · · · · · · ·	•		·			l			ļļ.		The PACETSTOIL

	FAULTI ESS-RECORD-INDEX										W. S. WILLER SS., WILWARKES Y-00767	
	G SURNAME	RANTOR GIVEN NAMES A TO K	GIVEN NAMES L TO Z	GRANTEE	1. NO. OF INSTRUMENT 2. KIND OF INSTRUMENT	<del>!!</del>	OF R	HOUR	<del>.  </del>	1. BOOK 2. PAGE	DESCRIPTION OF LANDS	
-	HORIZON ENTERPRISES,	INC.		Lake City Bank, Madison	377196 Mortgage 377567	1971 Sept. 1971	3	2:15	PM	263 58 263	Lot 10 Blk B Plat of Carlyn's Sub. Prairie du Sac. (Being Pt: NW4 SE4 Sec. 1-9-6)	
,	HOUSEHOLD FINANCE COF	PORATION	ļ	Clarence A. Neitzel, etal	Release	Sept	22	3:35	PM	341	Volume 258 on page 691.	,
	HOMEMAKEŔS FINANCE S	ERVICE. INC. 1	 Stal	The First National Bank an Trust Company of Baraboo	377763 Agmt.Sub.Mtg	1971 Oct.	),	1:50	) PM	263 490	Vol. 260 Mtgs. page 338, Vol. 263 Mtgs page 376 Pt: E Outlot 5 Litchfield City of Baraboo	
						1971 Oct.			<b>!</b>	263	Pt: SEN NWA Sec. 29, Tl3N R6E, etc.	
	HOFFMAN ENTERPRISES,			Vigo Sundt .	Mortgage 378033	1971 Oct.	>	3:55		512 263	Pt: SE' NW Sec. 29, Tl3N R6E	, <u>, , , , , , , , , , , , , , , , , , </u>
_	HOUSEHOLD FINANCE COL	RPORATION		Christian P. Heiser .	Release 378970	0ct. 1971		8:00	AM		Volume 256 of Mortgages on page 688 All Lot 6, Blk. 9; Pt: Lot 5 Blk. 9; Pt: Lot 4, Blk	. 9
	HWY 33 HOMES, INC.			John Ende, Est. by Adm.	W . Deed	Dec.	9_	8:30	AM		Pt: Lots 1,2,3 Blk. 9 all Titus Add. City of Reedsh	
	HOUSE OF HARMONY, INC	•		Kenneth E. Kautzer, etal	Satn.		13	3:35	PI		Volume 256 of Mortgages on page 384.	
	HORIZON ENTERPRISES,	INC.		Bank of Prairie du Sac .	379085 Mortgage	1971 Dec.	14	12:15	PM		Lot 4, Block C, Plat of Carlyn's Sub., being Pt:	
	HOUSEHOLD FINANCE COR	P.		Harold J. Schwartz, etal		1971 Dec.	27	8:30	AM	265	Volume 250 of Mortgages on page 109	,
	HORIZON ENTERPRISES,			Richard H. Burnett, etux	379339 W.Deed	1972 Jan.		12:1	1	366	(Being Pt: NW% SE% 1-9-6) Lot 10 Blk B Plat Carlyn's Sub Prairie du Sac	,
			,		2701.01.	7 079				366		
	HOUSEHOLD FINANCE COR			Household FinanceCorporati	379911	1972		1	Ιİ	265		and the second s
	HOUSEHOLD FINANCE COR		Value v or make a see	Leo J. Heiser, etal	380092	Feb. 1972	1	٠.		266	Volume-259 of-Mortgages on rage 522.	Application of the second section of the second section of the second section of the second section of the second section of the second section of the second section of the second section of the second section of the sec
	HOUSEHOLD FINANCE COR	PORATION	e to a successive state	Manual Tobais, etux	Release 380711	Mar 1972	7	10:50	AM	368	- Garger english	
	HEDGE OF BARABOO			Thunderbird Enterprises, I	nc. W. Deed 380905_	Apr.	19.	3:45	PM	139	Pt: Ware Sec. 36, Tl2N, R6E.	
	HOUSEHOLD FINANCE CO	RPORATION		Ernest A.Paukstat, etux	Release	May		10110	AM		Volume 253 of Mortgages on pages 133 & 134.	
	HICKEY & HAUGH, Etal			Rock Springs & Loganville Consolidated Co-op	382841 W. <sup>D</sup> eed	1972 July		8:00	AM	370 89	Pt: NA Sec. 33, Tl2N, R5E.	
	HOUSEHOLD FINANCE COR	PORATION		Marvin O. Luebke, etal	382957 Release	1972 July		1:40	PM	269 ևև	Volume 266 of Mortgages on page 590.	
-	HATZ FARMS, Etal			Commodity Credit orporations Sauk County ASCS Office		1972		1:25		RTLED	One Propane Portable Dryer, etc. SecurityInterest	
	HOUSEHOLD FINANCE CO	P DOD A TITOM		August F. Lehman, etal	384899 Release	1972 Oct.			1 1	271	SWINE Sec. 30 Pr. Du Sac TION, R6E.	
	• •				385354 Release	1972 Nov.	1 1	f	1 . :		Volume 262 on page 291.	
_	HOUSEHOLD FINANCE COR		:	Laura R. Koch		1972 Nov,				271		<b>5</b>
	HOUSEHOLD FINANCE CO	RPORATION		Laura R. Koch	385430	1972		1		372	Volume 211 on page 21. Pt: SE SW Sec. 5, T13" R6E.	
	HELVAR, INC.			N.E.Isaacson and Associates	385756_	1972				. 272	Pt: SEA Sec.5, T13N R6E. Pt: NWA NEA Sec16, T13N R6E; Pt: NEA NWA Sec.16, T	13N R6E.
	HITCHING POST, INC.	:	Corp	Bank of Wisconsin Dells	Mortgage 385996		28	8:30	AM		Pt: NEW NEW Sec.16, T13, R6. Pt: NWW NEW Sec.16, Lots 9,10 & 11 Blk 9 Orig Plat Vil LaValle; Pt: Ou	
	HANKSCRAFT COMPANY,	(INC.),former	ly ZYX Daining	The First National Bank	Land Cont.	Dec		8:30	1 1	671	6 Orig Plat Vil LaValle.Pt: NE ANW 4 ec. 27, T13N R3E Lots 5,6,7,14,15,16 Blk 13 Kingsley's Sub.Vil of	
, 	HOUSEHOLD FINANCE COR	PORATION OF P	ORTAGE, Etal	and Trust Company of Barah of Wisconsin	00 Sub Agmt	Dec. 1972	12	2:15	PM	373	Lake Delton. Vol 263 page 257; Vol 272 page 213	
	HISTORIC SITES FOUNDA	TION, INC.	ing the second of the second o	State Historical Society	W.Deed	Dec.	14	4:25	PM	17	Pt: NE4 NW4 Sec.1, TllN R6E	The Springerical Section (Springerical Section 1) and the section (Springerica
	HISTORIC SITES FOUN	DATION, INC.		State Historical Society of Wisconsin	386433 W. Deed	1973 Jan.	3	2:40	PM	373 212	Lot 1, Mrs. H. H. Potter's Second Addition to the City of Baraboo.	
	HOUSEHOLD FINANCE CO	RPORATION		Charles E. Doro, etal .	Release	1973 Jan•	4	4:00	PM		Volume 254 of Mortgages on page 421.	
ì	HOUSEHOLD FINANCE COR	PORATION		Herman G. Hehenberger, et	386816 al Release	1973 Jan.		8:30	. A	273 208	Volume 253 on page 294	
	HILLSBORO FARM SERVIC	E. INC.		John T. Gribb		1973 Feb.	 28	9:70 	AM	374 255	Lot 73 Cardinal Add. to Lake Redstone Sub., etc.	
	HOLIDAY INN TRAV-L-P OF WISCONSIN DELLS,	ARK		The Baraboo National Bar	387679	197	3	10:4		274	Pt: NELSEL Sec. 19, T13N, R6E, Town of Delton.	
<i>y</i>	HOUSEHOLD FINANCE CO				387739	1973		1		274	Volume 249 of Mortgages on page 399.	
:	,			Henry R. Kluender, etal	Release 387927 Assign Mtg.	Mar. 1973 Apr.	22	8:30	1	27և	Assigns Vol. 274 of Mortgages on page 79. Assigns	
•	HOME SAVINGS AND LOA			Bank of Madison	& Rents 387928 Assign Mtg	1973		12:35		274	Vol. 374 of Deeds on page 503. Assigns Vol. 274 of Mtgs. on page 79. Assigns Vol.	
	HOME SAVINGS AND LOA	HASOUCLATION			388և78			12:35			374 of Deeds on page 503.	
	H. J. R., INC.			Clifford Schmitt, eta	388479	1973		1		375		
	H. J. R., INC.			Clifford Schmitt, etux	W. Deed 388677 W. Deed	1973		1:40		234	ELSE SELSE Sec. 5, T9N, RLE; SWSW4 Sec. 4, T9N, RLE, Lot 4, Block C, Plat of Carlyn's Sub., Prairie du Sac being Pt: NWSE Sec. 1-9-6	etc
	HORIZON ENTERPRISES,	INC.		Roman/Rosen, etux	388936	May 1973		10:3		275		
-	HOUSEHOLD FINANCE COR	PORATION	ļ. • ,	Milton O. Ranum, etal.	Release	May				323	Volume 238 on Page 221. Volume 248 of Mortgages on page 122. Pt: SELNEL	
	HOUSEHOLD FINANCE COF	PORATION		Victor H. Wedekind, etux							Sec. 13, T12N, R6E, Town of Fairfield.	
	HUNTOON, PAIGE & CO.,	INC.		Michael D. McCarron, etal	389305 Rel. Mtg, 389487			1:50			Volume 256 of Mortgages on page 145.  Lots 33 and 34. Block 3. W. H. Jacob's Subdivision	
)	HODGSON CONSTRUCTION	N, Etal		Frank E. Selden, etux.	W. Deed 390293	June 1973	19	10:2	\$ AN	174	Lots 33 and 34, Block 3, W. H. Jacob's Subdivision Village of Prairie du Sac.	
	HOEHN AND SON LUMBER	1	Etal, Ptffs.	Joseph F. Czys, etux, df		s. Jul	Ly 3	1 1:30	PM	249 277	Pt: $NE_{4}^{1}NE_{4}^{1}$ Sec. 35, Tl2N, R6E, City Baraboo.	\
[]	HILL, QUALE & HARTMA	-		David W. Putman	<b>Satn</b> 391148	1973	3.:	ļ		277 312 377	Volume 257 of Mortgages on page 526.	
/ i	HOUSE OF HARMONY, IN	c	,/	City of Reedsburg	W. Deed	Sept	. 7		·	631	Lot 3 Certified survey #164.	~
4.7	HIRAM WALKER & SONS,			Galen A. Zajicek, etux	391474 Q.C.Deed 391534	Sept.	2]	8:30	AM	378 115 278	Włwei; wiselnei; nelawi; eisela; pt. misela; sec.l pt. Misela,19-10-3. Willia; Selanwa; eiswi; nigwiswi	etc.
1	HOEHN & SON LUMBER CO	MPANY, R., E	al	Joseph F. Czys, etal		1973 Sept.	25	10:3	Φ AI		Volume 268 of Mortgages on page 203.	and a second of the second of
	HOMEMAKERSXEXNAMEEXS	KRYX&EXXN&&KI	WRATENXX	X X X	х х	X	X		<b>x</b>	X	X X X X X XX	
	•	I	1	<u>.</u>	ii .	!!	1	ļ.	<b>,</b> .!	<u>!</u>	<u> </u>	J

D LOCATE NAME B	REFERENCE TO	KEYTABLE IN	FRONT OF THIS	SECTION.
-----------------	--------------	-------------	---------------	----------

ENUT ECC DECORD INDEX									
FAULTLESS RECORD INDEX  G	RANTOR			1. NO. OF INSTRUMENT	DATE OF	RECEPTIO	N	1. BOOK	DESCRIPTION OF LANDS
SURNAME	GIVEN NAMES A TO K	GIVEN NAMES L TO Z	GRANTEE	2. KIND OF INSTRUMENT	MONTH DAY	HOUR	PART OF DAY	2. PAGE	DESCRIPTION OF LANDS
				2018)10	1973	<del> </del>	_	378	Pt: Lots 9, 10, 11, 12 Blk. 32 Pt: Lots 8 to 12
HAWES & CO., INC., C	. W.		C. W. Hawes	391849 W. Deed	Oct. 10	3:20	PM	386	both incl. Blk. 32 Village of Sauk City
HELVÂR, INC.	•		Jonas Jovarauskas, etux	391905	1973 0ct. 16	8:30	AM	378 432	Lots 4 & 5 Sugar Bowl Retreat Sub., in Gov. Lots 1 & 2 Sec. 14, T13N, R6E.
HELVAR, INC.	The state of the s		Johas Jovarauskas, Edux	392855	1973		711.1	279	Vol. 248 of Mtgs. on page 122. Pt: $SE_{\mu}^{1}NE_{\mu}^{1}$ Sec. 1
HOUSEHOLD FINANCE	ORPORATION, I	ORTAGE	Victor H. Wedekind, etux	Part.Rel.		9:20	AM		Tl2N, R6E, etc.
HOUSEHOLD FINANCE	COD DOD A TITOM	DODUACE	Caroline A. Miller	393494 Release	1974 Jan. 23	8.30	ΔМ	279 672	Volume 254 on page 66.
			The state of the s	393495 Release	1974 Jan. 23	0.50	I .	270	
HOUSEHOLD FINANCE CO	PORATION, PO	RIAGE	Caroline A. Miller	393599	1974	8:30	AM	380	Volume 261 on page 273.
HIAWATHA REALTY CORP	DRATION		Robert J. Kopacz	Q. C.Deed	Jan. 30	2:05	PM		Lots 9, 10, 11 & 12 Lower Dells Vil. City Wis.De
			Author B. Coholte	394776	1974	0.76	AM	381	Pt: NE <sup>1</sup> / <sub>4</sub> Sec. 2-11-6
HUMANE EQUIPMENT_COR	PORATION	Manage of the second se	Arthur F. Schultz	W. Deed 395174	Apr. 18	9:10	AM	382	
HUMANE EQUIPMENT COF	PORATION		Arthur F. Schultz	Resolution		10:15	ΑM	85	Pt: NE <sup>1</sup> Sec. 2-11-6
HOMETOWN MARKET, eta			Bank of Spring Green	66891 Fin.St.	1974 July 8	8:30	AM	Filed	All store furn., fixt., equip., display cases, coole refrig.equip. Linventory now owned or hereafter ac
		- Annual Control of the Control of t	Western Federal Savings	396503	1974			282	as an analysis of the second o
HILLS CREST CORPORAT	ION .		and Loan Association	Mortgage 396589	July 15	10:00	AM	635 282	S <sup>1</sup> / <sub>2</sub> Lots 9 & 10 Blk. 10 Vil. West Baraboo
HOUSEHOLD FINANCE O	ORPORATION		Caroline L. Griffith	Release_	1974 July 1	11:4	A.M	709.	Volume 274 of Mortgages on page 105.
Uniiseunt de ethange c			Complete T Controlle	396590 Poloso	1974	9 37 41.0	AM	282	Walliam 027 as Northeans and Too
HOUSEHOLD FINANCE C	ORPORATION		Caroline_LGriffith	Release 396591	July 10	8 11:4	JA.PI	710 282	Volume 277 of Mortgages on page 700.
HOUSEHOLD FINANCE O	ORPOR ATION	and the statement of th	Caroline L. Griffith	Release	July 1	8 11:4	AM d	711	Volume 280 of Mortgages on page 527.
HOUSE OF HARMONY, IN	71		The Reedsburg Bank	396955 Mortgage	1974 Aug. 7	8:30	AM	283 253	Cert. Surv. No. 164 Vol. 1 Cert. Surv. Page 100 in $NW_{\frac{1}{4}}^{\frac{1}{4}}NW_{\frac{1}{4}}^{\frac{1}{4}}$ Sec. 14, Tl2N, R4E, etc.
HOUSE OF HAIWIONE, IN	· · · · · · · · · · · · · · · · · · ·		The needsburg bank	396958	1974			384	Lots 9,10,11 Blk 9 Orig. Plat Vil. LaValle; Pt:
HANKSCRAFT COMPANY,	INC.		Jay Hoendervoogt, etux	W. Deed 397084	Aug. 7	8:30	_Al	5 384	lot 6; & Pt: $NE_{1}^{1}NW_{1}^{1}$ Sec. 27, T13N, R3E, etc.
HOUSE OF HARMONY, IN	C.		City of Reedsburg	Q.C.Deed	Aug. 14	8:30	AM.		Lots 2 & 3 Cert. Surv. 164 Vol. 1 Cert.Surv. P.16
		, may the comments the fire th		397892	1974			284	Volume 248 of Mortgages on page 122. Pt: SETNET
HOUSEHOLD FINANCE C	ORPORATION, PO	RTAGE	Victor H. Wedeking, etux		50ct. 1				SWHNEH Sec. 13, Tl2N, R6E, Tn. Fairfield
HILLS CREST CORPORAT	ON		Marvin B. Hills, etal	398124 W. Deed	1974 oct. 17	8:30	MA	THE PART AND A PART AND PRINCIPLE PROPERTY AND ADDRESS.	$S_2^{\frac{1}{2}}$ Lots 9 & 10 Blk 10 Vil. West Baraboo form. Lyon
HOLIGIPHOLD FILMMAN GO	n		Tan T Hairan atal	398238 Release	1974 Oct. 23	10.20	\ AM	284	Volume_265 of Mortgages_on_page_720
HOUSEHOLD_FINANCE_CO	, C. •	A selection of 18 lines payments in the second second second on a second second	Leo J. Heiser, etal	398248	1974			305	
HAROLD'S TRANSPORT,	Etal		Charles E. O'Brien, etux		Oct. 24	9:10	AM	263	Pt: $SE_{ij}^{1}SE_{ij}^{1}$ Sec. 33, T13N, R6E 1 9-7 Chief Drying Bin with Remote lifters, etc.
HICKEY FARMS, INC.			Commodity Credit Corp. Sauk County ASCS Office	69784 Fin. St.	1974 Oct. 24	1:30	PM	FILED	Sec. 20 Dellone Township
_	ODDODAMION D	ODMAGE!		398389	1974			284 626	Volume 284 of Mortgageson page 202. Pt: $SE_{4}^{1}NE_{4}^{1}$
HOUSEHOLD FINANCE C	ORPORATION, P	URTAGE	Victor H. Wedekind, etux	Part.Rel. 398752	Nov. 1	10.20	_ Alvi		Sec. 13, Tl2N, R6E Lots 2,3,4,5, & 6, Blk. 7, Steidtmann's Add.,
HOUSING AUTHORITY OF	SAUK CITY	e and discretization designation of the second seco	United States_of America	Dec.of Trust	Nov. 26	8:30	AM.	385 643	Village of Sauk City, etc. See Record.
HILLSBORO TELEPHONE	COMPANY. IINC		United States of America Admin, of REA	399146 Mortgage	1974 Dec. 27	7 9:10	AM	285 438	Mortgages and Security Agreement-See Record.
anna antara esta de la composición del composición de la composición de la composición de la composición del composición de la composición de la composición de la composición de la composición de la composición de la composición de la composición de la composición de la composición de la composición de la composición de la composición de la composición	, ,	yes yes havinka bilad varantifolikhalika dhan ann y yes ye nakasa aa aasaa	The state of the s	399436	1975			285	Lot 1 of Cert. Survey No. 164, Vol. 1, Page 100.
HOUSE OF HARMONY, I	IC.		Midland National Bank	Mortgage	Jan. 20	8:30	AM		Pt. NWaNWa, Sec. 14-12-4, City of Reedsburg.
HOUSEHOLD FINANCE CO	RPORATION, PO	RTAGE	Victor H. Wedekind, etux	399500 Pt.Rel.	1975 Jan. 23	11:17	AM	285	Volume 248 of Mortgages on page 122, V.284, P.200 Pt. SEANEA, Sec. 13-12-6, Town of Fairfield.
				399866	1975	,		286	
HOMEMAKERS FINANCE SI	ERVICE, INC.		Clarence Neitzel, etux	Satn. 399867	Feb. 24	i	i	286	Volume 278 of Mortgages on page 182
HOMEMAKERS FINANCE	ERVICE, INC.	*	Clarence Neitzel, etal	Satn.	Feb. 24	11:17	AM	204 287	Volume 260 of Mortgages on page 338
HOMEMAKERS FINANCE	SERVICE, INC.		Clarence Neitzel, etux	399868 Satn.	1975 Feb. 24	11:17	AM	II '	Volume 260 of Mortgages on page 336
	• · · · · · · · · · · · · · · · · · · ·	. International contract of the first contract and contra		400306	1975			286	Lots 8, 9, 10 and Pt: Lot 12, etc. all Block 19
HUNTLEY HOTEL, Etal			The Reedsburg Bank	Mortgage 400492	Mar. 28	8:30	AM	505 387	Orig. Plat City Reedsburg  Lots 6, 7, 14, and 15, Block 11 South Park
_HANKSCRAFT,_CO.,_(II	NC.)		Gerber Products Company	W. Deed_	Apr. 10	8:30	AM	506	Addition to City Reedsburg
The same of the sa		TOTAL SECURITY OF THE PARTY OF	United States of America	72952	1975			FILED	Farm and equip. supplies inventory, etc.
HEATHERSTONE_ENTERP	ISES	The production of amounts of the production of t	Farmers Home Administration	Fin.St.	Apr. 30	1:15	PM	287	$NW_{4}^{\frac{1}{4}} S_{2}^{\frac{1}{2}NE_{4}^{\frac{1}{4}}}$ Sec. 10, TllN, R6E Volume 248 of Mortgages on page 122
HOUSEHOLD FINANCE CO	RPORATION		Victor H. Wedekind, etux	Part.Rel.	May 7	9:50	AM	232	Pt: SE L Sec. 13, Tl2N, R6E, Tn. Fairfield
HUNTOON, PAIGE & CO.	TNC		Thomas J. Janney, etal	401393 Rel.Mtg.	1975 June 4	10:15	AM	287 578	Volume 253 on page 84
•		. See a sub-		401449	1975	}		287	
HIGGINS TRANSPORTAT	ON, Ltd.		Richland County Bank	Mortgage	June 9	10:00	MA	609	Pt: NWHNWH Sec. 2, TllN, R6E, City Baraboo
HUMANE EQUIPMENT CORI	PORATION		The Baraboo National Bank	73953 Fin. St.	1975 June 12	8:30	АМ	FILED	All per. prop, fixtures, inventory, etc.
-				401587	1975			287	•
HOMEMAKERS FINANCE SI	ERVICE,_INC		LeRoy Lane, etux	Satn. 401588	June 17	<b>0:</b> 30	MA	702 287	Volume 263 of Mortgages on page 694
wanter and a second of the sec	L	·	LeRoy C. Lane, etux	Satn.	June 17	8:30	AM	703	Volume 258 of Mortgages on page 552
HOMEMAKERS_FINANCE_SI	RVICE, INC.			1 1,02220	1975	8:30		_288	Lot 6 Blk 22 City Baraboo
HOMEMAKERS_FINANCE_SI	,		The First National Bank	402339	K 1 -		ı AM	504	II HOU O DIV CC CITCA DALYOO
HOMEMAKERS_FINANCE_SI	COMPANY, Etal		of_Portage	Mortgage	Aug. 1			.289	
HOMEMAKERS_FINANCE_SI	COMPANY, Etal		1/	Mortgage 402652 Release	1975 Aug. 20	8:30	AM	289. 3	Volume 277 on page 156
HOMEMAKERS_FINANCE_SI HAUSER OIL AND GAS (	COMPANY, Etal		of Portage Mac R. McDonald, etux	Mortgage 402652 Release 402778	1975 Aug. 20	8:30	AM	289 289	Volume 277 on page 156
HOMEMAKERS_FINANCE_SI HAUSER OIL AND GAS ( HOUSEHOLD FINANCE_CO HOUSEHOLD FINANCE_CO	COMPANY, Etal DRPORATION DRPORATION		Mac R. McDonald, etux Henry F. Nieman, etal	Mortgage 402652 Release 402778 Release 403575	1975 Aug. 20 1975 Aug. 27 1975	8:30	AM O AM	289 3 289 92 289	Volume 277 on page 156  Volume 265 of Mortgages on page 130.
HOMEMAKERS_FINANCE_SI HAUSER OIL AND GAS (	COMPANY, Etal DRPORATION DRPORATION	Υ	of Portage Mac R. McDonald, etux	Mortgage 402652 Release 402778 Release 403575 Assign.Mtg	1975 Aug. 20 1975 Aug. 27 1975 Oct. 10	8:30	AM O AM	289 3 289 92 289 701	Volume 277 on page 156
HOMEMAKERS_FINANCE_SI HAUSER OIL AND GAS ( HOUSEHOLD FINANCE_CO HOUSEHOLD FINANCE_CO	COMPANY, Etal ORPORATION ORPORATION ROOFING COMPAN	Y	Mac R. McDonald, etux Henry F. Nieman, etal	Mortgage 402652 Release 402778 Release 403575 Assign.Mtg 403755 Release	1975 Aug. 27 1975 Aug. 27 1975 Oct. 10 1975 Oct. 20	8:30	AM O AM	289 289 92 289 701 290 137	Volume 277 on page 156  Volume 265 of Mortgages on page 130.
HOMEMAKERS_FINANCE_SI HAUSER OIL AND GAS O HOUSEHOLD FINANCE CO HOME INSULATION AND I HOUSEHOLD FINANCE COE	COMPANY, Etal DRPORATION DRPORATION ROOFING COMPAN		of Portage  Mac R. McDonald, etux  Henry F. Nieman, etal  Mortgage Associates, Inc.  Edward W. Koziel, etal	Mortgage 402652 Release 402778 Release 403575 Assign.Mtg 403755 Release 403868	1975 Aug. 27 1975 Aug. 27 1975 Oct. 10 1975	8:30 10:3 10:05 3:50	AM O AM AM PM	289 3 289 92 289 701 290 137 391	Volume 277 on page 156  Volume 265 of Mortgages on page 130.  Assigns Volume 249 of Mortgages on page 172  Volume 288 on page 638
HOMEMAKERS FINANCE SI HAUSER OIL AND GAS ( HOUSEHOLD FINANCE CO HOUSEHOLD FINANCE CO	COMPANY, Etal DRPORATION DRPORATION ROOFING COMPAN		of Portage  Mac R. McDonald, etux  Henry F. Nieman, etal  Mortgage Associates, Inc.	Mortgage 402652 Release 402778 Release 403575 Assign.Mtg 403755 Release 403868 Q.C.Deed	1975 Aug. 20 1975 Aug. 27 1975 Oct. 10 1975 Oct. 20 1975 Oct. 24	8:30 10:3 10:05 3:50	AM O AM AM PM	289 3 289 92 289 701 290 137 391 71	Volume 277 on page 156  Volume 265 of Mortgages on page 130.  Assigns Volume 249 of Mortgages on page 172  Volume 288 on page 638  Pt: SW4SW4 Sec. 21, T13N, R6E, etc.
HOMEMAKERS_FINANCE_SI HAUSER OIL AND GAS O HOUSEHOLD FINANCE CO HOME INSULATION AND I HOUSEHOLD FINANCE COE	COMPANY, Etal DRPORATION DRPORATION ROOFING COMPAN RP. TRIBUTING COMP		of Portage  Mac R. McDonald, etux  Henry F. Nieman, etal  Mortgage Associates, Inc.  Edward W. Koziel, etal	Mortgage 402652 Release 402778 Release 403575 Assign.Mtg 403755 Release 403868 Q.C.Deed 403892 Release	1975 Aug. 27 1975 Oct. 10 1975 Oct. 20 1975 Oct. 24 1975 oct. 28	8:30 10:3 10:05 3:50 1:25	AM O AM AM PM	289 3 289 92 289 701 290 137 391 71	Volume 277 on page 156  Volume 265 of Mortgages on page 130.  Assigns Volume 249 of Mortgages on page 172  Volume 288 on page 638  Pt: SW4SW4 Sec. 21, T13N, R6E, etc.
HOMEMAKERS_FINANCE_SI HAUSER OIL AND GAS ( HOUSEHOLD FINANCE_CO HOME INSULATION AND I HOUSEHOLD FINANCE COE HOFFMAN_NATIONAL_DIST	COMPANY, Etal DRPORATION DRPORATION ROOFING COMPAN RP. TRIBUTING COMP		Mac R. McDonald, etux  Henry F. Nieman, etal  Mortgage Associates, Inc.  Edward W. Koziel, etal  Tom Kaminski  Laura M. Lee	Mortgage 402652 Release 402778 Release 403575 Assign.Mtg 403755 Release 403868 Q.C.Deed 403892 Release 77192	1975 Aug. 27 1975 Oct. 10 1975 Oct. 20 1975 Oct. 24 1975 oct. 28	8:30 10:3 10:05 3:50 1:25 8:30	AM AM AM PM AM	289 3 289 92 289 701 290 137 391 71 290 236	Volume 277 on page 156  Volume 265 of Mortgages on page 130.  Assigns Volume 249 of Mortgages on page 172  Volume 288 on page 638  Pt: SW <sup>1</sup> / <sub>4</sub> SW <sup>1</sup> / <sub>4</sub> Sec. 21, T13N, R6E, etc.  Volume 286 on page 491. Volume 280 on page 635.  Volume 265 on page 719
HOMEMAKERS_FINANCE_SI HAUSER OIL AND GAS ( HOUSEHOLD FINANCE_CO HOME INSULATION AND I HOUSEHOLD FINANCE COE HOFFMAN_NATIONAL_DIS	COMPANY, Etal DRPORATION DRPORATION ROOFING COMPAN RP. TRIBUTING COMP		Mac R. McDonald, etux  Henry F. Nieman, etal  Mortgage Associates, Inc.  Edward W. Koziel, etal  Tom Kaminski	Mortgage 402652 Release 402778 Release 403575 Assign.Mtg 403755 Release 403868 Q.C.Deed 403892 Release	1975 Aug. 27 1975 Oct. 10 1975 Oct. 20 1975 Oct. 24 1975 oct. 28	8:30 10:3 10:05 3:50 1:25 8:30	AM AM AM PM AM	289 3 289 92 289 701 290 137 391 71 290 236	Volume 277 on page 156  Volume 265 of Mortgages on page 130.  Assigns Volume 249 of Mortgages on page 172  Volume 288 on page 638  Pt: SW\(\frac{1}{4}\)SW\(\frac{1}{4}\) Sec. 21, T13N, R6E, etc.  Volume 286 on page 491. Volume 280 on page 635. Volume 265 on page 719



FAULTLESS RECORD INDEX	DANTAS						<u>,                                    </u>		,
SURNAME	GIVEN NAMES A TO K	GIVEN NAMES L TO Z	GRANTEE	1. NO. OF INSTRUMENT 2. KIND OF INSTRUMENT	DATE OF I	т т	——∥¹·	BOOK PAGE	DESCRIPTION OF LANDS
OFFMAN ENTERPRISES,	TNC -		John N. Fockler, Jr.	404677 W. Deed .	1975 Dec. 10	2.20	<sub>DM</sub>		Lot 2 Certified Surv. Map 144 Vol. 1 Cert. Surv. F. 1
HUNTLEY HOTEL, etal			The Reedsburg Bank	404796	1975			291	Lots 8,9,10, pt. lots 12 & 7, Blk. 19, Orig.
HUNTLEY HOTEL, Etal			The Reedsburg Bank	Mortgage 77905 Fin.St.	Dec. 16 1975 Dec. 24	1	∥ -	_323 FILED	Plat. City of Reedsburg. All fixtures and equipment used in operation of Huntley Hotel.
HOLMER ENTERPRISES,			Robert J. Parrish, etal	78143 Fin. St.	1976 Jan. 16	8:30	AM F	FILED	All furnfurnishings & equip at 138 third st.Baratoo
ILL, QUALE, HARTMAN		·	Estate Margaret J. Lawrence(Bisho	405769	1976 Feb. 13	8:15	АМ	100 693	Notice of Attorneys' Lien - Lot 5 Kingfisher Add. to Lake Redstone Sub.,etc.
ILLSIDE_RESTAURANT,			Bank of Wis. Dells	78912 Fin. St.	1976 Mar. 3		-	FILED	All restaurant equip.,etc.
HOUSEHOLD_FINANCE_C	ORP.		Edmund J. Shaker, etal	406036 Release	1976 Mar. 4	8:30	AM .	101 144	Volume 277 on page 702
HOUSE OF EMBERS, INC			The First National Bank and Trust Company of Barab	406073 o Mortgage	Mar. 8	11:05	AM	101 188	Blk. 1 Unit 1 of Dells Manor, Vil. Lake Delton, etc.
HOUSE_OF_EMBERS, IN	¢	**************************************	The First National Bank and Trust Company of Barab		1976 Mar. 18	8:30	AM   I	FILED	All per. prop. furnfixtures-appliances,etc.
HANKSCRAFT COMPANY,	INC.		Gerber Products Company	406260 W. Deed	1976 Mar. 19	8:30		449	Lots 1 thru 14 incl & Pt: Lot 15 Blk 6 South Park Add. City Reedsburg, etc.
HOFFMAN HOUSE OF KE	NTWOOD, INC.	The second section of the second seco	Hoffman National Distributing Company, Inc.			10:30		102 713	Lots 1,2,3,4,5,6, Blk 73; Lots 1,2,3,4,5,9,10,11, 12 thru 18, 6,7,19,20 Blk 68 Vil. Delton,etc.
HOFFMAN HOUSE OF KE	NTWOOD, INC.		Hoffman National Distributing Company, Inc.	***************************************		10:30	AM _	102 714	Vil. Lake Delton Lot 8 & E <sup>1</sup> / <sub>2</sub> vacated alley Blk 68 Vil. Delton now/
OUSEHOLD_FINANCE_CO	PP		Anna M. Stieve	407317 Releaxe		2:47	PM	103 64	Volume 289 on page 299
HONEY CREEK, TOWN O	<u> </u> 	entropole de la children de la child	Town of Honey Creek	Order	1976 May 24	9:30	AM		Order Creating Sanitary District-See Record
HOFFMAN NATIONAL DI	STRIBUTING COM	PANY, INC.	Hoffman House of Kentwood,		4	8:30	AM	103 518	Pt: $NE_{ij}^{1}SE_{ij}^{1}$ Sec. 29, T13N, R6E
USTISFORD STATE BAN			Robert J. Grossenbacher,		1976 May 26	10:30	_AM	103 541	
ITCHING POST, INC.			Farmers & Citizens Bank	408989 Mortgage	1976 July 29			105	Pt: $NE_{\frac{1}{4}}^{\frac{1}{4}}NE_{\frac{1}{4}}^{\frac{1}{4}}$ Sec. 16, Tl3N, R6E, etc.
OUSING AND URBAN DE			Nancy H. Wells	409694 W. Deed	1976 Aug. 30	1 - 1	PM	106 656	· ·
ANKSCRAFT COMPANY			Gerber Broducts Company	410418 Q.C.Deed	1976   Oct. 6	8:30	AM.	107 698	Lots 1,2,3,4, Blk 10 South Park Add. City Reedsburg
HOUSEHOLD FINANCE C	ORP		Chester J. Dallman, etal		1976 Nov. 12	10:00		108 882	Volume 263 on page 257. Volume 274 on page 284 Volume 279 on page 253.
HOUSEHOLD FINANCE C	RP.	compression of the contract of	Chester J. Dallman, etal	411179 Release	1976 Nov. 12	10:00	MA (		Volume 289 on page 561 Reel 105 Image 149
OFFMAN_NATIONAL_DIS	TRIBUTING COMP	ANY, INC.	Sauk County	411336 Q.C.Deed		10:00	AM	177	Pt: SW\(\frac{1}{4}\)SW\(\frac{1}{4}\)Sec. 21, T13N, R6E, Tn. Delton
I. Ĥ. HAWKINS REALTY	INC	Commission of the Commission o	First Federal Savings and Loan Association of Madis	n Mortgage	1976 Dec. 28	12:45	PM_	284	Unit 9 Mars Bldg. Lower Level SE Sec. Rocky Glen Condominuims, etc. Volume 263 of Mortgages on pge. 495; Vol. 279
HOUSEHOLD_FINANCE_C	RPORATION		Charles L. Murray, etal	412301 Release	1977 Jan. 7	4:10	PM	110 602	on page 736; Volume 280 on page 41
OUSEHOLD FINANCE CO	RP		Paul E. Brimmer, etal	412306 Release	1977 Jan. 10	8:30	AM -	110 608	Volume 273 on page 500
ien <b>ry á.</b> ráemisch co	MPANY	~ «постинення» полительного от постинення «	Arthur R. Breunig	412527 W. Deed	1977 Jan 21	10:00	) AM	110 917	T8N, R4E Pt: SE 1/4 Sec. 7, & NE 1/4 Sec. 18,/Tn. Spring Green
HONEY CREEK FARM, e	al	Matridagon abains ou as a sale ou a se	Farmers & Citizens Bank	413520 Mortgage	1977 Mar. 21	3:36		112 576	Pt. SW#, Sec. 8; W#SE#NW#, Sec. 15; pt, N3/4NE#NW#, Sec. 17-9-6; SE#NE#, Sec. 17-9-6; EZSE#, Sec. 7-9-6,
IGGINS_TRANSPORTATIO	N LTD.	аменинары в 20-20 Ана и этом в мененинання простои пе	The Richland County Bank	414553 Mortgage		8:30	AM		Pt: NW <sup>1</sup> <sub>4</sub> NW <sup>1</sup> <sub>4</sub> Sec. 2, TllN, R6E, City Baraboo
HOUSEHOLD FINANCE C	ORP.		Frederick H. Noel, etal	415481 Release	1977 June 14	8:30	AM	115 747	Reel 106, Image 74.
EWITT MACHTAN REALTY	, INC.		The First National Bank and Trust Company of Barab			2:00	PM	116 570	Pt: SE <sup>1</sup> <sub>4</sub> NW <sup>1</sup> <sub>4</sub> Sec. 36, Tl2N, R6E
GGINS_TRANSPORTATIO	N,_LTD		Robert Bonjour, etal		1977 Aug. 22	1:55	PM	118 501	Pt: NW <sup>1</sup> <sub>4</sub> NW <sup>1</sup> <sub>4</sub> Sec. 2, TllN, R6E, City Baraboo
IGHLANDS_RACQUET_SPO	RTS_CLUB, THE		First Federal Savings and Loan Association of Madison		1977 Sep. 16	1:20	PM	119 516	Land in Sec. 30, T13N, R6E, Tn. Delton, etc-See Record Pt: $NE_{\frac{1}{4}}^{\frac{1}{4}}$ Sec. 16, T13N, R6E. Pt: $NW_{\frac{1}{4}}^{\frac{1}{4}}$ Sec. 16,
ITCHING POST, INC.			Bank of Wisconsin Dells	418063 Mortgage	1977 Sep. 22	1 1	AM	746	Pt: NEtNEt Sec. 16, T13N, R6E. Pt: NWtNEt Sec. 16, T13N, R6E, etx.
HOME_SAVINGS_AND_LOA	N ASSOCIATION	THE	John W. Klingele, etux	418611 Satn.	1977 Oct. 14	1:15	PM	120 563	Volume 274 of Mortgages on page 386.
HOWARD LENERZ AND SC	NS, Etal		Bruce W. Walker, etux	418850 W. Deed	1977 Oct. 25	10:00	AM	120 905	Lots 12 & 13 Clemens Sub. Prairie du Sac w/except
HISTORIC SITES FOUND	ATION, INC.		State Historical Society of Wisconsin	W.Deed	1977 Nov. 14	1	AM A	121 679	Pt. NW4NW4, Sec. 1-11-6.
ILLCREST ENTERPRISE	s, Etal	The second section of the second section secti	Thorp Finance Corp.	419621 Mortgage		1:05		122 96	$SW_{\overline{4}}^{1}NW_{\overline{4}}^{1}$ & Pt: $NW_{\overline{4}}^{1}NW_{\overline{4}}^{1}$ Sec. 33, T13N, R6E
OUSE OF HARMONY, IN	¢	TO ANNOUNCE THE SEC. OF THE PARTY OF THE PAR	The Reedsburg Bank	419725 Mortgage	1977 Dec. 1 1977	8:30	AM 2	246	Lot 1 Cert. Surv. 164 Vol. 1 Cert. Surv. Page 100 in NW 1 Sec. 14, T12N, R4E. Pt: NW 1 Sec. 14, T 2N
HILLTOP DAIRY, INC.	etal		Thomas J. Kunkler	419911 Land Cont.	Dec. 9	2:35	PM .	122 520	Lots 8,9,10 Blk. 4 First Add. Victory Heights City of Baraboo.
HOFFMAN NATIONAL DI	STRIBUTING CO.	, INC.	The Baraboo National Bank	420163 _R.E.S.Agt. 420350	1977 Dec. 23	11:05		122 898 123	Lots 1,2,3,4,5,6, Blk. 73 and Lots 1,2,3,4,5,10 thru 19 & 20 Blk 68 Vil. Delton, etc.
ILLS CREST CORPORAT	TON		Marvin B. Hills, etal	Satn. 420351	Jan. 4 1978	8:30	AM	227	Volume 284 of Mortgages on page 413 S <sup>1</sup> / <sub>2</sub> Lot 9 and 10 Blk. 10 Village of West_Baraboo
ILLS_CREST_CORPORAT	ton	of china in Anything and Anythi	William B. Berning, etal			8:30		123 228	form Vil. Lyons
HOLLANDALE FEED & G	RAIN, INC.		Barneveld State Bank	R.E.Sec.Agt 420530	Jan. 12	8:30	11 '	123 481	Pt. $SW_{+}^{1}SW_{+}^{1}$ , Sec. 6-8-4, etc.
HOUSEHOLD FINANCE C	ORP.		William M. Anderson, etal	Rel.	Jan. 12	1	11 -	123 485 124	Reel 106, Image 738.
HOUSEHOLD FINANCE CO	RPO.	ME SPECIAL PROPERTY AND CONTRACT CONTRA	N. H. Violette	Pr. Atty 421438	Feb 8_	8:30 A	<u>M</u> 2	244 124	Power of Attorney - See Record  Lot 46 Lubec Meadows First Add. Vil. Prairie du
OWARD J. LENERZ AND	SONS	· · · · · · · · · · · · · · · · · · ·	Farmers & Citizens Bank	Mortgage 421478	Mar. 1	8:30	AM	877 124	Sac in $W_{2}^{1}W_{2}^{1}SE_{4}^{1}NW_{4}^{1}$ Sec. 1-9-6
HUMBIRD CHEESE MART	INC.		James F. Quinn	Mortgage	Mar. 2	.8:30			Pt: $NE_{4}^{1}SE_{4}^{1}$ Sec. 28, Tl3N, R6E, Vil. Lake Delton

FAULTLESS RECORD INDEX	25 EOGRIE HAME E	T REFERENCE TO KI	EYTABLE IN FRONT OF THIS SECTION.							(36-E)
G	RANTOR GIVEN NAMES	GIVEN NAMES	GRANTEE	1. NO. OF INSTRUMENT 2. KIND OF INSTRUMENT	I -	DF RE	ECEPTIO:	——	1. BOOK 2. PAGE	DESCRIPTION OF LANDS
SURNAME	GIVEN NAMES A TO K	GIVEN NAMES L TO Z			MONTH	DAY	HUUR	PART OF DAY		
HOLDEN CHENILLE SHO	P, Etal		Robert W. Steinweg,	422417 Land Contr 96366	1 2072	- 1	i	1 1		Lots 1 to 3 incl. & $E_2^{\frac{1}{2}}$ vac. street & portion of Hwy 12 Blk 8 Dells Manor Unit 1 Vil. Lake Delto
THE HUDDLE CLUB		- Mariananian in anti-anti-anti-anti-anti-anti-anti-anti-	Robert W. Pikel	Bill of Sal	e Apr.	13	4:25	PM	FILED	Furn. & fix. etc. see record
HELVAR, INC.	Production and the course of the second of t	of anticological and allocate and and and another account and an account	James C. Florence, etal	_422567 _WDeed	1978 Apr. 1	- 1			126 694	Pt: $NE_{\mu}^{1}SW_{\mu}^{1}$ Sec. 21, T13N, R6E
HERITAGE BANK MENOMO known as American Me			Russell Leibundgut, etux	423584 Satn.	1978 May	30_	8:30	AM	128	Volume 281 of Mortgages on pages 481 & 482.
HIGHLANDS RACQUET SI			Majatrope Corp., etal	423585 Memo Lease	1978 May 3	30			128 314	Pt. $NE_{4}^{\frac{1}{4}}NE_{4}^{\frac{1}{4}}$ , Sec. 30-13-6 Town of Delton.
OUSEHOLD FINANCE CO			Ronald L. Wagner, etal	423739 Release	1978 June				128 525	Reel 117 Image 228
HILLS CREST CORPORA			Thorp Finance Corporation	97649	1978 June				Filed	
HILLS_CREST_CORPORA	•		Thorp_Finance_Corporation	97650	1978 June				Filed	
		A DA DOO	United States of America	424025	1978 June				129 70	
OUSING AUTHORITY OF			Farmers Home_Administration Roger W. Schaeffer, etu	424280	1978		8:30	1 1	129 ~ 427	
J.		ABRINGTON, D.		424341	1978					Lot 46, Lubec, Meadows First Add. Vil. Prairie du in Wawase, Nec. 1-9-6
OWARD/LENERZ_AND_SO			Robert R. Block, etux United States of America	W. Deed 424933			2:25		130	Lot 1 Blk 43; Lots 5,6, Block 44 City Baraboo
OUSING AUTHORITY OF		ARA BOO	Farmers Home Administration	425093					130	form. Adams, etc.
IOMEMAKERS FINANCE,	INC.	sumator accessor as accessor accessories accessories accessories reco	Leroy C. Lane, etux	Satn. 425112	July 2				605 130	Volume 287 of Mortgages on page 593 Volume 286 Page 189. Volume 289 Page 64.
DUSEHOLD FINANCE COR	ORATION		Caroline L. Griffith,	Release			2:45	PM	628	Reel 109 Image 62
OUSEHOLD FINANCE CO	RPORATION		Lyle Greendeer, etal	Release 426085	Aug. 1978	18	8:30	MA		Volume 260 of Mortgages on page 405 No page 405 No page 405
OFFMAN INVESTMENT,	CO., Etal	TORN IN FACILITY OF THE PROPERTY AND ADMINISTRATION AND A CHARLE OF THE	GeraldineM. Reuter	W. Deed	Sep.	5	3:47	PM	181	Add. City Baraboo
OWARD J. LENERZ, &	SONS, Etal		Daniel Ballweg, etal	Cov. & Rest		7	8:30	AM		Covenants and Restrictions on Plat of Water Tow Heights in Vil. Sauk City
OUSEHOLD FINANCE CO	RPORATION	· Indonesian-magnetipp (specialistics es el r aprocs suddo son el r de nore en	Victor_H. Wedekind, etal	426564 Release		22	1:15	PM	. 132 . 855	Volume 284 of Mortgages on page 202. Volume 248 of Mortgages on page 122.
ANKSCRAFT_DIV. GERB	ER PRODUCTS CO	MPANY	City_of_Reedsburg	426628 Easement	1978 Sep. 2	26	8:30	AM	132 928	Land in Blk. 8 South Park Add. City Reedsburg.
ANKSCRAFT DIV. GERB	ER PRODUCTS CO	MPANY	City of Reedsburg	426629 _Easement	1978 Sep. 2	26	8:30	AM	132 931	Land in Blk. 8 South Park Add. City Reedsburg.
ATZ FARM INC.			Commodity Credit Corp. Sauk Co. ASCS Office	100387 Fin.St.	1978 Sep. 2	- 1			Filed	One H48 x 9 rings GSI Storage Bin, etc. loc. $SE_{u}^{1}SW_{u}^{1}$ , Sec. 19-10-6 Sumpter Township.
OFFMAN_INVESTMENT_C	MPANV etal		Robert M. Dunn, etux	426739	1978 Oct.	1			133 124	Unit #4 Canterbury Courts Condominium loc. Lots 25 thru 30 lst Add. Hyer's Add. City Baraboo,
OUSEHOLD FINANCE CO		. 40 patrictic-designation of the second seco	Clyde F. Martz, Sr., etal	W.Deed 426879 Release	1978	- 1	2:50		133	Reel 109 Image 672
ISTORIC SITES FOUND	and he are the descriptional and he are considerate and he are	perspect as the hadilence primericalisms new reque analysism pathocasticalism decisiones .	Harold R. Krueger, etux	427454 W.Deed	1978		2:21		134	Pt. NWuNEu, Sec. 1-11-6 City Baraboo.
		OF A MARKET BE ARREST TO A MARKET BE ASSESSED TO A MARKET BE ASSESSED.		427609	1978				134	Lots 1 to 3 incl. and $E_2^1$ vac. street, etc. Block Dells Manor Unit 1 Vil. Lake Delton
HOLDEN CHENILLE SHOP			Robert W. Steinweg	W. Deed 427681	Nov. 7		3:30		134	
HOWARD_JLENERZ_&_S		The section of the contraction of the section of th	Thomas A. Alt, etux	W. Deed 428032	Nov. 1978	.		ĺ	135	Lot 27 Water Tower Heights Vil. Sauk City
DWARD J. LENERZ & SO	The same a mark the room a second to the same to		John E. Lenerz, etal	W. Deed 428551	1978		8:30	' "	136	Lot 6 Water Tower Heights Vil. Sauk City
OUSEHOLD FINANCE CO	Mark a manual management of a		August F. Lehman, etal	Release 428552	Dec. 1978	- [			136	Reel 134 Image 281 Volume 273 of Mortgages on page 501. Vol. 278 of
OUSEHOLD FINANCE CO	RPORATION	1 / 1 to 8 Allino interest Microbiological and to 6 Microbiological and man	August F. Lehman, etal	Release 428605	Dec. 1978				167 136	page 168. Vol. 283 page 511
HOUSEHOLD FINANCE CO	RPORTION		Gerald L. Boyles, etal	Release 428697	Dec. 1	19	8:30	MA	255 136	Volume 252 of Mortgages on page 374
HILLTOP_DAIRY, INC.	*** TO SE IN SECURIO SE SECURIO SE SE SE SECURIO SE SE SE SECUE SE SE SE SE SE SE SE SE SE SE SE SE SE		Harold C. Gruber, etal	W. Deed 428705	Dec. 2	21.	1:42	PM	398	Lots 1,2,3,& 4, Cert. Surv. 866, Vol. 4, p. 866. Volume 284 of Mortgages on page 506.
HOUSEHOLD FINANCE CO	RPORATION		Leo J.Heiser, etal	Release 428857	Dec. 2	22	8:30	AM	408 136	Volume 286 of Mortgages on page 191
HOWARD J. LENERZ & S	ONS, Etal	· · · · · · · · · · · · · · · · · · ·	John E. Lenerz, etal	W. Deed	1979 Jan.	2	11:35	AM		Lot 12 Water Tower Heights Vil. Sauk City
AUSER_OIL_&_GAS_COME	ANY , Etal	. 15000 4 35500 10 455,000	The First National Bank of Portage	429227 Mortgage	1979 Jan.	19	8:30	AM	246	Lot 6 Blk 22 City Baraboo
NUMBIRD CHEESE MART,	INC.	r Mar Stallfall F TSP AT COMPTER THAT ANY PART AND A SEASON SEASON SEASON SEASON SEASON SEASON SEASON SEASON S	Dale E. Klitzke	429434 Land Contr.		1	8:30	AM_		Pt: $NE_{+}^{1}SE_{+}^{1}$ Sec. 28, T13N, R6E, Vil. Lake Deltor
HOWARD J. LENERZ & S	ONS, Etal		Roger E. Baumgarth, etux	429455 W. Deed	1979 Feb.	2	8:30	AM	137 578	Lot 9 Water Tower Heights Vil. Sauk City
HARRY MACHTAN REALTY			The Baraboo National Bank	430024	1979	- 1	2:30		138 470	Unit 10 Canterbury Courts Cond. on Lots 25 thru 30 incl. First Add. Hyer's Add. City Baraboo
HOUSEHOLD_FINANCE_CO	.,		Ruth Gertrude Dunahee	430208 Release	1979 Mar. 1		•		138 738	Volume 282 of Mortgages on page 380.
HOFFMAN_NATIONAL_CO.			Gustave P. Griesbach, eta	430742	1979 Apr. 1				139	Lot 6 Water Tower Heights Vill. Sauk City.
HITCHING POST, INC.,			etal  Bendix Homes Systems, Inc.	430814	1979 Aph.	- 1		1	513 139 626	Pt: NE HRE Sec. 16, T13N, R6E, etc.
				430919	1979		MARKETON MARKET CONTROLLER		139	
HOWARD J. LENERZ & S			Marvin R. Beuthin, etal	W.Deed430945	Apr. 2			1 1	139	Lot 13 Water Tower Heights Vill. Sauk City.
HOWARD J. LENERZ & S	•		Albert J. Endres, etux Heritage Heights	W.Deed 431313	Apr. 2			1 1	140	Lot 31 Water Tower Heights Vill. Sauk City. Volume 376 of Deeds on page 438-443. Reel 125,
HERITAGE HEIGHTS CO		CLATION	Condominium Association 2n	dAmend.Dec.	May 1979	1	11:40		.74 140	606. Lots 19-24 1st Add. Hyer's Add. City Barab
HARTJE IMPLEMENT, I			Robert A. DeVilbiss, etal	LeaseAgmt. 431337	May 1979	8	8:30	AM	434	$S_{2}^{\frac{1}{2}}NE_{+}^{\frac{1}{4}}$ & $S_{2}^{\frac{1}{2}}NW_{+}^{\frac{1}{4}}$ , Sec. 33-10-3. Volume 273 of Mortgages on page 284. Volume 275
HOUSEHOLD FINANCE C	ORPORATION		Betty L. Perkins	Release431340	May	8-	9:20	AM_		Mortgages_on_page_384Vol279-of-Mtgson-pag
HARRY MACHTAN REALT	r, INC.		Shirley M. Hyer The First National Bank	W.Deed 431362	May 1979	8	9:40	AM	449 140	Unit No. 10 Canterbury Courts Condominium.
HEWITT-MACHTAN REAL	ry. INC.		and Trust Co. of Baraboo	Mortgage	May	8	3:30	PM	479	Pt. SELNWI, Sec. 36-12-6 City Baraboo.

ightharpoonup locate name by reference to keytable in front of this section.

GRANTOR		1	I	DATE	OF R	ECEPTIC	DN .		
SURNAME GIVEN NAME: A TO K	GIVEN NAMES L TO Z	GRANTEE	1. NO. OF INSTRUMENT 2. KIND OF INSTRUMENT	1	DAY	HOUR	T	1. BOOK 2. PAGE	DESCRIPTION OF LANDS
HOUSEHOLD FINANCE CORPORATION	•	Caroline A. Miller	431470 Release 432048	1979 May 1979	14	8:30	AM:	140 622 141	Volume 283 of Mortgages on page 172.
HOUSEHOLD_FINANCE_CORPORATION_		Helga I. Klejman	Release	June	6	.8:30	AM_	601	Reel 106, Image 72.
HUMANE EQUIPMENT CORPORATION		City of Baraboo .	432170 Easement 432481	1979 June 1979	11	11:05	AM_	141 780 142	Pt. SEqNEq, Sec. 3-11-6 City Baraboo.
HOUSEHOLD FINANCE CORPORATION	OF WISCONSIN	Dean L. Fish, etal	Release	June	25	8:30	AM,	265	Reel_131, Image_201.
HARRY MACHTAN REALTY, INC.		Gregory D. Wilson, etal	432515 W.Deed		25	2:25	PM		Lot 4 pt. lot 3 Blk. 4 Victory Heights Add. City Bara
HOWARD J. LENERZ & SONS, Etal		Mark J. Ganser, etux	432645 W. Deed 432835	1979 July 1979	2	8:30	AM	142 525 142	Lot 4 Water Tower Heights Vil. Sak City
HOWARD J. LENERZ & SONS, Etal		Thomas A. Alt, etux	W. Deed	July	10	12:1	5 PM	821	Lot 26 Water Tower Heights Vil. Sauk City.
HALLMARK BUILDERS, INC.	•	Thomas W. Webb	433013 W. Deed	1979 July	18	3:10	PM	143 144	Lot 8 Blk 3 Third Add. Hiawatha at the Dells
HOFFMAN REAL ESTATE COMPANY, Et	al .	Kenneth I. Lange	433320 W. Deed	1979 July	31	1:00	1	143 143	Unit 4 Northridge Square Condominiums in $NW_{\downarrow\downarrow}^{1}NW_{\downarrow\downarrow}^{1}$ Sec. 36, Tl2N, R6E, City Baraboo
HOWARD J. LENERZ & SONS, etal		James W. Crowley, Jr., etu:	433806 W.Deed	1979 Aug.		10:55	AM	144 499	Lot 7 Water Tower Heights Vill. Sauk City.
		Gerald Pagel, etal	434005 Release	1979		1:15		144 804	
HOUSEHOLD FINANCE CORPORATION HOUSEHOLD FINANCE CORPORATION		Orvin W. Meichus, etal	434193 Release	1979 Sep		8:30		145 140	Reel 121 Image 381  Reel 122 Image 527
			434260	1979				145	
HOWARD J. LENERZ & SONS, etal		Susan M. Taggart  Robert J. Boehmer, etal	W.Deed434535	Sep. 1979 Sep.			1	231 145	Lot 30 Water Tower Heights Vill. Sauk City.
ŗ			W.Deed 434744	1979				653 146	Lot 12 Water Tower Heights Vill. Sauk City.
HOME SAVINGS AND LOAN ASSOCIATE	ON, THE	Dean E. McVay, etux	Satn.	Oct.	1	2:20	PM	2 146	Reel 122, Image 560.
HOMEMAKERS FINANCE SERVICE, INC	•	Donald G. Johnson, etal	435018 Satn		12	8:30	AM	424	Volume 283 of Mortgages on page 703
HOUSEHOLD FINANCE CORPORATION		Orrin C. Palmer, etal	435044 Satn.		エク	8:30	AM	146 469 146	Volume 286 of Mortgageson page 38
OWARD_LENERZ_& SONS, Etal		John A. Marx, etux	435049 W. Deed	1979 Oct.	15	8:30	AM .	474	Lot 29 Water Tower Height Vil. Sauk City
HOUSEHOLD_FINANCE_CORPORATION		Norman W. Brimmer, etal_	435575 Release	1979 Nov.	8	8:30	AM		Volume 283 Page 170. Volume 269 on page 496
HOUSEHOLD FINANCE CORPORATION		Caroline A. Miller	435583 Release 435851	1979 Nov. 1979	8	2:20	PM	147 311 147	Volume 257 of Mortgages on page 54
OWARD J LENERZ & SONS, Etal		Albert J Wetzel, etux	W Deed 435904	Nov 1979	21	8:30	AM		Lot 1 Water Tower Heights Vil. Sauk City
IAL-B-J, Etal	m con con con control regularization production to the control	Mark A. Liegel, etal	Land Contr 435941	Nov 1979	23	8:30	AM	799	$E_{2}^{1}NE_{4}^{1}$ Sec 12 TION R3E; $SE_{4}^{1}SE_{4}^{1}$ Sec 1 TION R3E; Pt: $N_{2}^{1}NW_{4}^{1}$ Sec 7, TION, R4E Tn Franklin
HILLTOP DAIRY, INC	PRIPHORES WITH AND AND AND AND AND AND AND AND AND AND	Harold C Gruber, etal	W Deed	Nov	26	2:55	PM		Pt NE <sup>1</sup> <sub>4</sub> SE <sup>1</sup> <sub>4</sub> Sec 2 TllN R6E
HOME_SAVINGS AND LOAN ASSOCIATIO	on l	Baraboo Convalescent Care Center, Etal	436031 Satn.	1979 Nov.	20	2:00	PM	148 74	Vol. 274 of Mortgages on page 79, Vol. 279, p. 355, Vol. 374, p. 503, Vol. 279, p. 357.
HOME SAVINGS AND LOAN ASSOCIATION	TO COMMAND AND AND AND AND AND AND AND AND AND	Baraboo Convalescent Care Center, Etal	436033 Satn.	1979 Nov.				148	Vol. 274 of Mortgages on page 79, Vol.279,p.355, Vol.374,p.503, Vol.279,p.357.
IARRIS TRUST & SAVINGS BANK		Paul M Berge, etal	436079 Satn .	1979 Dec	3	8:30		148 167	Reel_135_Image_519
HOUSEHOLD FINANCE CORPORATION C	F WISCONSIN	Phillip M Palmer, etal	436156 Release	1979 Dec	6	8:30	AM	148	Reel 130 Image 506
HEWITT-MACHTAN REALTY, INC		The First National Bank and Trust Co of Baraboo	436275 Mortgage	1979		2:00	1	148 464	Pt SEuNW Sec 36 Tl2N R6E City Baraboo
THE PROPERTY OF THE PROPERTY O			436416	1979				148 667	Unit 7 Northridge Square Condominium in $NW_{4}^{1}NW_{4}^{1}$
HOFFMAN REAL ESTATE COMPANY, Et	8T .	James R Hasse	Land Contr 436483	979	· · · i	AN MIC II ADDRESS NO.	1 - 1	148	Sec 36 Tl2N R6E City Baraboo, etc.
OUSEHOLD FINANCE CORPORATION		Victor H Wedekind, etal	Release 436754	Dec 1980	-	8:30	AM	754 14 <del>9</del>	Reel 123 Image 390
HOLLANDALE_FEED_&_GRAIN,_INC	PRI PRIMITE - CONSISTENCIA MATERIA PRIMITE PRI	Hollandale_Feed_& Grain_Inc	Resolution 436755	Jan 1980		8:30	AM	201_ 149	Resolution - see record
HOLLANDALE_FEED_&_GRAIN_INC	T - major cyllichia chis distributiva y i mai distributiva a a color ili dilico a anni	DuWayne_C Carr	Resol Auth	Jan		8:30	AM	202	Resolution authorizing sale
HOLLANDALE FEED & GRAIN INC		Kenneth C Radtke	436756 Assign L C 437241	1980 Jan 1980	15	8:30	AM	149 204	Reel 119 Image 81 Reel 134 Image 183 Pt $NE_{4}^{1}NE_{4}^{1}$ Sec 30 T13N R6E & $NW_{4}^{1}NW_{4}^{1}$ & $NE_{4}^{1}NW_{4}^{1}$
HIGHLANDS RACQUET SPORTS CLUB, I	tal	Camp Delton Club, Inc	Esmt 437293	Feb 1980	11	1:45	PM	150 98 150	Sec 29 T13N R6E Tn Delton Volume 290 of Mortgages on page 94
HOUSEHOLD FINANCE CORPORATION		James F Deitrich, etal	Release	Feb	15	8:30	AM	172	Reel 113 Image 224
HOUSEHOLD FINANCE CORPORATION		James F Deitrich, etal	437294 Release	H I	15	8:30	АМ	150 174	Reel 125 Image 665
OLIDEL, INC.		First National Bank of Minneapolis	107337 Fin St	1980 Feb	20	2:10	PM	FILED	Furniture, fixtures, equipmachy-, etc NW4NW4 Sec 9 Tl3N R6E City Wis Dells
OLIDEL, INC		First National Bank	437360	1980	- 1	2:10	1	150 271	Pt $NW_{4}^{1}NW_{4}^{1}$ Sec 9 T13N R6E City Wisconsin Dells in
HOLIDEL, INC.		of Minneapolis First National Bank of Minneapolis	Mtg Sec Ag 437361 Assign	1980 Feb	20	2:10	[	302	Pt Lot 1 Cert Surv 350, etc. Pt NWuN Wi Sec 9 Tl3N R6E City Wisconsin Dells in Pt Lot 1 Cert Surv 350, etc.
HOUSEHOLD FINANCE CORPORATION		William A Hause, etal	437754 Release	1980 Mar	14	10:4	O AN	150 883	Volume 286 of Mortgages on page 84
HOUSEHOLD FINANCE CORPORATION	, , , , , , , , , , , , , , , , , , ,	Leo J Heiser, etal	437877 Release	1980 Mar	21	2:00	PM_	151 103	Reel 110 Image 331
HOUSEHOLD FINANCE CORPORATION		Leo J Heiser, etal	437878 Release	1980 Mar	21	2:00	PM		Reel 136 Image 182
HARRY MACHTAN REALTY, INC.		Alan D. Eppenbaugh, etux	438067 W Deed		31.	1:25	PM		Lot 13 Ritz Corners Sub in $NW_{\overline{4}}^{1}NE_{\overline{4}}^{1}$ ; $SW_{\overline{4}}^{1}NE_{\overline{4}}^{1}$ Sec $3^{14}$ -12-6
HOUSEHOLD FINANCE CORPORATION	MATERIAN OF P STORY AND AS AS AS AS AS ASSAULT OF AS ASSAULT MATERIAL ASSAULT AS ASSAULT AS	Phillip M. Palmer, etal	438170 Release	1980 Apr	7_	9:50	AM	151 560	Reel 147 Image 883
HOUSING AND URBAN DEVELOPMENT, 1	Secretary, eta	Central Valley Associatio for Retarded Citizens Inc	Agmt		16	8:50	AM	794	Lot 10 Heins Add City Baraboo in $NW_{4}^{1}SE_{4}^{1}$ Sec 36, Tl2N, R6E City Baraboo
,		Dells Boat Co., Inc., etal	438842	1980 May 1980	20	8:30	AM	152 709	Pt. $NW_{\overline{4}}^{1}$ , Sec. 9, T13N, R6E City Wisconsin Dells.
HOLIDEL, INC., etal		Production Credit	108292		· · · · · · · · · · · · · · · · · · ·		l	'	Silo & Grain Bin SE SW Sec 30, T8-9N, R3E

Σ	
H.C.Miller Company	

				I	I					
SURNAME	GIVEN NAMES A TO K	GIVEN NAMES L TO Z	GRANTEE	1. NO. OF INSTRUMENT 2. KIND OF INSTRUMENT	II	DAY	HOUR	PART OF DAY	1. BOOK 2. PAGE	DESCRIPTION OF LANDS
HOESCHLER REALTY COI	PORATION	-	James C. Kortbėin	438981 Satn.	1980 May	29	8:3	O AM	152 910	Pt. NE <sup>1</sup> / <sub>4</sub> SW <sup>1</sup> / <sub>4</sub> Sec 20, Tl2N, R4E, Tn. Reedsburg Reel 142 Image 94
HOUSEHOLD FINANCE CO	RPORATION		Hermine C. Nimmow,	439076 Release	1980 June	3	9:50	AM		Volume 259 on page 45 and Volume 286 on page 742
ERITAGE BANK BELOIT	PLAZA		Walter J. Zimbrich, etux	439077 Satn.	1980 June	3	10:3	S AM		Wolume 262 of Mortgages on page 649
USEHOLD FINANCE CO	RPORATION		Neal Schmidtke, etal		June	13	8:30	MA		Reel 150 Image 65
DGE OF BARABOO, Eta	1		Thunderbird Enterprises, I	439392 c. W. Deed 439410	1980 June 1980	e 20	11:1	.5 AM		pt. SW <sup>1</sup> <sub>4</sub> NE <sup>1</sup> <sub>4</sub> Sec 36, Tl2N, R6E, City Baraboo
WARD LENERZ AND SOI	S, Etal		Martha A. Fenske	W. Deed 439409	June 1980	23	8:30	AM		Lot 11 & pt. lot 12 Clemen's Sub. Vil. Pr.du S $S_{\overline{2}}^{1}SW_{\overline{4}}^{1}$ , $NW_{\overline{4}}^{1}SW_{\overline{4}}^{1}$ Sec 33, T9N, R3E, pt $NE_{\overline{4}}^{1}SW_{\overline{4}}^{1}$ 33-9-3
RTUNG_BROTHERS,_INC	., Etal		Production Credit Association of Madison First National Bank	Mortgage 439758	June 1980	_23	8:30	MA	153 585 154	E-NE Sec 26, T9N, R3E, N-N Sec 36, T9N, R3E, etc Reel 150 Image 271
LIDEL, INC.		THE PROPERTY AND PROPERTY AND ADDRESS AND	of Minneapolis	Agmt. 439835	July	14	3:35	PM	154 159 154	Cert. Surv. 1024
HENBERGER FARMS, E	al		Farmers & Citizens Bank	Mortgage 439888	July 1980	17	2:10	PM	154 276 154	$N_{2}^{\frac{1}{2}}NW_{4}^{\frac{1}{2}}SW_{4}^{\frac{1}{2}}Sec 16, T10N, R5E; W_{2}^{\frac{1}{2}}SE_{4}^{\frac{1}{2}}Sec 16, TR5E; NW_{4}^{\frac{1}{2}}SE_{4}^{\frac{1}{2}}Sec 16, T10N, R5E, etc.$
ARRY MACHTAN REALTY			Harold Machtan	Mortgage 439948	July				364 154 445	Lot 8 Verteins' Add. City Baraboo
NKSCRAFT DIVISION (	F GERBER PROD	UCTS COMPANY,	Etal City of Reedsburg,	440035	1980				19	Land in City of Reedsburg - see record
NEY_CREEK FARM, Eta				Ptnshp.Agt. 440170	_July 1980	29_			223 154	Partnership Agreement - see record Natural Nat
HENBERGER_FARMS,_E	al		Howard Hehenberger	Mortgage 109093	1980		2:05		750 FILED	$W_{2}^{\frac{1}{4}}NE_{4}^{\frac{1}{4}}SE_{4}^{\frac{1}{4}}$ Sec 16, TlON, R5E, etc. Hog equip., etc. pt. $NW_{4}^{\frac{1}{4}}$ Sec 26-10-5; $NE_{4}^{\frac{1}{4}}NE_{4}^{\frac{1}{4}}$ 10-5; pt. $SE_{4}^{\frac{1}{4}}NE_{4}^{\frac{1}{4}}$ Sec 27-10-5; pt. $SE_{4}^{\frac{1}{4}}SW_{4}^{\frac{1}{4}}$ Sec 23
NEY CREEK FARMS	, and a second of the second distribution of all 1 are 10 are	THE RESIDENCE OF THE THE RESIDENCE PRINT PRINTED ADMINISTRATION AND AND AN ARROW THE THE PRINTED AT THE PRINTED	Chandler Leasing Corp.	Fin. St. 440545	1980		12:05		155	
JSEHOLD FINANCE CON			James F. Deitrich, etal	Release 440597	Aug. 1980				155	Reel 150 Image 63
ILEMAN BAKING_COMP!	MY, INC.		Robert_Bergman	W Deed 441146	1980	Þ	4:15		156	Pt Eznwi Sec 34, Tl2N, R6E Nwinei; Swinei; Seinwi Sec. 4, Tlon, R3E.; Nzswi
LLPOINT PARTNERS,			W.I.G. IV Richland Center Federal	Land Contr. 441209	1980		8:30	1	156	Sec. 4; SWSW w/except Sec. 4, TlON, R3E, etc. W=NW\frac{1}{4} Sec 17 and SE\frac{1}{4}NE\frac{1}{4} Sec 18, Tl3N, R2E w/ex Pt. SW\frac{1}{4}NE\frac{1}{4}Sec 18, Tl3N, R2E
RKERSON_PARTNERSHII LE KAI, INC.	, rital	a and internal decades decades from the space of the second angular	Savings_and_Loan_Association Clarence Chappie, etal	n_Mortgage 441262 Mortgage	1980		10:5	AM	156	Pt. $SE_{\mu}^{1}SW_{\mu}^{1}$ & $SW_{\mu}^{1}SE_{\mu}^{1}$ Sec 15-13-6 Vil. Lake Delt
VITT MACHTAN REALTY	TNC.		Edward W. Hewitt, etal	441279 W.Deed	1980		3:20		156	Pt. SE <sup>1</sup> <sub>4</sub> NW <sup>1</sup> <sub>4</sub> Sec 36, Tl2N, R6E
E KAI, INC.	, 110.		Bank of Wisconsin Dells_	441403 Asgmt.L.C.	1980		8:30		156	Reel 156, Image 631.
NEY CREEK SWINE FAR	M. etal		Bank of Prairie du Sac	441584 Mortgage	1980 Oct.				157	Lot 1 Cert. Survey #495 Town Honey Creek.
OFFMAN HOUSE			Richard W. Replinger, etux	441846	1980 Oct.				157 612	Volume203 of Mortgages on page 382
ONEY CREEK SWINE FAI	M, etal		Honey Creek Farms	442154 W•Deed	1980 Nov.	13	11:35	AM		Lot 1 Certified Survey #495 Town Honey Creek.
ONEY CREEK FARMS, et	al		Chandler Leasing Corporati			13_	11:35	AM_		Iot 1 Certified Survey #495 Town Honey Creek. Pt. NW#NW#, Sec. 26, T10N, R5E.
RZ,_etal	and a supplemental regionals of physicals of all published and the supplemental of the supplemental of the first	and the we want and a decimal control of a s. of the stress (consciously)	Farmers and Merchants Bank		'H · 1	20	8:30	AM		Reel 156, Image 152.
RZ, etal	THE REPORT OF THE PARTY OF THE	The second is no a design of the second of t	Farmers and Merchants Bank	442326 Asgmt. L.C.	1980 Nov.	20	8:30	AM	158 577 159	Reel 146, Image 45.
RRY_MACHTAN_REALTY,	INC.		Deborah/Lautenbach	W. Deed 442948	1980 Dec 1980	11	3:50	PM	203	Lot 4 Blk 5 Cases Sub. City Baraboo
ARKEL, Inc.			Bank of Wisconsin Dells	Assign.L.C.	11 -	30	8:30	AM	639	Reel 124 Image 104
5										
	THE RESERVE AND ADDRESS OF THE PROPERTY OF THE	ga and a war to the description of the description						A	STATEMENT STATEMENT OF THE STATEMENT OF	
	a an an an and an annino an antino account as a second second second second second second second second second								a space per a stronger	
					and which seems seed are a warmer of					
					e es es son Asons .		200 V 7 8 AGAS AS		5 000 MI 5 004	
	o componentiato dicolinore se secultores y so u societo e e e este u									
a paragraphine hallerholds dad in any analysis of these same and advantages accepted to the fillender later										
MATERIAL PRINCIPATION EXPERIMENTAL PROPERTY MATERIAL PROPERTY AND ASSOCIATION OF PROPERTY PROPERTY.	A Transference with the company of t									
	t controller ( ) is to the control of the control o							<b> </b>		
	·									
						-				
				· · · · · · · · · · · · · · · · · · ·			<u>-</u>			
	For all the pushed that it has been a secondarity different and the					Nº 1000 4 40 4	e common and our 17 s			
		A MANAGE AND ASSESSMENT OF THE SECOND OF THE		H	11	t	t · ·	-+		

ı	FAULTLESS RECORD INDEX	DANTOD	1						-		H. C. MILLER CO., MILWAUKEE Y-86364
	SURNAME	GRANTOR  GIVEN NAMES  A TO K	GIVEN NAMES L TO Z	GRANTEE	1. NO. OF INSTRUMENT 2. KIND OF INSTRUMENT	MONTH D	DAY	HOUR OF	ART DAY	1. BOOK 2. PAGE	DESCRIPTION OF LANDS
	JONDEX CORP.		,	Marine National Exchange Bank of Milwaukee	Mortgage	1966 Jan.	4	8: 30	AM		Lots 1 thru 4 inclusive and the St of Lot 5, Block 21, Original Plat, Vil. of Sauk City.
	JUNEAU COUNTY, COUN	TY COURT		Joan Roloff, Estate	348471 Cert-Term.	1966 Jan. 2 1966	27	8:30	M	327 560	See Record
*	JUNEAU COUNTY, COUN	TY COURT	erter van er et Ansaksanskanskanskanskanskanskanskanskans	Clara B. Penshorn, estate	Letters-Tes	t Mar.	21	9:30	M	474	See Record
	JUNEAU COUNTY, COUN	TY COURT		Mary Jane Kreps, estate	349264 Fin.Jdt.	1966 Apr.	4	8:30	M	328 637	See Record
	JUNEAU COUNTY, COUN	TY COURT		Edward Cobbledick, est.	349503 Jdt-Sum.Set.		21	8:30	им	329 163	(Life Estate) $NE_{4}^{\frac{1}{4}}NE_{4}^{\frac{1}{4}}$ ; $SE_{4}^{\frac{1}{4}}$ $NE_{4}^{\frac{1}{4}}$ -Part of; $E_{2}^{\frac{1}{2}}$ $NW_{4}^{\frac{1}{4}}$ $NE_{4}^{\frac{1}{4}}$ AllSec. 10, T13N, R3E.
	KINDSCHI BROS., INC			Wisconsin Telephone Co.	349519 Easement		21	1:30 I	M		$E_{2}^{T}$ $E_{2}^{T}$ $NE_{4}^{T}$ Sec. 27, TlON, R6E, (part of )
	INDUSTRIAL COILS, I	NC. PROFIT SH	by co-trustees ARING TRUST	Industrial Coils, Inc.	351217 Satn. 351218	1966 Aug. 1966	8	2:20_	M	236 352	Volume 187 of Mortgages on Page 51.
	INDUSTRIAL COILS, I	NC.	•	J-W Realty	W.Deed 351462	Aug. 1966	8	2:20	PM		Part $NW_{4}^{\frac{1}{4}}NW_{4}^{\frac{1}{4}}$ Sec. 1, Tlln, R6E; Part $SW_{4}^{\frac{1}{4}}SW_{4}^{\frac{1}{4}}$ Sec. 36, Tl2N, R6E. $S\frac{1}{2}$ $NW_{4}^{\frac{1}{4}}$ $E\frac{1}{2}$ $NW_{4}^{\frac{1}{4}}$ $SW_{4}^{\frac{1}{4}}$ Sec. 12; $SE_{4}^{\frac{1}{4}}$ $NE_{4}^{\frac{1}{4}}$ Sec. 11, TlON,
	KRAEMER AND SONS, E	DWARD, Etal		John F. Shanahan	Q.C.Deed 351462	Aug. 2	23 1	LO:45 A	M	689	$R_{3}^{2}E_{2}^{2}NW_{4}^{2}SW_{4}^{2}Sec. 12; SE_{4}^{1}NE_{4}^{1}Sec. 11, T16N, S_{2}^{1}NW_{4}^{1}E_{2}^{1}NW_{4}^{1}Sec. 12; SE_{4}^{1}NE_{4}^{1}Sec. 11, T16N,$
_	KRAEMER AND SONS, I	NC., EDWARD,	Etal	John F. Shanahan	<b>@.</b> C.Deed 351537	Aug. 2	23 1	10:45 A	M	331 689 332	R3E.
	JUNEAU COUNTY, COUN	TY COURT	e v	Frieda Traver, Estate	Letters 352347	Aug. 1966	26	8:30 A	M	36 _333	(Letters Testamentary or of Administration)
	JUNEAU COUNTY, COU	NTY COURT		Melvin Langdon, Estate	F.Jdt. 352348	0ct.	25	3:45	PM,	198 333	Land in Sauke Juneau County; See Record.
	JUNEAU COUNTY, COU	TY COURT .		Melvin Langdon, Estate	Cert-Prob. 352350	0ct.	25	3:45	PM	205 237	Last Will & Testament and Codicils, with Certificat of Probate. See Record.
	INTERSTATE FINANCE			Robert L. Lanigan, etux	Release	Oct.	26	8: 30	AM	_459	Volume 230 of Mortgages on Page 235 Part Lots 7 and 8, Block 2, Vil. Lime Ridge,
-	JUNEAU COUNTY, COU			Robert A. Weitzel, estate	3521.87	Nov.	4	8:30	AM	333 350 333	ETC Part Lots 4, 6, 7, 8, 9, 10, 11, and 12, Block 2,
,	JUNEAU COUNTY, COU			Robert A. Weitzel, estate	J dt-SumSet.	Nov. 1966	1	i	l li	353 33h	Original Plat, Vil. Lime Ridge (Land Contract)
	KRAEMER & SONS, IN	UMARTINE CONTRACTOR CONTRACTOR CONTRACTOR VANISHINGS	WARD	Edward Laubmeier Estate	W•Deed 352969	Dec. 1966		1	- 11	334 	Part Lot 28 Assessor's Plat, Vil. of Plain. Part NE4SW4; Part NW4SW4; Part SW4SW4; Part SE4SW4
	JEFFERSON COUNTY,			Mathilda R. Nachreiner,	F. Jdt.	Dec.	13	8:30	AM	122 _335_	All Sec. 8; T8N, RLE; ETC
	KRAEMER AND SONS,	INC., ED	an communication and the second analysis of the second and the sec	Alfred M. Alt, etux First Wisconsin National	Q.C.Deed_ 353733	Feb.	9_	10:10	AM	10)	Nant Swass Sec. 12-10-3; SEASWA Sec. 1-10-3.
	J-W REALTY	,		Bank of Milwaukee	Mortgage	1967 Feb.	17	8:30	AM	105 336	Part NW4NW4 Sec. 1, TllN, ROE;
	KRAEMER & SONS, IN		a summer the plane is graphy in the term, against a state from the support and the support in th	James Kaney, etal Sauk County Soil & Water	Q.C.Deed 354633	May	2	10:00	AM	336 497 336	SWANEA; NWASEA Sec. 12 TION R3E; NEASWA Sec. 12; SEASWA Sec. 12; NEANWA Sec. 13; All TION, R3E;
Managel a colonia o su la la colonia del propositione de la colonia de l	KRAEMER & SONS, IN	C., EDWARD		Conservation District	W.Deed	May 1267	2	10:15	AM	. 499 <b>2110</b>	SW4 SW4 Sec. 12, TlON, R3E;
	INTERNATIONAL HOMES	. XNX.		Mowardxkexxxxxxxxxxxxxxxxxxxxxxxxxxxxxxxxxxx	_ <b>M&amp;XXXXXX</b>		28	_&x&&	MA		LEXXXXXXXXXXXXXXXXXXXXXXXXXXXXXXXXXXXX
A CONTRACT OF THE PARTY OF THE	KRUEGER DUPLICATING			Reedshurg	Mortgage 355725	June 2	- 1	1	- 11	338	Add to City of Reedsburg.Pt:Lot 1 & W Lot 2 Blk 2.
	IDS CREDIT CORPORA	PION		George Wilke, etal	Release	July 1,967	19	8:30	AM	<u>146</u>	Volume 324 of Deeds on Page 626.
	JUNEAU COUNTY, COU	NTY COURT	e videna are tany ngari dana a manana a manahi manahibi sa a mapana mahahibi mana dali manahibi sa a sili basa		Cert.ofHeirs	REBt.	- 1		- }}	316	NE4 NE4 of Sec. 4, T13N R3E, also land in Juneau Co.
- water way a second or the second of the se	EDWARD KRAEMER & SO	MS, A Partner	ship	Albert Pulvermacher, etal	Q.C.Deed357027	Sept.	29_	11:55	AM		S <sup>1</sup> 2 NW Sec. 7; N <sup>1</sup> 2 SW Sec. 7; TlON, RLE;
manufacture of the about containing the containing of the containi	ILAND_WÓOLEN_COMPAN	• •	Aprilia del como de la compansión de la	Circus World Museum Inc.	QuitClaimDee	d Oct	16.	1:20	РМ	637	Pt: Wa SW Sec. 35, Tl2N R6E, Etc.
,	JUNEAU COUNTY, COUN	ry wurr	THE WHITE HER STREET ST	Ollie Thompson, estate	Letters Ad.	0ct.	24	2:40 F	M	95 341	Letters of Administration: Roger W. Novy
	JEWISH COMMUNITY CE	NTER OF CHICA	<del>3</del> 0	Wisconsin Power & Light Co Baraboo Federal Savings and	Easmt.	Dec. 1	18	8:30	ΛM	103 244	Pt:SW4 NE4 Sec. 20, T13N R6E, etc.
	KULORMAR, INC.	unifold supplies a resident and supplies and supplies a supplies of the polymer and supplies and supplies and supplies and supplies are supplied to the supplies and supplies and supplies are supplied to the supplies and supplies and supplies are supplied to the supplies and supplies are supplied to the supplies and supplies are supplied to the supplies and supplies are supplied to the supplies and supplies are supplied to the supplies and supplies are supplied to the supplies and supplies are supplied to the supplies and supplies are supplied to the supplies and supplies are supplied to the supplies are supplied to the supplies and supplies are supplied to the supplies are supplied to the supplies and supplies are supplied to the s	Make reported the state of the	Loan Association Richland Center Federal	Mortgage	Dec.	28	1:30	м.	78	Lots 13 & 14, St. Clare Acres Sub, City of Baraboo
	KULORMAR, INC.	alangkala salang kang dan 8 kara 1900 alan dan dan dan 1900 kan 1900 kan 1900 kan 1900 kan 1900 kan 1900 kan 1		Savings & Loan Assin .	Mortgage		2	_8:30_	M.	21,1 92 341	Lots 4 & 5, St. Clare Acres Sub. City of Baraboo
	JUNEAU COUNTY, COUN	TY COURT	-	Wenz C. Sands, Estate	Fin Jdgmt. 358206	Jan. 1968	Ī	_8:30	il	377	E <sup>1</sup> 2 NE 4 Sec. 1 T13N R2E (Part)
FOR THE PROPERTY SECTION AND ADDRESS AND A	KENT FEEDS, INC.	TT T# T A TO TO	Na kaika nahanggaranda-tad mah silahkan silaksanatan unindaka na hilitanan	Soil Service, Inc.	L.Cont. 358266	Jan. 19 1968	ſ	8:30		341	
	KRAEMER & SONS, INC.			Harry Buhr	<b>U.C.</b> Deed	1968				342	N 15 acres of SW4 NE4 Sec. 13, Tl2N, R3E;
	JUNEAU COUNTY, COUNT	Y COURT		a marana marana anga amma marana marana di dan marana marana marana kalana marana (ada de samatan ana anda marana ana ang	Jdt-Sum.Set. 359006	1968	· i			244	W SE SE SWNE; SSESESE SEC. 2, T13N, R2E; etc
	KRAEMER BROS., INC	THE STATE CONTRACTOR AND CONTRACTOR OF CONTR		Harold A. Doede, etux	Satn. 359094	Mar.	******	8:30		684	Volume 244 of Mortgages on Page 93.  Lots 5 & 6, Blk 2, Village of Valton Tl3N R2E.  State NEt NEt NEt Net Sec.32-13-2,etc.
	IOWA COUNTY, COUNTY			Herbert D. Mortimer, Rtff.	Jdgmt.	Mar. 1968	- 1	8:30	11	3/12	S's Vs NE's NE's Ws N's E's NE's NE's Sec.32-13-2, etc.  No NE's NE's NE's NE's NE's NE's NE's Sec.32-13-2, etc.
. ALL MAINS METHODS IN HIGH MATERIAL COME OF CHARMACH MATERIAL CONTRACT AND AND ANALYSIS AND AND ANALYSIS ANA	JUNEAU COUNTY, COUNTY		,	<ul> <li>In the control of the c</li></ul>	Jdt-Sum.Set 359606 F.Jdt.	Apr.   1968	8	8:30	1	657 343	SW4 NE4 Sec. 3, TI3N, RLE;
	JUNEAU COUNTY, COUN			Marcella K. Craker, estl	359884	May 1968	6			245	SW Sec. 7, Tl3N, RuE; Land in Juneau County also
	K.A.W., INCORPORATE			Berkley, Inc.	Mortgage 359958	1968				343	Part SWANE Sec. 34, T12N, R6E;
	_EDWARD_KRAEMER_&_SO	VS_INC.	the same of the sa	Earl Williams	0.C.Deed 359970	70601	ï	11:10	ii		Pt: Fraction S SW Sec. 30, T9N R5E. Etc.
	IRONTON, TOWN OF	, , , , , , , , , , , , , , , , , , , ,		Village of Cazenovia	Annexation 360134	17700 I	- 1	1	Ш	3717	Pt: NW NW Sec. 18, T12N R3E, Town of Ironton
,	KRAEMER & SONS, INC	, EDWARD	_	Charles F. Ederer	W.Deed 361131	1968		8:30		345 345	The NE 4 of the SE 4 of Sec. 28, TION, RIE;
``	IRONTON, VILLAGE OF		_	Rosella Byrnes:	361572	Aug. (				3),5	Ict 1, & 2, Block 10, Orig. Plat, Vil. Ironton. Order authorizing sale of property.
	JUNEAU_COUNTY,_COUNT		7	Melvin Langdon Est.By Trus	tees Order	Aug. 1968				_552 _345	SE NE Sec.8; SW NE Sec.8 Pt: NW SE 4 8-13-3, etc.
	JENKS & JENKS, Attor	neys		Robert J. Williams			.6.	.8:30.4	M.		Pt: NE4 NE4 Sec. 16, T12N RLE, etc.

		LOCATE NAME BY RE	FERENCE TO KEYTAB	GENERAL BLE IN FRONT OF THIS SECTION.	INDLA						
=	FAULTLESS RECORD INDEX	GRANTOR					E 05 -	ECEDTIC	N.	<del></del>	M. C. WILLER CO., MILWAUKEE Y-88984
	SURNAME	GRANTOR  GIVEN NAMES A TO K	GIVEN NAMES L TO Z	GRANTEE	1. NO. OF INSTRUMENT 2. KIND OF INSTRUMENT	MONTH	DAY	HOUR	PART OF DAY	1. BOOK 2. PAGE	DESCRIPTION OF LANDS
	KRAEMER & SONS, INC	., EDWARD		Harold A. Spink, etal	362226 Q.C.Deed 362388	1968 0ct. 1968 0ct.	4-	9:50	ΔМ	346 381 248	N SE 1/4 Sec. 10, T12N, R6E;
	K. A. W., INC.			Farmers & Citizens Bank	Mortgage	Oct.	11	1:45	PM	492	Part Swia NEia Sec. 34, Tl2N, R6E;
	KXXXXXXXXXXXXX	X X	X	х х,	_x	X			x	•	X X X X S
	JUNEAU COUNTY, CIRC	VIT COURT		Eva R. Manson, Ptff	362714 Judgment	1968 _Nov. 1968	11	_8:30	AM		Lot hh Kingfisher Add to Lake Redstone Sub.
	KICKAPOO OIL COMPANI	Y, ING.	a	The Reedsburg Pank •	362851 Mortgage	Nov.	12	8:30	ΑМ	_249 _109	Pt: SW14 NE14 Sec. 11, T12N RhE.
	KRAEMER & SONS, INC.	EDWARD .	•	Marshall Harrison .	-Q2CDeed_	1968 Dec.	11	11:55	AN	629	NE14_NW14_Sec26_T13N_R6E_Township_of_Delton
_	KULORMAR, INC.			James_AMartin	363472 W.Deed	1968 Dec.	31	_10:15	_AM	3148 63 	Lots 4,5, 13 & 14, St. Clare Acres Sub. City of  Baraboo.
	KRAEMER & SONS, INC,	EDWARD		Edward Kraemer, etux .	3631,99 Q.C.Deed	Jan.	3_	8:30	AM	96	Part Sw4 Sec. 5, T9N, RLE;
	KRAEMER, EDWARD & SC	ONS (EDWARD KR	Etal AEMER & SONS,		W.Deed ·	1969 Jan.	8	8:30_	ΑM	348 - 139 - 348	Pt: SW Sec. 5, T9, R4E, etc.
	kraemer & sons, unc.	, EDWARD	•	Victor Keitel, etux	363618 Q.C.Deed	Jan.	16	8:30	AM	· 186	Part NW4 NW4 Sec. 21, TlON, R6E;
	_INTERNATIONAL_HOMES	_INC.		Owen Michael Ennis, etax	_363716 _Satn•	1969 Jan	24	2:25_	PM	250 30 <b>348</b>	Volume_246_of_Mortgages_on_page_669-671
	JUNEAU COUNTY, COUNT	]		Willie K. Gates, estate	364064 Will-C.Prob	Feb.	26	8:30		608	Will & Certificate of Probate: See Record.
	JUNEAU COUNTY, COUNT		•	Willie K. Gates, estate	364065 F. Jdt.	1969 Feb.	26	8:30	AM	348 611	Part Swa Nwa Sec. 26, Tlun, RZE; ETC
				Werner M. Driese, etux		1%9 Mar.	3	8:30	АМ	250	Vol. 248_of_Mortgages_page_364-366
	INTERNATIONAL HÔMES	Ĭ 1		Curtis P. Jahn, etux	Satn.		28	8:10	АМ	250 636	Volume 249 of Mortgages on Page 606-608
	IONA COUNTY, COUNTY	. ,		John E. Wedlake, Estate	36Цц61 . F. Jdt.	1969 April	1			349 289	Part SW4 NW4 Sec. 8, TlON, R7E; etc
	IOWA COUNTY, COUNTY	i			364462 Will-C.Prob.	1969 Apr.	ı			349 293	See Record
	KZ REALTY, Etal			Klein Industries, Inc.	364849 Agmt.of_Lea	se Apr	1 251	1:40_	PM_	349 616	
	itrontôn, town of .	Administrative definition of the American American	constitution is assume than to \$ and provide all the second and th		Annexation	1969 May	5	8:00	AM		Part NW 4 NW 4 Sec. 18, Tl2N, R3E;
	KRAEMER & SONS INC.	OF PLAIN, WIS	., EDWARD	Sauk County Soil & Water Conservation District •	365 <b>1</b> 43 Easement 365145	1969 May	15	8:15	AM	350	Pt:NE NW Sec. 7, TION RhE, Town of Franklin
	JUNEAU COUNTY, COUNT				Ltrs.Admn.	May	15	8:30	AM	143	Letters of Special Administration, see record.
	INTERNATIONAL HOMES,		٠	Robert D. Gavin, etux	365502 Satn•	1969 June	5	4:00		251 <b>725</b>	Volume 249 of Mortgages on Pages 113-115
	JOHNSON-O'MALLEY, IN	C •		The First National <sup>B</sup> ank an <sup>T</sup> rust <sup>C</sup> ompany of Baraboo		1969 June		2:10	PM	252 148	Pt:_SW <sup>1</sup> 4_Sw <sup>1</sup> 4_Sec21, T13N_R6E
	EDWARD KRAEMER & SONS			Village of Plain	365707 W.Deed	1969				_350 _624	All lots 101 thru 109, Westbrook Sub. & Pt: Lot 13 Westbrook Sub., Village of Plain, etc.
	KRAEMER BROS,, INC.			Village of Plain	365708 W.Deed	1969		8:30		350	All Lots 101 thru 109, Westbrook Sub. & Pt: Lot 43 Westbrook Sub., Village of Flain, etc.
	JUNEAU COUNTY, COUNTY	COURT		·	- 366157 Cert Heirshi	1969		-		351	Village of La Valle. Undivided 1/2 int in Lots 1 & 2 Bkk.10, Sanford's Add/
	ICI LA RENNAISANCE,	l i	e di en maio mengram unavana menanchana kenanchan menanchan ke	Theresa Zant, Estate : State of Wisconsin Department of Nat. Resource	366625 s W. Deed	1969 Aug.	18	1:05	l lí	351	St SE4 Sec. 18; NW4 NW4 Sec. 20, Tiln, R7E.
	ICI LA RENNAISANCE,		rapida. I e rapida ಿ rapida sudatan tahun bahar a tahun a tahun a	State of Wisconsin, Dept.	366710	1969 Aug.			~	352	S2 SE4 Sec. 18; NWNW Sec. 20, TllN, R7E;
	KOENECKE ACRES, Etal			General Telephone Company of Wisconsin	ii accesa I	1969 Aug. 1969	1 1		l ii	250	NW NW Sec. 16, T12N Rue.
	JUNEAU COUNTY, COUNT			Fred A. Chapman, est.	367104 Cert.Term.	1969 Sept.	23	8:30	AM	352 386	RixxWix Lot 54, Second Unit of Dells Manor, Town Delton.
	JUNEAU COUNTY, COUNT			Martha Penshorn Estate	367386 Cert.of_Term	1969				. 352	E's NW4 Sec. 5, Tl3N R2E, and Pt: E's Sec. 35, Tl4N R2E Juneau County
			van den demonstration value in the district of the second		367387	1969				352	
	KRAEMER, EDWARD & SO KINDSCHI'S INC.	INO _ LINU .		Albert Spink, etux Gen. Telephone Co. of Wis.	Q.C.Deed_ 367775 Esmt.	1969	9	_9 <u>:</u> 55_ _8 <b>:30</b>	!	353	Was Swasec. 11 Tl2N R6E.  Part NE Sec. 27, Tl0N R6E; Town Prairie du Sac
	INTERNATIONAL HOMES,	TNC			368013	1969		:	+	254	
	JUNEAU COUNTY, COUNT	ĺ	,	Howard Barden, etux	368630	1970	·I I			354	Volume 252 of Mortgages on page 244.  Vendor interest in Land Cont: E SE SE Sec. 8, NE NE NE NE NE NE NE NE NE NE NE NE NE
	IOWA COUNTY, COUNTY			Francis Dietzman, Estate	369260	1970				355 -	Lots 1-16 in Blk 9 Allens Add. Lone Rock 7-8-3. Lots 1,
-	Kin managangangang palan sapagga 🗗 rada sapagan sanahan sanahan	TO THE COMMISSION OF A STREET OF A STREET			369343	1970	1 1	8:30			2,3,4,13,14,15,16,Blk.10 Allens Add Lone Rock, 7-8-3.  NW Sec. 8, T13N Rue.
	RAEMER, EDWARD & SON IDS CREDIT CORPORAT	l ·	Production of the Production of the Control of the	Darrold J. Bennett, et al Roger A. LaMasney, et al	Q.C.Deed 369389 Release	Mar. 1970 Mar.	1 1	.8:30 9:25		255	Volume 250 of Mortgages on Pages 15-16;
	KLEIN & SON, INC.	A The Residence of the Section of th	annakun ar mozaroljakanigo, wa zu maa puhintu zuw oliku w T	Theo. J. Molzahn & Sons, I	369485	1970 April	i	- 110 40001 102		255 - 409	Volume 249 of Mortgages on page 50,
	KINDSCHI'S, INC.		- 12 🗯 etian milihak sir 🕠 di date di desar Substituti pudan.	Company Wisconsin Power & Light		1970		8:00		355	SW SW Se. 34, Tlln, R7E; SESE Sec. 33, Tlln, R7EPt; Pt: Els NE Sec. 4, TlOn, R7E, etc.
	,	ידים היים	•		- 369557	1970				. 355	
	KIRCH RUILDING SERVION KRAEMER AND SONS, ED		e page e conserva prime e se conserva de la conserv	Walter A. Kirch Jr., etux Donald Gabelt, etux	Q.C.Deed 369681 Q.C.Deed	Apr. 1970		9:20 <sup>:</sup> 8:30	1 11	355 514	Lots 6,12 & 13 inclusive of Junge's Golden Sunset Acres.  SW145W14 Sec. 21 T9N, Rue; Township of Franklin.
j	un en e l'iman region est met				369965	1970				. 356	
1	JOHN 1. HAHN CO. OF			Bernard Gussel, etux	W.Deed370932	May 1970			1 1		Pt: Lot 4, Blk 6, Orig Plat City of Baraboo, etc.  Lot 12, Blk, 4, Schulz's Sub., Pt E NE SW4
	N. E. ISAACSON & ASSO		TNO	Donald_AKelley, e tux General Telephone	W. Deed	July 1970	<b>1</b>	3_8 <b>:</b> 00		357	Sec. 11, T12N, RhE, Town of Reedsburg.  Pt: NE4 NE4 Sec. 20, Pt: SE4SE4SE4 Sec. 17,
1	JEWISH COMMUNITY CENT			Company of Wisconsin :	Easement	Aug. 1970		8:30		5	T13N, R6E, Town of Delton.  NE' SW SE' NW4; SW NE'; Pt: NE' NW NE' NW NE' Sec.
	N.E. ISAACSON AND ASS INTERNATIONAL HOMES,			Sidney Dorow, etal Dfdts	Lis Pendens	1970	1 1		1	234 257	-6, T13N_R6E.
	TO THE MILLIAM THE MILLIAM PROPERTY.	.L(3 <b>U</b> •	,	Dennis A. Tange, etux	Satn.	<u>Sept</u>	25	_3:55	PM!	590	Volume_252_of_Mortgages_on_page_258

	FAULTLESS RECORD INDEX G	RANTOR	GRANTEE	1. NO. OF INSTRUMENT	DATE	OFR	RECEPTION	1	1. BOOK	DESCRIPTION OF LANDS
	surname XXXXXXXXXXXXXXXXXXXXXXXXXXXXXXXXXXXX	GIVEN NAMES GIVEN NAMES L TO	MES CHARTEL	2. KIND OF INSTRUMENT	MONTH	DAY	HOUR (	PART OF DA	2. PAGE	DESCRIPTION OF EARDS
	JUNEAU COUNTY, COUNT	-	John Christian Kreps Esta	372117 Will, C.P.	1970 Sept.	29	8:30 A	MAA MAA	358_ 563_	See record.
e company in the company of the comp	JUNEAU COUNTY, COUNT	Y COURT	John Christian Kreps ≟sta	te Fin.Jdgmt.	1970 Sept.	29	8:30	M	358_ 567	See Mortgage Volume 214, page 551.
	INTERNATIONAL HOMES,	INC.	Paul E. Stolte, etux	372189 Satn.	1970 Oct.	l	10:45	АМ	257 641	Volume 255 of Mortgages on page 143.
	IOWA COUNTY, COUNTY	COURT	Claude Dorr Tennant, E	. 11			8:30	АМ	358 678	Assignment of Mortgages Volume 189 on page 180.
	JUNEAU COUNTY, COUNT	Y COURT	Marion Dorow Estate	372511 Final Jdgmt		26	2:20	PM	359_ 109	NWA SWA & Wa NEW SWA Sec.8, TION Rhe, w/exception,
	JUNEAU. COUNTY, COUNT	Y. COURT	Marion Dorow Estate	372512 Gen.Invento		26	2:20	PM	359 _114	Vendor int. in L.C. on No NW4; SWANW4; No SW4 Sec.16, TlCN RLE, etc., see record.
	JUNEAU COUNTY, COUNT	Y COURT	Marion Dorow Estate	372773 m.Fin.Jdgmt		12	8:30	MA	359_ 284 <b>/</b>	NW4 SW: & W NE SW4 Sec.8, TION RLE w/except.etc
And the second of the second o	JUNEAU_COUNTY,_ COUNT	Y COURT	Marion Dorow Estate		Nov.	12	8:30	. AM		Ws NE4 Pt:Es NW4; Frac Ns SW4 6-13-6, etc.
	JUNEAU COUNTY, Etal		City of Wisconsin Dells,	til Certifica	1970 ¢₽№ <b>9</b> Υ•	16	8:30	AM	359 348	Certificate for reporting corporate limits of city after alteration - see record.  Amended Agreement and Amended Certificate of
	JODARO CORP., Limited	Partner, etal	Laabs and Associates	Am.Agmt.Am.C	ert.an	.15	8:30	AM	447	Amended Agreement and Amended Certificate of Limited Partnership. See record.
	INTERNATIONAL HOMES,	INC.	John T. Whitmore, etux	373858 Satn 373873	1971 Feb 1971	11	10:30	AM	259_ 112 360	Volume 251 of Mortgages on page 655-657
- March registers recent director to make - NATA deletes at 21ths - st. Uthlandeld a stability return to believe and state	KRAEMER AND SONS, ED	VARD	Elgin Berndt, etal	Q.C.Deed	Feb.		11:35	AN		Pt: SE4SW4 Sec. 24, T9N, R5E, Town of Troy.
	IOWA COUNTY, COUNTY	COURT	Harley I. Hicks, Esta			1	8:00	AM	360 529	Pt: SE SW Sec. 24, T9N, R5E, Town of Troy. Interlocutory Judgment, Allowing Executors Account and Decreeing Partial Distribution, Sec. 2, Tion, R
	INVESTMENT EXCHANGE	INC,	Grafton State Bank	374262 Mortgage	1971 Mar.	2	1:35	PM	2))	Pt: NE 4 SE 4 Sec. 16, Tl3N, R6E.
	INTERNATIONAL HOMES	INC.	James M. Baumgarten	374266 Satn.	1971 Mar.		2:40			Volume 253 of Mortgages on page 594-596.
	KNUTSON MORTGAGE AN	D_FINANCIAL_CORPORATIO	First Federal Savings and Loan Association, St. Pau	Assign.Mtg		26	8:30	AM		Assignment of Mortgage: Volume 259 of Mortgages on page 651.
	KINZLER & FREY SALES	& SERVICE, INC.	Bank of Prairie du Sac	374695 Mortgage	Apr.		8:00.	AM	318	Lots 1 & 2 Pt: Lot 3 all Block 1, Hubbard's Addition Pt: Government Lot 6, Sec. 6, T9N, R7E, Vil. Prairie du Sa
No. and A. Poplar Ann & Afficially added in the sure, para published as a sure of coloration and the sure of th	KRAEMER & SONS, INC	EDWARD	Victor A. Kraemer, eta	11		28	8:30	AM	362 _38 ::	Pt: Outlot_3, in the Village of Plain, located— in SE4 of Sec. 5, T9N, RhE.
A MANAGEMENT COMMON STATE OF THE STATE OF TH	KRAEMER & SONS, INC	., EDWARD	Herman Kaldenberg	Q.C. Deed	1971 June		2:35	РМ	362 229	SE14SE14 Sec. 29, T9N, R3E, Town of Spring Green.
	N. E. ISAACSON & AS	SOCIATES, INC.	City of Reedsburg	375827 Annexation	1971 June	28	8:30 A	м	362_ 139_	Was SE SE NW Sec. 11, TION HIE except E 8 rods.
s	INTERNATIONAL HOMES,	inc.	Orville O. Meistad, eta	11	1971 July	9	2:35	PM		Volume 254 of Mortgages on page 239.
" and the second	INTERNATIONAL HOMES,	INC.	Kenneth L. Bassett, etux	Satn.	1971 July	21	9:20	MA	262	Volume 252 of Mortgages on page 391.
	KLUGES AUTO SERVICE,	Etal	Raymond Farrey, etal	3765144	July July	30	12:55	PM	363 311	Private Service Station Lease - See Record.
	, INTERSTATE FINANCE CO		Alfred_C. Clark, etal	Release		12	3:10	РМ	262 476	Volume 227 of Mortgages on page 636-637.
	IDS CREDIT CORPORATI	Syndicate Credit Corp ON	James L. Beckius, etal_		1971 Aug.	17	8:20	M	262 5 13	Volume 253 of Mortgages on page 71-72
	JUNEAU COUNTY, COUN	TY COURT	Merton A. Remington, Esta	ate Ord.Sum.S	ii	pt.	7 8:30	AM		Lot 61 Second Unit of Dells Manor Town of Delton being Pt: SEASEA Sec. 17
	KNUTSON MORTGAGE AND	FINANCIAL COMPORATION	Federal National Mortgage Association	Assign.Mtg.	1971 Sept	8	8:30 A	M	263 100	Volume 262 of Mortgages on page 604.
	JOHNSON-O'MALLEY, IN	ic	Clark Winn, etal	377586 Lease		23	3:35	M.	364 374	Pt: SWASWA Sec. 21, Tl3N, R6E.
	KRAEMER & SONS, INC.	, EDWARD	Village of Plain	378685 W.Deed	1971 Nov.	18	8:55	AM	365_ 633	All Lot 15 except E 13 ft. Blk 8 Vil.of Plain.
	ISAACSON & ASSOCIATE	S,_INC.,_NE	Voyageur Group, Inc.	379006_ W.Deed	1971 Dec.		10:20	    <b>  </b>    <b> </b>	366 193	Certified Survey_No. 115.
	JUNEAU COUNTY, Etal		etal City of Wisconsin Dells/	379124Certificate			8:30	AM		Certificate_reporting_corporate_boundaries_ofCity_after_alteration - See Record.
	INVESTMENT EXCHANGE,	INC.	National Exchangors, Inc.	379154 Q.C.Deed	1971 Dec.		3:23 F	PM	フェン	Pt: NE' SE'Sec. 16, T13N R6E
	INTERNATIONAL HOMES,	INC.	David J.Dallman, etux	Satn.	1971 Dec.	22	11:20	AM		Volume 247 of Mortgages on page 655.
	KRAEMER & SONS, EDWA	<b>20</b>	Wisconsin Chapter of the Nature Conservancy, Inc.	2.C.Deed	1971 Dec.	30	3:00	PM	366 416	NW¼ NW¾ Sec. 5, T8N RLE.
	INTERNATIONAL HOMES,	INC.	Everett Voll	379299 Satn	1972 Jan.	3	1:00 F	M	265 139	Volume 234 of Mortgages on page 68
	ISAACSON, & ASSOCIATE	s, INC., N. E.	N. E. Isaacson & Associates, Inc. Profition	Mortgage- Sharing Trust	1972 Jan.	4	12:30	) P	1 158	WSESEAWA W/except. Sec. 11, Tl2N, Rue. NES
	ISAACSON & ASSOCIATES	, INC., N. E.	N. E. Isaacson & Associat Inc., Pension Trust	es379327 _ Mortgage	1972 Jan.	4	12:30	PM	205	Pt: Waneanea Sec. 1, T13N, R5E. Eaneanea Sec. 1 T13N, R5E; NWanwa Sec. 6, T13N, R6E, etc.
	JENSEN'S BAR, Etal		Farmers & Merchants Bank	47498_ Fin.S <sub>t</sub> .	1972 Jan	1 k	8 <b>:</b> 30 #		FILED	All_equip,fixtures,accts_&contract_rights owned_or acquired etc.inPt:Lot20,Lot 21Blk.130rigPlatCityRds
No. 1. / For the Committee	IDEAL BODY COMPANY, I	nc.	Norbert J. Dottl	379344 W.Deed		1 1	8:30 A	·	366 _463	Pt: SW4Sec. 4, TlON R7E.
:	J.W. REALTY, A partne	ership	First Wisconsin National Bank of Milwaukee	Mortgage		19	8:30	AM_		City of Baraboo.  Pt: NW NW Sec. 1 T11N R6E & of SW SW 36-12-6/
1	JOHNSON KART MANUFACT	URING, INC.	Village of Lake Delton	379722 Easement	1972 Feb.	2	3:15	PM		Pt:SE <sup>1</sup> 4 SW <sup>1</sup> 4 Sec.9,Tl3N R6E Village of Lake Delton
	KOCH'S TRUE VALUE HA	RDWARE, LTD.	Reedsburg Farmers & Merchants Bank,	Mortgage		15	1:30	PM	26 <u>5</u> 603	Lot 7,alsoLot 8 except W 6 ft thereof Blk 20,0rig/
	KIDDIE KASTLE, Etal		The Baraboo National_Bank		1972 Apr.	25	9 <b>-</b> 20	AM.	266 542	Pt: Lots 7 & 8 Blk 26, City of Baraboo, formerlyAda
	KIDDIE KASTLE, Etal		Ella O. Nelson		1972 Apr.	25	9:20	MA	266 545_	Pt:Lots 7 & 8 Blk 26 City of Baraboo, formerly Adam
	KING LUMBER COMPANY,	INC.	The Richland Center Feder Savings & Loan Association	n Mortgage			8:30	ΑМ	266 51.1	Lot 14 & N Lot 13 Blk 27 Orig Plat Vil.Spr.Green. Pt: Lot 13 Blk 27 Orig Plat Village of Spring Green
	KOSHAWAGO'S, THE		Per. Rep. Arthur R. Attridge, Est. 1				2:30	PM		Pt: NW14SE14 Sec. 32, Tl2N, R7E, Town Greenfield.
	KNUTSON MORTGAGE AND	FINANCIAL_CORPORATION	Federal National Mortgage Association, Washington, D		1972 May	2	8:30	AM		Mtg of Charles Edward Serra etux. Volume 266 of Mortgages on page 452
		<u> </u>								

-	THE STATE OF THE S										N. C. MULED CO. MUWAIIVES V. 99787
	FAULTLESS RECORD INDEX G SURNAME	RANTOR GIVEN NAMES A TO K	GIVEN NAMES L TO Z	GRANTEE	1. NO. OF INSTRUMENT 2. KIND OF INSTRUMENT	DATE MONTH	OF R	ECEPTIO HOUR	N PART	1. BOOK 2. PAGE	DESCRIPTION OF LANDS
	,		L TO Z		381037 Mortgage	1972 May		0		.267	W 35 ft of Lots 5 & 6 Block 11, Village of
	JAM ENTERPRISES, Etal		•		381725	1972 June		8:30	i li	369	Spring Green. Lot 5, Ng Lot 4, Pt: Lot 3, all Conlin's
-	ISAACSON & ASSOCIATES	, INC., N. E.		James A. Vierbicher, etu	W. Deed 381839	June 1972	5	11:5	D A	1 100	Subdivision, City of Reedsburg.
-	ILLINOIS, STATE OF, O	FFICE OF SECR	ETARY OF STATE	Family Realty & Building,	nc.Art.of I	c June	: 14	8:30	AM	145	Articles of Incorporation - see record.
	INTERNATIONAL HOMES,	INC.		Gary R. Stieve, etux	382310— Satn.	1972 June	30	8 <b>:30</b>	AM	268 285	Volume 246 of Mortgages onpage 237-239
	ISAACSON & ASSOCIAT	SS, INC. N.E.		City of Reedsburg	382555_ Utility Eas	1972				369	Pt. SE NW Sec. 11, TION, RLE, City of Reedsburg.
				Sauk County Farmco Coopera	385377	1972		10:15		372	Pt: SW SW Sec. 36, TlON R6E Vil Frairie du Sac.
	KENT FEEDS, INC. (Now Stevens & LaRow	e)	Ptff	<b>\$</b> .	385575	1972	. 1			372	
		-	dgmt. Creditor	/ Marvin Schuette, Dfdt.	Satn.Jdgmt. 385688 Mortgage	Nov.   1972	17	8:30	AM	272	Satisfaction of Judgment - See Re cord. A parcel of land in Lots 11 and 12, Block 2 Hubbards
	KIRCH APPLIANCE, IN	<b>.</b>		Farmers & Citizens Bank	284270	7072	ı		AM		Add. Vil. Prairie du Sac, etc. Pt: NE4 SE4 Sec.7-13-2. SE4 SE4 Sec.7; SW4SE4 Sec.7;
	JUNEAU COUNTY, COUNTY	COURT		Ernest R. Penshorn Estate	Final Jdgmt	Nov.	27.	8:30	AM	433	NW NE Sec. 18; No NE NE Sec. 18, all TI3N R2E, etc.
_	ISAACSON & ASSOCIATE	s, inc., n. e		Faith Evangelical Luthers Church, Reedsburg, Wiscons	in W. Deed	Jan.	_8_	8:30	АМ	373 250	Certified Survey Number 1/11.
	KING LUMBER COMPANY,	INC.		The Richland Center Federal Savings and Loan Association	on Mortgage	1973 Jan.	23	8:30, 1	AM	273 171	Lot 14 & No Lot 13, Blk. 27, Orig. Plat Vil. Spring Green. Also Pt: Lot 13 Blk. 27 Orign. Plat Vil. Spring Green.
	KAM-ROC		The state of the s	Bank of Spring Green	387265_ Mortgage	1973	- 1			273	Pt: SE SE Sec. 1, T8N, R3E. Pt: SE SE Sec. 1, R8N, R3E.
			- The substance of the state of		387712	1973				374	
	KRAEMER & SONS, INC.	EDWARD	the committee of the control of the	Orlin Trager, etux	Q.C. Deed						Stanela; NWla w/except; & Neswa Sec. 21, Tlon, R6E.  Pt: SWlanwla; NWlanwla; & Nelanwla, all Sec. 8; & Pt:
	ISAACSON & ASSOCIATE	S, INC., N. E	., Ptff.	Edith A. Burgess, Dfdt Tomah Savings and	Lis Pends.	Mar.	26	3:45	PM	247	Pt: SWAWA; NWAWA; & NEAWA, all Sec. 8; & Pt:
	JOHNSON O'MALLEY, INC	•		Loan Association	Mortgage		28	10:10	A		Land in Sec. 21, Tl3N, R6E; Also Pt: SE\SE\SE\Sec. 20, T Tl3, R6E. Land in Sec. 29, Tl3, R6E
	JAM ENTERPRISES, Etal	, and departure of the	-	Bank of Spring Green	388105 Mortgag e		12	1:10	PI	274 I 412	Pt; Lots 5 & 6, Blk. 11, Village of Spring Green.
•	JOHNSON O'MALLEY, INC	•		Tomah Savings and Loan Association	388178 Mortgage	1973	17	10:10	AM	274	Pt: SW SN Sec. 21, T13N, R6E
	KAUL TOWN & COUNTRY H	*** * * * * * * * * * * * * * * * * * *		Mr. Peter A. Kaul, etal	388236 W.C. Deed	1973	18	10:)	A	375	Pt: SE <sub>4</sub> SE <sub>4</sub> Sec. 1, T8N, R3E.
		, 1001			388413 L.Contract	1973		9.20		375	Lots 1 thru 4 incl. and St Lot 5, Block 21, Brig.
	JONDEX CORP.			William Theisen, etal	388414 W. Deed	1973	30	0:30	AM	178 178	Plat Vil. Sauk City. Lots 1 thru 4 incl. and S Lot 5, Block 21, Orig.
_	JONDEX CORP.			William Theisen, et al.	W. Dee d 388638	1973 Apr.	- 1	8:30	AM	178 275	Plat Vil. Sauk City.
	KINZLER & FREY SALES	& SERVICE, I	MC	Bank of Prairie du Sac	Mortgage	May	8	3:15	PM	275 71 275	Lots 1 & 2; also Pt: Lot 3, Blk 1, Hubbard's Add. Pt: Gov. Lot 6, Sec. 6, T9N, R7E Hubbard's Add. Vil. Prairie du Sac.
	KAUL TOWN & COUNTRY	HOMES, Etal		Donald Goplin, etal.	Mortgage	1973 May				119	Pt: SE4 Sec.1, T8N,R3E.
	IOWA SECURITIES COM	ANY		William K. Penniston, etal	389572 Mtg. Rel.	1973 June	22	3:40	P	<u> </u>	Volume 243 of Mortgages on page 328.  Volume 273 of Mtortgages on page 543
	KRUEGER'S LOG LODGE,	INC.		Patrick E. Weiland, etu	389668_ W. Deed	1973 June	27	2:50	РМ	376 311	Pt: NW NE Sec. 34, T12N, R6E, Vil. West Baraboo.
,	KRAEMER & SONS, INC.			Ben T. Fuchs	389676 Q.C. Deed						NE-NE-Sec. 29, SE-SE Sec. 20 SW-SW- Sec. 21, T8-9N, Rh-5E.
		3 120011200			389730 W. Dee d	1973 June					PROPERTY OF THE SECOND
) ;	KINDSCHI'S, INC.			Verlyn R. Mueller	390097	1973				376	
	JUNEAU COUNTY CIRCUI	T COURT		Louis S. Laeseke, Ptff.	Jdgmt. 390394	July 1973	19	8:30	AM	638 276	$NW_{4}^{1}NW_{4}^{1}$ Sec. 3, & $NE_{4}^{1}NE_{4}^{1}$ Sec. 4 all Tl3N, R4E.
·	KAM-ROC			Bank of Spring Green.	Mortgage 390459	Aug. 1973	3	10:00	P AW	276 1 671 377	Pt: $SE_{+}^{1}SE_{+}^{1}$ Sec. 1, T8N, R3E. Pt: $SE_{+}^{1}SE_{+}^{1}$ Sec. 1, T8N, R3E
	KRUEGER'S LOG LODGE	INC.		Harold C. Stieve, etux	W. Deed	Aug.	7	11:20	AM	142	Pt: $NW_{\frac{1}{4}}^{\frac{1}{4}}NE_{\frac{1}{4}}^{\frac{1}{4}}$ Sec. 34, Tl2N, R6E, Vil. West Baraboo.
٠,,	KRUEGER'S LOG LODGE,	INC.		William E. Bonnell, etux	391032 W.Deed	1973 Aug.	31	11:30	_AM	572	Pt. NWaNEs, 34-12-6, Village of West Baraboo.
r.d.	KRUEGER"S LOG LODGE,	INC.		David L. Ast, Sr., etu	391080 W. Deed	1973 Sept.	4	3:45	PM	377 605	Pt: NW LNE Sec. 34, Tl2N, R6E, Vil. West. Baraboo
				Duane L. Nachreiner, eta	391112	1973 Sept.				377	Pt: SE <sup>1</sup> <sub>4</sub> SE <sup>1</sup> <sub>4</sub> Sec. 5, T9N, R4E
act to	KRAEMER & SONS, INC.			Federal National Mortgage	391171	1973				277	
and man the	KNUTSON MORTGAGE AND		RPORATION	Association, Washington, I	.C.Assign.Mt 392002	g.Sept 1973	. 4	ນ ช <b>:</b> 30	AM	.510 A 378	ssigns. Volume 277 of Mortgages on page 347.
**	KRAEMER BROTHERS COR	***		Robert A. Nachreiner, etux Lutheran Mutual Life	W. Deed 392058	0ct.				378	Lot 34 Westbrook Village of Plain. Pt: Lots 27 & 26 Hyer; s Add. City Baraboo. Pt: SWHNE
	JAMES REFRIGERATION	co.		Insurance Company Lutheran Mutual Life	Assignment 392059			12:45	PM	278	Sec. 36, Tl2N, R6E, City Maraboo, etc.  Pt: Lots 27 & 26 Hyer's Add. City Baraboo, Pt: SWINEL
	JAMES REFRIGERATION	COMPANY		Insurance Company	Mortgage	Oct.	23 🕽	L2:45	РM	373	Sec. 36, Tl2N, R6E, City Baraboo, etc.  S\frac{1}{2}NE\frac{1}{4}SW\frac{1}{4}\ Sec. 19, Tl2N, R4E.
	KRAEMER & SONS, INC.	EDWARD		Joe Kosack	392070 Q.C.Deed	1973 Oct.	24	8:30	АМ	555	$S_{2}^{\frac{1}{2}}NE_{+}^{\frac{1}{2}}SW_{+}^{\frac{1}{2}}$ Sec. 19, Tl2N, R4E.
	KRAEMER BROS., INC.			Robert A. Nachreiner, etux	392389 W.Deed	1973 Nov.	6	1:10	PM	379	Lot 34, Westbrook, Village of Plain.
	KIRCH APPLIANCE, INC.			Farmers & Citizens Bank.	392598 Mortgage	1973 Nov.	19	10:00	A	279	Pt: Lots 11 & 12 Blk 2, Hubbards add. Vil. Prairie du Sac.
	KINGS OF WINTER			Don Byrnes	392787 W. Deed	1973		8:15		379	St of Pt. NwtNwt Sec. 1. TI2N. Rue. Th. Reedsburg.
		NC	,	The Baraboo National Bank	392868 Mortgage	1973				279	S½ of Pt: NW¼NW¼ Sec. 1, T12N, R¼E, Tn. Reedsburg.         N½S½ Sec. 4; N½SE¼, SW¼SE¼ Sec. 5, T12N, R6E         w/except.         NW¼NE¼; E½NW¼; and SW¼NW¼ Sec. 1, T12N, R7E.         Iso Frac. 2 & 3 Sec. 36, T13N, R7E.
	J. P. SERVICE UNIT, I				392978	1973				279	$W_{\overline{\mu}}^{\dagger}W_{\overline{\mu}}^{\dagger}$ ; $E_{\overline{\nu}}^{\dagger}W_{\overline{\mu}}^{\dagger}$ ; and $SW_{\overline{\mu}}^{\dagger}W_{\overline{\mu}}^{\dagger}$ Sec. 1, Tl2N, R7E.
	JODARO CORPORATION		Type://	State Bank of Hartland N. E. Isaacson &	Mortgage 392999	1973		8:30		279	lso Frac. 2 & 3 Sec. 36, Tl3N, R7E.  Volume 265 of Mortgages on page 161.
	ISAACSON & ASSOCIATE			N. E. Isaacson &	Satn. 393000	1973		8:30		279	
	ISAACSON & ASSOCIATES	S, INC., N. E.	PENSION TRUST	Associates, Inc. N. E. Isaacson & Associate	Satn. s 393001	1975	3 I	8:30		279	Volume 265 of Mortgages on page 158. PtL NW\(\frac{1}{4}\)NE\(\frac{1}{4}\); NE\(\frac{1}{4}\)NW\(\frac{1}{4}\); NW\(\frac{1}{4}\)SE\(\frac{1}{4}\); and SW\(\frac{1}{4}\)SE\(\frac{1}{4}\) Sec.
	ISAACSON & ASSOCIAT	ES, INC., N. E		Inc. Profit Sharing Trust N. E. Isaacson & Associa	Mortgage		14	8:30	AM	344 279	1, T13N, R5E. E3NE Sec. 7, T13N, R6E.  W3NE Sec. 7 & W3SE Sec. 6, T13N, R6E, w/excpt/
	ISAACSON & ASSOCIATES	5, INC., N, E.	· • 500 m - 2000 - 1000	Inc. Pension Trust N. E. Isaacson & Associa	Mortgage .	Dec.		8:30	MA	. 346 279	$W_{2}^{\frac{1}{2}NE_{4}^{\frac{1}{2}}}$ Sec. 8, T13N, R6E & Pt: $N_{2}^{\frac{1}{2}SE_{4}^{\frac{1}{2}}}$ Sec. 8, T13N, R6E, etc.
	ISAACSON & ASSOCIATES	s, INC., N. E.	The street was a second or					8:30	MA	349	Pt: $NE_{+}^{1}NW_{+}^{1}$ & $SE_{+}^{1}NW_{+}^{1}$ Sec. 7, T13N, R6E
						<u> </u>		. •			

						···			( 38-c )
FAULTLESS RECORD INDEX  G I	RANTOR				DATE OF	RECEPTION	N	1 DOOK	
SURNAME	GIVEN NAMES A TO K	GIVEN NAMES L TO Z	GRANTEE	1. NO. OF INSTRUMENT 2. KIND OF INSTRUMENT	MONTH DA			1. BOOK 2. PAGE	DESCRIPTION OF LANDS
ISAACSON & ASSOCIATE	S, INC., N. E		N. E. Isaacson & Associat Inc. Profit Sharing Trust	Mortgage	Dec. 1	8:30	AM		$W_2^1SE_4^1SE_4^1W_4^1$ w/except. Sec. 11=T12N, R4E. $N_2^1E_2^1$ Assessor's Lot 186 Assessor's Plat City Reedsburg, et
ISAACSON & ASSOCIATE	es, Inc., N. E		_Alfred_LSelchow,_etux	393481 393694	1974 Jan. 2 1974	2:07	PM	380 204 380	Pt: SEANWA & SWANEA Sec. 7, T13N, R6E, Town of Delton.
JUNEAU COUNTY COUNTY	COURT		Herbert Mueller, Est. Banco Mortgage Company	Fin. Jdgmt. 393710	Feb. 1974	8 8:30	AM	397 15	Pt: $NE_{4}^{1}NW_{4}^{1}$ Sec. 15, T13N, R2E
IOWA, STATE OF, OFFIC	E OF THE SECR	ETARY OF STATE	form. Iowa Securities Co.	Amendment 393866	Feb. 1			175	Amendment to Articles of Incorporation-See Record.  Pt: NE <sup>1</sup> / <sub>4</sub> NW <sup>1</sup> / <sub>4</sub> , SE <sup>1</sup> / <sub>4</sub> NW <sup>1</sup> / <sub>4</sub> , NW <sup>1</sup> / <sub>4</sub> NE <sup>1</sup> / <sub>4</sub> & SW <sup>1</sup> / <sub>4</sub> NE <sup>1</sup> / <sub>4</sub> Sec. 34, Tl2N,
KRUEGER'S LOG LODGE,	INC.		Rado Vidas, etux	L.Contract 394019	Feb. 2	5 2:31	PM	380 l	R6E, Vil. of West Baraboo, Etc. See record.
JUNEAU COUNTY, COUNT	Y COURT		Ernest_Roloff_Estate	Cert. Term 394029	1974  [	11:40	AM	6 <b>35</b> 380	Lots 4 & 5, Roloff's Add., City of Reedsburg.
IOWA COUNTY COUNTY C		e il me sindret met mis est humme schriften keines librilist et ballisten et	Marie Schlosser Bennett,es	t. Descent 394130	Mar 1974	8:30		650 280	Pt: $N_{2}^{1}SE_{4}^{1}NE_{4}^{1}NW_{4}^{1}$ Sec. 18, T8N, R4E
ISAACSON & ASSOCIATE KRUEGER'S LOG LODGE			Farmers & Merchants Bank Paul F. Krueger, etux	Mortgage 394227	1974	3 8:30 9 1:46		369 381	Pt: Lots 10 & 11 Blk. 20 Orig. Plat City Reedsburg.
KNUTSON MORTGAGE AND		PORATTON	Federal National	Assign L.C. 394462 Assign Mtg.	1974	8:30	i i	280	Assigns Volume 380 of Deeds on pge 540.  Volume 280 of Mortgages nn page 466.
KNUTSON_MORTGAGE_AND			Federal National Mortgage Association Washington, D.	394556	1974	8 8:01	AM	280 695	
JKT COMMUNITY LIVING			Farmers & Merchants Bank	394672 Mortgage	1974	5 10:10	·	281	Pt: Lots 1, 2, 3 4, all Lot 6 & Pt. Lot 5 all Blk. 9, Titus Add. City Reedsburg.
JAMES L. TURNER CONS	and the second s	.,Ptff.	David A. Fluegel, etal,Df	395056	1974	2 8:30		5.	Lots 2,3,4,5,6, Blk 7 Steidtmann's Add. Vil. Sauk City
KNUTSON MORTGAGE &	FINANCIAL COR	PORA TION	Michael F. Peeples, etux	395157 Satn.	II	8:30	AM	281 391	Volume 278 of Mortgages on page 606.
ISAACSON & ASSOCIAT		NG TRUST PROFIT /	N. E. Isaacson & Associate	395551 s, Inc.Pt.Re	1974 1.May 28			281 654	Waseiselawa, 11-12-4, w/excep. Naile, Assesselot 186 Assesselat. City Reedsburg. etc. Vol. 279, page 352
ISAACSON & ASSOCIAT	ES, INC. N.E.		N. E. Isaacson & Associate Inc. Profit Sharing Trust	Mortgage	1971 May 28	. 8:30	MA	ַללס ַ	Wasela, 11-20-5, w/excep. NEasela, Elenela, 27-20-5. (should be Adams County)
KAM ROC			Eugene F. Rock, etux	395675 Q.C.Deed 395845	1974 June 3 1974	8:30	MA	382 496 282	Pt: $SE_{\frac{1}{4}}^{\frac{1}{4}}Sec.$ 1, T8N, R3E. Pt: $SE_{\frac{1}{4}}^{\frac{1}{4}}Sec.$ 1-8-3 Vol. 276 Mtg. P. 671; V. 276 P. 668; V. 276 P. 669; V. 277
KAM ROC, Etal ISAACSON & ASSOCIATE	T	Asserting the contract and the second of the contract of the c	Bank of Spring Green Inc.	395045 Decl. Sub. 396218	June 10	8:30	AM		P.39; Pt: SE <sup>1</sup> Sec. 1, T8N, R3E, etc.Vol.282P.3
INC., N. E., PROFIT ISAACSON & ASSOCIATE	SHARING TRUST		N.E Isaacson_&_Associates Inc.		June 28	11:37	MA		Volume 281 of Mortgages on page 655
N.E., PROFIT SHARIN	G TRUST		N'E. Isaacson & Associates	Satn.	June 28	11:37	AM	419 282	Volume 279 of Mortgages on page 352
ISAACSON & ASSOCIATE N.CE, PPENSION-TRUST			N.E.Isaacson & Associates,	396220 Inc. Satn.	1974 June 28	11:37	AM	420	Volume 279 of Mortgages on page 346,
ISAACSON & ASSOCIATES			Kenneth G. Carlson, et al	_396221 Mortgage	1974   June   28	l l		282 421	Pt: $NE_{\overline{\downarrow}}^{\perp}NW_{\overline{\downarrow}}^{\perp}$ SEC. 11, Tl2N, R4E. Pt: $NE_{\overline{\downarrow}}^{\perp}SE_{\overline{\downarrow}}^{\perp}NW_{\overline{\downarrow}}^{\perp}$ ; Pt: $W_{\overline{2}}^{\perp}$ SEL NUL SEL NUL SEC. 11, Tl2N, R4E, etc.
ISAACSON & ASSOCIATES	, inc., N. E.		N. E. Isaacson & Associate Inc. Pension Trust	Mortgage	1974 June 28	11:37	MA	282	Pt: SE NW Sec. 11, T12N, R4E, City Reedsburg. Pt: NE NW Sec. 11, T12N, R4E, etc. Pt: W2NE Sec. 7 & W2SE Sec. 6 T13N, R6E. XXX W2NE
ISAACSON & ASSOCIATES	, INC., N. E.	· · · · · · · · · · · · · · · · · · ·	N. E. Isaacson & Associat Inc., Profit Sharing Trust		1974 June. 28	11:37	A	282 282	Sec. 8, T13N, R6E & Pt: $N_2^1$ Sec. 8-13-6, etc.
ISAACSON & ASSOCIATES	, INC., N. E,		N. E. Isaacson	390224 Mortgage 396228	June 28	11:37	AM		Pt: SE <sup>1</sup> <sub>4</sub> NW <sup>1</sup> <sub>4</sub> Sec. 11, T12N, R4E, City Reedsburg, etc.
JUNEAU_COUNTY_COUNTY	COURT		John A. Rohrbeck, Estat			8 3:10	PM	******* * ** ** **********************	Domiciliary Letters - See Record.
KRAGAL			Bank of Spring Green	Mortgage 397532	Sept. 5 1974	8:30	- I	687 381	Pt: NWHNEH Sec. 8-9-4 Vil. Plain, etc.
IOWA COUNTY COUNTY C	•	. ar i statistica ar a sa a sa a sa a sa a sa a sa a sa	Elizabeth Reuschlein, Est	Fin.Jdgmt. 39 <b>7</b> 582	Sept. :	10 2:40		281	Pt: SE <sup>1</sup> / <sub>4</sub> SE <sup>1</sup> / <sub>4</sub> Sec. 12, T8N, R3E Pt. SW <sup>1</sup> / <sub>4</sub> SW <sup>1</sup> / <sub>4</sub> , Sec. 22-13-3, Village of LaValle.
JACK'S AUTO BODY, et		, and title for at at a second track material and a second	The Reedsburg Bank	Mortgage 398082	Sep. 12	·	1	385	Lot 23, pt. 24 & 6, Blk. 13, Orig.plat, Reedsburg. Lots 15, 16, 17, 18, Block 9, W.W. Kitchen's
TOWA COUNTY COUNTY C			Ruth Christian, Est.  N. E. Isaacson & Associate		0ct. 11 1974	8:30 7 8:30		127 284	East End Add. Vil. Lone Rock, Tn. Spring Green Pt: SE <sup>1</sup> / <sub>4</sub> SW <sup>1</sup> / <sub>4</sub> Sec. 5, Tl3N, R6E, Tn. Delton. SE <sup>1</sup> / <sub>4</sub> SW <sup>1</sup> / <sub>4</sub> & Pt:SW <sup>1</sup> / <sub>4</sub> SW <sup>1</sup> / <sub>4</sub> Sec. 6, Tl3N, R6E, etc.
_ISAACSON_& ASSOCIATE			Inc., Pension Trust  Midland National Bank	Mortgage 398226 Mortgage	1974	3 8:30		284	Et: $SW_{\overline{+}}^{-}SW_{\overline{+}}^{-}$ Sec. 0, II3N, RoE, etc. $E_{\overline{2}}^{1}SW_{\overline{+}}^{1}$ Sec. 1, T13N, R5E; $SW_{\overline{+}}^{1}NW_{\overline{+}}^{1}$ Sec. 6, T13N, R6E; Pt: $SE_{\overline{+}}^{1}SW_{\overline{+}}^{1}$ Sec. 5, T13N, R6E, Tn. Delton, etc.
ISAACSON_&_ASSOCIATES _KNUTSON_MORTGAGE_AND			The Western and Southern Life Insurance Company	398232 Assign.Mtg.	1974	3 10:10		284 499	Assigns Volumen 282 of Mortgages on page 680
ISAACSON & ASSOCIATES			N. E. Isaacson & Associates, Inc.	398278 Pt.Rel.	1974 Oct. 2	,	l i	284 542	Volume 282 of Mortgages on page 424.
ISAACSON & ASSOCIATES			William E. Pierce	398280 W.Deed	1974 Oct. 2			385	Lands in Certified Survey Map 203, Vol. 2, Page 203
KENOSHA_COUNTY_COUNTY			Bessie Pinsker, Est.	398458 Cert.Term.	1974 Nov.	6 8:30		_385 407	Pt: $SE_{L}^{1}NE_{L}^{1}$ Sec. 28, T13N, R6E, Tn. Delton.
JUNEAU_COUNTY_COUNTY			Rudolph C. Penshorn, Est		1974 Nov. 2	1 8:30		385 594	Vendor's Int. in L.C.: $E_{\overline{2}}^{1}SE_{\overline{4}}^{1}$ Sec. 5 T13N, R2E. $W_{\overline{2}}^{1}SW_{\overline{4}}^{1}$ Sec. 4 & Pt: $SE_{\overline{4}}^{1}NE_{\overline{4}}^{1}$ Sec. 5, T13N, R2E., etc.
KNUTSON MORTGAGE AND	FINANCIAL COR	PORATION	R. L. Blank, Inc. Woodmen of the World Life	398710 Satn.	11' 1 '	2 10:0	5 AM		
KRESGE COMPANY, S. S	, etal	0 II - 11 - 12 - 12 - 12 - 12 - 12 - 12 -	Insurance Society, etal	398767 Agreement 398787	1974 Nov. 2	6 10:50	AM		Nondisturbance, Subordination and Attornment Agreement. Pt. NE SE, Sec. 36-12-6, City Baraboo.
INVESTMENT EXCHANGE,	INC.		National Exchangors, Inc	. ପୁ.C.Deed 398863		8:30		677 385	Pt: $NE_{\mu}^{1}SE_{\mu}^{1}$ Sec. 16, T13N, R6E Pt: $SE_{\mu}^{1}NW_{\mu}^{1}$ Sec. 11, T12N, R4E, City Reedsburg
ISAACSON & ASSOCIAT	ES, INC., N. E		Viking Village, Inc.	Easement 398948	Dec. 1974	3 9:55		740 386	Cert. Surv. Vol. 2 Page 203
JAM ENTERPRISES				Q.C.Deed 399041	Dec. 10			50 386	Pt: Lots 5 & 6 Blk 11 Vil. Spring Green Certificate of corporate boundaries of City of Wiki
JUNEAU COUNTY, Etal	Managhada a sana kao Managhada (sa mana ka mi manaka / sika ka		City of Wisconsin Dells, e	399259	1975	8:30	l	386	Wisconsin Dells - See Record.  Pt: NW <sup>1</sup> / <sub>u</sub> NW <sup>1</sup> / <sub>u</sub> Sec. 1, Tl2n, R4E, Tn. Reedsburg
KINGS OF WINTER	EV GII Imamo		Don Byrnes Western Federal Savings	W.Deed 399338	1975	7   8:30		314 285	Pt: Nwinwin Sec. 1, T12n, R4E, Th. Reedsburg  Pt: Lots 3 & 4 Blk 9 Titus Add. City Reedsburg
JKT COMMUNITY LIVING JOHNSON KART MANUFAC			and Loan Association First Wisconsin Northweste National Bank of Milwaukee	_Mortgage_ rn_399439	Jan. 13			_285	Pt. SE <sub>2</sub> SW <sub>2</sub> , Sec. 9-13-6, Village of Lake Delton.
				<b>Mortgage</b> 399986	1975	, 0,50	ALL	38	

H.C.Miller Company | Milwaukee, Wisconsin | Milwaukee, Wisconsin | Milwaukee, Wisconsin | Milwaukee, Wisconsin | Milwaukee, Wisconsin | Milwaukee, Wisconsin | Milwaukee, Wisconsin | Milwaukee, Wisconsin | Milwaukee, Wisconsin | Milwaukee, Wisconsin | Milwaukee, Wisconsin | Milwaukee, Wisconsin | Milwaukee, Wisconsin | Milwaukee, Wisconsin | Milwaukee, Wisconsin | Milwaukee, Wisconsin | Milwaukee, Wisconsin | Milwaukee, Wisconsin | Milwaukee, Wisconsin | Milwaukee, Wisconsin | Milwaukee, Wisconsin | Milwaukee, Wisconsin | Milwaukee, Wisconsin | Milwaukee, Wisconsin | Milwaukee, Wisconsin | Milwaukee, Wisconsin | Milwaukee, Wisconsin | Milwaukee, Wisconsin | Milwaukee, Wisconsin | Milwaukee, Wisconsin | Milwaukee, Wisconsin | Milwaukee, Wisconsin | Milwaukee, Wisconsin | Milwaukee, Wisconsin | Milwaukee, Wisconsin | Milwaukee, Wisconsin | Milwaukee, Wisconsin | Milwaukee, Wisconsin | Milwaukee, Wisconsin | Milwaukee, Wisconsin | Milwaukee, Wisconsin | Milwaukee, Wisconsin | Milwaukee, Wisconsin | Milwaukee, Wisconsin | Milwaukee, Wisconsin | Milwaukee, Wisconsin | Milwaukee, Wisconsin | Milwaukee, Wisconsin | Milwaukee, Wisconsin | Milwaukee, Wisconsin | Milwaukee, Wisconsin | Milwaukee, Wisconsin | Milwaukee, Wisconsin | Milwaukee, Wisconsin | Milwaukee, Wisconsin | Milwaukee, Wisconsin | Milwaukee, Wisconsin | Milwaukee, Wisconsin | Milwaukee, Wisconsin | Milwaukee, Wisconsin | Milwaukee, Wisconsin | Milwaukee, Wisconsin | Milwaukee, Wisconsin | Milwaukee, Wisconsin | Milwaukee, Wisconsin | Milwaukee, Wisconsin | Milwaukee, Wisconsin | Milwaukee, Wisconsin | Milwaukee, Wisconsin | Milwaukee, Wisconsin | Milwaukee, Wisconsin | Milwaukee, Wisconsin | Milwaukee, Wisconsin | Milwaukee, Wisconsin | Milwaukee, Wisconsin | Milwaukee, Wisconsin | Milwaukee, Wisconsin | Milwaukee, Wisconsin | Milwaukee, Wisconsin | Milwaukee, Wisconsin | Milwaukee, Wisconsin | Milwaukee, Wisconsin | Milwaukee, Wisconsin | Milwaukee, Wisconsin | Milwaukee, Wisconsin | Milwaukee, Wisconsin | Milwaukee, Wisconsin | Milwaukee, Wisconsin | M

KENTWOOD ENTERPRISES, INC.

38-D LOCATE NAME BY REFERENCE TO KEYTABLE IN FRONT OF THIS SECTION GRANTOR DATE OF RECEPTION NO. OF INSTRUMENT воок DESCRIPTION OF LANDS GRANTEE HOUR GIVEN NAMES A TO K GIVEN NAMES L TO Z PAGE SURNAME Д00065 1975 286 INTERNATIONAL HOMES, Evans Products Company Assignment Mar. 11 8:30 AM 343 Volume 249 of Mortgages on page 87. 400424 1975 Apr. Evans Products Company 8:30 AM. INTERNATIONAL HOMES Assignment| 602 Assigns Volumes 253 page 295 387 468 400447 1975 8:30 AM 8 Iceaphine Cobbledick, Est. Dom.Ltrs. Apr. Domiciliary Letters-See Record JUNEAU COUNTY COUNTY COURT 400502 1975 ssign.Lease Apr. Assigns Volume 369 of Deeds on page 110. Pt:  $SE_{ii}^{1}$  $NW_{\overline{1}}^{1}$  Sec. 16, T13N, R6E Assigns Vol. 362 of Deeds on page 686. Pt:  $SW_{\overline{1}}^{1}$ KICKAPOO OIL COMPANY, INCORPORATED 10 1:37 V. LoRay, Inc. PM 400503 1975  $NE_{ij}^{1}$  Sec. 11, T12N, R4E Assigns Volume 362 of Deeds on page 689. Pt:  $NE_{ij}^{1}$ 10 1:37 KICKAPOO OIL COMPANY INCORPORTE V. LoRay, Inc. ssign.Lease Apr. 400504 1975 ssign.Lease Apr. 10 1:37 PM 518  $SW_{4}^{1}$  Sec. 34, Tl2N, R6E KICKAPOO OIL COMPANY, INCORPORATED V. LoRay, Inc. 400505 1975 Pt:  $NE_{L}^{1}NW_{L}^{1}$  Sec. 7, T8N, R4E. Pt:  $NE_{L}^{1}NW_{L}^{1}$  Sec. 7-8-4 LO 1:37 V. LoRay, Inc. . Deed KICKAPOO OIL COMPANY, INCORPORATED Apr. 400506 Pt:  $SE_{1}^{1}NE_{1}^{1}Sec.$  11, T12N, R4E Apr. LO 521 Q.C.Deed 1:37 V. LoRay, Inc. KICKAPOO OIL COMPANY, INCORPORATED 387 400632 1975 Federal National Assigns Volume 286 of Mortgages on page 437 Apr. 17 10:05 748 KNUTSON MORTGAGE AND FINANCIAL CORPORATION ssign.Mtg. Mortgage Association 400958 388 1975 124 Pt: SWinEi Sec. 4, Tlon, R7E State of Wisconsin Federal National Mortgage Esmt. 401130 1:02 May 7 KINDSCHI'S, INC. 287 May | 19 | 10:10 AM 381 Assigns Volume 286 of Mortgages on page 678 KNUTSON MORTGAGES AND FINANCIAL CORPORATION Association sign.Mtg. N.E. Isaacson & Associates 1975 388 707790 Inc., Profit Sharing Trust ISAACSON & ASSOCIATES, INC., N. E 9 2:00 PM 463 Pt. lots 12 & 13, Blk. 20, Orig.Add. City Reedsburg. W.Deed June N.E. Isaacson & Associates 388 401461 1975 ISAACSON & ASSOCIATES, INC. N. E. Inc., Profit Sharing Trust 9 2:00 PM 464 W.Deed June Pt. lots 10 & 11, Blk. 20, Orig. Add. City Reedsburg. N.E. Isaacson & Associates 401462 1975 388 ISAACSON & ASSOCIATES, INC., N. E. Inc., Profit Sharing Trust 465 388 . 9. 2:00 PM Pt. lots 11 & 12, Blk. 20, Orig.Add. City Reedsburg. W.Deed June 1975 01556 JUNEAU COUNTY COUNTY COURT 8:30 AM 543 Pt:  $SE_{n}^{1}NE_{n}^{1}$  Sec. 23, Tl3N, R3E, Tn. LaValle W. F. Fox, Estate . June 16 Fin. Jdgm N. E. Isaacson and 287 695 401578 1975 16 2:00 PM Volume 284 of Mortgages on page 417 ISAACSON & ASSOCIATES, INC., N. E., Pension Trust Associates, Inc. Satn. June 287 N. E. Isaacson & 401579 1975 696 287 Volume 279 of Mortgages on page 349 ISAACSON & ASSOCIATES, INC., N. E. PENSION TRUST Associates Inc. N.E. Isaacson & PMJune 16 2:00 Satn. 401580 1975 16 2:00 PM ISAACSON & ASSOCIATES, INC., N.E., PROFIT SHARING TRUST Associates, Inc. 697 Volume 282 of Mortgages on page 428 Satn. fune 401581 287 N. E. Isaacson & 1975 2:00 PM 698 Volume 279 of Mortgages on page 344 ISAACSON & ASSOCIATES, INC., N.E., PROFIT SHARING TRUST Associates, Inc. Satn. June 16 Continental Illinois National 74024
Bank and Trust Co. Chicago Fin. St. Equip-per. prop., etc. on: 1975 June 18 FILED 8:30 AM SW Sec. 5, T9N, R4E. Lot 1 Westbrook Plat, Vil. Plain KRAEMER AND SONS, INC., EDWARD Bank and Trust Co. Chicago N. E. Isaacson & 401755 1975 Volume 282 of Mortgages on page 424. Pt: SEHNWH Part. Rel. June 26 PM 110 Associates. Inc. 4:00 SAACSON & ASSOCIATES, INC., N.E., PENSION TRUST Sec. 11, T12N, R4E, City Reedsburg, etc. 666 666 401757 W. Deed 1975 June 26 4:00 PM ISAACSON & ASSOCIATED, INC., N.E. N. E. Isaacson, etux Pt: SEHNWH Sec. 11, Tl2N, R4E, City Reedsburg, Lot 21, Indian Heights Sub., loc. Gov't. Lot 6, Sec. 10-10-7., Town of Merrimac. 401907 389 26 1975 INTER LAKES BUILDING, INCORPORATED Leonard C. Drescher, etux July 7 W.Deed\_ 8:30 AM 1975 401908 .389 Lot 21, Indian Heights Sub., loc. Gov!t. Lot 6, Sec. 10-10-7, Town of Merrimac, See Rec. for waivers. INTER\_LAKES\_BUILDING, INCORPORATED 8:30 AM City Bank and Trust Co. Affidavit July 27 402283 1975 389 Esmt. 437 Pt:  $NW_{L}^{1}NE_{L}^{1}$  Sec. 8-9-4 10:50 AM Village of Plain July 29 KRAGAL, Etal 402331 389 1975 N. E. Isaacson, etux W. Deed 2:40 PM 472 Pt: SEINWI Sec. 11, T12N, R4E, City Reedsburg ISAACSON\_& ASSOCIATES, INC., N. E. July 31 Volume 282 of Mortgages on page 424. Pt: SE NW L Sec. 11, Tl2N, R4E, City Reedsburg. PENSION TRUST 402332 1975 N.E. Isaacson & Associates 31 PM ISAACSON & ASSOCIATES. INC.,/N. E.2:40 Inc.Part.Rel.July 402333 N. E. Isaacson & Associates 197 ISAACSON\_&ASSOCIATES,\_INC.,\_N.\_E. Inc. Profit Sharing Trust, tal Mtg.  $NE_{\mu}^{1}NW_{\mu}^{1}$  Sec. 11, Tl2N, R4E, etc. 31 2:40 PM 495 July Pt: 10 ft. alley in Blk 18 Dells Manor Unit No. 1 1975 389 492 402367 Aug. 8:30 KAHLER CORPORATION. Village of Lake Delton AM Esmt. Vil. Lake Delton THE 75419 1975 FILED 28 8:30 Fin.St. MA All laundromat machy-equip-furn-fixtures, etc.

Lot 16 Indian Heights Sub. in Gov. Lot 6 Sec. 10 K & R ENTERPRISES. Bank of Spring Green Aug. 403252 1975 23 11:35 AM 429 TION, R7E, Tn. Merrimac INTER\_LAKES\_BUILDING Bruce D. Williams, etux W. Deed |Sept. INC. N. E. Isaacson & Associates 76970 1975 FILED All per. prop.-equip-furn-supplies-vehicles, tools, etc. 23 8:30 AM IBAACSON & ASSOC., INC., N. E. Inc., Profit Sharing Trust, tal Fin. St. Oct. 76968 1975 FILED KEN'S KATERING, Etal The Reedsburg Bank Fin. St. Oct. 23 8:30 AM Restaurant Fixtures and equipment 1975 Oct. 24 8:30 AM 391 54 403848 Fin. Jdgmt JUNEAU COUNTY COUNTY COURT-Lot 54 Second Unit of Dells Manor Tn. Delton. Gladys R. Chapman, Est, 391 403970 1975 N. E. Isaacson 31 1:50 Assigns Volume 355 of Deeds on page 6 137 of Wisconsin, Inc. Assign.L.C. Oct. ISAACSON & ASSOCIATES, INC., N.E. N. E. Isaacson 403971 1975 138 Oct. 31 1:50 PM Assigns Vol. 376 of Deeds on page 700 of Wisconsin, Inc. Assign.L.C. ISAACSON & ASSOCIATES, INC., N. E. Pt:  $SE_{4}^{1}SW_{4}^{1}$  Sec. 5, T13N, R6E form Tn. Delton now 1975 403972 391 N. E. Isaacson City Wis. Dells.  $W_{2}^{1}NE_{4}^{1}$  Sec. 8, T13N, R6E, etc. ISAACSON\_& ASSOCIATE\$, INC., N. E. Oct. 31 1:50 PM 139 of Wisconsin, Inc. W. Deed 404179 Cert. Term. 1975 Nov. Pt: NE4SW4 Sec. 10-12-4 described as Assessor's 12 8:30 AM JUNEAU COUNTY COUNTY COURT Gwendolyn Bell, Estate Lot 135 Assessor's Plat City Reedsburg, etc. Lot 9 and Pt: Lot 10 Blk 10 Turner and Grubb's 1975 404547 291 2 8:30 AM 146 Add. Vil. Bauk City Mortgage Dec. Bank of Prairie du Saç KAR, Etal Volume 288 of Mortgages on page 495. Lot 7 Unrecrued 404648 ISAACSON & ASSOCIATES, INC., PROFIT SHARING TRUST, N.E. 1975 291 ISAACSON & ASSOCIATES, INC., PENSION TRUST. N.E. N. E. Isaacson & Associates Part.Rel. Dec. 9 8:3d AM Plat of Highland Park City Reedsburg, etc. Lot 7 of the unrecorded Plat of Highland Park, 404649 1975 City of Reedsburg in NW NK Sec. 11, T12N, R4E. 8:30 ΑM Q.C.Deed Dec. 9 Elsa Brimmer ISAACSON & ASSOCIATES, INC., N.E.  $NW_{4}^{1}NE_{4}^{1}$ ,  $E_{2}^{1}NW_{4}^{1}$ ,  $SW_{4}^{1}NW_{4}^{1}$  Sec. 1, Tl2N, R7E. Gov. Lots 2 & State of Wisconsin Depart-404805 1975 3 Sec. 36, Tl3N, R7E, Tn. Fairfield JODARO CORPORATION ment of Natural Resources Option. 16 2:20 PM Dec. N.E. Isaacson & Associates 404814 1975 Lot 14 Cardinal Add. to Lake Redstone Tn. LaValle Pt: NE<sup>1</sup>/<sub>4</sub>NW<sup>1</sup>/<sub>4</sub> Sec. 11, T12N, R4E.SE<sup>1</sup>/<sub>4</sub>NW<sup>1</sup>/<sub>4</sub> Sec.11-12-4 w/except.etc 291 Volume 291 of Mortgages on page 331. Pt:SE<sup>1</sup>/<sub>4</sub>NW<sup>1</sup>/<sub>4</sub> Sec. 11, T12N, R4E, City Reedsburg, etc. Dec. | 17 | 8:07 Inc. Profit Sharing Trust, ta. Mtg. AM 331 ISAACSON & ASSOCIATES, INC., N. E. 1975 Dec. 404932 ISAACSON & ASSOCIATES, INC., N.E., PENSION TRUST & M.E. Isaacson & ISAACSON & ASSOCIATES, INC., N. E., PROFIT SHARING Trust Associates, Inc. 8:07 Part. Rel. 24 426 404933 W. Deed 1975 Dec. 8:07 24 Pt: SELNW Sec. 11, Tl2N, R4E, City Reedsburg, etc Kenneth G. Carlson, etux ISAACSON & ASSOCIATES, INC., N. E 78013 1976 FILED 8:30 5 AM KEN'S KATERING SERVICE a/k/a 2 K's, etal Farmers & Citizens Bank Fin. St. Jan. All debtor's equip-fixtures-accounts, etc. 405206 The First National Bank 976 291 639

Mortgage

Jan.

9:20

Pt:  $SW_{4}^{1}SW_{4}^{1}$  Sec. 21, T13N, R6E

and Trust Company of Barabop

JOHNSON-O'MALLEY, INC.

	> LOCATE NAME B	REFERENCE TO KE	TYTABLE IN FRONT OF THIS SECTION.						(38-E_)
FAULTLESS RECORD INDEX	ANTOR				DATE	OF BECEB	TION	T	
	ANTOR GIVEN NAMES	GIVEN NAMES	GRANTEE	1. NO. OF INSTRUMENT 2. KIND OF INSTRUMENT	l	DAY HOU	7,,,,	1. BOOK 2. PAGE	DESCRIPTION OF LANDS
SURNAME	A TO K	GIVEN NAMES L TO Z			MONIH	DAY HOU	OFDAY	Z. TAGE	
				405430	1976			100	
RUEGER'S LOG LODGE	INC.	· · · · · · · · · · · · · · · · · · ·	Krueger's Log Lodge, Inc.	Resolution	Jan.	23 9:4	1 AM	202	Pt: $NW_{4}^{1}NE_{4}^{1}$ Sec. 34, T12N, R6E, Vil. West Baraboo
NINGON OFMATTEV THE	E+o1		The First National Bank & Trust Company of Baraboo	78226 Fin.St.	1976	26 8:3	MA O	FILED	All per. propfurn-fixtures-appliances, etc
OHNSON-O'MALLEY, INC.	Elear		Trust company or baraboo	78743	1976	20 0.3	7 1111	Filed	ALL pers propertuni-resource-apparametes
COCH'S TRUE VALUE HAR	DWARE LTD.	arragenagement on quarragagement on Messalthian collection of transportationally	Westinghouse Credit Corp.	Fin.St.	Feb.	12 8:			All inventory of debtor incl. furniture, app.,
OTTA GOLDWAY GOLDWAY	TDM		Aldro T Toron Fototo	406123 Ord.Sum.Se	197	5 . 118:3	O AM	101	Pt: SWLSWL Sec. 30 and Pt: NWLNWL Sec. 31,
OMY CONILA CONILA COL	JRT.	•	Aldro J. Jones, Estate	406402	1976	, 110.3	J Mil	- 1	T13N, R2E
INTERLAKES BUILDING,	INC.		Fred M. McDonald, etux.	W. Deed	Mar.	31 10:0	MA OC	101 669	Lot 33 Indian Heights Sub. in Gov. Lot 6 Sec. TION, R7E, Tn. Merrimac
				406419	1976		<u> </u>	101	Lot 2 Cert. Surv. Vol. 2 Page 176 Cert. Surv.
INTER LAKES BUILDING,	INC.		Leonard H. Jesse, etal	W. Deed 406446	Mar. 1976	31 4:1	O. PW	705 101	in $NW_{4}^{1}SE_{4}^{1}$ Sec. 36-12-6
RAEMER & SONS, INC.	EDWARD		William Schluter, etal	W. Deed	Apr.	1 4:0	5 PM	743	Pt: $NE_{\overline{\mu}}^{1}NE_{\overline{\mu}}^{1}$ Sec. 8, & $SE_{\overline{\mu}}^{1}SE_{\overline{\mu}}^{1}$ Sec. 5, T9N, R4E. NW $\overline{\mu}$ NE $\overline{\mu}$ , $E_{\overline{\nu}}^{2}NW_{\overline{\mu}}^{1}$ , Sw $\overline{\mu}$ NW $\overline{\mu}$ ; Sec. 1, T12N, R7E. Gov.
	AAAAAAAAAA AAAAA		State of Wisconsin (Depart	t <u> </u>	1976	5		102	$NW_{+}^{\perp}NE_{+}^{\perp}$ , $E_{-}^{\perp}NW_{+}^{\perp}$ , $SW_{+}^{\perp}NW_{+}^{\perp}$ ; Sec. 1, Tl2N, R7E. Gov.
ODARO CORPORATION	ryddingaggggagaggagarai maethillitha eth Amaroka ethionialishi methillitet elice		ment of Natural Resources)			14 9:			Lots_2_& 3 Sec. 36, T13N, R7E
CRAEMER & SONS, INC.,	EDWARD		Glen W. Atkinson, etux	406712 W.C.Deed	Apr.	15 9:3	5 AM	102 164	$SE_{\mu}^{1}SE_{\mu}^{1}$ Sec. 3, Tl2N, R6E
A B SATTEM A REMINDENDE AND AND AND AND AND AND AND AND AND AND	and device most and proceed and authorized administration of the device	, and as the Manager yells also again diffice with waited address after a first order on yells of the Managers application and the control of the Managers application and the control of the Managers application and the control of the Managers application and the control of the Managers application and the control of the Control of the		406834	1976			102	1 1 1 1 1 1 1 1 1 1 1 1 1 1 1 1 1 1 1
UNEAU COUNTY COUNTY C	OURT		Sylvester A. Ennis, Est	Fin.Jdgmt. 80496	Apr. 1976	20 1:	55 P	334	$E_{2}^{1}NW_{11}^{1}$ Sec. 5, T13N, R2E
& S ROOTBEER STAND	Etal		Farmers & Citizens Bank	Fin. St.	Apr.	22 8:3	MA O	FILED	All_equip-fixtures-accounts,etc.
The state of the s			Hoffman House	407106	1976 May 4			102	
SHNALA VILLAGE, INC			of Kentwood, Inc.	W. Deed	American military and	+ 10:3	J AM	710	Pt: NE <sup>1</sup> <sub>4</sub> SE <sup>1</sup> <sub>4</sub> Sec. 29, T13N, R6E, etc.
SHNALA VILLAGE, INC.			Hoffman House of Kentwood, Inc.	407107 W. Deed	1976 May	4 10:	30 AM	102 712	Pt: Lot 1 Blk 46 Vil. Delton form. Norris, etc.
	er Timbo anathraciano 🐷 historiano life 👙 🚜 Apontanian antistraturalista del culto d		, , , , , , , , , , , , , , , , , , , ,	407841	1976		· [	103	put-
. C. PUHL CONSTRUCTED			Farmers & Merchants Bank	Mortgage	June	7 10	:30 AI	856	Duf- Lot 1 Logelin's Add. City Reedsburg, etc.
ISAACSON AND ASSOCIATE	es, inc., n.	·	Momon E ToDays store	407994 W Dood	1976	15 8:2	2 4 34	104	Pt. lots 12 & 13, Blk. 20 Orig.Plat City Reedsby
PROFIT SHARING TRUST ISAACSON AND ASSOCIAT	ES. TNC. N.		Myron E. LaRowe, etux	W.Deed 407995	June .	12 0:5	< AM	104	bik. 20 origeriat City Reedson
PROFIT SHARING TRUST		No control to the second description of the particular second control to the second cont	Myron E. LaRowe, etux	W.Deed	June !	15 8:2	2 AM	139	Pt. lots 11 & 12, Blk. 20 Orig. Plat City Reedsbu
				408364	1976			104	City Reedsburg
isaacson_and_associati	SS,_NE		City of Reedsburg	Esmt. 408934	June 1976	30 8:	JOI WW	635 <b>105</b>	Pt: E2 Assessor's Lot 186 Assessor's Plat/
JUNEAU COUNTY COUNTY	COURT	Maderial Management or surf or or or or or or or	Richard A. Supple, Es	. Fin.Jdgmt	July	27 8:	30 AI	508	Pt: $E_{2}^{1}SW_{4}^{1}$ Sec. 21, T13N, R6E
_		,		1 200192	1976			105	$SE_{4}^{1}SE_{4}^{1}$ , Sec. 3-12-6. $N_{2}^{1}SE_{4}^{1}$ ; Sec. 4; $N_{2}^{1}SE_{4}^{1}$ ; $SW_{4}^{1}SE_{4}^{1}$ Sec. 5, T12N, R6E, w/except.
KRAEMER & SONS, INC.	, ELWARD		Glen W. Atkinson, etal	Q.C.Deed 409371	Aug. 1976	6 10 <b>:</b> 3	/ AM	858 104	Nasa Sec. 4: Nasra: Swasra Sec. 5. Tion Ref
D. P. SERVICE UNIT, I	1C		Jerry S. Perun	Q.C.Deed	Aug. 1	16   10:0	MA OO	177	w/except.
SAACSON & ASSOCIATES.	INC. PROFI	T SHARING	N.E. Isaacson &	409428	1976				II TOTALO ENTE OF MOTOR OBOR OF PUBL DO DO TOTAL
rust and n. e. isaa¢ŝ Isaacson & Assoc., inc	ON & ASSOCIA	TES TNC PENSI	ON TRUST Associates, Inc	Part.Rel. 409429	Aug. 1976	18 8:30	AM ار	106	Cardinal Add. Lake Redstone Tn. LaValle Volume 288 of Mortgages on page 4952497. Lot 14
AND N. E. ISAASCON &	ASSOC. INC.	PENSION_TRUST	N.E. Isaacson & Associate	, Inc.Part.	Rel.Aug	3.18 8:3	4A OE	250	Cardinal Add.Lake Redstone Tn. LaValle
			N. E. Isaacson & Associ.In	ic. 409430	1976	5 l		106	
SAACSON & ASSOCIATES,	INC.,_NE		Pension_Tr& Profit_Shar:	ng,etc.W.De	d Aug	_18_8 <b>:</b> 1	30 AM	251 106	Lot 14 Cardinal Add. Lake Redstone Sub.  Pt: SW + SW + ; SE + SW + Sec. 6; Frac. NW + NW + ; Frac. S
INVESTMENT CONCEPTS, I	INC.		The Reedsburg Bank	Mortgage	Aug	30_8:	AA OE	639	$NW_{\frac{1}{4}}$ ; $SE_{\frac{1}{4}}NW_{\frac{1}{4}}$ ; $SW_{\frac{1}{4}}NE_{\frac{1}{4}}^{\frac{1}{4}}$ Sec. 7, Tl2N, R6E, etc.
		m - and - consists a manifestal contribution of the first fi		410031	1976	5		107	
INTERNATIONAL HOMES, I	NC		Evans Products Company	Assign.	Sep. 1976	16 12	:45 I	PM 178	Volume 245 of Mortgages on page 53 Lot 36 Indian Heights Sub. in Gov. Lot 6 Sec.
INTER LAKES BUILDINGS	s, inc.		Durlin W. Astle	410294 W. Deed	1976 Sep. 2	29 10:	40 AM	528	TION, R7E, Tn. Merrimac
ISAACSON & ASSOCIATES,	INC., N. E.	, PENSION TRUS	T etu	410296	197	76 I		107	
and the ISAACSON & ASS	OCIATES, INC.	,N.E. PROFIT	HARING TRUST Gerald T.Pet	ke W.Deed 410746	Sep.	9 10:	MA Ot	531	Lot 14 Cardinal Add. Lake Redstone Sub.
J. C. PUHL CONSTRUCTION	on, inc.		General Telephone Company of Wisconsin,	Esmt.	0ct.	22 1:0	07 P	108 M 218	Pt: Assessor's Lot 201 and Pt: Lot 1 Logelin's Add. City Reedsburg
	AND HARD CONTRACTOR MATERIAL STORES OF PARTIES AND STOR		N.E. Isaacson&AssociatesInc.	411080	1976		1	108	Pt. NETWT, Sec. 11-12-4. Lots 13,14,15, 19 th
ISAACSON & ASSOCIATES	, INC., N. E		Pension Tr. & Profit Sharir	g W.Deed	Nov.	8 8:3	MA OE	728	34,35,36 unrec. plat Highland Park City Reedsbu
	_		Mho Davahoo Maddawa 3 David	411327	1976		٠٠ ال	109 N 166	Volume 362 of Deeds on page 79
<u> </u>	1.L		The Baraboo National Ban	411881	1976	<u>. 19_9:</u> 6		110	Lot 3 Cert. Surv. 176 Vol. 2 Cert. Surv. Page 1
INTERLAKES BUILDING,	INCORPORATED	NAME OF A SERVICE OFFICE AND ADDRESS OF SERVICE OFFICE OF THE PARTY OF	Durlin Construction, Inc.	W. Deed	Dec. 1	17   3:2	5   PM	25	being Pt: NW4SE4 Sec. 36, -12-6
number and the second s			16-16-2-1 4 70 7 7 7 7	411892	1976	6	1	110	Vendor Int. Land Contr.: NaselnEi Sec. 17, T12N
JUNEAU_COUNTY_COUNTY	COURT		Mabel A. Bodendein, Est.	Ord.Sum.Set 412153	Dec.	20 8:	MA PE	36	$S_{2}^{\frac{1}{2}}NW_{4}^{\frac{1}{4}}NE_{4}^{\frac{1}{2}}; N_{2}^{\frac{1}{2}}NW_{4}^{\frac{1}{4}}NE_{4}^{\frac{1}{4}} Sec. 17, T12N, R3E, etc.$
J & M ENTERPRISES, E te	al.		Gerald P. Hohn, etux	W. Deed	Dec.	30 1:	id PM		Pt: Lot 7 Blk 28 City Baraboo form. Adams
			,	412180	1977		- 1	110	Volume 391 page 508
KRAEMER_&_SONS,INC.	EDWARD, Etal		The Reedsburg Bank	Assign.&Acc			O L AM	422	Assignment and Acceptance - See Record  Lot 1 Cert. Surv. 478 Vol. 3 Cert. Surv. Page 1
TKT COMMUNITY LIVING	FACILITIES		Sheldon Lee	412401 W. Deed	Jan	. 14 8:	30 AM	753	being In Lot 5 & 6 Blk 9 Titus Add. City Reedsby
	Ъ	y Trustee, N.	. N. E. Isaacson &	412774	1977	7	- 1	111	<b> </b>
SAACSON & ASSOCIATES	, INC., PENSI	ON TRUST /	Associates, Inc.	Satn.	Feb.	7 8:3	MA O		Volume 282 of Mortgages on page 424
SAACSON & ASSOCIATES LPROFIT_SHARING_TRUST	INC, N. E.,	PENSION TRUST	N. E. Isaacson & Associates, Inc.	412775 Satn	197 Feb.	7 8:3	ма о	348	Volume 291 of Mortgages on pge. 331
SAACSON & ASSOCIATES.	INC., N.E.	PENSION TRUST	N.E. Isaacson &	412776	1977			111	· ·
& PROFIT SHARING TRUS	ST, BY TRUSTE	E	Associates, Inc.	Satn.	Feb.	7 8:3	O AM		Volume 288 of Mortgages on page 495
SAACSON & ASSOCIATES			Rohamt T Haara atuur	412800	1977		зо ам	382	Pt: $NE_{4}^{1}NW_{4}^{1}$ Sec. 11-12-4
RUST AND PROFIT SHART	TMG TWOOL BY	TUOOLEE	Robert L. Hoege, etux	Tr. Deed 413040	1 977		-	111	
SAACSON & ASSOCIATES,	INC., N. E.	, Ptf.	Edith A. Burgess, Dfdt.	Amend Ord Stip Diss	Feb.	22 11:	TO WW		Volume 5 of Lis Pendens onpage 247
	· .		Elman Swanson In	413614 W. Deed	1977		MA O	112	$S_{2}^{1}SE_{4}^{1}; NE_{4}^{1}SW_{4}^{1}$ Sec. 7, Tl2N, R6E. $SE_{4}^{1}NE_{4}^{1}$ & $N_{2}^{1}SE_{4}^{1}$
NVESTMENT CONCEPTS,	TTAC •		Elmer Swanson, Jr.	414264	1977	28   8:3	- AM	113	Sec. 7, Tl2N, R6E, etc.
NDUSTRIAL COILS, INC.	,		James L. Kieffer	Land Contr.	Apr.	27 10	:40 A1		Lot 6 Blk. 4 Crawford's Add. City Baraboo
THE REPORT OF THE PARTY OF THE				414279	1977	-		113	
RONTON, TOWNSHIP OF	Etal		Harold J. Kraemer, etal	Well Agmt.	Apr.	28 9:3	MA C	870	Well Agmt See Record
NVESTMENT CONCEPTS,	INC.		Elmer Swanson, Jr.	414349 W. Deed	1977 May	2 8:3	O AM	<u> </u>	$SW_{\overline{\mu}}^{1}NE_{\overline{\mu}}^{1},S_{\overline{2}}^{1}NW_{\overline{\mu}}^{1},S_{\overline{2}}^{1}SE_{\overline{\mu}}^{1};NE_{\overline{\mu}}^{1}SW_{\overline{\mu}}^{1}$ Sec. 7, T12N, R6E. SI & N\(\frac{1}{2}SE_{\overline{\pi}}^{1}\) Sec. 7, T12N, R6E, etc. Lot 1 Indian Heights Sub. in Gov. Lot 6 Sec. 10
				414378	1977				
	TNC		Frank D. Hamilton	W. Deed	-	2 9:3	AM c		TION, R7E, Tn. Merrimac
INTER LAKES BUILDING	1110.		The second secon	<b>1</b> · ·	u - '	1		1	
			N.E. Isaacson & Associates	Ind-14844	1977	20 2.2	0 434	114	$NE_{\pm}^{1}NW_{\pm}^{1}$ Sec. 11, T12N, R4E w/except.; Lots 13,1
INTER LAKES BUILDING,		·	N.E. Isaacson & Associates Pension Tr, by Tr., etal	Ind14844 Q.C.Deed 415110	1977 May 1977	20 8:3	O AM	114 728 115	NEHNWH Sec. 11, T12N, R4E w/except.; Lots 13,14,19 thru 30,34,35,36 unrecorded Plat HighlandPak  Domiciliary Letters - See Record

426030

Arthur O. Armstrong, etal/

JMI, Etal

1978

3:00

PM

<sup>-</sup>98

Assigns Vol. 279 of Mortgages on page 200

Assign.Mtg Sep. 1

TO LOCATE	NAME DV	DEFENENCE :		VENTABLE		FDONE	0 = ±1110	CECTION
134 LOCATE	NAME BY	REFERENCE '	ıo	KETTABLE	11/1	FRONT	OF THIS	SECTION.

	LOCATE NAME E	REFERENCE TO KE	YTABLE IN FRONT OF THIS SECTION.							( 38-g )
FAULTLESS RECORD INDEX	RANTOR			NO OF INCESTIN	DATE	OF R	ECEPTION	1.	1 800"	
SURNAME	GIVEN NAMES A TO K	GIVEN NAMES L TO Z	GRANTEE	1. NO. OF INSTRUMENT 2. KIND OF INSTRUMENT	MONTH	DAY		—II	1. BOOK 2. PAGE	DESCRIPTION OF LANDS
MI, Etal		***	Trustees Arthur O. Armstrong, etal	426031 Assign.	1978 Sep.	1	3:00	PM	132 105	See Record
•		The same of the same state of	Jerry Taylor	426072 Land Con	197	3	11:15	1	132	$NW_{\overline{\mu}}^{1}NE_{\overline{\mu}}^{1}$ Sec. 5, Tl2N, R6E, Tn. Delton
N REALTY, INC.		n controllectual and controllectual and the state of the controllectual and the controllect	Commodity Credit Corporations Sauk County ASCS		1978				FILED	Prairie du Sa
INDSCHI, INC.		* Marrier dat M rette materiaarlinetikstroor der telegrammaken materiaanskappanskappanskappanskappanskappanska		426352	Sep.	3	11:10	AM		Grain Bin, etc. SW4NW4 Sec. 26, TlON, R6E, Tn./
KNUTSON MORTGAGE AND	FINANCIAL CO	RPORATION	Albert Douglas Chalmers,	tux Satn. 426411	Sep. 1978	14			132 560 132	Reel 109 Image 112
IN REALTY, INC.		****	Gary A. Hollerauer, etux	W.Deed 426653	Sep. 1978		_9:30		132 637 133	Pt. $SW_{\overline{4}}^{1}SE_{4}^{1}$ , Sec. 32-13-6 Town Delton.
J-R PARTNERSHIP SAACSON BUILDERS, I	NC. a/k/a	- metricolinarium richinarium e metamentarium e dire minim ariu ariu e mini mammanium a	John C. Rasmussen	Mortgage_ 426729		27	.8:30	AM	17 133	Pt. $NW_{\frac{1}{4}}$ , Sec. 6-8-5, etc. Lot 1 Cert. Survey No. 272 rec. Vol. 2, page 272
SAACSON BOTTDERS, I	DEVELOPMENT	CORPORATION	Farmers and Merchants Bank		_0ct。 1978	_2			110 134	loc. SEHNWH, Sec. 11-12-4 City Reedsburg, etc.
AMES S BLACK AND CO	IPANY	and the state of t	Arthur W. Sussek, etux	Satn. 427540	Nov. 1978	2	10:204	М	319 134	Reel 133 Image 52
JAHCO., INC.			LeRoy Grandt Richand Center Federal	W. Deed 427543	Nov.	, 3,	1:05	II	390	Lots 17 & 18 John Hoppe Sub. City Baraboo
JAHCO, INC.		***************************************	Savings and Loan Associat	ion Sub.Agt. 427841	Nov.		1:05	PM	395 134	Reel 129 Image 667 Lot 26 John Hoppe Sub. City Baraboo
N REALTY, INC.	ontonamenta vivorinamentamentamentamentamentamentamentamen			Land Contr.	1978 Nov.	15	10:30	AM	856	Lots 4 & 5 Cert. Surv.802 Vol. 4 Page 802 in NW4N Sec. 5-12-6, Tn. Delton, etc.
JAHCO, INC.			Richland Center Federal Savings and Loan Associati				11:50	AM		Reel 134 Image 391 Lot 17 John Hoppe Sub. City Baraboo
JAHCO, INC.	Management supplies temporary temporary tempor w ma strangements	Altronia de mutariolo el tar fer ross, meladellaciones policionales del conse	Richland Center Federal Savings and Loan Associat	427916 ion Sub.Agt.	1978 Nov.	17	11:50	AM	135 28	Reel 134 Image 393 Lot 18 John Hoppe Sub. City Baraboo
JUNEAU COUNTY CIRCUI	T COURT .			428188 Am.Cert.Term	1978 • Nov	30	8:30		135 482	$W_{2}^{1}NE_{4}^{1}$ Pt: $E_{2}^{1}NW_{4}^{1}$ ; Fra. $N_{2}^{1}SW_{4}^{1}$ Sec. 6, T13N, R6E; $NE_{4}^{1}SE_{4}^{1}$ Sec. 1, T13N, R5E
JEFFERSON COUNTY BANK	, and are transferred commonwealth and the second seco		Karl H. Magnussen	428190 Satn.	1978 Nov.		8:30	·	135 486	Volume 277 of Mortgages on page 81
J & J ELECTRONICS, E		Principal designation of the second s	Bank of Prairie du Sac	428298 Mortgage	1978 Dec.			l	135	Pt: Lots 1 & 2 Blk 9 Orig. Plat Vil. Prairie du 8
KLEIN INDUSTRIES, IN	A ANGEL AND THE OUT AND AND AND AND THE PROPERTY AND AND AND AND AND AND AND AND AND AND	. LEMBAGNES AND THE SERVICE AND THE SERVICE SE	Consolidated Foods Corp.	428483 Assign.Agt.	1978	10000000000		AM	136	Pt: NW SW Sec. 36, Tl2N, R6E City Baraboo
KLEIN INDUSTRIES, IN	ANTIPAGONIA MARIANI MA		Consolidated Foods, Corp.	428485 Assign Agt	197	8	8:30		136 45	Pt: NW <sup>1</sup> <sub>4</sub> SW <sup>1</sup> <sub>4</sub> Sec. 36, Tl2N, R6E, City Baraboo
K.G. Johnson Livest		II Q A TMA	2	428501	1978			PM	136 88	Lot 2 Cert. Surv. 501 Vol. 3 Cert. Surv. Page 501 in NW4SE4 Sec. 16-12-6 Tn. Delton
. ,,	,,,,,	ه بالللسو و بدو يو وسر	The Baraboo National Bank	MOTTGAGE MANNAKK KKIKAKK	XXXX			1	X38	CHARXXXXXXXXXXXXXXXXXXXXXXXXXXXXXXXXXXXX
okenokexexnankexkor okenokexexnankexkor			ANGHREXKXXKANDANXXKAX	XAZSESXX RAXANKA	XXXXXX			- II:	XXXXX	XXPARAXXRBXXXRXXXXBXXXRBXXXRXXXXXXXXXXXX
KRAEMER & SONS, INC.	· / M II   F. # M   M   M   M   M   M   M   M   M   M	e ne difficultivities field felille for i as on on on one compressional desiration of the contract of the cont	Donald H. Padley, etux	429062 <b>W.C.</b> Deed	1979 Jan.				136	$NE_{L}^{1}NE_{L}^{1}$ Sec. 26 & $NW_{L}^{1}NW_{L}^{1}$ Sec. 25, Tl2N, R7E
J. E. L. INVESTMENTS		PAPE IN MALASE OUTCOMES CANTONNESS AND A WHITE CONTRACTOR AND A SECOND ASSESSMENT ASSESS	Hoffman National Co., Inc.	429683	1979		2:55		137 890	Lot 12 Water Tower Heights Vil. Sauk City
J. E. L. INVESTMENTS	**************************************	AMAZINE LABORITA DE PRESENTA D	Hoffman National Co., Inc.	429684	1979	) /	2:55		137	Lot 6 Water Tower Heights Vil. Sauk City
& T SUPERMARKET, IN	Addas on a supplement and make interesting a manual statement	10 May 10 May 1 Ma	Super Valu Stores, Inc.	103479 Fin. St.	1979	)	11:50		AMERIT SOFTETTIONS AND THE CONTROL OF	All furniture, trade fixtures, equipment, etc Lot 6 Blk 43 Vil. Sauk City Orig. Plat
ENACSON AND ASSOCIATE THAT ING TRUST BY TRUST		E., PROFIT	Myron E. LaRowe, etux	429886	1979				138	
JPM ENTERPRISES, Eta		· N I HAMPITTER PROPERTY AND AND AN ARM IN MODERN ON A	Jerrold F. Johnson, etal	Satn. 429999 Decl. Cov.	1979		8:45 3:50	:	276 15 40	Reel 104 Image 142.
U III I III III III III III III III III	The second secon	The sale and substitute are detected as successful to a contract of the sale and the substitute of the sale and the sale a		430005	1979				138	Pt: NW LAW Sec. 22-1-36, etc.  Discontinuance of the Ironton Town Road called
IRONTON, TOWN OF		THERE IS NOT THE REPORT OF THE PARTY OF THE	Town of Ironton	Not. Pendend 430141	1979				_447 138 1 625	State Lane in Sec. 4 & 5, Tl2N, R3E
KRAGAL, Etal	THE A P	, no ,no ,nodensario transportante par 1 par por mensado (140 delleri interruptagares)	Thor A. Galarnyk	W. Deed 430461	1979	1	2:50		139	
J. C. PENNEY COMPANY		`	Robert E. Riggert, etal	Exten.Agt. 430538	Mar. 1979		8:30		139	Volume 352 of Deeds on page 261
INVESTMENT CONCEPTS,		e-management and telephone confidences confidences from the destinations of one on a sec	Robert P. MacAskill, etal	430631	Apr. 1979		AL 74 PM		1	Lot 60 plat of Birdie Add. Reedsburg Country Clu Amend. Decl. of Cov. & Restr. to
JPM ENTERPRISES, Eta	A	A ALONE AND AN A MARKET PROGRAMME OF LOOKE AND A LOOKE AND A	Jerrold F. Johnson, etal	Amend.Decl.	Apr.	5	4:10	PM	69 139	Bayridge Condominiums
IOWA COUNTY, CIRCUIT	COURT	a a a a a a a a a a a a a a a a a a a	Wayne Albert Thousand Est.	Cert.Term.	Apr. 1979	24	8:30	АМ	857 140	Lot 23 1st Add. Gruber's Grove etc.
JOHNSON CONTRACTING	AND BUILDER, 6	tal	Gerald A. Young, etux	431239 W.Deed	May	.3.	12:40	AM_	289	Lot 41 Summer Oak Coves Town Merrimac.
JOHNSON CONTRACTING.	AND BUILDER, e	tal	Johnson Contracting and Builder	II .	1979 May_		11:40	7W_		Affidavit - See Record.
KNUTSON MORTGAGE AND	FINANCIAL_CO	RPORATION	Timothy F. Nesemann, etux		1979 May	29	11:15	ам	141 306	Reel 114, Image 291. Unit 1 Bayridge Condominiums loc. Cert. Survey #
PM_ENTERPRISES,_etal	* 1 011 01 00 00 01 00 00 00 00 00 000000	AMERICAN AND AND ADDRESS AND IN CO	Thomas L. Speranza, etux	431853 W.Deed	May.	29.	12:07	PM	311	Unit 1 Bayridge Condominiums loc. Cert. Survey # NW LNW L, Sec. 22-13-6 Town Delton etc.
DL_MORTGAGE_CORPORAT	ION	a mentin newscar mentinament i rakumin ning app	United Mortgage Corporation	432069 mAsgmt.Mtg.	1979 June		11:45		141 627	Reel 141, Image 624.
JPM_ENTERPRISES,_eta	,		Donald L. Haasl, etux	432127 Land Cont.	1979 June		3:30		141	Reel 141, Image 624.  Loc. Cert. Survey No. 875, pt. NW WW, Sec. 22-1  Unit 4 Bayridge Condominiums Town Delton.
KENOSHA COUNTY CIRCU		A managama amandana kamadalikha kamadalikha kamana amana , au au au au au au au au au au au au au		. 8432189	1979		3:45	- 1	141	Lot 23 Goldfinch Add. Lake Redstone Sub.
JPM ENTERPRISES, eta			Herbert G. Heneman III et	432195	1979				141 812	Unit 3 Bayridge Condominiums loc. Cert. Survey # NWUNWU, Sec. 22-13-6 Town Delton.
ONUTSON MORTGAGE AND	, -	PORATTON	The First National	432309	1979			ı	142	Reel 133 Image 46
CNUTSON MORTGAGE AND			Bank of Saint Paul The First National Bank of Saint Paul	Assign.Mt 432310 Assign.Mtg.	g. Jun 1979 June 1979	е т¢	8.30	MA M	21 142 22	
		TOWITON	Bank of Saint Paul		1979	ונק		AM	142	Reel 132 Image 693 Unit 5 Bayridge Condominiums Vol. 1 Cond. Image 1 Cert. Surv. 875, Tn Delton, etc.
JPM ENTERPRISES, Et			Patrick J. Baxter, etal	W. Deed 432422	1979	.,,,,,,		- 1	142	
KRAEMER & SONS, INC	, EDWARD		Robert T. Nagler, etal	W.C.Deed 432648	1979		10:35		142	$\frac{W_{2}^{1}NW_{1}^{1}}{V_{2}^{1}}$ Pt. $\frac{N_{2}^{1}SE_{1}^{1}NW_{1}^{1}}{V_{2}^{1}}$ Sec. 18, TION, R6E
JAHCO, INC.		AND AND AND THE AND AND AND AND AND AND AND AND AND AND	Philip A. Bassett, etux	W. Deed 432752	July 1979	2	9:20	AM	529 142	Lot 59 John Hoppe Sub. City Baraboo Unit 2 Bayridge Condominiums in Cert. Surv. 875
JPM ENTERPRISES, Eta	<u></u>		Dale D. Day, etux	Land Contr	. July	6	9:40	AM	688	in $NW_{\mu}^{1}NW_{\mu}^{1}$ Sec. 22, Tl3N, R6E, Tn. Delton

FAULTLESS RECORD INDEX					ı				<u> </u>	
G	RANTOR		GRANTEE	1. NO. OF INSTRUMENT 2. KIND OF INSTRUMENT		1 1	ECEPTIO	-	1. BOOK	DESCRIPTION OF LANDS
SURNAME	GIVEN NAMES A TO K	GIVEN NAMES L TO Z		2. KIND OF INSTRUMENT	MONTH	DAY	нопя	OF DAY	2. PAGE	
		,	Wassian G. Wasland above	432929	1979	7.2	ii. 70	TM/	143	Tat 21 Take Home Cub Ofter Possboo
JAHCO, INC.	· strong constructor constructions and the transfer administration for the strong construction of the	C OF TOWNS OF THE PROPERTY AND ADDRESS OF THE PROPERTY OF THE	Harrison C. Mayland, etux Etal	W. Deed 432955	July 1979		#:19	PM	23 143	Lot 31 John Hoppe Sub. City Baraboo
JAMES_REFRIGERATION_	COMPANY, Etal		Super Valu Development, In	c. Term.	July 1979	16	2:50	PM	65	Termination of Lease - See Record
keefe_& associàtes,	INC.		Farm Loan Service, Inc.	433151 Asgmt.L.C.	July	26_	8:30	AM	143 344	Reel_139, Image 458.
IN REALTY, INC.		<u>.</u>	Frank J. Marek, etal	433654 Satn.	1979 Aug.	13	3:50	PM	144 254	Reel 134 Image 98
	n doimm	- Mar new processions consistence accessions and accession constitution of the constit		433936	1979				144	
JUNEAU COUNTY CIRCUI	r courr	en municipativa anni est anni est anni est anni est anni est anni est anni est anni est anni est anni est anni		Fin. Jdgt. 434104	Aug. 1979				145	Pt. $NW_{\frac{1}{4}}^{\frac{1}{4}}NW_{\frac{1}{4}}^{\frac{1}{4}}$ & Pt. $NE_{\frac{1}{4}}^{\frac{1}{4}}NW_{\frac{1}{4}}^{\frac{1}{4}}$ Sec. 3, Tl3N, R3E
_IDL_MORTGAGE_CORPORA	TION		United Mortgage Corporation		Aug.	31	2:52	PM	7 7	Reel 145, Image 4.
KNUTSON_MORTGAGE_AND	FINANCIAL COF	PORATION	Derlan Lester Edward Kuhr	au Satn.	1979 Sep		1:45	PM	1	Reel 136 Image 244
IDL_MORTGAGE_CORPORA	rion	- ANTHEROPERATURE CONTROL AND AND AN OPPOSITE AND AN AND AN A SECOND AND AND AND AND AND AND AND AND AND A	United Mortgage Corporation	434230 Asgmt.Mtg.	1979 Sep.	7_	1:45	PM	145	Reel 145, Image 191.
KRAEMER & SONS, INC.	. EDWARD		Frank Hooker, etux	434306 Q.C.Deed	1979 Sep.		3:15	MCT	145 299	$SE_{\frac{1}{4}}^{\frac{1}{4}}SE_{\frac{1}{4}}^{\frac{1}{4}}$ , Sec. 5, TllN, R5E.
			TO I FORM I I I I I I I I I I I I I I I I I I I	434560	1979				7).5	1/3 int. in: Pt. lot 1 Blk. 10 Vill. Spring Green.
IOWA COUNTY CIRCUIT			Emily F. Ackerman Estate	434607	1979			1 1	l	<b>!</b>
IDL_MORTGAGE_CORPORA	rion		United Mortgage Corporation	n Asgmt.Mtg. 434661	Sep. 1979	25_	4:00	PM	759 145	Reel 145, Image 755.
IN REALTY, INC.	MALIFERENCE ORGANIZATION AND AND AND AND AND AND AND AND AND AN	- Manus 17 may - 18 - 19 may may 1 may 1 may 1 may 1 may 1 may 1 may 1 may 1 may 1 may 1 may 1 may 1 may 1 may	Warren R. Schultz, etux	Asgmt.L.C.	Sep.	27_	2:00	PM .	829	Reel 128, Image 337.
IDL MORTGAGE CORPORA	TION		United Mortgage Corporation	434732 n_Asgmt.Mtg.	1979 Oct.		1:30	PM	145 931	Reel 145, Image 928.
IN REALTY, INC.	,	at a su	Edward K. Harding	434913 Land Cont.	1979		8:30	1	931 146 239	Reel 145, Image 928. Lots 2 & 3 w/except. Cert. Surv. 803 in $NW_{\overline{1}}^{1}NE_{\overline{1}}^{1}$ Sec. 5-12-6, Tn. Delton
		100 W 201 1 11 MIN 12 / / 100 W 20 / / A / A	7 M M 7 M 1 T T T M 7 M M M 1 M M M M 1 . — I MAN M M M M M M M M M M M M M M M M M M	1135083	1070			[ [	146	
IDL MORTGAGE CORPORA	LTON		United Mortgage Corporation						147	Assigns Reel 146 Image 518
JORDAN MOTORS, INC.	III III OMAMINIMAANAAMINIMAANAANAA MIINTAANA AA AMINTAANAA W MI I	MI FORMAND IN THE FEB. TO AN ANALYSIS OF AN AN ANALYSIS OF ANALYSIS OF AN ANALYSIS OF AN ANALYSIS OF AN ANALYSIS OF AN ANALYSIS OF AN ANALYSIS OF AN ANALYSIS OF AN ANALYSIS OF ANAL	Roger F. Feilen, etux	435571 Assign.L.0 435803	. Nov.	8	8:30	AM	296 147	Reel 127 Image 167
IDL MORTGAGE CORPORA	PION		United Mortgages Corp	Assign Mtg	Nov	19	3:35	PM	637	Reel 147 Image 634
IDL MORTGAGE CORPORA	PTON		United Mortgage Corp	436322 Assign Mtg	1979 Dec	17	2:10	PM	148 531	Reel 148 Image 528
• ***				437106	1980		, ,	W AMERICAN INSEL	149	
DL MORTGAGE CORPORAT	TON	O TOTAL AND A SECOND AND A SECOND ASSESSMENT AND A SECOND ASSESSMENT ASSESSME	United Mortgage Corporatio	1 Assign Mtg 437177	Feb 1980	1	3:30	[ ]	841 150	Assigns 149 Image 838
KRAEMER BROS, INC			Marvin Hills, etux	Satn 437236	Feb 1980		8:30	AM	3 150	Reel 140 Image 359
KNUTSON_MORTGAGE_AND	FINANCIAL CO	RPORATION	Michael A R Thielitz, etu	Satn	Feb	11	10:4	AM.	90	Reel 120 Image 557
KNUTSON MORTGAGE AND	FINANCIAL COR	PORATION	Unity Savings Association	437271 Assign Mt	1980 g Feb	13	11:4	5 AM	150 136	Reel 149 Image 446
NWARKAKAKAKAKAKAKAKAKAKAKAKAKAKAKAKAKAKAK	TROOK AT Y KOOM		XXXXXXXXXXXXXXXXXXXXXXXXXXXXXXXXXXXXXXX	KKKKKK KKKKKK	KWK XÒØØ	XX	8xx8	X <b>MM</b> X	<b>X</b>	XMXXXXXXXXXXXXXXXXXXXXXXXXXXXXXXXXXXXX
		NETHER PROPERTY OF A CASE OF THE SAME AND ADDRESS AND ADDRESS AND A SAME		<b>AXXXXX</b>	XXXX				X3585	
WXXXXXXXXXXXXXXXXXXXXXXXXXXXXXXXXXXXXX	CROSKA'K X 60 M	** COMMON ** Million OF OF ** PROGRAMMON STATES OF OF ARRANGEMENT	NAMERXKXEMERKERY Int Ptf	<b>KKXKKK</b> f 437314	1980	XX			150	REXXXXXXXXXXXXXXXXXXXXXXXXXXXXXXXXXXXX
IOWA COUNTY CIRCUIT	COURT		Growth Realty Companies,	etal Order 437506	Feb 1980	18	8:30	MA	201 150	of Lis Pens on page 269
KIRCHSTEIN_REALTY,_I	IC.		Richard W Marks, etux			29	10:30	AM	527	Lot 33 Country Side Sub Vil. Sauk City
1			Intellate W Hathby Cour	W Deed	Feb	- 1				
CIRCHSTEIN REALTY INC		THE STATE OF STREET AND ADDRESS OF STREET AND ADDRESS OF STREET AND ADDRESS OF STREET	1 1 1 1 1 1 1 1 1 1 1 1 1 1 1 1 1 1 1	437595	1980		10:35	AM	150	Lot 43 Country Side Add Vil Sauk City
			Daryl C Ruhland, etux	437595 W Deed 437897	1980 Mar	4	10:35		150 659	Lot 43 Country Side Add Vil Sauk City
IDL MORTGAGE CORPORAT	ION		Daryl C Ruhland, etux United Mortgage Corporati The First National Bank	437595 W Deed 437897 on Assign Mt 438224	1980 Mar 1980 Mar 1980	4 24	9:00	АМ	150 659 151 135	Reel 151 Image 131
IDL MORTGAGE CORPORAT	ION	PORATION	Daryl C Ruhland, etux United Mortgage Corporati The First National Bank of Saint Paul	437595 W Deed 437897 on Assign Mt 438224 Assign Mtg	1980 Mar 1980 Mar 1980 Apr	4 24		АМ	150 659 151 135 151 637	, , , , , , , , , , , , , , , , , , ,
DL MORTGAGE CORPORATION	ION	PORATION	Daryl C Ruhland, etux United Mortgage Corporati The First National Bank	437595 W Deed 437897 on Assign Mt 438224 Assign Mtg 107877 Fin.St.	1980 Mar 1980 Mar 1980 Apr 1980 Apr	4 24 10	9:00	AM AM	150 659 151 135	Reel 151 Image 131  Reel 150 Image 534  Drying Bin, etc. N <sup>1</sup> 2SW <sup>1</sup> 4NW <sup>1</sup> 4 Sec 26, TlON, R6E
CIRCHSTEIN REALTY INCLUDE MORTGAGE CORPORATIONS MORTGAGE AND CINDSCHI, INC.	ION FINANCIAL COR		Daryl C Ruhland, etux United Mortgage Corporati The First National Bank of Saint Paul Commodity Credit Corp. Sauk County ASCS	437595 W Deed 437897 on Assign Mt 438224 Assign Mtg 107877 Fin.St. 438487	1980 Mar 1980 Mar 1980 Apr 1980	14 24 10 11	9:00 11:15 9:25	AM AM AM	150 659 151 135 151 637 FILED	Reel 151 Image 131  Reel 150 Image 534  Drying Bin, etc. N <sup>1</sup> <sub>2</sub> SW <sup>1</sup> <sub>4</sub> NW <sup>1</sup> <sub>4</sub> Sec 26, TlON, R6E  Vol 285 Mortgages on page 558. Lot 53 First Ad
DL MORTGAGE CORPORATION,  NUTSON MORTGAGE AND  INDSCHI, INC.  NSILCO CORPORATION,	TION FINANCIAL COR		Daryl C Ruhland, etux United Mortgage Corporati The First National Bank of Saint Paul Commodity Credit Corp. Sauk County ASCS Russell K. Ott, etal Dfdt.	437595 W Deed 437897 n Assign Mt 438224 Assign Mtg 107877 Fin.St. 438487 Lis Pens 438542	1980 Mar 1980 Mar 1980 Apr 1980 Apr. 1980	14 24 10 11 25	9:00 11:15 <u>9:25</u> 2:10	AM AM AM PM	150 659 151 135 151 637 FILED 5 310 152	Reel 151 Image 131  Reel 150 Image 534  Drying Bin, etc. N <sup>1</sup> <sub>2</sub> SW <sup>1</sup> <sub>4</sub> NW <sup>1</sup> <sub>4</sub> Sec 26, TlON, R6E  Vol 285 Mortgages on page 558. Lot 53 First Ad  Har-Low Acres in NE <sup>1</sup> <sub>4</sub> SE <sup>1</sup> <sub>4</sub> & SW <sup>1</sup> <sub>4</sub> SE <sup>1</sup> <sub>4</sub> Sec 31-10-6
DL MORTGAGE CORPORATION,  NUTSON MORTGAGE AND  INDSCHI, INC.  NSILCO CORPORATION,	TION FINANCIAL COR		Daryl C Ruhland, etux United Mortgage Corporati The First National Bank of Saint Paul Commodity Credit Corp. Sauk County ASCS  Russell K. Ott, etal Dfdt. United Mortgages Corp.	437595 W Deed 437897 on Assign Mt 438224 Assign Mtg 107877 Fin.St. 438487 Lis Pens 438542 Assign.Mtg	1980 Mar 1980 Mar 1980 Apr 1980 Apr. 1980	14 24 10 11 25	9:00 11:15 9:25 2:10 10:4	AM AM AM PM 5 AM	150 659 151 135 151 637 FILED 5 310 152	Reel 151 Image 131  Reel 150 Image 534  Drying Bin, etc. N <sup>1</sup> <sub>2</sub> SW <sup>1</sup> <sub>4</sub> NW <sup>1</sup> <sub>4</sub> Sec 26, TlON, R6E  Vol 285 Mortgages on page 558. Lot 53 First Ad  Har-Low Acres in NE <sup>1</sup> <sub>4</sub> SE <sup>1</sup> <sub>4</sub> & SW <sup>1</sup> <sub>4</sub> SE <sup>1</sup> <sub>4</sub> Sec 31-10-6  Reel 152 Image 206
DL MORTGAGE CORPORATION	ION FINANCIAL CORP Ptff.		Daryl C Ruhland, etux United Mortgage Corporati The First National Bank of Saint Paul Commodity Credit Corp. Sauk County ASCS Russell K. Ott, etal Dfdt.	437595 W Deed 437897 on Assign Mt 438224 Assign Mtg 107877 Fin.St. 438487 Lis Pens 438542 Assign.Mtg 438535 W. Deed	1980 Mar 1980 Apr 1980 Apr. 1980 Apr. 1980 Apr.	14 24 10 11 25 30	9:00 11:15 <u>9:25</u> 2:10	AM AM AM PM 5 AM	150 659 151 135 151 637 FILED 5 310 152 209 152 199	Reel 151 Image 131  Reel 150 Image 534  Drying Bin, etc. N <sup>1</sup> <sub>2</sub> SW <sup>1</sup> <sub>4</sub> NW <sup>1</sup> <sub>4</sub> Sec 26, TlON, R6E  Vol 285 Mortgages on page 558. Lot 53 First Ad  Har-Low Acres in NE <sup>1</sup> <sub>4</sub> SE <sup>1</sup> <sub>4</sub> & SW <sup>1</sup> <sub>4</sub> SE <sup>1</sup> <sub>4</sub> Sec 31-10-6
DL MORTGAGE CORPORATION, INC.  INDSCHI, INC.  NSILCO CORPORATION,  DL MORTGAGE CORPORATION,  ING LUMBER COMPANY,	ION FINANCIAL CORP Ptff.		Daryl C Ruhland, etux United Mortgage Corporati The First National Bank of Saint Paul Commodity Credit Corp. Sauk County ASCS  Russell K. Ott, etal Dfdt. United Mortgages Corp.	437595 W Deed 437897 on Assign Mt 438224 Assign Mtg 107877 Fin.St. 438487 Lis Pens 438542 Assign.Mtg 438535 W. Deed 438624 W. Deed	1980 Mar 1980 Apr 1980 Apr. 1980 Apr. 1980 Apr. 1980 May	14 10 11 25 30 30	9:00 11:15 9:25 2:10 10:4: 8:30	AM AM PM AM AM	150 659 151 135 151 637 FILED 5 310 152 209 152 199 152 339	Reel 151 Image 131  Reel 150 Image 534  Drying Bin, etc. N <sup>1</sup> <sub>2</sub> SW <sup>1</sup> <sub>4</sub> NW <sup>1</sup> <sub>4</sub> Sec 26, TlON, R6E  Vol 285 Mortgages on page 558. Lot 53 First Ad  Har-Low Acres in NE <sup>1</sup> <sub>4</sub> SE <sup>1</sup> <sub>4</sub> & SW <sup>1</sup> <sub>4</sub> SE <sup>1</sup> <sub>4</sub> Sec 31-10-6  Reel 152 Image 206  Lot 14 & N <sup>1</sup> <sub>2</sub> Lot 13 Blk 27
DL MORTGAGE CORPORATION, INC. INDSCHI, INC. INSILCO CORPORATION, DL MORTGAGE CORPORATION, ING LUMBER COMPANY, OWN OF IRONTON	FINANCIAL CORP Ptff.		Daryl C Ruhland, etux United Mortgage Corporati The First National Bank of Saint Paul Commodity Credit Corp. Sauk County ASCS  Russell K. Ott, etal Dfdt. United Mortgages Corp. Joseph W. King	437595 W Deed 437897 on Assign Mt 438224 Assign Mtg 107877 Fin.St. 438487 Lis Pens 438542 Assign.Mtg 438535 W. Deed 438624 W. Deed 438741	1980 Mar 1980 Apr 1980 Apr. 1980 Apr. 1980 Apr. 1980 May 1980	4 24 10 11 25 30 30 6	9:00 11:15 9:25 2:10 10:44 8:30 8:45	AM AM PM 5 AM AM AM	150 659 151 135 151 637 FILED 5 310 152 209 152 199 152 339 152	Reel 151 Image 131  Reel 150 Image 534  Drying Bin, etc. N2SW1NW1 Sec 26, TlON, R6E  Vol 285 Mortgages on page 558. Lot 53 First Ad  Har-Low Acres in NE1 & SW1SE1 Sec 31-10-6  Reel 152 Image 206  Lot 14 & N2 Lot 13 Blk 27  Orig. Plat Vil.Spring Green  Pt. Lot 1 Blk 1 Vil. Lime Ridge
IDL MORTGAGE CORPORATION, INC. INDSCHI, INC. INSILCO CORPORATION, IDL MORTGAGE CORPORATION, ING LUMBER COMPANY, OWN OF IRONTON RAEMER & SONS, INC.	FINANCIAL COR Ptff. ION INC.		Daryl C Ruhland, etux United Mortgage Corporati The First National Bank of Saint Paul Commodity Credit Corp. Sauk County ASCS  Russell K. Ott, etal Dfdt. United Mortgages Corp. Joseph W. King Art Templin, etux Marlyn Heiser	437595 W Deed 437897 on Assign Mt 438224 Assign Mtg 107877 Fin.St. 438487 Lis Pens 438542 Assign.Mtg 438535 W. Deed 438624 W. Deed 438741 Q.C.Deed 108444	1980 Mar 1980 Apr 1980 Apr. 1980 Apr. 1980 Apr. 1980 May 1980 May	4 24 10 11 25 30 30 6 13	9:00 11:15 9:25 2:10 10:49 8:30 8:45 2:15	AM AM PM AM AM AM AM AM	150 659 151 135 151 637 FILED 5 310 152 209 152 199 152 339 152 541	Reel 151 Image 131  Reel 150 Image 534  Drying Bin, etc. N\(\frac{1}{2}\text{SW}\frac{1}{4}\text{NW}\frac{1}{4}\text{ Sec 26, TlON, R6E}}\)  Vol 285 Mortgages on page 558. Lot 53 First Ad Har-Low Acres in NE\(\frac{1}{4}\text{SE}\frac{1}{4}\text{ & SW}\frac{1}{4}\text{SE}\frac{1}{4}\text{ Sec 31-10-6}}\)  Reel 152 Image 206  Lot 14 & N\(\frac{1}{2}\text{ Lot 13 Blk 27}\)  Orig. Plat Vil.Spring Green  Pt. Lot 1 Blk 1 Vil. Lime Ridge  E\(\frac{1}{2}\text{NE}\frac{1}{4}\text{ & pt. NE}\frac{1}{4}\text{Sec. 27, TlON, R3E.}\)  Lester Plastic Injection Machine on R.E.
DL MORTGAGE CORPORATION, INC.  INDSCHI, INC.  NSILCO CORPORATION,  DL MORTGAGE CORPORATION,  ING LUMBER COMPANY,  OWN OF IRONTON  RAEMER & SONS, INC.  IBERIS INTERNATIONAL	FINANCIAL CORP Ptff. ION INC. EDWARD		Daryl C Ruhland, etux United Mortgage Corporati The First National Bank of Saint Paul Commodity Credit Corp. Sauk County ASCS  Russell K. Ott, etal Dfdt. United Mortgages Corp. Joseph W. King Art Templin, etux  Marlyn Heiser  Westinghouse Credit Corp.	437595 W Deed 437897 on Assign Mt 438224 Assign Mtg 107877 Fin.St. 438487 Lis Pens 438542 Assign.Mtg 438535 W. Deed 438624 W. Deed 438741 Q.C.Deed 108444 Fin.St. 439281	1980 Mar 1980 Apr 1980 Apr. 1980 Apr. 1980 Apr. 1980 May 1980 May 1980 June 1980	14 10 11 25 30 30 6 13	9:00 11:15 9:25 2:10 10:4 8:30 8:45 2:15	AM AM PM AM AM AM AM AM AM	150 659 151 135 151 637 FILED 5 310 152 209 152 199 152 339 152 541 FILED	Reel 151 Image 131  Reel 150 Image 534  Drying Bin, etc. N\(\frac{1}{2}\text{SW}\frac{1}{4}\text{NW}\frac{1}{4}\text{ Sec 26, T10N, R6E}}\)  Vol 285 Mortgages on page 558. Lot 53 First Ad Har-Low Acres in NE\(\frac{1}{4}\text{SE}\frac{1}{4}\text{ & SW}\frac{1}{4}\text{SE}\frac{1}{4}\text{ Sec 31-10-6}}\)  Reel 152 Image 206  Lot 14 & N\(\frac{1}{2}\text{ Lot 13 Blk 27}\)  Orig. Plat Vil. Spring Green  Pt. Lot 1 Blk 1 Vil. Lime Ridge  \(\frac{1}{2}\text{NE}\frac{1}{4}\text{ & pt. NE}\frac{1}{4}\text{SE}\frac{1}{4}\text{, Sec. 27, T10N, R3E.}}\)  Lester Plastic Injection Machine on R.E.  Vol. 3 Cert. Surv. Page 737
DL MORTGAGE CORPORAT NUTSON MORTGAGE AND INDSCHI, INC.  NSILCO CORPORATION, DL MORTGAGE CORPORAT ING LUMBER COMPANY, OWN OF IRONTON RAEMER & SONS, INC., IBERIS INTERNATIONAL IDL MORTGAGE CORPORA	FINANCIAL CORI		Daryl C Ruhland, etux United Mortgage Corporati The First National Bank of Saint Paul Commodity Credit Corp. Sauk County ASCS  Russell K. Ott, etal Dfdt. United Mortgages Corp. Joseph W. King Art Templin, etux Marlyn Heiser	437595 W Deed 437897 on Assign Mt 438224 Assign Mtg 107877 Fin.St. 438487 Lis Pens 438542 Assign.Mtg 438535 W. Deed 438624 W. Deed 438741 Q.C.Deed 108444 Fin.St. 439281	1980 Mar 1980 Apr 1980 Apr. 1980 Apr. 1980 Apr. 1980 May 1980 June 1980 June 1980	14 10 11 25 30 30 6 13 12	9:00 11:15 9:25 2:10 10:44 8:30 8:45 2:15 8:30	AM AM PM AM AM AM AM AM PM AM PM	150 659 151 135 151 637 FILED 5 310 152 209 152 199 152 339 152 541 FILED	Reel 151 Image 131  Reel 150 Image 534  Drying Bin, etc. N\(\frac{1}{2}\text{SW}\frac{1}{4}\text{NW}\frac{1}{4}\text{ Sec 26, T10N, R6E}}\)  Vol 285 Mortgages on page 558. Lot 53 First Ad Har-Low Acres in NE\(\frac{1}{4}\text{SE}\frac{1}{4}\text{ & SW}\frac{1}{4}\text{SE}\frac{1}{4}\text{ Sec 31-10-6}}\)  Reel 152 Image 206  Lot 14 & N\(\frac{1}{2}\text{ Lot 13 Blk 27}\)  Orig. Plat Vil. Spring Green  Pt. Lot 1 Blk 1 Vil. Lime Ridge  \(\frac{1}{2}\text{NE}\frac{1}{4}\text{ & pt. NE}\frac{1}{4}\text{SE}\frac{1}{4}\text{, Sec. 27, T10N, R3E.}}\)  Lester Plastic Injection Machine on R.E.  Vol. 3 Cert. Surv. Page 737  Reel 153 Image 390
DL MORTGAGE CORPORATION, INC.  INDSCHI, INC.  NSILCO CORPORATION,  DL MORTGAGE CORPORATION,  ING LUMBER COMPANY,  OWN OF IRONTON  RAEMER & SONS, INC.  IBERIS INTERNATIONAL	FINANCIAL CORI		Daryl C Ruhland, etux United Mortgage Corporati The First National Bank of Saint Paul Commodity Credit Corp. Sauk County ASCS  Russell K. Ott, etal Dfdt. United Mortgages Corp. Joseph W. King Art Templin, etux  Marlyn Heiser  Westinghouse Credit Corp. United Mortgage Corporation	437595 W Deed	1980 Mar 1980 Apr 1980 Apr. 1980 Apr. 1980 Apr. 1980 May 1980 May 1980 June 1980 June	14 10 11 25 30 30 6 13 12	9:00 11:15 9:25 2:10 10:4 8:30 8:45 2:15	AM AM PM AM AM AM AM AM PM AM PM	150 659 151 135 151 637 FILED 5 310 152 209 152 199 152 339 152 541 FILED 153 393 153 314	Reel 151 Image 131  Reel 150 Image 534  Drying Bin, etc. N\(\frac{1}{2}\text{SW}\frac{1}{4}\text{NW}\frac{1}{4}\text{ Sec 26, TlON, R6E}}\)  Vol 285 Mortgages on page 558. Lot 53 First Ad Har-Low Acres in NE\(\frac{1}{4}\text{SE}\frac{1}{4}\text{ & SW}\frac{1}{4}\text{SE}\frac{1}{4}\text{ Sec 31-10-6}}\)  Reel 152 Image 206  Lot 14 & N\(\frac{1}{2}\text{ Lot 13 Blk 27}\)  Orig. Plat Vil. Spring Green  Pt. Lot 1 Blk 1 Vil. Lime Ridge  \(\frac{1}{2}\text{NE}\frac{1}{4}\text{ & pt. NE}\frac{1}{4}\text{SE}\frac{1}{4}\text{, Sec. 27, TlON, R3E.}}\)  Lester Plastic Injection Machine on R.E.  Vol. 3 Cert. Surv. Page 737  Reel 153 Image 390  Pt. SW\(\frac{1}{4}\text{SW}\frac{1}{4}\text{ Sec 21, Tl3N, R6E}\)
DL MORTGAGE CORPORATION, INC.  INDSCHI, INC.  INSILCO CORPORATION,  DL MORTGAGE CORPORATION,  ING LUMBER COMPANY,  OWN OF IRONTON  RAEMER & SONS, INC  IBERIS INTERNATIONAL  IDL MORTGAGE CORPORA  OHNSON O'MALLEY, INC.	FINANCIAL CORP FINANCIAL CORP Ptff.  ION INC.  EDWARD CO., Etal FION		Daryl C Ruhland, etux United Mortgage Corporati The First National Bank of Saint Paul Commodity Credit Corp. Sauk County ASCS Russell K. Ott, etal Dfdt. United Mortgages Corp. Joseph W. King Art Templin, etux Marlyn Heiser Westinghouse Credit Corp. United Mortgage Corporation	437595 W Deed 437897 on Assign Mt 438224 Assign Mtg 107877 Fin.St. 438487 Lis Pens 438542 Assign.Mtg 438535 W. Deed 438624 W. Deed 438741 Q.C.Deed 108444 Fin.St. 439281 on Assign.Mtg 439214 RES Agt 439356 Fin.Jdgt	1980 Mar 1980 Apr 1980 Apr. 1980 Apr. 1980 Apr. 1980 May 1980 May 1980 June 1980 June 1980 June	14 24 10 11 25 30 6 13 12 12 12	9:00 11:15 9:25 2:10 10:44 8:30 8:45 2:15 8:30	AM AM PM AM AM AM PM AM AM AM AM AM	150 659 151 135 151 637 FILED 5 310 152 209 152 199 152 339 152 153 153 314 153 314 153 555	Reel 151 Image 131  Reel 150 Image 534  Drying Bin, etc. N\(\frac{1}{2}\text{SW}\frac{1}{4}\text{NW}\frac{1}{4}\text{ Sec 26, TlON, R6E}}\)  Vol 285 Mortgages on page 558. Lot 53 First Ad Har-Low Acres in NE\(\frac{1}{4}\text{SE}\frac{1}{4}\text{ & SW}\frac{1}{4}\text{SE}\frac{1}{4}\text{ Sec 31-10-6}}\)  Reel 152 Image 206  Lot 14 & N\(\frac{1}{2}\text{ Lot 13 Blk 27}}\)  Orig. Plat Vil. Spring Green  Pt. Lot 1 Blk 1 Vil. Lime Ridge  \(\frac{1}{2}\text{NE}\frac{1}{4}\text{ & pt. NE}\frac{1}{4}\text{SE}\frac{1}{4}\text{, Sec. 27, TlON, R3E.}}\)  Lester Plastic Injection Machine on R.E.  Vol. 3 Cert. Surv. Page 737  Reel 153 Image 390  Pt. SW\(\frac{1}{4}\text{SW}\frac{1}{4}\text{ Sec 21, Tl3N, R6E}}\) Land Contr. Int. \(\frac{1}{2}\text{NW}\frac{1}{4}\text{; SE}\frac{1}{4}\text{NW}\frac{1}{4}\text{ Sec 11, Tl3N, R2}}\)
DL MORTGAGE CORPORATION, INC.  INDSCHI, INC.  NSILCO CORPORATION,  DL MORTGAGE CORPORATION,  ING LUMBER COMPANY,  OWN OF IRONTON  RAEMER & SONS, INC.  IBERIS INTERNATIONAL  IDL MORTGAGE CORPORATIONAL  OHNSON O'MALLEY, INC.  UNEAU COUNTY CIRCUIT	FINANCIAL CORP FINANCIAL CORP Ptff. ION INC. EDWARD CO., Etal FION		Daryl C Ruhland, etux United Mortgage Corporati The First National Bank of Saint Paul Commodity Credit Corp. Sauk County ASCS Russell K. Ott, etal Dfdt. United Mortgages Corp. Joseph W. King Art Templin, etux Marlyn Heiser Westinghouse Credit Corp. United Mortgage Corporation Bank of Wis. Dells	437595 W Deed 437897 on Assign Mt 438224 Assign Mtg 107877 Fin.St. 438487 Lis Pens 438542 Assign.Mtg 438535 W. Deed 438624 W. Deed 438741 Q.C.Deed 108444 Fin.St. 439281 on Assign.Mtg 439214 RES Agt 439356 Fin.Jdgt	1980 Mar 1980 Apr 1980 Apr. 1980 Apr. 1980 Apr. 1980 May 1980 May 1980 June 1980 June 1980	14 10 11 25 30 6 13 12 12 12 18	9:00 11:15 9:25 2:10 10:4 8:30 8:45 2:15 8:30 8:30 8:30	AM AM PM AM AM AM PM AM AM AM AM AM AM AM	150 659 151 135 151 637 FILED 152 152 152 153 153 153 153 154 153 154	Reel 151 Image 131  Reel 150 Image 534  Drying Bin, etc. N2SW1NW1 Sec 26, T10N, R6E  Vol 285 Mortgages on page 558. Lot 53 First Addar-Low Acres in NE1SE1 & SW1SE1 Sec 31-10-6  Reel 152 Image 206  Lot 14 & N2 Lot 13 Blk 27  Orig. Plat Vil.Spring Green  Pt. Lot 1 Blk 1 Vil. Lime Ridge  F2NE1 & pt. NE1SE1, Sec. 27, T10N, R3E.  Lester Plastic Injection Machine on R.E.  Vol. 3 Cert. Surv. Page 737  Reel 153 Image 390  Pt. SW1SW1 Sec 21, T13N, R6E  Land Contr. Int. W2NW1; SE1NW1 Sec 11, T13N, R2: pt. N2SE1 Sec. 3-13-2. Reel 106 Image 848, etc.
DL MORTGAGE CORPORAT NUTSON MORTGAGE AND INDSCHI, INC.  NSILCO CORPORATION, DL MORTGAGE CORPORAT ING LUMBER COMPANY, OWN OF IRONTON RAEMER & SONS, INC IBERIS INTERNATIONAL IDL MORTGAGE CORPORA OHNSON O'MALLEY, INC UNEAU COUNTY CIRCUIT AM ENTERPRISES, Etal	FINANCIAL CORP FINANCIAL CORP Ptff.  ION INC.  EDWARD CO., Etal FION COURT		Daryl C Ruhland, etux  United Mortgage Corporati The First National Bank of Saint Paul Commodity Credit Corp. Sauk County ASCS  Russell K. Ott, etal Dfdt. United Mortgages Corp.  Joseph W. King Art Templin, etux  Marlyn Heiser  Westinghouse Credit Corp. United Mortgage Corporation Bank of Wis. Dells  Theodore Good, Est.  Bank of Spring Green	437595 W Deed	1980 Mar 1980 Apr 1980 Apr. 1980 Apr. 1980 Apr. 1980 May 1980 June 1980 June 1980 June 1980 June 1980 June 1980	14 10 11 25 30 30 6 13 12 12 12 18 8	9:00 11:15 9:25 2:10 10:44 8:30 8:45 2:15 8:30 8:30 8:30 8:30	AM AM PM AM AM AM PM AM AM AM AM AM AM AM	150 659 151 135 151 637 FILED 5 310 152 209 152 153 153 153 153 153 153 154 153 154 154 154	Reel 151 Image 131  Reel 150 Image 534  Drying Bin, etc. N\(\frac{1}{2}\text{SW}\frac{1}{1}\text{NW}\frac{1}{1}\text{ Sec 26, Tlon, R6E}}\)  Vol 285 Mortgages on page 558. Lot 53 First Ad Har-Low Acres in NE\(\frac{1}{1}\text{SE}\frac{1}{1}\text{ & SW}\frac{1}{1}\text{SE}\frac{1}{1}\text{ Sec 31-10-6}}\)  Reel 152 Image 206  Lot 14 & N\(\frac{1}{2}\text{ Lot 13 Blk 27}}\)  Orig. Plat Vil.Spring Green  Pt. Lot 1 Blk 1 Vil. Lime Ridge  \(\frac{1}{2}\text{NE}\frac{1}{1}\text{ & pt. NE}\frac{1}{1}\text{SE}\frac{1}{1}\text{, Sec. 27, Tlon, R3E.}}\)  Lester Plastic Injection Machine on R.E.  Vol. 3 Cert. Surv. Page 737  Reel 153 Image 390  Pt. SW\(\frac{1}{1}\text{SW}\frac{1}{1}\text{ Sec 21, Tl3N, R6E}}\)  Land Contr. Int. W\(\frac{1}{2}\text{NW}\frac{1}{1}\text{; SE}\frac{1}{1}\text{NW}\frac{1}{1}\text{ Sec 11, Tl3N, R2}}\)  pt. N\(\frac{1}{2}\text{SE}\frac{1}{1}\text{ Sec. 3-13-2. Reel 106 Image 848,etc.}\)  pt. lots 5 & 6 blk 11 Vil. Spring Green
DL MORTGAGE CORPORAT  NUTSON MORTGAGE AND  INDSCHI, INC.  NSILCO CORPORATION,  DL MORTGAGE CORPORAT  ING LUMBER COMPANY,  OWN OF IRONTON  RAEMER & SONS, INC  IBERIS INTERNATIONAL  IDL MORTGAGE CORPORA  OHNSON O'MALLEY, INC  UNEAU COUNTY CIRCUIT  AM ENTERPRISES, Etal  DL MORTGAGE CORPORAT	FINANCIAL CORP FINANCIAL CORP Ptff.  ION INC.  EDWARD CO., Etal FION COURT		Daryl C Ruhland, etux  United Mortgage Corporati The First National Bank of Saint Paul Commodity Credit Corp. Sauk County ASCS  Russell K. Ott., etal Dfdt. United Mortgages Corp.  Joseph W. King Art Templin, etux  Marlyn Heiser  Westinghouse Credit Corp. United Mortgage Corporation Bank of Wis. Dells  Theodore Good, Est.  Bank of Spring Green  United Mortgage Corporation	437595 W Deed	1980 Mar 1980 Apr 1980 Apr 1980 Apr 1980 Apr 1980 May 1980 May 1980 June 1980 June 1980 June 1980 June 1980 June 1980 June 1980 June 1980 June 1980	14 10 11 25 30 30 6 13 12 12 18 8 1	9:00 11:15 9:25 2:10 10:4 8:30 8:45 2:15 8:30 8:30 8:30 11:1	AM AM PM AM AM PM AM AM AM AM AM AM AM AM AM AM AM	150 659 151 135 151 637 FILED 5 310 152 152 153 152 153 153 153 154 75 154 75 154 75 154 75 154	Reel 151 Image 131  Reel 150 Image 534  Drying Bin, etc. N2SW1NW1 Sec 26, T10N, R6E  Vol 285 Mortgages on page 558. Lot 53 First Ad Har-Low Acres in NE1SE1 & SW1SE1 Sec 31-10-6  Reel 152 Image 206  Lot 14 & N2 Lot 13 Blk 27  Orig. Plat Vil.Spring Green  Pt. Lot 1 Blk 1 Vil. Lime Ridge  ENEW & pt. NE1SE1, Sec. 27, T10N, R3E.  Lester Plastic Injection Machine on R.E.  Vol. 3 Cert. Surv. Page 737  Reel 153 Image 390  Pt. SW1SW1 Sec 21, T13N, R6E  Land Contr. Int. W2NW1; SE1NW1 Sec 11, T13N, R2  pt. N2SE1 Sec. 3-13-2. Reel 106 Image 848,etc.  pt. lots 5 & 6 blk 11 Vil. Spring Green  Reel 154 Image 704  Lots 45 thru 50 Second Add. St. Clare Acres Su
DL MORTGAGE CORPORATION, INDSCHI, INC. INDSCHI, INC. INSILCO CORPORATION, DL MORTGAGE CORPORATION, OWN OF IRONTON RAEMER & SONS, INC IBERIS INTERNATIONAL IDL MORTGAGE CORPORATIONAL OHNSON O'MALLEY, INC UNEAU COUNTY CIRCUIT AM ENTERPRISES, Etal DL MORTGAGE CORPORATIONAL OHNORTGAGE CORPORATIONAL THEORY OF THE TRANSPORTER OHNORTGAGE CORPORATIONAL THE TRANSPORTER OHNORTGAGE CORPORATIONAL THE TRANSPORTER OHNORTGAGE CORPORATIONAL THE TRANSPORTER OHNORTGAGE CORPORATIONAL THE TRANSPORTER OHNORTGAGE CORPORATIONAL THE TRANSPORTER OHNORTGAGE CORPORATIONAL THE TRANSPORTER OHNORTGAGE CORPORATIONAL THE TRANSPORTER OHNORTGAGE CORPORATIONAL THE TRANSPORTER OHNORTGAGE CORPORATIONAL THE TRANSPORTER OHNORTGAGE CORPORATIONAL THE TRANSPORTER OHNORTGAGE CORPORATIONAL THE TRANSPORTER OHNORTGAGE CORPORATIONAL THE TRANSPORTER OHNORTGAGE CORPORATIONAL THE TRANSPORTER OHNORTGAGE CORPORATIONAL THE TRANSPORTER OHNORTGAGE CORPORATIONAL THE TRANSPORTER OHNORTGAGE CORPORATIONAL THE TRANSPORTER OHNORTGAGE CORPORATIONAL THE TRANSPORTER OHNORT	FINANCIAL CORP FINANCIAL CORP Ptff.  ION INC.  EDWARD CO., Etal FION COURT		Daryl C Ruhland, etux  United Mortgage Corporati The First National Bank of Saint Paul Commodity Credit Corp. Sauk County ASCS  Russell K. Ott, etal Dfdt.  United Mortgages Corp.  Joseph W. King Art Templin, etux  Marlyn Heiser  Westinghouse Credit Corp.  United Mortgage Corporation Bank of Wis. Dells  Theodore Good, Est.  Bank of Spring Green  United Mortgage Corporation  Myron Martiny, etal	437595 W Deed	1980 Mar 1980 Apr 1980 Apr 1980 Apr 1980 Apr 1980 Apr 1980 Apr 1980 June 1980 June 1980 June 1980 June 1980 June 1980 June 1980 Aug 1980 Aug	14 10 11 25 30 30 6 13 12 12 18 8 1	9:00 11:15 9:25 2:10 10:44 8:30 8:45 2:15 8:30 8:30 8:30 8:30	AM AM PM AM AM PM AM AM AM AM AM AM AM AM AM AM AM	150 659 151 135 151 637 FILED 5 310 152 152 339 152 153 153 153 314 153 154 707 154 709	Reel 150 Image 131  Reel 150 Image 534  Drying Bin, etc. N2SW1NW1 Sec 26, T10N, R6E  Vol 285 Mortgages on page 558. Lot 53 First Ad Har-Low Acres in NE1SE1 & SW1SE1 Sec 31-10-6  Reel 152 Image 206  Lot 14 & N2 Lot 13 Blk 27  Orig. Plat Vil.Spring Green  Pt. Lot 1 Blk 1 Vil. Lime Ridge  E2NE4 & pt. NE4SE4, Sec. 27, T10N, R3E.  Lester Plastic Injection Machine on R.E.  Vol. 3 Cert. Surv. Page 737  Reel 153 Image 390  Pt. SW1SW1 Sec 21, T13N, R6E  Land Contr. Int. W2NW1; SE1NW1 Sec 11, T13N, R2  pt. N2SE1 Sec. 3-13-2. Reel 106 Image 848,etc.  pt. lots 5 & 6 blk 11 Vil. Spring Green  Reel 154 Image 704  Lots 45 thru 50 Second Add. St. Clare Acres Su City Baraboo & Pt. SW1N2 Sec 36, T12N, R6E,
DL MORTGAGE CORPORATION, INDSCHI, INC. INDSCHI, INC. INSILCO CORPORATION, DL MORTGAGE CORPORATION, OWN OF IRONTON RAEMER & SONS, INC IBERIS INTERNATIONAL IDL MORTGAGE CORPORATIONAL OHNSON O'MALLEY, INC UNEAU COUNTY CIRCUIT AM ENTERPRISES, Etal DL MORTGAGE CORPORATIONAL INTERVESTCO., INC	FINANCIAL CORP FINANCIAL CORP Ptff.  ION INC.  EDWARD CO., Etal FION COURT		Daryl C Ruhland, etux  United Mortgage Corporati The First National Bank of Saint Paul Commodity Credit Corp. Sauk County ASCS  Russell K. Ott, etal Dfdt.  United Mortgages Corp.  Joseph W. King Art Templin, etux  Marlyn Heiser  Westinghouse Credit Corp.  United Mortgage Corporation Bank of Wis. Dells  Theodore Good, Est.  Bank of Spring Green  United Mortgage Corporation  Myron Martiny, etal	437595 W Deed	1980 Mar 1980 Apr 1980 Apr 1980 Apr 1980 Apr 1980 Apr 1980 Apr 1980 May 1980 May 1980 June 1980 June 1980 June 1980 June 1980 June 1980 June 1980 Aug 1980 Aug	14 10 11 25 30 6 13 12 12 18 8 1	9:00 11:15 9:25 2:10 10:4 8:30 8:45 2:15 8:30 8:30 8:30 8:30	AM AM PM AM AM AM PM AM AM AM AM AM AM AM AM AM AM AM AM AM	150 659 151 1537 FILED 5 310 152 209 152 153 153 153 153 154 707 159 159 159 159 159 159 159 159 159 159	Reel 151 Image 131  Reel 150 Image 534  Drying Bin, etc. N\(\frac{1}{2}\text{SW}\frac{1}{4}\text{NW}\frac{1}{4}\text{ Sec 26, Tion, R6E}}\)  Vol 285 Mortgages on page 558. Lot 53 First Ad Har-Low Acres in NE\(\frac{1}{4}\text{SE}\frac{1}{4}\text{ & SW}\frac{1}{4}\text{SE}\frac{1}{4}\text{ Sec 31-10-6}}\)  Reel 152 Image 206  Lot 14 & N\(\frac{1}{2}\text{ Lot 13 Blk 27}}\)  Orig. Plat Vil.Spring Green  Pt. Lot 1 Blk 1 Vil. Lime Ridge  \(\frac{1}{2}\text{NE}\frac{1}{4}\text{ & pt. NE}\frac{1}{4}\text{SE}\frac{1}{4}\text{, Sec. 27, Tion, R3E.}}\)  Lester Plastic Injection Machine on R.E.  Vol. 3 Cert. Surv. Page 737  Reel 153 Image 390  Pt. SW\(\frac{1}{4}\text{SW}\frac{1}{4}\text{ Sec. 21, Ti3n, R6E}}\)  Land Contr. Int. W\(\frac{1}{2}\text{NW}\frac{1}{4}\text{;SE}\frac{1}{4}\text{NW}\frac{1}{4}\text{ Sec 11, Ti3n, R2}}\)  pt. N\(\frac{1}{2}\text{SE}\frac{1}{4}\text{ Sec. 3-13-2. Reel 106 Image 848,etc.}}\)  Reel 15\(\frac{1}{2}\text{ Image 704}\)  Lots 5 & 6 blk 11 Vil. Spring Green  Reel 15\(\frac{1}{2}\text{ Image 704}\)  Lots 45 thru 50 Second Add. St. Clare Acres Su City Baraboo & Pt. SW\(\frac{1}{4}\text{NE}\frac{1}{4}\text{ Sec 36, Ti2n, R6E,}}\)  Lot 3, pt. lot 2 Blk. 8 Orig. Plat,
DL MORTGAGE CORPORAT NUTSON MORTGAGE AND INDSCHI, INC.  NSILCO CORPORATION, DL MORTGAGE CORPORAT ING LUMBER COMPANY, OWN OF IRONTON RAEMER & SONS, INC., IBERIS INTERNATIONAL IDL MORTGAGE CORPORA	FINANCIAL CORP FINANCIAL CORP Ptff.  ION INC.  EDWARD CO., Etal PION COURT ION		Daryl C Ruhland, etux  United Mortgage Corporati The First National Bank of Saint Paul Commodity Credit Corp. Sauk County ASCS  Russell K. Ott, etal Dfdt.  United Mortgages Corp.  Joseph W. King Art Templin, etux  Marlyn Heiser  Westinghouse Credit Corp.  United Mortgage Corporation Bank of Wis. Dells  Theodore Good, Est.  Bank of Spring Green  United Mortgage Corporation  Myron Martiny, etal	437595 W Deed	1980 Mar 1980 Apr 1980 Apr 1980 Apr 1980 Apr 1980 Apr 1980 Apr 1980 June 1980	14 10 11 25 30 6 13 12 12 12 18 8 1	9:00 11:15 9:25 2:10 10:4 8:30 8:45 2:15 8:30 8:30 8:30 8:30 11:1 2:00	AM AM PM AM AM AM PM AM AM AM PM AM AM AM AM AM AM AM AM AM AM AM AM AM	150 659 1515 1537 FILED 1529 1529 1539 1541 153 1547 1547 1547 1547 1547 1547 1547 1547	Reel 150 Image 534  Drying Bin, etc. N2SW4NW4 Sec 26, T10N, R6E  Vol 285 Mortgages on page 558. Lot 53 First Addar-Low Acres in NE4SE4 & SW4SE4 Sec 31-10-6  Reel 152 Image 206  Lot 14 & N2 Lot 13 Blk 27  Orig. Plat Vil.Spring Green  Pt. Lot 1 Blk 1 Vil. Lime Ridge  E2NE4 & pt. NE4SE4, Sec. 27, T10N, R3E.  Lester Plastic Injection Machine on R.E.  Vol. 3 Cert. Surv. Page 737  Reel 153 Image 390  Pt. SW4SW4 Sec 21, T13N, R6E  Land Contr. Int. W2NW4; SE4NW4 Sec 11, T13N, R2: pt. N2SE4 Sec. 3-13-2. Reel 106 Image 848,etc.  pt. lots 5 & 6 blk 11 Vil. Spring Green  Reel 154 Image 704  Lots 45 thru 50 Second Add. St. Clare Acres Sul City Baraboo & Pt. SW4NE4 Sec 36, T12N, R6E,  Lot 3, pt. lot 2 Blk. 8 Orig. Plat, Vill. West Baraboo form. Lyons.  Lot 38 Plat of Summer Oak Coves in Gov. Lot 6
DL MORTGAGE CORPORATION, INDSCHI, INC. INDSCHI, INC. INSILCO CORPORATION, DL MORTGAGE CORPORATION, DL MORTGAGE CORPORATION ING LUMBER COMPANY, OWN OF IRONTON RAEMER & SONS, INC IBERIS INTERNATIONAL IDL MORTGAGE CORPORATIONAL OHNSON O'MALLEY, INC UNEAU COUNTY CIRCUIT AM ENTERPRISES, Etal DL MORTGAGE CORPORATION NTERVESTCO., INC KRIEGL PARTNERSHIP, JOHNSON CONTRACTING	Ptff.  Ptff.  ION  EDWARD  CO., Etal  FION  COURT  ION  Etal  EXAMPTED  COURT  EXAMPTED  EXAMPTED  FION  EXAMP	al.	Daryl C Ruhland, etux  United Mortgage Corporati The First National Bank of Saint Paul Commodity Credit Corp. Sauk County ASCS  Russell K. Ott, etal Dfdt.  United Mortgages Corp.  Joseph W. King Art Templin, etux  Marlyn Heiser  Westinghouse Credit Corp. United Mortgage Corporation Bank of Wis. Dells  Theodore Good, Est.  Bank of Spring Green  United Mortgage Corporation Myron Martiny, etal Baraboo Federal Savings and Ioan Association Darwin J. Nelson, etux	437595 W Deed	1980 Mar 1980 Apr 1980 Apr 1980 Apr 1980 Apr 1980 Apr 1980 Apr 1980 Apr 1980 Apr 1980 Apr 1980 Aug 1980 Aug 1980 Aug 1980 Aug 1980 Aug 1980 Aug 1980 Aug 1980 Aug 1980	14 10 11 25 30 30 6 13 12 12 18 8 1 18 20	9:00 11:15 9:25 2:10 10:4 8:30 8:45 2:15 8:30 8:30 8:30 11:1 2:00 1:20 2:10	AM AM PM 5 AM AM PM AM AM AM PM AM AM AM AM AM AM AM PM AM AM AM AM AM PM AM AM AM AM AM AM AM AM AM AM AM AM AM	150 655 1515 1537 FILE 5 31 529 159 159 159 159 159 159 159 159 159 15	Reel 150 Image 131  Reel 150 Image 534  Drying Bin, etc. N2SW4NW4 Sec 26, T10N, R6E  Vol 285 Mortgages on page 558. Lot 53 First Addar-Low Acres in NE4SE4 & SW4SE4 Sec 31-10-6  Reel 152 Image 206  Lot 14 & N2 Lot 13 Blk 27  Orig. Plat Vil.Spring Green  Pt. Lot 1 Blk 1 Vil. Lime Ridge  E2NE4 & pt. NE4SE4, Sec. 27, T10N, R3E.  Lester Plastic Injection Machine on R.E.  Vol. 3 Cert. Surv. Page 737  Reel 153 Image 390  Pt. SW4SW4 Sec 21, T13N, R6E  Land Contr. Int. W2NW4; SE4NW4 Sec 11, T13N, R21 pt. N2SE4 Sec. 3-13-2. Reel 106 Image 848,etc.  pt. lots 5 & 6 blk 11 Vil. Spring Green  Reel 154 Image 704  Lots 45 thru 50 Second Add. St. Clare Acres Sul City Baraboo & Pt. SW4NE4 Sec 36, T12N, R6E, Lot 3, pt. lot 2 Blk. 8 Orig. Plat, Vill. West Baraboo form. Lyons.  Lot 38 Plat of Summer Oak Coves in Gov. Lot 6 Sec. 17, T10N, R7E, Tn. Merrimac
DL MORTGAGE CORPORATION, INDSCHI, INC.  NSILCO CORPORATION, DL MORTGAGE CORPORATION, DL MORTGAGE CORPORATION ING LUMBER COMPANY, OWN OF IRONTON RAEMER & SONS, INC. IBERIS INTERNATIONAL IDL MORTGAGE CORPORATIONAL IDL MORTGAGE CORPORATIONAL ING LUMBER & SONS, INC. INC. INC. INC. INC. INC. INC. INC.	FINANCIAL CORP FINANCIAL CORP Ptff.  ION INC.  EDWARD CO., Etal FION COURT ION Etal EVAL EVAL EVAL EVAL EVAL EVAL EVAL EVAL	al .	Daryl C Ruhland, etux  United Mortgage Corporati The First National Bank of Saint Paul Commodity Credit Corp. Sauk County ASCS  Russell K. Ott, etal Dfdt.  United Mortgages Corp.  Joseph W. King Art Templin, etux  Marlyn Heiser  Westinghouse Credit Corp. United Mortgage Corporation Bank of Wis. Dells  Theodore Good, Est.  Bank of Spring Green  United Mortgage Corporation Myron Martiny, etal Baraboo Federal Savings and Loan Association  Darwin J. Nelson, etux  City of Reedsburg, etal	437595 W Deed	1980 Mar 1980 Apr 1980 Apr 1980 Apr 1980 Apr 1980 Apr 1980 Apr 1980 Apr 1980 Jule 1980 Jule 1980 Jule 1980 Jule 1980 Jule 1980 Jule 1980 Jule 1980 Aug 1980	14 24 10 11 25 30 6 13 12 12 12 18 8 1 18 20 10	9:00 11:15 9:25 2:10 10:4 8:30 8:45 2:15 8:30 8:30 8:30 8:30 11:1 2:00 1:20 2:10 8:00	AM AM PM AM AM AM PM AM AM PM AM AM PM AM AM AM AM AM AM AM AM AM AM AM AM AM	150 655 1515 1537 FILE 5 31 529 159 159 159 159 159 159 159 159 159 15	Reel 150 Image 131  Reel 150 Image 534  Drying Bin, etc. N2SW1NW1 Sec 26, TION, R6E  Vol 285 Mortgages on page 558. Lot 53 First Addra-Low Acres in NE4SE4 SW4SE4 Sec 31-10-6  Reel 152 Image 206  Lot 14 & N2 Lot 13 Blk 27  Orig. Plat Vil.Spring Green  Pt. Lot 1 Blk 1 Vil. Lime Ridge  E2NE4 & pt. NE4SE4, Sec. 27, TION, R3E.  Lester Plastic Injection Machine on R.E.  Vol. 3 Cert. Surv. Page 737  Reel 153 Image 390  Pt. SW4SW4 Sec 21, T13N, R6E  Land Contr. Int. W2NW4; SE4NW4 Sec 11, T13N, R2: pt. N2SE4 Sec. 3-13-2. Reel 106 Image 848,etc.  pt. lots 5 & 6 blk 11 Vil. Spring Green  Reel 154 Image 704  Lots 45 thru 50 Second Add. St. Clare Acres Sul City Baraboo & Pt. SW4NE4 Sec 36, T12N, R6E,  Lot 3, pt. lot 2 Blk. 8 Orig. Plat, Vill. West Baraboo form. Lyons.  Lot 38 Plat of Summer Oak Coves in Gov. Lot 6  Sec. 17, T1ON, R7E, Tn. Merrimac  See Record.
DL MORTGAGE CORPORATION, INDSCHI, INC.  NSILCO CORPORATION, DL MORTGAGE CORPORATION, ING LUMBER COMPANY, OWN OF IRONTON RAEMER & SONS, INC IBERIS INTERNATIONAL IDL MORTGAGE CORPORATIONAL IDL MORTGAGE CORPORATIONAL OHNSON O'MALLEY, INC UNEAU COUNTY CIRCUIT AM ENTERPRISES, Etal DL MORTGAGE CORPORATIONAL OHNSON O'MALLEY, INC CRIEGL PARTNERSHIP, JOHNSON CONTRACTING	FINANCIAL CORP FINANCIAL CORP Ptff.  ION INC.  EDWARD CO., Etal FION COURT ION Etal EVAL EVAL EVAL EVAL EVAL EVAL EVAL EVAL	al .	Daryl C Ruhland, etux  United Mortgage Corporati The First National Bank of Saint Paul Commodity Credit Corp. Sauk County ASCS  Russell K. Ott, etal Dfdt.  United Mortgages Corp.  Joseph W. King Art Templin, etux  Marlyn Heiser  Westinghouse Credit Corp. United Mortgage Corporation Bank of Wis. Dells  Theodore Good, Est.  Bank of Spring Green  United Mortgage Corporation Myron Martiny, etal Baraboo Federal Savings and Ioan Association Darwin J. Nelson, etux	437595 W Deed	1980 Mar 1980 Apr 1980 Apr 1980 Apr 1980 Apr 1980 Apr 1980 Apr 1980 Apr 1980 July 1980 July 1980 July 1980 Aug 1980	14 10 11 25 30 6 13 12 12 18 8 1 18 20 10	9:00 11:15 9:25 2:10 10:4 8:30 8:45 2:15 8:30 8:30 8:30 11:1 2:00 1:20 2:10	AM AM PM AM AM AM PM AM AM PM AM AM PM AM AM AM AM AM AM AM AM AM AM AM AM AM	150 659 1515 1537 FILED 1529 1529 1539 1541 153 1547 1547 1547 1547 1547 1547 1547 1547	Reel 151 Image 131  Reel 150 Image 534  Drying Bin, etc. N2SW1NW1 Sec 26, TION, R6E  Vol 285 Mortgages on page 558. Lot 53 First Ad  Har-Low Acres in NE1SE1 SW1SE1 Sec 31-10-6  Reel 152 Image 206  Lot 14 & N2 Lot 13 Blk 27  Orig. Plat Vil.Spring Green  Pt. Lot 1 Blk 1 Vil. Lime Ridge  E2NE4 & pt. NE1SE4, Sec. 27, TION, R3E.  Lester Plastic Injection Machine on R.E.  Vol. 3 Cert. Surv. Page 737  Reel 153 Image 390  Pt. SW1SW1 Sec 21, T13N, R6E  Land Contr. Int. W2NW1; SE1NW4 Sec 11, T13N, R2: pt. N2SE4 Sec. 3-13-2. Reel 106 Image 848,etc.  pt. lots 5 & 6 blk 11 Vil. Spring Green  Reel 154 Image 704  Lots 45 thru 50 Second Add. St. Clare Acres Su City Baraboo & Pt. SW1NE1 Sec 36, T12N, R6E,  Lot 3, pt. lot 2 Blk. 8 Orig. Plat, Vill. West Baraboo form. Lyons.  Lot 38 Plat of Summer Oak Coves in Gov. Lot 6 Sec. 17, TlON, R7E, Tn. Merrimac  See Record.  Lot 7, pt. lot 8 Blk. 20 Orig. Plat City Reeds

LOCATE	NAME BY	REFERENCE	TO	KEYTABLE	IN	FRONT	OF THIS	SECTION.

	ANTOD					~-	DECEE=	, I	1	
G F SURNAME	GIVEN NAMES	GIVEN NAMES L TO Z	GRANTEE	1. NO. OF INSTRUMENT 2. KIND OF INSTRUMENT	MONTH	OF F	RECEPTIO HOUR	PART OF DAY	1. BOOK 2. PAGE	DESCRIPTION OF LANDS
SORRAME	аток	L TO Z		100056	7.090			OF DAY		All business agains at Tat 7 at late 9 0
COCH'S TRUE VALUE HA	DWARE, LTD.		_Farmers & Merchants Bank_	109256 Fin.St.		10	8:30	_AM	Filed	All business assets, etc. Lot 7, pt. lots 8,9, 10 Blk. 20 Orig. Plat City Reedsburg.
RONTON, TOWN_OF		мыционального для элемерального при элемеральный при при элемеральный при	Town of Ironton	440908 Reloc.Order	1980 Sep.	10	11:50	AM	156 108	Land in Sec. 4, Tl2N, R3E See Record.
KL, INC.			Joseph D. Wankerl, etux	440947 Mortgage	1980 Sep	11	1:45	PM	156 168	Lots 5 & 6 Pt. 7 Blk 7 Orig. Plat Vil. Plain
RONTON, TOWN OF			Town of Ironton	441060 Relocation	1980 Sep	17	1:30	PM	156 319	land in sec. 4, Tl2N, R3E, Tn. Ironton
IDL MORTGAGE CORPORA	TTON	er an ann ann ann ann an an an an an ann an a	United Mortgage Corporation	441076	1980		11:00		156 347	Reel 156, Image 343.
IDL MORTGAGE CORPORA			United Mortgage Corporation	441415	1980		10:45	!	156 851	Reel 156, Image 847.
IDL_MORTGAGE_CORPORAT			Inited Mortgage Corporation	441655	1980		11:40		157	Reel 157, Image 355.
JUNEAU_COUNTY_CIRCUI			Philip A. Walsh, Est.	Asgmt.Mtg. 442051 Dom.Ltrs.	1980		8:30		157	Domiciliary Letters
			The First National	442324	1980				158	
CNUTSON_MORTGAGE_AND	·	Pltf.	Bank of Saint Paul defdts.	Asgmt.Mtg. 442358	1980		3:50		575 5 317	Reel 128, Image 286.
KNUTSON MORTGAGE AND			Dennis J. Jackson, etal,/	Lis Pens 442753	1980		11:50		159	Pt. SWHNEH, Sec. 2, Tlln, R6E.
OL_MORTGAGE_CORPORAT		e man ha cumma cur mar mhòr-lamha ceolareach shi thib thib the commandanta.	Jnited Mortgage Corporation	442860	1980				159	Reel 159 Image 325 Lot 23 Sunrise Shore Plat Frac. Lot 3 SW4SW4 S
OWA COUNTY CIRCUIT C	OURT		Rudi_Hallada_Estate	Fin.Jdgmt.	Dec.	23	8:30	AM	491	36-11-7 & frac. lot 5 Sec. 1-10-7 Tn. Merrimac
t	THE INTERMEDIAN ASSETS OF THE PROPERTY OF THE	e norman no tel rillation (a britalistico nel el leve ne ne re		· · · · · · · · · · · · · · · · · · ·	And stream have our communications of					
					HERVARIA AND AND AND A AND A				-	
	nummonoganiya sa arranganan wa a a a a a a a a a a a a a a a a						-			
	ANNINGSTON IN ANNINGSTON INCOME. N. SECT. AND TO SEC. AND TO SEC.								- ,	
	NOV ON THEIR PROPERTY OF THE BEST OF THE PARTY OF THE BEST OF THE	om e man novo nos monantos nas nov. Na statummaticonologico el mol m		I STORY OF THE STATE OF THE STA	and a ser one many deposits of the second					
,	,									
		TO THE RESIDENCE AND ADMINISTRATION AND AND A SECOND PROPERTY.								
		and to the Lander Lander Landers Landers Landers Landers to								
Annual of the second of the se	THE SEL STREETS COMMUNICATION TO COMMUNICATION AS A	madem (1988) (1987) (1987) (1987) (1987) (1987) (1987) (1987) (1987) (1987) (1987) (1987) (1987) (1987) (1987)	THE REP. IN CO., Continued and the second of land administration, and desired to the second of the s	. Mile till 111 (* ) att stildhon mer abbiterioristisses sin (	b actions and the second second					
er vellus di I desilud I desilud allebilide. I finad men si ari mang minostatu i katol dinay <sub>I del</sub> katol <sub>er</sub> , <sub>I d</sub> , <sub>I d</sub> , <sub>I d</sub> , <sub>I d</sub> , <sub>I d</sub> , <sub>I d</sub> , <sub>I d</sub> , <sub>I d</sub> , <sub>I d</sub> , <sub>I d</sub> , <sub>I d</sub> , <sub>I d</sub> , <sub>I d</sub> , <sub>I d</sub> , <sub>I d</sub> , <sub>I d</sub> , <sub>I d</sub> , <sub>I d</sub> , <sub>I d</sub> , <sub>I d</sub> , <sub>I d</sub> , <sub>I d</sub> , <sub>I d</sub> , <sub>I d</sub> , <sub>I d</sub> , <sub>I d</sub> , <sub>I d</sub> , <sub>I d</sub> , <sub>I d</sub> , <sub>I d</sub> , <sub>I d</sub> , <sub>I d</sub> , <sub>I d</sub> , <sub>I d</sub> , <sub>I d</sub> , <sub>I d</sub> , <sub>I d</sub> , <sub>I d</sub> , <sub>I d</sub> , <sub>I d</sub> , <sub>I d</sub> , <sub>I d</sub> , <sub>I d</sub> , <sub>I d</sub> , <sub>I d</sub> , <sub>I d</sub> , <sub>I d</sub> , <sub>I d</sub> , <sub>I d</sub> , <sub>I d</sub> , <sub>I d</sub> , <sub>I d</sub> , <sub>I d</sub> , <sub>I d</sub> , <sub>I d</sub> , <sub>I d</sub> , <sub>I d</sub> , <sub>I d</sub> , <sub>I d</sub> , <sub>I d</sub> , <sub>I d</sub> , <sub>I d</sub> , <sub>I d</sub> , <sub>I d</sub> , <sub>I d</sub> , <sub>I d</sub> , <sub>I d</sub> , <sub>I d</sub> , <sub>I d</sub> , <sub>I d</sub> , <sub>I d</sub> , <sub>I d</sub> , <sub>I d</sub> , <sub>I d</sub> , <sub>I d</sub> , <sub>I d</sub> , <sub>I d</sub> , <sub>I d</sub> , <sub>I d</sub> , <sub>I d</sub> , <sub>I d</sub> , <sub>I d</sub> , <sub>I d</sub> , <sub>I d</sub> , <sub>I d</sub> , <sub>I d</sub> , <sub>I d</sub> , <sub>I d</sub> , <sub>I d</sub> , <sub>I d</sub> , <sub>I d</sub> , <sub>I d</sub> , <sub>I d</sub> , <sub>I d</sub> , <sub>I d</sub> , <sub>I d</sub> , <sub>I d</sub> , <sub>I d</sub> , <sub>I d</sub> , <sub>I d</sub> , <sub>I d</sub> , <sub>I d</sub> , <sub>I d</sub> , <sub>I d</sub> , <sub>I d</sub> , <sub>I d</sub> , <sub>I d</sub> , <sub>I d</sub> , <sub>I d</sub> , <sub>I d</sub> , <sub>I d</sub> , <sub>I d</sub> , <sub>I d</sub> , <sub>I d</sub> , <sub>I d</sub> , <sub>I d</sub> , <sub>I d</sub> , <sub>I d</sub> , <sub>I d</sub> , <sub>I d</sub> , <sub>I d</sub> , <sub>I d</sub> , <sub>I d</sub> , <sub>I d</sub> , <sub>I d</sub> , <sub>I d</sub> , <sub>I d</sub> , <sub>I d</sub> , <sub>I d</sub> , <sub>I d</sub> , <sub>I d</sub> , <sub>I d</sub> , <sub>I d</sub> , <sub>I d</sub> , <sub>I d</sub> , <sub>I d</sub> , <sub>I d</sub> , <sub>I d</sub> , <sub>I d</sub> , <sub>I d</sub> , <sub>I d</sub> , <sub>I d</sub> , <sub>I d</sub> , <sub>I d</sub> , <sub>I d</sub> , <sub>I d</sub> , <sub>I d</sub> , <sub>I d</sub> , <sub>I d</sub> , <sub>I d</sub> , <sub>I d</sub> , <sub>I d</sub> , <sub>I d</sub> , <sub>I d</sub> , <sub>I d</sub> , <sub>I d</sub> , <sub>I d</sub> , <sub>I d</sub> , <sub>I d</sub> , <sub>I d</sub> , <sub>I d</sub> , <sub>I d</sub> , <sub>I d</sub> , <sub>I d</sub> , <sub>I d</sub> , <sub>I d</sub> , <sub>I d</sub> , <sub>I d</sub> , <sub>I d</sub> , <sub>I d</sub> , <sub>I d</sub> , <sub>I d</sub> , <sub>I d</sub> , <sub>I d</sub> , <sub>I d</sub> , <sub>I d</sub> , <sub>I d</sub> , <sub>I d</sub> , <sub>I d</sub> , <sub>I d</sub> , <sub>I d</sub> , <sub>I d</sub> , <sub>I d</sub> , <sub>I d</sub> , <sub>I d</sub> , <sub>I d</sub> , <sub>I d</sub> , <sub>I d</sub> , <sub>I d</sub> , <sub>I d</sub> , <sub>I d</sub> , <sub>I d</sub> , <sub>I d</sub> , <sub>I d</sub> , <sub>I d</sub> , <sub>I d</sub> , <sub>I d</sub> , <sub>I d</sub> , <sub>I d</sub> , <sub>I d</sub> , <sub>I d</sub> , <sub>I d</sub> , <sub>I d</sub> , <sub>I d</sub> , <sub>I d</sub> , <sub>I d</sub> , <sub>I d</sub> , <sub>I d</sub> , <sub>I d</sub> , <sub>I d</sub> , <sub>I d</sub> , <sub>I d</sub> , <sub>I d</sub> , <sub>I d</sub> , <sub>I d</sub> , <sub>I d</sub> , <sub>I d</sub> , <sub>I d</sub> , <sub>I d</sub> , <sub>I d</sub> , <sub>I d</sub> , <sub>I d</sub> , <sub>I d</sub> , <sub>I d</sub> , <sub>I d</sub> , <sub>I d</sub> , <sub>I d</sub> , <sub>I d</sub> , <sub>I d</sub> , <sub>I d</sub> , <sub>I d</sub> , <sub>I d</sub> , <sub>I d</sub> , <sub>I d</sub> , <sub>I d</sub> , <sub>I d</sub> , <sub>I d</sub> , <sub>I d</sub> , <sub>I d</sub> , <sub>I d</sub> , <sub>I d</sub> , <sub>I d</sub>	, , , sees as any seminated and any or as assets of									
		. A TABLE AND AND AND AND AND AND A TOTAL TOTAL AND AND AND AND AND AND AND AND AND AND								
Introduction to the control of	митори проправодилито ст. с м. м. местення чест т. до мен	,							M	
	tordamen are select and selection and selection and selection and selection and selection.								commonwell to the	
	THE SECURE THE SECURE SHOULD SEE BY SECURE SHOW SHOWING IN A 1981									
	-				·					
	na e e e e e e e e e e e e e e e e e e e								# 000000000 # 000000 # 000000 # 000000 # 000000	
may per second and a second and a second as a second a			-							
,	an					ļ ,				
		, , , , , , , , , , , , , , , , , , ,		Andrewsking and the second sec						
										. , , ,
		to manufacture of the second control of the		e our en commonweals asserting e e e e e e e e e e e e e e e e e e e				, .		
	annum arti on to the time of it is the control of independent and release.			A AND DOOR AND AT ANY AND AND SHAPE SHAPE SHAPES						
			· · · · · · · · · · · · · · · · · · ·						parameter source reads attractive of disks	
			I		,			~	A-11000 A0 1000 A 1 4 4 4 4	
					1 400 Television (1990)				ALLEGORIAN OR OF THE PROPERTY.	
	······································			0 Marie / W Marie / W Marie / W Marie / W Marie / W Marie / W Marie / W Marie / W M Marie				i		
	- Ministrano no montre se se e e e e e e e e e e e e e e e e									
						-				
	renter rente rente tant tare o e com e es a a e estatud tits entrettettatus discount e t				, ,				e nanacommon de d	
				y an are resemply support and analysis of the second secon	I	1	1	ıl		
						ļ				



GRANTOR DATE OF RECEPTION DESCRIPTION OF LANDS GRANTEE GIVEN NAMES GIVEN NAMES 2. PAGE SURNAME KIND OF INSTRUMENT HOUR а то к L TO Z Lot 5, Block "C", Carlyn Addition, Village of Prairie du Sac, (Subject to Easements) 348356 \_327 \_443 1966 LACHMUND LUMBER COMPANY, INC. Linus J. Ganser etux 18 2:00 PM W.Deed Jan. Lots 13,14,15,16,17,18,19,20, & pt: Lot 21, Block .349357... 1966 W.H.Jacob's Subdiv. & Replat, Village Prairie du Sac. Mortgage\_ LEDORCA, INC. Bank\_of\_Prairie\_du\_Sac Apr. 32**9** 27 Lot 3, Block "D", Carlyn Addition to the Village 349375. 1966 LACHMUND LUMBER COMPANY, INC. Henry J. Russell. etal of Prairie du Sac. W.Deed. 11 8:10 AM Apr. 349766 Lis Pen. .1966 House of Embers, Inc. 9 8:30 AM LAKE DELTON, VILLAGE OF, Etal Parcel of Land in Plat of Dells Manor, Vil. Delton. May Baraboo Industrial Volume 214 of Mortgages on Page 138. (Part  $NW_{\frac{1}{4}}^{\frac{1}{4}}NW_{\frac{1}{4}}^{\frac{1}{4}}$  Sec. 2, TllN, R6E.) 349761 234 1966 LUTHERAN MUTUAL LIFE INSURANCE COMPANY Expansion Corp., Etal 8:30 AM Release May 708 (Satisfaction of Timber Sales Contract) 329 349882 1966 8:10 AM LAIRD LUMBER COMPANY, INC. Satn. 16 542 Volume 329 of Deeds on Page 357. Angelo V. Gilonna May ..330 350541 .1966 Parcel of land in the Plat of Dells Manor. .8:30\_lam.! \_480. Village of Lake Delton. LAKE DELTON, COMMISSIONERS FOR VILLAGE OF, Etal House of Embers, Inc. Order\_ June 29 ! 352222 1966 Spring Green. Farmers State Bank, SprGreen Mortgage Oct. 17 AM LIONS CLUB OF SPRING GREEN, WISCONSIN, INC. Part Lots 7 & 8, Block 10 Origianl Plat, Village of 1966 Lake Redstone Development 352432 3:30 PM LAKESHORE DEVELOPMENT CORP. 1 518 Nov. Volume 235 of Mortgages on Page 257. Satn. 352433 1966 333 Assignment of Assignment of Land Contract Nov. 1 3:30 PM Ditto LAKESHORE DEVELOPMENT CORP. As. L. Cont. 284 Volume 322 of Deeds on Page 548. 352434 1966 333 LAKESHORE DEVELOPMENT CORP. Ditto Q.C.Deed 352435 1 3:30 PM Nov. 386 See\_Volume\_322\_of\_Deeds\_on\_Page\_548. Assignment of Assignment of Land Contract. Volume 322 of Deeds on Page 559. 1966 Ditto 1 3:30 PM LAKESHORE DEVELOPMENT CORP. \_287 As. L. Cont. Nov. 352436 1966 \_333° 289 LAKESHORE DEVELOPMENT CORP. Ditto 1 Q:C.LDeedat 3:30 PM Nov. Volume 322 of Deeds on Page 559 352440 333° Vacation of Streets, Alleys & Highways in Town of 1966 LAKE DELTON, VILLAGE OF, By Commissioners Village of Lake Delton Delton & Village of Lake Delton, See Record. Nov. 1 4:30 PM 301 Resolution .237 ...352671 1966 The Baraboo National Ban 721 Blks 4 & 16. Village of Delton formerly Norris LAKESIDE COTTAGES, INC. Mortgage Nov 238 Parcel 1 :SE4 NE4 Sec.15 Pt: NW4 SW4 Sec.14-13-3. 353312 .1967 Lake Redstone 51,2 335 16 9:15 AM Volume 237 of Mortgages on page 577. Pt. Release Jan. 1967 LAKESHORE DEVELOPMENT CORP. Development Corp .353747\_ Nature Conservancy, Inc. AM 265 NW4SW4 Sec. 1 TION R5E; According to Gov't Survey. LEOPOLD MEMORIAL TRUST, ALDO, By Trustees Feb. 20 8:30 W.Deed Lot 5 Block D Carlym Sub., Vil. Prairie du Sac, .336 .43 \_354206\_ 1967 Replat of Blk 6 Jacob's Sub in NWSE 1-9-6. 8:30 AM LACHMUND LUMBER COMPANY, INC. W.Deed Harold A. Bachhuber, etux Apr. Part of alley, being the entire alley runing E & W 354878 1967 337 Village of Lake Delton LAKE DELTON, VILLAGE OF 8:30 AM 119 337 May in Blk 54 Plat of Delton, etc... Resolution 1967 \_354938\_ LAFAYETTE COUNTY, COUNTY COURT Lot 3, Block 4, Village of Sauk City. Art Knuteson, Estate May 23 | 11:30 AM 70 F. Jdt. 337. .355026... 1967 .; W.Deed\_ 29 1:15 PM 159 Pt: SE NE Sec. 3, T12N R6E. John Abbs, etux LAKE DELTON, VILLAGE OF May\_ 338 -356221.-1967 627 See Record LAFAYETTE COUNTY, COUNTY COURT 22 8:30 AM Aug. 1967 Nancy Ann Sardeson, Ptff. Judgment. Part Wa NW Sec. 17; E of the NE Sec. 18, .242. .356871 5 9:10 537 **339** LICHTE, INC. Myrtle M. Clingman AM Mortgage 0ct. T12N, R5E; Lot 2, Block "D", Carlyn Sub-division in the 356929 W.Deed 553 9 9:55 AM LACHMUND LUMBER COMPANY, INC. Wilfred B. Frosch, etux Oct. Village of Prairie du Sac. .356975. 1967 339 Pt: Wa Nwa Sec. 17: Ela NEla Sec. 18, Tl2" R5E LICHTE, INC. <u>Myrtle Clingman</u> Lease 35**7**556 586 243 1967 Volume 210 of Mortgages on Page 262. Part Lots 27 LUTHERAN MUTUAL LIFE INSURANCE COMPANY Thomas F. James, etux Release 20 9:30 AM . 376. Nov. & 26, Hyers Add.; Pt SWNE 36-12-6; All City Baraboo. Alley bordered on W by E 80 ft of Lots 5,6,7, & 8 \_358684. 1968 \_342. Blk 45, Village of Lake Delton & on East by Lots 3&4. \_181 LAKE DELTON, VILLAGE OF Village of Lake Delton Resolution Feb. 23 10:15 AM Pt: Durkee St. lying between water's edge of L.Delton 358772\_ 1968 31,2 line from SWcor Blk 20 to NW cor Blk 21Vil of Delto 1 9:00 AM Resolution Mar. 262 Village of Lake Delton LAKE DELTON, VILLAGE Alley bordered on W by E 80 ft lots 5,6,7 & 8 Blk 45 3587.71\_\_ 11968 342 Vil. of Lake Delton & on E by Lots 3 & 4.

Lot 10, Eagle Add. to Lake Redstone Sub., being a Resolution Mar Village of Lake Delton 9:00 AM 260 LAKE DELTON, VILLAGE 1968 360038 LAKESHORE DEVELOPMENT CORP. Donald F. Reiss 4 3:55 PM 706 part of SW4 NW4 NW4 SW4 Sec. 13, Tl3N, R3E; Q.C.Deed June 1968 343 Lot 11, Eagle Add. to Lake Redstone Sub., being a 360039 LAKESHORE DEVELOPMENT CORP. Donald F. Reiss, etux part of SW4 NW4 NW4 SW4 Sec. 13, Tl3N, R3E; Part NWSW, SWSW, SESW, Sec. 24 Part NWW, Sec. 25 4 PM Q.C.Deed June 707 1968 344 85 360144 Deed LAKESHORE DEVELOPMENT CORP., Etal Sauk County June 11 10:30 AM SESE Sec. 23, Tl3N, R3E, etc.... ~1968° 246 360225 June 17 9:15 AM Satn. 182 Volume 237 of Mortgages on Page 577 LAKESHORE DEVELOPMENT CORP. Lake Redstone Dev. Corp. 344 153 344 154 Volume 333 of Deeds on Page 394. 360226 1968 Asgmt.L.Cont. June 17 9:15 AM 1968 LAKESHORE DEVELOPMENT CORP. Lake Redstone Dev. Corp. Volume 322 of Deeds on Page 548. 360227 Q.C.Deed 1968 June 17 9:15 AM LAKESHORE DEVELOPMENT CORP. Lake Redstone Dey. Corp. SE' W & SW NE Sec. 7, T13, RLE; 1968 360683 dfdts. Edward Grosshans, etux July 12 4:00 PM Lis Pend. 221 Part NE Sw Sec. 10, Tl2N, RGE, etc... LAKE DELTON, VILLAGE OF, Etal, Ptffs. S 361076 1968 Aug, 345 Pt: NE SW Sec. 10, T12N R6E.
Lots 1 & 2 Blk. 1 Mackey&s Second Add-Reedsburg etc LAKE DELTON, VILLAGE OF, Etal 154 Edward Grosshans, etal 8:00 AM 361288 247 of Reedsburg St. John's Lutheran Church Aug. 16 11:30 AM Release LUTHERAN MUTUAL LIFE INSURANCE COMPANY Volume 206 of Mortgages on Page 245. 271 .361752. 1968 ..345.... acre for school in SW cor Frac.Lot #7 Sec.23-12-7. (First Refusal Right to Purchase)
Part Name Sec. 4, Tl2N, R7E; Town Fairfield -731 346 520 Kenneth Lawrence, etux LOWER NARROWS COMMUNITY CLUB, By Trustees Q.C.Deed Sept. 1968 11 11:30 AM Russell E. Van Hoosen, etux Refusal Oct. 11 11:50 M LOUIS ROLLIN HEAD FOUNDATION, INC. SE4SE4 E 8.45 acres of Part Lot 3 lying S of hwy. All Lot 4 lying S of hwy. All Sec. 33, Tl3N, R7E 346 525 362383 1968 J. Reed Coleman LOUIS ROLLIN HEAD FOUNDATION, INC. Oct. 11 | 11:50 AM Refusal 362384 1968 346 529 Refusal Oct. 11 11:50 AM Part SESW; SWSE; SESE All Sec. 34, Tl3N, R7E;etc.. LOUIS ROLLIN HEAD FOUNDATION, INC. Franklin W. Terbilcox, 346 534 1968 362385 Part No SW4 & Lots 1 & 2; All Sec. 33-13-7; LOUIS ROLLIN HEAD FOUNDATION, INC. Charles Anchor, etuk 11 11:50 AM Refusal Oct. XXXXXXXXX XXXX X1X0X6X6X XXXXX I ventek ninek ninek nin ini depoeda kalenderin iseke kalenderin ise OX XDCXXXXXXXXXX .362799. 1968 249 LA VALLE TELEPHONE COOPERATIVE United States of America 60 347 upp. Mt.g. 363391 Nov. Land in Richland County - See Record Resolution for Vacating: Part of Parkway Drive in 1968 the Plat of Dells Manor, Vil. Lake Delton, Lots 1,2,3, Blk 40, Orig. Plat; Pt Lot 5 Blk 40, LAKE DELTON, VILLAGE OF Village of Lake Delton Resolution Dec. 20 8:30 AM 732 363514 348 1969 LACHMUND LUMBER COMPANY, INC. William N. Thompson 6 8:30 AM Orig. Plat Vil. Sauk City; ETC..... 105 W.Deed Jan.

** Wheterauser		LOCATE NAME BY R	EFERENCE TO KEYTAE	GENERAL BLE IN FRONT OF THIS SECTION.			want takamaa			en yaanuumaa, neel aya cha sah iiga sahasa	
	FAULTLESS RECORD INDEX	GRANTOR				DATE	E OF R	ECEPTIO	N I		H. C. WILLER CO., MILWAUKEE Y-88384
	SURNAME	GIVEN NAMES A TO K	GIVEN NAMES L TO Z	GRANTEE	1. NO. OF INSTRUMENT 2. KIND OF INSTRUMENT	монтн	DAY	HOUR	PART OF DAY	1. BOOK 2. PAGE	DESCRIPTION OF LANDS
	LAKE DELTON, VILLAGE			Melvin H. Flath, etal.			8.	_8:30		348	Land in SW NEW Sec. 16, 113N R6E, etc. That portion of Yellow Thunder Lane lying West of
<b> </b>   .	LAKE DELTON, VILLAGE	OF		.Village of Lake Delton	Resolution 364091	Jan. 1969		11:45	AM	160 <b>5</b>	the W line of U.S.H.12 & E line of Parkway Drive.
	LAKE DELTON, VILLAGE	Transfer and T is the same of a very limit a fer and stay. I make under a	The state of the s	Warren Trager, etux	Lis. Pen.		27	10:10	AA O	. 223 348	Pt SWSW SESW Sec. 15; Pt NWNW Sec. 22; Tl2N R6E; An Easement through lands in the SW1/4 NE1/4 & the SE1/4
	LAKE DELTON, VILLAGE			Melvin H. Flath, etal Ar Lake Redstone Development	end.Award	Mar: 1969	3.			650 349	NW <sup>1</sup> z-all Sec. 16, T13N_R6E.
	LAKESHORE DEVELOPMEN	T CORP	·	Corporation	W.Deed 364669	Apr. 1969	10	8:10		408 349	Pt: SE4 NE4 Sec. 23, Tl3N, R3E; Town of LaValle.
l iii	LAVALIE, VIILAGE. OF			LaValle Telephone Coop. In	365168	Apr. 1969	11			350	Vacating a Part of Parkway Drive in Plat of Dells
	LAKE DELTON, VILLAGE			VILLAGE OR LAKE DELTON General Telephone Company		<b>May</b> 1969				350	Manor, Vil. Lake Delton; See Record for Map.
	LUETSCHERS! GREEN AC			of_Wisconsin	Easement365498	May_ 1969	1	_8:30 11:40	1 1	5	
	LAKE DELTON, VILLAGE	The state of the s	tff	Edward Grosshans, etux afd	365946			en accessor pro-		351	Part NE <sup>1</sup> <sub>4</sub> SW <sup>1</sup> <sub>4</sub> Sec. 10, T12N, R6E;
1	LAKE DELTON, VILLAGE			Edward Grosshans, etál·	ward-Damages 366073	1969	1			351	Pt: NF SW, Sec. 10, T12N R6E.  Lots 1,2,3,4, Blk C & Lots 6,7,8,9 & 10, Blk B,
ii	LACHMUND LUMBER COMPA LIBBY, MC NEILL & LI	-	,	Herman Statz, etux .  Bruce L. Elmer, etux .	W.Deed	1969				_190 _253	all in Carlyn Sub, Village of Prairie du Sac.
	LUTHERAN LAND HOLDER			Farmers State Bank of Spring Green	Satn: 367082 Mortgage	11969	i i		1 1	125 253 400	Volume_252_of_Mortgages_on_page_96.  Part NE SW Sec. 7, T8N, RLE;
	manus e e e e e e e e e e e e e e e e e e e				367282		1		-tft		Pt: NW 3 SE 4 Sec. 1, T9N R6E.
ii	LACHMUND LUMBER COMP	The same that the same of the state of the same that the s		Carl Lachmund, etux	W.Deed XXXXXX	1x96x9r				XX2X	
	JUTHERAN MUTUAL LIFE	.1	DANY	Flambeau Industrial Realty	368023	II			1 11		Wolume 23h of Montangan on page 710
l li	LIME RIDGE, VILLAGE		AN I	Corporation Gen. Telephone Co. of Wis.	Release 368219 Esmt	1969 Dec.	11	8 <b>:</b> 30	AM	353 684	Volume 234 of Mortgages on page 710.  Part Lot 54, Assessors Plat, Vil. Lime Ridge
	LIME RIDGE, VILLAGE	0		Gen. Telephone Co. of Wis.	368229	1969 Dec.	I			353	Lot 68, Ass. Plat, Lot 23, Ass. Plat, Vil. L. Ridge
	LA VALLE SPORTSMENS	4	The state of the s	State_Bank_of_Cazenovia	369321	1970				255	lying S & W of State Trnk Hwy 33 th Pt:SW Sw Sec. 15 & NW Nw Sec. 22. all Tl3N R3E/
- ii	LANE VIEW POULTRY FA		r wada ayara halada akunda halan sakunda ayan sakun ayan sayi dalar a Afrika	McMillen Feeder Finance, I	nc.Fin.St.	Apr.	23	8:30	ΑŅ		7,000 DeKalb Pullets now located or to be located on the Harvey Pohlman farm Sec. 28 Town of Reedsburg.
	LOGANVILLE, VILLAGE			Donald Stevens, etux	369788 W. Deed	1970 Apr.	23			355	Pt: Lot 6, Block 7 Original Plat of Village of Loganville.
	LAKE DELTON, VILLAGE	, ,7.	OARD OF	Henry L. Rensberger, etal	l 36989 <b>7</b> I	1970	1 1		1 - 1	5 !	Part of 10 foot alley in Blk 10 Dells Manor Unit #1, bounded on N by Lots 1-4 & on S by Dots 25-28.
	LOGANVILLE, VILLAGE	OF.		Donald Stevens, etux	370341; W.Deed	1970 May	29			356 473	Pt:Lot_6, Blk_7, Orig Plat Village_of Loganville
	LAABS & ASSOCIATES			Henry L. Rensberger, etux	370568 Mortgage	1970 June	12	,		256 287	Lots 1,2,3,4,5,6, & 7, Blk 9 Dells Manor Unit 1 Vil. of Lake Delton; & Lots 1,2,3,4,5,6,25,26,27,& 28 Bk 10,etc.
	LAABS & ASSOCIATES			Smith Realty Co., Inc.	370573 Mortgage	1970 June	15		1 1	256	Lots 1 thru 7 Blk 9 Dells Manor Unit No.1 Vil. Delton; Lots 1 thru 6, 25 thru 28 Blk 10 Dells Manor, Vil. Delton, etc.
	LINCOLN STATE BANK		20 21 22 10 20 21 1 1 20 20 21 21 20 20 21 21 20 20 20 20 20 20 20 20 20 20 20 20 20	Harold A. Platt, etux.	370735 Satn.	1970 J <sup>U</sup> ne	29	8:30	AM	256 400	Volume 92 of Mortgages on page 641.
	LAKE DELTON, VILLÅGE	OF, Etal	· · · · · · · · · · · · · · · · · · ·	Warren Trager, etux	Amend.Award		15	.8:45.	AM.	320_	(to correct description) Pt: SW4 SW4 & SE4 SW4 Sec. 15-12-6; etc. Amended Award of Damages See Vol 349 Deeds, page 163
1	OGGING CAMP, INC.	an markini mandandar a sasa mana na mananda jajananyah sasa sasa		Triad_Development_Co.,_Ir	371118 c.Int.L.Cont	July.	23	.8:30	ΑМ	421	A Parcel of land located in the NW14 NW14, NE14 NW14.  Sec. 9, T13N, R6E, Town of Delton.
	LAKE DELTON, VILLAGE	OF	and the second s		371333 Resolution	Aug.	10	8:30	М	357 619	Pt: 10 ft alley Blk 10 Dells Manor Unit #1 bounded on N by Lots 1 thru 4 & on S by Lots 25 thru 28.
	LAKE DELTON, VILLAGE	OF, Etal, Pt	ffs.	dfdts. Clifford K. Genge, etux/	371498 Lis Pens. 38918	1970 Augl 1970	18	10:45	AM		Pt: NW SE Sec. 10, T12N, R6E.
,	LANE VIEW POULTRY FA	ŖM	a nomina in the factor in the second of the second second of the second second of the second second of the second second of the second second of the second second of the second second of the second second of the second second of the second second of the second second of the second second of the second second of the second second of the second second of the second	McMillen Feeder Finance, In	5. Fin.St. 372486	0ct. 1970	12	_ 8:30	AM	. 1.11.00	7,000 DeKalb Pullets on Harvey Pohlman farm Sec.28 Tn. Reedsburg (See personal property file)
	lake delton, village	OF, Etal		Clifford K. Genge, etal		s Oct.		11:35	.AM	359 94 81610	Pt: NW SE Sec. 10, T12N, R6E.
2	LOONAKK ROOLKANKAKAKAKAK	XXXXX XXXXXXXXX	a na agair na a saon ka	Rentahx Caxxexx PaxXI McMillen Feeder Finance, Ir	C. J. J. J. S	1971	1 1		1 11	KKKXX	NXXXXXXXXXXXXXXXXXXXXXXXXXXXXXXXXXXXXX
1	LANE <u>VIEW POULTRY</u> FAR			Ft. Wayne, Indiana	Fin.St.	Mar. 1971	15		AM		of Harvey Pohlman in Sec.28, The of Reedsburg.  Filed in Vault: Description of Bulkhead Line at beach
	LAVALLE, TOWN BOARD	OF THE TOWN (	<b>F</b>	ake Redstone County Park	Ordinance 375521	Mar. 1971		·8 <b>:</b> 30	AM		rea: located in the Swa Sec. 24, Tl3N, R3E.  Lot 6 and N 15 feet of Lot 7 Block 1 Mackeys
	LEM-RON ENTERPRISES,	INC.	The second second second section is second to the second section of the second section (second	rarmers & Merchants Bank St. John's Evangelical	Mortgage	June 1971	. 8	1:30		196 261	fourth addition City of Reedsburg.  Pt:NW-SW: Sec. 36-12-6: No Lots 5 & 6. Blk. ): Se V. 196 P. 78
1	JUTHERAN MUTUAL LIFE	1		Lutheran Congregation, Barab	oo Release 376012	June 1971	29			261	Lots 5 & 6, Bik. 4; Lots 3 & 4 Bik. 4 all Peck's Add. City of Baraboo.
· · · · · · · · · · · · · · · · · · ·	LEM-RON ENTERPRISES	The state of the s	AND AND AND AND A SECOND AND A SECOND ASSESSMENT OF	Farmers & Terchants Bank	Mortgage	July 1971	6	1:55_1	1 1	564 · 261 ·	Lot 4, Blk. 5, Clark's Add. City of Reedsburg.
	LA VALLE SPORTSMEN			State Bank_of_Cazenovia	Mortgage 376243	July 1971	13	8:30	1 1	363	Pt: SW4 SW4 Sec. 15 & NW4 NW4 Sec.22 all T13N R3E.
	LACHMUND LUMBER AND		•	Village of Sauk City	Q.C.Deed XXXXXXXX	July 100001				X2XXXX	S h ft off ot 2 Blk 39 Orig Plat, Village of Sauk City.
	AMAXXXXIIXX KAMXXX MXXX LAKE DELTON, VILLAGE		ELECTRIC PORT OF ALL PROPERTY AND ADMINISTRATION OF	Village of Lake Delton	. 37 <b>7</b> 302	1971	1 1	-	1 1	364	That pt. 20' alley Blk 40, Vil of Lake Delton bounded on
	to a service of the s		ma =0 N2		Res.Vacation	1971	li			364	N by Lots 1 thru 6 & S by Lots 7 thru 20. Pt: Lot 7, Pt: Lot 8, Block 10, Original Plat,
	i	-		rgerald C. Kempthorne, M.D.	377840	1971	1 1			364	Pt: Lot 7, Pt: Lot 8, Block 10, Original Plat,
	,	CICLERY WISCON	THE e THE	Gerald C. Kempthorne	377895	0ct. 1971	1 1		1 1	263	Village of Spring Green.  Lot 7 School View Subdivision Village of Sauk City
1	LITE BUILDING, INC. LOUIS ROLLIN HEAD FO	UNDATTON TNC	тне	Farmers & Citizens Bank George A. Evans, etal.	Mortgage 378499 RightRefusal	1971			1 1	365	being Pt: Wars SEaswa Sec. 1-9-6.  Town of Spring Green.
	LA CROSSE. COUNTY. COU	• •			378574	1971	1 1			365	SIS SEIN SWIN, SIS SWIN SEIN, SIS SEINSEIN; all Sec. 31, T9N RIE
	With the second	The second secon		statestate	Lors.Test	140V•	1.12	エエキひり	AM	>41	responsible to the record of t

DO LOCATE NAME BY REFERENCE TO KEYTABLE IN FRONT OF THIS SECTION.

	FAULTLESS RECORD INDEX										H. C. MILLER CO., MILWAUKEE Y-88757.
·	1	RANTOR  GIVEN NAMES A TO K	GIVEN NAMES L TO Z	GRANTEE .	1. NO. OF INSTRUMENT 2. KIND OF INSTRUMENT	1		HOUR	∥	1. BOOK 2. PAGE	DESCRIPTION OF LANDS
	LAURA DRIVE BUILDING	CORPORATION		Herbert Turek, etux	378905 W.Deed	1971 Dec. 1971	6	3:25	PM	366 105 366	Lot 34 Kingfisher Add Lake Redstone Sub.  NW4SW4 Sec.5; Ez SW4 Sec.5 w/except. SE4 Sec.6
	LIBERTY SAVINGS & LOA	N ASSOCIATION	- , -	Vincent Schank, etux	1 II		17 3	3:20	M	296 296 366	all Tl3N R6E
	LAFAYETTE COUNTY, COU	NTY COURT		Robert G. Howery Estate	379268 Final Jdgmt. 379338		3d	8:30	AM		½ jt int in Pt: SW¼ NW¼ Sec. 8, TlON R7E, etc.
	LAKE CITY BANK, MADIS	ON , WISCONSI		Horizons Enterprise, Inc.	Satznace	Jan.	5 1	12:115	PM	168	Volume 263 of Mortgages on page 58 Village Lake Delto
	IAKE DELTON, VILLAGE	OF, Condemnor		George Kowal, etal, Condemne	379715_	1972		- 1		367	Pt: SElsWa Sec. 9, Tl3N, R6E west of USH 12/
	LAKE DELTON, VILLAGE		•	Village of Lake Delton		Feb. 1972		- 1	- 11	42 367	Pt:Alley running E & W Blk 61 Orig Plat Vil. LakeDeltor Terrace Street between Blks 2 and 18 Plat of
	LAKE DELTON, VILLAGE			Village of Lake Delton	Easement 380268	Feb.				368	Village of Delton, now Village of Lake Delton burg.
*	LUTHERAN_BROTHERHOOD  LAKE DELLONA, INC.	,		Janet L. Hanusa The Reedsburg Bank	W.Deed 380741	Mar. 20		- 1		266	E 5" W 1' E's Lot 10 Blk 12 Orig Plat City of Reeds  E'sE'4 & NW SE'4 Sec. 25, Tl3N, R5E, Tn Dellona.
	LOGGING CAMP, INC.			Bank of Wisconsin Dells	Mortgage 380874 Mortgage	Apr. 2 1972 Apr. 2	- 1	- 1	_	266_	Pt: NEWWASEA Sec. 25, T13N, R5E, Th Dellona. Pt: NEWWASEA Sec. 9, T13N, R6E; Pt: NEWWASec. 9 T13N. R6E. Town of Delton.
	LENA STATE BANK, ILL	NOIS		David R. Gray, etal	381269 Release	1972 May 15		12:45	1.	267	Volume 265 on page 35. Lot 49, Plat of Pineland, North Lake Add. Tn. Spring Green, Pt: SW 8-8-3
	LUNDE IMPLEMENT COMPA	, [		Charles A. Starkey, etux	381437 Satn.	1972 May 23	- 1		Ï	267 347	Volume 227 of Mortgages on page 43.
	LITE BUILDING, INC.			Gerhard_Ballweg	381866 W.Deed	1972 June 13	1			369 181	(Being_Pt:_W2 E2 SE4 SW4 Sec. 1-9-6) Lot 7 School View Sub Village of Sauk City
	LITE BUILDING, INC.				y383240	1972 Aug. 1				269	Lot 4 & N 1/3 Lot 3, Blk 7, Turner and Grubb's Add to the Village of Sauk City.
	LAKE DELIONA, INC.		,	The Reedsburg Bank	Mortgage	Aug. 2				479	Els SEla & NWissela Sec. 25, T13N R5E Town of Dellona
	LAABS & ASSOCIATES			Midland National Bank	384433 Mortgage	1972 Sept. 2	29 2	?:15	PM	270 541	NWANE SEC. 36, Tl3N, R7E. T12 N, R7E. Frac. 2 and 3 Sec. 36, Tl3N, R7E.
	LITE BUILDING, INC.			Alan L. Endres, etux	W. Deed	1972 Oct. 21	4 3	12:45	PM	38 II	Lot 4 and N1/3 of Lot 3, Block 7, Turner and Grubb's Addition Vil. Sauk City.  Lots 1,2,3,4,5,6,7 Blk. 9 Dells Manor Unit No.1 &
	LAABS AND ASSOCIATES	5,		Midland National Bank	386276 Mortgage	1972 Dec. 7	21	4:05	PM	4 587 E	Lots 1.2.3.).5.6.25.26.27.28 Blk.10 Dells Manor.etc.
	ia ke delton, viilage			Village of Lake Delton		Jan. 10		- 1		437 373	Application for Vacation of portion of Delavan State between Lot 1, Blk. 57 and Lot 15, Blk. 41, Orign. lat of Village of Lake Delton. Lots 1-7 incl. Blk. 9 Della Manor Unit 1 & Lots 1-6 accl. 25-28 incl. Blk. 10 Della Manor Unit 1, etc.
	LAABS AND ASSOCIATES			Ralph W. Behling	W. Deed 387350	Jan. 1				374	Pt: 10 ft alley as platted in Block 18, Dells
	LAKE DELTON, VILLAGE	OF	-	`	Not. of Pen. 387961	Feb.28	l	3:30		249 P	Manor Unit No. 1, Vil. Lake Delton.  Lot 3. School View Subdivision, Village of Sauk
	LITE BUILDING, INC.	OF		Farmers & Citizens Bank Village of Lake Delton		Apr. 3		11:10 3:50		299	City, being Pt: WhelsElsW Sec. 1-9-6. Portion of Delayan Street located in NE SW Sec. 21 T13N, R6E, Orig. Plat Vil. Lake Delton.
	LAKE DELTON, VILLAGE LAABS AND ASSOCIATE			Jodaro Corporation, etal	389986	1973	İ	8:30	Ĭ.	376	Assigns Vol. 371 of Deeds on page 394.
	LAABS AND ASSOCIATE	, , , , , , , , , , , , , , , , , , , ,		"	Assign. L.C   389987   Assign.L.C.	1973 July	- 1	i		545 376 546	Assigns Vol. 370 of Deeds on page 140.
•	LAABS AND ASSOCIATE			Ervin E. Laabs	389988 Q.C.Deed	1973 July	3	8:30		376 547	Lots 23 and 24, Block 10, Dells Manor Unit No. 1, Town of Delton
	LAABS AND ASSOCIATE		:	Jodaro Corporation, etal	_389989 Q.C. Deed	1973 July				376 548	Undivided ½ int. in: NWHNEH: EZNWH: &SWHNWH Sec. 1 Tl2N, R7E. Frac. 2 & 3 Sec. 36, Tl3N, R7E.
	LITE BUILDING, INC.			James E. Cullen, etux	W. Deed 390148	1973 July :	- 1	- 1	<b>│</b>	376	Lot 3, School View Subdivision, Village of Sauk City, being Pt: W2E2SE4SW4 Sec. 1-9-6.
	LAKE CITY BANK			John C. Robertson, etux	390148 Satn. 390448	1973   July 23   1973				492 276	Volume 250 of Mortgages on pge 74.
	LYMAN SAVINGS & LOAN	ASSOCIATION		Harold D. Hynek, etux	Satn. 390574	Aug. 1973	78	3:30		717 377	Volume 262 of Mortgages on page 279.
	LEM-RON ENTERPRISES	0.7		Harold Frank, etux	Land Contr 390796	1973				233 377	Lot 4, Block 5, Clark's Add. City Reedsburg. Pt. of Black Oak Dr. loc. between Block 3 & 4,
	LAKE DELTON, VILIAGE	OF			Not. of Pend 390809	1973		8:30	.	277	Dells Manor (Unit #1), Vill. of Lake Delton.
•	LAKE DELLONA, INC.	-		The Reedsburg Bank Wisconsin Dells Muck Farms, Inc.	Mortgage 391936 Satn.	Aug 2 1973 Oct.1	3	10:45 8:30	ĺ	278	E <sup>1</sup> <sub>2</sub> SE <sup>1</sup> <sub>4</sub> & NW <sup>1</sup> <sub>4</sub> SE <sup>1</sup> <sub>4</sub> Sec. 25, T13N, R5E, Tn.Dellona.
	LEMAN, WM., INC. LYMAN SAVINGS AND LOA	N ASSN		Harold D Hynek, etal	392106 Satn.	1973 Oct. 2	1	ì	İij	278	Volume 273 of Mortgages on page 576.  Volume 262 of Mortgages on page 279.
	LYMAN SAVINGS AND LOA LUTHERAN MUTUAL LIFE		IPANY	Thomas F. James, etux	392311 Release	1973 Nov.				278 579	Volume 242 of Mortgages on page 642. and Lease Assigned Vol. 340 Page 513.
	LAKE DELTON, VILLAGE			David L. Gasser, etux	392550 Easement	1973 Nov.	15	.		379 168	Perpetual Esmt. for sign: Pt: $NE_{\frac{1}{4}}^{\frac{1}{4}}$ Sec. 28, T13N, R6E, Village of Lake Delton.
	LONGISLAND CITY SAVI			Donald N. Guertin, etux	392789 Rel. Mtg.	1973 Dec.	3	1	МА	279 184	Lot 4 Blk 2 Steelmann's Add. Vil Sauk City, etc. Vol. 219 P. 412; Vol. 224 P. 263.
	LITE BUILDING, INC.			Farmers & Citizens Bank		1973 Dec. 1		- 1	PM	279 308 380	Lot 12, pt. Lot 11, Block 6, Turner & Grubbs
	, LAKE DELTON, VILLAG	E OF.		Village of Lake Delton	393224 Resolution 393405	1974 Jan 2 1974	- 1	3:15	1	380	Pt: Black Oak Drive located between Blk 3 and Blk. 4 Dells Manor (Unit 1) Vil. Lake Delton.
	LAKE SHERWOOD REAL ES	STATE AND BUIL	DING SERVICE,	INC. M&I Peoples Bank	Mortgage 64441		i	10:23		612	Lot 21 Orig. Addn. Christman Mountain Tn. Dellona All inventory, etc all fixtures in bldg. on Lot 6
	LA VALLE MARINE SAL			State Bank of Cazenovia	Fin.St. 394078	Mar. 1974		8:30		280	Block 7, Original Plat Vil. LaValle.
	LA VALLE SPORTSMENS			State Bank of Cazenovia	Mortgage 394273	Mar. 1974				334 381	Pt: $SW_{+}^{1}SW_{+}^{1}$ Sec. 15 & $NW_{+}^{1}NW_{+}^{1}$ Sec. 22, T13N, R3E Lots 25 and 26 Block 19 Dells Manor Unit No. 1
	LAKE DELTON, THE VIL			The Kahler Corporation	W.Deed 394642	Mar. 2		Ì		381	Village of Lake Delton.
	LAKE DELTON, VILLAG			State of Wisconsin General Telephone Company of Wisconsin	Conv.ofRight 394705 Esmt.	1974	4	8:30		381	$NE_{\mu}^{1}SW_{\mu}^{1}$ & $NW_{\mu}^{1}SE_{\mu}^{1}$ Sec. 21, T13N, R6E Pt: $SW_{\mu}^{1}SE_{\mu}^{1}$ Sec. 9, T9N, R5E
	LUETSCHERS GREEN ACR	LINU.		Company of Wisconsin The Reedsburg Bank	394881 Mortgage	1974	-	10:05		281	Ft: $SW_{4}SE_{4}$ Sec. 9, 19N, R5E $E_{2}^{1}SE_{4}^{1}$ & $NW_{4}^{1}SE_{4}^{1}$ Sec. 25, T13N, R5E, Tn. Dellona.
	JIMOWES LING.			TOTAL S LOUIS	vauge						

DO LOCATE NAME BY REFERENCE TO KEYTABLE IN FRONT OF THIS SECTION 40-B FAULTLESS - RECORD-II GRANTOR DATE OF RECEPTION NO. OF INSTRUMENT BOOK DESCRIPTION OF LANDS GRANTEE KIND OF INSTRUMENT GIVEN NAMES L TO Z GIVEN NAMES A TO K монтн HOUR 2. PAGE 395128 8:30 ΑM 44 Pt:  $SW_{\mu}^{1}NW_{\mu}^{1}$  Sec. 8, TlON, R7E LAFAYETTE COUNTY COUNTY COURT Dean Van Matre, Est. Fin. Jdgmt. May 395678 1974 Pt: Lot 79 Plat of Hiawatha at the Dells being Pt Not.Pendend Village of Lake Delton 8:30 AM 498 3 LAKE DELTON, Village of June  $SW_{4}^{\perp}SE_{4}^{\perp}$  Sec. 16, Tl3N, R6E, Vil. Lake Delton. 396086 1974 3:55 PM 141 21 Land in Sanford's Add. Vil. LaValle, -See Record. Village of LaValle acation June LAVALLE, VILLAGE OF 396326 197 383 Restrictive Easement Agreement on Pt: EZNE 8:30 AM 285 Sec. 3, Tl2N, R6E The United States of America Esmt. 3 July LAKE DELTON, VILLAGE OF 383 284 General Telephone 396323 1971 LEUTSCHERS' GREEN ACRES, INC. Pt: WanE Sec. 16. TON R5E. In. Troy Company of Wisconsin 8:30 Esmt. July 383 291 396333 1974 LA VALIE, VILLACE OF Wenz Mihlbauer, etal Pt. Lot 1, Blk. 10, Sanford's Add. 3 10:00 AM Q.C.Deed July 1974 Sept. 397441 5 8:30 AM 340 Lot 1, Blk 2 Camp Idle Wild Tn. Merrimac Pt: Lot 79 in Plat of Hiawatha at the Dells being Cert.Term. Ethel F. Goodman, Estate LA FAYETTE COUNTY COUNTY COURT 384 706 397917 Res. Vac. 2 9:30 AM Village of Lake Delton Oct. LAKE DELTON, VILLAGE OF Pt: SWisEi Sec. 16, Tl3N, R6E, Vil. Lake Delton 385 51 385 398007 Lot 2, Lake Dellona Sub. and Lot 17, Eagle Add. LAKE DELLONA, INC. 8 R. Warren Burns, etux . W.Deed 8:30 AM to Lake Dellona, Town of Dellona. Oct. 398049 1974 LOGANVILLE, THE VILLAGE OF Paul Gluth, etux 98 Pt: NE NE Sec. 17. TllN. R4E, Vil. of Loganville. W. Deed 18:20 0ct 398050 1974 385 Pt:  $NE_{ii}^{1}$   $NE_{ii}^{1}$  Sec.17, TllN, R4E, Vil. of Loganville. 11 8:20 99 385 Clifford Fry, etux... W. Deed AM LOGANVILLE, THE VILLAGE OF Oct. 398051 1974 Pt: NEinEi Sec.17,TllN,R4E, Vil. of Loganville. LOGANVILLE, THE VILLAGE OF Elsie Kruse W. Deed 11 8:20 AM 100 Oct. 1974 398052 385 11 8:20 AM Pt: NEuNEu Sec. 17, TllN, R4E, Vil. of Loganville. LOGANVILLE, THE VILLAGE OF Oct. W. Deed Myrtle Muchow 101 1974 385. 398053 11 8:20 LOGANVILLE, THE VILLAGE OF Edna Roewer W. Deed Oct. AM 102 Pt: NE LNE Sec. 17, TllN, R4E, Vil. of Loganville. 398054 1974 385 11 8:20 LOGANVILLE, THE VILLAGE OF Martha Schlieckau Oct. Pt: NEINE Sec. 17. TIIN, R4E, Vil. of Loganville. 103 W. Deed 398055 385 1974 LOGANVILLE, THE VILLAGE OF Amanda L. Schultz W. Deed 11 8:20 AM 104 Pt: NELNEL Sec. 17, TllN, R4E, Vil. of Loganville. Oct. 398056 385 1974 LOGANVILLE, THE VILLAGE OF Ella Steinhorst 105 Pt:  $NE_{\frac{1}{4}}^{1}NE_{\frac{1}{4}}^{1}$  Sec.17, TllN, R4E, Vil. of Loganville. W. Deed 11 8:20 AM Oct. 284 398537 1974 LAKE DELLONA, INC. 12 8:15 AM EzSE4 & NW4SE4, Sec. 25-13-5, Town of Dellona. The Reedsburg Bank 734 Mortgage Nov. 385 475 398540 1974 LOGANVILLE; THE VILLAGE OF Gilbert Muchow, etux W.Deed 12 8:30 AM Pt. NEWNEW, Sec. 17-11-4, Village Loganville, etc Nov. 398591 385 Lot 5 Plat of Lake Dellona in NEt SEt & SEtSEt 1974 Sec. 25, T13N, R5E, Tn, Dellona Vol. 379 of Deeds on page 168. Pt: NE4SE4 Sec. 28, T13N, R6E Vil. Lake Delton. W. Deed 398648 14 8:30 Nov. LAKE DELLONA, INC. Joseph W. Stecker, etux orr. Esmt. Nov. 18 3:55 PM David L. Gasser, etux LAKE DELTON, VILLAGE OF 398651 1974 Lot 16 Eagle Addition to Lake Dellona in NWLSWL &  $NE_{4}^{1}SW_{4}^{1}$  Sec. 25, T13N, R6E, Tn. Dellona W. Deed 8:30 575 LAKE DELLONA, INC. Nov. 19 AM Donna M. Stiègler 399280 1975 Will-Fin.Jdt.Jan. LAFAYETTE COUNTY COUNTY COURT 8:30 Lot 1 Camp Idle Wild, Tn. Merrimac Irving F. Goodman, Est. 401216 1975 Outlots 1, 2, 16, 17, 18, 20, 21, 22 Plat of Sunri 8:45 AM 298 Shore, Tn. Merrimac w/except. Q.C.Deed May 27 LAKE WISCONSIN SUNRISE SHORES, INC. Ruth F. Johnson, etal  $E_{\overline{2}}^{1}SE_{\overline{4}}^{1}$  &  $NW_{\overline{4}}^{1}SE_{\overline{4}}^{1}$  Sec. 25, T13N, R5E, Tn. Dellona.  $N_{\overline{2}}^{1}SW_{\overline{4}}^{1}$  &  $SW_{\overline{4}}^{1}SE_{\overline{4}}^{1}$  Sec. 25, T13N, R5E, Tn. Dellona 401220 1975 The Reedsburg Bank May | 27 LAKE DELLONA, INC. Mortgage 401286 388 Lot 8 Plat of Lake Dellona in NE4SE4 & SE4SE4 1975 8:30 LAKE DELLONA, INC. Raymond J. Herda, etal Land Contr May BO AM 354 Sec. 25, T13N, R5E, Tn. Dellona Pt. Election News Electric Pt. News Letter, Sec. 25-13-5, Town Dellona. Pt. News Selectric Sec. 25-13-5, Town Dellona. 287 401520 1975 LAKE DELLONA, INC. 12 10:00 AM The Reedsburg Bank 643 389 288 Mortgage. June 402096 Rudolph Z. Vokovan, et al W. Deed July 17 12:25 PM Lot 1 Eagle Add. to Lake Dellona, Tn. Dellona Notice of Pendency Pt: Lake Shore Drive in SW14NW14 LAKE DELLONA, INC. 402133 389 1975 July 21 1:45 Village of Lake Delton Vacation 316 LAKE DELTON, VILLAGE OF PM T13N, R6E Village of Lake Delton - See Record Pt: Assessor's Lot 48 Assessor's Plat Vil. Prairie du Sac 402171 1975 288 July 23 Volume 249 of Mortgages on page 443 Charles B. Gramling, III.etux Release 401 8:30 LINCOLN SAVINGS BANK, THE Pt: 10 ft. alley in Block 18 Della Manor Unit No. 402364 1 Village of Lake Delton 8:30 AM LAKE DELTON, VILLAGE OF Aug. 485 Village of Lake Delton Resolution Aug. 6 10:02 AM 555 LAKÈ DELLONA, INC. George E. Baumgarten, etux W. Deed Lot 6 Lake Dellona Sub. Tn. Dellona 1975 402609 654 LAKE DELLONA, INC. Patricia A. Andrews Land Contract Aug. 18 8:30 AM Lot 3 Eagle Add. to Lake Dellona , Tn. Dellona 402629 1975 LITE BUILDING, INC. David J. Reisinger 669 W. Deed 18 2:45 PM Lot 12 & Pt: Lot 11 Blk 6 Turner & Grubb's Add. Vil Aug. 403057 1975 Pt: SW1 NW1 T13N, R6E, Vil, of Lake Delton. Resolution LAKE DELTON, VILLAGE <u> illage of Lake Delton</u> Sept 11 2:45 Western Federal Savings 403825 290 1975 Pt: NWLSWL Sec. 27, T13N, R6E, Vil. Lake Delton. LAND AND HOME REALTY, INC. 196 and Loan Association . Mortgage Oct. 23 10:00 AM 404186 391 1975 LAKE DELLONA, INC. W. Deed Nov 12 8:30 Lot 16 Plat of Lake Dellona, Tn. Dellona Lot 21 Orig. Plat of Christmas Mountain in NE Michael E. Klainos, etux 404516 1975  $NE_{4}^{1}$  Sec. 14, T13N, R5E, Tn. Dellona LAND & HOME REALTY, INC. W. Deed 8:30 AM Glen A. Morris, etux Dec. 510 77462 11 8:30 AM LADD'S COLOR CENTER, Bank of Prairie du Sac Fin. St. All furniture, fixtures, inventory, etc. 405747 1976 100 LAKE DELTON, VILLAGE OF 663 Village of Lake Delton esolution Pt. NEWSEN, Sec. 28-13-6, Village of Lake Delton 8:30 78846 FILED 25 8:30 LEISURE TIME INDUSTRIES, INC., Etal he Wood County Nat'l Bank in. St. Feb. AM All inventory, fixtures, accounts, etc. 79683 1976 FILED LAKE DELTON MANAGEMENT CO., 8:30 Bank of Wisconsin Dells Fin. St. Mar. |31 all equip-furn-fixtures, etc. 102 406619 1976 LAKE DELLONA, INC. Donald J. Fischer W. Deed Apr. 2:45 PM 40 Lot 10 Eagle Add. to Lake Dellona 406620 102 1976 Land Contr. LAKE DELLONA, INC. R. Warren Burns, etux Lot 3 Plat of Lake Dellona, Tn. Dellona Apr. 12 2:45 PM 1976 102 407131 Village of LaValle W. Deed May 8:30 AΜ 753 LA VALLE BUSINESSMENS ASSOCIATION Pt:  $SW_{4}^{1}SW_{4}^{1}$  Sec. 22, T13N, R3E 1976 June 407707 103 671 9:45 Ronald D. Hedrich, etux 1 AM LAND & HOME REALTY, INC. Deed Lotll Meadow View Estates Sub., Vil. Lake Delton 106 409281 1976 LAKE DELLONA, INC. Anthony J. Wieclawski, etal Land Cont. Aug. 11 8:30 AM 44 Lot 7 Eagle Add to Lake Dellona

LOCATE	NAME BY	REFERENCE	TO	KEYTABLE	IN	FRONT	OF '	THIS	SECTION.

FAULTLESS RECORD INDEX					T			
SURNAME	RANTOR GIVEN NAMES A TO K	GIVEN NAMES L TO Z	GRANTEE	1. NO. OF INSTRUMENT 2. KIND OF INSTRUMENT	ļ	HOUR PAR	1. BOOK 2. PAGE	DESCRIPTION OF LANDS
LOUIS ALLIS EMPLOYE	ES CREDIT UNI	ON	Kenneth D. Decker, etux	409684 Satn.	1976 Aug 30	8:30 AM	106 638	Volume 272 of Mortgages on page 147 Lot 729 Green Knoll Add. Branigar's Dutch Hollow La
LA ROWE AND GERLACH.	Etal		The Reedsburg Bank	409910 Assign.etc	1976 Sept. 1	0 8:30 A	107 M 20	Pt: Lots 11,12,13 Blk 20 Orig. Plat City Reedsburg
LAKE DELLONA, INC.	THE RESERVE OF THE PROPERTY OF	en en en en en en en en en en en en en e	R. Warren Burns, etux	410161 W. Deed	1976 Sep. 23		107	Lot 3 Plat of Lake Dellona, Tn. Dellona
» адом — — — — — — — — — — — — — — — — — — —	To the second se	• ************************************		410360	1976	and address of a branchings of a securiority of	107	Lot 22 Belterra Heights Tn. Excelsion
LUTHER BUILDERS, INC.		A PET APPLIENT NICE CONTROL OF THE C	Dean L. Fish, etux	W. Deed 410616	1976	8:30 AM	108	- A CO OF THE ADMINISTRATION OF THE ADMINIST
LAKE DELTON, VILLAGE	OF		Village of Lake Delton	Resolutio	1976		M 50 108	Pt: SW4SW4 Sec. 21, T13N, R6E, Vil. Lake Delton
LAKE DELTON, VILLAGE	OF		Ethel Lindloff	W.Deed 411533	0ct. 27 1976 Dec. 1	2:00 PM		Lots 3 & 4 Blk. 12 Dells Manor Unit 1 Vil. Lake D
LUTHER BUILDERS, IN	America de la composição de la composiçã	entalistication to an about membrane and an action of the section	David L. Herritz, etux	411533 W. Deed 411682	Dec. 1 1976	10:00 A	109 468 109	Lot 14 Belterra Heights Sub. in $N_2^{\frac{1}{2}}NW_{\frac{1}{4}}^{\frac{1}{4}}$ Sec. 36-12-5 Undivided 1/3 int. in Pt: Lot 21 all Lot 22 Pt: Lo
LEDORCA, INC.	verification and the transmission of the contract of the contr	· · · · · · · · · · · · · · · · · · ·	Jack Shinker, etal	W. Deed 412610	Dec. 9	8:30 A	4 677 111	23 Blk 2 Jacob's Sub. & Replat Vil. Prairie du Sa
LAKE DELTON, VILLAGE	OF	, additionallibrations inclined a builton life a markey hard to low discriminations and	Village of Lake Delton	Not. Vacati	ion Jan. 2	6 8:30 AI		Pt: SW\frac{1}{4}SW\frac{1}{4} Sec. 21, t13N, R6\frac{1}{2}, Vil. Lake Delton.
LUTHERAN MUTUAL LIFE	INSURANCE COM	PANY	Norse Leasing Corporation	Release	<del>~~~~~~~~~~~~~~~~~~~~~~~~~~~~~~~~~~~~~</del>	10:15 A	4 215	Volume 254 of Mortgages on page 227. Pt: $NW_{\frac{1}{4}}^{\frac{1}{1}}NW_{\frac{1}{4}}^{\frac{1}{4}}$ Sec. 2, TllN, R6E City Baraboo, etc.
LUTHER CONSTRUCTION	O., INC.		Harold G. Bochler, etux	413457 W. Deed	1977 Mar. 17	2:45	112 PN 464	Pt: Lot 20 Belterra Heights Tn. Excelsion
LAKE DELTON, VILLAGE	OF.		Village of Lake Delton	413471 Resolution	1977 Mar. 18	8:30 AM	112	Pt. $SW^{\frac{1}{4}}SW^{\frac{1}{4}}$ , Sec. 21-13-6, Vill. Lake Delton.
LUTHER BUILDERS, IN		Antonio Processariona pur marina condicional econômical del del del del del del del del del de	Harold G. Bochler, etux	413868 W.Deed	1977 Apr. 7	3:25 P	113	Lot 20 Belterra Heights Town Excelsior w/exception
		COLUMN CO	Dell View Corporation	414014 Q.C.Deed	1977	11:35 A	113	Pt: $NW_{\mu}^{1}SE_{\mu}^{1}$ Sec. 21, T13N, R6E, Vil. Lake Delton
LAKE DELTON, VILLAGE	SALAMA PARAMETER AND AND AND AND AND AND AND AND AND AND			414015	1977		113	
LAKE DELTON, Village	of, Etal		Dell View Corporation, et.	414043	Apr. 15		113	Pt: NW <sup>1</sup> <sub>4</sub> SE <sup>1</sup> <sub>4</sub> Sec. 21, T13N, R6E, Vil. Lake Delton
Lafollette, Sinykin,	ANDERSON & MU	NSON .	LaVonne J. Gerth	Satn. 414956	Apr. 18	1 1	498 114	Volume 284 of Mortgages on page 354
LAKESIDE COTTAGES, II	TC .	e dia mendenerannya da may ina dia ana ana ana na dia dia managan dia mbanya dia	Glenn A. Getgen, etux	W. Deed 414980	May 25	8:30 A	4 878 114	Blocks 4 & 16 Vil. of Delton form. Norris, etc.
LAKE DELLONA, INC.	· NO THEORETHIS PROPERTY OF A SECURITION OF CHIEF PROPERTY.	o delimentation organization. Successions has no graphical accommission and	Stanley O. Smythe, etux	W.Deed ·	May 26	8:30 A		Lot 9 Plat of Lake Dellona Town of Dellona.
LAKE DELLONA, INC.	COMMITTEE CHICAGO COMMITTEE CHICAGO COMMITTEE		Anthony J. Wieclawski, et	415073 ux W. Deed		8:30 AM	124	Lot 7 Plat of Eagle Add. Lake Dellon, Tn. Dellona
LAKE DELTON, VILLAGE	OF		Village of Lake Delton	416274 Vacation		9:20 A	117 M 58	Pt: SW4SW4 Sec. 16, T13N, R6E, Vil. Lake Delton
LORETO FARMS, INC.,	etal		Production Credit _Association_of_Baraboo	91157 Fin.St.		2:45 P		All hog equipment, see record for list. C.S. #603 loc. $E_2^2SE_4^1$ & $SE_4^1NE_4$ , Sec. 25-9-5 Town of Troy.
LAKE DELTON, VILLAGE	OF .		Village of Lake Delton	417314 Vacation	1977 Aug. 25	8:30 A	118 M 603	Pt: $SW_{\frac{1}{4}}^{\frac{1}{4}}SW_{\frac{1}{4}}^{\frac{1}{4}}$ Sec. 16, T13N, R6E, Vil. Lake Delton
LORETO FARMS, INC.	, and passaged the state of the		Arthur Huerth, etux	417950 W.Deed		11:20 A		Lot 2 Cert, Surv. 603 Vol. 3 Cert. Surv. Page 603 in E2SE4 & SE4NE4 Sec. 25, T9N, R5E, Tn. Troy
LA VALLE, TOWN OF	-MAIL SECTION OF PROCESSING WAS A SHARE SHARE SHARE STORY OF PARTY AND ARCHITECTURE AND ARC	er merekkit til vikk sinn och sikk til konstitut och sikk sikke som den kalle tiller ser manne och s	Town of LaValle	417981 Order	1977	3:05 P	119	Order Discontinuing Highway
			Section for the section of the secti	418000	1977	8:30 AM	119	Pt: SW\(\frac{1}{4}\)Sw\(\frac{1}{4}\) Sec. 15 &NW\(\frac{1}{4}\)NW\(\frac{1}{4}\) Sec.22, T13N, R3E
LAVALLE SPORTSMENS CL	UB, INC.		State Bank of Cazenovia	Mortgage 418531	1977		120	Lot 9 Eagle Add. Lake Dellona in NWLSWL & NELSWL
LAKE_DELLONA, INC.	* 1 July 2 COMMISSIONALES \$ 1 2 CHRISTONICO AS 1 22 MINORISONALE 1 24 MINORISONALE 1 24 MINORISONALE 1 24 MINORISONALE 1 24 MINORISONALE 2		Alfred S. Gentile, etux	W. Deed 418532	1977	2 8:30 A	120	Sec. 25, T13N, R5E, Tn. Dellona
LAKE DELLONA, INC.	TO ANNOUNCE OF THE CONTROL OF THE CO	, a service region and annual region of the contract temperature and co	Arthur B. Niles, etux Wisconsin River Develop-	W. Deed 418711	1977	8:30 A	11 5	Lot 12 Eagle Add. Lake Dellona Tn. Dellona Pt: $SE_{\mu}^{1}SE_{\mu}^{1}$ & $SW_{\mu}^{1}SE_{\mu}^{1}$ Sec. 18 and $NE_{\mu}^{1}$ & Gov. Lots 1 & 2 Sec. 19, T8N, R4E, etc.
LMI INVESTORS, Etal,	by Trustees,	Intr. Ptf.	ment Corp. etal Dfdts.	Lis Pens 418740	0et. 20	8:30 A	120	1 Mary 1
LAKESIDE COTTAGES, I	VC ORDINGO PROGRAMMA IN ORDINA PROGRAMMA	. W I INTERCEPORALISMOSTATIC SHEETING CONSISTENCY W MATERIAL PROPERTY OF THE P	George C. Scheidel, etal	Assign.Mtg	Oct. 20	1:55 P	121	Lake
LAKE DELLONA, INC.			Michael P. Staebell, etux		tr. Nov. 1	+ 8:30 A	M 397 121	Lots 11 & 12 Plat of/Dellona, Tn. Dellona
LAKE DELLONA, INC.	and the state of t	er anna de la compans	Ronald A. Wick, etux	W. Deed 419439	Nov. 8	8:30 A	M 509 121	TO THE PROPERTY OF THE PROPERT
LORETO_FARMS,_INC	a makeyay yapagan someron dan someron san san san san san san sa san a sa sa sa sa sa sa sa sa sa sa sa sa s	THE RESERVE THE SECOND	Bank_of_Spring Green	Mortgage	Nov. 17	8:30 A	м 807	
LAKE DELTON, VILLAGE	OF	a an annatamatica constanting of the state o	Village of Lake Delton	419522 Vacation		8:30 A		Alley in Blk. 15 Dells Manor Unit No. 1 Village of Lake Delton.
LORETO FARMS, INC.			Production Credit Association of Baraboo	419599 Mortgage		2:40 P	122 M 59	Lot 1 Cert. Survey No. 603, rec. Vol. 3, page 603 loc. $E_2^1SE_4^1$ & $SE_4^1NE_4^1$ , Sec. 25-9-5 Town of Troy.
LAKE DELLONA INC.			Charles Andrews, etux	420447 W. Deed	1978   Jan. 9	8:30 A	123 M 365	Lot 3 Eagle Add. Plat to Lake Dellona Tn. Dellona
LAKE DELTON, VILLAGE	OF		Warren R. Schultz, etal	420483 W. Deed	1978 Jan. 10		123	
LAKE DELLONA, INC.	,,,,,,,,,,,,,,,,,,,,,,,,,,,,,,,,,,,,,,	A THE MENT WITH PRODUCT AND A P		420506	1978		123	Lot 4 Plat Lake Dellona Town of Dellona.  Lot 25 Plat Eagle Add. Lake Dellona Town of Dellor
**************************************		A APRILE P. J. P. BOSH OF BERNE PRINT PRINTER BASE SELECTION SPECIAL SECTION ASSESSMENT AS A SECTION ASSESSMENT AS A SECTION ASSESSMENT AS A SECTION ASSESSMENT AS A SECTION ASSESSMENT AS A SECTION ASSESSMENT AS A SECTION ASSESSMENT AS A SECTION ASSESSMENT AS A SECTION ASSESSMENT AS A SECTION ASSESSMENT AS A SECTION ASSESSMENT AS A SECTION ASSESSMENT AS A SECTION ASSESSMENT AS A SECTION ASSESSMENT AS A SECTION ASSESSMENT AS A SECTION ASSESSMENT AS A SECTION ASSESSMENT AS A SECTION AS A SECTION AS A SECTION AS A SECTION AS A SECTION AS A SECTION AS A SECTION AS A SECTION ASSESSMENT AS A SECTION AS A SECTION AS A SECTION AS A SECTION AS A SECTION AS A SECTION AS A SECTION AS A SECTION AS A SECTION AS A SECTION AS A SECTION AS A SECTION AS A SECTION AS A SECTION AS A SECTION AS	Louis W. Schornack, etux	W. Deed 420699	Jan. 11		1	
LA VALLE, TOWN OF, P	GII.	a parte um reservatore se es temporamentestados debutilidades, copia es e	Jerry R. Gray, etux, Dfdts.	420863	1978	10:40 A	124	$W_{2}^{\frac{1}{2}}NE_{+}^{\frac{1}{4}}$ & $SE_{+}^{\frac{1}{4}}NW_{+}^{\frac{1}{4}}$ Sec. 5, T13N, R3E Pt: $S_{2}^{\frac{1}{2}}SW_{+}^{\frac{1}{4}}SW_{+}^{\frac{1}{4}}$ , $SE_{+}^{\frac{1}{4}}SE_{+}^{\frac{1}{4}}$ , Pt: $SW_{+}^{\frac{1}{4}}SE_{+}^{\frac{1}{4}}$ Sec. 20, T10N, R6
LUCK BROS., ETAL	AND ADDRESS CONTRACTOR AND ADDRESS CONTRACTOR ADDRESS AND ADDRESS ADDR		Gregory A. Nolden	Land Cont 420864		4:28 F	M 3 124	Tn. Sumpter  Pt: $NE_{+}^{1}SW_{+}^{1}$ , $NW_{+}^{1}SE_{+}^{1}$ , $NE_{+}^{1}SE_{+}^{1}$ , $SE_{+}^{1}NE_{+}^{1}$ & $SW_{+}^{1}NE_{+}^{1}$
LUCK BROS., Etal			Maurice M. Nolden,	Land Contr. 420908	1978	31 4:28 F	124	Sec. 20, TION, R6E, Tn. Sumpter
LUCK BROS., ETAL	Ann and and an annual section of the		Roger W. Lindloff, etal	Land Contr 420991	Feb. 2	8:30 AM	1 68 124	Pt: NW\(\frac{1}{4}\)SW\(\frac{1}{4}\); N\(\frac{1}{2}\)SW\(\frac{1}{4}\)SW\(\frac{1}\)SW\(\frac{1}{4}\)SW\(\frac{1}\)SW\(\frac{1}{4}\)SW\(\frac{1}{4}\)SW\(\fr
LA VALLE, TOWN OF, P	tff.	and a second and a second and a second and a second and a second a second a second a second a second a second a	Jerry R. Gray, etux, Dfdt.			11:15 A		
LUCK BROS., Etal	o de est any d'un des analyses sins dans lates des des des des desses desses des annes participates de la constant de la const	The rest of the second	Walter H. Peterson, etux	W. Deed 421114	Feb. 13	8:36 A		R6E & SW4SE4 Sec. 17, Tlon, R6E, Tn. Sumpter etc.
LAKE DELLONA, INC.	· renormalismos anticomission in the anticomission and the second	A SECOLAR MINISTER BUILDING AND AND AND AND AN ADMINISTRATION.	Patricia M. Baer	W. Deed 421218	Feb. 14	8:30 A	M 350 124	Lot 1 Plat of Lake Dellona Tn. Dellona
LA CROSSE COUNTY COUN	TY COURT		Robert J. Pilley, Est.	Ltr. & Will	Feb. 17	3:55 PM	1 . 561	Will & Letters Testamentary - See Record
LA CROSSE COUNTY COUN	TY COURT		Robert J. Pilley, Est.	421219 Fin. Set.	1978 Feb. 17	3:55 I	<b></b>	St Lots 1 & 2 Blk 8 City Baraboo form. Adams
LA CROSSE COUNTY COUN	TY COURT		Robert J. Pilley, Est.	421220 Ltrs.Trust	1978 Feb. 17	3:55 I	124 М 569	Letters of Trust - See Record
5551,22 5551		1	,		11	1 // 1	<u></u>	



40-D LOCATE NAME BY REFERENCE TO KEYTABLE IN FRONT OF THIS SECTION GRANTOR DATE OF RECEPTION NO. OF INSTRUMENT BOOK GRANTEE DESCRIPTION OF LANDS KIND OF INSTRUMEN GIVEN NAMES A TO K PART OF DAY GIVEN NAMES L TO Z . PAGE SURNAME 95708 All hog equip., etc. Lot 1 Cert. Surv. 603 Vol. Production Credit FILED 3 Cert. Surv. Page 603 in  $E_2^1 S E_4^1$  &  $S E_4^1 N E_4^1$  Sec. 25-9-LORETO FARMS, INC. Association of Baraboo 13 8:30 AM Fin.St. Mar. 125 421757 1978 <u>3</u>61 8:30 Lot 8 Plat of Lake Dellona Tn. Dellona W. Deed 14 AM Raymond J. Herda, dux LAKE DELLONA, INC. Mar. 422148 1978 125 8:15 Lot 15 Belterra Heights Tn. Excelsior LUTHER BUILDERS, INC W. Deed MA 909 Gary P. Lichte, etux Apr. 422245 1978 126 S<sup>1</sup>/<sub>2</sub> Lots 9 & 10 Blk 11 Orig. Plat City Reedsburg Farmers & Merchants Bank L & K KRAFTS, Etal Mortgage Apr. 6 10:15 AM 111 127 48 422787 .978 28 10:58 Village of Loganville Annexation Pt: NEuSEu Sec. 8, Tlln, R4E OGANVILLE, Village of Apr. 423605 1978 128 IAMASNEY CONSTRUCTION, etal Ronald G. LaMasney, etux W.Deed 30 3:07 PM .336 Pt. lot 3 Blk. 1 Peck's Add. City Baraboo form. Adams. May 423662 1978 128 1 12:25 PM Louis A. Comte, etux · 415 Lot 6 Northdayl Sub. Vill. West Baraboo. LUTHER BUILDERS, INC. W.Deed June 423784 Release Volume 278 of Mortgages on page 373 and Volume 378 on page 548, etc. 128 588 1978 5 3:50 LUTHERAN MUTUAL LIFE INSURANCE COMPANY James Refrigeration Co. June Pt: Lots 27 & 26 Hyers Add. City Baraboo. Pt:  $SW_{\mu}^{1}$ 423785 W.Deed 128 197B LUTHERAN MUTUAL LIFE INSURANCE COMPANY John C. Darrow 3:50 590 PMNet Sec. 36, Tl2N, R6E, City Baraboo, etc. June 5. 424082 129 1978 LUTHER BUILDERS, INC W. Deed 3:25 PM 152 Leland J. Kulick, etux June 16 Lot 10 First Add. Northdayl Vil. West Baraboo 129 496  $E_2^{\dagger}SE_4^{\dagger}$ ,  $NW_4^{\dagger}SE_4^{\dagger}$  Sec. 25, T13n, R5E, Tn. Dellona w/except.  $N_2^{\dagger}SW_4^{\dagger}$  &  $SW_4^{\dagger}SE_4^{\dagger}$  Sec. 25, T13n, R5E Tn. Dellona w/except. 424325 1978 27 8:30 MΑ LAKE DELLONA, INC. The Reedsburg Bank Mortgage. June 129 727 424493 1978 3 8:30 AM Lot 15 Plat of Eagle Add. Lake Dellona, Tn. Dellona LAKE DELLONA, INC. Bruce N. Warwick, etux W. Deed July 424599 W. Deed 129 869 1978 July | 6 3:05 PM Edgar E. Ryun, etux Lot 12 First Add. Northdayl Vil. West Baraboo LUTHER BUILDERS, INC. 424677 1978 130 Part of Lake Avenue adjacent to lot 59 First Add. July 11 8:30 AM 37 Village of Lake Delton Vacation . Hiawatha at the Dells Vil. Lake Delton LAKE DELTON, VILLAGE OF 425086 197B 130 Village of Lake Delton Land in First Add. Hiawatha at the Dells Vil. Lake Delton Resolution July 27 11:00 AM 596 LAKE DELTON, VILLAGE OF 425435 1978 131 147 9 8:30 Lot 6 Plat of Eagle Add. Lake Dellnna, Tn. Dellone Eli N. Grigic, etux W. Deed AM LAKE DELLONA, INC. Aug. 425473 First Add. Sub. 1978 131 James M. Fuller, etux Aug. 9 2:30 PM192 Lot 11/Northday1/Vil. West Baraboo W. Deed LUTHER BUILDERS, INC 426060 W. Deed 1978 Sep 5 132 151 10:30 AM Ronald D. Flick, etux S<sup>1</sup>/<sub>2</sub> Lots 9 & 10 Blk 11 Orig. Plat City Reedsburg L & K KRAFTS, Etal 132 300 426169 1978 W. Deed 12:27 PM Lot 9 First Add. Ritz Corners Sub. Vil. West Baratoo Arlene R. Jordan LUTHER BUILDERS, INC Sep 426350 1978 132 558 City of Baraboo W. Deed Pt: Lot 11Blk 23 City Baraboo form. Adams Sep. 14 10:55 LEGAL FACILITIES CORPORATION 426368 132 577 1978 General Telephone Sep. 14 3:40 PM LONE ROCK, VILLAGE OF Company of Wisconsin Esmt. Pt:  $NE_{\mu}^{1}SW_{\mu}^{1}$  Sec. 7, T8N, R3E Commodity Credit Corporation 99850 1978 One 36' dia. storage H.Bin, etc. loc. Filed LIEGEL BROS. Sauk\_Co. ASCS Office Fin. St.  $N_2^1 S W_{11}^1 S E_{11}^1$ , Sec. 7-8-4 Spring Green Twp. 20 10:35 AM Sep. 426608 1978 132 909 LUTHER BUILDERS, INC Lot 9 1st Add. Northdayl Sub. Vill. West Baraboo. Repe\_C. Morgan, etux\_ W.Deed Sep. 25 10:10 AM 426624 1978 132 LaValle Telephone LAVALLE, VILLAGE OF Cooperative, Inc. Resolution 26 8:30 AM 921 Resolution - See Record. Sep. 426625 LaValle Telephone 1978 132 Pt. lots 8 & 9 Blk. 1 Christian Hennenberg's Add. Vill. LaValle. LA VALLE, VILLAGE OF 26 8:3d Cooperative, Inc. W.Deed AM Sep. 134 1978 427385 LUTHER BUILDERS, INC Robert E. Fitzgerald, etux 30 3:15 PM 162 Lot 12 1st Add. Ritz Corners Sub. Vill. West Baratoo. W.Deed. Oct. 1978 Oct. 13<sup>1</sup>4 427414 31 12:45 PM LIME RIDGE, VILLAGE OF, Etal Douglas M. White, etal Esmt. Pt: Lot 9 Blk. 2 Minor's & Bohn's Add. Vil. Lime Ridge 427684 1978 LEGAL FACILITIES PARTNERSHIP 9 611 Pt: Lots 1 & 2 Blk 22 City Baraboo form. Adams Kathryn B. Hill 10:34 AM Mortgage Nov. 1978 134 427703 13 8:30 LA\_FARGE\_STATE\_BANK\_ Gregory J. Lehn, etux AM 630 Volume 279 of Mortgages on page 481. Satn. Nov. Resolution concerning Pt: NWLSEL 427742 1978 Lake Delton Sec. 21, T13N, R6E. See record LAKE DELTON DEVELOPMENT COMPANY Development Company 11:40 AM esolution Nov. 427743 \_134\_ 1978 LAKE DELTON DEVELOPMENT COMPANY Francis I. Fischer United States of America Adm. Pt:  $NW_{\mu}^{1}SE_{\mu}^{1}$  Sec.21,T13N,R6E. W. Deed: .684 13 11:40 AM Nov. 135 152 135 690 Volume 279 Deeds on page 247-248 and 427998 1978 Rural Electrification and Rural Telephone Bank Volume 349 of Deedson page 488. Reel 121 Image 650 Sup. Mtg. 428307 LA VALLE TELEPHONE\_COOPERATIVE Nov. 21 9:00 AM 1978 PM Lot 10 First Add. Ritz Corners Sub. Vil. West Barapoo LUTHER BUILDERS, INC W. Deed 3:35 Horst A. Stocker, etux Dec. 5 Pt:  $E_2^1SE_4^1$  Sec. 25, T13N, R5E, Tn. Dellona. Pt:  $N_2^1$  SW Sec. 25, T13N, R5E, Tn. Dellona 428808 136 551 1978 Dec. 29 8:30 LAKE DELLONA, INC. AM The Reedsburg Bank R.E.S.Agt. 136 810 428993 1979 9 2:30 PM LAKE DELTON DEVELOPMENT, CO. Jan. Marie B. Davis, etal Satn. Volume 192 of Mortgages on page 27 138 615 430134 1979 LAKE DELTON, VILLAGE OF Mar. 13 11:45 AM Village of Lake Delton. Resolution Vacation of alley in Block 15 Dells Manor Unit 1 139 517 1979 430745 LAKE DELTON DEVELOPMENT COMPANY Apr. 12 11:55 am Pt. SE#SW#, Sec. 16-13-6. The Village of Lake Deltor W.Deed 430869 1979 General Telephone Company 139 721 LUCK BROTHERS, Etal 18 1:00 PM Pt: N2SW2SW4 Sec. 20, TlON, R6E Tn. Sumpter of Wisconsin  ${\tt Esmt.}$ Apr. 430870 1979 139 722 General Telephone | 18 | 1:00 PM Company of Wisconsin Esmt. Apr. Pt: Saswiswi Sec. 20, Tlon, R6E, Tn. Sumpter LUCK BROTHERS, Etal 139 938 1979 431027 William O. Steinhoff LAKE DELLONA, INC. 26 8:3d\_AM Lot 2 Wildflower Add. Lake Dellona. and Cont. Apr. 1979 .431028... 139 LAKE DELLONA, INC. 8:30 AM Norman A. Florence, etal 26 Land Cont. 940 Lot 23 Eagle Add. Lake Dellona Town Dellona. Apr. 1979 431327 140\_ LOGANVILLE, VILLAGE OF Village of Loganville 8 | 8:10 | AM NoticePend. May. 423 South of lot 1 Blk. 10 Orig. Plat Vill. Loganville 431328 1979 140 8:30 AM LAKE DELTON, VILLAGE OF Village of Lake Delton 8. 425 Vac.Order Pt.  $NE_{1}^{1}SW_{1}^{1}$ , Sec. 21-13-6. May. 1979 140 431619 LAKE DELLONA, INC. 18 10:15 AM Gerald N. Nuttall, etal W.Deed May. 834 Lot 22 Eagle Add. Lake Dellona Town Dellona. 432554 1979 First Federal Savings and 142 LUTHER BUILDERS, INC., etal 26 4:25 PM 359 143 June Lot 24 Bent Tree Sub. loc. Town Fairfield. Loan Association of Madisor Mortgage 432924 Baraboo Federal Savings and Loan Association 11:5¢ 13 Lamasney Construction co., inc. Mortgage July 16 Lot 25 John Hoppe Sub. City Baraboo 433573 144 1979

Lot 3 Blk 1 Peck's Add. City Baraboo

LaMASNEY CONSTRUCTION, Etal

LaMasney Brothers, etal

W. Deed

3:05

Aug. 9

PM

138

LOCATE NAME B	V DECEDENCE	то	PEVENDIE	INI	EDONT	OF THIS	CECTION
TOCALE MAME D	I KEPEKENCE	10	KEIIABLE	114	LKONI	01 1412	SECTION.

	LOCATE NAME BY	REFERENCE TO KI	EYTABLE IN FRONT OF THIS SECTION.	N.A. 2001		_				(40-E)
FAULTLESS RECORD INDEX  GRA	NTOR		CDANTEE	1. NO. OF INSTRUMENT	DATE	OF R	ECEPTIO	N	1. BOOK	DESCRIPTION OF LANDS
SURNAME	GIVEN NAMES A TO K	GIVEN NAMES L TO Z	GRANTEE	2. KIND OF INSTRUMENT	MONTH	DAY	HOUR	PART OF DAY	2. PAGE	DESCRIPTION OF LANDS
				433574	1979	_	0.05	7.	144	
aMASNEY CONSTRUCTION (	COMPANY, Etal		LaMasney Brothers, etal	W. Deed 433575	Aug. 1979		3:05		139 144	Pt. $NE_{\mu}^{1}SE_{\mu}^{1}$ Sec. 36, Tl2N, R6E, City Baraboo
AMASNEY CONSTRUCTION C	COMPANY, INC.		LaMasney Brothers, etal	W. Deed 433853	Aug. 1979	9	3:05	PM	141 144	Pt. $NE_{\mu}^{1}SE_{\mu}^{1}$ Sec. 36, Tl2N, R6E, City Baraboo
LAMASNEY_BROTHERS PARTI	NERSHIP, ETAI	C CONTROL CONT	The Baraboo National Bank	Mortgage	Aug.	21	1:30	PM	571	Pt. $NE_{+}^{I}SE_{+}^{I}$ Sec. 36, Tl2N, R6E, etc.
LAKE DELTON, VILLAGE OF	F		Village of Lake Delton	433901 Vacation	1979 Aug.	23	8:30	AM	144 641	Land in Village of Lake Delton, see record
LAKE WISCONSIN SUNRISE		. Ptff.	Dfdt. Hover Camp Company, Inc.	433983 Dschg.LisPe	1979		7 2:15		144 773	Volume 5 of Lis Pens on Page 179 Lot 19 Plat of Sunrise Shore Tn. Merrimac Sec. 36
A THE COLUMN ASSESSMENT AS A STATE OF THE COLUMN ASSESSMENT AS A STATE OF THE COLUMN ASSESSMENT AS A STATE OF THE COLUMN ASSESSMENT AS A STATE OF THE COLUMN ASSESSMENT AS A STATE OF THE COLUMN ASSESSMENT AS A STATE OF THE COLUMN ASSESSMENT AS A STATE OF THE COLUMN ASSESSMENT AS A STATE OF THE COLUMN ASSESSMENT AS A STATE OF THE COLUMN ASSESSMENT AS A STATE OF THE COLUMN ASSESSMENT AS A STATE OF THE COLUMN ASSESSMENT AS A STATE OF THE COLUMN AS A STATE OF THE COLUMN ASSESSMENT AS A STATE OF THE COLUMN AS A STATE OF THE COLUMN ASSESSMENT AS A STATE OF THE COLUMN AS A	-	and acceptance policies de la company de la company de la company de la company de la company de la company de		434392	1979				145	Lot 17 Belterra Heights Sub. loc. N2NW1,
LUTHER_BUILDERS,_INC		CONTINUE OF ACCUSES OF RECORDING MATERIAL OF COMMENT OF ST. CO. OF ACCUSED ACCUSED.	Wayne E. Vertein, etal	W.Dedd 434557	Sep. 1979				436 145	Sec. 36, Tl2N, R5E Town Excelsior. Ordinance to annex: StSWt, Sec. 15, pt. NWtNWt 8
LAKE DELTON, VILLAGE OF	THE CHARGE A MINE STATE AND TH	Transider om der errer Analts-dare hald härshällshöllsteller Wilhightellia.	Village_of_Lake_Delton	Ordinance 434741	1979		8:30		145	pt. $NE_{4}^{1}NW_{4}^{1}$ , Sec. 22, T13N, R6E.
LAKE_DELLONA, INC.	rogalisassina ana amin'ny fivondronan-nananananananananananananananananan	THE CONTRACT OF THE CONTRACT O	Michael H. Tubman, etux	W.Deed 434985	0ct.	1_	2:00	PM	940 146	Lot 2 Eagle Add. Lake Dellona Town Dellona.  Pt.of alley between Lots 1 thru 10 & Lots 23 th
LAKE DELTON, VILLAGE C	<b>F</b>	BORNINGS AND ADDRESS AND THE THE PROPERTY OF STREET F	Village of Lake Delton	Vacation 436505	0ct.	11	8:30	MA	369 148	32,Blk.19, Dells Manor Unit #1, etc.
LUTHER BUILDERS, INC			Ronald A Shanks, etux	Land Contr	Dec	31	11:3	5 A	ı 785	Lot 24 Bent Tree Sub in Tn Fairfield
LAMASNEY_CONSTRUCTION_(	CO., INC.	Million Company of the company of th	John T. Siebert	436817 W.Deed	1980 Jan.	16.	1:40	PM	149 284	Lot 25, John Hoppe Sub., City of Baraboo.
LAKE_DELTON,_VILLAGE_O			Village of Lake Delton	436822 Vacation	1980		3 <b>:1</b> 5	PM	149 297	Land in Village of Lake Delton. See record.
_		orana ne na na e maderna noma er denotoratibe (motivistiscism		436824 Vacation	1980				149 302	Land in Village of Lake Delton. See record.
LAKE DELTON, VILLAGE OF			Village of Lake Delton Adams Marquette	437012	1980		3:15		149	
UTHER BUILDERS		There is no markly or printed description of the Minister of at manager of	Electric Cooperative	Esmt 437856	1980		1:00		681 151	Pt SW <sup>1</sup> / <sub>4</sub> NW <sup>1</sup> / <sub>4</sub> Sec 18 Tl2N R7E Tn Fairfield Notice of Pendency of Application for Vacation of
LOGANVILLE, VILLAGE OF			Village of Loganville	Not Pendend	y Mar 1980		10:40	AM	76_	street, pt $SW_{i_1}^1$ $SE_{i_1}^1$ $Sec$ 8, TllN, R4E, etc Pt $SW_{i_2}^1SE_{i_1}^1$ , $SE_{i_2}^1SE_{i_4}^1$ , $NW_{i_2}^1SE_{i_4}^1$ & $NE_{i_2}^1SE_{i_4}^1$
LAKE DELLONA, INC			Alexander Zmuda, etux	437957 Land Contr	Mar	26	8:30	AM	151 227	Sec 25, T13N, R5E, Tn Dellona, etc
LAFAYETTE COUNTY CIRCU	IT COURT		Irene R. Steiner, st.	438904 Fin.Jdgt	1980 May	23	8:30	AM	152 797	Lot 9 Warbler Add. Lake Redstone Sub.
LAKE DELLONA, INC.			William O Steinhoff	438964 W. Deed	1980 May	28	8:30	AM	152 890	Lot 2 Wildflower Add. Lake Dellona, Tn. Dellona
amasney Brothers, Etal	and the second and the second	THE MANAGEMENT AND AND AN ARCHITECTURE STREET, AND AND AN ARCHITECTURE AND ANALYSIS AND AND ARCHITECTURE AND	Baraboo Federal Savings and Loan Association	439006 Mortgage	1980 May				153 27	Pt. NWLSWL Sec 36, Tl2N, R6E
- Annual	AND THE PARTY OF MICHAEL AND PROPERTY OF ADDRESS OF THE PARTY OF THE P	CHANGE BANGARAN THOU BATTA BOX VINESTINIANS AND AS AN ANTHERMORE FOR AGENT		439955	1980		11:40	1 1	154	Lot 20 First Add. Ritz Corners Sub. in NELNEL &
UTHER BUILDERS, INC.			Loraine Rae Fry	W. Deed 439962	1980				154 466	NE <sup>1</sup> Sec 34, Tl2N, R6E  Lot 4 Blk 5 Clark's Add. and Lot 6 & Pt. Lot 7  1 Mackey's Fourth Add. City Reedsburg,
EM-RON_ENTERPRISES, IN	IC.	THE RESIDENCE OF THE RESIDENCE OF THE PERSON	Virgil C. LeMoine, etal	W. Deed 440235	July 1980		8:30	MA.	466 154	Birney Street loc. between Blks 54 and 55 Vil.
AKE_DELTON, VILLAGE OF	ALLANDANOUS AT NO 1 to 1 marriage conditions to the 100 km.	e / ma / many ma mandria deletida ano e ano m / man man / man ma	Village of Lake Delton	Vacation 440236	Aug 1980	7	8:30	AM	864 154	Lake Delton Plat Vil. Lake Delton
AKE DELTON, VILLAGE OF			Village of Lake Delton	Vacation 440802	Aug.	7	8:30	AM_	866 155	Alley in Blk 54 Vil. Delton Plat Lots 2 & 3 Blk 1 Peck's Add. City of
A MASNEY BROTHERS, Eta	1		Roger A. LaMasney	W. Deed	Sep.		2:05	PM	774	Baraboo ,etc.
A MASNEY BROTHERS, Bta	1		Roger A. LaMasney	_440803 Assign.L.C	1980 Sep	4	2:05	PM	155 775	Volume 387 of Deeds on page 445
A MASNEY BROTHERS, Eta			Ronald G. LaMasney	440804 W. Deed	1980 Sep		2:05	1 1	155 777	Pt. NELSEL Sec 36, Tl2N, R6E City Baraboo
				440862 Resolution	1980		8:00		155 847	Orig. Plat pt. SWSE Sec 8, Tlln, R4E & pt. Lot 1 Blk 6/
OGANVILLE, VILLAGE OF	ar Annah Andresson ir ar far far far far far far far far far		Village of Loganville	441051	1980			1	156	
AKE_DELTON,_VILLAGE OF			Village of Lake Delton	Vacation 441052	1980				l 156	and in Blk 13 & 6 Orig. Plat Vil. Lake Delton Vil. Lake Delton, etc
AKE DELTON, VILLAGE OF		THE P. S. LEWIS CO., S. A. AND ADDRESS OF ADDRESS OF ADDRESS OF	Village of Lake Delton	Vacation 441699	Sep 1980		8:30	MA	307 157	Alley between Lots 14 thru 20 Blk 13 Orig. Plat/
LUTHER BUILDERS, INC.			Harold W. Schroeder, etux		0ct.	20	1:50	PM	419 157	Pt. $NW_{4}^{1}SE_{4}^{1}$ , Sec. 2-11-5.
LOGANVILLE, VILLAGE OF	month often toward or an enterior has been been been a management and or a	enne e s springer sia one anny a reason an indrana digit menaria y na me alabah	David Stevens, etux	Q.C.Deed	Oct.		8:30	AM	611	Lot 1 Blk 6 Orig. Plat of Vil. Loganville
LA VALLE, TOWN OF		man or a firm of a see of Assessing unitage at 1877 Pro-	Dutch Hollow Lake Propert Owners Association	y 441955 Esmt.	H . +	4	8:30	AM	157 759	Pt. S <sup>1</sup> / <sub>2</sub> NE <sup>1</sup> / <sub>4</sub> Sec 18, T18N, R3E
LAKE DELTON, VILLAGE O	F		Village of Lake Delton	442158 Resolution	1980 Nov.		1:35	PM	158 120	Alley in Blk. 54 & Birney St. between Blks. 54 55, Vill. Delton Plat, Vill. Lake Delton.
	İ			442252	1980		11:05		158 414	Pt. Black Oak Drive lying between Blk. 13 & Blk. 14 Dells Manor Unit #1 Vill. Lake Delton.
LAKE_DELTON,_VILLAGE O		NO AND AND AS AS A PART OF THE AND AS A PART OF THE ASSAULT AND ASSAULT AS A PART OF THE ASSAULT	Village of Lake Delton	Not. Pend. 442304_	1980				158	
A VALLE, VILLAGE OF			Village of IaValle Advent Christian Church	Resolution_ 442305	Nov. 1980		8:30	AM	549_ 158	Pt. lot 6 Blk. 2 Apker's Add. Vill. LaValle.
A VALLE, VILLAGE OF			of LaValle by Trustees	Easement 442658		19	8:30	AM	551	Pt. lot 6 Blk. 2 Apker's Add. Vill. LaValle.
LUETSCHER GREEN ACRES,	Etal	NOW 1 TO	Sauk County Highway	Hwy Conv.	Dec   1980	10	11:00	MA ¢		Pt. $SW_{\overline{4}}^{1}NE_{\overline{4}}^{1}$ Sec 16, T9N, R5E, Tn. Troy
A VALLE, TOWN OF, Etal	NOTE AND A SERVICE OF STREET AND A SERVICE A	NO 100 OF COLUMN THE F AND THE PERSON AND AND AND AND AND AND AND AND AND AN	Peter Simon, etal	Agmt.	Dec	10	4;20	PM		Lot 12 Bluebird Lake Redstone Tn. LaValle
AFAYETTE COUNTY COUNTY	COURT		Sherman Larson Estate	442830 Fin.Jdgmt.	1980 Dec.	19	4:25	PM	159 447	Final Judgment - See Record.
	n sancon e da e e e e e e e e e e e e e e e e e	NINI MET / 100 N F M							2 MARINE ST. PROMINENT	
	AND AND ADDRESS OF THE PARTY OF	I II I MANUAL BASIS STANDARDOS SE SE CIBROTERA CONTRACTOR STANDARDOS SERVES SANDOS SE SE SE							, ,	
							<b>-</b> .			*
						-				
			,							

LOCATE NAME BY REFERENCE TO KEYTABLE IN FRONT OF THIS SECTION.

	FAULTLESS RECORD INDEX			RONT OF THIS SECTION.						H, C, MILLER CO, MILWAUKEE Y-00304
	9	RANTOR			1. NO. OF INSTRUMENT	DATE	OF REC	EPTION	1. BOOK	·
	SURNAME	GIVEN NAMES A TO K	GIVEN NAMES L TO Z	GRANTEE	2. KIND OF INSTRUMENT	MONTH	DAY H	OUR OF DAY	2. PAGE	DESCRIPTION OF LANDS
					349125	1966			328	Lot 1, Block 3, Steidtmann's Addition to Village of
	HAAS	Agatha	Lyman F.	Glenn E. Herschleb etux	W.Deed	Mar.	23 8	:30 AM	538	Sauk City, (Being Part of SE SE SE 1-9-6)
which data and productions are a second and	HAAS	Agatha H.	Lyman F.	Otto J. Bloechl, etux	349293	1966	_   _	MA 00:	234	W-2 202 of Montana on Bana 122
AMERICAN STREET OF THE STREET	TIMES	Agauna m	Dynam 10	- Discourage Country	Ex. Mtg.	Apr. 1966	_2_ <u> _1</u>	ECO AM	323 330	Volume 202 of Mortgages on Page 432.  Pt: Lot 7, Blk. 11, Original Plat, Village of
	HAAS	Irma	Walter J.	Paul Carpenter	Land Cont.	June	9 8	30 AM	156	Spring Green
	HAAS, Etal	Irene M.		Norbert Nelson, etux	35025	1966	70 8	:30 AM	_330	Ez NEZ Sec. 16, TION, R3E; SZNEZ; NZSEZ; Part NEZ NEZ; NWZNEZ Sec. 17, TION, R3E.
	IIAAS, EUAL	TLena We		Norbert Metson, etux	Agmt. 350268	1966	10 0	AMI	202 330	Ez NEZ Sec. 16, TION, R3E; SzNEZ; NzSEZ; Part NEZ
	HAAS, Etal	Iren <b>e</b>		Norbert Nelson, etux	W.Deed	June	10 8	:30 AM	232	NE4; NW4NE4; Sec. 17, TION, K3E.
	HAAS		Lorraine Monroe	Farmers & Citizens Bank	351782 Mortgage	1966 Sept.		:20 PM	237	Lot 5, Block 2, Steidtmann's Addition to the Village of Sauk City, Being part SE4SE4 Sec. 1-9-6.
	IIIAO			The Farmers State Bank	352105	1966			237	VIII age_oi_bauk_oioy, being_paro_bbaoba_bec
	HAAS	Irma	Walter J.	of Spring Green	Mortgage	.0ct	7 1	.0:50AM	256	Pt: NW SW Sec. 7, T8N, RLE
	,			The Farmers State Bank	352106	1966		0.50 43	332	W-1 220 256
y synamia na manana na isak mahani na isak mahani na manani na kanani na kanani na man	.HAAS	-Irma	Walter-J.		Assign.L.C. 353133 W.Deed	1966		.U.5U-AI	334 <sup>1</sup> 273	Volume 330, on page 156 TNE4NE4; SE4NE4; SW4NE4; NW4SE4 Part SW4SE4 All in
A MEMBERS COMPANIES OF A MERCAL PROPERTY AND AND ADMINISTRATION OF A MEMBERS OF A M	HAAS	Esther	Ludwig	John F. Schweitzer, etux		1966	129110	00 AM	334	Sec. 23 TION, R3E.
	HAAS	Esther	Ludwig	John F. Schweitzer, etux	3531344 N Q.C.Deed	Dec.		LO:00 A	M 275	Part SW4SE4; Sec. 23, T10N, R3E
	HASZ	Arnold	Martha	Buford L. Smith, etux		1967	ہ اہا ا	3. 30 PM	331	W2SE4 Sec. 12, TllN, R3E.
	ya wa <u>an anda wata ee waasada amuu ahaa amuu ahaa ahaa ahaa ahaa aha</u>	V AND THE PLANT AND THE PARTY OF THE PARTY O			W.Deed353994	Jan. 1967		2:30 PM	335	The state of the s
	HASSE A	Amanda	Manager 7	Otto H. Hasse, etux	W.Deed	Mar.	15 8	30 AM	521	St SEt Sec. 22; NWANEL Sec. 27; Tlln, R3E;
	HASSE	-	Margy L. Otto H.	Farmers & Merchants Bank-	353995 Mortgage	1967 Mar.		8:30 AM	239 341	Swanwa M Nwaswa Sec. 27 Tiin R3E; Sa SE4 Sec. 22 Tiin R3E; Nwanela Sec. 27 Tiin R3E
	and the design of the second s		Luella	The Farmers State Bank	355580	1967			241	
	HAAS		LaVerne Linda R•	of Spring Green	Mortgage_	July 1967	_7_ _1	:20 PM	_185 338	Pt: Assessor's Lot 31, Village of Plain
	HASZ		Roger R.	Joseph F. Bisztriczky, etc	x W.Deed	Aug.	23; 8	3:45 RM		Part NE Sec. 2, Tlln, R6E, City Baraboo.
	***************************************		Linda R.	Man Donahas Matiana 7 Danie	356316	1967		,	21,2	North to of Lots 1 and 2, Block 1, English
- Middle from the market and recognition of the state of	HASZ		Roger R.	The Baraboo National Bank	1 10000	1 1 7 0 1		:45_PM		Addition to the City of Baraboo
	HAAS	Irma	Walter	State Bank of Lone Rock	Mortgage	Sept_	14.8:	30_AM_	_303	Lot_3,_Blk_5,_Village_of_Plain,_except_E_16_ft
	HAAS	Tama	Walter T	Village of Samine Concer	359477 Q.C.Deed				343 185	Pt. Nw Sw sec. 7, T 8 N, R 4 E
			Walter_J.	Village_of_Spring_Green	360497	1 7968	1 1	ĺ	3),),	
CASE MATERIAL AND AND AND AND AND AND AND AND AND AND	HAAS	Irma	Walter Lorraine	Frederick W. Viney, etux	W.Deed 361147	July	5_8	:30 AM	344 421	Part Lot 3, Block 5, Village of Plain.
H	IAAS		Monroe	Benjamin A. Duzinski, etux	,W•Deed			20 PM		(Pt: SE' SE' Sec. 1-9-6) Lot 5 Blk 2 Steidtmann's Add to Vil of SaukCity.
		<u> </u>			361247	1968		•	345	
- and supplementary transport on the state of the state o	HASZ, Estate	Arthur-F.	Lorraine	Emma Hasz	Fin.Jdgmt.		_13 4:	:30_PM		Pt: Lot 49 of Assessor's Plat, City of Reedsburg, etc
	HAAS		Monroe_	Sauk City Farmers & Citizens Bank,	361825 _ Mortgage	1968 Sept	16 1	:25PM	248 32	N 38 ft Lot 6, & S 38 ft Lot 7, Blk 6, Turner & Grubb's Add to Village of Sauk City
a a mingration of a financial processing and a second or an entropy of the control of the contro	ALL THE PERSON AND ADDRESS OF THE PERSON ADDRESS OF THE PERSON AND ADDRESS OF THE PERSON AND ADDRESS OF THE PERSON ADDRESS OF THE PERSON ADDRESS OF THE PERSON ADDRESS OF THE PERSON ADDRESS OF THE PERSON ADDRESS OF THE PERSON ADDRESS OF THE PERSON ADDRESS OF THE PERSON ADDRESS OF THE PERSON ADDRESS OF THE PERSON ADDRESS OF THE PERSON ADDRESS OF THE PERSON ADDRESS OF THE PERSON ADDRESS OF THE PERSON ADDRESS OF THE PERSON ADDRESS OF	/>-		Annual An	Land Cont	1 1968	l	1:30 AM	347	Village of Sauk City E 70 ft Lot 5 & E 70 .t. Lot 6 Blk 23 Orig.Plat/
THE RESIDENCE PRESENCE AND ADDRESS AND ADD	HAAS	(Mrs)_Cecelia	Patricia J.	Lucille Wieneke	364074	1969	ii	The same of the sa	250	Lot 9; No Lot 8, Block 2, Cummings' Addition to
Strategiere in process, photograph of the Appropriate Strategiere same of the Strategiere and the Strategi	HAAS		Stanley E.	Bank of Prairie du Sac	Mortgage	Feb.	26 9	:30 AM	385 250	the Village of Prairie du Sac.
	HAAS	Joseph H.	Mary M.	State Bank of Cazenovia	36lı26lı Mortgage	1969 Mar.	14 8	30 AM		Pt N Sec. 10, Tl3N, R2E;
					364408	1969			349	
- Martin Salakana , a dikat merekana dan mirananyakan salam salam salam salam 1970 - 1970 - 1970 - 1970 - 1970	HAAS	Joseph H.	Mary M.	Elmer J. Haas, etux	W.Deed 364896	Mar. 1969	25 2:	50 PM	243	Part N2 NW4 Sec. 10, T13N, R2E; S. of Highway Q.
	HASZ		Phyllis E. Norman A.	LaVerne Bergman, etux	W.Deed	Apr.	30 8	3: 30 AM		Pt Ass. Lot 267, Ass. Plat, City Reedsburg.
enterfish distributions on companying program worklich in stem over terribite and in	a processor grandere e e e e e e e e e e e e e e e e e e	AND THE RESIDENCE OF THE PROPERTY OF THE PROPE	and the two objects commenced with the above strates in the later way a group has a	and the state of t	365253	1969			251	
IN COLUMN TO THE PROPERTY OF T	HASZ, Etal		LaVeta Lorraine	Arthur A. Luetkens, etux	Satn.	May 1969		:15 A		Volume 154 of Mortgages on Page 556.  S 10 ft Lot 5 & all Lot 4 Blk 4, Steidtmann's Add
	HAAS	•	Monroe	Donald Santo, etux	365565 W.Deed			3:30 AM	350 523	Village of Sauk City.
ustaminentalism appears to compress, the self-time determinent in the appearations plant in the company and interest in the	a rapaga apparar angga angga angga ang pap papparan anga pan anamata at anamata at a ta mana ba ta ta ta ta ta	77 3 3 32	A service and the service of the ser	Table 1 and	365694	1969	İ		252	Iot 2, Block 2, Schwarz's Add., Vil. Sauk City, Being Part Swa SE Sec. 1-9-6;
	HAAS.	Edward M.	Susan Lorraine	Bank of Prairie du Sac	Mortgage	June 1969	12   1	.:50 PM	167. 352	Being Part Swa Sec. 1-9-6; Part Lot 6, Part Lot 7, Block 6, Turner & Grubb's
	HAAS		Monroe	Lavina Schmitt	367176 W.Deed	Sept.	26 9	:55 AM	473	Add. to Vil. of Sauk City.
	UÀ ∧ €	Anna		Kenneth Bindl, etux	367661 W.Deed	1969	31 0-	30 AM	353	Lot 1, No Lot 2, Block 12, Village of Spring Spring.
	HÀAS	and also received the second of the second of the second different plants and the second seco			367664	1969	7 7 5	AM UC	181_ 353	OF-20-5
	HAAS	Anna	Tydie	Kenneth Bindl, etux	Agreement	0ct	31 9	:30 AM	182	Lot 1, Na Lot 2, Block 12, Vil. of Spring Green.
	HASSE		Lydia Simon	Gen. Telephone Co. of Wis.		Dec.		30 A	¥ 681.	Part NE Sec. 8, TllN, R3E;
I I SEPTION THE EAST CONTROL TO SERVE AND A SERVER ASSESSMENT CONTROL TO SERVER ASSESSMENT AND ASSESSMENT ASSE	HASSE	ALL REPORTS OF THE PERSON OF T	Margy L. Otto H.	Gen. Telephone Co. of Wis	369103	1970	1		354 703	A CONTRACTOR OF THE PROPERTY O
				dere terebuone on or MTS	Esmt. 369661	Mar.	9 8	3:30 AM	<b> </b>	Part E'z SW4 Sec. 3, Tl3N, R2E; Part: Wz SW4 Sec. 3,
	HAAS		Lorraine Orval	Arthur W. Voigt, etux	L Contract	Apr.		30 AM		T13N, R2E.
	UAAC Estate	Coores M	a official tribute arrowment in	Today of the second sec	36 <b>9</b> 869	1970			356	Green. Lot 1 Block 12, Original Plat Village of Spring/
LANGE OF THE PROPERTY OF THE P	HAAS, Estate	George M.	Lorraine	Anna Haas	W. Fin. Jdg 371569	mt.Apr   1970	- 20_	2,340 P	29 358	TOO I DIOCK IE, OLIGINAL FIRD VILLIAGE OF SPITING
	HAAS, Etal	Joyce	Monroe	Wilfred B. Frosch, etal	_Affidavit	Aug.	203	:05_PM	_120	Pt; Lot 7 Block 2, Original Plat Sauk City.
		•		Popold Moneball	371579 W.Deed	1970		:30 AM	358	Pt: N Sec. 10, T13N R2E.
	HAAS	Elmer J.	Lorraine	Ronald Marshall, etux	372134	1970		i	] 358 [	t: Lot 10 and Pt; Lot 11 Block 6, Turner & Grubb's
	HAAS	-	MOnroe	Richard J. Skalitzky, etu		Sept. 1970	28	1:35 PM		Addition to the Village of Sauk City.  Pt; Lots 10 and 11 Block 6, Turner'& Grubb's
	HAAS		Lorraine Monroe	Farmers & Citizens Bank	372135 Mortgage		28	1:35 PM	257 602	Addition to the Village of Sauk City.
-mandager a content de mande repai advisione et aprimer dels delses delses delses dels delses delses dels del	under Makke - Make perdekter und der Meiste ungemeinte Make Merkente der Merkente der der Merkente der Merkente •				373388	1970	1 1		259	
	HAAS		Ludwig	John F. Schweitzer, etux	Satn.	Dec. 1971	31	2:00 PI	11 -	Volume 238 of Mortgages on page 393.
	HASSE		Margy L. Otto H.	Farmers & Merchants Bank	373397 _Mortgage	Jan.	4 8	:30_AM	259 _66	SWAWA & NWA SWA Sec. 27, Tlln, R3E. Sase Sec.22, Tlln, R3E. MANEA Sec. 27, Tlln, R3E.
	·				373910	1971	350		360	The West 30 feet of Lot 7, Block 11, Original
	HAAS	Irma	Walter_J	Paul Carpenter General Telephone	W.Deed 373950	e <b>n.</b> 	T.(  g	A_ا_∪ز ۱۰	u_420_ ∥ 360	The West 30 feet of Lot 7, Block 11, Original Plat, Village of Spring Green.
	HASSE	Eileen	Laverne E.	ompany of Wiscorsin	Easement	Feb.	22 8	00 AM	444	Pt: SELSE Sec. 2, TllN, R3E, Town of Washington.
	HASSE	Eileen	Laverne E.	General Telephone Company of Wisconsin	373951 Easement	1971 Feb	22 8	:00 AM	360 445	Pt: W-NW- Sec. 12, TllN, R3E, Town of Washington.
	radicaters and the groups and decomposition and the second and are a tree to a second and a reason and a reason and a second and a second a second a second a second a second a second as second a second		Lorraine M.		375099	1971		ļ	260	Lot 9 Pt: Lot 10; Pt Lot 11; all Lots12. 13.1), & 1k
. lH	IAAS	***	Monroe B.	Farmers and Citizens Bank	Mortgage_	May_	_14 _2	2:55.PM	_607_	Blk 8, Turner & Grubb's Add Village of Sauk City.

FAULTLESS RECORD IN GRANTOR DATE OF RECEPTION NO. OF INSTRUMENT I. BOOK DESCRIPTION OF LANDS GRANTEE GIVEN NAMES GIVEN NAMES KIND OF INSTRUMENT 2. PAGE MONTH DAY HOUR A TO K L TO Z 375493 1971 261 HASSE Esther La Verne Hasse, et al 177 June\_7 8:30 Volume 230 of Mortgages on page 4. Satn. 1971 376774\_ .262 \_3:30 PM Volume 186\_of Mortgages\_on\_page\_285. HASZ, Etal Lavita Fred\_Zantow,\_etux .460. X\*X\*X\*X\*X\*X\*X\*X\*X\*X\*X\*X MASSX\*Kexavex Lorraine .380950.... 368 1972 Monroe Russell Pieper, etux HAAS May\_ 2 8:40 .305 Pt: Fraction 3 Sec. 12-9-6 W.Deed\_ 381246 Q.C.Deed 1972 15 8:30 AM HASSE, Etal Eileen Pfaff Esther Pfaff May Land in Sec. 15, TllN, R3E, Town of Washington. Lorraine M. S 45.6 ft Lot 13 & N 34.2 ft Lot 14 Blk 8 Turner & 383971 1972 371 David E. Lukens, etux -HAAS. Monroe B. Grubb's Add Village of Sauk City.
S 11.4 ft of Lot 11 all Lot 12 & N 11.4 ft of Lot W.Deed Sept. 12 10:05 \_105 Lorraine M. 388127... 1973 HAAS Monroe B. W. Deed 13\_10:15 13, Block 8, Turner & Grubb's Add. Vill. Sauk City Nestor\_F.\_Dresen,\_etux \_Apr. 388145 Lot 9 plus north 22.8 ft of Lot 10; in blk. 8 1973 Lorraine M. W. Deed 16 8:30 18 Gilbert O. Gasner Apr. AM HAAS Monroe\_B. Turner\_and\_Grubb!s\_Add.\_Village\_of\_Sauk\_City... Pt: Lot 10 & Pth Lot 11 Block 6, Turner & Grubb's Addition 388775 1973 375 Lorraine Monroe 15 HAAS Lawrence W. Skalitzky, 10:50 AM to the Village of Sauk City. 388924 1973 Joan The Baraboo National Bank 22 10:30 Emil J Mortgage HASSE Pt:SE Swa Sec. 35, T12N,R6E May 313 388950 1973 Cons. Real Est May 275 HAAS Irma Walter J. 23 8:30 MA.334\_ Bank of Spring Green ... Pt: NW SW Sec. 7, T8N, RLE Sec.-Agmt. 391912 1973 278 16 10:00 Mortgage Pt:  $NE_{1}^{1}NE_{1}^{1}$  Sec. 32, TllN, R3E Fermers & Merchants Bank Oct. AM - 274 HASSE Cheryle A Roger W. 392513 .... 1973 379 Paul Sr. Cert. Term. 9:55 AM HAAS, Estate Katherine Haas 81 Nov. 13 Pt. Swa. 5-9-4, also described as pt. Assess. Lot 13. 1973 279 Joan Emil J. The Baraboo National Bank Nov. 197 81 Pt:  $SE_{4}^{+}SW_{4}^{+}$  Sec. 35, Tl2N, R6E. HASSE 20 \_2:35 PM 379 399 Lorraine Pt: Lot 14 all Lot 15, Block 8, Turner and Grubb's and Contract Dec 8:30 Dean Haas Add. Village of Sauk City. Monroe HAAS 1974 394198 41 Pt: Lots 5 & 6 Blk 23, Orig. Plat, Vil. Sauk City. Mar. 18 8:30 AM Mrs.) Cecili W. Deed Lucille Wieneke(Powers) HAAS 1974 Lorraine 396603 488 W. Deed July 19\_ 8:30 Pt: E3SW Sec. 3, Tl3N, R2E. Pt: W3SW Sec. 3, Tl3N, R2E Orval Arthur W. Voigt, etux HAAS 397942 1974 pl.Tran.Jt; Oct. 384 Volume 334 of Deeds on page 356. ..3. 10:45 AM Arnold T Martha\_Hasz HASZ, Est 285 Volume 202 of Mortgages on pg. 432. 399063 1974 Volume 256 of Mortgages on page 682 Dec. 19 8:30 AM HAAS Agatha H. Lyman F. Otto J. Bloechl, etux Satn. . 386 399453 1975 NWLSWL, SWLSWL Sec. 1, & SELSEL Sec. 2, Tlln, R3E. 21 8:30 AM 509 SanElsec. 11, Tlln, R3E, etc. Eileen Larerne Hasse, etux W. Deed Jan. HASSE Laverne 700011 1975 North-West Telephone Company 185 HAAS Orval 6 11:40 AM Pt. SE4SW4. Sec. 3-13-2. Town Woodland. Easement Mar. 286 400077 1975 350 Irma Walter J. Bank of Spring Green Mortgage Mar. | 11 | 4:15 PM Pt:  $NW_{LL}^{\perp}SW_{LL}^{\perp}$  Sec. 7, T8N, R4E HAAS 400281 1975 387  $SE_{\mu}^{1}SW_{\mu}^{1}$ ;  $NE_{\mu}^{1}SW_{\mu}^{1}$ ;  $SE_{\mu}^{1}NW_{\mu}^{1}$ ; Sec. 7, T9N, R6E.  $NW_{\mu}^{1}SW_{\mu}^{1}$ 26 10:00 AM W.Deed HAAS Edward M. Susan G. Russell D. Steinhorst Mar. Sec. 7, T9N, R6E. 400895 1975 Margy L. May\_ Otto H. 5 8:00 AM 76  $\|SW_{1}^{1}NW_{1}^{1}$  &  $NW_{1}^{1}SW_{1}^{1}$  Sec. 27, TllN, R3E Land Contr HASSE Earl O. Goetsch, etux 401374 388 1975 HASSE, Etal 3 404 James Lynn E. Palmer, etux-W. Deed June 10:50 AN Pt: Lots 2 & 3 Blk 46 City Baraboo form. Adams. 401516 Mary HASSE 639 June 12 8:30 AM Ronald Norman Ahlstrom, etal Mortgage Pt: Lot 4 Blk 1 Logan's Add. Vil. Loganville 288 Linda R. Baraboo Federal Savings 402092 1975 Note 1,2,3,/English's Add. City Baraboo July 17 11:10 AM 349 Mortgage HASZ: Roger R. and Loan Association . Baraboo Federal Savings 404507 1975 291 HASZ Nov. 28 3:20 PM Pt:  $SW_{\mu}^{1}NE_{\mu}^{1}$  Sec. 2, TllN, R5E Janis M. Steven H. 115 and Loan Association Mortgage 103 407431 1976 May 18 8:30 \_\_231 104  $SE_{\mu}^{1}NW_{\mu}^{1}$  Sec. 29, TllN, R5E w/except Joyce Rose Thoresen \_\_ HAAS. David William Haas Q.C.Deed AM 1976 June 24 8:30 HAAS Walter J. AM457 Volume 286 of Mortgagesonpage 344 Arthur D. Baryenbruch, etal Irma Satn 408237 1976 104 24 8:30 Juen 458 Pt:  $NW_{\overline{u}}^{1}SW_{\overline{u}}^{1}$  Sec. 7, T8N, R4E HAAS Walter J. Bank of Spring Green Mortgage ΑM Irma 408556 104 1976 9 8:30 AM 898 HASSE, Etal Robert Pfaff Land in Sec. 15, TllN, R3E, Tn. Washington-See Redord Q.C.Deed Eileen July Florence M. 411203 108 1976 irst Federal Savings and 916 110 Nov. 15 8:00 AM Pt: Lot 8 & 9 Blk 47 Orig. Plat Vil. Sauk City, etc. .HASSE\_ Donald F. Loan Association of Madison Mortgage 1976 411906 Wa Lots 4 & 5 Blk 8 Vil. Westfield now Loganville Emilie Hasz Cert.Descent Dec. 20 11:15 62 August W. HASZ, Est. 110 412305 1977 Gladys Pt:  $NE_{\pi}^{1}NE_{\pi}^{1}$  Sec. 13, T8N, R3E W. Deed Jan. 10 8:30 607 Lloyd R. Mattix, etal HAAS Henry Undivided one-half interest in:  $S_{\overline{c}}^{1}NE_{\overline{u}}^{1}$  Sec. 5; 412592 1977 68 HAAS, Etal Jan. 25 10:30 AM Pt:NonE Sec. 5;Pt: Swi Sec. 4, Tlln, R6F W. Deed Eva Gordon Martin 412683 1977 111 Pt: SE SEL Swil Sec. 5, T9N, R4E (Assessor's Lot 13 Vil)
Pt: Swil Sec. 5, T9N, R4E being Pt: Assessor's Lot Jan. 31 8:30 214 Katherine Affidavit. AM HAAS Katherine Haas 1977 Jan. 31 8:30 111 412684 215 Steven C. Ruhland, etux W. Deed 13 Assessor's Plat Vil. Plain HAAS Katherine 1977 Jan. 31 412685 8:30 AM 216 HAAS Katherine Steven C. Ruhland, etux W.C.Deed Easement Pt: SELSWL Sec. 5, TON, R4E(Assessor's Lot 13 Vil. Plain.)  $W_{\overline{2}}^{1}$  Lots 4 and 5 Block 8 Village of Westfield 111 412811 1977 Feb. 8 400 11:00 AM now Vil. Loganville Emilie Robert C. Austin, etux W. Deed HASZ, Etal Lot 8 and Pt: Lot 7 Block 9 Turner & Grubb's Add. Vil. 114 414756 1977 17 4:03 592 HAAS Michael L. Jr Thomas J. O'Donnell, etux Mortgage May Sauk City Joan K. Linda R. 416576 1977 117 Baraboo Federal Savings HASZ 539 Na lots 1,2,3 Blk. l English's Add. City Baraboo. Mortgage 26 9:55 AM Roger R. and Loan Association July Undivided one-half interest in: Lots 4 & 5 Block 416681 1977 117 692 8:30 ΑM HAAS, Est. John A. Anna M. Haas Fin. Jdgmt. Aug. 1 l Village of Plain 118 Undivided 1 int. in Lots 4 & 5 Blk 1 Vil. Plain 417212 1977 Edward being Pt:  $NE_{L}^{1}NW_{L}^{1}$  Sec. 8-9-4 Walter HAAS, Etal 22 8:30 AM 460 Mrs. Anna William L. Schluter, etux W. Deed Aug. 124 421310 1978 Volume 281 of Mortgages on page 393 Satn. 425323 701 HASZ Feb. 23 LaVeta Harlow Jarvis, etal 130 929 197 8:30 Steven H. Q.C.Deed Aug. 4 HASZ Janis M. Hasz Pt:  $SW_{\underline{u}}^{1}NE_{\underline{u}}^{1}$  Sec. 2, TllN, R5E Jamie K. 426184 1978 132 Lot 24, Fairview Terrace Add., Village of Spring Green. Sep. 8 8:30 HAAS Kenneth E. Bank of Spring Green C.R.E.S.Agt AM 319

42-A

DE LOCATE NAME BY REFERENCE TO KEYTABLE IN FRONT OF THIS SECTION.

( 42-A

FAULTLESS RECORD INDEX  G	GRANTOR			1. NO DE INSTRUMENT	DATE	OF I	RECEPTIO	ИС	1. воок	
SURNAME	GIVEN NAMES A TO K	GIVEN NAMES L TO Z	GRANTEE	1. NO. OF INSTRUMENT 2. KIND OF INSTRUMENT	11 1	DAY	HOUR	PART OF DAY		DESCRIPTION OF LANDS
Haas	Jamie K. Kenneth E.	,	Bank of Spring Green	426240 Mortgage	1978 Sep	11	8:30	AM	132 408	Pt: SE <sup>1</sup> / <sub>4</sub> SE <sup>1</sup> / <sub>4</sub> Sec. 12, T8N, R3E
AAS		Lorraine Monroe	Dean Haas	427814 W. Deed	1978		8:30	) AM	134 1 813 135	Pt: Lots 14 and lot 15 Block 8 Turner and Grubb Add. Vil. Sauk City Vendor's int. in L.Contract Vol.388,p.76; S1SE14
ASSE, Estate		Otto_A,	Margy L. Hasse	Cert.Term.	Dec. 1978			MA_(	1824 136	Vendor's int. in L.Contract Vol.388,p.76; S\(\frac{1}{2}\)Sec.22,TllN,R3E; NW\(\frac{1}{4}\)NE\(\frac{1}{4}\) Sec.27,TllN,R3E.  Lot 15 & Pt: Lot 1\(\frac{1}{4}\), Block 8, Turner & Grubb
AAS	Dean R.	Linda R.	Bank of Prairie du Sac	Mortgage 429420	Dec.	T I	10:45		342 137	Add., Vil. of Sauk City.  No lets 1, 2 & 3, Block 1, English's Add.
ASZ	Florence M.		Wisconsin Finance Corporati	431582	1979		9:55		517 140	to City of Baraboo.
ASSE Est. by Per.	Donald F.	-	Herman V. Mack, etux  Douglas J. Blakeslee, etux	W.Deed 432891 x Per.Rep.Dee	May 1979	17	10:45	AM AM	775 142 1 910	Pt. lots 8 & 9 Blk. 47 Orig. Plat Vill. Sauk City Pt. lot 5 blk 5 Dwinnell's Add. City Reedsburg
ASSE, Est. by Per. ASSE, Etal	Allen L. Donald E.	Laverne E.	Douglas J. Blakeslee, etu	432892 ux W, Deed	1979 U July	9	10:15		142 1 911	Pt. lot 5 Blk 5 Dwinnell's Add. City Reedsburg
AAS	Jamie K. Kenneth E.		Bruce D. Ohlsen, etux	433370 W. Deed	1979 Aug.	9 2	8:30	) AM	143 1 768	Lot 24 Fairview Terrace Add. Vil. Spring Green
ASSE	Cheryle A.		Farmers and Merchants Bank		1979 Aug.	27	1			Pt. NEuNE Sec. 32, TllN, R3E
AAS	Elma_K		Charles J. Flotkoetter, etu	434561 ux W.Deed 435324	1979 Sep. 1979	24_	8:30	AM	145 686 146	Parcel 18 Cert. Survey 19 rec. Vol. 1, page 19 c
ASZ	Janis M. Joan	100	Donald A. Selje, etux	435324 W.Deed 437983	0ct. 1980	25	3:20		877 151	Pt. SWHNEH, Sec. 2, TllN, R5E.
ASSE	Emil J		The Baraboo National Bank	C R E S Agt	Mar 1980	26	3:10		265 155	Pt SELSWL Sec 35,Tl2N,R6E, City of Baraboo Lot 2 Blk 8 Vil. Plain in
	Gerald T.	Michael_J Pauline, Rebec Mary Elizabeth	Bank of Spring Green	Mortgage 441216	1980	)	3:25		156	SE <sup>1</sup> <sub>4</sub> SW <sup>1</sup> <sub>4</sub> Sec 5,9-4  Lot 26 Goldfinch Add.Lake Redstone Sub.,etc.
ASE_, Deceased	James C. Charles I.	Mary LIILASCO.	Pauline Haase Charles I. Haase, Deceased	Q.C.Deed 441217 ed Death Cert	1980		3:25 3:25		156	Death Certificate - See Record
ASSE	Eileen	LaVerne E.	Paul G. Hasse, etux	441401 Land Cont.	1980 Oct.		8:30		156 828	WZSWI, Sec. 1; SEINEI & SEISEI, Sec. 2; NZNWI,         12; SWINWI & NZSEINWI, Sec. 12; SZNEI, Sec. 11-
IASSE	, And whether to the same and t	Margy L.	Ronald Hasse, etux	441482 Land Cont.	1980 • Oct.	9	8:45		157 11	SZSEL & NWLNEL Sec. 22. Tlln. R3E.
ASSE	Eileen	Laverne E.	Paul G. Hasse, etux	441637 Land Cont. 441683	1980 0ct. 1980	. 17	8:30	MA C		
ASZ		Linda R. Roger R.	Wisconsin Finance Corporat	tion Mtg.	0ct.	. 20	10:00		159	City of Baraboo.
ASSE		Margy L.	Ronald Hasse, etux	Q.C.Deed 442963	Dec.	.  .8.	8:30		1 1	Reel 157, Image 11, Pt. NEUNEU & NWUNEU, Sec. 27, TllN, R3E. First Amendment to the Original Declaration of
ASSE, Etal	James R.		Elizabeth Evenson, etal	Amend.Decl.	Dec.	_3 <u>0</u>	3:00	PM /	107	Northridge Square Condominium
						ļI				
		-					~ ~ ,,, ,			
							» Michael Marian (Marian)			
victor a Mandaladara administratori ricolto ricolto foi del fatto para est. e e e e e e e e e e e e e e e e e e e	AND A SECOND CO. 10 CO.									
						1	!	""		
					AL 1985 11 - 700 700 1 - 4	1.		P 001 A011 4		
!		-	<u> </u>				-			
	- 1,000 107000 10700000000000000000000000							1. 1	-	
		.								
						1				
		-							- 44.00 70 40 10 70 50 70	
						[]		1		
					-					
	, and the same and				)					
							, ,			
				,			7 TO 7 TO M. M			
!										1
		[					AL HOU SHARAS HAVE AND AND			t
<u> </u>		<u> </u>		- 35 / 5 / 1	<u>'</u>		<u> </u>	<u> </u>	. manametriconomiconomico (serio deservizare mer )	



LOCATE NAME BY REFERENCE TO KEYTABLE IN FRONT OF THIS SECTION.

	FAULTLESS RECORD INDEX				i						H. C. MILLER CO., MILWAUKER Y-86984
	SURNAME	GRANTOR  GIVEN NAMES A TO K	GIVEN NAMES L TO Z	GRANTEE	1. NO. OF INSTRUMENT 2. KIND OF INSTRUMENT	DATE	DAY	HOUR OF	ART DAY	1. BOOK 2. PAGE	DESCRIPTION OF LANDS
				City of Baraboo, Wisconsin	348460	1966	-		$\dashv$	327	Pt: NE NE NE Section 34 Tl2N R6E Village of
	HAHN	Edgar		a_municipal_corporation	W. Deed 348795	Jan 1966	26	_3 <u>:</u> 00. P	M L	552	_West_Baraboo, Sauk_County, Wis.
	HAHN .	Herbert H.	Vernice	Federal Land Bank, St. Paul		Feb.	25	10:30		233 641	E'z SE'z, Sec. 28, E'z NE'z, Sec. 33, all in TllN R4 E.
	HAHN .	Herbert H.	Vernice A.	Richland Center Federal Savings & Loan Assin.	350302 Mortgage	1966 June	1).	8:30 A	M .	_235 _403	Part of Assessor's Lot 272, City of Reedsburg.
A THE RESIDENCE OF THE RESIDENCE OF THE PROPERTY OF THE PROPER	kkina ka 2 - V- a 2 k 3 - <del>Jenes versenda an</del> 12 e vende, ner H - Ven elkolerde reite - <del>Andreid de</del> P	The state of the s			350514	1966				235	
	HAHN, ETAL By: Gdn.	Donna Fuhrmar	in	Doris M. Fuhrman	Satn. 352514	1966		_8:30_A	·	333	_Volume_231_of_Mortgages_on_page_482.
	HAHN	Edgar		City of Baraboo	R.E.Option 352808	1966	T	9:55 AM			Part S2 NE4NE4 Sec. 34. Tl2N, R6E, Vil.West Barabo
	HAHN, Estate	Edward .		Elsa Hahn	Cert-Term 352872	Nov.		10:40	AM	333 694 <b>334</b>	$\frac{N_{2}^{\frac{1}{2}}}{N_{2}^{\frac{1}{2}}}$ of Lot 7, South 40 feet of Lot 8, Block 3,
	HAHN	Elsa	. I amazana amazana da maz	Homer R. Hutchens, etux	.W.Deed	Dec.	5	8:30 AI	M ,	38	Friede's Addition to City of Reedsburg.
	HA HN	_Edgar		City_of_Baraboo	353321 _W.Deed	1967 Jan.		2:45 P	M	334 413	Pt: St NEt NEt Sec. 34, T12N R6E.
	HAHN	Edgar D.		City of Baraboo	354959	1967	1 1		- 11	337	Pt: NE <sup>1</sup> 4 NE <sup>1</sup> 4 Sec. 34, Tl2N R6E
	HAHN, Estate	Eda		Ralph Henry Hahn, etal	Easemen t 355244 F. Jdt.	1967 June	13	11:45 A 1:15 PI	м	337 381	W 242 Feet Lot 18, Block 13, City of Reedsburg.
	HAHN, Etal	Emma	R.H.	Humane Barn Equip.Co. Inc.	355956	1967			1	241	Volume 206 of Mortgages on Page 629.
		riima .		Inc	355057	Aug. 1967		9:15 A	11		Pt: Blk 3 Orig Plat, City of Baraboo
	HAHN, Etal		R. H.	Humane Barn Equipment Co.	Affdt. 355985	Aug. 1967	11	9:15	AM	338	See Volume 296 of Deeds, Page 354.
	HAHN	Florence	Lawrence H.	Ralph Henry Hahn	Q.C.Deed 357147	Aug. 1967		8:30 A	ΔM		1/3 Int: W 24 ft.Lot 18 Blk 13, City of Reedsburg.
	HAHN	Edgar		Village of North Freedom	Q.C.Deed	0ct.	24	2:15 P	М	65	Part NE Sw Sec. 2, Tlln, R5E; Vil. N. Freedom
	HAHN	Herbert		Sauk County	357422 Hwy . Conv.	Nov	9	1:05 P		364 364	Part NE NE Sec. 33, TllN, RLE;
	HAHN		Lillian E.	Orville K. Hahn, etux	358928 L.Cont	1968 Mar.		_8:30 A	- 44 -	342 386	Wiz SEig Swineig, Sec. 7, Tiln, Rhe;
	HAHN	Dolores J. Edmund H. Jr.	naru i serne medicalekteri (1868-1864) balikalir praivansk skunstano zago i	Baraboo National Bank	359890 Mortgage	1968		8:30 A		245 626	Part E W SW 4, Sec. 7, TllN, R7E; (right of way across above)
<ul> <li>version for the control of the control</li></ul>	HAHN		Vernice	Roger Hahn, etux	360614	1968		8:30 AI		344 529	E's SE's Sec. 28; E's NE's Sec. 33, All Tlln, RhE; Containing 160 acres more or less.
**************************************					1 JULE 4/ U	1968				248	
replacementals tolera constitutiva constitutiva proprior proprior con the second of the second of the second of	HAHN	Hulda Arleen Louis		Harold W. Hahn, etal	Satn. 362499	1968		8:30		346	Volume 193 of Mortgages on Page 312.
	HAHN	Harold Walte	r	LeRoy A. Schanke, etux	<b>W. Deed</b> 363552	0ct. 1969		8:30 1	AM	249	Part NE SE Sec. 12, T12N, RhE;
	HAHNNHAH	_Elsa	D	Robert Zietlow, etux	Satn. 364858	Jan. 1969	7	_3:05.P	M .	642	Volume-196 of Mortgages on page 252
·	IAHN	Donna Herbert	Roge <b>r</b> Vernice	Saint Paul The Federal Land Bank of/	Mortgage	Apr. 1969		_3:30 P	M		E'z SE' Sec 28; E'z NE' Sec. 33, all Tlln R4E.
	HAH N	Edgar D.	, ,	Dayl F. Sorg, etux	305384 W.Deed	May	28	2:20 P	M	362	Part SW4 Sec. 34, Tl2N, R6E; ETC
	HAHN	Donna Herbert	Roger Vernice	General Telephone Company of Wisconsin	365480 Right of Way	1969		8.20	A 3/	350	Part NE Sec. 33, TllN, RLE;
or information plants about the county and administration of the county	TA TET	Dolores J. Edmund H. Jr		The Baraboo National Bank	365833	1969				.252	Pt: E's W's SW's Sec. 7, Tlln R7E; W's SE's SW's Sec. 7. Tlln R7E.
	HAHN				Mortgage 366277	1969	-/-	10:110 A		268 351 418	
To the term of the property of the second sec	HAHN	Donna		Thorp Finance Corp.Reedsbur	g_Assign.L.0	1969	k	- 1		353	Volume 344 of Deeds on page 529.
	HAHN	Goldie B.	Lawrence W. S	r. Charles R. Bass, etux	L.Cont367939	0ct.	1 ' 1	11:55	AM]	_ 190_	Part Lot 22, Assessor's Plat, Vil. of LaValle.  now city of Reedsburg
	HAHN	Donna <sup>F</sup> uhrman	n	Doris Fuhrmann	W.Deed	Nov.	1-19	8:30 <i>I</i>	AM.		Undivided 1/5 of N 1/3 Lot 5, Blk 6 Village/
	HAHN	Edgar D.		Bank of North Freedom	368408 Mortgage	1970 Jan.		-8:30 A	M.	254 464	Pt: NE <sup>1</sup> 4 SW <sup>1</sup> 4 Sec. 2-11-5
	HAHN	Edgar D.		Dayl F. Sorg, etux	370206 ₩.Deed	1970 May	. 22	2:1:0 P	М	356 313	(Inc. Lots 1 thru 12 incl. First Add to Ritz Corner Pt:So NEWE Sec. 34, T12N R6E.
	HAHN	Harold T.	•	Miles Homes, Inc.	370489 Mortgage	1970 June	8	8:00_	ΔМ	256 233	Lot 13 Martin Addition to Lake Redstone Sub., etc.
- Agriculture (C. C. C. C. C. C. C. C. C. C. C. C. C. C	With Astronomical administration (a) and A are to your to 1 feet with magazine tests from the		R.H.		371037	1970			1	357	etb
	HAHN			J. Robert Fusch, etux		1970	1 1	_8:30 A		359	Pt: Lot 25, Blk 20 Original Plat, City of Reedsburg
IN MALE WINDOWS CO. THE VIOLENCE AND A STATE OF THE CONTROL AND AND ADDRESS OF THE STATE OF THE CONTROL AND ADDRESS OF THE CONTRO	HAHN, Etal	Edgar D.	TO BE CHIMANOSCHIC & BUCKER THE MANAGEMENT A	John A. Hoppe		1971	-			360	Sta SN 4 Sec. 26-12-6. Pt: NM 1 NW 2 Sec. 35-12-6. Conveys undivided to int of Edgar D. Hahn only under
		Edgar D.	Lillian E.	John A. Hoppe General Telephone	373952	1971	4 1	3:15 PM		360	Sta Swa Sec. 26-12-6, etc. Vol. 359 Deeds p. 579 Pt: Swa NEa & Nwa SE4 Sec. 7, Tiln, Rue, Town
	HAHN	Edmund H.	Orville K.	Company of Wisconsin	Easement 375926	Feb.	, 22	8:00	AM	1416 362	of Westfield.
	HAHN	Camille L.		Nicholas G. Hahn, etal	W.Deed	July	1	11:50	AM		Pt:_SW Sec. 2, TlON_R7E_Village_of_Merrimac
	HAHN, Estate By Adm.			Wilbur E. Krayer, etux		July.	2 .	.2 <b>:</b> 45.21	M.	362 575	Ez SW4 & Pt: NW4 SW4 Sec. 11, Tlln R5E w/ except.
	HAHN, Estate By Adm.	with will ann Edgar D.	exed	Peter_F. Weiss	376072 Deed by Rep	1971 July	8	_4:05 F	PM	362 680	Pt: SWa NWa Sec. 35, Tl2N R6E.
	HAHN, Estate by Adm./	ith will anne	red			1971		2:50 P	- ∦-	362	Lots 7 & 8 Draper's Second Sub. Vil North Freedom. Pt: NE4 SW4, NW4 SW4 & SW4 SW4 2-11-5
•			T		376262 W•Deed	1971	.	8:00 A	- ∦.	363	Pt: SW SW Sec. 22, Tl3N R3E Village of LaValle
	with	MITT WINEXEG	Lawrence W.	Douglas C, Hahn, etux	376818	1971				363	
	HAHN, Estate by Adm./ with will and	exed		Harley J. Vodak, etal Midcontinent Railway	Deed by Rep 377909	1971			∦.	364	Pt: NE SWA Sec. 2, Tlln, R5E. SLSE Sec. 3, Tlln, R5E, w/except.; Pt: NE SEA
	HAHN, Estate by Adm.	Edgar D.		United States of America	Deed by Rep. 378673	0ct.		1:40 P	M	669 264	Sec. 3, Tlln, R5E. Pt:NE SW Sec. 2, Tlln, R5E, etc
	HAHN	Donna M.	Roger W.	Farmers_Home_Administration	n Mortgage 378672	Nov.		.3 <b>:</b> 15. P	M.		ElsEla Sec. 28; ElsNEla Sec. 33, Tlln, RAE.
	HAHN	Herbert	Vernice	Roger W. Hahn, etal	W.Deed	Nov.	17_	3:15 P	М.		ELSE Sec. 28, ELSE Sec. 33, TIIN, RAE.
	HAHN	Donna M.	Roger W.	United States of America Farmers Home Administration	Fin.St.		17	3:25 P	м		Crops-livestockfarm products-equip- supplies-inventory, etc. on Flasting Sec. 28; Flasting Sec. 33-11
	HAHN	Douglas C.	Susan	State <sup>B</sup> ank of Cazenovia	379788_ Mortgage		_9	_ 8: 30	AM	265. 512	Pt:-SW4-SW-Sec22,-Tl3N-R3E-Vi-lage-of-LaValle
	HAHN	Douglas C.	Susan	State Bank of Cazenovia	381001 Mortgage	1972 May	1 1	1	- 11	200	Pt: Swaswa Sec. 22, T13N, R3E, Village of Lavalle.
		Oug⊥as U•	Duoali	Jacob Leuis OI Odzenovia	Bage		1-4-		-		

FAULTLESS RECORD INC GRANTOR DATE OF RECEPTION NO. OF INSTRUMENT 1. BOOK DESCRIPTION OF LANDS GRANTEE GIVEN NAMES GIVEN NAMES SURNAME KIND OF INSTRUMENT DAY 2. PAGE HOUR MONTH **А ТО К** L TO Z 381457 R. H. HAHN, Etal 24 10:15AM 368 Volume 206 of Mortgages on page 629. Satn. May Humane Barn Equipment Co. 386504 1973 373 Roger L. Lorna Lawrence M., Mary W. Deed 8 8:30 ΑM 254 Pt: SW SE Sec. 9, Tl3N, R3E. HAHN Adeline Anna Leverenz Jan. Pt: NE SW 4 Sec. 2, TlON, R7E, Vil. Merrimac. Pt: NE 4 373 197 30 9:10 AM 569 SW Sec. 2, TION, R7E, Vil. Merrimac. Bertha J. Hahn Jan. Peter J. HAHN, Estate . 375 707 389200. 1973 Land Contr. 6 8:30 AM Lots 5 & 6 Blk. 39, Orig. Plat Sauk City. HAHN Henry O. Charles W. Holl, etux June Richland Center Federal Savings 392506 1973 279 Pt: Assessor's Lot 272 City Reedsburg. 8:30 AM 4 and Loan Association . Mortgage Nov 13 Vernice A. HAHN Herbert H. 393346 W.Deed 380 Mary Lorna 1974 HAHN Lawrence M. Marvin A. Levy, etux · 109 Lot\_3, Ridgeview\_Sub., Town\_of\_LaValle, pt.Sw\sE4. 9-13-3. Roger L. 10 8:30 AM Jan. 394147... 1974 380 Florence Mar. 14 8:30 AM 731 Pt. No Sea; No Seas No Seas Sec. 17; No Mane 4, Sec. 19, all 12-4. HAHN Arthur W. George H. Wagner, etux. Land Cont. 394505 1974 381 Leona Kropp Schmidt, etal Q.C.Deed Apr. 290 HAHN Douglas C. Susan J. 2 2:07 PM Pt. Assessor's Lot 22, Village of LaValle. 281 256 394959 1974 Mortgage Apr. 29 8:30 AM State Bank of Cazenovia HAHN Douglas C Susan Pt: SW4SW4 Sec. 22, Tl3N, R3E, Vil. LaValle Mary Lorna 1974 383 396194 Lawrence M. Roger L. Land Cont. Robert J. Brown, etux 218 HAHN June 27 10:00 AM Lots 4 & 6, Ridgeview Sub., Town of LaValle. 67754 1974 FILED Fin.St. July 23 2:00 Oats on Pt: ESSE Sec. 28, TllN, R4E, Tn. Westfield R.S.&L Consolidated Co-Op Roger HAHN 384 Mary J., Roger L. 396978 197# 18 Lots 4 & 6 Ridgyiew Sub. Tn. LaValle Lawrence M. Robert J. Brown, etux and Contract Aug. 8 8:30 HAHN 1974 397000 Roger L., Lorn 28 Lot 5 Ridgeview Sub., Tn. LaValle awrence M., Maty J. Robert J. Brown, etux W.Deed. 9\_ 9:00 Aug.\_ HAHN 385 Land Contract and Agreement on Pt: NW SW SW 398020 63 385 .Contr.,etc Oct. 8 | 10:30 AM Sec. 3, Tl2N, R4E, Tn. Reedsburg R.H. Duane J. Holby \_HAHN, Etal\_  $NW_{\frac{1}{4}}^{\frac{1}{4}}SE_{\frac{1}{4}}^{\frac{1}{4}}Sec. 17; N_{\frac{1}{2}}^{\frac{1}{4}}SE_{\frac{1}{4}}^{\frac{1}{4}}Sec. 17; N_{\frac{1}{2}}^{\frac{1}{2}}SE_{\frac{1}{4}}^{\frac{1}{4}}$ 398110 1974 Florence 144 SE Sec. 17; N N NE Sec. 19; NE SE Pt. Sec. 17, T12N, R4E. Land Contr 116 8:30 Oct. Arthur W. George H. Wagner, etux HAHN Richland Center Federal 401102 Savings and Loan Association Mortgage 287 1975 May | 16 | 356 8:30 AM Pt: Assessor's Lot 272 City Reedsburg Vernice A Herbert H. HAHN 389 401924 1975 8 8:30 AM 43 Land Contr. Pt: Lots 18 Blk, 13 City Reedsburg July Ralph Henry Peter E. Spatz, etal HAHN 401963 389 1975 Roger L., Lorna 78 Robert J. Brown, etux · W.Deed Lawrence M., Mary J. July 9 \_11:20\_AM Lots 4 & 6 Ridgeview Sub. Tn. LaValle HAHN 406043 1976 101 Roger L.,Lorna \_152 Lawrence M. Mary W. Deed Mar 8:30 AM Lot 2 Ridgeview Sub. Tn. LaValle Hugh Hepp, etux . Lots 1,2,3,4 Riverview Sub. City Reedsburg; and 407430 1976 103 229 May 18 8:30 W. Deed Pt: SW1SW1 Sec. 3, Tl2N, R4E, City Reedsburg HAHN, Etal Henry R. Victorino G. Vergara, etal 412242 1977 110 512 9:10 Lots 11 & 12 Riverview Sub. City Reedsburg Henry R. (R.H.) W. Deed Jan. HAHN, Etal Garrett E. Fusch, etux 51 112 413332 1977 Pt: SW4SW4 Sec. 22, Tl3N, R3E, Vil. LaValle 11 8:30 AM 283 Mortgage Mar. Douglas C. Susan State Bank of Cazenovia HAHN. 416008 1977 116 W. Deed 12:20 PM · 607 Pt: SW Sec. 2, TlON, R7E, Vil. Merrimac Camille L. · Nicholas G. Nicholas G. Hahn, etux July HAHN, Etal One wire corn crib, etc. Commodity Credit Corp. 91919 1977 Filed 9:20 AM  $SE_{4}^{1}SE_{4}^{1}$ , Sec. 28-11-4 Town of Westfield. HAHN Roger W. Sauk Co. ASCS\_Office\_ Sep. 15 Fin.St. 421476  $SE_{4}^{1}SW_{4}^{1}$ ; & Pt:  $SW_{4}^{1}SE_{4}^{1}$  and Pt:  $NE_{4}^{1}SW_{4}^{1}$  Sec. 27, 1978 Mary Jane Mar.2 8:30 AM Phillip H. Litty, etux LandContr. 936 T13N, R3E HAHN Lawrence M. 422269 1978 126 Charles W. Holl, etux W. Deed .7... 4:00 PM 143 Lots 5 & 6 Blk 39 Orig. Plat Sauk City NHAH Henry O. Apr. 424810 1978 130 July 17 8:30 AM Pt. NETSET & SETSET, Sec. 16-13-3 Town Lavalle. W.Deed HAHN Darwin J. McCauley .206 Mary J. 133 321 1978 Oct. 426872 Christine K. Mortgage The Reedsburg Bank 10:00 AM John H. 6 HAHN Pt: Lot 2 Blk 11 Mott's First ADD. City Reedsburg 432448 1979 142 HAHN State Bank of Cazenovia E.Sec.Agt. 432729 June 22 8:30 AM Pt.  $SW_{4}^{1}SW_{4}^{1}$ , Sec. 22-13-3 Vill. LaValle. Douglas C. Susan 217 1979 142 8:30 AM 5  $\frac{W_2^1SE_1^1}{L}$  &  $\frac{1}{L}$  &  $\frac{1}{L}$  Sec. 7. Tiln, R4E. Lot 1, Cert. Surv. 686 Vol. 3 Page 686 in July W. Deed Edmund H. Orville K. Hahn 650 Lillian E. 1979 143 433056 Mary Jane Norman W. Andrew 23 8:30  $SW_{4}^{1}SE_{4}^{1}$  Sec. 27-13-3, In. LaValle Land Contr. July AM 211 Lawrence Merton 436467 1979 Helen 28 | 8:30 | 732 149 Pt ESSWL Sec 13 TllN R3E Land Contr Thomas M Mueller Dec HAHN Harry E 436720 1980 The Federal Land Bank  $E_2^1SE_4^1$  Sec 28;  $E_2^1NE_4^1$  Sec 33 Tlln R4E of Saint Pal Mortgage 11 11:55 ÅM. 156 **НАН**М Jan Donna M Roger W Pt  $W_{\overline{2}}^{\overline{1}}SE_{\overline{4}}^{\overline{1}}$  Sec 10; Pt  $SE_{\overline{4}}^{\overline{1}}SE_{\overline{4}}^{\overline{1}}$  Sec 10; Land inSec 14  $E_{\overline{2}}^{\overline{1}}SE_{\overline{4}}^{\overline{1}}NE_{\overline{4}}^{\overline{1}}$  Sec 15;  $N_{\overline{2}}^{\overline{1}}$  NE $_{\overline{4}}^{\overline{1}}$  Sec 15 T11N R3E 437732 150 846 1980 W Deed Leonard Ruehlow Mar | 13 | 1:30 HAHN, Etal Vernice 151 438019 1980  $W_{2}^{1}SE_{1}^{1}$  &  $SW_{1}^{1}NE_{1}^{1}$  Sec 7, Tlln R4E Cert Term 28 3:15 316 Vera Mae Orville K Hahn Mar HAHN, Est 438547 1980 152 Production Credit  $E_{\overline{2}}^{1}SE_{\overline{1}}^{1}$  Sec 28;  $E_{\overline{2}}^{1}NE_{\overline{1}}^{1}$  Sec 33, TllN, R4E Association of Baraboo Apr. 30 1:35 PM 214 Mortgage NHAH Donna M. Roger W.

LOCATE NAME BY REFERENCE TO KEYTABLE IN FRONT OF THIS SECTION.

	FAULTLESS RECORD INDEX	GRANTOR			1. NO. OF INSTRUMENT	DATE	OF REC	CEPTION	1. BOOK	H. C. MILLER CO., MILWAUKEE Y-88394
	SURNAME	GIVEN NAMES A TO K	GIVEN NAMES L TO Z	GRANTEE <sub>.</sub>	2. KIND OF INSTRUMENT	MONTH	DAY	HOUR OF DA	2. PAGE	DESCRIPTION OF LANDS
	HALL		Zada A. Patricia A.	Mary Hall	349091 Po.ofAtty. 350139	1966 Mar. 1966	21 2	2:00 PM	328 484 330	See Record Part Lot 4, Block 5, Titus' Addition, City Reedsbur
	HALE		Russell E.	Arthur Christian, etux	W.Deed	June.	2_	8:30 AM	54	
	HALL, By Atty. etal	Helen Stedit	nann	Monroe Haas, etux	350486 W.Deed 356041	1966 June 1967	27	8:30 AM	330 428 338	Lot 1, Blk. 1, Steidtmann's Add., Vil. Sauk City. Lot 5, Blk. 2, Steidtmann's Add., Vil. Sauk City.
	_HALE		Vera R.	Lester C. Marshall, etux	W.Deed359864		T	8:25 AM	438 245	Pt: Was Lot 2, Blk 3, Clark's Add to City of Reedsbur
	HALL	Evelyn A.	Vaness F.	Farmers & Merchants bank	Mortgage	May	23	8:30 AM	610	Lot 10 & Pt: Lot 8, all Blk 6 Victory Heights Barapo
	HALL, Estate By Adm.		Zada	Edward_HDorow,_etal	360351 Confirm.Sale	1968 June	25_]3	L1:10 A1	1_265	No description of property given on instrument (Confirmation on Sale of Real Estate)
	HALL, Estate By Adm.	e t	Zada	Edward H. Dorow, etal	_360478 -Exec.Deed-	1968 July	3.	.8:30 A1	344 1_407	NW4 NW4 Sec. 5, T13N R6E
	HALL, Marthe		Robert W. Rita K.	Mary Hall	363223 Q.C.Deed	Dec.	6_	8:30 AM	347 563	undivided 1/2 Int: St NW and NE NW Sec. 5, Tl3N, RoE except highway conveyances;
MANAGEMENT AND THE STREET OF T	HALL		Richard A.	United States of America Farmers Home Ad.	364944 Mortgage	1969 May		1:40 PM	16 _	Lot 11, Junge's Golden Sunset Acres.
	HAIL	Gloria J. Charles O. Jr	,	Charles O. Hail, Jr. etux	366815 Q.C.Deed	1969 Sept	2	1:40 РМ	· · · · - · - · · ·	Pt: SE SE Sec. 1, T8N R3E Tn. of Spring Green
	HAIL	Gloria J. Charles O. Jr	•	Frederick V. Kraemer	366816 Mortgage	1969 Sept		1:40 PM	253_ 2 <u>1</u> 1_	Pt: SE4 SE4 Sec. 1, T8N_R3E_Tn. of Spring Green.
J	by Attorney HALL, Etal/	Helen Steidtm	ann	Lyman F. Haas, etux	W . Deed		29_	8:00 AM		Lot 12, Block, 3, Steidtmann's Addition to Village_of_Sauk_City
	HALL	Bette Jane Charles A.		Sauk_County		1970 Aug.	11	3:10 PI	357 717	Pt: NW Sec. 1, T12N R6E, Town of Fairfield
·	HALE	· · · · · · · · · · · · · · · · · · ·	Patricia Russell E.	Farmers & Merchants Bank	372705 _Mortgage	1970 Nov.	_9 8	8:30_AM		E. 15 feet of W. 45 feet of Lot 8, Block 5, Friede s Add. City of Reedsburg, etc.
	IALL		Mary	General Telephone Company of Wisconsin	374235 Easement			3:15 PM	665	Pt: SW N N 2 ec. 5, T13N R6E Town of Delton
	HALL, Estate	Evelyn A.		Vaness F. Hall	378342_ Cert. Term	1971 Nov.	2  1	.:05_PM	365 330	Lot 10 Block 6, & Pt: Lot 8 Block 6, Victory Height Addition to City of Baraboo.
li	HAIL	Gloria J Charles O.		Lawrence D. Robbins, etux	379991 W. Deed	1972 Feb.	25 9	:15_ A	367 M254	Pt: SE SE SE Sec. 1, T8N, R3E, Town Spring Green.
	HALL	Kenneth G.	Virginia	Sauk City Sauk City	381305 Mortgage	1972		10:3GAM	267	Lake DeltonLot_13_&_14_First_Add_Hiawatha_at_the_Dells,Vil_of
	HALL, Etal, By Atty/	in fact	an <b>n</b>	The Housing Authority of the Village of Sauk City	381685 Option	1972		3:00 PI	369	Lots 2,3,4,5, & 6 Blk 7 Steidtmann's Add to Village of Sauk City
	HALE	•	Patricia A Russell E.	Farmers & <sup>M</sup> erchants Bank	381814 Mortgage	1972 June	1 1	1:15 PM	267 634	E 15 ft. of W. 45 ft. Lot 8, Blk. 5, Friede's  Add. City Reedsburg. Lot 9 Pt. Lot 8, Blk. 5, Friede'  Lots 2. 3. 4. 5. and 6 in Block Seven. Steidt.
	i HALL, etal by Atty./	n fact Helen Steidt	nann	David A. Fluegel, etal		1972 July_	ıı ı	1:35 AM		Lots 2, 3, 4, 5, and 6 in Block Seven, Steidt- etc.
	HALL		Vaness F.	Chester A. Service, etux_	382735	1972	l i		J370	Lot 10 Blk 6 Victory Heights Add City of Baraboo, etc
	HALL	Elaine L. Jimmy C., Sr		Baraboo Federal Savings and Loan Associat	381,909	1972			271	Pt:_SE_MW_Sec35,_T12N,_R6E
	HALE		Patricia A. Russell E.	77	387223	1973	1,0	9:10 AM	273	Lot 19 Cardinal Add. to Lake Redstne Sub.
	etal HALL, BY Atty in Fac	t/ Helen Ste		Earl C. Hall	Mortgage387681 W387757	1973 Mar.	19	l	374	Lots 1, 2, and 3, Block 2, Steidtmann's Addition to Village of Sauk City.
	HALL		Vaness F.			al <sup>197</sup>	1		274	Lot 5, Blk. 9, Case's Sub. City Baraboo.
	HALL	Earl C.	,	Farmers & Merchants Bank Howard J. Lenerz, etux	388000 W. Deed	1973 Apr.			374 681	Lot 1 and St Lot 2, Blk. 2, Steidtmann's Add. Vil. Sauk City.
	HALL	Kenneth G.		Virginia S. Hall	388739_ Q.C. Deed	1973 May	1 1		375 . 425	Lot 13 and Lot 14, First Addition to Hiawatha at the Dells Sub. Vil. Lake Delton.
`	HALL	Earl C.		Charles E. Hall	388954 WDeed	197	∄		375 543	No Lot 2 and all Lot 3, Block 2, Steidtmann's Addition to Village of Sauk City.
	HAIE	,	Patricia A. Russell E.	Farmers & Merchant's Bank	389590	1973		10:20 A	276	Pt: Lot 8, Block 5 Friede's Add. City Reedsburg; Lot 9 & Pt: Lot 8 Blk. 5 Friede's Add. City Reedsby
	HALE		Patricia A.		389593 Warranty De	1973			376	Lot 19, Cardinal Addition, Lake Redstone.
	HALL		Russell	Arthur J. Bresnahan, etux	390071	1973			376 614	Undivided 1/5 interest in: Lots 8 & 9 Block5 Moore_& Drown's Addition City Baraboo.
	HALL		Marlyn	Arthur J. Bresnahan, etux	390080	1973		4:00 P	376	Undivided 1/5 interest in: Lots 8 & 9 Block 5
	HALL, Est. by Per.Re	pr.	Vaness F.	Dennis M. Schulenberg, e	392055 tux Deed	1973 Oct.	23	11:45 AI	378	Lot 5, Blk 9 Case's Sub. City Baraboo, being Pt: SE <sup>1</sup> <sub>4</sub> NW <sup>1</sup> <sub>4</sub> Sec. 2, TllN, R6E.
	HALL		Mary	Robert F. Timm	395277 L.Contract	1974			382	$SW_{\mu}^{1}WW_{\mu}^{1}$ & $E_{2}^{1}$ NWfr lying West of the I-90-94 Interstate Hwy., Sec. 5, T13N, R6E.
	HALL	Bette Charles		Ralph A. Heiser, etux	398635	1974			385	Pt. NE 4SW 4, Sec. 1-12-6.
	HALE .	Florence .	Roger A.	The Reedsburg Bank	399028 30n.R.E.Sec.	1974 Agmt.	17	8:30 AN	285	
	HALL	Kenneth G.	Virginia	Farmers & Citizens Bank	404047	1975 Nov.		LO: 10 A	290	Village Lake Delton First Add. to Hiawatha of the Dells, Lots 13 & 14/
	HALL, Estate	na allandana come na certa come de la brezieta por es	Robert W.	Mary Hall	404930 Cert.Term.	1975 Dec	;		392	$S_{2}^{1}NW_{4}^{1}$ & $NE_{4}^{1}NW_{4}^{1}$ Sec. 5, T13N, R6E.
	HALL		Robert L.	Randolph William Templi	407633 n,etux Q.C.D	197 eed Ma	6 v 26		103	Pt: NWLNEL Sec. 5, Tlln, R3E
	HALL	Elsie		Kenneth Ender, etux	408477 Land Contr	1976		8:30 4	104	Lots 17, 19, 18 First Add. Happy Acres Sub. in SE <sup>1</sup> <sub>4</sub> NW <sup>1</sup> <sub>4</sub> Sec. 8, T12N, R6E, Tn. Delton
THE COLUMN TWO IS NOT THE PARTY OF THE PARTY	HALL	Elsie	A PROPERTY OF THE PROPERTY OF	Clarence E. Koch	409293 W.Deed	1976 Aug.	1	4:15 PA	106	Lot $1^{\frac{1}{4}}$ Plat of Happy Acres, Town of Delton loc. $SE^{\frac{1}{4}}NW^{\frac{1}{4}}$ , Sec. 8-12-6.
	HALL	Kenneth G.	encercon various (ann talente tale all all all and an area (ann a	Brian James Little	409779 W. Deed	19 Sept	76	2:35	106	Pt: $NE_{u}^{1}SE_{u}^{1}$ Sec. 16, T13N, R6E
	HALL	Kenneth G.	Virginia S.		410692 W. Deed	1976		9:45 A	108	Lot 11 Blk 4 Steidtmann's Add. Vil. Sauk City
	HALE		Patricia A. Russell Eva	Knutson Mortgage and	412278 Mortgage	197	77		110	Reedsburg Pt: Lot 8; and Lot 9 Blk 5 Friede's Add. City/
	HALL	Kenneth G.		Farmers & Citizens Bank	412337 Mortgage	19	777	9:45 A	110	Lots 13 and 14 First Add. to Hiawatha of the Dells Vil. Lake Delton.
			1 m + D mas + M	Elsie Hall	412494	197	7		110	Lots 14 & 15 Plat of Happy Acres & Lots 17,18,19, 32 First Add. Happy Acres Sub. Tn. Delton, etc.
	HALL, Est.	_Hallie_M		ETOIC UNIT	Cert. Term.	oan.	20.0	:30. AM	-869-	Porton, etc.

		LOCATE NAME BY RE	FERENCE TO KEYTAE	LE IN FRONT OF THIS SECTION.				H. C. MILLER CO., MILWAUREE V-BOSB4	
	FAULTLESS RECORD INDEX	GRANTOR		·	1. NO. OF INSTRUMENT	DATE OF RECEPTION	1. BOOK	DESCRIPTION OF LANDS	
	SURNAME	GIVEN NAMES A TO K	GIVEN NAMES L TO Z	GRANTEE	2. KIND OF INSTRUMENT	MONTH DAY HOUR OF DA	2. PAGE	DESCRIPTION OF LANDS	
	HALL	Dorothy George		Mary Janet Sullivan, etal	414420 W. Deed ·	1977 May 3 10:30 AM	114 98	Lot 5 Lazy Acres Sub. Tn. Merrimac	
	agent 15/10 form agreement discontinuous dis		Ducasil E		418031	1977   Sep. 21 8:07 AM	119	Lot 4 Blk. 4 Mott's 1st Add. City of Reedsburg.	
	HALE, etal	,	Russell E.	David P. Zimmerman, etux		1977	119	Lot 32 Plat of Happy Acres in Tn. Delton in	
;	HALL .	ElsieElaine L.	a constant. The actual and according to the constant and	Elaine French	419509	Sep. 23   8:30   AM   1977	121	$SE_{\frac{1}{4}}^{\frac{1}{4}}NW_{\frac{1}{4}}^{\frac{1}{4}}$ Sec. 8, T12N, R6E	Announce of the second section of the section of the sectio
	HALL_	Jimmy C., Sr. Elaine L.		The Baraboo National Bank	Mortgage 419510	Nov. 18 4:20 PM	896 121	Lot 13 Fox Meadows North In. Baraboo(NW1SE1 Sec.27	11-6)
	IALL	Jimmy C.,Sr.		The Baraboo National Bank		Nov. 18 4:20 PM		Pt: $SE_{\mu}^{1}NW_{\mu}^{1}$ Sec. 35, Tl2N, R6E	
F	IALL	Elaine L. Jimmy C.,Sr.		The Baraboo National Bank	11 v	Dec. 21 3:35 P		Lot 13 Fox Meadows North Tn. Baraboo(NW LSEL Sec. 2	7-12-6)
_	HALL	John R.	·	William R. Losch, etux	Land Cont.	Dec. 30 1:20 PM	147 124	Pt. SEuseu; pt. Neuseu; pt. Seuneu, Sec. 33 -12-6	
.	HALL	Elaine L. Jimmy C.,S		Esther F. Brannan, etal	421092 W. Deed	1978 Feb. 10 4:00 PM	321	Pt: SE <sup>1</sup> <sub>4</sub> NW <sup>1</sup> <sub>4</sub> Sec. 35, Tl2N, R6E	
	HALE, Etal		Russell E.	Baraboo Federal Savings and Loan Association	421727 Mortgage	1978 Mar. 10 3:35 PM	125 323	Lot 19 John Hoppe Sub. City Baraboo	
	HALL	A compact the second se	Mary	Robert F. Timm	422055 W. Deed	1978	125	Pt: $NE_{u}^{1}NW_{u}^{1}$ Sec. 5, T13N, R6E, Tn. Delton	
			Russell E.	Baraboo Federal Savings and Loan Association	422167 Mortgage	1978 Apr. 3 9:45 AM	125	Lot 54 John Hoppe Sub. City Baraboo	
	IALE, Etal		Vassett to		422435	1978	126	Pt: $SE_{\mu}^{1}SE_{\mu}^{1}$ Sec. 33; & Pt: $NE_{\mu}^{1}SE_{\mu}^{1}$ ; Pt: $SE_{\mu}^{1}NE_{\mu}^{1}$	
<u> </u>	<b>IALL</b>	Jane C. Elaine L.		John R. Hall	422609	Apr. 13   11:32 AM   1978	7.0/	Sec. 33, T12N, R6E. Sec.27-12-6,	
1	HALL	Jimmy C., Sr	. •	The Baraboo National Bank	Mortgage 422910	Apr. 19 10:35 A	M 752 127	Sec.27-12-61 Lot 13 Fox Meadows North Tn. Baraboo in NW4SE4/	
I	MALE,_etal		Russell E.	The Reedsburg Bank	Mortgage 422912	May 3 10:25 AM	_233	Pt. $SE_{\mu}^{1}SW_{\mu}^{1}$ & $SW_{\mu}^{1}SW_{\mu}^{1}$ , Sec. 26-12-6 City Baraboo.	
<sub> </sub>	IALE, etal				R.E.Sec.Agt.	May 3 10:25 AM		Pt. $SE_{\mu}^{1}SW_{\mu}^{1}$ & $SW_{\mu}^{1}SW_{\mu}^{1}$ , Sec. 26-12-6 City Baraboo.	
I	IALE,_Etal			Baraboo Federal Savings and Loan Association	423884 Mortgage			Pt: $SE_{\mu}^{1}NE_{\mu}^{1}$ Sec. 10, Tl2N, R4E, etc.	
	IALL	Bonnie M. Kenneth C.		The First National Bank and Trust Co. of Baraboo	Mortgage .	1978 July 11 3:15 PM		Lot 2 Cert. Surv. 751 Vol. 3 Cert Surv. Page 751 in $SE_{\frac{1}{4}}^{1}NE_{\frac{1}{4}}^{1}$ Sec. 34-13-6, Tn. Delton	
	IALE, Etal		Russell E.	Thomas C. Everson, etux	424981 W. Deed	1978 July 24 8:30 AM	130 451	Lot 37 Carriage Hills II City Reedsburg	
			Russell E.	Farmers & Merchants Bank	425005 Mortgage	1978 July 24 10:30 A	130 M 481	Pt: Lot 2 Blk 1 Dwinnell's Add. City Reedsburg	
	IALE, Etal				425809	1978 Aug. 24 2:15 PM	131	Lot 34 Carriage Hill II Sub. City Reedsburg	The file of the second
	ALE, Etal		Russell E.	Richard L. Reardon, etux United States of America	425933	1978	131		
I	IALL	Debra_A.	Scott D.	Farmers_Home_Administration	Mortgage	Aug. 29 1:22 PM	849	Pt: Lots 3 & 4 Blk 13 City Baraboo form. Vil.of Bar	adoo
I	IALE, etal	to a contract the same special	Russell E.	Roger R. Gruenert, etux	W.Deed 427291	Sep. 19 10:45 AM		Pt. lot 2 Blk. 1 Dwinnell's Add. City Reedsburg.	
] _ ] ]	IALE, etal		Russell E.	Sungate Builders, Inc.	W.Deed 427584	Oct. 26 12:05 PM	32	Lot 49 Carriage Hills II City Reedsburg.	
]	ALE, Etal		Russell E.	Sungate Realty, Inc.	W. Deed	Nov. 6 11:35 AM	<u> </u>	Lot. 49 Carriage Hills II City Reedsburg	
I	IALE, Etal	, , , , , , , , , , , , , , , , , , , ,	Russell E.	John McRae Brown, etux	427721 W. Deed	1978 Nov. 13 9:00 AM	13 <sup>1</sup> 4 651	Lot 38 Carriage Hills II, City Reedsburg.	
	IALE, Etal		Russell E.	Sungate Realty, Inc.	427714 W. Deed	1978 Nov. 13 8:30 AM	134 642	Lot 49 Carriage Hills II, City Reedsburg.	
	HALL	Debra A.		United States of America Farmers Home Administratio	11 *	1978	136	Pt: Lots 4 & 3 Blk 13 Orig. Plat City Baraboo	
		Helen		Earl C. Hall, etux	428925 W. Deed	1979 Jan. 5 8:30 AM	136	tots 10,11,12 Blk 2 Steidtmann's Add. Vil. Sauk Cit	- Committee of the comm
	ALL	Earl C.			430125	1979	138		A second
	HALE, etal	and the first war deficiency to the second and administration of the second administration of the second and administration of the second and administration of the second and administration of the second administration of the second administration of the second administration of the second administration of the second administra	Russell E.	Sungate Builders, Inc.	W.Deed 430307	Mar. 12 1:45 PM	602 138	Lot 32 Carriage Hills II City Reedsburg.	- management - managements of place makes management of the manage
┞┈╫╴	HALE, Etal		Russell E.	Sungate Builders, Inc.	432490	1979 Mar. 22 1:15 PM	142	Lot 47 Carriage Hills II Sub. City Reedsburg	
-	HALL		Richard A. Patricia A.	Farmers & Citizens Bank	R.E.Sec.Agt. 432527	June 25 8:30 AM	277	Lot 11 Junge's Golden Sunset Acres. Lot 121 Plat Eagle Ridge Add.	
	HALE		Russell_E	Reedsburg Country Club Inc	. Mortgage	June 26 8:30 AM		Reedsburg Country Club etc.	
·	HALE, Etal	The second of the second instance	Russell E.	Sungate Builders, Inc.	433947 W. Deed	1979 Aug. 24 3:55 PM	729	Pt.Lots 72 & 73 First Add. John Hoppe Sub.City Bare	poo .
	HALE, Etal	,	Vera R.	Patricia A. Halloran, et al	14 1	1979 Sep. 13 11:40 AM	1	Pt: Lot 1, Block 3, Clark's Add. City of Reedsburg.	
	HALE, etal		Russell E.	Sungate Builders, Inc.	434537 W.Deed	1979   Sep. 20 4:00 PM		Lot 75, pt. lot 74 lst. Add. John Hoppe Sub. loc. $SE_{\mu}^{1}SW_{\mu}^{1}$ & $SW_{\mu}^{1}SW_{\mu}^{1}$ , Sec. 26, Tl2N, R6E City Baraboo.	
	HALE, Etal		Russell E.	The Reedsburg Bank .	Mortgage	1979 Oct. 26 10:15 A	146 M 905	Pt. $SE_{\mu}^{1}SW_{\mu}^{1}$ & $SW_{\mu}^{1}SW_{\mu}^{1}$ Sec. 26, Tl2N, R6E, City Barab	0
	HALE	COMMISSION OF COMMISSION COMMISSION	Lori A. Lawrence P. Michael E.	Farmers & Merchants Bank	435703 Mortgage	1979 Nov. 14 11:15 AM	147	Pt. $NE_{u}^{1}SW_{u}^{1}$ Sec. 8, TllN, R3E.	
	HALE, Etal		Russell E	Sungate Builders, Inc.	435800 W Deed	1979 Nov 19 3:35 PA	147	Pt Lot 66 First Add John Hoppe Sub City Baraboo	
	and provide at the contract that it is a provide that the contract and the	The same to the second second consideration from the	The street of th	Brittingham &	436707	1980	149		er egyddiad agollenniau agollandiau yr ar ar ar ar ar ar ar ar ar ar ar ar ar
	HALE, Etal		Russell E	Hixon Lumber Co	Mortgage 436708 W Deed	Jan   10   12:15 Pi   1980	149	Pt SE <sup>1</sup> / <sub>4</sub> NE <sup>1</sup> / <sub>4</sub> Sec 10 T12N R4E City Reedsburg, etc.	
	HALE, Etal		Russell E	Sungate Builders, Inc	436895	Jan 10 12:15 PM	149	Lot 1 Cert Surv 623 w/except	
	HALE, Etal	ON UNKERNOOMERINISE IN MESSEL VALUE	Russell E	Lawrence S Vroman, etal	W Deed 437407	Jan 21 3:40 PM	150	Pt Lots 70 & 71 1st Add John Hoppe Sub City Barabo	
] ]	IALE, Etal		Russell E	Harlyn G Braun, etal	W Deed	Feb 22 3:55 PM		Lot 83 first Add John Hoppe Sub City Baraboo	
1	IALE, Etal	<b>4.4.</b>	Russell E	The Reedsburg Bank	Assign Mtg	Feb 22 3:55 PM	391	Assign Reel 150 Image 389	
I	LIAI		Scott D.	Debra A. Hall		1980	152 87	Pt. Lots 3 & 4 Blk 13 Orig Plat City Baraboo	
I I	IALL	Elaine L. Jimmy C.		Lowell R. Sistler, etux	Land Contr.	May 2 11:40 A	152 M 268	Lot 13 Fox Meadows North Tn Baraboo in NW <sup>1</sup> <sub>4</sub> SE <sup>1</sup> <sub>4</sub> Sec 27-12 -6	
	ALE, etal		Russell E.	Brittingham & Hixon Lumber Company	438919 W.Deed	1980 May 23 2:20 PM	152 821	Lot 65 lst Add. John Hoppe Sub. loc. SE基SW基 & SW基SW基, Sec. 26, Tl2N, R6E City Baraboo.	
	IALE, Etal	unit i delle resistanza i montro controlle delle sulle delle	Russell E.	Sungate Builders, Inc.	439070 W. Deed	1980 June 3 8:30 AM	1 7 7 7	Lot 81 First Add./Hoppe Sub. City Baraboo	
	NOTE TO STATE THE PROPERTY OF	eringa, gasapropopa, sa never andragilista della selectiva (e.e. 174 e estanda alternatura)		Duriuer's, Inc.				, EE- OL OY Baraboo	

	LOCATE	NAME	BY	REFERENCE	то	KEYTABLE	IN	FRONT	OF	THIS	SECTION.

FAULTLESS RECORD INDEX	GRANTOR			1. NO. OF INSTRUMENT	DATE	OF F	RECEPTIO	N	1. BOOK	
SURNAME	GIVEN NAMES A TO K	GIVEN NAMES L TO Z	GRANTEE	1. NO. OF INSTRUMENT 2. KIND OF INSTRUMENT	l <del></del>	DAY		PART OF DAY		DESCRIPTION OF LANDS
HALL, Est.	Gladys E.		Mary J. Caliban	439080 Abr.F.Jdgt	1980 June	3	10:40	D AM	153 138	$W_{S}^{1}SE_{4}^{1}SW_{4}^{1}$ & $SW_{4}^{1}SW_{4}^{1}$ Sec 8, T13N, R6E
ALE, Etal		Russell E.	Donald F. Carrig, etux	439208 Land Contr	1980 June	11	11:00		153	Lot 42 Carriage Hill II, City of Reedsburg
IALE, Etal		Russell E.	Kim G. Kelepp, etux	439295 W. Deed	1980 June	13	3:00	PM_	153 412	Lot 85 First Add. John Hoppe Sub. City Baraboo
ALE		Lawrence P., I	ori A. Elden E. Buelow, etux	439583 W. Deed	1980 Jul	y 1	2:00	4		Pt. $NE_{ij}^{1}SW_{ij}^{1}$ Sec 8, TllN, R3E
ALL		Rita Richard A.	Wisconsin Finance Corp.	439950 Mortgage			9:40	AM		Lot 11 Junge's Golden Sunset Acres
MALE, etal		Russell_E	Richard A. Henry, etux	440419 W.Deed 440780	1980 Aug.	18	10:55	AM	155 196	Lot 35 Carriage Hill II Add. City Reedsburg.
MIE,_etal		Russell_E	_Katherina_EVan_Tuyl	Land Contr	1980 Sep. 1980	4	8:30	AM	155 742 156	Lot_48 Carriage Hill Sub_No.II Add, City Reedsh
HALE, etal		Russell E. Patricia A.	Gary C. Ludvigson, etal	W.Deed 441020	Sep.	15_	.8:30	AM	211	Lot 19 Matousek's Add. City Reedsburg.  Lot 9 and Pt. Lot 8 Blk 5 Friede's Add.
ALE		Russell E.	Farmers & Merchants Bank	Mortgage 442050	Sep 1980	16	8:30	AM	267 157	City Reedsburg
HALL	Helen J.	Robert G.	Bank of Wisconsin Dells	Assign.L.C.	Nov. 1980	7	8:30		908 158	Reel 157 Image 40 Lot 2 and Pt. Lots 12 and 13 and 3 Blk 7
HALL	Faye Ruth Duc	dleston	Willaim D. Crouse	Q.C.Deed 442117	Nov. 1980	10_	10:45		25 158	Orig. Plat Vil. LaValle
HALE, Etal	houselder on good released graphous or stronger residential constitutions and the con-	Russell_E.	Sungate Builders, Inc.	₩. Deed 442674	1980		8:30		159	Lot 82 FirstAdd. John Hoppe Sub. City Baraboo
IALE, Etal		Russell E.	Roy E. Carpenter, etux	W. Deed	Dec	10	3:45	PM	174	Lot 64 First Add. John Hoppe Sub. City Baraboo
									w=#	
	Andrews and the second									
	The state of the s	AND PROPERTY AND A SECURITION OF THE SECURITION OF SECURE SECURITIES.					e er nov del mil er			
							ANN W ASSESS STORY OF			
and the second second second second second second second second second second second second										
	. Parties 3 Alls and America and A. Hardenburg and America and Ame									
		A THE AREA MALASTIC CONTROL SERVICE AND ASSESSMENT ASSE		**************************************			commenter to a second		. mar (100 c.)	
		AND	TO ANDRON OF THE CONTROL OF THE CONTROL OF THE CONTROL OF THE CONTROL OF THE CONTROL OF THE CONTROL OF THE CONTROL OF THE CONTROL OF THE CONTROL OF THE CONTROL OF THE CONTROL OF THE CONTROL OF THE CONTROL OF THE CONTROL OF THE CONTROL OF THE CONTROL OF THE CONTROL OF THE CONTROL OF T							
	AND ALONE . A ROLL IN CHRONIAN AUGUSTICATION WE SHOULD THE MOTHER ACTION	THE PART OF THE PA		AND			-			
			,							.,,,,,,,,,,,,,,,,,,,,,,,,,,,,,,,,,,,,,,
, .		2 AND 1 AND		and the state of t						
	And the second s				AMPRIL AND ALL DESIGN		1 40 00		AMMERICAN	
						<u> </u>				
	Commissioner & private agreement propriet propriets (amounts and amount and a	a namagina saaramahahoodhoonassaa aanaa aaraa soo noonashoooshoora oo								
	nominar kape on no a verka menangkanak = kao manan									
	regularization of the state of	. une - community of the community of th								
	or some as	October 1981 1981 1981 1981 1981 1981 1981 198		AND DESCRIPTION OF THE PROPERTY OF THE PROPERT			- Asserting on the state of the			
				. , , , ,				***************************************	, ,	
		,								
	Address Line & colonia da e va mondos e romandados contratorios con-									
						ļ <u></u>		, MALEN 1		
	· · · · · · · · · · · · · · · · · · ·									
					A SOURCE TO THE SPECIAL CONTRACTOR		* 2 M 100M 100 - 100 A			
end water files done has high-stayers and including mountainment and attraction statement.	COMMISSION OF THE PROPERTY OF	in a second of the second of t				-				
ENGLOSES IS NO MITTER TO SUBMINISHED IN SUPPLIES AS IN THE SUBMINISHED STAFF AND AND AND AND AND AND AND AND AND AND	Ma And A					-		-		
								ļ	Account of Manager and April 201 of 1	
									<b>.</b>	



DOCATE NAME BY REFERENCE TO KEYTABLE IN FRONT OF THIS SECTION.

1	FAULTLESS RECORD INDEX G	RANTOR		· CDANES	1. NO. OF INSTRUMENT	DATE	OF RE	CEPTION		1. BOOK	H. C. MILLER CO., WILWAUKEE Y-86364  DESCRIPTION OF LANDS
	SURNAME	GIVEN NAMES A TO K	GIVEN NAMES L TO Z	GRANTEE	2. KIND OF INSTRUMENT		DAY	HOUR OF	DAY	2. PAGE	
	HANSON	Janice M. Kenneth W.		Farmers & Merchants State Bank	348567 Mortgage 349648	1966 Feb.	7	8:30 A		233 428	Lot #20 Lower Dells Village Sub., according to the recorded Plat of Lower Dells VilNESE 9-13-6.
	HANSEN	Donna O. Gerold Benjar	nin .	Walter H. Zimmerman etux	_Q.C.Deed_		29_	.4:55. E	м 📗	329 315	S <sup>1</sup> / <sub>2</sub> Lot 9, Block 15, Village of Lyons,
	HANSEN	- Application of the Assessment of the State of the Assessment of the State of the	Roger Dean	Walter H. Zimmerman etux	349649 Q.C.Deed		29_	4:55 P		329	S <sup>1</sup> / <sub>2</sub> Lot 9, Block 15, Village of Lyons
	HANSEN, By Gurdian		Lynette Ella Nancy Mae	Walter H. Zimmerman etux			29	#:55 P	М	329	S <sup>1</sup> / <sub>2</sub> Lot 9, Block 15, Village of Lyons
-	HANSEN		Nina M.	Walter H. Zimmerman etux		1966 Apr.	29	4:55 P		329 321	S <sup>1</sup> / <sub>2</sub> Lot 9, Block 15, Village of Lyons
	HANSON	Edna	Verme S.	Selma Lynch	350490 Q.C.Deed		27	9:35	AM	330 434	Pt SW Corner of SW4NW4 Sec. 9, TllN, R7E.
	HANSON, Etal	Kenneth W.	and any over a second of the second of the second	Jeanette M. Thompson	350513 Affidavit 350890	1966 June <b>1966</b>	_28	_8:30_	AM.	330 447 <b>236</b>	Pt: St SE4 Sec. 33, T13N R6E Sauk County, Wis.
			Madeline M.	Baraboo National Bank	_Mortgage			4:00_P	M	150	Lot 15, Ott's Addition to City of Baraboo.
		Janice M. Kenneth W.		Hattie L. Jokiel	352035 W•Deed	0ct.	. 3	8:30 A	M		Pt: NE <sup>1</sup> / <sub>4</sub> SE <sup>1</sup> / <sub>4</sub> Sec. 9, T13N-R6E.
	HANSON	Douglas G.	Mary M.	Wisconsin Department of Veterans Affairs The First National Bank	352787 Mortgage 356458	Nov.	28	3:45	PM 1	238 21 <sub>4</sub> 2	Lot 15 Ott's Addition to City of Baraboo.
	HANSEN.	Carl A.	Marion E.	and Trust Company of Barab	oo Mortgage 356559	1967 Sept 1967	6	2:30 PI	1_  _	191	Lot 3 Blk 1, Hill's Add to City of baraboo
	HANSON	Kenneth W.		PauleRay mondaSmith etux	Affidavit		_13	3:20 I	M	339 187 341	ik NW4SE4 Sec. 16, Tl3N, R6E; Vil. Lake Delton
		Fred S. Janice M.		Edna Cowles Struthers	Q.C.Deed358919	Dec 1968		1:30		112	Lot 3 Plk 6, Sec. N So.Div. Baraboo Cemetery.
		Kenneth W.	Kenneth W.	Tom A. Gruman, etux	W.Deed 358990	Mar. 1968	14	.8:30			Lot 1 Blk 4 Dells Manor Unit #4 according to plat Pt: Lots 1, 2 & 5, Blk 2, W.H. Jacobs Sub to the
_	HANSON	James N.	Lois M.	Donald A. Hammer, etux	W.Deed 359488		20	3:30 F	М	1,61 343	City of Baraboo.
	HANSON	Edna	Verne S.	Gary L. Richardson, etux	Land Cont	Apr. 1968		4:10	PM		Pt: NE . NE . Sec. 8, Pt: S SE SE SE Sec. 5, all Till
		Edna			Land Cont	Apr. 1968	26	4:10	PM_	195. 343	Pt: NE NE Sec. 8, Pt: S SE SE SE Sec. 5 all Tiln R7E Lot 14, Block 13, Crzwfords Add., City of Baraboo Pt. Lot 3, & 2, Block 4, City Baraboo, Original Plate
	HANSON, Estate	Janice M.	Paul A.		W-CP-F.Jdt. 360433 W. Deed	1968			-1-	344 344	
	HANSON, Etal HANSEN, Etal	Kenneth W.	Leona C.	Frederick R. Soller, etal  Everett Frank, etux	361126	July 1968		8:30		360 345 188	Part NW SW Sec. 34, Tl3N, R6E;
•		Janice M.	Deorie 0	Bank of Wisconsin Dells	Q.C.Deed 361323	1968		8:30 A		247	Part Lot 14, Block 6, Clark's Add., City Reedsburg.
	HANSON	Kenneth W.		•		1968		8:30		302 345	Part SENW NESW Sec. 23 T13N R6E etc
	HANSON, Estate HANSON	Edna E.	Paul A. Vern S.	Lena I. Hanson Federal Land Bank of Paul	rder Am.Jdgm 361703 Mortgage	1968 Sept.		2:30	PM	2217 — 660	Lot 14, Blk 3, Crawford's Add to City of Daraboo.  SE <sup>1</sup> <sub>4</sub> NE <sup>1</sup> <sub>4</sub> NE <sup>1</sup> <sub>4</sub> SE <sup>1</sup> <sub>4</sub> , Sec. 8, 11-7., etc.
	HANSON, Estate	Cal		Martin Paust, etal	361875 Will, Ltrs. Te	1968		8:30		346 109	Letters Testamentary in Cal Hanson Estate to Martin Paust, Mills Wanless & Lorin L. Kay
	HANSEN, Estate		William N.	C secretaria di sepatante e e e e e e e e e e e e e e e e e e	362536 Cert. of Ter	1968			1	346	Lot 17 Lower Dells Village Sub. The E 1/2 Lot 18 Lower Dells Village Sub.
	HANSON	Howard P.		The Baraboo National Bank	362569 Mortgage	1968		4:30 P		_248_	Lot 6, Blk_5, City_of_Baraboo, formerly_Adams.
	HANSON	Edna E.	Vern S.	Paul W. Sandbach, etux	362586	1968	1	2:40 F	4-	347	Pt: SW4 SE4 Sec. 9, TllN R7E.
_	HANSON	Janice M. Kenneth W.		Sig S. Hanson, etux	W.Deed	0ct 1968 Oct.		2 <b>3</b> 40 F		_347_  19	Part SW4 SE4 Sec. 23. Tl3N. R6E: Town Delton.
	HANSON, Estate by Ex	. Cal		John A. Baryenbruch, etux	363264 Ex.Deed	1968 Dec.	9	4:00 F	M	347 594	Lots 9 & 10, N 1 feet of Lot 8, Block 10, Original Plat, Village of Spring Green.
	HANSEN	Gerhard	LaVona	State Bank of Cazenovia	363642 Mortgage	1969 Jan.	20	8:15 A	м	249 708	Iot 39, Eagle Add. to Lake Redstone Sub.
	HANSON	Edna E.	Vern S.	First National Bank and Trust Company	363805 Asgmt.L.C.	1969 Feb.	3	2:55 F	М	348 396 348	Volume 343 of Deeds on Page 195.
<b>—</b>	HANS ON	Edna E.	Vern S.	First National Bank and Trust Company	363806 Asgmt.L.C.	1969 Feb.	3	2:55 F	M	397	Volume 343 of Deeds on Page 192.
STATE OF STREET, STATE OF STATE OF STREET, STATE OF STATE OF STREET, STATE OF STATE	HANSON	Edna E.	Verm S.	First National Bank and Trust Company	363807 Mortgage	1969 Feb. 1969	.3.	2:55 F	M	250 76 251	Part of the SW4 SM4 Sec. 4 and NW4NW4 Sec. 9, ETC TllN, R7E, etc
	HANSON	Janice M. Kenneth W.	~~~~~~~~~~~~~~~~~~~~~~~~~~~~~~~~~~~~~~	Bank of Wisconsin Dells	364660 Mortgage 364735	Apr. 1969	16	8:30	AM_	78 349	SESW; Part SWSE14 Pt NWSE; Pt SESE NESE 23-13-6; et
	HANSEN, Etal		Leona C.	Everett Frank, etux	Q.C.Deed 365818			8:00 A	M.	526 252	Part Lot 14 Blk 6, Clark's Add-City Reedsburg; Pt As. Lot 154; As. Lot 242, As. Plat-Reedsburg.
	HANSEN	Carl A.	Marion E. Nina E.	First Nat'l. Bk. & Tr. Co.		June	26	1:45 F	4	252	Lot 3, Block 1, Hill's Add., City of Baraboo.  Lots 9 and 10, E 20 Ft. Lot 11, Block 7, Camp
``	HANSEN		Z. J.	Baraboo National Bank	Mortgage	1969 Sept.	26	9:55	AN -	253 452	Idlewild Town Merrimac, Except Flowage rights.
AND RESIDENCE OF THE PROPERTY	HANSEN	Dorothy I. Janice M.	angangan amana a angangan amana 1 di Amana andan sari (	Frank J. Marek, etux	367607 W.Deed 368111	1969 Oct. 1969	28	.8:30	/M	353 119	Lot 17 & E 1/2 Lot 18 Lower Dells Sub.
	HANSON	Kenneth W.		Bank of Wisconsin Dells	Mortgage 368754	Dec.	5	8:30 A	М	254 277 255	Township of Delton. Lot 20, First Add to Hiawatha at the Dells.
	HANSON	Douglas G.	Madeline M.	State of Wisconsin, Dept. of Veterans Affairs The First National Bank and	Mortgage	Feb.	6	4:30	M	6	Lot 15, Ott's Add., City of Baraboo.
	HANSON	Edna E. Janice M.	Vern_S	Trust Company of Daraboo	Fin.Stateme 369142	1570 1970	17	2:10	PM	FILED 355	SW SW Sec.4; Pt: NW NW Sec. 9 Tlln R7E, etc,
	HANSON	Kenneth W.	The proper and section in section as the section is the section of	Paul R. Wenzloff	W.Deed 369213	Mar. 1970	11	8:30 A	M	33	Part SE SW Sec. 23, T13N, R6E; Town of Delton.
	HANSON	Edna	Verne S.	Gary L. Richardson, etal The First National Bank	L.Cont. 369261_	Mar. 1970		4:15		355 125 355	SW4SW4 Sec. 4, Tlln, R7E;
	HANSON	Edna Edith	Vern S.	and Trust Company of Barab	369505	1970			PM	176  355	Volume 355 of Deeds on page 125.
	HANSON	Hans A.	<u></u>	Raymond E. Schultz, etux	W. Deed 369903	1970		8:00 A		391 356	NE SE Sec. 20, T13N, K5E.
	HANSON	Gladys	Nina E.	Michael P. Quindt, etux	W. Deed 370663	1970		11:05		357	SE' NE Pt: Sec. 36, T12N, R6E, City of Baraboo.  Lots 9, 10 & E 20 ft Lot 11 Blk 7, Camp Idle Wild
	HANSEN .	· · · · · · · · · · · · · · · · · · ·	Z.J.	Donald H. Wander, etux	Land_Cont	June_	22	11:05	AM_	30	according to plat.

**GRANTOR** DATE OF RECEPTION 1. BOOK GIVEN NAMES L TO Z DESCRIPTION OF LANDS GIVEN NAMES A TO K GRANTEE SURNAME KIND OF INSTRUMENT 2. PAGE MONTH ноик The First National Bank & .372062 1970 257 HANSEN Carl A. 550 258 Lot.3, Blk-1, Hills'-Add to City\_of Baraboo SE4 SE4 Sec. 1 T13N, R3E; NE4 SE4 Sec. 1; Marion E. Trust Company of Baraboo Sept. 1970 Mortgage\_ .23 9:30 AM Joan S. Eugene J.
Barbara A. Frank L.
Kenneth L. Juanita L.
Nina E. \_\_372577\_ Pt: NE NE Sec. 12, T13N, R3E. Oct. BO 11:20 HANSEN, Etal\_Ju The Reedsburg Bank Mortgage\_ AM 190 ...373454... 1971 .360. Lots 9,10 & E 20 ft Lot 11, Blk 7 Camp Idle Wild HANSEN Z. J. Donald H. Wander, etux W.Deed .7\_ 10:25 Jan. AM. .86. 373539 Undivided 1/5 int. in: Pt; SE4 NE4 Sec. 36, Tl2N 1971 360 Baraboo Federal Savings W.\_Deed HANSON Gladys and Loan Association 14\_ 11:55 .156 Jan. R6E City of Baraboo. Lots 26, 29 & 30, Oriole Add to Lake Redstone Sub Phyllis A. 374142 0.C.Deed 1971 Morris C. Morris C. Hansen, etal. 11 8:30 HANSEN 618 Mar. sub. to easement. Janice M. .374361. 1971 361 Pt SE SW Sec. 23, T13N R6E Town of Delton. E.J. Williams, etux HANSON\_\_\_ Kenneth\_W. Mar. W.Deed : -30|-11:15|-AM| -10 361 374843 Lot 3, Block 1, Hill's Addition to the City of 1971 378 W. Deed Apr. 30 9:45 AM Glen\_Moon,\_etux HANSEN Carl\_A Marion E. Baraboo. SW4 NW4; NW4 NW4 w/except, S2 SE4 NW4 W Hwy K,etc. 11-13-4. 374912 1971 5\_ HANSON Frances Mary L. O'Brien, etal N2 SE SE SE Sec. 10, T13N RLE, etc. \_W.Deed .8:30\_AM \_May\_ 374928 1971 6 Ralph B. Krainik, etal. May N 25 acres of NWAWA Sec. 9, TllN "7E, etc. Edna E. Land Cont. 9:20 AM Verne\_S. HANSON The First National Bank & 1971 Pt: NW4 NW4 Sec. 9, TllN, R7E, etc., Assigns Volume 361 of Deeds on Page 453. 374993. 7 1:40 PM Assgmt.L.C. HANSON Edna E. Verne S. Trust Co. of Baraboo May The First National Bank & . 375181 1971 SW4 SW4 Sec.4; Pt: NW4NW4 Sec.9; Pt: SW4NW4 Sec.9 Trust Company of Baraboo Mortgage\_ 20 2:40 PM all TllN R7E.SE4SW; NE4SE4-w/except.;9-11-7.etc. HANSON Edna E. Vern S. May\_ The First National Bank & 43127 1971 Personal prop inc.machy, appliances, equip.fixtures, FILED 8 11:25 AM Trust Company of Baraboo F cattlegetc. La: SW4\_SW4\_Sec. 4; Pt: NW4\_NW4\_Sec. 9-12-7 etc. Vern\_S. n.Stmt. June\_ HANSON. dna\_E. 362 Janice M. Kenneth W. .375737 N. E. Isaacson 1971 HANSON, ETAL SEINE Pt: NEINE S of hwy. all Sec. 1, Tl3N, R5E \_W.\_Deed\_ June\_22\_ .10:50 \_370\_ & Associates . Inc. Bonnie Janice, John K Kenneth W. 375792 1971 .261 Mortgage June 25 HANSON Bank of Wisconsin Dells 8:30 AM \_394\_ Lots 79 & 80 of the plat of Mirror Lake Park. 363 119 376301 1971 HANS ON Howard P. Leanne K W.Deed Lot 6 Blk 5 City of Baraboo, formerly Adams. Rodney Kopecky, etux 19 11:4 363 376391 1971 NE ANE 4, Sec. 8, Sassa SE 4, Sec. 5, all Tlln, R7E. etc. July 22 9:20 AM Ralph B. Krainik, etal 193 HANSON, etal Edna Verne S. W. Deed .376815 1971 262 Pt: Wa NET Sec. 2, Tlln R6E Howard P. Mortgage\_ Aug. 13 11:10 AM Pt: Wa: NE Sec. 2, T11N R6E. HANSON, Leanne\_K. The Baraboo National Bank 495. Janice M. .376996... 1971 363 24 2:45 PM 615\_ Sawaswa Sec. 34, Tl3N, R6E, w/except/ Kenneth W. Melvin\_C.\_Radenz W.\_Deed HANSON, Etal Aug. **-- 377194** 1971 364 r....of Atty. HANS ON Ernestine K. Barbara M. Brown Sept 3. 1:55 PM .48. Power\_of\_Attorney\_\_\_\_see\_record United States of America 377820... 263 533 365 197 Oct. \_6 Carl A. Marion E. Farmers Home Administration Mortgage 2:30 PM HANSEN Lot 17 First Addition to Hyer's Addition City of Baraboo. 378020 1971 Ernestine K. 18 1:50 PM .35. Lot 8, Block 1, Litchfield, City of Baraboo. W. Deed Oct. HANSON, .By .Attorney Theodore J. McNamer, etux in fact .365 378679 1971 Janice M. Nov. 18 8:30 AM 623 HANS ON Kenneth W. James A. Seegert, etux Land Cont. Pt: SE NW Sec. 23, T13N R6E Town of Delton 379485\_ 1972 ....265 17 11:55 AM 299 The Baraboo National Bank Pt: SE NE Sec. 36, Tl2N, R6E, City of Baraboo. \_Gladys Mortgage Jan. HANSON 367 257 Pt: Certified Survey 119; 1972 379993 W. Deed 25 9:50 AM Beverly J. Wayne N. Wayne N. Hansen, etux HANSEN, Etal Feb. Pt: WaSE Sec. 13, T8N, R3E. 1972 379994 367 Pt: Certified Survey No. 119; Pt: W2 SE4 Sec. 13, W. Deed HANSEN, Etal Wayne N. Hansen, etal Beverly J. Wayne N. Feb. 9:50 AM 259 379995... 1972 .367 Pt: Certified Survey No. 119; Pt: W2 SE4 Sec. 13, HANSEN, Etal Suzanne M. Cusack W. Deed Feb. 25\_ Beverly J. Wayne N. 9:50 AM 260\_ T8N, R3E. 381282 1972 368 HANSEN Gerhard E. LaVona E. Hansen ..539... 16 8:30 AM W. Deed \_May Lots\_38 & 39 Eagle Add Lake Redstone Sub. All personal property, etc.Pt:SW 5W 4 1; W 5W 4 Sed. 9 The First National Bank & 1972 50432 FILED HANSON Edna E. Trust Company of Baraboo 26\_ w/except; Pt: Swawa Sec. 9 w/except. all Tlln, R7E, etc. Vern S. Fin. St. 11:10 May\_ 382319 1972 Ralph B. Krainik, etal. 30 2:00 PM -480 Pt: NWANWA Sec. 9, TllN R7E etc W. Deed HANSON, Etal Edna E. Verno S. June State of Wisconsin Department 382451 369 567 1972 5 4:20 Pt: NE SE Sec. 8, Tiln, RTE. Pt: SE SW Sec. 9, Tiln, RTE. of Natural Resources · July PM HANSON . Edna E. Vern S. Option 383863 1972 371 36 Swa Swa Sec.4, Tlln R7E FILED All personal Property incl. future advances, etc. Ralph B.Krainik, etal The First National Bank and HANSON, Etal Edna E. Verne S. . 7 W.Deed Sept 2;35 PM 52642 Fin. St. 1972 Sept. 11 3:40 HANSON Edna E. Vern S. Prust Company of Baraboo PM SWASWA Sec. 4, NWANWA Sec. 9 w/except all Tiln, R7E, etc. State of Wisconsin (Depart 384577 1972 HANSON, Etal Co-Exec ment of Natural Resources) 6 1:10 PM Lot 10 Blk 7 Virgin Pine Sub. Sec.31, T13N R6E John H. Option 470 Oct. Janice M. 385032 1972 271 HANSON Kenneth W. Bank of Wisconsin Dells Mortgage Oct. 25 8:30 AM .278. SE' NW4; NE4 SW4 Sec.23, T13 R6; Pt: SE4NW4 Sec.23, \$13 R6. 385303 1972 372 William D. Hibner, etux W.Deed HANSEN Lot 38, Eagle Add Lake Redstone Sub. Pt: Lots 3 & 2 Block 4, City of Baraboo, Criginal Flat LaVona E 199 Nov. 385614 1972 372 W. Deed HA NSON Roger M. Hillmer 20 Lena I. Nov: 3:50 PM and Pt: Lot 1, Blk. 4; City of Baraboo Orig. Plat. Frances D. 385916 1972 .272 Pt: NLASE Sec. 35, Tl3N, RuE, Town of Winfield.

S 30 acres of NEASE Sec. 8, W 30 acres of SELASW 4 Mortgage Dec. 288 HANSEN Henry C. The Reedsburg Bank ± 5 8:30 AM 385922 1972 372 State of Wisconsin(Depart W. Deed Sec. 9, TllN, R7E. ment of Natural Resources) 5... 10:00 AM HANSON Edna E. ..603. Vern S. Dec.\_ Janice M. 386858 1973 373 HANSON L.Contract Jan. 26 Kenneth W. Donald Decker, etux\_ 8:30 AM 550 Lot 1 of Sauk County Certified Survey Map #140. Janice M. 386859. 1973 373 HANSON Kenneth W. Contract 552 Robert M. Pfarr, etux Jan. Pt: SWASE Sec. 23, T13N, R6E, Town of Delton. Affidavit of Adverse Possession; Block & Dells Manor 387041 1973 373 HANSON Kenneth W. Affidavit 719 Kenneth W. Hanson 7 8:30 AM Vil. Lake Delton being in SW4SW4 Sec. 6, T13N, R6E etc. Feb. 387299. 1973 273 HANSON The Baraboo National Bank Illona M. Lawrence L. 509 Pt: NW SE Sec. 2-11-5, etc. Vil. North Freedom. Mortgage Feb. 26. 10:15 AM 374 · 727 Pt: SEANE Sec. 36, Tl2N, R6E, City Baraboo. Pt: SEANE Sec. 36, Tl2N, R6E, City Baraboo. 388 086 1973 HANSON Gladys Michael Capener, etux 11 3:45 PM W. Deed Apr. Nancy J. Thomas P. 1973 274 388449... Pt: Sw\SE\ Sec. 9, Tl2N, RLE (Being Pt: Assessor! HANSON Farmers & Merchants Bank 1 Mortgage. .8:30 AM \_\_670 May\_ Lot 270 City Reedsburg. John K. 275 289 388892 1973 HANSON, Etal Kenneth W. 21 8:30 AM Mortgage Certified Survey No. 112, City Reedsburg. The Reedsburg Bank May 390680\_ 1973 27.7 Nancy J. Farmers\_& Merchants\_Bank Mortgage HANSON Pt: Assessor's Lot 12, City Reedsburg Thomas P. \_17\_10:00\_AM 122 Aug. 277 391012 1973 Mortgage 3:40 PM Outlets 6 & 7. Vil. of Bloom, Vil. North Freedom. HANSEN 30 387 Farmers State Bank, Rock Springs Aug. Daniel V. Lynne F.

I.Jo	LOCATE	NAME	BY	REFERENCE	то	KEYTABLE	IN	FRONT	OF	THIS	SECTION

FAULTLESS RECORD INDEX								
	GIVEN NAMES A TO K	GIVEN NAMES L TO Z	GRANTEE	1. NO. OF INSTRUMENT 2. KIND OF INSTRUMENT	DATE OF F	RECEPTION HOUR PA	1. BOOK RT 2. PAGE	DESCRIPTION OF LANDS
•	Kenneth W.	L TO Z		391018	1973		277	Lets 25 and 26; Block 11, Dells Manor in the
HANSON, etal	John K. Frances D.		Bank of Wisconsin Dells	<b>Mortgage</b> 392486	Aug. 31		M 278	
HANSEN	Henry C.		The Reedsburg Bank	Mortgage 392892	1973	8:30 A	279	Lots 15 and 16, Block 1, Hill's Addition to
HANSEN	John V.	Ruth V.	Bank of Spring Green Farmers & Merchants Bank	Mortgage 393438	Dec. 7 1974 Jan. 16		279	Pt: Lots 7 & 8 Blk 22 and all Assessor's Lot 140A
HANSON	Janice M.	Nancy J.	-	Mortgage 393510	1974	8:30 A	38	
HANSON	Kenneth W Irene E.		Robert M. Pfarr, etu	393641	1974	10:50	2	3q
HANSON HANSON	H.DuWayne  Edna E.	Verne S.	W. R. Winch, etux  A. Wayne Farrell, etux	Mortgage 393689 W. Deed	1974 Feb. 7	· ·	380	
HANSON	John K. Kenneth W.	verne s.	Wisconsin Dells Realty, I	393696	1974 Feb. 8	8:30 AM	380 1 400	Lots 79 & 80 Mirror Lake Park; being Pt: NE <sup>1</sup> / <sub>4</sub> Sec. 29, T13N, R6E Town of Delton.
HANSON	Janice M. Kenneth W.	омположина потдых как каже так на подательной положений по	E. J. Williams, etux	393757 W. Deed	11 1	8:30	II	O
HANSON	Diane M.	Robert G.	Farmers & Citizens Bank	394092 Mortgage	1974 Mar. 11		280	Lots 8 & 9 Har-Low Acres Sub., in $W_2^1 SE_4^1$
HANSEN	Frances D. Henry C.		The Reedsburg Bank	394568 Mortgage	1974 Apr. 8		280	Pt: NE <sup>1</sup> / <sub>1</sub> SE <sup>1</sup> / <sub>1</sub> Sec. 35, T13N, R4E, Tn. Winfield
HANSON	Edna E.	Vern S.	The First National Bank & Trust Company of Baraboo	394893	1974 Apr. 24	1	281	Sasetset Sec. 5; & NEtNEt Sec. 8; SEtNEt; & Pt: N
HANSON	Janice M. Kenneth W.	Was access the monthly one and the second of the second of the second	Donald Decker, etux	395458 W. Deed	1974 May 21	10:07	38 AM 33	
HANSON, etal	John K. Kenneth W.	delication and according to the second secon	Durand Boser, etux	395781 W.Deed	1974	2:20 P	382	Lot 4, Sauk Co. Cert. Survey #176 located in
HANSON, Etal	John K. Kenneth W.		David H. Bennett, etal	396316 W. Deed	1974 July 3	8:30 A	. 383 м 280	Cert. Surv. No. 112 (being Pt: SW4NW4 Sec. 2
HANSON	Arnold E.	Mary Ann	The Baraboo National Bank	396741	1974 July 26		283 AM 100	Pt: SE NW Sec. 36, Tl2N, R6E; Pt: SW NE Sec. 36, Tl2N, R6E
HANSON	Kenneth W. Janice M.		Albert D. Sternlieb, etux	397053 W. Deed	1974 Aug. 13	8:30 <i>I</i>	384 M 55	Pt: $NE_{\mu}^{1}NW_{\mu}^{1}$ Sec. 20-13-6
HANSON	Douglas G.	Madeline M.	_The Baraboo_National_Bank	202397663	1974  Sept. 1	7 10:25		4   12   Lot 15 Ott's Add. City Baraboo
HANSEN,_Estby_Per		Morris C.	Ronald L. Lestikow	398025 Land Contr.	1974 Oct. 8	1:10 I	385 M 71	Lots 29 & 30 Oriole Add. to Lake Redstone Sub., et
HANSEN, Etal		Phyllis	. Ronald L. Lestikow	398025 Land Contr.		1:10 1	<u>™ 71</u>	Lots 29 & 30 Oriole Add. to Lake Redstone sub., et
HANSON,_Etal	Kenneth W. John K.	The state of the s	Harold B. Stowell, etux	398412 W. Deed		8:30	м 379 386	5 Lots 25 and 26, Block 11, Dells Manor, Town of Delton now Vil. Lake Delton.
HANSEN	Carl A.	Marion E.	William E. Bonnell, etu		1975 Jan. 3	2:28		Lot 17 Hyer's First Add. City Baraboo
HANSEN, Etal	Kenneth L.	and minimum continuous and an extension of the continuous and cont	Farmers & Merchants Bank	399241 Mortgage		8:30 A	м  501	Pt: $NE_{\mu}^{1}NE_{\mu}^{1}$ Sec. 27, TllN, R3E
HANSON, Etal	, , , annuages of the titler . • Characteristics depose 4 , annualisation	Thomas P.	Farmers & Merchants Bank	399263 Mortgage		10:00 AM	285 1 511	Pt: S2SW1 Sec.10, T12N, R6E.
HANSON	Diane M.	Robert G.	Farmers & Citizens Bank	399343 Mortgage	1975 Jan. 13	1:55	20: 56i 28	
HANSEN, Etal	Kenneth L.	Nina E.	Kenneth L. Hansen, etal	399772 Affidavit 399855	1975 Feb. 17	8:30 A		Sec. 27, TllN, R3E
HANSEN	and a convenient of the second	Zoern J.		R.E.Sec.Ag	gnt. Feb.	24 8:30	AM 1	9 Pt: Lot 21 Assessor's Plat Vil. Merrimac.
HANSON	Illona_M.	Lawrence L.	The Baraboo National Bank	Sec. Agmt.	1975 Feb. 20	1:40	28 PM 26	
HANSON	John K.	Nancy J. Thomas P.	Sauk County Media Inter Lakes	Land Cont. 402196	July 11 1975	8:30 A	M 102	Pt. lot 11, blk. 19, Orig.Plat, City of Reedsburg
HANSON, Etal	Kenneth W.		Building Incorporated	W. Deed 402434	July 24	8:30	AM 35	Lot 2 Cert. Surv. Map 176 City Baraboo
HANSEN	Gerhard E.	LaVona E.	Vincent J. Cincinelli, e		"11 " " " 1 "	10:00 A	M 55	Lot 39 Eagle Add. to Lake Redstone
HANSON, Etal		Thomas P.	Ronald D. Barnfield, etux	W. Deed 404145	Aug. 19	10:00	AM 678 391	Pt; $S_{2}^{1}SW_{4}^{1}$ Sec.10, Tl2N, R6E.
HANSON, Etal		Thomas P. Nina E.	Ronald D. Barnfield, etux		No.v 7	2:45 F	M 247	
HANSEN	John K.	Zoern J.	Richard D. Purcell, etux	W.Deed 406539	Nov. 18		1	01
HANSON, Etal	Kenneth W.		Inter Lakes Building Inc.	W. Deed 406748	1976	8:30 A	102	
HANSEN, Est. by Per		Morris C.	Phyllis A. Hansen	Assign.L.C.	1976		1.02	
HANSEN, Est. by Per	. Frances I	Morris C.	Phyllis A. Hansen	Per.Rep.Dec 407343	ed Apr. 16 1976		M 215	Lots 29 & 30 Oriole Add. to Lake Redstone Sub., et
HANSEN	Henry C.		The Reedsburg Bank	Mortgage 408215	May 14		104	
HANSEN, Est. by Per.	Rep.	Morris C.	Phyllis A. Hansen .	Per.Rep.Dee	1976	8:30	AM 430 104 M 644	Tlan, R4E.
HANSON		Nancy J.	Gerald Robert Newman	Land Conti	1976		106	
HANSON, Estate	Tnez T	Sig S.	Eileen Delores Kolan, etal	Fin.Jdgmt. 409590 Cert.Term.	1976	4:10 F	106	
HANSON, Est.	John K.		Sig S. Hanson  Bank of Wisconsin Dells	409925 C.R.E.Sec.	1976		M 507 10' AM 40	
HANSON	Janice M. Kenneth W.		Bank of Wisconsin Dells	410724 Mortgage	1976 Oct. 21		# · · ·	
HANSON	A C C C C C C C C C C C C C C C C C C C	Pohort C		1,10851	1076	.	1 .	
HANSON, Etal	Diane M.	Robert G. Thomas P.	Donald L. Hosig, etal Farmers & Merchants Bank	W. Deed 411643 Mortgage	1975 1976 Dec. 7	_8:30_A	М — 375 М — 632	Od Lots 8 & 9 Har-Low Acres Sub. in W2SE4 Sec. 31  TION, R6E, Tn. Prairie du Sac  Pt: SE4SE4 Sec. 33, T13N, R6E
HANSEN	John V	Ruth V.	Bank of Spring Green	411963 C.R.E.S.Ag	1976		13	
паподії	John V.	Rucu'A.	Bank or shring green	Cerrere De Hg	ماء محروا حح	1 0.30 F	II	-II -phr ring dreem



48-B   FAULTLESS RECORD INDEX										
	RANTOR  GIVEN NAMES A TO K	GIVEN NAMES L TO Z	GRANTEE	1. NO. OF INSTRUMENT 2. KIND OF INSTRUMENT	DATE	DAY	ECEPTIO HOUR	PART OF DAY	1. BOOK 2. PAGE	DESCRIPTION OF LANDS
HANSEN, Etal	June		Frederick W. Schramm, etux	412565 Q.C.Deed 412724	197 Jan. 197	24	11:45	AM	111 37 111	Easement Pt: NW LNEL Sec. 27, TllN, R5E Cert. Surv. 229, Vol. 2 Cert. Surv. Page 229 Pt: SELNW Sec. 36, Tl2N, R6E and
IANSON	Arnold E. Janice M.	Mary Ann	The Baraboo National Bank	C.R.E.S.Agt	Feb.	1	2:30	PM	276 111	Pt: $SW_{\overline{u}}^{1}NE_{\overline{u}}^{1}$ Sec. 36, Tl2N, R6E $SE_{\overline{u}}^{1}SW_{\overline{u}}^{1}$ ; Pt: $SW_{\overline{u}}^{1}SE_{\overline{u}}^{1}$ ; $NW_{\overline{u}}^{1}SE_{\overline{u}}^{1}$ ; Pt: $SE_{\overline{u}}^{1}SE_{\overline{u}}^{1}$ ; Pt: $NE_{\overline{u}}^{1}SE_{\overline{u}}^{1}$
ANSON	Kenneth W.		Bank of Wisconsin Dells	413085 Mortgage		25	8:30	AM	754	Sec. 23, Tl3N, R6E, w/except
HANSEN, etal	Kenneth L.		Lorin A. Kaun, etux	413864 W.Deed	1977 Apr	. 7	2:25	PM	S commence to the second of	Pt. $NE_{4}^{\frac{1}{2}}NE_{4}^{\frac{1}{2}}$ , Sec. 27-11-3.
HANSEN, etal	Kenneth L.		Bruce P. Garner	413958 W.Deed		13	8:30	AM	113 374	Lot 1 Certified Survey No. 527, rec. Vol. 3, page 527 loc. NEUNEU, Sec. 27-11-3 Town of Washington.
HANSON	Donald .	· · · · · · · · · · · · · · · · · · ·	Paul R. Krueger, etux	413976 W.Deed		13_	11:00	AM	113 397 <b>-A</b>	Pt. NW \$\frac{1}{4}\$ Sec. 9-12-6, etc.
ANSON	Illona	Lawrence L.	Roger F. Karg, etux	414146 W. Deed	197 Apr.	22	1:20	PM	113 648 114	Pt: $NW_{4}^{1}SE_{4}^{1}$ Sec. 2-11-5
IANSEN, Est.	Henry C.		Frances D. Hansen	414871 Cert. Teri		20	3:1	6 PM	765	Pt: $NE_{4}^{1}SE_{4}^{1}$ Sec. 35-13-4, Tn. Winfield
ANSON, Etal	John K. Kenneth W.	CONTINUENTIAM COMMISSION CONTINUENTIAM CONTINUENTIAM F. 1997 MISSIONET MODIFIC	Durlin W. Astle	414921 W. Deed	1977 May		4:05	PM	114 826	Lot 1 Cert. Surv. Map 176 City Baraboo
Anson	Edna E.	Vern S.	James W. Raymond, et al	414922 Land Contr.	1977 May	23	4:05	PM	114 827	Lot 1 Cert. Surv. 544 Vol. 3 Cert. Surv. Page 544 in NE <sup>1</sup> <sub>4</sub> SE <sup>1</sup> <sub>4</sub> & NW <sup>1</sup> <sub>4</sub> SE <sup>1</sup> <sub>4</sub> Sec. 9, TllN, R7E
ANSON, etal	Kenneth W.		Michael Boyko	415004 W.Deed	1977 May		1:10	PM	115 21	Lots 1,2,3 blk. 39 Village of Lake Delton w/excep.
ANSEN, Est.	Morris C.	i istorii onimona mistorii onimo	First Wisconsin National Bank of Madison	415110 _Dom.Ltrs.	197' May	31	3:30	. Pi		Domiciliary Letters, See Record
nsen		Phyllis A.	Ronald L. Lestikow	415793 W. Deed	197' June	7 1	11:15		116	Lots 29 & 30 Oriole-Add. Lake Redstmne Sub., etc.
Ansen .	as on on or and and a main manufacture area of the or another and the second of the se	Pamela J.	First Federal Savings and Loan Association of Madiso	416088	1977 July	1	11:20		116	Lot 27 Blk 2 Victory Heights Add. City Baraboo
ANSON	John K.	Account to the second s	E. J. Williams, etux	417138 W.Deed	1977		1:55		118	Pt. $SE_{\overline{4}}^{1}SW_{\overline{4}}^{1}$ , Sec. 23-13-6 Town of Delton.
Anna Maria Maria Maria Maria Maria Maria Maria Maria Maria Maria Maria Maria Maria Maria Maria Maria Maria Mar	Edna E.	Vern S.	Terrance R. Berwanger, etal	417245	1977	,	2:25		118	Lot 1 Cert. Surv. 590 Vol. 3 Cert. Surv. Page 590 being Pt: Eert. Surv. 544, etc.
ANSON	,	A T T THE PROPERTY AS A SECULAR COMMISSION AND RESIDENCE A SOCIAL	The state of the s	420158	1977	2 111 1110000			122	
HANSEN	ma m	Phyllis A.	Robert J. Blakeslee, The First National Bank	420265	Dec.	1			123	Lot 26 Oriole Add. Lake Redstone Sub. $S_{2}^{1}SE_{4}^{1}SE_{4}^{1}$ Sec. 5; $NE_{4}^{1}NE_{4}^{1}$ Sec. 8; $SE_{4}^{1}NE_{4}^{1}$ & Pt: $NE_{4}^{1}SE_{4}^{1}$ Sec. 8, TllN, R7E, etc.
Anson	Edna E.	Vern S.	and Trust Company of Barab	420409	1978				123	
ANSON	TO STATE THE PROPERTY AND ADDRESS OF THE PROPERTY AND ADDRESS OF THE PROPERTY AND ADDRESS OF THE PROPERTY OF T	Nancy J.	Gerald Robert Newman	W. Deed 423367	Jan. 1978	3	8:30		304 127	Lot 1 Certified Survey No. 642.
ANSON	Howard	Leanne K.	State of Wisconsin Depart-		1978		4:02	O VIOLED THE STREET	128	Pt: SWHNEH Sec. 2, Tlln, R6E, City Baraboo
Anson	Douglas G.	. CAN CART CALLET A CONTRACT OF THE CONTRACT OF THE CART CALLET CART CALLET CART CALLET CART CALLET CART CALLET CART CALLET CART CALLET CART CALLET CART CALLET CART CALLET CART CALLET CART CALLET CART CALLET CART CALLET CART CALLET CART CALLET CART CALLET CART CALLET CART CALLET CART CART CALLET CART CART CART CART CART CART CART CAR	ment_of_Veterans_Affairs	Mortgage 424443	June 1978		3:10		581 129	Lot 15 Ott's Add. City Baraboo
ANSON	Douglas G.	e e su minur del chamicalarismo mon american dans do arthur mo arthur mo are Adrocham A.	The Baraboo National Bank	C.R.E.S.Agt 424638	June 1978		9:15	AM	656	Lot 15, Ott's Add. City of Baraboo. Pt: $W_2 = 100$ Sec. 2, TllN, R6E and Pt: $W_2 = 100$ Sec.
Anson	Howard P.	Leanne K.	The Baraboo National Bank			7 4	23	PM	925 130	2, Tlīn, R6E
ANSEN	· · · · · · · · · · · · · · · · · · ·	Pamela	_Fay_Green,	W. Deed 425742	July 1978	25	11:27		522	Lot 27 Block 2 Victory Heights City Baraboo
ANSEN		Pamela	Fay Green	W. Deed 427374	Aug. 1978	21	3 <b>:</b> 35	PM	131 580 134	Lot 27 Block 2 Victory Heights City Baraboo Pt. SETNWT, Sec. 8-11-7; pt. SWINET, Sec. 8-11-7;
HANSON	Edna E.	Vern S.	David M. Koch, etux	Land Cont. 428163	0ct.	30	1:40		145	pt. SWINEI, Sec. 8-11-7.
IANSON ·	John V.	Ruth V.	Bank of Spring Green	420103 Mortgage 428222	Nov 1978	1 29	8:30	MA	135 444 135	Lots 15 & 16 Blk 1 Hill's Add. Vil. Spring Green
ANSON		Nancy J.	Winfried P. Bart, etux	LandContr. 428898	Dec 197	1	8:30	MA	527	City of Reedsburg Pt: Lot 7 & W2 Lot 8 Blk 22 & All Assessor's Lot 1 +OA Pt: Splwd Sec. 8 Till P7F: Pt: Splwd Sec. 9 Till P7F: Pt: Splwd Sec. 9 Till P7F: Pt: Splwd Sec. 9 Till P7F: Pt: Splwd Sec. 9 Till P7F: Pt: P7F: Pt: Splwd Sec. 9 Till P7F: Pt: P7F: P7F: P7F: P7F: P7F: P7F: P7F: P7F
IANSON	Edna E.	Vern S.	David M. Koch, etux	Land Contr	Jan. 1979	3	2;00		136 676	Pt: $SE_{\overline{u}}^{1}NW_{\overline{u}}^{1}$ Sec. 8, Tlln, R7E; Pt: $SW_{\overline{u}}^{1}NE_{\overline{u}}^{1}$ Sec. 8-11-7. Pt: $SW_{\overline{u}}^{1}NE_{\overline{u}}^{1}$ S ec. 8, Tlln, R7E
IANSON	-	Roberta Mordon	Randall G. Conrad, etux	429055 W. Deed	∥ Jan.	12	8:30	AM	136 896 136	Lot 18 Plat of Wismar Forest Tn. Spring Green
IANSON -	Arnold E.	Mary Ann	Raymond J. Gust, etux	429079 W. Deed	1979 Jan.	~ ~ ~ ~ ~ ~ ~	N 1 4 MILL N 177 =	PM	935	Lot 6 Carriage Hills Est. City Baraboo
HANSON	Arnold E.	Mary Ann	Royce J. Cushman, etux	430488 W. Deed	1979 Mar.	1 . 1	3:30	PM		Pt: $SE_{\overline{\mu}}^{1}NW_{\overline{\mu}}^{1}$ Sec. 36, Tl2N, R6E and Pt: $SW_{\overline{\mu}}^{1}NE_{\overline{\mu}}^{1}$ Sec. 36, Tl2N, R6E
HANSON	Douglas G.	Lorraine	State of Wis.Department of Veterans Affairs	432258 Mortgage	1979 June	13	2:25	PM_	141 902	Lot 15, Ott's Add. City of Baraboo.
HANSON	Dorothy C.	Melvin R.	Edward G. Schultz, etux	432414 W. Deed		21.	9:15	ΜA		Pt. Lots 3, 4, 5, 6 Block 1 Thomas' Second Add. City of Baraboo
HANSON	John K. Kenneth W.		Bank of Wisconsin Dells	432667 Mortgage	1979 July	NO DESCRIPTION OF STREET	11:15	АМ	142 555	Lot 20 First Add. Hiawatha athe Dells Tn. Delton
HANSON, Plaintiffs	Edna E.	Vern S.	Defendants James W. Raymond, etal,/	433796 Lis Pens		20	9:40	AM	5 302 .	Iot 1 Cert. Survey No. 544 rec. Vol. 3, page 544, pt. NEUSEU & NWUSEU, Sec. 9, Tiln, R7E. Reel 114, Imag
IANSON	Diane M.	Robert G.	Farmers & Citizens Bank	434436 Mortgage	1979 Sep.		2:17		145 501	Lot 57 Lubec Meadows 2nd Add. loc. SWuNWu, Sec. 1-9-6 Vill. Prairie du Sac.
ANSON	Dorothy	Leslie E.	Paul S. Mooney, Jr.	435040 Land Conti	1979				146	Pt. lots 5 & 6 Blk 5 Peck's Add. City Baraboo
ansen	Daniel V.	Lynne F.	Lawrence M. Arnoldi, etu	435260 W.Deed	1979 Oct.	23	10:25		146 780	Outlots 6 & 7 Vil. Bloom Vil. North Freedom
ansen	Lynne F Daniel V		The Baraboo National Bank	435892 Mortgage	1979	1 1	2:29	'	147 777	Lot 21 First Add Ritz Corner Sub Vil West Baraboo
Ansen	June		Domingo T Tiu, etal	436324 Q C Deed	1979 Dec		2:15		148	Pt NW <sup>1</sup> / <sub>u</sub> NE <sup>1</sup> / <sub>u</sub> Sec 27 TllN R5E Tn Freedom
iansen	John V	Ruth V	Bank of Spring Green	436359	1979			1 1	148	Lots 15 & 16 Blk 1 Hill's Add Vil Spring Green
ANSON Ptff	T A SAME MANAGEMENT OF PROOF OF SAMESHAMEN SAMES AND SAMESHAMEN OF THE ART OF THE SAMESHAMEN SAMESH	Vern S	Dfdts James W Raymond, etal /	436655 Rel Lis Pe	1980		4:00		149 64	1
ianson	Edna E	Vern S	James W Raymond, etal	436656 W Deed	1980 Jan	8	·		149	Volume 5 of Lis Pens on page 302 Lot 1 Cert Surv 544 Vol 544 in NE <sup>1</sup> <sub>4</sub> SE <sup>1</sup> <sub>4</sub> & NW <sup>1</sup> <sub>4</sub> SE <sup>1</sup> <sub>4</sub> Sec 9 TllN R7E
	V	Vern S.	Town of Greenfield	438663 Appl.Vac.	1980	۱ . ا	9:55		152	Application for vacation of Town Hall Road in
HANSON, Etal	Janice M.	ACTII D*	•	439201	1980				153	sec. 4 & 33, Til-12N, R7E, Tn. Greenfield
HANSON	Kenneth W.		Albert D. Sternlieb, etux	Satn 439282	June 1980		8:30	ww	301 153	Volume 283 of Mortgages on page 336

_
~

SURNAME	GRANTOR  GIVEN NAMES A TO K	GIVEN NAMES L TO Z	GRANTEE	1. NO. OF INSTRUMENT 2. KIND OF INSTRUMENT	T MONTH	DAY	HOUR		1. BOOK 2. PAGE	DESCRIPTION OF LANDS
ANSON, Est.	Arlene Janice M.		Floyd R. Hewitt	439776 Term.Jt.Ten 440469	1980 July 1980	15	11:1	5 AM	154 183 155	Pt. $W_{\overline{2}}^{\frac{1}{2}}NE_{\overline{4}}^{\frac{1}{2}}$ Sec 2, Tlln, R6E An undivided $\frac{1}{2}$ int. in:
ANSON	Kenneth W.		John K. Hanson	W.Deed 440605	_Aug.	19	2:45	PM	270	Lot 20 lst Add. Hiawatha Sub. Lake Delton.
ANSON	John K. Kenneth W. Janice M.		Wisconsin Savings Associat	tion Mtg.	198 Aug.	27	8:30	AM.		Lot 20 First Add. Hiawatha Sub. Lake Delton
IANSEN	John V.	Ruth_V.	Bank of Spring Green	440865 Mortgage	1980 Sep	9_	_8:30	AM.		Lots 15 & 16 Blk 1 Hill's Add. Vil. Spring Green
HANSEN	John V.	Ruth V.	Margaret A. Severtson, eta	441371 W.Deed	1980 Oct.		8:30		156	Lots 15 & 16 Blk. 1 Hill's Add. Vill. Spring Gr
IANSON, etal		Vern	State of Wisconsin, eta Dept. of Natural Resources	442257	1980 Nov.				158	Pt. NEUSEL & SEUNEL, Sec. 8, Tlln, R7E.
ANSEN, etal	John J.	VOLIN.	Farmers and Merchants Bank	442325	1980 Nov.				158	Reel 156, Image 152.
ANSEN, etal	John J.		Farmers and Merchants Bank	442326	1980		8:30		158_	Reel_146, Image 45.
•				442380	1980		11:00		158	Lot 1 Hillside Add City of Reedsburg, loc. SE <sup>1</sup> <sub>4</sub> NE <sup>1</sup> <sub>4</sub> Sec 3-12-4.
ANSON	Karen_M.	Michael D		Mortgage 442416	1980				158	Dell
ANSON	Kenneth W.		Hattie L. Jokiel	W.Deed	Nov.	26	8:30	AM_	701	Pt. lot 21 Lower Dells Vill., Sec. 9-13-6 City
					-	<u> </u>			a ar ar ar ar more considera.	
								.		
	****								-	,
					1	ļ				
					-	- heginanicitanicitalitie				
							,			
	,		,							
, , , , , , , , , , , , , , , , , , ,									as are unique as dispersion as as	
	Annual Transport				-			/		
					1					
					.					
	NAMES OF THE PARTY									
							nu mannonirere e e		e na composition account or come is a first or an assessment as as	
					-	-				
	***** ********************************									
						-				
		AND ASSESSMENT ADDRESS OF THE PROPERTY OF THE								
									-	
									, , , , , , , , , , , , , , , , , , ,	
							y lawy y	Steadord		
		The state of the s					,			
MATERIAL MATERIAL MATERIAL MATERIAL MATERIAL MATERIAL MATERIAL MATERIAL MATERIAL CONTRACTOR CONTRAC	Annual of the latest and the state of the st	NO AND A STORE TORS. A A STORE STORE STORE AT								
					1					
					1					
and the second s	1								A SE ANNE SET SECTION -	
							# 111 / M M / V			
							er arana ar i baar av			
					<u> </u>					
									***************************************	
•	•						' -			
		^							- 	
	**************************************		<u></u>			,	***			
					1					
								ļ	(	
	I	I		I	1	1	l	1 l		



DOCATE NAME BY REFERENCE TO KEYTABLE IN FRONT OF THIS SECTION IILLER CO., MILWAUREE Y-86364 GRANTOR DESCRIPTION OF LANDS GRANTEE GIVEN NAMES GIVEN NAMES 2. PAGE SURNAME KIND OF INSTRUMENT HOUR MONTH A TO K Emilia 1966 328 349288 Part of Assessor's Lot 267, City of Reedsburg. LaVerne Bergman, etux HANUSA George E. 5 662 W.Deed 8:30 AM Apr. ~328 1966 349289 Part: SW Corner of SE1 SE1 Sec. 21, TllN, RhE. Emilia 5 HANUSA George E. Orville Kile, etux L.Cont. 352252 Apr. ·8:50 AM 664 1966 333... HANUSA Florence Lawrence Glen C. Clark, etux Part SW4 Sec. 19, TllN, RLE. 18 10:50 AM L.Cont. 91 Oct. 354746 1967 240 Arsen Olijnyk, etum HANUSA Marie 11 181 Henry C. May 9:20 AM Volume 220 of Mortgages on Page 626. Satn. 340 357484 1967 HANUSA Henry Wayne Hanusa, etux 443 Pt: NE SE Sec. 35, Tlln RLE. W.Deed Nov 357485 1967 243 HANUSA Carl Mielke, etux Eleanor May ne -325-Pt:\_NE4-SE4-Sec.\_35,\_Tlln-RlE-Mortgage. \_Nov\_ \_3:\_30\_PM -358609... 1968 -342... Lot-13\_Blk\_1\_Ellinwood-&-Stone\_Add\_to\_City-Reedsburg.
Wz NW4: NW4SW4 Sec. 27; SE4NE4; NE4 NE4 Sec. 28,
All Tlln, RhE 129 346 276 HANUSA Florence Lawrence Joseph Manion, etux Feb. 1968 .8:30-AM Land Cont Emilia 362076 W.Deed Hanusa Ardo M. Hulberg, etux 27 2:20 PM George Sept. 351 366440 1969 Part Lots 5,6,7, Blk lh., Lots 2,3,4, Block 15, Clara W.Deed HANUSA City of Reedsburg 8:30 AM 569 Edward Aug. Mott's First Add., City of Reedsburg. Baraboo Federal Savings 367357 1969 253 Beverly J. and Loan Association 530 Pt: SW SW Sec. 5. TllN R7E HANUSA <u>Mortgage</u> Oct Gene C. SWANWA Sec. 3-10-5; SWA SWA SELASWA Sec. 14-10-5; Dorothy M. -367808. 1969 254 Pt: NE NW 23-10-5. HANUSA Donald A. Mortgage 368874 Nov. 10 8:35 AM Farmers & Citizens Bank 110. 1970 Nama Sec. 15; Swsw Sec. 10; Part Seaswa Sec. 10, 354 Feb. 18 Richard HANUSA, Estate Anna Hanusa 8:55 AM 505 255 Cert. Term. All\_tion\_ Rhe 🚉 369534 1970 HAN USA The Reedsburg Bank Henry Mortgage Apr. 10 8:30 AM 441 SE4 Sec. 35, TllN, RhE. Pt: SE SW Sec. 10, TION WE. No NW Sec. 15-10-4, etc. HANUSA, Estate 12 9:30 311 Herman Anna Hanusa \_373084\_ 1970 359 Dec W. Deed 549 Pt: SE SW SEC. 10, TION, RLE. Anna Claude Mazerek, etux Elizabeth Carl F. \_\_374434\_ W. Deed 361 66 Part: NE NE Sec. 17, Tlln, RLE. S N N NE Sec. Tlln, RLE, with exceptions. 1971 5 B:30 HANUSA AM Gilbert Muchow, etux Apr. 261 665 The Federal Land Bank of Saint Paul 376103\_ 1971 Wayne 9 2:45 PM HANUSA Eleanor Mortgage Pt: SE4 Sec. 35, TllN, RLE. July 376177. 1971 .363 IANUSA, Ptff. Beverly Jean Gene Hanusa, Dfdt. Pt: SW4 Sw4 Sec. 5, TllN R7E 14 11:50 AM 2L Judgment July. 363 \_\_376465\_ 1971 245 27 8:30 AM SE Sec. 35, TllN, RLE. HANUSA W. Deed Henry Wayne Hanusa, etux July \_376778.. 1971 363 Alvin <sup>F</sup>enske, etux Anna 1.73 No NW Sec. 15: SW SW Sec. 10 Pt: SE SW Sec. 10-10-Land Cont Aug .265 Reedsburg 379970\_ 1972 HANUSA -Farmers & Merchants Bank/ Mortgage anet L. \_10:0dam E Lot 10 Blk 12 w/except.Pt:Lot 11 Blk 12 Orig Plat/ Feb. 674\_ Production Credit Association 380114 1972 .367.. HANUSA Florence 7 2;50 PM 382 耳t: Swa Sec. 19, T11N RLE Lawrence of Baraboo W.Deed Mar. United States of America \_380426\_ 1972 .266.. Lot 1 Luebke's Add-City of Baraboo Sub. City of Baraboo ARUSA Clifford A. Linda \_Mortgage\_ Farmers\_Home\_Administration Mar. 30 2:25 PM ...306 .... 370 194 . 383027. 1972 HANUSA, Estate Marie Henry C. Hanusa Cert.Term 2 11:30 AM Lot\_14\_except\_E\_11\_ft; E\_22\_ft\_Lot\_13\_Blk\_3\_Stanley s Aug . 387066 1973 374 W. Deed Lawrence HANUSA 9:15 AM Florence Feb. Lot 13, Blk. 1, Ellinwood & Stone's Add. City Reeds/ Joseph Manion, etux 389875. 1973 July The Production Credit 276 Mortgage 389932 9 1:55 Association of Baraboo Pt: SE Sec. 35, T11N, R4E. HANUSA Eleanor Wayne Henry C. July 11 11:35 AM 464 Rt: Lots 14 & 13 Blk. 3 Stanley Sub. City Baraboo. HANUSA William J. Romberg, etuk L.Contr. Clara 390249 W. Deed 1973 July | 30 8:30 AM Nina M. Schulze Certified Survey Number 162. Edward HANUSA Karen J. 1974 397725 284. Baraboo Federal Savings and Loan Association Gene C. Mortgage Sept. 20 2:00 PM Pt: SWESWE Sec. 5, Tlln, R7E. HANUSA 161 399473 The Federal Land Bank 1975  $SE_{H}^{1}$  Sec. 35, TllN, R4E. Jan. 22 8:40 Eleanor Wayne of Saint Paul Mortgage 649 HANUSA The Production Credit Assoc- 399508 1975 Jan. 23 Pt:  $SE_{\perp}^{\perp}$  Sec. 35, TllN, R4E. 2:30 PM Eleanor iation of Baraboo Mortgage 672 Wayne HANUSA Pt:  $NE_{+}^{1}NW_{+}^{1}$  Sec. 23, Tion, R5E.  $SW_{+}^{1}NW_{+}^{1}$  Sec. 3, Tion 400458 Dorothy M. 1975 8 2:19 R5E;  $SW_{+}^{1}SW_{+}^{1}$  &  $SE_{+}^{1}SW_{+}^{1}$  Sec. 14, T10N, R5E Kenneth H. Hanusa HANUSA Donald A. Land Contr Apr. PМ 403036 289 285 1975 Duane D. The Baraboo National Bank Mortgage Lot 8, Block 9, City of Baraboo, formerly Adams. Linda S. Sept 10\_4:00 PM HANUSA 403037 State of Wisconsin, Depart-.289 1975 287. 392 Lot 8, Block 9, City of Baraboo, formerly Adams. Duane D. Linda S. HANUSA ment\_of\_Veterans\_Affairs\_ Mortgage Sept. 1976 10 4:00 PM 405096 8:30 AM Kenneth H. Edward Kraemer & Sons, Inc. 196  $SE_{4}^{1}SW_{4}^{1}$  Sec. 14, TlON, R4E, Tn. Honey Creek Mary Ann Min. Lease HANUSA Jan 412159 1976 110 Karen J. W. Deed Pt:  $SW_{ii}^{1}SW_{ii}^{1}$  Sec. 5, TllN, R7E 30 1:45 391 Gene Hanusa, etux Dec. PM HANUSA Gene 412289 1977 110 Lucille M. Jan. 7 10:00 589 HANUSA Lawrence C. Litscher, etux W. Deed ΑM Lot 13 Blk 4 Turner and Grubb's Add. Vil SaukCity 115 415290 1977 The Federal Land Bank 448 118 Reamor.Agt. 417066 6 PM Volume 285 of Mortgages on page 649 HANUSA Eleanor Wayne of Saint Paul June 2:05 1977 16 8:30 AM 287 Lot 1 Luebke's Add. City Baraboo Clifford A Linda Thorp Finance Corporation Mortgage Aug. HANUSA 91162 1977 One 20 x 70 Madison Silo, unloader, etc. SELSWI, Sec. 14-10-5 Township of Honey Creek Commodity Credit Corporation Filed 22 HANUSA Kenneth H. Fin.St. 420767 Sauk County ASCS Office Aug. 1978 123 HANUSA 802 26 8:30 AM Lot 1 Luebke's Add. City Baraboo Clifford A. Thorp Finance Corporation Linda Mortgage Jan 420963 1978 124 Emilia Pt:  $SE_{+}^{1}SE_{+}^{1}$  Sec. 21, TllN, R4E 6 8:30 HANUSA Orville Kile, etux AM 155 W. Deed Feb. George E. 420976 124 Pt: SW\(\frac{1}{4}\)SE\(\frac{1}{4}\) Sec. 9, Tl2N, R4E being S\(\frac{1}{2}\) Assessor's Lot 267 City Reedsburg Emilia M. 1978 HANUSA George E. 6 | 8:30 AM 176 John Hanusa, etal Q.C.Deed Feb. Commodity Credit Corporation 96140 1978 Creek -FILE Silo, etc.  $SE_{\mu}^{1}SW_{\mu}^{1}$  Sec. 14, TlON, R5E, Tn. Honey Fin.St. 27 1:27 PM HANUSA Sauk County ASCS Kenneth H. Mary Ann Mar. 126 1978 422355 Clara 308 12 8:30 Pt: Lots 1 & 2 Blk 15 Mott's 1st Add. City Reedsburg City of Reedsburg Esmt. Μ̈́A Apr. HANUSA 422903 May | 3 | 8:30 AM | 1978 1978 127 W.Deed 423362 224 N=NW+, Sec. 15; SW+SW+, Sec. 10-10-4, etc. Alvin Fenske, etux HANUSA Anna 127 Lot 8 Blk 9 City Baraboo form. Adams. HANUSA Duane D. Linda S. 896 W.\_Deed Thomas\_J.\_Dorgan,\_etux-May 19-1-3:05-

FAULTLESS RECORD INDE GRANTOR DATE OF RECEPTION 1. BOOK DESCRIPTION OF LANDS GIVEN NAMES GRANTEE GIVEN NAMES 2. PAGE . KIND OF INSTRUMEN HOUR SURNAME 1978 Volume 376 of Deeds on page 464. Pt. lots 13 & 425056 130 548 130 July 26 1978 14 Blk. 3 Stanley Sub. City Baraboo. William J. Romberg, etal: Memo Agmt. 425148 \_3:10 PM HANUSA, Etal Henry C. Lot 2 Cert. Surv. 61 in Vol. 1 Cert. Surv. Page 61 in Pt: NW4NW4 Sec. 11-12-4, City Reedsburg Merry Ann Leonard D. July 31 9:30 AM HANUSA Farmers and Merchants Bank Mortgage PT:  $NE_{\overline{\mu}}^{1}NW_{\overline{\mu}}^{1}$  Sec. 23, TION, R5E &  $SW_{\overline{\mu}}^{1}NW_{\overline{\mu}}^{1}$  Sec. 3, TION, R5E;  $SW_{\overline{\mu}}^{1}SW_{\overline{\mu}}^{1}$  &  $SE_{\overline{\mu}}^{1}SW_{\overline{\mu}}^{1}$  Sec. 14, TION, R5E. 426106 1978 Farmers & Citizens Bank . 210 Mortgage 429321 Sep. 1979 \_6 \_8:30 AM HANUSA Kenneth H. 137 \_384\_ \_Volume\_159, page\_87.\_\_ Edward\_H. Clara\_Hanusa\_ App.Trans.Jt.Prop. Jan. 25 11:40 AM HANUSA,\_Estate 143 475 433258 1979 July 30 10:45 Pt.  $NW_{4}^{1}SE_{4}^{1}$  Sec. 10, Tl2N, R4E Melvin H. Muchow, etux Q.C.Deed Clara HANUSA 143 476 433259 W. Deed 1979 July 30 10:45 Pt.  $NW_{4}^{1}SE_{4}^{1}$  Sec. 10, Tl2N, R4E William H. Brown, etux AM HANUSA Clara 433467 143 Pt. NWLSEL Sec. 10, Tl2N, R4E City Reedsburg. Vol. 1979 Aug. 6 10:30 AM 172 P. 84; Vol. 159 P. 87; Vol. 187 P. 436, etc. Affidavit Edward H. Hanusa, etux; Clara HANUSA 146 435078 1979 Pt.  $NE_{4}^{1}SW_{4}^{1}$  Sec. 23, TlON, R5E 15 2:25 PM 512 Q.C.Deed erry Lintl Oct. HANUSA, Etal Kenneth H. Pt.  $NE_{\mu}^{1}NW_{\mu}^{1}$  Sec. 23, T1ON, R5E.  $SW_{\mu}^{1}NW_{\mu}^{1}$  Sec. 3, T1ON, R5e;  $SW_{\mu}^{1}SW_{\mu}^{1}$  & SE $_{\mu}^{1}SW_{\mu}^{1}$  Sec. 14, T1ON, R5E  $NE_{\mu}^{1}NW_{\mu}^{1}$  Sec. 11, T1O, R5E; Pt.  $SW_{\mu}^{1}SE_{\mu}^{1}$  Sec. 14, Pt.  $NW_{\mu}^{1}NE_{\mu}^{1}$  Sec. 23, Pt.  $SW_{\mu}^{1}NE_{\mu}^{1}$ Sec. 23, T1ON, R5E, etc. 146 435161 1979 8:30 Mortgage. Oct. 19 AM 633. Farmers & Citizens Bank Kenneth H. HANUSA 146 435162 1979 Farmers & Citizens Bank Oct. 19 8:30 Mortgage AM HANUSA Kenneth H. 146 Lot 1 Cert. Surv. 248 Vol. 2 Page 248 in  $NE_{\overline{u}}^{1}NW_{\overline{u}}^{1}$ State of Wisconsin Department of Veterans Affairs 435212 1979 Sec. 3, TllN, R6E, Tn. Baraboo, Oct. 22 10:30 AM 706 Mortgage Duane D. Linda S. HANUSA 437099 1980 149 The Federal Land Bank of Saint Paul SE $\frac{1}{4}$  Sec 35 Tlln R4E Pt NE $\frac{1}{4}$ NW $\frac{1}{4}$  Sec 23 TlON R5E and SW $\frac{1}{4}$ NW $\frac{1}{4}$  Sec 3 and SW $\frac{1}{4}$ SW $\frac{1}{4}$  & SE $\frac{1}{4}$ SW $\frac{1}{4}$  Sec 14 TlON R5E 1:55 PM Eleanor Wayne Feb 1 829 HANUSA Mortgage 151 164 437914 1980 Dorothy M, Kenneth H 24 2:20 PM Donald A. Hanusa, etal Agreement Mar HANUSA 151 601 438199 1980 General Telephone Ápr 8 1:35 PM Company of Wisconsin Esmt Pt. SE Sec 35, TllN, R4E, Tn. Westfield Eleanor Wayne HANUSA 439387 Q.C.Deed 1980 153 554 June 20 8:30 AM NETNWE Sec 11, TION, R5E Mary Ann M. Herman Zech Kenneth H. HANUSA 1980 440870 155 Sep | 9 | 11:15 | AM 858 W. Deed Clifford A. Linda Dennis L. Groene, etux Lot\_1\_Luebke's\_Add.\_City\_Baraboo\_ HANUSA 441460 1980 .156 \_9 \_8:30 AM SEt, Sec. 35, TllN, R4E. Eleanor Wayne Q.C.Deed 907\_ Oct. Wayne Hanusa, etux HANUSA ----

DO LOCATE NAME BY REFERENCE TO KEYTABLE IN FRONT OF THIS SECTION.

	FAULTLESS RECORD INDEX			RONT OF THIS SECTION.	1						H. C. MILLER CO., MILWAUKEE Y-88384
		GRANTOR		GRANTEE	1. NO. OF INSTRUMENT	DATE	OF RE	CEPTION		1. BOOK	DESCRIPTION OF LANDS
	SURNAME	GIVEN NAMES A TO K	GIVEN NAMES L TO Z	GRANIEE	2. KIND OF INSTRUMENT	MONTH	DAY	HOUR	PART F DAY	2. PAGE	
	TIADMO	Tand		Carl Lichte, etux	348898 W. Dood	1966		8.30	A 3.0	328 303	NI SPI of Sec. 27 Tilk Dir
	HARMS	Louise	Participal side. The state of t			1966 Mar. 1966		8:30		330	$N_{\frac{1}{2}}^{\frac{1}{2}}$ SE $_{\frac{1}{4}}^{\frac{1}{2}}$ Of Sec. 27, TllN, R4E. $N_{\frac{1}{2}}^{\frac{1}{2}}$ NE $_{\frac{1}{4}}^{\frac{1}{4}}$ Sec. 1, TllN, R3E;
	HARMS	Amanda	$p_{n,r} = \frac{1}{2}$ with an distribution $p_{n,r}$ and $p_{n,r}$ and $p_{n,r}$ and $p_{n,r}$ and $p_{n,r}$ and $p_{n,r}$ and $p_{n,r}$	James F. Dublo, etux	L.Cont.	June 1966	6	8:30	AM		$N_{2}^{\perp} NW_{4}^{\perp} Sec. 6$ , TllN, RLE.
	HARMS	Darleen	LaVerne	City of Reedsburg	350546 _Option	June	29	.8:30.	AM		Pt: NE Sec. 17, Tlln Rie. Pt: NE Sec. 17, Tlln Rie.
	HARMS, Etal	Edna Herbert			354009 Easement	1967		_8:30.		335.	Town of Westfield. Pt; SW4 Sec. 4, NW4 Sec. 9, & NE4 Sec. 8 T11N R4E.
			ToWarma II	•	354432	1967			l i	239	Ez Ez Sec. 5 Tlln RLE; SEZ Sec. 32, Tl2N, RLE; Subject to Esmt. to Wis. Power & Light Co.
	HARMS	Darleem A.	LaVerne H.	Alfred G. Meyer, etux	354447	April 1967				336	лиь; Subject to Esmt. to Wis. Power & Light Co.
	HARMS	Darleen A.	_LaVerne_H•	Henry Thieding, etux	W.Deed 355078	Apr. 1967 June	19	11:.00	AM	281	Pt: SE4 NE4 Sec. 17, Tlln R4E.
	HARMS	Edna D. Herbert R.	The recommendation control is to substitute of the substitute of t	Donald N. Luehrsen, etux		June	1	10:00	AM		Part_SW4NE4 SE4NW4 Sec. 9, Tlln, R4E;
	HARMS	Donna M. Armand F.		Farmers & Merchants Bank	356722 Mortgage	1967 Sept.	25	8 <b>:</b> 30	AM	242 ևև6	City of Reedsburg.  Note 1 & 2, Block 12, Clark's Second Addition
	HARMS	Alice	Walter A.	Alfred G. Frey, etux	361782	1968				346	
reconstruint contrado com construinte de come administrativa y come accidente e y y y debidore y de	garan pergamanan dan persamanan kemanan dan pendahan dan berandah dan berandah dan berandah dan berandah dan b	and the second of the second o			W.Deed 362571 Q.C.Deed	Sept. 1968 Oct.	12	2:45	PM	15 _347 2	Pt: NE NW Sec. 33, T12N R5E.
	HARMS, Etal		Rita	Rose Howard		0ct. 1969	24	o:30	AM	349	Part SW NW Sec. 11, TLON, RE: Pt: Lots 6 & 7, Blk 6 Orig Plat, City of Reedsburg
	HARMS, Estate	Elsie		Gerhard Harms, etal	Fin.Jdgmt.	Mar. 1969	11 ,	<b>3:</b> 50	РМ	53 350	NEA SEA 31-12-4; Sa Wa SWA NWA 32-12-4; etc.
	HARMS, Etal	Gene R.	Shirley I.	Gary E. Teasdale, etux	W.Deed	June	2_	11:55	_AM	395	Part_NW SW Sec. 35, Tl2N, R6E;
	HARMS	Edward W.	Lucille	General Telephone Company of Wisconsin	365481 RightofWay	1969 June	5	8:30	AM	350 464	Part NW4 SW4 NW4 Sec. 16, Tl2N, RUE;
	UA DMC		T., -477-	Farmers & Merchants Bank	366336	1969	-			252_	Dt. Gul. Nul. C 16 mioN Din
	HARMS	Edward W. Ellen	Lucille	Reedsburg	Mortgage 366534	July 1969	27- -	اUک.:O: اماراد	AM	351	Pt: SWA NWA Sec. 16, T12N RLE.
	IARMS	Henry E. Jr.		Amanda Harms	366535	1969			li	634 351 635	N's NE's Sec. 1 Tlln R3E; N's N's Sec. 6 Tlln R4E;
	HARMS	Amanda	t on salvengelengklernym ydnydd ym dâ'i bâllei'r Allânyddiwn Arindir Allândddddddddd d	James F. Dublo, etux	W.Deed 367148	Aug.	ונב	11:45	AM		NEWE Sec. 1 Tlln R3E; New Sec. 6 Tlln R4E;
	HARMS		Lillie	Leonard Harms, etal	evocable Tru	st_Sep	t.2	1_2:00	PI	352 [437	See_record.
,	HARMS	Darleen A.	LaVerne	General Telephone Company of Wisconsin	Easement	1969 Sept	29	1:15	PM	352 514	Pt: SE NE Sec. 17, TllN RLE, town of Westfield.
	Marriage programmer and the state of the sta	Addressed described to the second sec	William E.	Elsie Harms	367420	1969		2:15	l i	352 68 <b>7</b>	Wa NW    Sec. 5-11-4; NE    SE    Sec. 31-12-4; SW    SW    Sec. 32-12-4; SW    Sw    Sw    Sw    Sec. 32;
	HARMS, Estate	Alberta Gerhard	William Cin	The pre-sum toler with annual to the property of the state of the stat	367422	1969	1		1	352	NE SE Sec. 31-12-4; Shi Sw 4N 4 Sec. 32-12-4; W 5N 4 Sec. 5-11-4; Sw 5N 4 Sec. 32-12-4;
	HARMS, Etal			Allen P. Gudenschwager, e	367976	0ct. 1969				690 353	
Assessment to compare the description of the compare of the compar	HARMS	Edna Herbert	. Mit als litt for <del>a consignitio</del> n halfafficepoint over who design halfafficepoint control of consequind minimum sources	Gen. Telephone Co. of Wis.	Esmt.	Nov. 1970	24:	8:00	AM	456	Part Wa NW4 Sec. 9-11-4; Town Westfield.
	HARMS	Alice	Walter A.	Du Wayne B. LaBrosse, etux	W.Deed	Feb.	2	1:30	РМ	354 353 355	Part SW4 NW4 Sec. 33, Tl2N, R5E;
	HARMS	Edna Herbert	an a Manager to the same and th	LaVerne Harms, etux	L. Contract		7 2	2:15	PI	379	NWANWA, Pt. SWANWA, SEANWA Sec. 9 TIIN RhE; PART: SEA NEA Sec. 8, TIIN, RhE, subject to easement.
	HARMS	The second section of the second seco	Walter	Ewald_Muchow,_etux	369593 Satn•	1970 Apr.	15	_8:30	ΔМ	255 474	Volume 212 of Portgages on page 624.
	HARMS	Trace - 1			370441_	1970 June		8:30	1 1	256	Lots 4 and 3 and the N2 of Lot 2 Block 2 Village of Loganville.
		Ernest	Lorena Mary E.	Farmers & Merchants Bank	371472	1970				257	
THE RESIDENCE OF THE PROPERTY	HARMS	A TOORY CONTRACTOR CONTRACTOR CONTRACTOR OF THE STREET BOOK THE	William T.	The Baraboo National Bank	Mortgage 371631	1970		2:05	1 1	358	Pt: NE 4 SW4 Sec. 34, Tl2 N, R6E, Vil. West Baraboo.
	HARMS	The Annual Million and the transportation operation at approximate and the sales and	Lillie	Leonard Harms, etal R	evocable Tru	t Aug		8:15	ΑM	163,_	Lot 9 Blk 5 Orig Plat City of Reedsburg.
	HARMS, By Trustee	t. The dissipation spice table, using the is assume accountly impropagate above and not also department of	Lillie	Robert M. Kannenberg, etux		1970 _Aug•		_8 <b>:1</b> 5	AM	358_ 167	Lot 9 Blk 5 Orig Plat City of Reedsburg.
	HARMS, Etal	Alberta Gerhard		Myrtle M. Montgomery	371881 W. Deed	1970		8:30	1 1	I358. I	Homestead: Pt: Lots 6 and 7, Block 6, Original Plat, City of Reedsburg.
, and the second	Approximate the state of the st	AND THE PERSON NAMED IN COLUMN TWO IS NOT THE OWNER, BUT AND THE OWNER, BUT AND ADDRESS OF THE O	To77	General Telephone Company	374236	1971 Mar.			'	360	Pt: Was NW Sec. 9, TllN RuE Town of Westfield
	HARMS	Darleen A.	LaVerne H.	of Wisconsin	<u>Easement</u> 374887	1971				361	
	HARMS, Estate	, agas passada star 19 likkor 4544 4 likos starsta an sapis h ( a as substitute)	Louie	Emma Harms General Telephone Company	Jdmgt.Sum.S	tMay_ 1971	4 -	9:40	AM	417 363	Pt: SW4 SE4 Sec. 8, TIIN R4E
	IARMS	Delores	Wilbert W.	of Wisconsin	Easement_	July_	19	_11:1	MAQ	102_	Pt: Strac. NE Sec. 6, TllN ThE, In of Westfield.
	IARMS	Darleen A.	LaVerne H.	General Telephone Company of Wisconsin	376285 Easement	1971 July.	19	11:10	AM	363 108	Pt:NE Sec. 17, TllN Rue Town of Westfield.
	Per HARMS, Estate by /	sonal Represe	ntative	Gilbert Harms, etux	380400 Satn.	July 1972 Mar.	9	9:115	M	266 28L	Volume 204 of Mortgages on page 478
	·	NO. NEW MICH. N. COSC. THE THE MINISTER PARTY HAS NOT A THROUGH THOSE MAN REVOLUTION TO SEE THE SECOND STATE OF THE SECOND STA		•	380401	1972				367	NE SWA NW SE Sec. 36, Tl2N R3E, etc.
	HARMS, Estate			Gilbert Harms, etux	Final Jdgmt 380582	1972			] ]	368.	Sla SEla SE & SW SEla & Pt: SEla SW1 36-12-3
. In Control and Advantage - Advance - Value - Control -	HARMS	Darleen Florence	LaVerne	Village_of_Loganville	Easement 381337			9:15.1	AM.	140 368	Pt: SW4 NE4 Sec. 17, TllN RuE Townof Westfield
A STANDARD STANDARD OF THE COLUMN STANDARD STAND		Gilbert	, where the state of the state	Frederick A. Thies, etux	W.Deed	_ May	17.	10:30	AM	569	Pt: NE'4 SW4, NW4 SE'4 Sec. 36, Tl2N R3E Tn.of Ironton
	HARMS	Irene	Reinhard	General Telephone Company of Wisconsin	381498 Easement		26	8:30	AM		Pt: NE NE Sec. 16, T12N, RLE, Town Reedsburg.
	HARMS	, and a related an annual street	Shirley J. Martin W.	The Reedsburg Bank	384467.	1972		30	Δм	270	Wa NWA Sec.5, Tiin Rie; Swa Swa Sec.32, Ti2N Rie. Sawa Swa Nwa Sec.32, Ti2N Rie. NEW SE Sec.31, Ti2N Rie.
	adephronius amendronivista sente en un un un municipa seguinamento de carindade de carine de describir de un u	Florence	AND THE RESIDENCE OF THE STATE	y yan y na range y saays as a sa sanan an an an an an an an an an an an an	Mortgage 384489	1972				270 592	Sz SEZ SEZ; SWZ SEZ; Pt:SEZ SWZ Sec.36,Tl2N,R3E; NEZ SWZNWZSEZ Sec.36,Tl2N,R3E w/except.
	HARMS	Gilbert	Shirley	The Reedsburg Bank	385027	1972		11:20		271	32-12-4
	HARMS	Edna D.	Martin	Gilbert Harms, etux	Mortgage 385056	0ct.	-25	8:25	AM	_269 _271	Wa NWa Sec. 5, Tlin RLE; NE SEL Sec. 31 SWA SWA NWa/
	HARMS	Herbert R.		Donald N. Luehrsen, etux	Satn.	Oct.	26	9 <b>:</b> 55	AM	300	Volume 240 of Mortgageson page 518.
	HARMS	Irene	Reinhard	Edwin Ward, Jr., etux	_WDeed			8:30	AM ]		Pt: NE' NE' Sec. 16, T12N, RLE.
	HARMS		Lillian L. Leonard H.	J. Robert Fusch, etal	389843	1973	-			376	Pt. Lot 2, Block 13, Orig. Plat, City of Reedsburg. Lot 1, Block 13, Orig. Plat, City of Reedsburg.
	,		Louisa	Forrest Harms	Land Cont. 393456 Pr. Atty.			1:45 9:10		380	Power of Attorney - See Record.
<u>,                                      </u>	HARMS————				394176	1974				381	Vol. 219 Deeds P. 400. Vol. 380 Deeds P. 178.
	HARMS	Forrest F.		Louise Harms	Affidavit 394177	Mar. 197		8:30	AN	23 381	Lot 3 Blk 11 Clark's Second Add. City Reedsburg.
,	HARMS, by Atty in Fa	et	Louise	Dennis Hipenbecker, etux	***************************************	1 1	1 1	.8:30	-AN		Lot 3 Blk 11 Clark's Second Add. City Reedsburg

GENERAL INDEX-GRANTOR FAULTLESS RECORD INDE GRANTOR DATE OF RECEPTION . NO. OF INSTRUMENT 1. BOOK GRANTEE DESCRIPTION OF LANDS GIVEN NAMES GIVEN NAMES . KIND OF INSTRUMEN HOUR 2. PAGE MONTH DAY A TO K  $\overline{W_{2}^{1}NW_{4}^{1}}$  Sec. 5, TllN, R4E;  $\overline{SW_{4}^{1}SW_{4}^{1}}$  Sec. 32, Tl2N, R4E,. Shirley J. 395064  $S_{2}^{1}W_{2}^{1}SW_{4}^{1}NW_{4}^{1}$  Sec. 32, T12N, R4E.  $NE_{4}^{1}SE_{4}^{1}$  Sec. 31, T12N, R4E. 2 10:00 AM 331 Martin W. The Reedsburg Bank Mortgage May HARMS .395380 1974 382 **262** 281 HARMS Q.C.Deed Ernest Marvin E. Harms **May** 1974 16 8:30 Lots 4. 3, pt. 2, Blk. 2, Village of Loganville.  $W_{\overline{2}}NW_{\overline{4}}$  Sec. 5 TllN, R4E;  $SW_{\overline{4}}SW_{\overline{4}}$  Sec. 32, Tl2N, R4E Florence Shirley 395538  $S_{2}^{\frac{1}{2}}N_{2}^{\frac{1}{2}}SN_{4}^{\frac{1}{4}}NN_{4}^{\frac{1}{4}}$  Sec. 32, Tl2N, R4E, etc. 24 10:30 AM 638 Gilbert Martin W. The Reedsburg Bank May HARMS Sub. Agmt. 38ր 38ր 397108 1974 Affidavit 15 10:37 Lots 1 & 2 Blk. 16 Vil. of West Baraboo Rita Chris Peters HARMS Aug. 384 General Telephone 397560 1974 Florence 12 8:30 437 Pt:  $NW_{\mu}^{1}SE_{\mu}^{1}$  Sec. 36, Tl2N, R3E, Tn. Reedsburg Gilbert Company of Wisconsin Esmt. Sept HARMS 384 Mary E. 397920 L.Contract 197 711 2 1:45 Donald S. Harms, etux PM William T. Oct. Pt: NEuSWu Sec. 34, Tl2N, R6E, Vil. West Baraboo HARMS 284 397969 1974 Mary E. The Baraboo National Bank Mortgage PM Pt: Lots 4 & 5 Isenberg's Add. City Baraboo William T. 4\_ 2:50 321 HARMS Oct. 398350 1974 338 W. Deed 30 1:10 Lots 11 & 12 Blk 2 Vil. West Baraboo form. Lyons  $NW_{\overline{4}}^{1}NW_{\overline{4}}^{1}$ ;  $N_{\overline{4}}^{1}/3SW_{\overline{4}}^{1}NW_{\overline{4}}^{1}$ ; Pt:  $SE_{\overline{4}}^{1}NW_{\overline{4}}^{1}$  Sec. 9, TllN, R4E; HARMS Donald\_C. Glenn R. Dabel, etux Oct PM  $Sharon_C.$ 386 399203 1975 Q.C.Deed 2 4:20 PM 272 Pt:  $SE_{\mu}^{1}NE_{\mu}^{1}$  Sec. 8, Tlln R4E, Etc. HARMS Darleen LaVerne Harms Jan. 399207 285 1974 Donna M. Armand F. 3 8:30 480 Pt:  $SW_{\mu}^{1}SE_{\mu}^{1}$  Sec. 8, TllN, R4E Mortgage HARMS Farmers & Merchants Bank Jan. 386 399223 1975 Donna M. Note 1 & 2 Blk 12 Clark's Second Add. City Reedsburg 3 10:10 280 HARMS Armand F Ralph W. Thompson W. Deed Jan. AM Florence 400162 1975 286 Mortgage 19 8:30 Herbert R. Krueger, etal Gilbert Mar. AM 415  $W_{\overline{2}}^{1}SW_{\overline{4}}^{1}$ , & Pt:  $SE_{\overline{4}}^{1}SW_{\overline{4}}^{1}$  Sec. 36, Tl2N, R3E HARMS 400948 General Telephone Company 388 197 8:30 AM 118 LaVerne of Wisconsin Esmt. May Pt: SELNEL Sec. 17. TllN, R4E Tn. Westfield Darleen HARMS 404424 Florence 1975 291 44 Herbert R. Krueger, etal 24 8:30 AM  $W_{2}^{1}SW_{4}^{1}$  & Pt:  $SE_{4}^{1}SW_{4}^{1}$  Sec. 36, T12N, R3E Gilbert Mortgage Nov. HARMS 409284 1976 106 47  $S_{2}^{1}$ ;  $NW_{L}^{1}NE_{L}^{1}$ , Sec. 14-11-4. Aug. 11 |10:00 |AM HARMS, by Atty. in Fact Louisa Norman L. Harms, etal W.Deed Florence 409332 1976 106 Martin Harms, etux . 13 8:30 AM 122 HARMS Gilbert Satn. Aug. Volume 271 of Mortgages on page 269 Shirley J.  $S_{2}^{1}W_{2}^{1}SW_{4}^{1}NW_{4}^{1}$  Sec. 32, T12N, R4E;  $NE_{4}^{1}SE_{4}^{1}$  Sec. 31, T12N 409333 1976 106 HARMS Martin W. W. Deed 13 8:30 123 R4E;  $W=NW_{\perp}$  Sec. 5, TllN, R4E;  $SW_{\perp}SW_{\perp}$  Sec. 32, Tl2N, R4ERoger\_K.\_Kerschke,\_etux\_ AM Aug. 118 The First National Bank 417097 1977 and Trust Company of Baraboo Mortgage 324 Pt:  $SW_{L}^{1}SW_{L}^{1}$  Sec. 29, Tl2N, R6E 16 2:55 Gene R. Shirley I. Aug. HARMS 123 . Personal Representative 420528 1978 Volume 195 of Mortgages on page 157. SZSELSEL; SWLSEL; Pt: SELSWL Sec. 36, T12N, R3E; HARMS, Estate by/ Arend Harms, etux Satn. Jan. 12 8:30 AM 482 124 421309 1978 Florence  $NE_{\mu}^{1}SW_{\mu}^{1}$ ; Pt:  $NW_{\mu}^{1}SE_{\mu}^{1}$  Sec. 36, Tl2N, R3E, etc. Land Contr Feb. 23 8:30 699 HARMS Gilbert Donald Harms  $S_{2}^{1}SE_{4}^{1}SE_{4}^{1}$ ;  $SW_{4}^{1}SE_{4}^{1}$ ; Pt:  $SE_{4}^{1}SW_{4}^{1}$  Sec. 36, T12N, R3E;  $NE_{4}^{1}SW_{4}^{1}$ ;  $NW_{4}^{1}SE_{4}^{1}$  Sec. 36, T12N, R3E, w/except. 1978 124 421385 Mortgage Feb. 27 9:30 ΑM 800-HARMS Donald The Reedsburg Bank Mary E. 126 422612 1978 Pt:  $NE_{\mu}^{1}SW_{\mu}^{1}$  Sec. 34, Tl2N, R6E, Vil West Baraboo 756 W. Deed HARMS William T. Donald S. Harms, etux. Apr. 19 10:35 AM 422613 126 1978 757 HARMS Donald S. Sharon C. The Baraboo National Bank Mortgage Apr. 19 10:35 AM Pt:  $SE_{4}^{1}NW_{4}^{1}$  Sec. 34, Tl2N, R6E, Vil. West Baraboo 422681  $S_{2}^{1}SE_{4}^{1}SE_{4}^{1}$ ;  $SW_{4}^{1}SE_{4}^{1}$  Pt:  $SE_{4}^{1}SW_{4}^{1}$  Sec. 36-12-3;  $NE_{4}^{1}SW_{4}^{1}$ ; 1978 126 Florence Gilbert 24 8:30 855 t:  $NW_{4}^{1}SE_{4}^{1}$  Sec. 36-12-3, Tn. Ironton, etc.  $S_{2}^{1}SE_{4}^{1}SE_{4}^{1}$ ;  $SW_{4}^{1}SE_{4}^{1}$ ;  $SW_{4}^{1}SE_{4}^{1}$ ;  $SE_{4}^{1}SW_{4}^{1}$ ; Sec. 36-12-3;  $NE_{4}^{1}SW_{4}^{1}$ ; HARMS W. Deed AM Donald Hams Apr. 422682 126 197β 856 24 8:30 AM HARMS Donald Gilbert Harms, etux Mortgage Apr. t: NWLSEL Sec. 36-12-3, In. Ironton, etc. 423562 1978 128 Pt. NETSWT, Sec. 34-12-6\_Vill. West\_Baraboo. HARMS 26 3:32 PM 275 Donald S. Sharon C. The Baraboo National Bank Mortgage\_ May 132 426264 1978 Sep 11 428 Pt:  $SW_{4}^{1}SE_{4}^{1}$  Sec. 8, TllN, R4E HARMS Wilbert Affidavit 11:10 AM Lewis Harms 426265 1978 132 429 Pt:  $SW_{4}^{1}SE_{4}^{1}$  Sec. 8, TllN, R4E HÀRMS, Est, by Per. Rep. Q.C.Deed Sep. 11 11:10 AM Maramon R. Daly, etux 142 432758 1979 .6 10:40 AM 697 Pt: Lot 1 Blk 3 Titus' Add. City Reedsburg HARMS July. Wilbert W. Farmers and Merchants Bank Mortgage\_ Delores A. 1979 145 Lillian L. 434709 HARMS, etal The Reedsburg Bank, etal Leonard H. Oct. 8:30 894 <u> Lot 11 Pt. lot 10 Blk. 12 City Reedsburg Orig. Plat</u> Lease 147 435523 1979 Lillian L. Leonard H. 229 W. Deed 5 HARMS, Etal Ralph D.Kleeber, etux Nov. 11:3q AM Lot 1 Pt. Lot 2 Blk 13 Orig. Plat City Reedsburg 435777 Baraboo Federal Savings 1979 603 Lot 1 & 2 Blk 16 Vil. West Baraboo HARMS Nov 19 11:25 AM Rita and Loan Association Mortgage  $S_{\overline{a}}^{1}SW_{\overline{u}}^{1}$  Sec 1 Tlln R4E.  $NE_{\overline{u}}^{1}NW_{\overline{u}}^{1}$  Sec 12, Tlln R4E 437628 1980 **1**50~ Lorene E Martin A 6  $SW_{\overline{1}}^{\overline{1}}NW_{\overline{1}}^{\overline{1}}$  Sec 12 T11N R4E  $S_{\overline{2}}^{\overline{1}}SE_{\overline{1}}^{\overline{1}}$ ;  $SW_{\overline{1}}^{\overline{1}}SE_{\overline{1}}^{\overline{1}}$ ; Pt  $SE_{\overline{1}}^{\overline{1}}SW_{\overline{1}}^{\overline{1}}$  Sec 36 T12N R3E;  $NE_{\overline{1}}^{\overline{1}}SW_{\overline{1}}^{\overline{1}}$ ;  $NW_{\overline{1}}^{\overline{1}}SE_{\overline{1}}^{\overline{1}}$  Sec 36 T12N R3E w/except, etc. 8:30 AM Francis Dischler, etux 703 HARMS Land Contr Mar 437944 15<u>1</u> 208 1980 HARMS Mortgage 25 9:30 AM Donald P The Reedsburg Bank Mar Reel 126 Image 856 Florence 437945 198¢ 151 The Reedsburg Bank Gilbert HARMS Sub Agt 25 9:30 AM 2]1 Reel 151 Image 208 Mar 440971 1980 156 The First National Bank HARMS Gene R. Shirley I. and Trust Co. of Baraboo Mortgage 201 Pt. SW 1 Sec 29, Tl2N, R6E Sep 12 2:55 PM 442779 159 383 1980 8:30 HARMS 17 Pt.  $SE_{4}^{1}NE_{4}^{1}$  Sec 8, TllN, R4E Lucille George D. Oechsle, etux Land Contr. Dec. AM 159  $NE_{4}^{1}$  Sec 6, TllN, R4E and 442935 1980 State of Wisconsin Depart. Wilbert W. HARMS, Etal Delores Agri. Trade, etc, etal Dec 30 8:30 AM 613  $S_{2}^{\perp}SE_{4}^{\perp}$  Sec 31, Tl2N, R4E Farm. Pres.

LOCATE NAME BY REFERENCE TO KEYTABLE IN FRONT OF THIS SECTION.

	FAULTLESS RECORD INDEX	GRANTOR				DATE	OF PE	CEPTION			H. C. MILLER CO., MILWAUKEE Y-88384
	SURNAME	GIVEN NAMES A TO K	GIVEN NAMES L TO Z	GRANTEE	1. NO. OF INSTRUMENT _ 2. KIND OF INSTRUMENT		DAY		ART DAY	1. BOOK 2. PAGE	DESCRIPTION OF LANDS
	HARRISON	,	Lorene J.	The Baraboo National Bank	348286 Mortgage	1966 Jan	12	4:10	M	233	The West fifty feet of Lot 8 Block 12, Moore and Drown's Addition to the City of Baraboo.
	9	Dennis			_350240	1966 June		8:40 A	1	330	Pt: Lot 1 and Pt. Lot 2, Blk. 6 Original Plat of the Village of LaValle.
,	HARRIS	-	Madeline	Donald W. Karraker, etux	350976	1966		2:25	1	331 127	Pt: NE corner SW4 NW4, Section 29, TllN, R6E, Sauk County, Wis.  Part SE4SE4 Sec. 2; Part NE4NE4 Sec. 11; N2 NW4
	HARRISON .	Jack	Shirley	Thelma Brei	352154 Mortgage	1966 Oct.	11	1:35	PM	_237 _293	Part SE $\frac{1}{4}$ Sec. 2; Part NE $\frac{1}{4}$ NE $\frac{1}{4}$ Sec. 11; N $\frac{1}{2}$ NW $\frac{1}{4}$ NE $\frac{1}{4}$ , Sec. 11, All in Tl2N, R7E.
	HARRIS	Joan	Nathaniel	Farmers and Merchants State Bank, Wis. Dells	355040 Mortgage	1 967 May		8:30	I	240 491	Part Sw SE Sec. 5-13-6;
,	HARRISON	Jerry P.		First National Bank and Trust Company of Baraboo	355414 Mortgage		26	3:55	M	21 <sub>1</sub> 1 13	Part Lots 1 & 2 Blk 8 Vil. W.Baraboo, for Iyons.
	HARRIS	Joan	_Nathaniel	Farmers & Merchants State Bank, Wisconsin Dells	355547 _Mortgage		_6	8:30	.AM		Pt: SW SE Sec. 5-13-6.
	_HARRISON		Mary L. Willard	John Kasimatis	Mortgage	1967 Aug.	24.	_8 <b>:</b> 30	ÁM	242 43	NWA NEW &-SEW - NEW - Sec 34, TllN R5E. Town Freedom
	HARRISO N	Jack B.	Shirley J.	Production Credit Association of Baraboo	356680	1.967	1 1	2:15	Ш	242 393 243	ENWa: Part Swawa; Part NwaSwa; Sec. 2, Tl2N, R7E;
	HARRIS	Joan	Nathaniel	D.L. Gasser Construction, I	nc Mortgage	Oct.	27	8:30	M		Part of Sec. 5, Tl3N, R6E; Town of Delton.
	HARRIS	Joan	Nathaniel".	Fitzgerald Plumbing and Heating, Inc.	_358265 Mortgage	1968. Jan	19_	8:30	AM	215 238 245	Part SWSE 5-13-6;
	HARRIS	Joan M.	Nathaniel B.	Bank of Wisconsin Dells	_Mortgage_	May		8:30		_369_	Part SW4 SE4 Sec. 5, Tl3N, R6E;
	HARRISON	Jack	Shirley	Gerald D. Hayes, etux	359832	1968 May 1968	21	10:45	ΑM	343 521 245	Part SE4 SE4 Sec. 2, Tl2N, R7E;
	HARRIS	_Joan_M	_Nathaniel_B.	_Bank_of_Wisconsin_Dells_	359975 Mortgage 360047	ı		3:00	**	- 695 - 344	Part of SW4 SE4 Sec. 5, Tl3N, R6E;
	HARRISON	Hilda E.		Gale Walker, etal	W.Deed	June 1968	5	8:30 A	М	6	Pt: SE' SE' Sec. 3, Tl2N R5E.
	HARRISON		Lillian William C	Dean Lloyd Harrison, etux	360254 W.Deed 360343	June_	18	1:00	M .	_344 _177	Pt: W4 SE4 SW4 Sec. 4, T12N R7E
-	HARRISON	Foster Diane		Reginald Briggs, etux Baraboo Federal Savings	Satn 	June -	-25	9:10	м.	240 256	_Volume_242_of_Mortgages_on_page_618
	HARRISON	Dean Lloyd	Mary F.	and Loan Association	Mortgage 361249	Aug. 1968	6_	4:25	M_	153 247	Pt: Wa SE Swa Sec. 4, Tl2N R7E.
	HARRIS		Ronald B.	Farmers & Citizens Bank	Mortgage	Aug.		8:30			Lot 4 N 20 ft Lot 3 Cummings Add, Vil. Pr du Sac Els NW4, Pt: SW4 NW4, Pt: NE4 SW4, Sec. 2, Tl2N,
	HARRISON	Jack B. Carol A.	Shirley J.	The Federal Land Bank of Saint Paul First National Bank and	Mortgage 362115	1968 Sept 1968	6	2:20	PM	651	R7E.  Part Lot 1, E 1/2 of Lot 2, Block 8, Village of
	HARRISON	Jerry P.		Trust Company of Baraboo.	Mortgage 363277	Sept.	# t	1:35	PM	248 260 249	West Baraboo, formerly Orig. Plat of Lyons.
	HARRISON	Jack_B	Shirley J.	The Baraboo National Bank	Mortgage	Dec.	10	4:20	PM	458 347	Pt: SW4 NW4 Sec. 2, T12N R7E. Village of Prairie du Sac.
	HARRIS, Estate		Mava Ula Mildred	Elgin W. Harris	363359 Cert.Term. 363384	Dec. 1968	18	4:40	PM		Lot 11, N 10 Ft. Lot 10, Blk 2, Owens Sub., NE W Sec. 26, T13N, R6E; NE Sec. 27; NW NW
	HARRISON		Marshall	George G. Hofmann, etux	W.Deed 363934_	Dec.	1	4:10	PM	730 348	Sec. 26, Tl3N, R6E; SE fraction of NW4 Sec. 2, Tl2N R3E, SW of the Hwy
	HARRISON .	Claire B.	·	John R. Borchardt, etux	Q.C.Deed 364749		114	8:30	AM	504 349	2 acres, Town of Ironton
	HARRISON	Lynn E.	William V.	Lawrence W. Decot	W.Deed	Apr.	21	10:10	MA	538 350_	Pt: 1/2 SW4 Sec. 11, T12N R5E.
	HARRISON	Jack- Evalvn S.	Shirley	James C. Smith	Land Contraction 365433	t May 1969	_ 21	3:00	PM	350	W 175 ft N2 NW NE4 Sec. 11, T12N R7E.
	HARRIS	Evalyn S. Elwyn D.		John J. Greimel, etux	365665	1969		8:30	-	252	Land in Sec. 19-10-7; See Record.
	HARRIS ,	Harrell H.	Margaret M. Lillian William C.	R. Paul Meyer, etux Sherman Thompson, etux	Satn. 365697 W.Deed	June 1969	17_	11:30 3:30	AM	141 350	Volume 208 of Mortgages on page 633.
	HARRISON ,	Bernadine Floyd W.	William C.	Jack H. Edwards, etux	366134	1969	1 1		- 1	351	Part SW4 Sw4 Sec. 4, Tl2N, R7E;  NE4W4 Sec. 27, Tl2N, R6E;
	HARRIS	Bernadine			W.Deed 366136 Asgmt.L.C.	1969 -		9:00	i	351	S 8 rods of NANE Sec. 27, Tl2N, R6E; Volume 339 of Deeds on Page 458.
	HARRIS	Floyd W. Bernadine		Jack H. Edwards, etux  Andrew M. McArthur, etal			1	11:25	- 11		Lot 7 & Lot 13 Rolling Meadows Sub.City of Baraboo Being Pt: NWA NEA Sec. 35,12-6.
	HARRIS	Floyd W. Sr.	Shirley	Harold L. Crabtree, etux	367752	1969	1 1	. 1	AM PM	353	Part. NWNE 11-12-7;
	HARRISON	Jack ,	Madeline M.	Harold L. Crabtree, etux	367783 W.Deed	1969		9:50		353	Lot 9, Block 33, City of Baraboo, formerly Vil. of Adams, Except North 40 feet.
	HARRIS	Bernadine M Floyd W.		Edward Kraemer & Sons, Inc.	367912	1969				353	NW NE Sec. 22, Tll N, R3E.
	HARRISON	Jack	Shirley	James C. Smith	367953 W.Deed	1969		1:45		353	Part N2 NW4 NE4 Sec. 11, T12N, R7E;
	HARRISON		Mary L.	Charles E.Serra	368289	1969		8:30 A		354 24	NW NE & SE NE Sec. 34, Till R5E To North Freedom
	ekarasan proportion of the second management of the second management of the second second second second second	Jack B.		The Production Credit Association of Baraboo	368415 Mortgage_	1970		2:10	Į.	254	E's NW4, Pt: SW4 NW4, Pt:NW4 SW4, Sec.2, T12N R7E.
	HARRISON HARRISON	Jack		Raymond E. Lawrence, etux	369283 L. Cont.	1970	1 1			355.	Part NE  Sec. 11, Tl2N, R7E;
		Bernadine Floyd W.		Misty-Meadows, Inc.	371767 Land_Cont.	+	<del>1 - 1</del>			358	NELSW4; SE4 SW4; NW4 SE4; W2 SW4SE4 Sec. 15 E2 SE4 Sec.16; NW1 NW4 Sec.22, allTlln R3E.
	HARRISON, Estate	Foster,			372163	1970 Sept.	l i		1	358 578	Vendor's int in L.C.: Was NW asec. 8, SW-SW 5-12-7 (Ott) Pt: SW SW Sw Sec. 36-T12N R6E
	HARRIS, Estate	Katherine Jan		Charles W. Harris, etal	374602 Fin.Jdgmt.	1971			1	361 196	Lot 3, Blk 22, except 4 ft, City of Baraboo, formerly Adams. All land in We NEw 29-13-6. etc.
	HARRISON	i i	Wm. C.	_Millie_(York)_Schiefelbei	375168	1971			#	361	No NWA NEA Sec. 11, T12N R7E. Pt: SEA SEA Sec.2-12-7. Pt: NEA NEA Sec.11-12-7.
	HARRISON	Jack	Shirley	Fredric Coller, etux	375169 W.Deed	1971		9:115	1	361	Pt: NE NE Sec. 11.T12N R7E.
	HARRISON		Lillian C. William C.	William E. Harrison	375257 W.Deed	1971		2:25		361_	Pt: SE4 SW4 Sec. 4, Tl2N R7E
	HARRISON	Jack	Shirley	Robert Boyd, etux	375364 L. Contrac	1971	4		. ∦	362	Pt: NElanela; also Pt: Nanwanela Sec. 11, T12N, R7E.
									1	{	

-		LOCATE NAME BY RE	FERENCE TO KEYTAB	LE IN FRONT OF THIS SECTION.			. 40 100-0				H. C. WILLER CO., MILWAUREE V.AA364 ;;
	FAULTLESS RECORD INDEX	GRANTOR		CDANTET	1. NO. OF INSTRUMENT	DATE	OF R	ECEPTIO	N	1. BOOK	DESCRIPTION OF LANDS
	SURNAME	GIVEN NAMES A TO K	GIVEN NAMES L TO Z	GRANTEE	2. KIND OF INSTRUMENT		DAY	HOUR	PART OF DA	2. PAGE	DESCRIPTION OF LANDS
	1	Executors Gladys		Scott C. Alexander, etal	Exec. Deed	1971 July_	.22	11•la	) MAC	363 196	Pt:SW4.SW4_Sec36, Tl2N_R6E, City-of-Baraboo
		Jack_B.		The Federal Land Bank of Saint Paul	376655 Mortgage	1971		_2:20		262	E's NWA, Pt: SWA NWA, Pt: NEA SWA, all Sec.2, Tl2N,
				The Production Credit	376705	1971				_ 262	E's NWa, Pt: SWa NWa, Pt: NWa Swa Sec.2, Tl2N R7E
	HARRISON	Jack B. Bernadine		Association of Baraboo	Mortgage	1971	ا۔۔۔ا	2.45	I.M	363	W/except.
-  1	ARRIS	Floyd W.	•	Gary_WKorth,_etal		Aug. 1971				365	NWANEA Sec. 22, Tlln, R3E, etc.
	HARRISON, Estate	Gladys ,	2	Gerald C. Otto General Telephone	Fin. Jdgmt.						SWASWA Sec. 5 all Tl2N, R7E
	HARRISON	Hilda	Vernon M.	Company_of_Wisconsin	380756 Easement 381194	Apr. 1972	24_	8:30	AM:	171 267	Pt: NE SE Sec. 3, TI2N, R5E, Town Excelsion Wase Sec. 35, TI3N, R3E w/except. Pt: SE Sec. 35,
	HARRISON	Jean M.	Robert A.	The Reedsburg Bank	Mortgage 381722	_May_ 1972	11	1 <b>1:</b> 50	AM	130	TI 3N, R3E. E SWAWA Sec. 35, TI 3N, R3E, etc. Lots 12 & 13, Blk. 1, Hubbard's Add. Vil. Prairie du
	HARRIS	Daniel 35	Mary C. William D.	Bank of Prairie du Sac	Mortgage	June	_5_	_11 <b>:</b> 5	ф_А	M 544	Sac, w/except.Lot 11 & Pt: Lot 10 Blk. 2, Owen's Sub., etc.
		Bernadine Floyd W.	and the same and the state of the same and t	Misty-Meadows, Inc.	382327 W.Deed	1972 June	30.	3:10	PM	369 486	Pt: SE SE SE Sec. 16, TIIN R3E
I	ARRIS, Estate	Elgin	4:	William D. Harris	382997 Abr.Fin.Jdgn			10:4	A A	H T/O'	Lot 11 and N 10 ft. of Lot 10, Blk. 2, Owen's Sub. Village of Prairie du Sac.
,	IARRIS	Bernadine Floyd W.		Misty-Meadows, Inc.	383763 W. Deed	1972 Sept	1	12:50	PM	370 691	Pt; SE <sup>1</sup> / <sub>4</sub> Sec. 16, TllN, R3E.
1		Delmyr Farres, Hubert	.Spencer	Gerald C. Otto	384335 W.Deed	1972				371	Undivided by int in Why NW Sec.8, & SW Sw Sec.5,
		, apparatuses deriga accomplication annulu. Providence and derivative and the second and an additional and a second and a	Robert Allen	The Production Credit Association of Bara	384428	1972			1 1	270	all Tl2N R7E  Pt: W-SE-4 Sec. 35, Tl3N, R3E; SE-4 Sec. 35, Tl3N, R3E  E-SW-ANW-4 Sec. 35, Tl3N, R3E Pt: NW-SW-4 Sec. 35, 13N, 3E.
		Diane	ODGL 0TTGU		384610	1972		_	1 1	270	
E	A SEMENTAL CONTROL OF ADMINISTRATION OF THE PROPERTY OF THE PR	Dean_Lloyd	Lillian C.	The Baraboo National Bank	1 381,731,	1972	ĺĺ	9 <b>-1</b> 0	1 1	371	Pt:Wa SEa Swa Sec.4, T12NR7E
	HARRISON .		William C. Lynn E.	William E. Harrison.	W. Deed385383	1972				372	Pt: SE <sup>1</sup> SW <sup>2</sup> Sec. 4, Tl2N, R7E
F	ARRISON			Lawrence_W.Decot	W.Deed 385439	Nov -	_8.	10:45	MA	236 372	Pt: Was SW4 Sec.11, T12N R5E Outlot 14 Assessor's Plat Vil of Lime Ridge being
-   F	ARRISON, Estate	Bernard P.	Linda	Jardis Harrison	Order Sum Se	t.Nov	13_	_8:30	AM	273_	Pt: SE' SE' Sec. 32, T12N R3E.
	HARRISON		William E.	The Baraboo National Bank	Mortgage 385839	Nov. 1972	16	9:25	AM		Pt: SELSEL Sec. 4, Tl2N, R7E, Town Fairfield. Prairie du Sac.
	HARRIS	and the second contract of the second contrac	Mary C. William D.		W. Deed	Dec.	_1	10:3	A d		Lot 11 and Pt: Lot 10, Blk. 2, Owen's Sub. Vil./
	HARRISON	Helen I. Clarence E		First Federal Savings and Loan Association of Madison	387416 Mortgage	1973 Mar.	2	9:20_	AM	603_	Lots 20, 21, 22, Blk. 1, W. T. Kelsey's Add. to Village of Prairie du Sac, w/except.
	HARRISON	Helen I. Clarence E.		First Federal Savings and Loan Association of Madiso	387704	1973				274	Lots 20, 21 & 22, Blk. 1, W. T. Kelsey's Add. to
	HARRIS	Evalyn L. Harland R.		Milton A. Ranum; etux	389211 Satn.	1973	6	10:30	AN	275 541	Village of Prairie du Sac w/except.  Volume 142 of Mortgages on page 630.  Volume 168 of Mortgages on page 499.
	THE REAL PROPERTY AND AND AND AND AND AND AND AND AND AND	. Evalyn L.	e combinemporary description of the second s	The second secon	389212	<b>∥ 1973</b>	1		1 1	275 · 542	
	HARRIS.	Harland R.	, com na nasanna u un german upaneu un se un simmilitare de l'est	Milton O. Ranum, etux	Satn. 389278	June 1973				376	Volume 168 of Mortgages on page 501.
	HARRISON	Jack B.	Shirley_J.		Land Contrac 389279 Land Contra	t June 1973	_8_	3:05.	PM	15 376	Pt: NWANE Sec. 11, T12N, R7E.
	HARRISON	Jack B.	Shirley J.	K. D. Corning	389381	1973			1 1	376	Pt: NW ANE Sec. 11, T12N, R7E.
	HARRISON .	Jack B.	Shirley J.	The Baraboo National Bank	Assign.L.C.	June 1973	_14	11:20	AA. I	97	Volume_376_of_Deeds_on_page_15.
    -	HARRISON .	Jack B.	Shirley J.	The Baraboo National Bank	Assign.L.C.	June	14	11:20	AN		
	HARRISON .	Jack	Shirley	The Baraboo National Bank	ii	11	14	11:20	A		Volume 362 of Deeds on page 77.
	HARRISON	Jack	Shirley	The Baraboo National Bank	389387_ Assign.L.C.		, ענ	11:20	AA C	376 M 100	Volume 355 of Deeds on page 196.
	,,,,,,,,,,,,,,,,,,,,,,,,,,,,,,,,,,,,,,,				389388	1973			1 1	376	Volume 353 of Deeds on page 273.
	HARRISON	Jack ·	Shirley	The Baraboo National Bank	389713	1973				276	
	HARRISON	Jack B.	Shirley J.		Mortgage 390441	1973		10:30		377	Pt: Swawa Sec. 2, Tl2N, R7E
1	ARRISON	Jack	Shirley	Harold_LCrabtree,_etux	390528	Aug. 1973			1 1	124_ 377	Pt: $NW_{\overline{\mu}}^{1}NE_{\overline{\mu}}^{1}$ Sec. 11, T12N, R7E.
	HARRIS	s and an advantage of the state	Thomas W.	Genevieve H. Harris	W. Deed			8:30		187	Pt: Gov. Frac. Lot 4, Sec. 15, T13N, R6E.
	HARRISON	Jean M. Evalyn S.	Robert A.	Jay L. Bitterman, etux	Land Cont.	Aug.	20	_3:10	PM		Elswanda; pt. Nwaswa, 35-13-3.
	HARRIS	Elwyn D.		Nelson F. Peck, etux	Satn:	Sept	. 1	0 1:5	PM	542	Volume 181 of Mortgages onpage 304.
	HARRISON	Jean M.	Robert A.	The Reedsburg Bank	Mortgage	1974 Jan.	7.0	10:10	AM	279 57 <b>7</b>	W-SE-4, 35-13-3, w/excep.; Pt. SE-4, 35-13-3.
	HARRISON	Helen		Thomas Alfred Luke,Jr	. W. Deed	1974 Feb.	11	11:2	AA.	380 414	Pt: $NW_{\frac{1}{4}}^{\frac{1}{2}}Sec. 21$ , T13N, R6E, etc.
Manus con	HARRIS		Mary F. Ronald B.	Dennis A. Elsing, et	393094	1 191	#	·	1	] 500	Lot 4 and N 20 ft. Lot 3 Blk 3 Cumming's Add. Village of Prairie du Sac
~		and the second of the second s	Mary F. Ronald B.	Farmers & Citizens Bank	393999 _	197	4			280	
	HARRIS HARRIS		Mary C.		394802	197	<b>4</b>	8:30		381	Lots 12 & 13 Blk 1 Hubbard's Add. Village of Prairie du Sac w/except. being Pt: N Sec. 1-9-6
+	HARRIS		William D		394803	197	4			381	Lots 12 & 13 Blk . 1 Hubbard's Add. to Vil. Prairie
-		Personal Repr	Mary C.		Affidavit 395905	1974		8:30		383	du Sac w/except. being Pt: N\(\frac{1}{2}\)NE\(\frac{1}{4}\) Sec. 1-9-6
	HARRISON, Estate/			Donavon K. Rabuck, etux	. <b>₩.Deed</b> 395926	1974		3:00	1	282	Pt. lots 1 & 2, Blk. 6, Orig. Plat, Village LaValle.
* -	HARRIS, Etal		Mary F.	Farmers & Citizens Bank	Mortgage396383			4:10	PM	1 182	Pt: Lot 6 Blk 40 Orig. Plat Vil. Sauk City.
	HARRISON	Jean M. Bernadine M	Robert A	The Reedsburg Bank	Mortgage	July 1971	8	_8:3	AA.	540_	Pt: W2SE4 Sec. 35, T13N, R3E, etc.
	HARRIS	Floyd W., Sr	1	Walter C. Nadolny, etux	W. Deed_			1:0	PM		Lot 14 Rolling Meadows Sub. City Baraboo
	HARRISON	Jean M	Robert Allen	The Production Credit Association of Baraboo	397169 Mortgage	Aug.	19	2:32	P	M 428	$W_2^1SE_4^1$ Sec. 35, T13N, R3E w/except.
	HARRIS	Evalyn S. Elwyn D.		John J. Greimel, etux	397624 WDeed	197 Sep	t.16	 3_8:3	O_ A1	38 M — 484	Land in Sec. 19-10-7 - See Record.
	anne de la compania del la compania del la compania de la compania de la compania del			)			[	1	1-41	7	

NO. OF INSTRUMENT

416453

Land Cont.

Mortgage

417820

Mortgage

1977

July

1977

June 29 8:30

21

Sep. 14 8:30

1:50 PM

478\_

309

119

KIND OF INSTRUMEN

DATE OF RECEPTION

HOUR

воок

PAGE

PART OF DAY

DESCRIPTION OF LANDS

379 Pt: SE<sup>1</sup> SW Sec. 22, T13N, R3E

DOCATE NAME BY REFERENCE TO KEYTABLE IN FRONT OF THIS SECTION.

GIVEN NAMES L TO Z

GRANTEE

GRANTOR

SURNAME

GIVEN NAMES A TO K

		D_ 11 P			<del> </del>					
_HARRIS,_etal	The state of the s	Ronald B. Mary F.	Farmers_&_Citizens_Bank_		1974 Oct.	25	11:00	AM	28L 533	Pt. lot 6, blk. 40, Orig. Plat. Vill. Sauk City.
HARRISON	Dannie C.	Tana J.	United States of America Farmers Home Administratio	398743 Mortgage	1974 Nov.	25	1:45	PM	285 138	Lot 11 Vertein's Add. to City Baraboo being Pt: E2SE1NE1 Sec. 36-12-6
HARRISON	Dannie C.		United States of America Farmers Home Administratio	398967 n Mortgage	1974 Dec		9:17		285	Lot 11 Vertein's Addition to City Baraboo being Pt: E2SE1NW1 Sec. 36-12-6
HARRISON	Jack B.	Shirley J.	The Baraboo National Bank	399230 Agm Con.R.E.Sec	.1975 Jan.	3	2:59	l l	285 493	$E_{2}^{1}NW_{1}^{1}$ , Pt: $SW_{1}^{1}NW_{1}^{1}$ , Pt: $NE_{1}^{1}SW_{1}^{1}$ Sec. 2, Tl2N, R7E
HARRIS, Etal	Catherine E.	•	Earl C.Harris, etux	399731 W.Deed	Feb.	12	11:1		386 701	Lot 8 Plat of Happy Acres a Sub. in $SE_{\mu}^{\frac{1}{4}}NW_{\mu}^{\frac{1}{4}}$ Sec. 8, Tl2N, R6E, Tn. Delton.
HARRIS	Juanita R. Harold H.		The Baraboo National Ban	400527 Mortgage	197	5	10:30		286	Pt: $NE_{\mu}^{1}SE_{\mu}^{1}$ Sec. 17, Tl2N, R6E
HARRIS	Juanita R. Harold H.	Management of the Communication of the Communicatio	State of Wisconsin, Depar ment of Veterans Affairs	400528	197	5	ŀ	l	286	Pt: $NE_{ij}^{1}SE_{ij}^{1}$ Sec. 17, Tl2N, R6E
HARRISON	Don L.		The Baraboo_National_Ban	Mortgage 401011 Mortgage			10:30 2:35			Pt: $NW_{4}^{1}SW_{4}^{1}$ Sec. 21, T12N, R7E
HARRIS	Gerald F.	· Susan M.	Baraboo Federal Savings and Loan Association	401573 Mortgage	1975		10:00		287	Pt: NW\(\frac{1}{4}\)Sw\(\frac{1}{4}\) Sec. 11, T9N, R6E
	Charles W.	A AL MANUEL MANU		401848	197 July	5			388	Lot 22 Blk 2 Victory Heights Add, City Baraboo
HARRIS	Bonnie M. (Sab Diane	•	Harold R. Paulson, etux	W. Deed 402598	1975				288	
HARRISON	Dean_Lloyd_		The Baraboo National Bank State of Wisconsin Depart-	Mortgage 402681	1975		4:00		_289	Pt: WuSEuSWu Sec. 4, Tl2N, R7E
HARRIS	Gerald F. Helen I.	Susan M.		Mortgage 402900	1975		10:27		21 390 146	Pt: $NW_{+}^{1}SW_{+}^{1}$ Sec. 11, T9N, R6E, Sauk City Lots 20,21,22 Blk. 1 W. T. Kelsey's Add. Vil.
HARRISON	Clarence E	T THE RE AND AND AND AND AND AND AND AND AND AND	Robert C. Fuchs	W. Deed 403510	Sept 1975		8:00		390	Prairie du Sac, w/except. Pt:SW\(\frac{1}{4}\)SW\(\frac{1}{4}\) Sec.4,Tl2N,R7E;\(\text{NE}\)\(\frac{1}{4}\)W\(\frac{1}{4}\)\(\text{Sec.9}\),Tl2N,R7E;
HARRISON, Estate		William C.	Lillian C. Harrison  Baraboo Federal Savings	Cert.Term. 403930	Oct. 1975		2:30	PM	593 290	Pt: $NW_{\overline{4}}^{\underline{1}}NW_{\overline{4}}^{\underline{1}}$ Sec.9,T12N,R7E; Pt: $SE_{\overline{4}}^{\underline{1}}SW_{\overline{4}}^{\underline{1}}$ Sec.4-12-7.
HARRIS	Constance A	. William P.		Mortgage 404213	0ct.	29	1:50	PM		Pt: $NE_{ij}^{1}NE_{ij}^{1}$ Sec. 35, Tl2N, R6E, etc.
HARRIS	Floyd W.	The second secon	Jack H. Edwards, etux	W. Deed	Nov.	12	3:55	PM	293	Pt: $NW_{4}^{1}NW_{4}^{1}$ Sec. 27, Tl2N, R6E.
_ HARRISON		R. A.	LaValle Telephone Cooperati	404739 ve_Easement	1975 _Dec.	12	1:35	PM	391 651	Land in Section 35-13-3, Town of LaValle.
HARRIS	Evalyn S. Elwyn D.	The state of the s	Elwyn D. Harris, etux	405165 W.Deed		7_	11:05	AM	392 243	Pt; Lot 1 Block 3 Cumming's Add. Vil. Prairie du being Pt: SW1NE1 Sec. 1-9-6
HARRISON	v - marriamon no processoraminativo minimizario de manacionaminativo de consecuciones de co	Linda William E.	Richard M. Brandt, etal	405402 W. Deed			10:00	AM		Pt: $SE_{\mu}^{1}SW_{\mu}^{1}$ Sec. 4, Tl2N, R7E, etc.
HARRISON	Jack B.	Shirley J.	Sauk County Farmers Union Co-operative Supply Compan	v Mortgage			2:20	PM	725_	Lots3 thrulO incl. Blk 12 Vil. West Baraboo form. Lyons; Lands in Sec. 2, T12N, R7E, etc.
HARRISON	Jack 'h	Shirley	Robert Boyd, etux	405793 W. Deed	1976 Feb.	13	4:20		100 728	Pt: $NE_{\mu}^{1}NE_{\mu}^{1}$ ; $N_{2}^{1}NW_{\mu}^{1}NE_{\mu}^{1}$ w/except. Sec. 11, T12N, R7E
HARRISON, Etal	Donald		Scott Smith	405837 Q.C.Deed	197 Feb.	16	1:28		100	$E_2^1 S E_4^1 NW_4^1 Sec. 1, T12N, R6E$
HARRISON		Margaret	Kenneth Derrickson	405286 W. Deed	197	6	8:30		101 493	Pt: NW1NW1 Sec. 18, T8N, R4E, Vil. Spring Green
HARRISON		Margaret	Margaret Harrison	406287 Affidavit	1976 Mar.		8:30			Volume 137 of Deeds page 183. Vol. 146 page 281 Pt: NW L Sec. 18, T8N, R4E, Vil. Spring Green.
HARRIS	Joan	Nathaniel	Alvin R. Holley, etux	406621 Land Cont.	1976		2:50		102 43	Pt: $SW_{u}^{1}SE_{u}^{1}Sec.$ 5, T13N, R6E
HARRISON	Jack B.	Shirley	The Federal Land Bank of Saint Paul	_406791 Reamor. Agm	1976				102	
HARRISON		Nola	Jane A. Mannis	406928 W. Deed	1976 Apr				102 467	Lots 1 & 2 Blk 22 Vil. Spring Green
and Afficial teachers and the control of the contro	and the second s	a the transferred control of the first to the control to the control of the contr		407792	1976	1			103	
HARRISON	Jean M.	Robert A.	The Reedsburg Bank	Mortgage 408586	June 1976		9:30		104 104	Pt. W <sup>1</sup> <sub>2</sub> SE <sup>1</sup> <sub>4</sub> , Sec. 35-13-3, etc. Pt: NE <sup>1</sup> <sub>4</sub> NE <sup>1</sup> <sub>4</sub> Sec. 35, Tl2N, R6E, etc.
HARRIS	Constance	A. William P Vurla	· · · · · · · · · · · · · · · · · · ·	411516	July 1976		8:30		945 109	
HARRIS		Roscoe E.	The Baraboo National Ban	411550	Nov. 1976		:12	PM	443 109	Pt: E-NE Sec. 15, TllN, R6E Sec. 36-12-6)
_HARRISON	Dannie Char Evalyn S.	les	Tana Jean Harrison	Q.C.Deed 412325	Dec.		3:55	PM	110	,
HARRIS	Elwyn D.		Forrest M. Zantow	Land Contr.		10	1:50	PN	635 110	First Add. Weigand's Point, w/except. (Pt: SE 1 NW 8-1
HARRISON	Jack B.	Shirley J	Brandt's Sign Service	Lease 412738			8:30	AM		$NW_{\downarrow}^{1}SE_{\downarrow}^{1}$ Sec. 2 In. Fairfield Pt: $W_{Z}^{1}NE_{\downarrow}^{1}SE_{\downarrow}^{1}$ ; Pt: $W_{Z}^{1}SE_{\downarrow}^{1}SE_{\downarrow}^{1}$ ; $NW_{\downarrow}^{1}SE_{\downarrow}^{1}$ ; Pt: $SE_{\downarrow}^{1}NW_{\downarrow}^{1}$
HARRISON	Jean M.	Robert A.	The Reedsburg Bank	Mortgage 412739			10:00	AM		Sec. 22, Tl3N, R3E, etc.  Pt: $W_2^{\frac{1}{2}}NE_{\frac{1}{4}}^{\frac{1}{4}}SE_{\frac{1}{4}}^{\frac{1}{4}}$ ; $NW_{\frac{1}{4}}^{\frac{1}{4}}SE_{\frac{1}{4}}^{\frac{1}{4}}$ ; Pt: $SE_{\frac{1}{4}}^{\frac{1}{4}}NW_{\frac{1}{4}}^{\frac{1}{4}}$
HARRISON	Jean M.	Robert A.	Donald F. Decot, etux	Mortgage	Feb.	2 1	10;00	AM		Sec. 22, Tl3N, R3E, etc.
HARRISON	Jack B.	Shirley J.	The Baraboo National Ban			11	12:40	PM	•	Volume 376 on page 98. Pt: NWHNEH Sec. 11, T12N, R7E
HARRISON, Ptff.	Jack B.	Shirley J.	K.D. Corning, etux, Dfdt			23	3:10	PN	5 272	Volume 376 of Deeds on page 17. Pt: $NW_{\frac{1}{4}}^{\frac{1}{4}}NE_{\frac{1}{4}}^{\frac{1}{4}}$ Sec.11 T12N, R7E
HARRIS, Etal	Charles W.	LI MI NI I I MENINTENNI NI PROPRI NI	The Camp Delton Club, Inc.		1977 Mar.	1 1	3:05	PN		Pt: $SW_{\overline{\mu}}^{1}NE_{\overline{\mu}}^{1}$ Sec. 29, T13N, R6E, Tn. Delton
HARRIS	Floyd W. Sr.		Din Dovolos	413933 W.Deed	1977 Apr.	11	11:52	AM	113 338	Lots 10,11,12 Rolling Meadows Sub. City of Barabo
HARRISON	James R.	Muriel V.	LeMoyne Trapp	414005 W. Deed	197	7	_9 <b>:</b> 50		113	Pt: $NW_{\frac{1}{4}}^{\frac{1}{4}}SW_{\frac{1}{4}}^{\frac{1}{4}}$ Sec. 21, T12N, R7E. Pt: $NW_{\frac{1}{4}}^{\frac{1}{4}}SW_{\frac{1}{4}}^{\frac{1}{4}}$ Sec. 21 & NE $_{\frac{1}{4}}^{\frac{1}{4}}SE_{\frac{1}{4}}^{\frac{1}{4}}$ Sec. 20, T12N, R7E
HARRISON	Jean M.	Robert A.	Dean LaBansky, etal	414373 W.Deed	1977 May	1	_9:50 9:30		-438- 114 33	Pt: $W_{2}^{1}SE_{4}^{1}$ & Pt: $SE_{4}^{1}$ Sec. 35, Tl3N, R3E
ANDROGRAM	WOULD FIE	Sandra L. William E.	State of Wisconsin, Depart	414972	197	7			114	Lot 3 Block 8City Baraboo form. Adams
HARRISON	Bernadine M.	MTTTTAM TO	ment of Veterans Affairs	Mortgage 415226	May 197	<del> </del>	10:0		115	$NE_{\underline{u}}^{1}SW_{\underline{u}}^{1}$ ; $SE_{\underline{u}}^{1}SW_{\underline{u}}^{1}$ ; $NW_{\underline{u}}^{1}SE_{\underline{u}}^{1}$ ; & $W_{\underline{u}}^{1}SW_{\underline{u}}^{1}SE_{\underline{u}}^{1}$ Sec. 15; Pt: $E_{\underline{u}}^{1}$
HARRIS	Floyd W.,Sr.		Misty Meadows, Inc.	W. Deed 415241	June 197'	7	10:35		115	$SE_{\overline{\mu}}^{\perp}$ Sec. 16, Tiln, R3E, etc. $NE_{\overline{\mu}}^{\perp}SE_{\overline{\mu}}^{\perp}$ Sec. 21, Tl2N, R7E; $NW_{\overline{\mu}}^{\perp}SE_{\overline{\mu}}^{\perp}$ and Pt: $SW_{\overline{\mu}}^{\perp}SE_{\overline{\mu}}^{\perp}$ Sec. 21, Tl2N, R7E
HARRISON	James R.	Muriel	The Baraboo National Bank	Mortgage 415927	June 1977	3	2:35	PM	378 116	Sec. 21, TIZN, R/E

Dale R. Murray

Thorp Finance Corporation

State Bank of Cazenovia



HARRIS.

HARRIS

HARRISON, Etal

Constance A

Catherine E.

Jean M.

Earl C.

William P.

Robert A.

				<del></del>	n				π'	
SURNAME	GRANTOR  GIVEN NAMES A TO K	GIVEN NAMES L TO Z	GRANTEE	1. NO. OF INSTRUMENT 2. KIND OF INSTRUMENT	l	OF R	RECEPTION HOUR	PART OF DAY	1. BOOK 2. PAGE	DESCRIPTION OF LANDS
		Lynn E.	The Baraboo National Bank	418836	1977		8:30		120	rilani'a i an manya manya manya manya manya manya manya manya manya manya manya manya manya manya manya manya m
HARRISON		William V.		C.R.E.S.Agt 418931 Q.C.Deed	1977 Oct.		8:30 2:30		121	W <sup>1</sup> <sub>2</sub> SW <sup>1</sup> <sub>4</sub> Sec. 11, T12N, R5E
HARRIS		Shirley Jane		421223	1978	3			124	Lots 29 thru 46 incl. Blk 7 Dellwood Sub. Tn. Dellon
HARRISON	T M	Tana J.	William S. Steinhorst, etc	422505	1978		3:55			Lotll Vertein's Add. City Baraboo  Pt: WanEusen; Pt: Wasenser; Nwusen; Pt: Seunwusenser; Pt: Seunwusen
HARRISON_	Jean M.	Robert A. Shirley J.	The Reedsburg Bank Company, Inc. General Leasing Services/	Mortgage 423355 Mortgage	197	В	8:30 10:30	1	127	The second secon
HARRISON	Jack B.			423477	1978				128	Lots 3 thru 10 Blk 12 Vil. Lyons now West Baraboo
HARRISON, etal	Jean M. Carol A.	Robert A.	Donald F. Decot, etux The First National Bank	Q.C.Deed 424034	_May 1978	}	8:30		129	Pt. SELSW, Sec. 22 - See Record.  Lot 3 Cert. Surv. 698 Vol. 3 Cert. Surv. Page 698 in SELSE, Sec. 10-12-6, Th. Delton
HARRISON	Jerry P. Carol A. Jerry P.		and Trust Co. of Baraboo  Joyce E. Klaetsch	Mortgage 424037 W. Deed	June 197 June	B	3:20 3:50	l	129	Pt: Lots 1 & 2 Blk 8 Vil. West Baraboo form. Lyons
HARRIS		Nathaniel B		424060 Q.C.Deed	1978		12:50		129	Pt: SW\(\frac{1}{4}\) Sec. 5, T13N, R6E
HARRIS	Evalyn S. Elwyn D.		James A. Frey, etux	424372 W. Deed	1978		10:30		129	Pt: $SW_{\underline{u}}^{1}NE_{\underline{u}}^{1}$ Sec. 1-9-6
HARRIS	Jak Hyat De	Vurla M. Roscoe E.	Fern Dell Brown, etal	424914 W. Deed	1978 July		3:50		130	Lot 1 Cert. Surv. 769 in Vol. 4 Cert. Surv. Page 769 in NELNEL Sec. 15, TllN, R6E, Tn. Baraboo
HARRIS	Juanita R. Harold H.		David J. Schaller	426782 W.Deed	1978				133	
HARRISON	Jean M.	Pohent A		426801	_0ct. 1978		10:15		133	Pt. NE <sub>4</sub> SE <sub>4</sub> , Sec. 17-12-6.
		Robert A. William P.	Jay L. Bitterman, etux	W.Deed 428446 W. Deed	0ct. 1978 Dec.				135	$E_{2}^{1}SW_{+}^{1}NW_{+}^{1}$ & pt. $NW_{+}^{1}SW_{+}^{1}$ , Sec. 35-13-3. ot 1 Cert. Surv. 850 in $NE_{+}^{1}NE_{+}^{1}$ Sec. 35- Tl2N, R6E
HARRIS HARRISON		Mildred Marshall	George G. Hofmann, etux	428710 Satn.	1978		11:1 <sup>1</sup>		136	Volume 249 of mortgages on page 531
HARRISON	Debra R. Don L.	a sack by 4 h Karledo	LeMoyne Trapp	429042 W. Deed	1979 Jan.		***************************************		136	Pt: NW <sup>1</sup> / <sub>4</sub> SW <sup>1</sup> / <sub>4</sub> Sec. 21, Tl2N, R7E
and a so so so so that for a so so the sound so so so the sound so so so the sound so so so so so so so so so so so so so	Jack B.	Shirley J.	K.D. Corning, etux, Dfdts.	429072	1979			"	136	
HARRISON, Ptff.	Jack B.	Shirley J.	K. D. Corning, etux, Dfdts	429074	1974	)			136	Pt: NW <sup>1</sup> <sub>4</sub> NE <sup>1</sup> <sub>4</sub> Sec. 11, Tl2N, R7E  Volume 5 of Lis Pens. on page 272
HARRISON, Ptff.	Jack B.	Shirley J.	Alan B. Doyle, etux	429126 W. Deed	1979 Jan.		,,,,,,,,,,,,,,,,,,,,,,,,,,,,,,,,,,,,,,,		137	Pt: NW <sup>1</sup> / <sub>u</sub> NE <sup>1</sup> / <sub>u</sub> Sec. 11, T12N, R7E
7 0 0 0 7 7 7 7 10 10 10 10 10 10 10 10 10 10 10 10 10	Jack B.	Shirley J.	United General Leasing Inc	430636	1979				139	
HARRISON HARRISON	John Donald	Shirley J.	Frank Husker, etux	430925 W.Deed	1979		8:30		139	Pt. lot 6 Blk. 1 Lime Ridge being
HARRIS	Dora	THE TOTAL AND AND AND ADDRESS AND AS THE CONTRACT OF THE PROPERTY OF THE PROPE	The First National Bank	430992	Apr. 1979	l			139	pt. SE <sup>1</sup> / <sub>4</sub> , Sec. 32-12-3.
HARRIS		Money E	and Trust Co. of Baraboo Farmers & Citizens Bank	Mortgage 431158	Apr. 1979				140	Lot 6 Blk. 9 Vill. West Baraboo form. Lyons.
1	Constance A	Mary F.	Baraboo Federal Savings	Mortgage 431749	May 1979	I	2:22		141	Lot 6 Blk. 40 Orig. Plat Vill. Sauk City w/excep.
HARRIS	Constance A.		and Loan Association  . Albert Dreischmeier, etux	Mortgage 432858 W.C.Deed	1979			· ·	142	Pt. $NE_{\overline{\mu}}^{1}NE_{\overline{\mu}}^{1}$ , Sec. 35-12-6_City_Baraboo_etc. Pt: $NW_{\overline{\mu}}^{1}SE_{\overline{\mu}}^{1}$ Sec. 20, T13N, R3E
	Constance			433251	1979				143	Dt NETTEL CO. 25 MION DEPOSITE OF THE POSSIBLE
HARRIS	Constance A.	1 THEOREM OF THE ST. O	Marshall Bennett Wichern, State of Wisconsin, Dept.	433341	1979	-			143	Pt. NE <sup>1</sup> <sub>4</sub> NE <sup>1</sup> <sub>4</sub> Sec. 35, Tl2N, R6E City Baraboo, etc. Lot 1 Cert. Survey No. 897 rec. Vol. 4, page 897,
HARRIS	Constance	William P.	of Veterans Affairs	Mortgage 433916	1979		9:30		729 144	pt. NE氧SE氧, Sec. 17-12-6 Town Delton.
ARRISON	Jack B.	Shirley J.	Eugene Denman, etux	W. Deed 434377	Aug. 1979				145	Pt. NWLNEL Sec.11, T12N, R7E
HARRISON	Diano E	Lillian C.	Dean L. Harrison  Dean Lloyd Harrison	W.Deed434464	Sep. 1979				145	Pt. SE <sup>1</sup> <sub>4</sub> SW <sup>1</sup> <sub>4</sub> , Sec. 4, Tl2N, R7E Town Fairfield.
•	Diane E. Connie L.			Q.C.Deed 434465	Sep. 1979	İ			_145	Pt. W <sub>4</sub> SE <sub>4</sub> SW <sub>4</sub> , Sec. 4, Tl2N, R7E.
HARRISON	_Dean_Lloyd	Sandra L.	Henry S. Loncki, etux	W.Deed 434635	Sep. 1979				145	Pt. SELSWL, Sec. 4, Tl2N, R7E Town Fairfield.
HARRISON HARRISON		William E. Sandra L. William E	Ramona J. Kingslow First Federal Savings and	W.Deed 434682	Sep. 1979		٠		145	Lot 3 Blk. 8 City Baraboo form. Adams.
HARRISON	Proposition and at 1 constitutes 4 / management - reproductional results and	William E.	Loan Association of Madiso	434847	Sep. 1979	- 1			146	Lot 38 Warren Park City Baraboo.  Lots 3 thru 10 Blk, 12 Vill. Lyons now Vill. West Be
	Jack B. Debra R. Don: L.	Shirley J.	Thorp Finance Corporation Baraboo Federal Savings and Loan Association	435775	0ct. 1979 Nov		10:45		147	Pt. SW#SE#; pt. SE#SW#; Sec. 35, T13N, R7E, etc.  Pt NW#SW# Sec 21, T12N R7E In Fairfield
		Chi-1		Mortgage 436191	1979				148	Lots 3,4,5,6,7,8,9,10 Block 12 Village of
ARRISON	Jack	Shirley Vurla Roscoe E	Kenneth A Johanson, etux The Baraboo National Bank	Land Contr 436449 CRES Agt	1979		11:50		148	Lyons now Vil West Baraboo w/except  Pt E2NE L Sec 15 TllN R6E
MARRIS, Etal			Growth Realty Companies,eta	436943	1980	24		* *********	149	Pt $SE_{\mu}^{1}SE_{\mu}^{1}$ & $SW_{\mu}^{1}SE_{\mu}^{1}$ Sec 18 & $NE_{\mu}^{1}$ & Gov Lots 1 & 2
HARRISON	Jack B	The second secon	Adams Marquette Electric Cooperative	437013 Esmt	1980				149	Sec 19 & Gov Lot 6 Sec 20 T8N R4E In Spring Green Pt SW LSE L Sec 35 Il3N R7E
ARRISON	Jack B Sr		Adams Marquette	437014	1980		1:00		149	Pt SW $\frac{1}{4}$ Frac NW $\frac{1}{4}$ Sec 1 T12 R7E
ARRISON	Carol A Jerry P		Electric Cooperative Adams Marquette Electric Cooperative	Esmt 437015 Esmt	1980		1:00		Commence of the Commence of th	Lot 3 Cert Surv 698 in SEUSEU Sec 10
ARRESON XXEE	Ekizzinekix		Stacucar x Rainton		CK3800X				3674St	T12N R6E In Delton
HARRIS, Plaintiff	Joan	electronistical control of the contr	Alvin R. Holley, etal, Dfd	438120	1980				5	Reel 102. Tmage 43.
IARRISON	Joan Jack	Shirley	Raymond E. Lawrence, etux	439694	Apr. 1980 July		3:30 1:20	PM PM	154	Pt. SW <sup>1</sup> <sub>4</sub> SÉ <sup>1</sup> <sub>4</sub> , Sec. 5, Tl3N, R6E.  pt. NE <sup>1</sup> <sub>4</sub> NE <sup>1</sup> <sub>4</sub> Sec 11, Tl2N, R7E
	- vacv		Commodity Credit Corp.	109420	1980				FILED	
-			Sauk County ASCS	Line 64	0~~	201	Q _ ^ ^!		اصتحدا	O Sioux Corn Crihe Mul-Cul- Com 20 mi or more than
HARRISONHARRIS	Constance	Robert	Sauk County ASCS Thorp Finance Corporation	Fin.St. 441457 Mortgage 442560	Sep 1980 Oct. 1980	29	8:30 8:30		156	2 Sioux Corn Cribs NW 4SE Sec 32, T13N, R3E, Lavall Lot 1 Cert. Survey No. 897, rec. Vol. 4, page 897 pt. NE SE, Sec. 17-12-6 Town Delton.

	GRANTOR		GRANTEE	I. NO. OF INSTRUMENT		OF R	ECEPTIO	_	1. BOOK	DESCRIPTION OF LANDS
SURNAME	GIVEN NAMES A TO K	GIVEN NAMES L TO Z	GRANIEE	2. KIND OF INSTRUMENT	MONTH	DAY	HOUR	PART OF DAY	2. PAGE	DESCRIPTION OF LANDS
				) <sub>1</sub> ) <sub>1</sub> 2001	1080	-			150	Pt. Lote 1 & 2 Rik 6 Orig Plat Vil LaVella
HARRISON, Est.	Dennis		Claire Harrison	442901 Amend.Cert.	Dec.	26	11:3	5 A1	554	Pt. Lots 1 & 2 Blk 6 Orig. Plat Vil. LaValle SE Frac $NW_{\frac{1}{4}}^{\frac{1}{2}}$ Sec 2, Tl2N, R3E
								,		
Annual and the letter than the second territory and the second territory and the second secon	A part of the second for an analysis of the second						t an ar second or as in .			
										,
		MANAGEMENT TOTAL CONTROL TO STATE OF THE STATE OF TH								
		`					***************************************			
				. ,					e regul estados - Amos	
versionematicum recommendative and an analysis was an analysis was also detailed a state of the	CHAIR A. ANNIAMAN T MATERIAL STORY OF A TIME THE CORP CHICAGO MATERIAL LA RECORD									
AL AND ALL MAN AND AND AND AND AND AND AND AND AND A	AND ASSESSED OF AN ANAMOUNT OF THE PROPERTY OF	TABLE TO THE THE PROPERTY OF T					-		. not a see	
		R I FANLA AN AND FO F F F NAME ANALOGOUS AND AND RESIDENCE OF STORE THE STORE OF			1					
									-	
THE WORLD SHEET COMPANIES AND ADMINISTRATION OF THE PROPERTY O	A SECURE DECEMBER OF THE SECURE OF THE SECUR									
	***									
				/ / M +1 - MHT - COMB (C./ CO.) - MANK - CAF (CO.) - AND AND AND AND AND AND AND AND AND AND						
				A processing and a second seco		1				
							AND THE SAME AND ADD TO			
					1				AND OF SOME STATE OF SO	, , , ,
W AN AND PROBABILITY PROPERTY AND ADMINISTRATION ADMINISTRATION AND ADMINISTRATION A	an and a management and an an an an an an an antiferror are an estimated and		10 1 10 100 100 100 100 100 100 100 100		1					
					l				· . –	
THE								****	,	
*	,									
				***************************************						
BOOLEAN FOR THE STORY IN STREET STATE OF THE STREET STATE STATE STATE STATE STATE OF THE STREET STATE STAT					<u> </u>		e ====			
COMMISSION OF THE PROPERTY OF THE PASSE WAS ASSESSED.	the state of the s				İ		,			
					1					<u> </u>
Commission of the promotion made the land of the commission whether were stored	** ** ** ** ** ** ** ** ** ** ** ** **				and the second reserved r					
	A day document and analysis and analysis and analysis are an analysis and an analysis are an analysis and an analysis are an a								AND BELLEVIEW AND PARTY AT AT	
CONTROLLED SET OF 1 AND DE CONTROLLED SETEMBRE S	ANTINIA ANTINIA ANTINIA BANTI BANT ANT ANTINIA BANTA ANTINIA ANTINIA BANTA ANTINIA ANTINIA ANTINIA ANTINIA ANTINIA									
				- ANTHORNEY IN 19 JOHN SOUND MAINTAINENAND						
THE IS NOT THE TAX IN IN INC. AND AND AND AND AND AND AND AND AND AND	· · · · · · · · · · · · · · · · · · ·				-				l	
					•		i		A-11	
**************************************						1				
ere sampled and administration of the same of the contractions of the otherwise of belower to the	777 - AMIL - , , MICHAELLIN W. AMIL 197000 - 1.1.			*** *** * ******* ***						
N MATERIA DE DOS ESTADOS DE COMPANSONOS E O PORTO DE SONO DE SONO DE SONO DE SONO DE SONO DE SONO DE SONO DE S	The second secon	A COM. ACCUSTS MAN AN ANALOG MARKET OF AS AS ASSAULT SERVICE STATE OF								
·										
Annual to the state of the stat	MANUAL DE CHEMICAL DE ANT ANTIGONIAL COM DE PROPERTOR DE LA SECTION DE L									
				-						
NOTES AND			· ·			1 "	2 1 AND 1888			
Making statement although registration interpretation, and all and the contract of the contrac				-	1			, .	,	
						_				
				n man of the contract of the c				]	.,	
		***************************************			-	-		-		
					1	'			II	
ua sa main in nimehalastan asi moonaad in nir nihoo . I kun . I su . I valle iya kun										
			TO SEE SEE SEE SEE SEE SEE SEE SEE SEE SE							
				Account and assessment and a construction of the state of						
ALLEGERIAN MARIENTE CONTROL METRICA METRICA SERVICE SERVICE SERVICE SERVICE METRICA ME	e de la resident de la resident de la company de la compan				II.				II '	
						-		× 6		
				roof-militarestic recovers one may be belong any circles and cold distributions and any of the circles and circles					ŀ	
- 10 - 100-100-100 ( ) ( ) ( ) ( ) ( ) ( ) ( ) ( ) ( ) (		,				-			l	
			and the same and t			_	ļ.,		ll .	
•										
y ,			N 1 - MI / MARIE SMALL / SA . F . W						<b>!</b> !	
Chiada (Ma 114 1 ) 2 and 4 a 2 and 200 common on table 200 Mind MacMachine Commission of the Common										
				THE CAN DOWN WHERE THE CAN AND THE CONTROL OF THE CAN AND						
				11	11	1	1	1	H	I was a second and the second and th



LOCATE NAME BY REFERENCE TO KEYTABLE IN FRONT OF THIS SECTION.

The state of the s	FAULTLESS RECORD INDEX						05 D	CCEDTION	,		
	SURNAME	GRANTOR  GIVEN NAMES A TO K	GIVEN NAMES L TO Z	GRANTEE	1. NO. OF INSTRUMENT 2. KIND OF INSTRUMENT		DAY	HOUR d	PART F DAY	1. BOOK 2. PAGE	DESCRIPTION OF LANDS
	HARVEY		Marie Ronald R.	Baraboo Mutual Fire Insurance Company	349552 Mortgage	1966 Apr.	1	11:15	ΑN		Lot 4, E 6 feet of Lot 5, Block 21, City of Baraboo, Formerly Adams.  Lots 14 & 15 Block 21, Original Plat, City of Rdbg
	HARVEY		Marvin	Reedsburg Farmers Company	352428 Nortgage	1966 Nov.	1	1:00_	PM	_333 _281	Part Lots 1 & 2, Block 21, Original Plat-Reedsburg
	HARVEY	Cassie	ana anda and and an and an angle of the second and	Cassie Harvey, , etal	353434 Q.G.Deed	1967 Jan.	27_	_1:30_	РМ		Lot 11 Blk 4, Brown's Add to City of Baraboo.
		Cassie		Cassie Harvey, etal	353519 Q.C.Deed		3_	2:20	PM		Lot 11, Block 4, Brown's Add., City Baraboo.
		Jaanita V. Elwyn R.		Transport Oil, Inc.	356249 W.Deed		22	3 <b>:1</b> 0 F	M		Pt: NE Sec. 2 TllN R6E City of Baraboo
	_HARVEY,_Etal	Elwyn_R•		Mobil Oil Corporation	360399 _Mortgage	1968 June	27	_3:50_	PM.		Pt: Lot 7, Blk 34, City of Baraboo (for. Vil of Adams
	HARVEY, Etal	Elwyn R.		Mobil_Oil_CorporationP	361544 re-Empt.Righ	1968 t Aug	_29	10:15	AM	345 529	Lot 7, Blk 34, City of Baraboo.
	HARVEY	Jean P. Charles L.		Bank of Prairie du Sac	362933 _Mortgage	1968 Nov.	.15.	10:45	AM.		Lots 13 & 14, Plk 1 Kelsey's Add Village-Prairie du
	HARVEY	Jean Kenneth	, markandadanan yar ann sangaran da si kabupat bara ya	James Harvey	365214 Mortgage		19	10:25	AM		Part NW4 NW4 Sec. 2, Tlln, R6E;
	HARVEY	Juanita V. Elwyn		Dennis Elliott	365305 W.Deed	1969 May		10:Ա0	AM	350 297 352	W 10 acres SE NW Sec. 24, T12N R6E.
	HARVEY	Jean B. Charles L.		Wayne T. Perry, etux	367199 W.Deed			-10:10	AN	489 356	Lots 13 14, Blk 1 Kelsey's Add- Vil. Prairie du Sac
	HARVEY	Juanita V. Elwyn		James_E. Platt, etux	370413 W. Deed			1:20	PN	528	Pt : SE4 NW4 Sec. 24, Tl2N, R6E.
	HARVEY	Juanita V.		Phillip A. Phippen, etux	370503 W. Deed	1970 June	,	1:45	PM		Pt: SE <sup>1</sup> 4 NW <sup>1</sup> 4 Sec. 24, Tl2N, R6E.  Lot 4 and the East 6 feet of Lot 5 Block 21,
	HARVEY		Marie Ronald R.	Corporation B.P.O.E. #688 Building/	370648 W. Deed	1970 June_		_10:45	_ Al	357 122 360	City_of_Baraboo,_formerly_Adams
	HARVEY	Elwyn		Joseph E. Elliott, etal	381987 W. eed 384822	1972 June 1972	15	12:15	PM	262 271	Pt: SE4NW4 Sec. 24, Tl2N, R6E.
	HARVEY, Estate	Cassie P.		Alvin L. Zipsie, etal			17	9:50	ΛМ	645	Lot 11, Blk 4, Brown's Add. City of Baraboo.
	HARVEY	Elwyn R.		Edward I. Crowley	Revocation	Sep.	4_	.8:30	ΑM	595	Revocation of Power of Attorney.  Revocation of Power of Attorney.
	HARVEY	Elwyn		Edward I. Crowley	Pr. Atty 392288	Sept.	27	8:45	AM	193	Pt: Lot 7, Blk. 34 City Baraboo Form. Adams.  Lot 4 Blk 15 City Baraboo form. Adams. Pt. int:  Pt: Lot 7 Blk 34, City Baraboo form. Vil. Adams, etc.
	HARVEY, Ptff.	Elwyn R.	William Control of the Control of th	Juanita V. Harvey, Dfdt.	Judgmt.	Nov.	1	10:35	A	м 690	Pt: Lot 7 Blk 34, City Baraboo form. Vil. Adams, etc.
	HARVEY	Elwyn R.		James F. Isenberg, etux	392768 W.Deed 424218	Nov. 1978	30	8:55	AM	330 129	Lot 7, Blk. 34, City Baraboo, form, Adams, w/excep.
	HARVEY, Est. by Per	Rep. Francis	Leon	Ralph W. Thompson	W. Deed 433020	June	22	8:30	1	350	SW <sup>1</sup> <sub>4</sub> Sec. 5, Tl3N, R4E, Tn. Winfield
	HARVEY		William H.	Patrick T. Carroll, etux	Satn. 437696	July 1980	19	8:30	AM	154 150	Reel 104, Image 775.
	HARVEY	Elton_J		Colleen M Burtts	Q C Deed	Mar	10	3:00	PI	800	Pt SWHNWH Sec 33 Tl2N R6E (Cert Surv 226)
							<u> </u>				
	.`										
							<u>                                     </u>				
			nage, was some a representative transportation of the second section of the section of the s			<u> </u>		<u> </u>			
									_		
		againmentes monthloride to the commission in				<u> </u>					
				;		-					
						<u> </u>					
					4	<u> </u>	ļ:		. ,		
				<u> </u>			-				
			<u> </u>								
		<u>.</u>				 			ļ`		
			-								
				-							
-			,				+			No. 5 to 1 to 1 to 1 to 1 to 1 to 1 to 1 to	
			American street and the second street of the particle of the second street of the second stre			 		 	-		
			· · · · · · · · · · · · · · · · · · ·			<u> </u>			.		
		<u> </u>				<u></u>					
·						 	-		-		
	-						-		+		
							-		-		
							_	<u> </u>	<u> </u>		

	FAULTLESS RECORD INDEX										H. C. MILLER CO., MILWAUREE Y-88384
	SURNAME	GRANTOR GIVEN NAMES A TO K	GIVEN NAMES L TO Z	GRANTEE	1. NO. OF INSTRUMENT 2. KIND OF INSTRUMENT	1	OF RE	HOUR P	PART OF DAY	1. BOOK 2. PAGE	DESCRIPTION OF LANDS
	HAYES	John D.	Mildred I.	Richard G. Fischer, etal	348404 W.Deed		24	10:00			The N 20 acres of the $NW_{4}^{\frac{1}{4}}$ of the $NE_{\frac{1}{4}}^{\frac{1}{4}}$ of Sec. 34, T12N, of R6E.
	HAYES	Beatrice F.		James Wyman Hayes, etux	352337 Satn•	1966 Oct.		4:10		237 448	Volume 205 of Mortgages on Page 453
	HAYES	Eva A. James_WJr		Federal Land Bank St.Paul	1 250627 1	[1966]		.2:30_P	ļ	_238 _354 _343	E NW4, also W2 NE4, all Sec. 19, T13N, R5E.
	HAYES, Estate	Beatrice F. Dianne M.		Mary Ellen Steinhorst, etv	F.Jdt.		7_	11:10	A	_343 _335 _245	Lot_6,_Ritzenthalers_Add.,_City_of_Baraboo
	HAYES	Gerald D.		Baraboo National Bank	359833 Mortgage 360806		21 1	10:45	AM -		Part SE SE Sec. 2, Tl2N, R7E;
	HAYES	James W. Jr.		Federal Land Bank of Saint	Paul Mtg.	ш ғ	22	4:05	РМ	59 <u>1</u>	_E1 NW1, also W1 NE1 all Sec. 19, T13N_R5E.
	HAYES, Estate	Dianne M.	Richard_By_Adm	. Hiram Walker & Sons, Inc	Timber Deed 367851	0ct. 1969			1_	171 _254	NE4; E NW & NW 4 NW 4 21-9-3; NW 4 SE 4 21-9-3.
_	HAYES	Gerald D.	1	Baraboo National Bank The First National Bank	Mortgage 372756	_Nov.		9:30 A	-	127 258	Part SW4 NE4 Sec. 35-12-6;
	HAYES	Edith V. Dianne M	1	and_Trust_Company	Mortgage375054	Nov. 1971		4:00_	-	337 361	Pt: SW <sup>1</sup> 4 NE <sub>4</sub> Sec. 34, Tl2N, R6E.
-	HAYES	Gerald D.	-	Fredric Coller, etux	W.Deed 375130	May 1971		10:35		553 361	Pt: SE'z SE'z Sec. 2, Tl2N R7E.
	HAYES, Estate	Eva A. James W., Jr	William M.	<b>▼</b> ************************************	Cert. Term.	1971		10:15		262	Lot 2, Block 2, Peck's Sub City of Baraboo.  Who End Muld Sec. 19, T13N, R5E; Who End
	HAYES	Eva A.	•	The Reedsburg Bank General Telephone Company		1971		8:30	_		& E SE NW Sec. 19, T13N, R5E
	HAYES	James Wyman Dianne M. Consld D		of Wisconsin	381416	1972		8:30 4:15		368	Pt: Ets SEta frac NW4; SW4 NEta & NW4 NEta all Sec. 19-13
	HAYES	Gerald D. Dianne M. Gerald D.		Mervin D. Horstman, etux The Baraboo National Bank	W. Deed 381565 Mortgage	May 1972 May	t	4:15	-	267	Pt: SWANE Sec. 35, Tl2N, R6E, City of Baraboo.  Pt: SEASE 36-12-6 & Pt: SEASE Sec. 36- Tl2N, R6E & Lots 8.9.10. 11.12 & 13 Rehbein's Add. City Baraboo.
	HAYES HAYES	Dianne M.		C. Paul Beranek	381821	1972			-	369	Lots 8,9,10, 11,12 & 13 Rehbein's Add. City Baraboo.
	HAYES	Gerald D.  Edith V.		The First National Bank & Trust Company of Baraboo		1973 Mar	] <sub>0</sub>	_2:30 I և:10 I	PM.	_274	Lots 12 & 13 Rehbein's Add City of Baraboo
	HAYES, Est. by Per		n Lucy	Trust_Company_of_Baracco	398499	1974	+	8:30 A	1	385	Pt: SWANE Sec. 34, T12N, R6E, etc. Agreement for Sale of Real Estate: WANE Sec. 16, T13N, R5E
	HAYES, Estate by Pers			William E. Tans, etux	399977 Deed	1975		10:00	_	387 141	White sec. 16-13-5.
	HAYES, Estate by Pers			William E. Tans, etux	399978 Dee d	1975 Mar.	4 3	10:00	AM	387  143	W-NE-4, Sec. 16-13-5.
	HAYES, Est. by Per.		Lucy	Gerald R. Meicher, etux	<u> </u>	1975 Mar.	6 8	8:30		387 174	$N_2^1$ SW $_4^1$ SW $_4^2$ Sec. 16, T13N, R5E
	HAYES, Est. by Per.		-	Gerald R. Méicher, etux		1975	6 <u> </u>	8:30		387   176	$N_{2}^{\frac{1}{2}}SW_{4}^{\frac{1}{4}}SW_{4}^{\frac{1}{4}}Sec. 16, T13N, R5E.$ Pt: $NW_{4}^{\frac{1}{4}}SE_{4}^{\frac{1}{4}}$ ; Pt: $NE_{4}^{\frac{1}{4}}SE_{4}^{\frac{1}{4}}$ ; $SE_{4}^{\frac{1}{4}}SE_{4}^{\frac{1}{4}}$ ,
	HAYES, Est. by Per.	Rep.	Lucy	Donald O. Brooks, etal	400366 Deed	1975 Apr	2:	11:55	АМ		All Sec.17, Tl3N, R5E.
	HAYES, Est. by Per.	Rep. Evalyn C.		Donald O. Brooks, etal	1400367 Deed	1975 Apr. 1975	_2	11:55	MA	387 416 387	Pt: $NW_{\overline{4}}^{1}SE_{\overline{4}}^{1}$ ; Pt: $NE_{\overline{4}}^{1}SE_{\overline{4}}^{1}$ ; $SE_{\overline{4}}^{1}SE_{\overline{4}}^{1}$ , All_Sec.17,Tl3N,R5E.
	HAYES, Est. by Per.	Rep. Evalyn		James W. Pelton, etux	1400398 Deed 1400399	1975 Apr. 1975	4 .	11:30	AM	387 441 387	$W_{2}^{1}E_{2}^{1}SE_{1}^{1}$ Sec. 18, T13N, R5E
	HAYES, Est. by Per.	Rep	Lucy	James W. Pelton, etux United States of America	400399 Deed 72503	Apr.	4_	11:30		443	$W_{2}^{1}E_{2}^{1}SE_{4}^{1}$ Sec. 18, T13N, R5E Farm equipsupplies, inventory, etc. $W_{2}^{1}NE_{4}^{1}E_{2}^{1}E_{2}^{1}NW_{4}^{1}$
	HAYES	James W. Carol M.		Farmers Home Administration State of Wisconsin Depart	n Fin.St.	Apr.		10:00	AM		Frac. Pt:SE NE Sec.19, T13N, K)E
	HAYES	Joseph		ment of Natural Resources	Option 413167	1976 July 1977	,			104 672 112	Pt: $SW_{\mu}^{1}SW_{\mu}^{1}$ Sec. 21, TllN, R7E $NE_{\mu}^{1}$ ; $E_{2}^{1}NW_{\mu}^{1}$ & $NW_{\mu}^{1}NW_{\mu}^{1}$ Sec. 21, T9N, R3E; $NW_{\mu}^{1}SE_{\mu}^{1}$
	HAYES, Est.	Carol M.	Phoebe	Hannah Hayes, etal State of Wisconsin (Depart-	Cert. Term. 414529	Mar. 1977	1	10:45	AM	42 114	Sec. 21, T9N, R3E
	HAYES	Joseph Dianne M.		ment of Natural Resources	s) W. Deed 416432	May 1977	6	10:00		117	Pt: $SW_{\overline{4}}^{\frac{1}{4}}SW_{\overline{4}}^{\frac{1}{4}}$ Sec. 21, TllN, R7E Pt. $SE_{\overline{4}}^{\frac{1}{4}}SE_{\overline{4}}^{\frac{1}{4}}$ , Sec. 36-12-6 & Lot 10 Rehbein's
	HAYES	Gerald D. Dianne M.		Thomas G. Heath, etux	W.Deed 416436	July 1977	20	3:25		117	Add. City of Baraboo.
	HAYES	Gerald D.		William M. Metcalf, etux United States of America	W.Deed 418505	July 1977	20	4:10		120	Pt. SE#SE#, Sec. 36-12-6 City of Baraboo.
	HAYES	Dianne M.		Farmers Home Administratio	428958	0ct. 1979	<b>4</b>	1:45 8:30		136	Lots 5 & 6 Blk 1 Camp's Add. City Baraboo
	HAYES	Edith V.	,	Shalabi Development, Inc. Shalabi Development, Inc.	428959	1979	1 1	8:30 A		136	Pt: SWuneu Sec. 34, Tl2N, R6E, Vil. West Baraboo  Pt: SWuneu Sec. 34, Tl2N, R6E, Vil. West Baraboo
	HAYES	Edith V. Dianne M. Gerald D			431467	1979					Reel 130, Image 401.  Pt. SE4SE4, Sec. 36-12-6 City Baraboo.
	HAYES	Gerald D.		William M. Metcalf, etal Community Development	Satn. 437524	May 1980	<b>)</b>	3:05		616 150 554	Pt. SE#SE#, Sec. 36-12-6 City Baraboo.  Lots 5 & 6 Blk 1 City Baraboo Camps Add
	HAYES Estate	Dianne M		Auth. of the City Baraboo	Mortgage 438865 Cert.Term.	Feb 1980 May		4:20	PМ	152	NET: EZNWT & NWTNWT Sec. 21. TON. R3E.
	HAYES, Estate HAYES	Hannah	Margaret L. Louis W.	Margaret Hayes, etal  Margaret L. Hayes, etal	439441 Q.C.Deed	May 1980 June			) PM	153 1 630	NWHSEH, Sec. 21, T9N, R3E. NEH; ENWH & NWHNWH Sec 21, T9N, R3E; NWHSEH Sec 21, T9N, R3E
				G. 2.2 at imjobs coat							
·					.,						
. h	<b>T</b>	1 4	i		11	4 4	1	1	.	1	գլ

LOCATE NAME BY REFERENCE TO KEYTABLE IN FRONT OF THIS SECTION.

	FAULTLESS RECORD INDEX	- MANUEL ST NET ENER		RONT OF THIS SECTION.						H. C. MILLER CO., MILWAUREE Y-86384
		GRANTOR			1. NO. OF INSTRUMENT	DATE	OF R	ECEPTION	1. BOOK	DESCRIPTION OF LANDS
	SURNAME	GIVEN NAMES A TO K	GIVEN NAMES L TO Z	GRANTEE	2. KIND OF INSTRUMENT	MONTH	DAY	HOUR PAR	2. PAGE	DESCRIPTION OF LANDS
· ·					348509	1966			327	
	HEIN	Charles W.		Millard Harding Jr. etux	<b>W.Deed</b> 348651	<b>Jan.</b> 1966	28	<b>4:15</b> Р	587 328	Lots 23 & 24, Hein's Addition to City of Baraboo Sha Lot 20 Eng of Sha of Lot 21 Block 3 W.H. Jacob's
,	HEIN	Charles W.		Millard Harding Jr. etux	Land Cont.	Feb	14	4:45 PM	14	Subdivision to City of Baraboo except alleys & Sts.
	11		Norma	11 11 11	348652 Land Cont	1966 Feb.	7),	4:45 PM	328 16	North of ot 25, Block 3, W.H. Jacobs Subdivision to the City of Baraboo
AND THE RESERVE OF A SECOND CONTRACT OF THE PROPERTY OF THE PR	A COMMANDE CONTRACTOR OF THE C	paramagnia como vigo. Vi para che la disservadi solo i discolorizzazione che chie	Lois	and and any product data. These proportions are a special product address of the proportion of the special product and the spe	348653	1966	i i		328	The north one-half of Lot 26, Block 3, W.H. Jacob s
	11		Richard H.	11 11 11	Land Cont. 349627	1966		4:45 PM	-	Subdivision to the City of Baraboo  The $S_{\frac{1}{2}}^{\frac{1}{2}}$ of Lot 20, $E_{\frac{1}{2}}^{\frac{1}{2}}$ Lot 21, Block 3, W. H.
	HEIN	Charles W.		Millard Harding Jr. etux	W.Deed	Apr.	28	4:30 PM		Jacob's Subdivision, City of Baraboo, Except alley.
	HEIN	Donald R.	Ruth L.	CUNA Credit Union	349849 Mortgage	1966 May	12	8:30 AM	_235	Lot 10, Block 2, Village of Merrimac.
	HEIN .	Betty Frank L.		Gilbert Kuhnau, etux	349879 L.Cont.	1966 May	76	8:00 AM	329	Part of Lot 9, Block 3, W. H. Jacob's Subdivision City of Baraboo.
				Control of the Association and the Foundation of the Control of th	349880	1966	İ		329	Part of Lot 10, Block 3, W. H. Jacob's Subdivision,
	HEIN	Charles W.		Gilbert Kuhnau, etux	L.Cont	<b>May</b> 1966	16_	8:00 AM	<b>540</b> 329	City of Baraboo.  No Lot 25, Block 3, W.H. Jacob's Subdivision to the
	HEIN		Norma	Millard Harding Jr. etux	W.Deed	May	20_	10:10 AM	634	City of Baraboo.
	HEIN		Lois Richard H.	Millard Harding, Jr. etux	349967 W.Deed	1966 May		10:10AM	_329_ _635	N- Lot 26, Block 3, W.H. Jacob's Subdivision to the city of Baraboo.
	HEINZ		Lottie H.	Complet Company	350385	1966		7.1.5 PM	330	Two parcels of land in the SWA SWA, Sec. 4, TION,
			Raymond H.	_Gerald_CGerloff, etux	W.Deed 350502	1966		_1:45 PM	330	$E_{\overline{z}}^{R5E}$ $NE_{\overline{4}}^{1}$ ; $NE_{\overline{4}}^{1}$ $SE_{\overline{4}}^{1}$ of Sec. 28, Tlin, R7E,.
	HEIN	Fred W.	Maria Elvira	August A. Bechmann, etux	W•Deed	June 1966	27	2900 P	4) 440 330	
	_HEINE		Oscar	_Donald_RKorst,_etux	_W.Deed	July-	-6-	4:30_P	577_	SEN NWA Sec. 30 T9N R6E.
	HEINZE	Dorothy A. Donald F.		Bank of Frairie du Sac	355828 _Mortgage	1967 _July_	24_	2:15 PM	24 <b>1</b> 390	Lots 11 & 15 & the W 10 ft of Lots 12 & 13, Blk 3. Owens Add to Village of Prairie du Sac.
	HEIN	Charles W.	10 14 J. Jan 2	Millard Harding Jr. etux	Mortgage 356566 Land Cont	1967 Sept	13	1:25 PI	339	N 111 ft. of Lot 11 & N 111 ft. of the W 33 ft.  Lot 10 all Blk 3 W.H.Jacob's Sub. City of Barahoo.
			<u></u>		357423	TAOL			]340_	
	HEI NZ	Anna Betty Frank L.		Sauk County	358552	1968	1 1	•	342	Part SE SW Sec. 26; Part NENW Sec. 35-; Tlln RLE
	HEIN	Frank L.		Baraboo National Bank	Asgmt L.Con 358994	Feb.		1:40 PI	174_	Volume 329, Page 538; Vol. 338, Page 617;
	HEINZ	Anna		Albert Koenig	W.Deed	Mar.	21	8:30 AM	342 464	Part SE4 W4 Sec. 35, Tlln, RhE;
	HEIN, Estate, By Exe	c. Charles W.		Robert L. Weiland, etux	361 489 Exec.Deed	1968 Aug.	27	1:30_PM	345 477 247	Lot 12, 51k 16, Moore & Drown's Add to City-Baraboo.
	HEINE	James J.	PERMITENT ON VITA COMMENSA PROGRAMMENTO PERMITE	Lake Redstone Dev. Corp.	361527 Mortgage	117040	1 1	9:15 AM	247 522	Add. to Lake Redstone Sub. etc. SE4 NE4 S15, T13N, R3E Town of LaValle, Lot 13 in Wren
		Anita M.	Lottie H.	Farmers & Merchants Bank	361907	1968 Sept.	1 1		248	Pt NWSW; Part SWSW; All in Sec. 4, TlON, R5E;
	HEINZ	Betty	Raymond H.		Mortgage 361927	1968	23	0:30 1	346	etc
	HE IN	Frank L.		Baraboo National Bank	W.Deed	Sept.	23	1:25 PI	1 1716	N 111 ft Lot 9 Blk 3 W.H. Jacobs SubCity Baraboo.
	HEINE	Anita M. James J.		Lake Redstone Development	361983 _Mortgage	1968 Sept	25	10:45_AM	248 144	Pt: SE NE Sec. 15, T13N R3E, Town-of La Valle, etc
	HEIN		Victor N.	Charles W. Hein	362476W.Deed	1968	1 1	1:15 PM	346	N's Lot 10, Blk 3, W.H.Jacob's Sub.City of Baraboo
		Janet_E.	,		362548	1968			346	
	HEIN	Charles W., E	st.By Exec.	Millard Harding Jr. etux	Exec. Deed363873-	0ct. 1969		3:10 PA	703 348	N 111 ft Lot 10 Blk 3 W.H.Jacob's-Sub.City-Barabook
	HEIN, Estate By Exec.			Millard Harding Jr., etux		Feb. 1969		_3:15_PM		N 111 ft Lot 11 Blk 3 W.H.Jacob's Sub.City-Baraboo.
	HEIN	Gloria J. Gene F.		Baraboo National Bank	Mortgage	Apr.	4	10:05 AM	694	Lot 1, Block 4, Brown's Add., City of Baraboo.
	HEIN	Alvin E.	Mary M.	First National Bank & Trust Company of Baraboo	365873 Mortgage	1969		3:00 PM	252 317	Part NW NE & NE NW Sec. 2, TllN, R6E;
	,	Dorothy A.	. The transfer was a second or the second of		366322	1969	1 1		351	Village of Prairie du Ba
	HEINZE	Donald F.		George K. Shalabi, etux	W.Deed 366383	July 1969	28.	_8:55 AM	455 351	Lots 14 & 15 & Pt: Lots 12 & 13 Blk 3,0wens Add
	HEIN, Estate	Donald R.		Ruth L. Hein	Jdt-Sum. Set	July		3:40 PM		RankxIot 10, Block 2, Vil. Merrimac, etc
	HEINZ	Emma Herman	and and proposed to the state of the state o	Ewald Grosskrueger, etux	368719 W.Deed	1970 Feb.	3	4:05_PI		Part NE NE NE Sec. 35, TllN, RLE;
	HEINZ	Emma Herman		Raymond H. Heinz, etux	368720 L.Cont.	1970 Feb.	4	4:20 P	354 374	SELSEL Sec. 31-11-5; Part NELANEL, NWANEL, WE SWA
			Lottie H.	TT - 0 TO TT -	33932	1970				Creek.
	HEINZ	and a summer of a company of the state of th	1100 21	Herman & Emma Heinz	Fin. St. 368825	1970	1 1		255	Pt: Sec. 31-11-5 & 35-11-4, Tns Westfield & Honey
	HEINEY	Berenice V.	Orville R.	Bank of Prairie du Sac	Mortgage 373626		16	_8:15 A1	48	Lot 12, Block 3, Original Plat, Vil. of Sauk City. SE4 SE4 Sec. 31, TllN, R5E; Pt: NE4 NE4; NWANE4;
	HEINZ	Emma Herman		Raymond H. Heinz, etux	L. Cont.	Jan.	21	4:15 P	N 210	Was Swa NE Sec. 35, Tlln, Rie.
. ——	HEINZ		Lottie H. Raymond H.	R.S.& L.Consolidated Co-op	375244	1971			260	Pt: Nw/4 Sw/4 Sec.4, Tion R5E.Pt: Sw/4 Sw/4 Sec.4, Tion, R5
				Baraboo Federal Savings &	376340	1971		10:10 A		
		Alvin E.	Mary M. Ruth	Loan Association	Mortgage	1971	1 1	1:25 PM	. 364	Pt: NWA NEA & NEA NWA Sec. 2, TIIN R6E.
	HEIN, Etal	Janet M.	William K.	Ernest L. Madsen, etux	W.Deed 378306		3	3:00 PM		Assessor's Lot_116_City_of_Reedsburg.
	HEIN	Harold A.	THE PARTY OF THE P	The Baraboo National Bank	Mortgage	Nov.	1	2:10 P		Pt: Lot 10 Blk. 36 City of Baraboo form. Adams.
	HEIN	Janet M. Harold A.		State of Wisconsin, Depar of Veterans Affairs	tment 37830 Mortgage	Nov.	1	2:10 P	264 1 116	Pt: Lot 10, Blk. 36, City of Baraboo form. Adams.
				M:33- D	379532	1972		1.20 Pi	366	Lots 3 to 9 inclusive, Block 10, Sanford's Addition_to_the_Village of LaValle.
	HEINE	Elmer A. Gloria J.		Philip Decot	W. Deed 380199	1972		_1:20 Pi	367	
<u>;                                    </u>	HEIN	Gene F.		Donald Zimmerman	W. Deed 380271	1972		10:30	ii 266	
	HEINTZ	Inice J.	Leo	Clarence W. Wilcox	Mortgage	Mar.	20	1:30 P	1 160	Assessor's Lot 54, Village of Prairie du Sac.
	HEIN	Gloria J. Gene F.	was a promise of the second se	The Baraboo National Bank	381574_ Mortgage_	1972 May		2:10 P	267 4 438	Lot 3, Raven Estates a Sub. in SEANE Sec. 32 &
	HEINZ	Emma	Lottie H. Raymond H.	Julius J. Ehrlich, etux	382107 W. Deed	7072	1	12:50 P	360	SE' SE' Sec. 31, T11N, R5E.
	• man 1 4		rechinging the		390090	<b>1973</b>	3		376	
,	_HEINZ,_Estate	Herman		Emma Heinz	Ord.Sum.set 394395_	July 1974	18	4:20 P	∥ 381	Pt: $NE_{\mu}^{1}NE_{\mu}^{1}$ ; $NW_{\mu}^{1}NE_{\mu}^{1}$ & $W_{2}^{1}SW_{\mu}^{1}NE_{\mu}^{1}$ Sec. 35, TllN, R4E
` .	HEINZ, Estate	August		Anna Heinz	Fin. Jdgm	77		₹7_11 <b>:</b> β0	AM 214	$E_{2}^{1}NW_{4}^{1}$ Sec. 35 & $E_{2}^{1}SW_{4}^{1}$ Sec. 26 w/except. Tlln, R45
						11	1	1	II	II Florida

GENERAL INDEX-GRANTOR FAULTLESS RECORD INDE GRANTOR DATE OF RECEPTION 1. BOOK GIVEN NAMES GRANTEE **DESCRIPTION OF LANDS** GIVEN NAMES SURNAME KIND OF INSTRUMEN 2. PAGE Kathleen 281 395566 1974 Mortgage HEINEY Hugh H. Farmers & Citizens Bank 28 10:10 AM 666 May\_ Lots 1 & 7, pt. lots 2 & 8, Blk. 32, Orig. Plat, Vill. Sauk City Anita M. \_\_\_396368 Q.C.Deed .383 197 July' James J. Heine, etal 12:10 326 HEINE James J. Lot 43 Wren Add. to Lake Redstone Sub., etc. 383 Anita M. .396369. 197 328 Pt:  $SE_{+}^{1}NE_{+}^{1}$  Sec. 15, T13N, R3E, Tn. LaValle Q.C.Deed July 12:10 James\_J. James J. Heine, etal 383 . 396630.. 1974 Anita M. HEINE Q.C.Deed 22 8:30 505  $Pt: SE_{11}^{1} NE_{11}^{1} Sec. 15, T13N, R3E, Town_of_LaValle.$ James J. Lawrence\_C.\_Goetsch.etux July 1974 384 397073 HEIN Monroe Pt:Lot 7, Block 11, Moore & Drown's Add. to City of Baraboo, Dawn 13 2:45 PM <u>Stephen J. Wallsch, etux</u>  ${ t L.Contract}$ Aug.  $NE_{\overline{u}}^{1}NE_{\overline{u}}^{1}$  Sec. 35, TllN, R4E, w/except.  $NW_{\overline{u}}^{1}NE_{\overline{u}}^{1}$ ; &  $W_{\overline{z}}^{1}$ 397701 1974 HEINZ. By Atty in Fact 528  $SW_{\overline{u}}^{1}NE_{\overline{u}}^{1}Sec._35,_Tlln,_R4E$ Raymond\_H.\_Heinz,\_etux\_ W.\_Deed Sept. \_19|\_10:57|\_AM NELNEL Sec. 35, TllN, R4E w/except. NWLNEL; and W2 Lottie H. 397702 284 1974 SWHNEH Sec. 35, TILN, R4E

NWHSWH Sec. 4, TION, R5E w/except.; SWHSWH w/except

Sec. 4-10-5. Pt:NEHNEH Sec. 35, TILN, R4E, etc. Sept. 1974 Raymond\_H. \_19| 10:57| AM HEINZ Mortgage \_Lavera\_Grosskrueger 284 Lottie H. 397703 143 HEINZ Mortgage 19 10:57 Raymond H. Thorp Finance Corporation Sept. 381 397742 1974 573 387 272 23 8:30 Power of Attorney - See Record Pr. Atty Sept. HEINZ Emma Lavera Grosskrueger Kathleen 1975 Mar. 19 Lot 4 Plat of Grandview Vil. Sauk City in SW1SW1 400167 9:55 AM Lloyd R. Mattix, etux W.Deed Sec. 1, T9N, R6E, Cert.Surv. Map 207 Vol. 2 Cert.Surv.P.207 City Baraboo HEINEY Hugh H. 38' 726 400794 197 Undivided 1/7 th int. in: Lot 3 Blk 2 Brown's Add. 28 4:10 PM <u>HĘINZE</u> W.Deed Edward A. Hinz, etal Apr. Hazel 388 494 401496 1975 Janet M. Harold A. Hein, Dfdt. 10 4:10 HEIN, Ptff. Judgment June Pt: Lot 10 Blk 36 City Baraboo form. Adams 403691 Appl. Trans Jt. Prop. 1975 390 Volume 341 of Deeds on page 23 Oscar Ida Heine 16 11:00 \_709 391 HEINE, Estate Oct 404748 197 659 Pt: E3SE1 SEc. 15, T13N, R3E Affidavit 15 8:30 James Heine HEINE James J. Dec. 406865 1976 102 Anita M. Pt:  $SE_{11}^{1}NE_{11}^{1}$  Sec. 15, T13N, R3E, Tn. LaValle 8:40 380 Q.C.Deed 22 HEINE, Etal James J. James J. Heine, etux Apr. 407161 102 1976 788 W. Deed May 5 1:10 PM HEIN Dawn Monroe Stephen J. Wallsch, etal Pt: Lot 7 Blk 11 Moore & Drown's Add. City Baraboo 1976 105 408687 Lot 3 Raven Est. a Sub. in  $SE_{4}^{1}NE_{4}^{1}$  Sec. 32 &  $SW_{4}^{1}NW_{4}^{1}$ Gloria J. The Baraboo National Bank 144 &NW $\frac{1}{4}$ SW $\frac{1}{4}$  Sec. 33, Tl2N, R6E, Tn. Baraboo R.E.Sec.Agt.July 14 3:05 PM HEIN Gene\_F. 106 Betty J. +09736 1976 719 Bank of Prairie du Sac 31 10:00 AM Lots 8 & 9 Blk. 15 vil. Prairie du Sac Orig. Plat Mortgage Aug. HEIN James R. 409798 1976 106 Janet\_M. The Baraboo National Bank Mortgage 2 2:45 PM 808 Pt. lot 10 Blk. 36 City of Baraboo form. Adams. HEIN Sep. Pt:  $NW_{+}^{1}SW_{+}^{1}$  Sec. 4, TlON, R5E; Pt:  $SW_{+}^{1}SW_{+}^{1}$  Sec. 4-10-5. Pt:  $NE_{+}^{1}NE_{+}^{1}$  Sec. 35, TllN, R4E, etc. 400946 287 1975 Lottie Ha 8:30 Raymond H. Thorp Finance Corporation May 7 229 Mortgage HEINZ 413544 1977 112 Lottie H. NWน้ทยนี; Waswuneนี; pt. Neuneu, Sec. 35-11-4. 23 607 HEINZ Raymond· H. W. Deed 8:30 AM Edward E. Reimer, etux Mar. Gloria J. 413603 1977 112 Lot 3 Raven Est. a Sub. in SETNET Sec. 32 & SWINWI W. Deed 25 3:10 PM 694 &  $NW_{4}^{1}SW_{4}^{1}$  Sec. 33, Tl2N, R6E, Tn. Baraboo Mar HEIN Gene F. Leon G. Auck 113 NWΦSWΦ, Sec. 33-12-6, Town Baraboo. 413763 1977 Gloria J. Lot 3 Raven Acres loc. SELNEL, Sec. 32 & SWINWI, 83 3:55 PM HEIN Gene F. Leon G. Auck W.Deed 1 Apr. 1977 113 414075 3:00 PM C.R.E.Sec.Agt.Apr HEIN Janet M. The Baraboo National Bank 539 Pt: Lot 10, Block 36, City of Baraboo, formerly Adams Gloria 414164 1977 113 State of Wisconsin Depart-8:3d 668 Lot 6 Blk 1 Vil. Lyons now West Baraboo HEIN Gene F. ment of Veterans Affairs 25 Mortgage Apr. 417907 1977 119 Southern Wis. SWLSINWL&ENWLNWL Sec. 13, T9N, R5E, etc. 16 11:45 AM 505 HEINTZ George Marlene Cattle Credit Company R.E.S.Agt. Sep. 124 421187 1978  $S_{\frac{1}{2}}^{\frac{1}{2}}$  Lots 11 & 12 Blk 13 Orig. Plat City Baraboo 461 HEIN Frank L. Feb. 16 3:05 PM Betty\_J.\_Hein Q.C.Deed 124 421188 1978 16 3:05 462 HEIN W.Deed Betty J. Michael S. Alexander Feb. PM S1 Lots 11 & 12 Blk 13 Orig. Plat City Baraboo 1978 130 425277 Reel 121 Image 275 862 10:05 AM 3 Volume 261 of Mortgages on page 385 HEIN Clarence A Margaret P Estelle Benardis, etal Satn. Aug. 130 10:05 AM 864 197B 425279 tux Land Contr.Aug.3 Donald A. Wolterstorff, Margaret P. Pt: Lot 6 & Lot 7 Blk 2 W.H. Jacobs' Sub. City Baradoo HEIN .. Clarence A. 425549 1978 131 Anita F. Aug. 14 8:30 HEIN 313 Lot 23 Plat of Pineland Lake Add. Tn. Spring Green Jerome. J. State Bank of Lone Rock Mortgage 427252 .133 Mary A. 930 134 Oct. 1978 HEIN William G. Phillip N. Curalli Sr., etux W.Deed 25 10:20 AM Lots 5 & 6 Blk. 11 Dells Manor Unit #1 Vill. Lake Delton. 134 346 1 137 73 427504 Pt: Lot 6 and all Lot 7 Blk 2 W.H.Jacobs' Sub.City Baraboo HEIN Donald A. Wolterstorff etux W.Deed Nov Clarence A. Margaret P. 429120 1979 Lottie H. Raymond H. HEINŹ The Reedsburg Bank Mortgage Jan. 15 8:30 AM Pt:  $NW_{\perp}^{1}SW_{\perp}^{1}$  & Pt:  $SW_{\perp}^{1}SW_{\perp}^{1}$  Sec. 4-10-5 138 452 430009 1979 6 10:00 AM Pt:  $NE_{\frac{1}{4}}^{\frac{1}{4}}NW_{\frac{1}{4}}^{\frac{1}{4}}$  Sec. 24-9-5 Tn. Troy, etc.  $E_{\frac{1}{2}}^{\frac{1}{2}}NW_{\frac{1}{4}}^{\frac{1}{4}}NW_{\frac{1}{4}}^{\frac{1}{4}}; NW_{\frac{1}{4}}^{\frac{1}{4}}SW_{\frac{1}{4}}^{\frac{1}{4}}SW_{\frac{1}{4}}^{\frac{1}{4}}$  Sec 13 T9N R5E.  $E_{\frac{1}{2}}^{\frac{1}{2}}$ HEINTZ W. Deed Mar. Bartlett J. Walsh, etux George J. Marlene 1980 437399 SWI & SEINWI Sec 13 T9N R5E, In Troy, etc 22 2:45 George J Feb PM 375 HEINTZ Norbert J Brickl, etal Q C Deed 437838 1980 151 General Telephone Company 12:35 PM 43 Pt  $SE_{4}^{1}SW_{4}^{1}$  Sec 26, TllN R4E Tn Westfield HEINZ Est. by Exec Anna 19 Mar of Wisconsin Esmt 151 618 438213 1980 Community Development Auth 1:30 PM orityof the City Baraboo  $\mathtt{Apr}$ 9 Pt. Outlot 7 Brown's Add. City Baraboo Deanna Mortgage HEIN, Etal Harold A. 1980 155 440439. The Baraboo National Bank 18 HEIN Janet M. Aug. 1980 3:20 PM Pt. lot 10 Blk. 36 City Baraboo form. Adams. 226 Mortgage Personal Representative 156 441080 18 2:25 PM Sep. 351 156 Pt. lots 3 & 4 Blk. 6 City Baraboo form. Vill. Adam HEIN, Estate by Robert Charley | Carl R. Higgins, etux. P.R.Deed 1980 Harold A. 441448 8 2:30 PM 890 HEIN Janet M. The Baraboo National Bank Oct. Pt. lot 10 Blk. 36 City Baraboo form Adams. Mortgage 1980 157 441620 EZNWT, Sec. 35 & EZSWT, Sec. 26 w/excep. Tlln, R4T Ella Mae Froehlich 16 1:30 PM 304 HEINZ, Estate Oct. Fin.Jdgmt Anna

LOCATE NAME BY REFERENCE TO KEYTABLE IN FRONT OF THIS SECTION.

	FAULTLESS RECORD INDEX										H. C. WILLER CO., MILWAUREE Y-88984
	<u> </u>	GRANTOR GIVEN NAMES	GIVEN NAMES	GRANTEE	1. NO. OF INSTRUMENT			ECEPTION		1. BOOK	DESCRIPTION OF LANDS
	SURNAME	A TO K	L TO Z		2. KIND OF INSTRUMENT	MONTH	DAY	HOUR	PART F DAY	2. PAGE	
	HEISER	17: 7 40	Tagasad	United States of America	354648	1967		0.20		336	Pt: NE SE Sec. 33 % Pt: NW SE Sec. 34, T10N
Commence of the Commence of th		_Hilda	Leonard	Federal Aviation Administr		1967	3.	.8:30	- 1	_515_ _ <b>242</b> 2	
	HEISER	Carolyn M.	Leo J.	Miles Homes, Inc. of Wis. Farmers State Bank of	Mortgage 360970	0ct. 1968	9	8:30	AM	- 592 - 247	Part NE NE Sec. 11, T12N, R7E; Town Fairfield Part SE W Sec. 8. T9N. BUE: Part Assessor's
a Marking pulsary annung kiriku untuk sigar kumidina dikandida kumidir disibilira dika samuning di	HEISER.	Florence	Roman	Spring Green	Mortgage 363420	July 1968	30	8:30 A	M	7 348	Part SE N Sec. 8, T9N, RLE; Part Assessor's Lot 35, Village of Plain;
	HEISER, Estate		Leonard H.	Hilda Heiser	F.Jdt.	Dec.		11:15	AM	31	NE SE Sec. 33, TION, R3E: Part NWSE; 33-10-3; NESW; NWSW; SESW 34-10-3; Pt SWNE 34-10-3; etc
	HEISER	Carolyn M.	Leo J.	Household Finance Corp.	364344 Mortgage	1969 Mar.	21	8:30	νм	250 570	Part NE ANE Sec. 11, Tl2N, R7E;
					365592	1969				350	NESW; NWSW; SESW 34-10-3; Pt SWNE 34-10-3; Part NE4 SE4 Sec. 33-10-3; Pt NWSE 33-10-3; ETC.
	HE ISER	Hilda	Marlyn	Marlyn Heiser, etux	L.Cont. 366211	June 1969	_12	11:00	AM		Part NE% SE% Sec. 33-10-3; Pt NWSE 33-10-3; ETC.
	HE ISER	Hilda	Mary Ann	Gen. Telephone Co. of Wis.		July 196		8:30 A	M	35 <u>1</u> 348_ 35 <b>1</b>	SWASE Sec. 33, Ez SWA Sec. 34, Tlon, R3E;
	HEISER:		LeRoy	Gen. Telephone Co. of Wis.	Esmt.	July		8:30	AM	357	NWNW Sec. 28, S Sw Sec. 21, Tlon, RLE;
	HEISER:	Cyril Dorothy Ann		Gen. Telephone Co. of Wis.		1969 July	22	8:30	M	351 373	SWaswa N of Hw; SESW N of Hwy. Sec. 28-10-4;
	HEISER	Cyril Dorothy Ann		Gen. Telephone Co. of Wis.	366250 Esmt•	1969	22	8:30 A	M	351 387	Part SE4SE4 Sec. 29, TlON, RLE;
		Cyril			366257	1969				351	
	HEISER	Dorothy Ann		Gen. Telephone Co. of Wis.  Household Finance Corpora		July 1969	222	8:30 A	M	394	Part SESE Sec. 29, TION, RhE;
	HEISER	Carolyn M.	Leo J.	Portage -	Mortgage	Dec.	16_	.8:30_	АМ		Pt: NE NE Sec. 11, Tl2N R7E
	HEISER:	Dorothy Ann Cyril	,	Jake E. Heiser	370379 _Mortgage	1970 June	<u> </u>	_3:15_	PM	_256 157	E'z SW'a, SE'a NW'a, SW'a NE'a, Sec. 11, TlON, R3E.
	HEISER, Etal	Christian		Household Finance Corporat	on 371145_	1970		_8:30		257	Pt: 5W4 NE4 Sec. 3, T12N R7E, Town of Fairfield
		The state of the s		Portage	372491	1970				258	
· · · · · · · · · · · · · · · · · · ·	HEISER	Carolyn M.	Leo J.	Household Finance Corporat	ion Mortgage 373940	1971			- 1	360	t: NE NE Sec. 11, T12 N, R7E. Undivided int as jt tenant w/right of survivorship i
	HEISER	Christian Phi	llip	Delores Heiser	W•Deed373977	Feb.		_10:1¢	AM	435 259	
	HEISER	_Carolyn_M	Leo J.	Household Finance Corporat	ionMortgage	Feb	23	8:30	_AM	522	Pt: NE4 NE4 Sec. 11, T12N, R7E.
	HEISER	Grace Anthony H.		Clarence J. Wiedenfeld, et	374290_ ux W. Deed	1971 Mar.	24	2:45	PM	360 704	S'z SW'a, W3/4 SW'a SE'a all Sec. 27; N'z NW'a, NW'a NE'a all Sec. 34, TION, R3E.
	IIIII	Dorothy Ann		Sauk County Soil and Water	374637	1971	l l			36 <b>1</b>	Pt: SW4 NE4Sec. 11, T10N R3E.
	HEISER	_Cyril	-	Conservation District	Easement 376739 W. Deed	Apr. 1971		8:15		363	
	HEISER	Florence	Roman	John E. Schmitz, etux	W. Deed 378076	Aug. 1971	10	11:25	AM	365	Land in the Village of Plain - See Record.
	HEISER, Estate	Frances		Mary Lou Krueger	Ltrs.SplAdm	Octo	_20	.8:30.	M	92_	Pt:N2 SE4 SE416-12-5 Town of Excelsior.
	Sp HEISER, Estate By/	l Adm. Frances		Floyd_Krueger,_etux	378077	1971 Oct.	20_	8:30	M	263 708	
	HEISER		Mary Ann Marlyn	The Production Credit	48430 Fin.Stmt.	1972		2:20		FILED	
		C N		Association of Baraboo The First National Bank	270802	1972			- 1	265	
	HEISER	Carolyn M.	Leo J.	and Trust Company of Barab State of Wisconsin , Depar	1- 379894	1972		3:05		608_ 265	
	HEISER	Carolyn M.	Leo J.	ment of Veterans Affairs	Mortgage 380038	Feb. 1972	15	3:05	M	611 265_	Pt: NE NE Sec. 11, T12N R7E Town of Fairfield.
	HEISER		Leo_J	Household Finance Corporati	on_Mortgage.	Mar	2	_8:30	AM	720	Pt: NE4 NE4 Sec. 11, T12N R7E
	HEISER	Delores Christian Phi	llip	The Baraboo National Bank	383018 Mortgage	1972 Aug.		_10:00	AM	269_ 96	Pt:SwaNE Sec. 3,T12N R7E Town of Fairfield
	HEISER	Jakė E.		Cyril Heiser, etux	_383756	1972				269	
The second secon	and the second s	Ag 8 2 half on all papeages who come when commented to			Satn	Sept 1972	1	10:00	- 1	371	Volume -256 of Mortgages on page -157
	HEISER	Hilda	Mary Ann	Marlyn Heiser, etux The Mutual Life Insurance	W.Deed385698	Sept		10:10	AM	119 272	NE's SE's Sec. 33, TION, R3E, etc.
	HEISER		Marlyn Mary Ann	Company of New York	Mortgage	Nov.	24	11:45	AN	122	NE SE SE SE SWANE A Pt Sec. 34, TION, R3E & SWANE A Pt Sec. 34, TION, R3E & SWANE A Pt Sec. 34, TION, R3E, etc. 96 acres 1973 field corn to be grown in No SEA; So
	HEISER	the annual control of the same	Marlyn	Production Credit Association of Baraboo, Richland C	tr.Fin.St.	1973 Feb.	5	2:30			NE <sub>4</sub> Sec.27, TlON, R3E.
, The state of the	HEISER	Dorothy Ann Cyril		Cecil Hauri, etux	Land 387362	1973   Feb.	28	11:20	AM	374 262	Elswia, Selanwia Swianela Sec. 11, T10N, R3E.
	The second section of the second section of the second section of the second section s	Emelia Jacob E.		Keith J. Hesier	387552 Land Contr.	197	3	10:10	ii	37)1	Pt: NE NE Sec. 8, T9N, Rue
	HEISER	oacod b	Mary Ann		393411	1971	d l			398 279 P	NEASE Sec. 33, Tlon, R3E; NEASWA; NWASWA; SEASWA
	HEISER		Marlyn	Hilda Heiser The First National Bank &	Mortgage 398237	197	7)4	1:07		_61 <u>4</u> 284	NEASEA Sec.33, TION, R3E; NEASWA; NWASWA; SEASWA Sec.34, TION, R3E; Pt: SWANEA Sec.34, TION, R3E, etc. Pt: NEANEA Sec. 11, TION, R7E;
	HEISER	Carolyn M.	Leo J.	Trust Company of Baraboo	Mortgag 398239		. 2	3 10:3	A C	4 502 284	Pt: NE共NE共 Sec. 11, T12N, R7E, Tn. Fairfield.
	HEISER	Carolyn M.	Leo J.	Household Finance Corporat	on Mortgage	Oct.	23	10:3	A	<sub>4</sub> 506	Pt: $NE_{\overline{4}}^{1}NE_{\overline{4}}^{1}$ Sec. 11, T12N, R7E
	HEISER	Carolyn M.	Leo J.	Household Finance Corp.	399852 Mortgage	197 Feb.	75   24	8:30	АМ	286 191	Pt: NEuNEu Sec. 11, T12N, R7E Pt: NEuNEu Sec. 11, T12N, R7E, Tn. Fairfield
		<del> ~ ~ ~ ~ ~ ~ ~ ~ ~ ~ ~ ~ ~ ~ ~ ~</del>	Rebecca A.	-	401717	1975				288	
	HEISER	ar disagramateri sanga mbaroomba adami sa mas mas mbabarbarbarbar.	Ralph A.	The Baraboo National Bank Adams Marquette	<b>Mortgage</b> 404138	1975		_3:15	1	391	
	HEISER		Ralph Rebecca A.	Electric Cooperative	Esmt. 406150	Nov. 1976	7_	11:40	PM I	101 101	Pt: $NE_{4}^{1}SW_{4}^{1}$ Sec. 1, Tl2N, R6E
	HEISER	Emelia	Ralph A.	The Baraboo National Ban			. 12	4:07	PM	301 109	Pt: NELSW Sec. 1, Tl2N, R6E
	HEISER	Jacob E.		Keith J. Heiser	W. Deed	Nov.	23	8:30	AM	255	Pt: NEuNwi Sec. 8, T9N, R4E Vil. Plain
	HEISER	Hilda		Marlyn Heiser, etux	411719 Satn.	1976 Dec.		11:2	5 .A.	109 M 730	Volume 279 of Mortgages on page 614
					412110	1970			i i	110	
	HEISER	_Carolyn M	Leo J.	Household Finance Corp.	Mortgage 412503	11 -		8:30-			Pt: $NE_{+}^{1}NE_{+}^{1}$ Sec. 11-12-7 & Pt: $NE_{+}^{1}NE_{+}^{1}$ Sec. 11-12-7
	HEISER	Keith J.		Kenneth M. Heiser	W. Deed 420667	Jan. 1978		10:5	2 <i>A</i>	м 885 123	Pt: NE <sup>1</sup> / <sub>4</sub> NW <sup>1</sup> / <sub>4</sub> Sec. 8, T9N, R4E  Lot 2 Blk 8 Village of Plain in Pt: SE <sup>1</sup> / <sub>4</sub> SW <sup>1</sup> / <sub>4</sub>
	HEISER	• • • • • • • • • • • • • • • • • • • •	Sylvester	Emil P. Diehl, etal	W. Deed	Jan	20	8:30	АМ	671	
	HEISER, Est.	Grace		Sylvester Heiser	421071 Cert. Ter	#.Feb.		10:05	A.	124 1 296	Lot 2 Blk 8 Vil. Plain
			Mary Ann	General Telephone	427309	1978	3			134	Pt. SWisei, Sec. 33-10-3 Town Bear Creek.
	HEISER	<del></del>	Marlyn	Company of Wisconsin	Easement	UC C	ا حن	3:25	- FM	2(_	FO. DRIADERS BOO. 33-10-3 TOWN DOWN OF SALE

GENERAL INDEX-GRANTOR DE LOCATE NAME BY REFERENCE TO KEYTABLE IN FRONT OF THIS SECTION. H. C. MILLER CO., MILWAUKEE Y-86984 FAULTLESS RECORD IND GRANTOR DATE OF RECEPTION 1. BOOK . NO. OF INSTRUMENT GRANTEE DESCRIPTION OF LANDS GIVEN NAMES A TO K GIVEN NAMES 2. KIND OF INSTRUMENT 2. PAGE HOUR MONTH Pt: NE TO SEC. 11, T12N, R7E.

Pt: NE TO SEC. 11, T12N, R7E

SEC. 11, T12N, R7E

SEC. 32-12-4; NE TO SEC. 31-12-4;

WENWE, Sec. 5-11-4; SW TO SEC. 32-12-4. 428564 136 182 Mortgage Dec. 18 8:30 Household Finance Corp. AM Carolyn M. Leo J. HEISER 430755 1979 \_139 Linda 12 4:00 PM 530 HEISER Lowell R. Arnold Junior Thorne, etux W.Deed Apr. w/except.  $NE_{u}^{1}NW_{u}^{1};N_{z}^{1}NE_{u}^{1}$  Sec.27-10-3;  $SW_{u}^{1}SE_{u}^{1},SE_{u}^{1}SW_{u}^{1}$  Sec.22-10-3/ .436354... 1979 ..148. HEISER, Etal Marlyn Eugene Weitzel, etal Dec. 1980 \_576\_ Agreement 19 2:00 PM 151 437879... Pt NELNEL Sec 11 T12N R7E Tn Farfield

WZSEL; NELSEL; Sec 33; NWLSWL; EZSWL; Pt: SWLNEL
Sec 34, T10, R3E W Deed Mar 21 2:00 105 Carolyn M Leo J Delphine Selje HEISER Mary Ann The Federal Land Bank 438294 1980 151 Marlyn 15 3:00 PM of Saint Paul Mortgage Apr HEISER Harvestore structure, sweep arm unloader, mill turn key Mary Ann 109868... 1980 Filed Nov 17 8:30 AM loc.\_SW#SE#, Sec.\_22-10-3\_Tn.\_Bear\_Creek.\_\_\_\_\_ Harvestore structure, sweep auger, mill turn key Agristor Leasing Fin.St. \_HEISER Marlyn\_ 109869\_ 1980 Mary Ann Filed loc. SWuSEu, Sec. 33-10-3 Tn. Bear Creek.

Harvestore structure, sweep auger, mill turn key Nov. 17 8:30 AM Agristor\_Leasing Fin.St. HEISER Marlyn 1980 Mary Ann ...109870 .... Filed loc. SW LSEL, Sec. 33-10-3 Tn. Bear Creek.

Harvestore structure, sweep auger, mill turn key 17 8:30 AM Agristor Leasing HEISER Marlyn Nov. Fin.St. 109871 1980 Mary Ann Marlyn Filed loc. SW\$SE\$, Sec. 22-10-3 In. Bear Creek. HEISER Fin.St. Nov. 17 8:30 AM Agristor Leasing

	FAULTLESS RECORD INDEX	RANTOR									H. C. MILLER CO., MILWAUREE Y-88984
	SURNAME	GIVEN NAMES A TO K	GIVEN NAMES L TO Z	GRANTEE	1. NO. OF INSTRUMENT 2. KIND OF INSTRUMENT	MONTH	DAY	HOUR OF	PART F DAY	1. BOOK 2. PAGE	DESCRIPTION OF LANDS
	HELD	Gustav	Nora	Rudolph Held	353359 Land Cont.	1967	20	.8:30. A	M	334 465 335	SE' SW' NE' SW'; Pt SE' NW all Sec. 2 Tl3N R3E.
	HELD, Estate		Paul	Johanna Held	353823 F.Jdt.	11		4:15	ш		Part NEWNEY Sec. 3 NWWY Sec. 2 Tl3N R3E; ETC
		Clara, David Henry		David Held	356777 W.Deed	1967 Sept.	27	3:00	· · · · I	339	S12 NW14 Sec. 10, T13N, R3E; Part NE14 NW14 Sec. 10, 13-3; W2 NW14 NE14 10-13-3; NE14NW14 Sec. 10-13-3;
	HELD	Clara: George		John S. McCoy, etux	357094 W.Deed	1967 Oct.	1 1	11:30	AM	7	City of Reedsburg. Part Lot 11, Block 15, Clark's Second Addition,
	HELD	David		Calvin S. Pugh, etux	359805 Satn.	<del> </del>	20	1:40	PM		Volume 201 of Mortgages on Page 649.
	HELD		Mary	The_Reedsburg_Bank	360924 Mortgage	1968 _July 1968	-26	.8 <b>:</b> 30.4	M-	246 711 345	burg. Pt: Lots 11 & 12 Blk 13 Clark's 2nd Add City-Reeds
	HELD	Johanna Clara		Sauk County Farmers & Merchants Bank,	Hwy. Conv.	Aug. 1969	22	10:00	AM	_410_	Part NW NW Sec. 2 Part NE NE Sec 3; T13N, R3E; Part Lot 22; Part Lot 23; Part Lot 24; All Block
	HELD	George		Reedsburg	364210 W.Deed 365467		11	8:30	AM	31 <sub>4</sub> 9 36 350	20, Original Plat, City of Reedsburg.  SELSW4; NE4 SW4; Pt. SE4 NW4 all Sec. 2, Tl3N, R3E.
	HELD	Gustav Clara	Nora	Rudolph Held Farmers and Merchants	W.Deed	June 1969	4	1:20	M		Lot 12 in Killdeer Add. to Lake Redstone Sub.  W 6 feet of North 40 feet of Lot 24, Block 20,
	HELD	George		Bank, Reedsburg	365823 Q.C.Deed	June 1969	26	4:30 I	PM	12	Original Plat, City of Reedsburg.
		Clara George		Verlyn Braun, etux	366703 W.Deed	Aug.		8:00 A	AM.		Lot_6, Blk_10_Clark's Second_Add_to_City_of_Reedsbur
·			Vera	The State Bank of Lime Ridge	367552 Mortgage			8:30 A	M_	_253 _677	N SW & N 30 acres SE SW Sec. 35, T11N R3E
		Clara George		Heinz_Driese,_etal,_Dfdts.		1970 Apr.	7	9:00_A	M_		Pt: Assessors Lot 272 of City of Reedsburg.
	HELT		Vera	Ridge Bran The Reedsburg Bank, Lime/	_Mortgage_	1970 May	-19	-1:45-P	PM-	256 32	N 2 SW 4 & Pt: SE 4 SW 4 Sec . 35, T11N R3E.
	HELD, PTFFS.	Clara George		Heinz Driese, etal, dfdts.	370467 Judgment	1970 June	4	2:30	- 11	-584 -584	See. Record.
	HELD	Clara George		Merle W. Zimmerman, etux	374871 W. Deed	1971 May	3	1:15	PM	403	Pt: Sw4 SE4 Sec. 9, Tl2N, RhE. Being Pt: A.L. 272 Assessor's Plat of City of Reedsburg.
	Estate	Carl_C		Frieda_Held			_30	2:35	PM	366]	Vendor int. in Land Contract: SE SE SE Sec. 4; SW SW Sec. 3; E SW NW Sec. 10, all Tl3N, R3E.
	HELD		Lloyd	Edward_Kraemer_&_Sons,_Inc.	379125 _Lease	1971 Dec.	17	_8:30_	AM	366 293	SWASE A Sec. 14, TION, R5E. SEASE A Sec. 4; SWASWA Sec. 3; EANWAWA Sec. 10,
	HELD	Frieda		Norman W. Held; etux	37/9296 W. Deed	1972 Jan.	3	11:55	AM	424	SEASEA Sec. 4; SWASWA Sec. 3; EAWAWA Sec. 10,
	HELD	Clara George		Merle W. Zimmerman, etux	379599 Q.C.Deed	1972 Jan.	25	8:30	AM	366 68 <b>2</b>	Pt: Assessor's Lot 272 City of Reedsburg.
	HE LD		Mary	The Reedsburg Bank	379941 _Mortgage		21 8	8:30_A	M_		Lots 11 and 12, Block 13, Clark's Second Addition City_of_Reedsburg,_with_exceptions.
	HEID		Margaret R. Norman W.	David Held	384594 W.Deed	1972 Oct.		_8:30		371 <u>_</u> 87	E's NWa NWa Sec. 10. T13N R3E.
	HELD		Margaret R. Norman W.	State Bank of Cazenovia	385557 Mortgage	1972	1 1	1	1	271	SW4 SW4 Sec.3, T13N R3E; SE4 SE5 Sec.4,T13N R3E
	HELD	Anna M.		_Donald_SWaydick,_etal	386780 _Wbeed	1973	<b>!</b>	10:40	ij	373	See Record.  Land in Sec. 36, TlON, R6E, Vil. Prairie du Sac/
	HELD		Margaret R. Norman W.	Leo L. Lucht, etux	387381 W. Deed	1973 Mar.	1	8:30	AM	374 274	W S 4 Sec. 3, T13N, R3E, & SE SE SE Sec. 4, T13N, R3E
	HELD	Clara George		George Held, etux	393666 W.Deed		_5	10:25	AM	380 369	Lot 7, pt. Lot 8, Lot 10, Pt. Lot 9, Block 9, Clark's Second Add., City of Reedsburg.
_	HELD	Johanna		Dairyland_Power_Cooperative	394331 Easement	1974 Mar.	26_	8:30	AM	381 138	$NE_{4}^{1}NE_{4}^{1}$ Sec. 3, & $NW_{4}^{1}NW_{4}^{1}$ Sec. 2, w/except, T13N,R3E
	HELD, Etal	Jeffrey_G.		Hills Crest Corporation	398125 Mortgage		17	.8:30			S1 Lots 9 & 10 Blk 10 Vil. West Baraboo form. Lyons Tn. Honey Creek
	HELD		Pearl Lloyd	Edwin K. Doerr, etux	399707 Land Contr.	64 i		8:30	ΑМ		Pt: $SW_{4}^{\frac{1}{4}}SE_{4}^{\frac{1}{4}}$ Sec. 14, & $NW_{4}^{\frac{1}{4}}NE_{4}^{\frac{1}{4}}$ Sec. 23, T10N, R5E
	HELD	<del></del>	Lloyd	Eugene A. Monaco, etal	399815 Land Cont.		20	8:30	AM	387	Pt. Sanwanea, Sec. 2-10-5.
	HELD, Etal	_Jeffrey_G		Hills Crest Corporation		1975 May	20	8:30	MA	237 237	S1 Lots 9 & 10 Blk 10 Vil. Lyons, etc.
	HELD	Clara		General Telephone Company of Wisconsin	402262 : Esmt.			8:30	AIV	389 1 417	Pt:_Lot_10_Blk_9_Clarks_2nd_AddCity_Reedsburg
	HELD	Clara		General Telephone Company of Wisconsin	402263 Esmt	1975 July	29	8:30	_ AM	389	Pt: Lot 9 Blk 9 Clarks 2nd Add. City Reedsburg
	HELD	Clara		General Telephone Company of Wisconsin	402264 Esmt	!!	29	8:30	AM		Pt: Lot 8 Blk 9 Clarks 2nd Add. City Reedsburg
	HELD	Clara		General Telephone Company of Wisconsin	402265 Esmt. 402404	1975 July 2	29	8:30	AM	389 420	Pt: Lot 7 Blk 9 Clarks 2nd Add. City Reedsburg
	HELD, Estate	George		Clara Held	Cert. Term.		5	8:35	АМ	520	Lot 7 Pt: Lot 8 & 9 Lot 10 Blk 9 Lot 4 Blk 10 Clark's Second Add. City Reedsburg, etc.
	HELD		Pearl Lloyd	Edwin K. Doerr, etux	404205 W. Deed	197 Nov.	12	11:09	A	1 284	Pt: $SW_{\overline{4}}^{\frac{1}{4}}SE_{\overline{4}}^{\frac{1}{4}}$ Sec. 14 and $NW_{\overline{4}}^{\frac{1}{4}}NE_{\overline{4}}^{\frac{1}{4}}$ Sec. 23, TlON, R5E, Tn. Honey Creek
	HELD	Johanna		Nezir Felic, etux	404396 W. Deed	1975 Nov.	21	8:30	ΑМ		$NE_{\overline{4}}^{1}NE_{\overline{4}}^{1}$ Sec. 3 & $NW_{\overline{4}}^{1}NW_{\overline{4}}^{1}$ Sec. 2, T13N, R3E w/except
	HELD	Clara		John D. Muchow, etal	405209 W. Deed	1976 Jan.	·	10:00	OAM	289	Lot 7 Blk 9 and Pt: Lot 8 Block 9 Clark's Second_Add. City Reedsburg
	HELD	Pe	arl Louise(Zec Lloyd Jacob	h) Laverne R. Ott, etux	415191 Land Contr.		e 3	8:30	_AM		Lot 1 Cert. Surv. 562 Vol. 3 Cert. Surv. Page 562
	HELD		Rudolph	Karl W. Sachse, etal	419800 Land Contr.		6	8:30	AM		Lot 12 Killdeer Add. Lake Redstone Sub.
	HELT	Francis	Vera	The Reedsburg Bank	429496 Mortgage	1979 Feb.	5.	9:45	AM	137 643 148	$N_2^1$ SW $_{+}^1$ & Pt: SE $_{+}^1$ SW $_{+}^1$ Sec. 35, TllN, R3E Volume 357 of Deeds on page 562
	HELD	Caroline R		City of Reedsburg	436492 Affidavi		31	8:30	AM	765	Pt $NE_{4}^{1}SE_{4}^{1}$ Sec 3-12-4
	HELD	Caroline R		City of Reedsburg	436669 Affidavit	1980 Jan 1980	9	8:30	АМ	149 86	Volume 357 of Deeds on page 562  Pt NELSEL Sec 3-12-4  Real 115 Trace 200 Let 1 Cent Surv 562
	HELD, Ptff		earl Louise Lloyd Jacob	Laverne R Ott, etal Dfdts		Jan	15	3:00	PM		Reel 115 Image 300 Lot 1 Cert Surv 562 Volume 3 Page 562
	HELD, Plaintiffs		Pearl Louise Lloyd Jacob	LaVerne R. Ott, etal, Dfdt		1980 Aug.	[18]	_3:25	PM		Lot 1 Cert. Survey No. 562 rec. Vol. 3, page 562.
	HELD		Lloyd Jacob Pearl Louise	Herman R. Vollbrecht, etux	442595 Land Cont.	1980 Dec.	8	9:05	AM	159 46	Lot 1 Cert. Survey No. 562 rec. Vol. 3, page 562,
							1				Tn. Honey Creek.

DE LOCATE NAME BY REFERENCE TO KEYTABLE IN FRONT OF THIS SECTION.

П	FAULTLESS RECORD INDEX								<del>-</del>		H. C. MILLER CO., MILWAUKEE Y-86964
	SURNAME	GRANTOR  GIVEN NAMES  A TO K	GIVEN NAMES L TO Z	GRANTEE	1. NO. OF INSTRUMENT 2. KIND OF INSTRUMENT	1	DAY	HOUR	PART OF DAY	1. BOOK 2. PAGE	DESCRIPTION OF LANDS
	HERRITZ, Estate	Emma (By E		Gordon W. Hodgson, etux	350596 Exec.Deed	1966 July	11	4:30	РМ	330 535	Pt. Lot 9, all of tot 10, Pt: Lots 3 & 4  Block 14, Village of Lyons, now Village W. Baraboo
	HERRITZ	Donavon,Donna Erma,	a Lee, William A.,	_Federal Land_Rank_of_Saint	353965 Paul Mtg.	1967 Mar.		_2:30	PM	239 304 240	SW4 SW4, also SE4 SW4 N of hwy Sec.28; S2 SE4 Sec.29 SE4 NE4 also N2 N2 SE4 Sec.32 W2NW4 Sec.33 allTl2Fu
	HERRITZ	,	Lyla H.	Farmers & Merchants Bank	354744 Mortgage	1967 May		8:30		177	NW W Sec. 12; E NE Sec. 11, T12N, R3E;
	HERRI TZ	Allen Everett		Allen Everett Dwars	355508 Order	1967 July	7	10:20	1 1	337 655	See record.
	HERRITZ		Monica M. Willard E.	Jr. Paul B. Sobieck/etux	355875 W.Deed	1967		11:00		338	Lot C First Add to Ritz Corners Sub., being part SE'4 NE'4 Sec. 34, Tl2N R6E, Village of West Baraboo.
	HERRITZ, Etal	Julius, Cryst	al	Darlene_E. Peglau	357082	1967	7	11:30			Els_SE'4_Sec.25, T11N_R4E; & NW_FracSW'4_Sec.30-11-5.
	HERRITZ, Etal	Judy Harland D.		Harold W. Grosklaus, etux	361037 W.Deed	1968	31	8:30	1 1	345	Lot 7. Block 7, Clark's Add., City Reedsburg.
	HERRITZ	Darleen M. Herschel W.		Rollin Victor Herritz	II 11 \$DOOK I	1968 Nov.		3:45		347	Lot 8 Block 4, Thomas Second Add-City Baraboo.
	HERRITZ, Etal	w	Mary Jane	Jon C. Peterson	363829 Q.C.Deed	1969	1.1	3:45	1 1	348	Sig NWig; Part Nig NEig SWig; All in Sec. 11, T12N, R3E; (With exceptions)
	The state of the s	Donna Donovan	,	Herman Behn	365244 Mortgage	1969	1	2:20	11-	251	SW NE Sec. 32. T12N Rue.
	HERRITZ HERRITZ	Donovan Jean M. David L.		Bank of North Freedom	Mortgage 366987 Mortgage	1969		4:05		253 338	part SW4 NE4 Sec. 2-11-5; Vil. North Freedom.
<del>-:</del>	HERRITZ	Jean M. David L.		State of Wisconsin, Dept. of Veterans Affairs.	366988	1969	, —	4:05	-	253	Part SW4 NE4 Sec. 2-11-5; Vil. North Freedom.
		Darleen M.			Mortgage 367143	1969				352	
		Herschel W. Kenneth D.		Rollin Victor Herritz United States of America, Farmers Home Ad.	W.Deed 367516	1969		10:20		253	Lot 8 Blk 4, Thomas' Second Add to City of Baraboo Part NWNW 7-12-4;
		Judith R. Harland D.		Farmers Home Ad. Federal Land Bank of St. Pau	Mortgage 370133 1 1 Reamortiza	0ct.	138	9:00		256	
	HERRITZ, Etal				370429	I TALO I		9:00		356	Volume 228 of Mortgages on page 241.  When Not a Sec. 33; SELANELA; No. NWA SELA; No. NELA SELA Sec.
	HERRITZ, Estate	Erma	-	General Telephone Company	Fin. Jdgmt.	11970	1 1	1 <b>1</b>	1 1	5l <sub>1</sub> 3	32,_T12N,_RhE,_etc
	HERRITZ	Carl		of Wisconsin	Easement 371861_	Sept 1970	d			358	Pt: NE SW Sec. 13, Tl2N R3E Town of Ironton.
	HERRITZ	Donald_W•	,	Delbert I. Gudenschwager,e	tux W. Deed	Sept. 1970	9	1_3 <b>:</b> 40		357 358	Iot 1, Block 5, Clark's Addition to City of Reedsbur Sec.32; all Tl2N R4E.
	HERRITZ		William A.	Donavan Herritz, etux	371971 W.Deed 371972	Sept 1970	17_	9:05	AM -	-420 -358	Wz-NW4-Sec.33,-SE4-NE4;-N2-NW4-SE4 & N2-NE4 SE2/
	HERRITZ	Jonna	William A.	Donovan Herritz, etux Saint Paul	371972 'V•Deed 371973	1970 Sept 1970	17	9:05	AM	257	Pt:SE SW Sec.28; SW SW Sec.28; SE SE Sec.29; / SW SW SW SE SW SW Sec.28; SE SE Sec.
	HERRITZ	Donavon	William A.	The Federal Land Bank of/	_Mortgage_		17	9:05.	AM .	488 489	SW4 SW4; SE4 SW4 lying N of hwy Sec.28; S5 SE4 Sec. 29; S5 NE4, N'N SE4 Sec.32; WAW 4-Sec.33, all-Tl2N, R4 N5 NE4 and all lands in NE4 NW4 lying N & E of town
	HERRITZ	Judith R.  Harland D.  Judith		The Production Credit Association of Baraboo The Production Credit	374159 Mortgage 12126			2:40		661	road & all_land_in_NE%_NW%_lying_E_tn_road_32-12-4.
	HERRITZ	Judith Harland		The Production Credit Association of Baraboo	42126 Fin.Stmt.	Apr.	_15	2:35	PM.	FILED 361	Corn to be grown on 31 acres NE Sec. 32 T12N RLE windivided int oncorn on Sec. 29-T12N RLE SW
	HERRITZ	Donald W.	Lyla H.	General Telephone Company of Wisconsin	374675 Easement	1971 Apr.		.8:00		242_	Pt: NW4 NW4 Sec. 12, T12N, R3E, Town of Ironton.
	HERRITZ	Judith R. Harland D.		United Statesof America Farmers Home Administratio	42362 n Fin.St.	1971 May		8:00		FILED	Crops, livestk, supplies, other farm products, etc. on No. NE. & No. NW 32-12-14.Ng NS SW4 5, NE SE etc. 6-11-14
	HERRITZ	Judith Harland		Martin Koenecke, Jr.	374999 Assign.L.C.		10	8:30		361 507	Pt: Swama Sec. 29; NW SEA Sec. 29 &Pt: NEASEA Sec. 2
	HERRITZ	Judith R. Harland		General Telephone Company of Wisconsin	Easement	1971 June	11	8:30	AM	362 247	Pt: NE NW Sec. 32, TI2N, RLE, Town of Reedsburg.
	HERRITZ	Carroll M.	Leonard W.	• •	377089 L. Contract	1971 Aug.	1 1		.	363 689	Lot 5, Block 5, City of Baraboo for. Adams.
	HERRITZ	Judith Harland		Commodity Credit Corp.	46228 Fin. St.	1971 Nov.	1	9:00	1 1	FILED	For Sec. Int. see Record. burg. Speedy Lock Crib 900 bu. Cap. NE Sec. 32, Tn.Reeds.
	HERRITZ, Etal	Judith R. Harland D.			380705 Reamor.Agmt		19	2:00	PM	266 493	Volume 228 of Mortgages on page 241.
	HERRITZ	Donna Donovan		General Telephone Company of Wisconsin	381625 Easement	1972 June	1.8		AM	369 29	Pt: SW4SW4 Sec. 28, Pt: NW4NW4 Sec. 33, all Tl2N, RLE, Town Reedsburg.
	_HERRITZ, Etal	Judith R. Harland D.		General Telephone Company of Wisconsin	381626 Easement	1972 June_	1	8:30	AM	369	Pt: NNE & Pt: NE W all Sec. 32, Tl2N, RLE Town Reedsburg.
	HERRITZ, Etal HERRITZ	Harland D.		Production Credit	53221 Fin. St.			2:20		FILED	40 acres more or less of corn Section 32,
	HERRITZ	aulu	Rollin Vict	or Rollin Victor Herritz, e	385432 ux W.Deed	1972 Nov		11:15			Lots 9, 10, 11, except N 25 ft Blk. 4 Thomas' Sec. Add. City Baraboo & Lot 8 Blk. 4, Thomas' Sec. Add.
	all a common adjustment and an adjustment of the common of	Kowley		Reedsburg Equity	389803 Mortgage	1973	1 1	8:30		276	Nanela Pt: NEaNWa Pt: NEaNWa Sec. 32- T12N, Rie.
	HERRITZ	Harland		Warehouse Co-op	390414	197	3			276	Pt: $NW_{\underline{u}}^{1}NE_{\underline{u}}^{1}$ & Pt: $NE_{\underline{u}}^{1}NE_{\underline{u}}^{1}$ Sec. 32, Tl2N, R4E.
	HERRITZ	Harland	<u>.</u>	Monroe Finance Corporation	390445	197	73	8:30		377	
	HERRITZ, Estate		Mildred	Carl Herritz	Cert. Term 390826	197	713 †	1 1		377	Pt: NEHSWH Sec. 13, Tl2N, R3E, w/except.
	HERRITZ	Judith R.		Harland D. Herritz	Q.C. Deed 390827	1973	3	8:30		277	Pt: NE <sup>1</sup> / <sub>4</sub> NW <sup>1</sup> / <sub>4</sub> & Pt: NW <sup>1</sup> / <sub>4</sub> NW <sup>1</sup> / <sub>4</sub> Sec. 32, Tl2N, R4E.
	HERRITZ	Harland D. Judith R.		The Reedsburg Bank	Mortgage 390872	Aug. 1973	3 24	4_8:30		237	Pt: $NE_{\frac{1}{4}}^{\frac{1}{4}}NW_{\frac{1}{4}}^{\frac{1}{4}}$ & PT: $NW_{\frac{1}{4}}^{\frac{1}{4}}NW_{\frac{1}{4}}^{\frac{1}{4}}$ Sec. 32, Tl2N, R4E. $NE_{\frac{1}{4}}^{\frac{1}{4}}NE_{\frac{1}{4}}^{\frac{1}{4}}$ and $NE_{\frac{1}{4}}^{\frac{1}{4}}NW_{\frac{1}{4}}^{\frac{1}{4}}$
	HERRITZ	Harland Donna		Donavon H. Herritz, etux The Federal Land Bank of	W. Deed 390874	Aug. 1973	3	10:55		1 455 277	E & S of town road Sec. 32, Tl2N, R4E.  SW $_{\mu}^{1}$ SW $_{\mu}^{1}$ PT: SE $_{\mu}^{1}$ SW $_{\mu}^{1}$ Sec. 28; S $_{\mu}^{2}$ SE $_{\mu}^{1}$ Sec. 29; S $_{\mu}^{2}$ NE $_{\mu}^{1}$ , Pt:
	HERRITZ	Donavon	William A.		Mortgage 391054	Aug. 1973	24	10:55		→ 284 <b>377</b>	Nane Pt. Elneunwi, Nanasei Sec. 32, Tlan, Rue, etc. Pt. New Nanasei Nanasei Pt. New Nanasei Na
·— .	HERRITZ	Judith R.		Harland D. Herritz	Q.C.Deed	Sep. 1973	4.	8:30	AM	377 592 277	Town road, Sec. 32, Tl2N, RLE.  Pt. NEAWA, N & E of Town road, Pt. NEWA, N of
<del></del>	HERRITZ	Harland D <sub>e</sub>		The Reedsburg Bank The Production Credit	<b>391055</b> <b>Mortgage</b> 392436	Sep. 1973	4	8:30	MA		Town read, Sec. 32, TI2N, RhE.  SW\(\frac{1}{4}\), SE\(\frac{1}{4}\), SE\(\frac{1}{4}\), N of Hwy Sec. 28; S\(\frac{1}{2}\)SE\(\frac{1}{4}\) Sec. 29; S\(\frac{1}{3}\)
. ,	HERRITZ	Donna Donavan		Association of Baraboo	Mortgage	Nov.		2:20	P	686	NEt, Pt: Nonet, Pt: Ednetwit, Nonet Set Sec. 32-12-4, etc
	HERRITZ, Est. by P		н.	Daniel J. LaBansky, etux	11	77		8:05	AM		Pt: $NE_{\frac{1}{4}}^{1}SW_{\frac{1}{4}}^{1}$ Sec. 13, T12N, R3E
	HĘRRITZ	Donna Donavan		Meiroff-Kahn Bonding & Insurance Inc.	395789 Mortgage	1974 June	6	8:30_	AM	282 98	Pt: $NE_{\frac{1}{4}}^{\frac{1}{4}}NE_{\frac{1}{4}}^{\frac{1}{4}}$ , $NE_{\frac{1}{4}}^{\frac{1}{4}}NW_{\frac{1}{4}}^{\frac{1}{4}}$ Sec. 32, Tl2N, R4E
	HERRITZ	Donald W.	Lyla H.	_Farmers_& Merchants_Bank_	403741 Mortgage	0ct.	20	9:15	АМ	290 122	$NW_{4}^{1}NW_{4}^{1}$ Sec. 2; $E_{2}^{1}NE_{4}^{1}$ Sec. 11, T12N, R3E
					1 Pake	1			1		11

FAULTLESS RECORD INDEX GRANTOR DATE OF RECEPTION 1. BOOK GIVEN NAMES GRANTEE DESCRIPTION OF LANDS GIVEN NAMES SURNAME . KIND OF INSTRUMEN 2. PAGE MONTH HOUR 290 Jean M. 403797 Pt:  $SW_{1}^{1}NE_{1}^{1}$  Sec. 2-11-5 The Reedsburg Bank 22 8:30 171 David L. HERRITZ Mortgage Oct 406974 1976 102 Richland Center Federal 8:30 28 Savings and Loan Association Mortgage Apr. 526 Pt: NETNWT & Pt: NENET Sec. 32, T12N, R4E HERRITZ Harland D 108 Jean M. 411004 1976 HERRITZ Robert E. Vertein, etux 3\_ 8:30 AM Pt. SWINEI, Sec. 2-11-5. David L. W.Deed 611 Nov. 411534 109 Jean M. 1976 Lots 14,15,17 Belterra Heights Sub. in Pt: N2NW1 Sec. 36, Tl2N, R5E, Tn. Excelsion Lot 14 Belterra Heights Sub. in N2 NW4 Sec. 36, HERRITZ, Etal David L. Well Agmt. Dec. 1 10:00 Gerald Luther, etal 469 Baraboo Federal Savings 411535 1976 109 Jean M. and Loan Association Mortgage Dec. 1 10:00 AM 471 Tl2N, R5E, Tn. Excelsior HERRITZ David L. Constance 1977 114 414470 Harland D. 175 124 Pt.  $NE_{1}^{1}NW_{1}^{1}$  & Pt.  $N_{2}^{1}NE_{1}^{1}$ , Sec. 32-12-4. HERRITZ Thorp Finance Corporation Mortgage\_ 420986 5 8:30 AM May Western Federal Savings 1978 Pt:  $NW_{\overline{u}}^{1}NW_{\overline{u}}^{1}$  Sec. 7, Tl2N, R4E. 6 10:00 AM 187 and Loan Association HERRITZ Kenneth Mary Jane Mortgage Feb. 425196 1978 130 Lot 4 & Pt: Lot 3 Blk 11 Vil. Rock Springs form. Ableman W. Deed. 745 HERRITZ Robert L. Danner, etux 3:15 Emil Myrtle Aug. 1978 Baraboo Federal Savings 425545 131 11 3:00 and Loan Association Mortgage  $\mathbf{P}_{\mathbf{M}}$ ~306° Pt:  $SW_{\frac{1}{4}}^{\frac{1}{4}}NE_{\frac{1}{4}}^{\frac{1}{4}}$  Sec. 34, Tl2N, R6E, Vil. West Baraboo HERRITZ, Etal Philip V. Aug. Pt:  $SE_{\mu}^{1}SW_{\mu}^{1}$  Sec. 28;  $SW_{\mu}^{1}SW_{\mu}^{1}$  Sec. 28;  $S\frac{1}{2}SE_{\mu}^{1}$  Sec. 29 Pt:  $SE_{\mu}^{1}SW_{\mu}^{1}$  Sec. 29, Tl2N, R4E, etc. 427104 1978 United States of America Donna L. Donovan H. 18 11:38 Farmers Home Administration Mortgage HERRITZ Oct. Jill Marie Lot 1 Certified Survey No. 861 rec. Vol. 4, page Western Federal Savings .430229. 1979 138 861 loc. NEuNEu, Sec. 32-11-3 Tn. Washington. Lot 5 Blk 5 City Baraboo form. Adams. Volume 363 of Deeds on page 689 & Reel 104 Image 936 HERRITZ Gary\_Harlan and Loan Association\_ \_760\_ Mar. 19 9:30 AM Mortgage 438049 Affidavit 1980 Mar 151 370 11:40 AM Robert E. Hirsch, etux 31 Leonard W HERRITZ 151 438050 1980 Lot 5 Blk 5 City Baraboo form. Adams 31 11:40 AM 371 W Deed HERRITZ Carroll M Leonard W. Beldona L. White Mar 438390 1980 151 8 9:30 Vol. 179 Page 533 HERRITZ, Est. ppl. Trans 592 Harry E. Ella A. Herritz Apr 152 740 Constance L. 438861 1980 Pt.  $NE_{+}^{1}NW_{+}^{1}$  & pt.  $N_{2}^{1}NE_{+}^{1}$ , Sec. 32, Tl2N, R4E. HERRITZ Harland D. The Baraboo National Bank 20 2:30 .E.Sec.Agt May Lot 14 Belterra Heights Sub. in NaNW Sec 36, Tl2N .154 908 1980 \_440269. Jean M. David L. W. Deed 2:45 PM R5E, Tn. Excelsior Helen I. Dorow Aug. HERRITZ Lot 1 Cert. Surv. 1062 Vol. 4 Page 1062 in 1980 Jean M. State of Wisconsin Depart-442722 159 HERRITZ David L. ment of Veterans Affairs Mortgage Dec 15 10:30 254  $NW_{4}^{1}SE_{4}^{1}$  Sec 27-12-5, Tn. Excelsion 159 665 442966 1980 Harland Herritz br.Jdgt. 30 4:00 Abridgment of Judgment HERRITZ. Connie L. Dec

TO LOCATE NAME BY DECEDENCE TO VEYTABLE IN FRONT OF THIS SECTION

RANTOR   GIVEN NAMES   GIVEN	nship 12 North,  City of Baraboo
HEWITT, Estate   Ray R.   Emma M. Hewitt   Ray R.   Emma M. Hewitt   Ray R.   Emma M. Hewitt   Ray R.   Emma M. Hewitt   Ray R.   Emma M. Hewitt   Ray R.   Emma M. Hewitt   Ray R.   Emma M. Hewitt   Ray R.   Emma M. Hewitt   Ray R.   R	City of Baraboo
HEWITT, Estate	City of <sup>B</sup> araboo
HEWITT, Estate	City of Baraboo
HEWITT   Elizabeth   Edward W. Hewitt   W. Deed   Nov. 28 3:45 PM 661   336	
HEWITT Floyd R. Wilbur Deppe W.Deed April 11 10:30 AM 132 Part NE Sw Sec. 1, T11N, R6E  June  HEWITT Benneth Hazel.  HEWITT, Etal Celia, Elmer, Paul Ned A. Baker, etux Sec. 1, T11N, R6E  Ardis HEWITT Edward W. Elizabeth Hewitt Sec. 36, T12N R6E  HEWITT Elizabeth Edward W. Hewitt, etux W.Deed Nov. 8 3:40 PM 354 Pt: Ws SE NE Sec. 36, T12N R6E	457.
HEWITT   Kenneth   Lon Mortimer   Satn.   Apr.   19   1:00   PM   709   Volume   225 of Mortgages on page   Satn.   Apr.   19   1:00   PM   339   Lots 1, 2, 3, Block 6, Village of Sept.   22   1:45   PM   334   Formerly Vialage of Lyons.   Ardis   Edward W.   Elizabeth   Hewitt   W.   Deed   Nov.   8   11:20   AM   352   Pt: W   SE   NE   Sec.   36, T12N   R6E   Sec.   36, T12N   R6E   Satn.   Apr.   19   1:00   PM   709   Volume   225 of Mortgages on page   Lots 1, 2, 3, Block 6, Village of Sept.   22   1:45   PM   334   Formerly Vialage of Lyons.   Solution   Sept.   22   1:45   PM   334   Formerly Vialage of Lyons   Sept.   Sec.   36, T12N   R6E   Sec.   36, T12N	457.
Ardis HEWITT HEWITT HEWITT  Ardis Edward W. Elizabeth Hewitt  Bedward W. Hewitt, etux  Bedward W	f West Baraboo
HEWITT Edward W. Elizabeth Hewitt W.Deed Nov. 8 11:20 AM 352 Pt: W2 SE4 NE4 Sec. 36, T12N R6E  357412 1967  HEWITT Elizabeth Edward W. Hewitt, etux W.Deed Nov. 8 3:40 PM 354 Pt: W2 SE4 NE4 Sec. 36, T12N R6E	
HEWITT Elizabeth Edward W. Hewitt, etux W. Deed Nov. 83:40 PM 354 Pt: Was SE4 NE4 Sec. 36, T12N R6E	
HEWITT Edward W. and Loan Association Mortgage Nov. 8 3:40 PM 258 Pt: 1967 Bela Sec. 36, T12N R6E, 357855 1967	<u> </u>
HEWITT   Elizabeth   City of Baraboo   W.Deed   Dec. 13 2:15 PM   68   Part SE	
HEWITT Edward W. City of Baraboo W. Deed Dec. 13 2:15 PM 71 Part SELNE Sec. 36, T12N, R6E, 359218 1968 342	ETC
HEWITT El izabeth City of Baraboo W.Deed Apr. 5 4:10 PM 651 Part SENE 36-12-6; City Baraboo;	
HEWITT Elizabeth Harold J. Machtan L.Cont. Oct. 11 9:40 AM 516 Part SENE, Sec. 36, T12N, R6E; Ci	
3627\17   1968     3\17	il .
Baraboo Federal Savings 3630514 1968 249	
HEWITT Dorothea P. and Loan Association Mortgage Nov. 21 4:00 PM 290 Lot 13, Ott's Add. to City of Bara	
366873 1969 352	har anoo∳
HEWITT Farma M. Percy O. Good, etux L.Cont. Sept. 5 11:15 AM 174 Part Sw 5 Sec. 35, T12N, R6E;	₽ R
HEWITT, Estate By Adm. Elizabeth Harold J. Machtan Deed Sept 19 1:50 PW 351 Pt:SEANE Sec. 36, T12N R6E City 367113 1969	
HEWITT, by Co-Ad. Elizabeth Emmett C. Brown, etux Deed Sept. 23 11:50 AM 397 Part SENE Sec. 36, T12N, R6E, Cid	Village
HEWITT, Etal Celia, Arnold, Paul Gordon W. Hodgson, etux W. Deed Apr. 10 2:00 PM 428 Lot 6, Blk 6, Village of West Bara	aboo, form/Lyons
HEWITT, Estate   Elizabeth   Dorothy Schubring, etal   Fin. dgmt.   Apr. 28   10:10AM   696   Elizabeth   Sec. 36, 12N M6E Ci	
HEWITT, Estate, By/ Elizabeth Jerome G. Sefkar, etux Adm. Deed Apr. 28 10:10AM 704 Pt: SE4 NE4 Sec. 36, T12N R6E City  Ardis M. Baraboo Federal Savings 369926 1970 255 Pt: Was SE4 NE4 Sec. 36-12-6 City	cy-of-Baraboo of Baraboo
HEWITT Edward W. and Loan Association Mortgage May 1 1:55 PM 620 Pt: SEANE Sec. 36-12-6, City of E	araboo.
HEWETT James E. State Bank of Cazenovia Mortgage June 15 8:30 AM 289 Lot 15 Hummingbird Add to Lake Red  Ardis M. 373461 1970 259	stone_Subetc
HEWITT Edward W. Clarence Weinke Mortgage Jan. 7 2:55 PM 122 Pt: SE NESec. 36, T12N R6E.	of Lyons
HEWITT, Estate Eugene Annie Hewitt Cert.of Term. Jan. 12 9:55 MM 126 Lot 1 Blk 13 Village of West Barak Ardis M. Baraboo Federal Savings 373541 1971 360 Undivided 7/15 int. in: Pt: SE4 M	oo formerly Village
Ardis M.   Baraboo Federal Savings and 380863   1972   368	The state of the s
HEWITT Edward W. Loan Association W. Deed Apr. 27 3:45 PM 251 Pt: W-SE-ANE-4 Sec. 36, 412N, R6E,  382166 1972 369	.
HEWITT Dorothea P. Walter V. Robert G. Brown, etux W. Deed June 22 2:45 PM 386 Lot 13, Ott's Add. City of Baraboo	
HEWITTER 1. Dorothea P. Walter V. Robert G. Brown, et al Satn. July 13 12:45 PM 513 Volume 268 of Mortgages on page 383790 1972	
HEWITT Edward W. Leonard E. Kluge, et al. W. Deed Sept. 5 10:40 AM 705 Pt: SE4 NE4 Sec. 36, T12N R6E City 384006 1972 371 Lots 11 and 12, Block 6, Village	of Baraboo, etc.
HEWITT, Etal Celia E. Paul L. Homer A. Heslep, etux W. Deed Sept. 14 9:40 AM 133 Formerly Lyons Hazel, Irma, Arnold 384007 1972 371 Lots 11 and 12, Block 6, Village	
HEWITT, Etal Elmer Homer A. Heslep, etux W. Deed Sept 11 9:40 AM 134 formerly Lyons.	
HEWITT	·
HEWITT Rex Fredrick A. Nehring, etux W. Deed Oct. 9 4:15 PM 508 Lot 3 Blk 1 Holt's Add Village of Baraboo Federal Savings and 386188 1972 272	
HEWITT Edward W. Loan Association Mortgage Dec. 18 1:35 PM 525 Pt: SE NE Sec. 36, T12N R6E  Ardis M. Baraboo Federal Savings 387303 1973 273	
HEWITT Edward W. and Loan Association Mortgage Feb. 26 1:30 PM 513 Pt: SE NE Sec. 36, T12N, R6E, 0 387391 1973 374 SW SE SE SE W SE W SEC. 35,	TION, RIE; NENW
HEWITT, Etal Shirley Marklein Lawrence I. Marklein, ethx W. Deed Mar. 1 1:20 PM 282 NE% Sec. 2, T9N, RuE, etc.  Betty M. Betty M.	
HEWETT James E. State Eank of Cazenovia Mortgage June 18 8:30 AM 711 Lot 15, Hummingbird Add. to Lake	
TOTAL PROPERTY AND A CONTROL OF THE PROPERTY AND A CONTROL OF THE PROPERTY AND ADDRESS	. · · · · · · · · · · · · · · · · · · ·
HEWETT, Estate James E. Betty M. Hewett Cert. Term. Feb. 27 8:30 AM 573 Lot 15, Hummingbird Add. Lake Re Pamela K. United States of America 395625 1974 281	
Michael E. Farmers Home Administration Mortgage May 30 10:15 AM 702 Lot 2 Blk 2 A.G.Tuttle's Sub. City 396709 1974   383	
HEWITT, Est. by Per Rep. Verne A. Ralph B. Krainik, et al Per Rep Deed July 25 1:07 PM 558 Lot 4, Blk, 1 Hill's Add. City of	11 .
HEWITT Emma M. Percy O. Good, etux W. Deed Nov. 4 1:50 PM 388 Pt: SWμSWμ Sec. 35, T12N, R6E, e-	· .
HEWITT Michael E. The Baraboo National Bank C.R.E.S.Agt. Apr. 30 4:00 PM 621 Lot 2 Blk 2 A.G.Tuttle's Sub. Cit	y_Baraboo

GENERAL INDEX-GRANTOR FAULTLESS RECORD INDEX GRANTOR DATE OF RECEPTION 1. BOOK GIVEN NAMES GRANTEE DESCRIPTION OF LANDS GIVEN NAMES SURNAME KIND OF INSTRUMENT 2. PAGE 410162 1976 107 23 8:50 ΑM 350 Harless M. Rethard, etux Satn. Sep Volume 268 of Mortgages on page 729 HEWITT George Mary 118 Pamela K. 417019 1977 Lot 2 Blk 2 A.G. Tuttle's Sub. City Baraboo Michael E. Frank H. Miotke, etux W. Deed Aug. 12 2:35 PM · 206 HEWITT Pamela K. 418745 977 120 20 2:27 755 Mortgage Oct. PM The Baraboo National Bank Pt:  $NW_{u}^{1}SW_{u}^{1}$  Sec. 36-12-6 HEWITT Michael E. 123 Pamela K Baraboo Federal Savings and Loan Association 420675 197 3:05 679 Mortgage Jan 20 PΜ Lot 3 Scenic Heights Sub. City Baraboo Michael E. HEWITT 1978 Feb. 124 811 Pamela K. 421392 W. Deed 27 11:40 AM Lot 3 Scenic Heights Sub. City Baraboo Michael E. Frank A. Binter, etux HEWITT 1978 Lot 13 Holt Pine Acres Add. 1 Tn. Delton in  $NE_{\mu}^{1}SE_{\mu}^{1}$  Sec. 8-12-6. Vol. 379 of Deeds on page 213 421946 125 PM Harold Holt Affidavit Mar. 21 3:35 633 HEWITT Edward W. Lot 12 Scenic Heights Sub. in NW LNE & NE LNE L 422399 197B 126 Pamela K. Michael E. 10:00 456 Sec. 35, Tl2N, R6E, City Baraboo 12 AM The Baraboo National Bank Mortgage HEWITT Apr. Pt: Lot 1 Blk 4 Peck's Add. City Baraboo being Pamela K. 422400 1978 126 458 Pt:  $NW_{4}^{1}SW_{4}^{1}$  Sec. 36-12-6 The Baraboo National Bank C.R.E.S.Agt 12 10:00 AM Michael E. HEWITT Apr. 422784 127 1978 45 Pt:  $SE_{4}^{1}NE_{4}^{1}$  Sec. 36, Tl2N, R6E, City Baraboo 28 10:45 AM City of Baraboo W. Deed Apr. HEWITT Edward Pamela K. 423462 1978 128 24 106 Pt. lot 1 Blk. 4 Peck's Add. City Baraboo. Michael E Douglas E. Schoephoerster, etux W.Deed May 3:25 HEWITT 128 State of Wisconsin, De-423586. 1978 30 9:35 316 Lot 8 Blk. 1 Peck's Add. City Baraboo. HEWITT partment of Veterans Affairs Mortgage May Gerald E.\_ Shirley M. 423734 Ardis M. 1978 128 Pt: SETNET Sec. 36, Tl2N, R6E, City Baraboo W. Deed 2 517 City of Baraboo 3:10 PM HEWITT Edward June 424069 129 Pt: Lot 3 & 4 Blk 2 Warren's Second Sub. City Baraboo Ardis M. 1978 Baraboo Federal Savings Edward W. and Loan Association June 16 2:40 135 Pt:  $SE_{\mu}^{1}NE_{\mu}^{1}$  Sec. 36, Tl2N, R6E, City Baraboo, HEWITT Michael E. Mortgage PM 424133 129 1978 Ardis M. Edward W Pt: SELNEL Sec. 36, Tl2N, R6E, City Baraboo W. Deed June 19 3:50 232 Bradley D. Kunze, etux HEWITT 424516 1978 129 Pamela K. First Federal Savings and Michael E. HEWITT Loan Asscoation of Madison 3 10:30 757 Lot 12 Scenic Height Sub. City Baraboo, etc. Mortgage. July 424821 1978 130 Ardis M. July 17 9:32 219 131 Pt. SETNET. Sec. 36-12-6 City Baraboo. Edward W. Steven A. Greiber, etux AM HEWITT W.Deed Ardis M. Edward W. 425538 1978 Cooper Construction Corporation W. Deed Aug. ובנו 11:25 AM 294 Pt: SELNEL Sec. 36, Tl2N, R6E, City Baraboo HEWITT 1978 427126 133 Ardis M. Pt. SETNET, Sec. 36-12-6 City Baraboo. 19 9:15 AM 719 Frank B. Sterkowitz, etux. Oct. HEWITT Edward W. W.Deed Ardis M. Edward W. The First National Bank 427556 1978 134 Pt: NELSWL Sec. 36, Tl2N, R6E, City Baraboo HEWITT and Trust Company of Baraboo Mortgage Nov. 3 3:20 PM 417 134 427670 1978 8 2:50 PM 588 Edward W. W.Deed Nov. Iot 4. pt. lots 3 & 5 Blk. 2 Warren's 2nd Sub. City Baraboo. Michael E. HEWITT Charles E. Doro, etux 135 360 428114 1978 Pt: Lots 3 & 4 Blk 2 Warren's Second Sub. City Baraboo W. Deed 27 2:50 PM Michael E. Charles E. Doro , etux Nov. HEWITT Edward W. 428632 1978 136 Lot 8 Blk. 1 Peck's Add. City Baraboo 19 4:29 | PM Q.C.Deed 301 Gerald E. Shirley M. Hewitt Dec. HEWITT 1979 140 431267... Satn. 10:30 AM 330 Reel 131, Image 248. HEWITT Edward\_W. Cooper Construction Corp. May 1979 143 433342 Pt. SEuNEu, Sec. 36, Tl2N, R6E, City Baraboo, etc. Lot 12 Scenic Heights Sub City Baraboo in HEWITT Walter V. Neal E. York, etux W.Deed Aug. 1 9:30 AM 147 435889 Pamela K 1979 PM 774 NWLNEL Sec 35-12-6 The Baraboo National Bank R E S Agt 21 2:29 Michael E Nov HEWITT 440461 155 Lot 12 Scenic Heights Sub. NWTNET & NETNET, Pamela K. 1980 R.E.Sec.Ag Aug. 1980 AM 259 Sec. 35, Tl2N, RoE City Baraboo. HEWITT Michael E. Boardwalk Construction Ltd 19 11:05 156 660 Baraboo Federal Savings 441280 Śep 3:20 3d and Loan Association Mortgage Michael E. Pt.  $SE_{\mu}^{1}NW_{\mu}^{1}$  Sec 36, Tl2N, R6E HEWITT Edward W. 1980 158 442539 Lot 12 Scenic Heights Sub in NW NEL & NELNEL Pamela K. Brittingham & Hixon 3 Mortgage Dec 11:10 AM 891 Michael E. Lumber Co., Inc. Sec 35, T12N, R6E, City\_of Baraboo HEWITT

DO LOCATE NAME BY REFERENCE TO KEYTABLE IN FRONT OF THIS SECTION.

	FAULTLESS RECORD INDEX	GRANTOR				DATE	OF BE	CEPTION		H. C. MILLER CO., MILWAUKEE, Y-88384
	SURNAME	GIVEN NAMES A TO K	GIVEN NAMES L TO Z	GRANTEE	1. NO. OF INSTRUMENT 2. KIND OF INSTRUMENT	MONTH	DAY	HOUR PAR	1. BOOK 2. PAGE	DESCRIPTION OF LANDS
					349693	1966			329	SE'A NWA Sec.23, Was SWA SWA Sec.14; SE'A SE'A Sec.15;
	HILL	A	Robert_C.	Ernest G. Hill	Affidavit 349811	May _	.3	10:20 A	365 329	Eta NEta; NEta Seta Sec. 22 all in 11-5 Pt: NWta NWta Sec 23  Pt: Lot 11, Block 22, City of Baraboo, formerly
	HILL	James H. Jr.	***************************************	Wilbur Deppe	Option 351079	May 1966	10	3:00 PM		Adams.
	HILL, Estate		Robert C.	Bertha S. Hill	Cert-Term.	Aug.	2	3:30 P	4 243	Part lots 1 & 2 Blk. 3 Warren's Add. City Baraboo.
		Helen C. Harland H.		John P. Hedges, etux	351545 _W.Deed	1966 Aug.	26	11:00	332 AM 42	Lot 11, Block ,6, Moore & Drown's Add. City Baraboo
	HILL.	Kathryn B., A James H. Jr.	ileen, Thomas F.	Pearl C. Bossard	351791 W.Deed		14	1:45 P		1/2 Int: Part NWASWA Sec. 7, T8N, RuE.
	HIIL	Jeanette E. George B.		Wis. Dells Farmers & Mer. State Bank	352172 Asgmt	1966 Oct		_8:30_AM	333	(Assignment of Vendors Interest in Land Contract) Volume 320 of Deeds on Page 552.
	HILL	Jeannette E. George B.		Farmers & Merchants State Bank, Wisconsin Dells	352173	1966		8:30 AM	237	Part NW4SE4 Sec. 21, Tl3N, R6E. Lots 1 & 2 Block 25, Village of Lake Delton.
	HILL	Florence E. Harold K.		Loren E. Colby, etal	352334 W.Deed	1966 Oct.	5 I	2:20 PI	333	NEINE Sec. 33, TllN, R6E, Township of Sumpter.
	HILL, Etal		Mary	Spring Green Farmers State Bank of	352605 Asgmt Mtg.	1966		10:30 Al	237	Volume 208 of Mortgages on Page 621.
	HILL	Betty B. Calvin E.		Baraboo National Bank	353406	1967	1 1	3:35 P	238	Part $NW_4^1$ $SW_4^2$ Sec. 35, Tl2N, R6E.
	HIIT	OGTATI De	Mabel Max F.	Calvin E. Hill, etux	Mortgage 353405 W.Deed	1967	21.	3:35 PA	334	Part NW SW Sec. 35, Tl2N, R6E.
	HILL	Betty B. Calvin E.			354336	1967			239	Part NW4SW4 Sec. 35, Tl2N, R6E
	•			Phyllis A. DeKoeyer	Mortgage 355015	April 1967			337	Lots 11 & 12, St Lot 10, Block 7, George P. Sanford Add. to Vil. LaValle; Being part SESE 21-13-3;
	HILL, Est. by Ad.	Annie Jeannette E.		June I. Deitrich	m•AdDeed_ 355944					
	HILL	George B.		Farmers & Merchts. St.Bank	Asgmt. L.Con 356224	1967			338	Volume 320 of Deeds on Page 552.
	HILL	Elizabeth	LaDorna J.	Esther M. Mantin	Q.C. Deed 356346	Aug. 1967	22	9:00 AM	.636 242	Lot 2 Blk 3, Orig. Plat Village of North Freedom
	HILL	Jeannette E.	_William R	The Baraboo National Bank	_Mortgage	Aug. 1968	29.	2:25_ PM_		Lot 13, Blk 6, Moore & Drown's Add to City of Barabo
	HILL .	George B.		Gordon_H. Avery, etux	W.Deed	Feb .		30_AM	28_	Lots_1_&_2,_Blk_25,_Village_of_Lake_Delton
	HILL, Estate		Mabel A.	Max:FS::Hill, Assets Assets		n.Jdg	11,1	11:30 AM		Lots 4 & 9, Blk l Village of Tyons now West Baraboo/
	HILL			Harold H. Arndt, etux	Satn.		31	1:00_PM	11	Volume 193 of Mortgages on page 548.
	HILL		LaDorna J. William R.	Louis A. Nolan, etux	360993	1968 July 1968	30	2:30 PM	345 84 248	Lot 13, Blk 6, Moore & Drown's Add to City of Barato
	HILL, Est. by Ex.	Ernest G.		_Lloyd_Dieterle	361902 Asgmt. Mtg.	Sept		_2.:00 PI	92	Volume 140 of Mortgages on Page 430.
	HILL, Estate	Jasper R.		Sara K. Hill	_363003 Cert.of Term	1968 Nov.		11:35 A	347 4371	Lot 8, Blk_10 Orig_Plat_City_of_Baraboo
	HILL, Estate		Sara K.	Sauk County Department of Social Services	_363004 dgmt.Sum.Set	1968 Nov.	19	11:35 AI	347 1 373	Lot 8, Blk 10, Orig Plat City of Baraboo
	HILL .	Aileen		James H.Hill, Jr.	262201.	7068	1 1	10:50AM	1 21.7	Pt:_SW4_NE4_&_NW4_SE4, Sec33, T12N_R6E, etc
٠	HILL		LaDorna J. William R.	Baraboo National Bank	363423 Mortgage	1968 Dec.	26	8:10 AM	557	Sha Lots 7 & 8, Block 1, Wallace's Add-City Baraboo.
	HILL, Estate		Tom F.	Aileen Hill, etal	363898 W-C.₽F.J.	1969 Feb.	ונו	4:30 PM	34 464	8 E NW4; Pt E NW5; Pt SWNE; Pt SWNE NWSE 33-12-6; NENE 33; NWW 34; 12-6; Pt SENE 33-12-6; etc
	HILL	Darlene J.	Robert B.	First National Bank & Trust Company of Baraboo	365031 Mortgage	1969	ll	l	1 251	NaSWa Sec. 10. Tlln. RoE; Except easement;
	HILL	James H. Jr.		Thomas H. Mould, etal	365247 Affidavit	1969 May	21	3:45 P1 8:35 AM	350 2111	
	HILL	Flora Ann	Richard R.	Bernard J. White, etux	366312 W.Deed	1969			351	Pt: Lots 2'& 3, Blk 1, Logan's Add to Village of
``	HILL	Kathryn B.		William R. Losch, etux	366749 L. Cont.			8:15 AM		E2W4; Pt E2 SW4, Part SW4NE4 & NW2SE4, Sec. 33, T12N, R6E; Pt NWW 34-12-6; Pt SENE 33-12-6; Etc.
	HILLS	James H. Jr.			367981	1969			353	
	reduce and described the state of the state	Carol	Marvin B. LaDorna	Wis. Power & Light Co.	368828	1970		.8:00 A1	354	Part Parcel 199, Original Plat of Reedsburg.
	HILL		William	Jerold L. Bolstad, etux	370488	i i		8:15 A1	- 11	1
	HILLS	Carol M.	Marvin B.	City_pf_ReedsburgAssociation	WDeed			.8:00. AM		Being Pt: Assessor's Lot 199. Pt: SWANEA, Pt: NWA SEA, Sec. 12, TIIN RhE.
	HILL	James H. Jr. Helen C.		Westfield-Methodist-Cemeter	y Affidavit	11970	1 1	2:55 PI	250	
	HILL	Harland H.		John P. Hedges, etux	370927 Satn. 371348	1	$\overline{}$	4:15 PM		Volume 236 of Mortgages on page 558.  Lot 1 Blk 10 Village of Spring Green, except 11
	HILL_	Florence_A		Bank of Spring Green	.Mortgage	Aug	ho	_8:30 A	M67	
	HILLS	Carol Mae	Marvin	Reedsburg Farmers & Merchants Bank,	371763 Mortgage	1970 Sept.	3.	.8:30 A	257 M 332	City of Reedsburg.
•	HILLS	Carol Mae	Marvin B.	City of Reedsburg, The	373000 Easement	1970 Dec.	1.	8:30 A	M 486	Ht: Lots 1-2-3-4-5-6, Hills Crest Sub City of Reeds on
· · · · · · · · · · · · · · · · · · ·	.HILL .	James H., Jr	•	Donald F. Gabbei, etux	373138 Satn.	1970 Dec.	1 :	8:30 A	25 M 624	Volume 253 of Mortgages on page 625.
	HILLS	Carol Mae		Farmers & Merchants Bank	373770 Mortgage		3	8:30 A1	• #	Pt: Assessor's Lot 199 City of Reedsburg.
	HILL	a use Aldre Sindanisti i signir taplanishining timboli		Willard CHefty,_etux	374464 W.Deed	1971 Apr.		LO:00 AM	361 103	Pt: Nw Nw Sec.14, TllN R6E; Pt: Sw Nw Sec.14,
	HIIL		LaDorna William	Charles J. Marking, etux	375021 W. Deed			9:40 A1	II .	Wa Wa Na; Pt: NE Nw Sec. 15, Tlln, R6E.
	HILL		LaDorna William	The Baraboo National Bank	375036 Mortgage	1971 May	11	1:10 1	260 1 556	Pt: Nw SE Sec. 11, Tlln, R6E.
	HILL	Florence E. Harold K.		Loren E. Colby, etux	377164	19 <b>71</b> Sept.		2:15 PM	364	Els_NEla & Els_SEla_Sec. 4, Tion R6E.
	By HILL, Incompetent/	Gen.Gdn. Ida		Ralph H. Luck, etal	377642 Gdn's Deed	1971	1 1		364	Pt: SW-NW Sec. 1.T9N R6E In of Prairie du Sac
	HILL, By Gdn.	Ida		Ralph H. Luck, etal	377643 Land_Cont.	L	1 1	ł	1	Why SE NW Sec. 1, T9N R6E. Pt: SW NW Sec. 1, T9N R6E Town of Prairie du Sac.
	HILL	Dorothy H. Edward P.	•	United States of America armers Home Administration	46301	1971 Nov.	5	8:30 A	FILED	Crops, livestock, etc. on FSE SENE & Pt: Es NE 211 LS. 9, T13N, Range 2E.
		Edward P.		THE PROPERTY OF THE PROPERTY O	1 111. 500.	1.04.	-	A DC A	1	Walle - Cho - 79 - Italige - Cho

FAULTLESS RECORD IND **GRANTOR** DATE OF RECEPTION . NO. OF INSTRUMENT 1. BOOK GRANTEE **DESCRIPTION OF LANDS** GIVEN NAMES GIVEN NAMES . KIND OF INSTRUMEN 2. PAGE HOUR MONTH DAY а то к State of "Iscons...
Sr. Department of Natural Option Resources 379223 1971 8 451 NW45W4 Sec. 14, TllN, R6E, Town of Baraboo. 2:25 PM HILL Darlene J. Robert B., Nov. 1971 366 HILL. and Cont. 27. 340 265 Lot 6 Blk 1 Village of Lyons now West Baraboo. Max F. Harold G. Denman, etux \_L:00|PM Dec. 1972 379763 Volume 147 of Mortgages on page 206.
Volume 200 of Mortgages on page 646. Volume 244 2:50 Pm 492 HILL, Estate by Exed. Ernest G. Herman Stanton, etux . Satn. Feb. 379793 265 1972 Roy F. Anderson, etal. 2:45 of Mortgages on page 388. HILL Kathryn\_B Satn. Feb. 379921 1972 Land in Dane County and Land Contract with Loren ... HILL, Estate Florence E. Harold K. Hill ert.Term Feb. 215 Colby, etux - see record. State of Wisconsin(Depart-380125 1972 367... Robert\_B.,\_Sr.\_ment\_of\_Natural\_Resources)\_W.\_Deed\_\_\_\_380139 HILL Mar. 1972 11:55\_AM 404 NW4SW4 Sec. 14, TllN, R6E. Darlene\_J. 367 Lots 1 & 3 of Hills Crest Subdivision, City of\_ . C. Puhl Construction, Inc. W. Deed HILLS Marvin B. 8:30 AM 411 Carol Mar. Reedsburg\_ 380642 1972 368 ILLL Max F. Janet Keylock 14. <u>.78</u>. Volume 324 of Deeds on page 624 ssign.L.C. Apr. \_2:35 PM \_\_380875 .W. Deed \_\_\_368 255 1972 28 8:30 HILLS Carol Marvin B. LaVerne E. Bergman, etux AN Apr. Lot 2, Hills Crest Sub., City of Reedsburg. 381300 1972 James H. Jr. 16 10:30 Lake Delton Development Co 546 Lot 14 First Add Hiawatha at the Dells Sub. Vil. of Lake Delton Affidavit <u>May</u> 369 685 1972 382653. 17 9:00 AM Pt: SEIMI Sec. 1, T9N, R6E. Ralph H. Luck, etal W. Deed . HILL, Estate by Per Rep. Ida M. July LaDorna J. \_369 724 States 7 & 8 Block 1, Wallace's Addition to 1972 382700. July 18 William M. Metcalf, etux W. Deed 9:35 AM Baraboo, form. Adams. HILL William R. The First National Bank & 383165 1972 ,269 Marjory A. HILL, Etal Lot 5 Blk 20 City of Baraboo, formerly Adams. Douglas M. Trust Company of Baraboo Mortgage 9 8:30 AM \_Aug. 216 Pt: SW4 NW4 Sec. 1, T9N R6E Town of Prairie du Sac Personal Representative 1972 383525... HILL, Estate by/ Ida Ralph H. Luck, etal 23 10:40 AM 547\_ Wa SEa NWa Sec.1, T9N R6E W. Deed Aug 👡 Personal Representative 370 549 .383526... 1972 Aug. 23 10:40 AM HILL, Estate by Ralph H. Luck, etal Pt: SW NW Sec. 1, T9N R6E Q.C.Deed 384125 W.Deed -371 186 1972 Max F. Sr. HILL Ludwig Zimmerman 18. Pt: SWi SE Sec. 21, Tl2N R6E 3:10 PM Sept. 384448 1972 9:55 AM Oct. 2 HILL, Etal The Baraboo National Bank 553 Jeffrey G. Mortgage Pt: NE SE Sec. 33, T13N, R5E The First National Bank & 384724\_ 1972 271 HILL Douglas M. Marjory A. Trust Company of Baraboo Mortgage\_ Oct. 12 11:15 AM Lots 7 & 8 Blk 2 Village of Lyons now Vil West Baraboo 32 385387 1972 372 Kathryn B. Pt:SESW4;Pt:SW4W4 Pt: SW4SE4 Pt: SE4SE4 Sec. 28, 121, R6E. William R. Losch, etux Baraboo Federal Savings 8 246 James H., Agreement Nov. 1:30 PM HILL Richard E. Ofstun Mtg: Vol. 260 of Mtgs on page 59 385525... 1972 HILL lames H. Jr. and Loan Association We Lot 4 & all Lot 5 English's Sub City of Baraboo Volume 260 of Mortgages on page 591-Richard Ofstun Nov. Sub. Agmt. Baraboo Federal Savings 385676... 1972 HILL James H., Jr. 22 \_3:10 Sub.\_Agmt. Was Lot 4, all Lot 5 Block 2, English's Sub. City Baraboo and Loan Association Nov. LaDorna 385952 .272 1972 The Baraboo National Bank Mortgage 5... 1:50 PM 314 Pt: NW SE Sec. 1], TllN, R6E. William Dec. HILL 387447.... 273 The FirstNational Bank & 1973 619 Douglas M. Trust Company of Baraboo 5 11:45 HILL, Etal Marjory A. Mor tgage Lot 5, Block 20, City of Baraboo, form. Adams. eed by Rep. 1973 374 Max F. HILL, ESTATE By Per. Harold G. Denman, etux Mar. 20 2:05 PM \_516\_ Lot\_6, Blk.\_1, Vil.\_Lyons, Now\_West\_Baraboo.\_\_ FILED 57851 1973 Building, all attach. fixtures & accessories, assign. HILLS, Etal Carol M. Marvin B. Fin. St. Farmers & Merchants Bank 8:30 May 10 lease etc. on Pt: SEANW Sec. 34, T12N, R6E. Personal Representative 389067 1973 Deed by Perive May 30 9:10 AM 620 HILL, Estate by / Lots 4 & 9, Block 1, of recorded plat of Vil. of Lyons, now West Baraboo. Max F. Eugene H. Kluender, etux Pt:NE4 NW4; Pt: NE4 NW4; Pt:SW4 NW4; Pt: SW4 NW4; Kathryn B. 389608 .... 1973 William R. Losch, etux 25 2:15 PM 253 Pt: SEa NW4, all Sec. 34, Tl2N, R6E. HILL Jun James H.,Jr. Agreement 376 . 389736... 1973 HILLS Carol Farmers & Merchants Bank Volume 375 of Deeds on page 333, doc. #388642. Marvin B. July 2 8:30 AM . 348.  $sgmt_{ullet}Lease_{ullet}$ 376 \_**389737**. 1973 HILLS Carol M. 349 Volume 340 of Deeds on page 48, doc. #357135. Marvin B. Farmers & Merchants Bank sgmt.Int.L.C.July 2 8:30 AM .389853 1973 One-third int. in: Pt: Lot 11, Block 23, City of James H.. 6 HILL, Etal W. Deed Forrest D. Hartmann Baraboo, form. Adams: July 390505 1973 9 10:4d AM Pt:  $NW_{4}^{1}SE_{4}^{1}$  Sec. 21, Tl3N, R6E HILL Albert G. Henrikson, etux W. Deed Aug. 172 George B 390907 1973 Satn. HILL, etal Aug. 27 12:35 PM David W. Putman 312 Volume 257 of Mortgages on page 526. James H. Jr. 391099 377 5 1:50 613 277 Pt:  $SE_{\frac{1}{4}}^{1}NE_{\frac{1}{4}}^{1}$  Sec. 34, Tl2N, R6E. PM HILL, Est. By Per. Rep. Max F. Douglas M. Hill, etux Per.Rep.Deed 391100 Sept. 5 1:50 PM HILL\_ Douglas M. Marjory A. The Baraboo National Bark Mortgage 457 Pt:  $SE_{4}^{1}NE_{4}^{1}$  Sec. 34, T12N, R6E. 378 198 391583 1973 Pt: Lots 1 and 2, Block 3, Warren's Add. to Sept. 27 2:50 PM HILL W. Deed the City of Baraboo. Bertha Raymond J. Jensen, etux 391590 ·197B 378 Helen William J. Turner, etux W. Deed Sept. 28 9:45 AM  $N_2^1$  Lots 1 & 2 Blk. 1, English's Sub., City Baraboo Harland H. 202 Personal Representative 392783 1973 379 HILL, Estate by / Nov. 30 3:25 PM Max F. Max J. Hill, Jr. 343 Pt. SEANEA, Sec. 34, TL2N, R6E. er.Rep.Deed 279 1973 393099 HILL Dec. 20 2:17 PM 431 Pt. SEANEA, Sec. 34, T12N, R6E, Vill. West Barabod Arlene Alice Max J. Jr. The Baraboo National Bank Mortgage Volume 210 of Mortgages on page 546. 393100 1973 279 HILL, etal Arlene Alice Max J. Jr. The Baraboo National Bank Sub.Agmt. Dec. 20 2:17 PM \_**434** 380 Pt. SE4, Sec. 34, T12N, R6E. Vol. 279, Page 431. 393277 1974 James H., 4 56 Pt: Lot 11 Blk 23 City Baraboo, form. Adams. Legal Facilities Corporation W. Deed Jan. HILL, Etal 380 276  $E_{2}^{1}SE_{4}^{1}$ ;  $E_{2}^{1}SE_{4}^{1}NE_{4}^{1}$ ; and Pt:  $E_{2}^{1}NE_{4}^{1}NE_{4}^{1}$  all Sec. 9, Dorothy H 393571 1974 8:30 AM Jan 29 Darwin A. Hill and Contr. T13N, R2E HILL \_ Edward P. 1974 380 394122 Mar. 12 2:48 PM Pt:  $NW_{4}^{1}NE_{4}^{1}$  Sec. 19, T10N, R6E. HILL James H., Jr. George H. Accola Q.C.Deed 711 394332 1974 381 Dorothy H. Easement 394899 Mar 1974  $E_2^1 S E_4^1$ ,  $E_2^1 S E_4^1 N E_4^1$  & Pt:  $E_2^1 N E_4^1 N E_4^1$  Sec. 9, T13N, R2E 26\_8:30 140 HILL, Etal Edward P. airyland Power Cooperative 281 Apr. 24 2:12 PM Pt:  $NW_{\frac{1}{4}}^{\frac{1}{4}}NW_{\frac{1}{4}}^{\frac{1}{4}}$  Sec. 36, Tl2N, R6E Robert G. 212 The Baraboo National Bank HILL Mortgage 282 396041 1974 LaDorna Pt:  $NW_{\overline{\mu}}^{1}SE_{\overline{\mu}}^{1}Sec.$  11, Tlln, R6E  $E_{\overline{\nu}}^{2}NW_{\overline{\mu}}^{1}$ ; Pt:  $NE_{\overline{\mu}}^{1}SW_{\overline{\mu}}^{1}$ ; Pt:  $SW_{\overline{\mu}}^{1}NE_{\overline{\mu}}^{1}$  &  $NW_{\overline{\mu}}^{1}SE_{\overline{\mu}}^{1}$ ;  $NE_{\overline{\mu}}^{1}NE_{\overline{\mu}}^{1}$ ; Pt:  $SE_{\overline{\mu}}^{1}NE_{\overline{\mu}}^{1}$  Sec. 33-12-6, etc. HILL William June 19 1:40 The Baraboo National Ban Mortgage\_ Kathryn B. 383 396535 William R. Losch, etux W. Deed July 16 11:25 AM 443 HILL ... James H., Jr 1974 Affidavit-Rel. Inheritance Tax Lien-Order-W.Deed 397839 384 James Garry, etal HILL James H., Jr Affidavit, etc. Sep. 27 2:30 PM Pt:  $SE_{4}^{1}NW_{4}^{1}$  Sec. 29, T13N, R6E .651

LOCATE	NAME B	REFERENCE	то	KEYTABLE	IN	FRONT	OF	THIS	SECTION.

FAULTLESS RECORD INDEX  G	RANTOR		OD ALIMIT	1. NO. OF INSTRUMENT	DATE OF F	RECEPTIO	N	1. BOOK	DESCRIPTION OF LANDS
SURNAME	GIVEN NAMES A TO K	GIVEN NAMES L TO Z	GRANTEE	2. KIND OF INSTRUMENT	MONTH DAY	HOUR	PART OF DAY		DESCRIPTION OF LANDS
HILL	Darleen	Robert B.	Herbert H. Marks, etux	397906 W. Deed	1974 Oct. 1	11:35	ΑM	384 698	Pt: NEuNeu Sec. 21, Tlln, R6E
		,		398125	1974 Oct. 17		,	284	S\frac{1}{2} Lots 9 & 10 Blk 10 Vil. West Baraboo form. Lyo
HILLS, Etal	nunninter mininganian mitter en men en en en en en en en en en en en en e	Marvin B. LaDorna J.	Hills Crest Corporation	mortgage 400123	1975			286	
HILL	Donna J.	William R.	The Baraboo National Bank	400274	Mar. 14			384 286	Pt: $NE_{\mu}^{1}SE_{\mu}^{1}$ Sec. 2, TllN, R6E.  Baraboo in $NE_{\mu}^{1}NE_{\mu}^{1}$ Sec. 34-1
HILL	Kenneth L.		The Baraboo National Bank North-West	Mortgage 400385	Mar. 2	<b>5 1:</b> 42	PM	482 387	Lots 7 & 8 First Add. Ritz Corner's Sub. Vil.West/
HILL	Darwin A.  Donna	Susan C.	Telephone Company	Esmt. 400698	Apr. 3	1:40	PN	432 387	$E_2^{\frac{1}{2}NE_4^{\frac{1}{2}}SW_4^{\frac{1}{2}}}$ Sec. 9, T13N, R2E, Tn. Woodland
HILL	Kenneth	e and and stade anticolour antico	Joseph I. O'Boyle, etu		Apr. 22_	2:20	PM	674	
HILL	Allen P.	Margaret K.	North-West Telephone Compar	y Easement		9:55	AM	388 199	SEANE, pt. NEANESEL, Sec. 7-13-2, Town Woodlan
HILLS, Etal	· Martine suppossesses transfer were and an are seen as an are the con-	Marvin_B.	Hills Crest_Corporation		1975 May 20	8:30	AM		$S_{\frac{1}{2}}$ Lot 9 & 10 Blk 10 Vil. Lyons ,e tc.
HILL, Estate by Per.	Rep.	Max F.	William Hill, etux	402925 Per.Rep.Dee		11:1	о ам		Undivided one-half int. in Lots 19 and 20 Blk.1 Dells Manor Unit No. 1, Vil. Lake Delton.
HILL	James H. Jr.		Louise Nikols Stevenson, e	403081 al Affidavi	1975 Sep. 15	8:30	MA	390 287	Volume 378 of Deeds on page 516.
HILL		LaDorna J. William R.	The Baraboo National Bank	403137 Sec.Agmt.	1975 Sep. 16			289 344	Pt. $NE_{4}^{1}SE_{4}^{1}$ , Sec. 2-11-6.
HILL	Barbara W.	Robert G.	James M. Haugsby, etux	403139 W.Deed	1975 Sep. 16			390	Pt. $NW_{\frac{1}{4}}^{\frac{1}{4}}NW_{\frac{1}{4}}^{\frac{1}{4}}$ , Sec. 36-12-6, City of Baraboo.
V / / The state of the	A ANNAMARIA PARTITA DE L'ANNAMA PARTITA DE L'A	2 11 THE THE PARTY AND ADDRESS OF THE PARTY ADDRESS OF THE PARTY ADDRESS OF THE PARTY AND ADDRESS OF THE PARTY ADDRESS OF THE PARTY ADDRESS OF THE PARTY ADDRESS OF THE PAR	Saint Paul.	404487	1975			333 291 98	
HILL	Darlene J.	Robert B.	The Federal Land Bank of	Mortgage 404597	Nov. 26			291	Pt: $SW_{4}^{\frac{1}{4}}SE_{4}^{\frac{1}{4}}$ Sec. 10, T11N, R6E Cert. Surv. #115 Pt: $SE_{4}^{\frac{1}{4}}NW_{4}^{\frac{1}{4}}$ Sec. 11, T12N, R4E.
HILLS	Carol	Marvin LaDorn <b>a</b>	Voyageur Group, Inc.	Mortgag <b>e</b> 404864	Dec. 5	8:30		392	Pt: $SE_{\mu}^{1}NW_{\mu}^{1}$ Sec. 34, Tl2N, R6E, etc.
HILL	-	William	Harold R. Krueger, etux	W. Deed 404868	Dec. 19	9:35	AM	9 392	Lot 55 Warren Park Add. City Baraboo
HILLS	Carol Mae	Marvin	City of Reedsburg	W. Deed 405431	Dec. 19	2:00	PM	10	Pt: Assessor's Lot 187 City Reedsburg  Vol. 375 of Deeds on page 653. Pt: E1/8NW Sec.
HILL	James H.,Jr	RAMBERTS SHAROOF ACCOUNTY HARVEST AT SELF LINGUISHED FORMAN STATES	Paul F. Krueger, etux	Affidavit	A DESCRIPTION OF A CONTRACT OF	9:41	AM	204	34, Tl2N, R6E.Pt: $NE_{II}^{\perp}$ Sec. 34, Tl2N, R6E, etc.
HILL	Darlene J.	Robert B.	John Hehenberger, etux	406241 W. Deed	1976 Mar. 17	2:50	PM		Lot 1 Cert. Surv. No. 327 Vol. 2 Page 327being P SW LSE Sec. 10, TllN, R6E
HILL	Allen P.	Margaret K.	Allen P. Hill	409014 W.C.Deed	1976 July 30	8:30	AM	105 633	Pt: $E_{Z}^{1}NE_{4}^{1}$ ; & $NE_{4}^{1}SE_{4}^{1}$ Sec. 7, Tl3N, R2E
HILL	Arlene A.		Max J. Hill	409552 W. Deed	1976 Aug. 23	11:3	MA C	106 451	Pt: $SE_{\mu}^{1}NE_{\mu}^{1}$ Sec. 34, Tl2N, R6E, etc.
HILL	Aileen S. Frank E.		John Rigby, Jr., etux	409799 W. Deed	1976 Sep. 3			106	Spring Green ot 26 Plat First Add. Monument Plantation Tn./
HILL, Etal	Dorothy H. Edward P.	the se se se some some and the recovering control of the control o	Robert Kessler, etal	410535 Well Agmt.	1976 Oct. 12	28:30	АМ	107 884	Lots 66,67,65 Ault's Add. Lake Virginia
•	Geraldine	A SEPARATED ANALOGOUS CONTINUES THAT HE I HAVE RECOGNISHED THAT I	THE ROOM COLUMN	410701 Mortgage	1976 Oct. 19			108	Pt: SE LNW Sec. 27, T13N, R6E, Vil. Lake Delton
HILL	John_A	The second control of the second seco	Bank of Mauston General Telephone	410747	1976		ı	108	A STATEMENT CONTROL OF A STATE OF
HILLS	Carol M.	Marvin B.	Company of Wisconsin, et.	Esmt. 410748	Oct. 22			219 108	Pt: Assessor's Lot 187_City Reedsburg
HILLS	Carol M.	Marvin B.	Company of Wisconsin, et.	Esmt. 411022	Oct. 22			108	Pt: Assessor's Lot 187 City Reedsburg
HILL	James H. Jr.	LaDorna J.	Richard E. Ofstun, etux	Satn. 413302	Nov. 3	3:00	PM	640 112	Volume 260 of Mortgages on page 591.
HILL	- Mark III Mark Anno Mars II II II II II II II II II II II II II	William	The Baraboo National Bank	C.R.E.S.Agt 413947	Mar. 9	1:40	PM	243	Lot 1 Carriage Hills Est. City Baraboo
HILL	Arlene Alice	Max J. Jr.	The Baraboo National Bank G.A. Greenwood			9:55	AM.	113 360 113	Pt. SETNET, Sec. 34-12-6 Vill. West Baraboo.
<b>HILL</b>	Darlene J.	RobertB.	Forest Products, Inc.	W. Deed 414925	Apr. 15	4:07	PM	465	$S_2^1NE_4^1NE_4^1$ Sec. 20, TllN, R6E
HILL	Florence A.		Bank of SpringGreen	R.E.S.Agt.	May 24	8:30	AM		Lot 1 Blk 10 Vil. Spring Green w/except
<b>HILL</b>	Douglas M.	Marjory A.	The First National Bank & Trust Company of Barabo	415393 o Mortgage		2:50	PM	_	Lot 7 & 8 Blk 2 Vil. Lyons now Vil. West Baraboo
HILL	Dennis D.	Pamela G.	First Federal Savings and Loan Association of Mad	415650 ison Mtg.	1977 June 2	0 10:	30	116 M 55	Pt: Lot 3 Blk 6 Peck's Add. City Baraboo
HILL		LaDorna William	Donald N. Tamburi, etux	417462 Land Cont	1977 Aug. 30	4:25	PM	118 824	Pt: $NW_{\overline{u}}^{1}SE_{\overline{u}}^{1}$ Sec. 11, Tlin, R6E
HILLS	Carol Mae	Marvin	Farmers & Merchants Bank	418877	1977 Oct. 26			121	Lots 4,5,6,7,8 Hills Crest Sub. City of Reedsbur
	au au may sig au Anders			Mortgage 419101 W. Deed	1977 Nov. 2			121	Pt: $NE_{+}^{1}SE_{+}^{1}$ Sec. 11, T9N, R6E
HILL, Est. by Per. R	Helen C.		LeRoy E. Bills, etux	420341	1978			123	10 May 10
HILL	Harland H.			Land Contr. 420516	Jan. 3 1978	11:35	ĺ	123	Lot 5 Blk 15 City Baraboo form. Adams EZNW中; pt, NE中SW中; pt. SW中NE中 & NW中SE中; NE中NE中;
HILL, Estate	James H. Sr. Dorothy H.		Tom F. Hill, etal	Fin.Jdgmt. 420943	Jan. 11	3:20	PM	461 124	pt. $SE^{\frac{1}{4}NE^{\frac{1}{4}}}$ ; Sec. 33-12-6, etc. $E^{\frac{1}{2}SE^{\frac{1}{4}}}; E^{\frac{1}{2}SE^{\frac{1}{4}}; E^{\frac{1}{4}}; Pt: E^{\frac{1}{2}NE^{\frac{1}{4}}; Se. 9, T13N, R2E$
HILL	Edward P.		Darwin A. Hill The Federal	W. Deed 420944	Feb. 2	4:10	PM	131 124	
HILL	Darwin A.	Susan C. LaDorna	Land Bank of Saint Paul	Mortgage 421886	Feb. 2	4:10	PM	132 125	Pt: $E_{2}^{1}E_{2}^{1}NE_{4}^{1}$ , $E_{2}^{1}SE_{4}^{1}$ Sec. 9-13-2
HILL		William	Glacier Valley Ford-Mercury	,Inc. W.De	d Mar. 17	4:20	PM	537	Lot 19 and 20 Blk 14 Dells Manor Unit 1 Vil.Lake
HILL		LaDorna J. William	The Baraboo National Bank			3:22	PM		Lot 1 Carriage Hills Est. City Baraboo
HILL	Arlene	Matthew J	Robert W. May	422450 W. Deed	1978 Apr. 13	4:15	PM	126 525	Pt: $NE_{\frac{1}{4}}^{1}SE_{\frac{1}{4}}^{1}$ Sec. 16, T13N, R6E
HILL	Curtis A.	Renee M.	Baraboo Federal Savings and Loan Association	422934 Mortgage	1978	4:00		127 283	Pt. NEuswu, Sec. 36-12-6 City Baraboo.
HILL	a <del>void</del> v <del>al</del> a a a a a a a	LaDorna J. William R.		423187 W. Deed	1978	11:00	l I	127 651	Pt: $NE_{+}^{-1}$ & $SE_{+}^{-1}SE_{+}^{-1}$ Sec. 2, TllN, R6E; Pt: $NE_{+}^{-1}SE_{+}^{-1}$ Sec. 2, TllN, R6E, etc.
Ass A are now in Annearth request a second Administration and Adm	V-41-7 A	,	United States of America	423188	1978			127	Pt: $NE_{\mu}^{1}$ & $SE_{\mu}^{1}SE_{\mu}^{1}$ ; $NE_{\mu}^{1}SE_{\mu}^{1}$ Sec. 2, TllN, R6E, etc.
HILL	Kathleen A.		Farmers Home Administratio	97649	May 12 1978		,	Filed	All accounts, etc. owned or acquired, etc. Pt.
HILLS, etal	Carol M.	Marvin B.	Thorp Finance Corporation		June 12 1978	11:35	AM	_128_	Assessor's lot 199 City Reedsburg, etc.
HILLS	Carol M.	Marvin B.	Farmers & Merchants Bank	Mortgage	June 12	11:00	AM	877	Pt. Assessor's lots 199,200,201 City Reedsburg.

DOCATE NAME BY REFERENCE TO KEYTABLE IN FRONT OF THIS SECTION 70-B GRANTOR DATE OF RECEPTION NO. OF INSTRUMENT воок GRANTEE DESCRIPTION OF LANDS GIVEN NAMES GIVEN NAMES A TO K DAY . PAGE MONTH HOUR SURNAME 423937 128 Assessor's lot 199 City Reedsburg. Lots 4,5, HILLS Marvin B. Thorp Finance Corporation Carol M. Mortgage 12 11:00 AM 879 June 6,7,8 Hills Crest Sub. City Reedsburg, etc. 423938 128 1978 Carol M. Marvin B. Volume 375 of Deeds on page 333. HILLS Thorp Finance Corporation 12 11:00 AM 882 Asgmt.Lease June All accounts, etc. owned or acquired, etc. Pt. 97650 1978 Filed Carol M. Assessor's lot 199 City Reedsburg, etc. June 12 11:35 AM HILLS, etal Marvin B. Thorp Finance Corporation Fin. St. 424045 1978 101 Assign.Leage June 16 9:50 Volume 375 of Deeds on page 333 HILLS Thorp Finance Corporation AM Carol M. Marvin B. The First National Bank 425111 1978 July 28 and Trust Co. of Baraboo HILL, Etal Douglas M. Marjory A. <u>Mortgæg e</u> 1:55 PM 626 Lot 5Blk 20 City Baraboo form. Adams 425699 Production Credit 1978 18 1:40 525 Pt:  $E_{2}^{1}E_{2}^{1}NE_{4}^{1}$ ,  $E_{2}^{1}SE_{4}^{1}$  Sec. 9, T13N, R2E PM HILLDarwin A. Susan C. Association of Baraboo Mortgage Aug. LaDorna J. William State of Wisconsin, Dept. .426765. 1978 160 134 58 Lot 40 Lakewood Park Sub., Sec. 14-11-6 Tn. Baraboo. Certified Survey No. 115, pt SETNWT, of Natural Resources HILL Oct. 1978 Option \_3 8:30 AM General Telephone 427310 HILLS Carol Oct. Sec. 11-12-4 City Reedsburg. Marvin Company of Wisconsin 26 3:25 PM Easement 1978 427648 134 | lot 2 Certified Survey No. 837, rec. Vol. 4, page | 837 loc. NEUSEU, Sec. 21-13-5 Town Dellona. HILL Phyllis E. Leslie C. Holton, etux \_8\_ 8:30 AM 553 W.Deed Nov. 427797 1978 134 Gary L. Hammermeister, Jr., 4:05 HILL Gary Pt: SWLNEL Sec.19, T12N, R7E W.Deed Nov. LaDorna J. Lot 40 Lakewood Park Sub., Sec.14, Tiln, R6E. State of Wisconsin(Dept. 428394 1978 William 8 MA DO:OL of Natural Resources) HILL W.Deed Dec. .842 Pt:  $SW_{\downarrow}^{1}NW_{\downarrow}^{1}$  Sec. 34, Tl2N, R6E Vil. West Baraboo & Mtg. Vol. 249 Page 612 Pt:  $E_{2}^{1}NE_{\downarrow}^{1}$  Sec. 33-12-6 Tn.Baraboo 429380 1979 137 Kathryn B. Hill HILL, Est. James H., Jr Abr.Fin.Jdgt.Jan 29 2:30 PM 466 430001 1979 .38 Marvin B. Hills, etux W. Deed 6 8:30 AM 440 Marvin B. Mar. Pt: SEHNWH Sec. 11, Tl2N, R4E, City Reedsburg HILLS Continental Illinois National 430285 1979 138 Cert. Surv. 115 Vol. 1 Cert. Surv. Page 115 in  $SE_{4}^{\frac{1}{4}}$  NW $_{4}^{\frac{1}{4}}$  Sec. 11-12-4 City Reedsburg Bank and Trust Co. Chicago Mtg. & Sec. 837 21 2:15 PM Carol Mae Mar. HILLS Marvin B. Cert. Surv. 115 Vol. 1 Cert. Surv. Page 115 in  $SE_{4}^{\frac{1}{4}}$  NW $_{4}^{\frac{1}{4}}$  Sec. 11-12-4 & Pt:  $SE_{4}^{\frac{1}{4}}$ NW $_{4}^{\frac{1}{4}}$  Sec. 11-12-4 City Reedsburg Continental Illinois National 430286 1979 Bank and Trust Co. Chicago Asign.Rents Mar. 21 847 2:15 PM HILLS Carol Mae Marvin B. Lot 1 Cert. Surv. 837 in  $N_2 = \frac{1}{2} \operatorname{Sec}$ . 21, 138 430309 1979 22 1:40 880 PM HILLS Phyllis E. Bernard E. Schade, etux W. Deed Mar. Tl3N, R5E, Tn. Dellona 431285 1979 140 Pt. Assessor's lot 187 City Reedsburg. HILLS Carol Marvin B. Kraemer Bros., Inc. 4 3:35 PM Mortgage May 359  $S_{\frac{1}{2}}^{\frac{1}{2}}$  lots 9 & 10 Blk. 10 Vill. West Baraboo. Pt. Assessor's lots 199, 200, 201 City Reedsburg. 431286 1979 140 HILLS Carol Marvin B. Voyageur Group, Inc. 4 Mortgage\_ May | 3:35 |PM\_ 361 Lots 4,5,6,7,8 Hills Crest Sub. City Reedsburg. 1979 431474\_ 140 Mortgage 432873 629 142 Pt. lots 1,2,3 Blk. 1 Orig. Plat Vill. Spring Green. Volume 249 of Mortgages on page 612 HILL Bonnie\_L. Michael\_J. Bank of Spring Green May 1979 8:30 AM 14. 885 Reel 137 Image 466 11 2:30 HILL Kathryn B. Roy F. Anderson, etal Satn. July PM 436235 Baraboo Federal Savings 1979 HILL Curtis A Mortgage 11 2:30 PM 403 Land in City Baraboo Renee M and\_Loan\_Association\_ Dec 1980 149 Cert Surv 115 Vol 1 Page 115 in SE4NW4 Sec 11-12-437081 & Pt  $SE_{u}^{1}NW_{u}^{1}$  Sec 11-12-4 & Pt Assessor's Lot 199, etc. Mortgage 31 10:40 AM 775 HILLS Jan Carol Mae Marvin B Farmers & Merchants Bank 437082 Cert Surv 115 Vol. 1 Page 115 in  $SE_{\mu}^{1}NW_{\mu}^{1}$  Sec 11-12-1980 & Pt SE<sup>1</sup><sub>4</sub>NW<sup>1</sup><sub>4</sub> Sec 11-12-4 City of Reedsburg Cert Surv 115 Vol 1 Page 115 in SE<sup>1</sup><sub>4</sub>NW<sup>1</sup><sub>4</sub> Sec 11-12-4 10:40 AM 785 Farmers & Merchants Bank ssign Rents Jan 31 HILLS Carol Mae Marvin B 149 437083 1980 793 & Pt  $SE_{11}^{1}NW_{11}^{1}$  Sec 11-12-4, etc 31 10:40 AM HILLS Carol Mae Marvin B Farmers & Merchants Bank Mortgage Jan Cert Surv 115 Vol 1 Page 115 in  $SE_{\mu}^{1}NW_{\mu}^{1}Sec$  11-12-4 437084 1980 ssign Rents Jan 31 10:40 AM 802 Farmers & Merchants Bank & Pt SELNWL Sec 11-12-4 HILLS Carol Mae Marvin B 437772 1980 W Deed 14 2:35 PM 902 Lot 1 Cert Surv 752 Vol 3 Page 752 HILL Robert B Elgi A Toman Mar 437597 1980 Robert B. Mineral Lea 5 1:05 PM 296 HILL W.R.DuBois & Son, Inc. е Мау  $NW_{\frac{1}{2}}SW_{\frac{1}{4}}^{\frac{1}{4}}$  Sec 10, TllN, R6E The Federal Land Bank 438854 1980 152 Pt. SWTSET; NESWT; Sec. 10, Tlln, Roe. HILL Darlene J. Robert/B.\_ of Saint Paul 20\_ 1:27 PM 729 Mortgage May 439323 1980 153 The Federal Land Bank Reel 124 Image 132 454 HILL Darwin A. Susan C. of Saint Paul Ream.Agt. June 16 3:55 PM 1980 153 Pt.  $NE_{\mu}^{1}SE_{\mu}^{1}SE_{\mu}^{1}$  Sec 2, TllN, R6E and Pt.  $NE_{\mu}^{1}SE_{\mu}^{1}$ 439373 19 9:00 AM 531 Sec. 2, TllN, R6E Mortgage June HILL Kathy Scott W. Wisconsin Finance Corp. 1980 441025 Richland Center Federal 273 HILL Savings and Loan Association Mortgage Sep 16 8:30 AM Pt.  $S_{2}^{1}SE_{4}^{1}$  Sec 3, T13N, R2E Darwin A. Susan C. 156 274 441026 198¢ HILL Land Contr. Sep | 16 | 8:30 AM  $E_{2}^{1}SE_{4}^{1}; E_{2}^{1}SE_{4}^{1}NE_{4}^{1}; pt. E_{2}^{1}NE_{4}^{1}NE_{4}^{1} Sec 9, T13N, R2E$ Darwin A. Susan C. Paul Smith, etux 441359 1980 Betty B. 156 The Baraboo National Bank Asgmt.L.C. 441667 Reel 150, Image 361. Reel 128, Image 879. 3 HILL Calvin E. 3:05 PM 783 Oct. 198q 157 371 HILLS, etal Carol M. Marvin 20 8:30 AM Thorp Finance Corporation, etal Agmt. See Record. Oct. 441668 1980 157 375 157 877 Carol M. 20 8:30 HILLS Marvin B. Thorp Finance Corporation Asgmt.Leas Oct. Volume 375 of Deeds on page 333. 442027 1980 Pt. Lot 3 Simon's Add. Vil. Prairie du Sac 8:30 AM W. Deed Nov. 6 HILL Emma A. Donald G. Schwarz, etal 442666 CRES Agt 1980 Dec 10 1:35 PM HILL Arlene Alice Max J., Jr. The Baraboo National Bank Pt.SELNEL Sec 34, Tl2N, R6E, Vil. West Baraboo

GENERAL INDEX-GRANTOR 🖙 LOCATE NAME BY REFERENCE TO KEYTABLE IN FRONT OF THIS SECTION. DATE OF RECEPTION NO. OF INSTRUMEN DESCRIPTION OF LANDS GRANTEE GIVEN NAMES 2. PAGE SURNAME . KIND OF INSTRUMENT HOUR MONTH 348285 1966 W 50 feet of Lot 8 Block 12, Moore and Drown's Barbara K. Jan Addition to the City of Baraboo. W.Deed 12 4:10 PM HINTZ Bradley K. Lorene J. Harrison 330 48 1966 350133 Reinhart Reinhart Hinze HINZE Affdt. 1 3:45 Part SE4 Sec. 21, Tl2N, R5E; PM June 1966 Mildred 330 350134 HINZE James W. Seymour Reinhart 49 1 3:45 PM W.Deed June 235 308 350143 1966 Lot 15, Block 7, Dwinnell's Addition to the City HINZE Gene K. The Reedsburg Bank Lois E. June 1966 Mortgage \_8:30\_AM 235 Wisconsin Department of Lot 15, Block 7, Dwinnell's Addition to the City 3501山 Lois E. HINZE Gene K. Veterans Affairs 310 of Reedsburg. <u>Mortgage</u> Jime Mildred 1966 .330 Pt: SE4 Sec.21, Tl2N R5E. 350340 299 330 HINZE Reinhart .15| 3**:**40\_PM: James\_W.\_Seymour W.Deed June. 350654 1966 July 1966 576 Lot\_4, Blk. 2 Wallace's Add. to City of Baraboo, etc. W.Deed 6 4:30 PM Carl H. Kruse, etux Edward A. HINZ,\_Etal Marie Lot 3 Rambow's Add., City Baraboo; Part N2NE4 Sec. 1 352597 333 Rodney C. 461 TllN, R6E; City Baraboo. HINTZ Charles E. Fisher, etux 14 8:10 W. Deed Nov. AM Affidavit of Adverse Possession) 333 1966 .352830. Aff.Ad.Poss Nov. 352910 1966 716 Pt: E NW Sec. 21, T13N R6E. HINES Ralph M. Ray E. Olson, etux 30 11:15 ΑM Grace E. Clifford L. 238 Part  $\mathbf{E}_{2}^{\frac{1}{2}} \mathbf{S}_{2}^{\frac{1}{2}}$  Lot 10; Part  $\mathbf{S}_{2}^{\frac{1}{2}}$  Lot 9, Block 3, W. H. MA 9:30 Baraboo National Bank Dec. HINZ Jacobs Subdivision, City of Baraboo. 183 Mortgage. 334 1966 353092 Ida M. DeKeyser Po.ofAtty. 354539 23 9:45 AM 234 Powerof Attorney SeeRecord HINZ Dec. George F. Farmers & Merchants State Bank, Wisconsin Dells \_240 44 Lot 3 of Certified Survey #5, located in Outlot 1967 Russell L. HINZE Genevieve A April 1967 Mortgage 355065 2, First Add. to Hiawatha at the Dells, etc... 26 8:30 Grace E. Clifford L. 337 200 N 108 feet of Lots 7 and 8, Block 3, W. H. Jacob's Subdivision, City of Baraboo. John E. Higgins HINZ 31 4:10 W.Deed May Suzette J. 340 Pt: Lot 11, Blk 12, Moore & Drown's Add to City\_ 357317 1967 HINTZ Rodney C. Jr. Robert M. Savoy, etux of\_Baraboo. 275 W.Deed 357453 Nov. 8:00-Janice L. 1967 243 Edward A. The Baraboo National <sup>D</sup>ank Pt: N's NW's; also NW NF all Sec. 3, Tl2N R6E HINZ, Etal Nov. 1967 288 244  ${ t Mortgage}$ 357974 Satn. Volume 159 of Mortgages on Page 518. ESW4NE4; ESW4NE4 Sec. 17; HINZ Ella 22 10:35 AM 19 341 Edward A. Hinz, etux Dec. 357976 W.Deed Janice Walter P. Schulze, etux 212 Part Stars Part SESW Sec. 8; All TILN RSE: 22 10:35 AM IINZ Edward A. Dec. 244 Janice L. 358980 1968 HINZ, Etal Edward A. 20 8:55 AM 450 244 Alfred R. Keyes, etux Part Els SEls Sec. 26, Tl2N, RLE; L.Cont. Mar. 1968 359009 HINZE Betty A. LeRoy T. Farmers & Merchants Bank 686 Lot 3, Block 13, Clark's Second Add; City Reedsburg. 22 8:30 AM Mar. Mortgage 1968 343 53 359345 Q.C.Deed HINZE Donald F. Beverly A. George Wagner, etux 16 3:00 Part W2 NW4 SE4 9-12-6; Apr. 245 359764 1968 May 1968 16 8:30 AM INZ 530 Pt: NE NW Sec. 7, Tl2N RLE. Linda Mortgage Gary Capp-Homes, Inc. 247 361322 HINZE Mortgage 20 | 8 : 30 MA Aug. . 299 Lot 2 Block 1, Kingsley's Add-Vil. Lake Delton. Russell L. Bank of Wisconsin Dells Genevieve A. 1/12 int in: ½ int in Lots 3,4, & 5 Blk 9, & 361577 1968 -345 560 248 Lots 1,2, & 3 Blk 10, Village of Loganville. .30.|3:50\_ Cheryl Garvin Gdn's Deed Aug. 1968 PM HINZ, By Spl. Gdn. Harold Spohnholtz 362275 39<u>1</u> 347 0ct. 1968 9:00 AM. Volume 210 of Mortgages on page 292 deline Richard D. Costerisan, etuk Satn 363344 Undivided 1/3 Interest: Part SW4 NW4 Sec. 28-12-5; 655 17 9:10 AM HINTZ, Estate Cert. Heir. Helen Ide, etal Dec. Bert C. 349 1969 364955 HINZ 720 Eva Helmer W. Erickson, etux W.Deed 2 8:30 AM No Lot 8 All Lot 9 Block 3, Vil. North Freedom. May .365328\_ 1969 INZ Linda The Reedsburg Bank  ${ t Mortgage}_-$ May\_ \_26\_10:55AM \_60**1** Pt: NE4-NW4-Sec. 7, T12N R4E-Gary 365903 1969 IINZ George F. By Atty in fact Robert R. Slaney, etux Land\_Cont \_1 2:00 PM \_\_58\_ Lot 4, Draper's Sub. Village of North Freedom. July. \_366472\_ 252 1969 Volume 230 of Mortgages on page 397.

Lot 3, Cert. Survey #5 in Outlot 2, First Add to Hiawatha at the Dells in SENE 16-13-6; ETC... \_8:30 AM ..689, HINES R.M.= Satn. 366529 Aug. 6! Duck\_Trails,\_Inc. 8:30 AM Genevieve A. Bank of Wisconsin Dells Aug. HINZE Russell L. Mortgage 354 661 1970 369058 W. Deed Nanwa; Wa NW ME Sec. 17, Tlln, R5E; Ella 6 HINZ Mar. 2:45 PM Edward A. Hinz, etux NaN 4, Wa NW NE AND Sec. 17; Part SE SW Sec. 8, Janice 255 203 1970 369059 Edward A. Ella Hinz 6 2:45 PM Mortgage Mar, All\_TllN, R5E; 355 200 355 637 1970 369292 Robert R. Slaney, etux HINZ, By Atty. in Fact George F. Lot 4, Draper's Sub., Vil. North Freedom. W.Deed 369793 W. Deed Mar. 1970 20 11:10 AM Janice L. Edward A. | 10:35 AH Bert P. Munthe, etux 23 Apr. SW NW Pt: NW SW Sec. 25, TllN, R5E. HINZ, Etal Grace E. 1970 370998 357 Lot 7 & Els Lot 8 Blk 3, W. H. Jacobs' Sub. City-Barabox Clifford L. Thomas E. Kleist, etux W.Deed HINZ Pt: NE4 SE4; Pt: E2 SE4; N2 NN4 SE4; NE4 SW4 1970 371019 Janice L. HINZ, Etal ll\_Sec.\_26,\_TllN,\_R5E. July 16. 1:55 PM .W. Deed <sub>-</sub>333. Edward A. Irvin E. Kowalke, etux 1970 ..371451 ... 358 E'z SE'4 Sec. 7; Wz SW4 Sec. 8, all TllN, R5E. PM 23 ... Affdvt.\_ .3:15 Edward A. Myrla Fuchs, (Fox), etc. Aug. 13 HINZ. Pt: Lot 1 PXXXXXXXXBlock 2 Remington Jacob's Thomas and Prentice Re-Sub. Pt: Lot 4 Blk 2 Jacob's Su 371708 W. Deed Janice L. Edward A. 358 1970 4:50 PM 226 Aug. HINZ, Etal Raymond H. Frank, etux\_ Pt: SW4 SE4, Sec. 31, T13N R7E; NW4 NE4; SW4 NE4; Janice L. \_37**17**35. 1970 3:00 PM \_\_249.. Sept. NW SE Sec. 6, Tl2N R7E. HINZ, Etal Edward\_A. Arlan\_C.\_Dunse,\_etux\_ .W.Deed .371998 1970 Lot 2 Blk 1 Kingsley's Sub. Village of Lake Delton INZE enevieve A. Russell L Richard E. Wallace, etux W.Deed Sept 1970 358 .372270 Janice L. 1:35 PM 663 Sec. 26, Tlln R5E. Richard F. Klemm, etux Oct. HINZ, Etal Edward A. W.Deed 374636 260 1971 Satn. 377111 279 262 Volume 259 of Mortgages on page 744 Edward A. Janice L. Apr. 1971 19 4:45 PM Dennis O. Thurow, etux HINZ Volume 257 of Mortgages on page 322 31 |11:10 |AM| 729 Arlan C. Dunse, etux Satn. HINZ, Etal Edward A. Aug. 1971 264 Lot 2, Block 1, Mrs. V. W. Wheeler's Addition to 378302 108 City\_of\_Baraboo\_ The Baraboo National Bank 1 2:10 PM Barbara K. Mortgage Nov HINTZ Barbara A. Harold United States of America .379415. 1972 .265 Pt: SE SW Sec. 24, T12N R5E. HINZE Farmers Home Administration Mortgage -238 Jan 266 322 380443 1972 The Baraboo National Bank Mortgage 3 10:45 AM Pt:\_SW4\_SW4\_Sec.\_35, T12N\_R6E

Apr.

1972

May\_

26 1:45 PM

703...

Pt:\_E's SE'4-Sec.-26,-T12N-RLE

381534

W.Deed

Alfred R. Keyes, etux

Edward A.

Janice L.

Edward A.

HINZ, Etal

HINZ, Etal

FAULTLESS RECORD IN GRANTOR DATE OF RECEPTION NO. OF INSTRUMENT 1. BOOK GIVEN NAMES A TO K GIVEN NAMES L TO Z **GRANTEE** DESCRIPTION OF LANDS 2. PAGE . KIND OF INSTRUMEN DAY HOUR MONTH 382805 370 74 W. Deed The Baraboo National Bank 24 10:0\$ Edward A. HINZ, Etal July Lot 4, Blk. 39, City of Baraboo form. Adams. 382811\_ W. Deed 1972 370 Edward A. Michael A. Haller, etux 21 Pt: SW4SW4 Sec. 35, T12N, R6E. HINZ, Etal July 10:55 \_77\_ 382931 1972 Lot 3 Certified Survey No. 5 in Outlot 2. First Add 269 HINZE Geneviève A. Russell L. Bank of Wisconsin Dells .8:30 AM Mortgage:.. July. 31 to Hiawatha at the Dells in SE' NE' Sec. 16. TI3N REE etc. \_\_20 Beverly A. The First National Bank & 383334-1972 269 Donald F. HINZE Trust Company of Baraboo \_9:20 AM 321 Pt: Ez S. Sec. 9, Tl2N R6E Mortgage. \_Aug .. ..384167... 1972 -371 HINTZ, Estate Charles A. Blanche L. Hintz inal Jdgmt \_Sept | 20. 235 Lot 7 & 8 Blk 5 Fourth Unit Dells Manor Tn Deltonudith M. Sparta Federal Savings and Pt: Lots 1,2, & 3 Blk 2 Ellinwood & Stone's Add City of 384522\_ 1972 .270 -625 371 581 HINZE Edward J. Loan\_Association\_ Mortgage 384728 -4-10:20 Reedsburg,-Pt:-SW4-NE4-Sec.9,-T12N-R4E,-etc.-AM Robert L. French, etux W. Deed 12 2:05 PM Pt: WaNW Sec. 20, Tl2N, R7E. HINZ, Etal Edward A. Oct. 272 717 386458... 1973 (4) 3:15 PM HINZE Genevieve A Russell I Richard E. Wallace, ethx Satn.. Volume 257 of Mortgages on page 505. Jan. Baraboo Federal Savings .386462... 1973 272 HINZE Jan. 4 Russell L. and Loan Association 3:15\_ 719 Lot 2, Blk. 1, Kingsley's Sub. Vil. Lake Delton. Genevieve\_A. Mortgage 1973 386736 273 HINZ Gary Linda The Reedsburg Bank Jan. 19 12:20 Mortgage PM Pt:NE' NW Sec. 7: T12N, R4E. 143 387673 1973 .374 W. Deed HINZE Genevieve A Russell L. Mar. 19 Lot 2, Blk. 1, Kingsley's Sub. Vi. Lake Delton. Edward E. Wojnicz, etux 10:45 The Baraboo National Bank Consumer Real Karla F. [1973 274 HINZE A. Alan 8:10 AM Pt: NWASE Sec. 35, T13N, R5E, Tn. Dellona Apr 4 309 Est. Mtg. 388394 Janice 1973 274 HINZ Edward A. Walter P. Schulze, etux Apr. 27 11:30 Volume 214 of Mortgages on page 25. Satn. .637 388738 1973 275 Ruth\_Louise 14 10:30 AM Pt: Sw4NW4 Sec. 5, T13N, R3E. Bank of Madison Mortgage HINE, Etal 140 May 276 185 389757\_ 1973 HINZ, etal Edward A. The Baraboo National Bank Mortgage 2 10:45 July Nz. Lot 3, Block 6, Peck's Add., City of Baraboo. 276 355 276 Janice 389962... 1973 The Baraboo National Bank R.E. Sec. Agt. July 12 3:00 PM HINZ Edward A. Nawa; Wawanea, Sec. 17, Tiin, R5E. 389981\_ 1973 July 13 3:10 PM Edward A. HINZ, etal The Baraboo National Bank Mortgage\_\_\_ 390608 \_373 Pt., lot 3, Blk. 6, Peck's Add., City of Baraboo. 67 First Federal Savings and Loan Association of Madison Mortgage Aug. Karen 15 8:30 AM Pt:  $SE_{h}^{1}NW_{h}^{1}$  Sec. 8, Tl2N, R6E, Town of Delton. Richard A. HINZE 390897 Janice 197B 27 10:15 AM Mortgage 391860 \_302 278 Edward A. The Baraboo National Bank Aug. 1973 Pt:  $SW_{\overline{u}}^{1}NW_{\overline{u}}^{1}$  Sec. 18, Tl2N, R5E HINZ 11 4:00 PM Cons.Mtg. 243 HINTZZ Barbara K. The Baraboo National Bank Oct tot: 2 Blk. 1, Mrs. V. Wheeler's Add. City Baraboo. 1973 .391925.. HINZ Ella Edward A. Hinz, etux Oct. 16 3:25 PM Nawa; wawanea, all Sec. 17, Tlln, R5E. Q.C.Deed 446 Janice 391927 1973 378 HINZ Edward A. James R. Meyer, etux Land Cont. Oct. 16 3:25 PM 447 W-2W-2NE4. N-2W4. 17-11-5. Pt. SE-2SW4, 8-11-5. 392650 .379 1973 Q.C.Deed Harold L. Hinze HINZE Barbara A. Nov. 21 1:20 PM Pt:SE SW Sec.24, Tl2N, R5E.
N2 Lot 3 Blk 6 also Pt: Lot 3 Blk 6, Peck's Add. 392689 379 1973 3:10 Edward A. James T. Toberman, etux W. Deed Nov. 26 PM 276 City Baraboo. HINZ, Etal 393143 279 Arlene 1973 Monroe Finance Corporation 26 11:05 A Dec. / Pt: SWanwa Sec. 25, Tl2N, R3E HINZE Harold .Mortgage The First National Bank 394234 1974 HINZ 2:30 PM Judy Rex R. Mortgage Mar. 19 加**3** 382 & Trust Company of Baraboo Pt. SEANWA, Sec. 28, Tl2N, R6E. Lots 1, 2, 3 w/except. all Block 11, Village of 1974 395580 28 2:35 PM 420 Ord.Sum.Set. May Rock Springs, form Vil. Ableman
Lots 1 & 2 and Pt: Lot 3 Blk 11, Village of HINZ, Estate Wilbur A. Norma Hinz 396117 1974 383 168 HINZ Dennis F. Ellefson, ethx W. Deed June 24 2:45 Norma Rock Springs form Vil. Ableman. 384 397297 1974 Joseph J. O'Boyle, # cux W. Deed Aug. 26 1:35 HINZE Lottie 226 Lot 10 Blk 1 H.H. Potter's Add. to City Baraboo 397987 1974 385 7 12:55 W. Deed 33 Pt:  $NE_{\mu}^{1}NE_{\mu}^{1}$  Sec. 11, T12N, R7E HINZ, Etal Edward A. Richard L. Nusser, etux Oct. 398085 Karla F. 1974 W. Deed Pt:  $NW_{4}^{1}SE_{4}^{1}$  Sec. 35, T13N, R5E, Tn. Dellona HINZE Don\_Barreca, etux Oct. 14 8:45 ΑM 132 A. Alan 398234 1974 W. Deed 10:30 AM Pt:  $NE_{\mu}^{1}NE_{\mu}^{1}$  Sec. 11; Tl2N, R7E HINZ, Etal 23 256 Edward A. Leo J. Heiser, etux. Oct. 398634 Affidavit 1974 385 565 HINZ Edward . Charles Hall, etux Nov. 18 12:40 PM Pt. NE4SW4. Sec. 1-12-6. Vol. 301 Deeds, Page 301. 386 575 386 399564 1975 HINZ, etal United States of America Edward A. Contract Supplement, See Record. ont.Supp. 29 8:30 AM Jan. 399563 1975 HINZ, Etal Edward A. Jan. 29 8:30 AM 569, The United States of America Pt: NE<sup>1</sup>/<sub>4</sub> Sec. 3, Tl2N, R6E of 4th Prin. Meridian Lease 286 Karla F. United States of America 400512 1975 Apr. 11 653 Pt: Lots 4 & 5 Blk 8 Mott's First Add. City Reedsburg HINZE Alan A. Farmers Home Administration Mortgage 8:30 AM 387 601 400596 1975 Ralph M. Nied Enterprises, Ltd. Q.C.Deed Apr. 15 2:31 HINES, Etal **LEXXXXXX** MEXNX dabyekkikeridbekkanemremkehikankkirerkkinkikkikkerkkibbekehinemkankkirerkk Janice 401148 1975 HINZ Edward A. Dayl F. Sorg, etux W. Deed May 20 10:20 AM 243 Pt: Lot 6 Ritz Corners Sub. 390 37 391 402739 1975 HINE, etal Ruth L Ione E. Bauer 26 8:30 Pt. Swanwa, Sec. 5-13-3. Q.C.Deed 403901 1975 Pt:  $SE_{4}^{1}SW_{4}^{1}$  Sec. 24, T12N, R5E HINZE Harold L. Robert J. Parrish, etux W. Deed Oct. 28 11:30 94 Arlene 405568 Wisconsin Finance Corporation Mortgage Jan. 30 4:00 PM 403 HINZE Pt:  $SW_{4}^{1}NW_{4}^{1}$  Sec. 25, T12N, R3E Harold J. 406851 1976 Pt: Lot 2 Blk 35 and Pt: Lot 2 Blk 35 City of 102 HINTZ Land Contr. 21 9:30 362 Baraboo form. Adams. Marius C. Page, Jr., etux Blanche L Apr. 406882 1976 102 W. Deed 409702 407 pr. 22 PM HINZ, Etal Edward A. Orrin H. Potter, etux 4:05 Lot 3 Blk 2 Brown's Add. City Baraboo 1976 106 Lot 1 Blk. 3 Camp Idle Wild HINZ, Etal Edward A W. Deed 409821 Martin E. Joyce, etux \_30 Aug 1976 .2:45 W.Deed 3 835 HINZ, Etal Edward A. John E. Lenerz, etux Sept 2:05 PΜ Lot 10 Blk 29 City Baraboo form. Adams 410210 1976 Adeline  $N_{2}^{1}SW_{4}^{1}$ ; Pt:  $SW_{4}^{1}SW_{4}^{1}$  Sec. 17, The Roce etc. William L. Oetzman, etux HINZ Garvin Land Contr. Sep. 24 11:15 409.

I≫ LOC	ATE NAME	BY	REFERENCE	то	KEYTABLE	IN	FRONT	OF	THIS	SECTION.

FAULTLESS RECORD INDEX	D LOCATE NAME	BY REFERENCE TO K	EYTABLE IN FRONT OF THIS SECTION.						( 72-A)
	GRANTOR		CRANTEE	1. NO. OF INSTRUMENT	DATE OF	RECEPTIO	N	1. BOOK	DESCRIPTION OF LANDS
SURNAME	GIVEN NAMES A TO K	GIVEN NAMES L TO Z	GRANTEE	2. KIND OF INSTRUMENT	MONTH DAY	HOUR	PART OF DAY	2. PAGE	DESCRIPTION OF LANDS
11TN17	Joann Dale H.		The Baraboo National Bank	410618	1976	2.20	770.4	108 54	Total District Colored Colored
HINZ	- arranovatoratisticopologicopis - or dissistrationalitical	A MARIANA MARI		Mortgage 410987	1976	2:30	FM	108	Lot '1 Blk. 9 Case's Sub. City Baraboo
HINTZ	Blanche L.		George E. Thompson, etux	Land Cont 411640	1976				Pt: $N_{\overline{2}}^{\frac{1}{2}}$ Lot 7 & 8 Blk 25 form. Adams City Baraboo, Lots 35 thru 39 Blk 2 and Lots 9 thru 14 Blk 3
INZ, Etal	Edward A.		Pamela S. Drohomrecky, eta	W. Deed 413361	Dec. 7	8:30	AM	627	Dellwood Sub. Tn. Dellona Sec. 36-13-5
INZ, Etal	Edward A.		Walter L. Klaetsch, Jr.	Land Contr.		3:35	PN	14	Pt: SE <sup>1</sup> / <sub>4</sub> Sec. 34, T12N, R6E, Vil. West Baraboo
IINZ, Etal	Edward A.		The Baraboo National Ban	Assign.L.C	Mar. 11	3:35	PM	340	Reel 112 Image 338
HINZ, Etal	Edward A.		Dean M. Rogers, etal	413593 W. Deed	1977 Mar. 25	5 11:0	AN OX	679	Pt: $NW_{\downarrow\downarrow}^{1}NW_{\downarrow\downarrow}^{1}$ Sec. 36, Tl2N, R6E
HINZ, Etal	Edward A.		Esther M. Steinhorst	414153 W. Deed	1977 Apr. 25	8:10	AM	113	Pt: SW4SW4 Sec. 36, T12N, R6E
HINTZ	Kirby D.	Robert M.	United States of America Farmers Home Administration	414399 m Mortgage	1977 May 3			114	Pt: Lot 4 Blk 5 Titus Add. City Reedsburg
				415022	1977			115	Volume 275 on page 606 and
HINTZ	Eugene		Wisconsin Surety Corp.	Affidavit 416149 W. Deed	May 27 1977 July 8			116	Pt: Lot 10 Blk 3 W.H.Jacob's Sub. City Baraboo
HINZ, Etal	Edward A.		James J. Palzkill, etux	417589	1977			119	<u> </u>
HINZ, Etal	Edward A.	Cor & Mariner for fix its characteristic control of the control of	William H. Geisser, etux	W. Deed 417706	Sept. 2	4:10	PM	64 119	Lot10 & Pt: L t 9 Blk. 25 City Baraboo form.Adam $E_{\perp}^{1}$ Lot 2 and Pt: Lot 1 Block 2 Peck's Add.
HINZ, Etal	Edward A.		Homer Porter, etux	WDeed 419209	Sep. 9	10:10	AM	227	City BarabooLyons, etc
HINZ, etal	Edward_A	To the shines on strains in addition between the shines and additional contract the sh	Walter L. Klaetsch, Jr.	Land Cont.		11:40	AM	476 122	Pt. SE1, Sec. 34-12-6 Vill. West Baraboo, form./
HINZ, Etal	Edward A.		Bruce W. Jackson, etal	W. Deed	Nov. 2	2 1:50	PM	1	Pt: SE <sup>1</sup> Sec. 34, Tl2N, R6E
HINZE	Arlene Harold J.		Wisconsin Finance Corp.	419649 Mortgage	1977 Nov. 28	3 11:15	MA	137	Pt: SW <sup>1</sup> / <sub>4</sub> NW <sup>1</sup> / <sub>4</sub> Sec.25, Tl2N, R3E
HINZ	Edward A.		Joseph Michels, etal	420024 Affidavit		8:30	AM	122 689	Lots 15,16,17 Blk. 2 Vill. Rock Springs.
HINTZ, Est. by Per,	Pen Blanche	T.	George E. Thompson, etux	420374 Per.Rep.D	1978	1		. 123	Pt: Note 7 & 8 Blk 25 form. Adams City Baraboo
HINZ, Etal	Edward A.	s v av reme is meteorismiselectrical terroconstruction and w w	Harold J. Gavin, etal	421530 Restr.Cov.	1978		[ ]	125	Restrictive Covenants -Tara Heights - See Record
маниционерския починами 🐙 сетителя На пот долиште ворящения странования из досуторущими починами поч	Joyce A.	e seuragenee sees sie de performisjele verste verde van van de ver	United States of America Farmers Home Administration		1978	8:40		125	Pt: Blk 1 Titus Add. City Reedsburg - See Reco
HINZE	Dean M.		State of Wisconsin Depart-	423054	1978			127	1 / / m ) manifestati annotati si sentiti a manifesta i / si si si si si si si si si si si si si
IINZ	Judy D.	Rex D.	ment of Veterans Affairs	Mortgage 424074	1978	9:50		129	Pt: SE <sup>1</sup> <sub>4</sub> NW <sup>1</sup> <sub>4</sub> Sec. 28, Tl2N, R6E  Lot 6 Plat of Tara Heights City Baraboo in NE <sup>1</sup> <sub>4</sub> NW
HINZ, Etal	Edward A. Karla F.	e complete e consuminous conscious destates des dats e un mes com e actualismente c	LesterB. Thomas, etux	W. Deed 424445	June   16	3:25	PM	129	Sec. 35-12-6
HINZE	Alan A.	MITTER THE STREET	Randy H. Witt, etux	W. Deed 424800	June 30			130	Pt:Lots 4 & 5 Block 8, Mott's 1st Add.City_Reedsb
HINZ, Etal	Edward A. Janice L.	and resident adviced fined to the minimal specified a particular particular and the second of the se	The Baraboo National Bank	Assign L.C. 425202	Júly 1 <sup>1</sup> 1978	+ 4:00	PM	198 130	Reel 117 Image 8
HINZ	Edward A.		The Baraboo National Bank	development of the second contract of the		3:15	PM	754	Pt: SW\(\frac{1}{4}\)NW\(\frac{1}{4}\) Sec. 18, Tl2N, R5E S\(\frac{1}{2}\) Lot\(\frac{7}{2}\) and S\(\frac{1}{2}\) Lot 8 Block 3 Wallace's Add.
HINZ, Etal	Edward A.		Baraboo Federal Savings and Loan Association	Mortgage	Aug. 3	9:00	AM	130 855	City of Baraboo
HINZ	Joann Dale H.	a pass and sector as at all adjustment considered it as considered in	The Baraboo National Bank	425692 Mortgage		1:20	PM	131 509	Lot 1 Blk 9 Case's Sub. City Baraboo
HINZ	Gary D.	Linda	Production Credit Association of Baraboo	426311 Mortgage	1978 Sep. 12	2 2:07	PM	132_ 500	Pt. $NE_{4}^{1}NW_{4}^{1}$ , Sec. 7-12-4.
HINZE	Earl	, and t a national recommendation	Gale Hinze, etux	426623 W.Deed	1978	8:30		132	Pt. lot 6 Blk. 5 Dwinnell's Add. Vill. now City/
HINES	Alice	Ralph M. (Est.	.) Francis I. Fischer	427744	1978		1 1	134	Pt: $NW_{4}^{1}SE_{4}^{1}$ Sec.21,T13N,R6E.
, Magazinians ser sen per mon del control control del control	Darrell A.	Linda L.	United States of America Farmers Home Administrati	Q.C.Deed 427800	Nov. 13 1978 Nov. 1				Lot 1 Cert. Surv. 706 Vol. 3 Cert. Surv. Page 706 in $NE_{\mu}^{1}SE_{\mu}^{1}$ Sec. 8-12-5
HINZE	Darrell A.			428677	1978			136	
HINES, Estate	#100 PER	Ralph M.	Alice Hines	Abr.Fin.Jdg 429314	1979	0 3:15	PM	376 137	Pt: $NW_{\mu}^{1}SE_{\mu}^{1}$ Sec.21,T13N,R6E, Vil. Lake Delton.
HINZE	Kenneth	Lorna	To_whom_it_may_concern	Q.C.Deed 429427	Jan. 25	8:30	AM .	377 137	Pt. $NE_{\mu}^{1}SW_{\mu}^{1}$ , Sec. 15-12-5. Lot 1 Cert. Surv. 847 Vol. 4 Page 847 in $NW_{\mu}^{1}NW_{\mu}^{1}$
HINZ, Etal	Edward A.		Gross Common Carrier, Inc.			8:30	AM		Sec. 3, Tl2N, R6E
HINTZ	Kirbi	Robert	Thorp Finance Corporation	Mortgage		8:30	AM.		Pt. lot 4 Blk. 5 Titus Add. City Reedsburg. Lot 3 Cert. Surv. 5 in Outlot 2 First Add.
HINZE		Russell L.	Floyd Boerner, etux	433373 W. Deed	Aug. 2	8:30	AM	772	Hiawatha Add. at the Dells, etc.
HINZE	Arlene Harold J.		Wisconsin Finance Corp.	433466 Mortgage	1979 Aug. 6	10:1	AM.	143 924	Pt. SW4NW4 Sec. 25, T12N, R3E
HINZ		Linda M. Richard L.	Baraboo Federal Savings and Loan Association	434982 Mortgage	1979 0ct. 10	4:05	PM		Pt. NE <sup>1</sup> <sub>4</sub> SW <sup>1</sup> <sub>4</sub> Sec. 35, Tl2N, R6E
HINZE	Judith M. Edward J.	100000	Thorp Finance Corp.	435115 Mortgage	1979 Oct. 17	1:05	PM	146 574	Pt. Lots 1, 2, 3, Block 2 Ellinwood and Stone's Add. City Reedsburg,
HINZ, Etal	Edward A.	A data conductoral conductor and minimum minimum mass come come construction of conductors and c	Ralph T. Tuttle, Inc.	435351 Land Cont:	1979			146	Lot 4 Tara Heights Sub. City Baraboo
SERVICE CONTROL OF TH	1 1 1 1 1 1 1 1 1 1 1 1 1 1 1 1 1 1 1			435352 Land Cont	1979			146	Lot 7 Tara Heights Sub City Baraboo
HINZ, Etal	Edward A. Judith M.		Ralph T. Tuttle, etux	435627	1979			147	Pt. Lots 1,2,3, Blk 2 Ellinwood & Stones' Add.
HINZE	Edward J.		Thorp Finance Corporation	Mortgage 436148	1979	3 8:30	-	148	City Reedsburg. Pt. SWHNEH Sec. 9, Tl2N, R4E, etc.
HINZ, Etal	Edward A		Walter L Klaetsch Jr_	W Deed 437381	Dec 5			150	Pt $SE_{\overline{\mu}}^{1}$ Sec 34 Tl2N R6E Vil. West Baraboo form Lyopt NE $_{\overline{\mu}}^{1}$ NW $_{\overline{\mu}}^{1}$ , $SE_{\overline{\mu}}^{1}$ NW $_{\overline{\mu}}^{1}$ & NE $_{\overline{\mu}}^{1}$ SW $_{\overline{\mu}}^{1}$ Sec 7 Tl2N R4E Tn Reedsburg & Pt NE $_{\overline{\mu}}^{1}$ SW $_{\overline{\mu}}^{1}$ & SE $_{\overline{\mu}}^{1}$ SW $_{\overline{\mu}}^{1}$ Sec 7-12-4
INZ	Gary	Linda	Jon C Peterson, etux	Q C Deed 437599		2 8:30	1	150	Reedsburg & Pt $NE_{\mu}^{1}SW_{\mu}^{1}$ & $SE_{\mu}^{1}SW_{\mu}^{1}$ Sec 7-12-4
IINTZ	Barbara K		Frank A Binter, etux	W Deed 437635	Mar 4	10:4	AM	150 668 150	Lot 2 Blk 1 Mrs V Wheeler's Add City Baraboo
HINZ	Gary	Linda.	The Reedsburg Bank	Mortgage	Mar 6	8:30	AM	715	Pt Frac NW <sup>1</sup> <sub>4</sub> NW <sup>1</sup> <sub>4</sub> Sec 7 Tl2N R4E
IINTZ, Est.	Blanche L.		City Bank and Trust Compan			11:3	AM	151 360	Domiciliary Letters -see record
ITNTZ Est By Per	Rep. Blanche I		John E. Lee, etal	438045 Per.Rep.Dec	1980	1 11:3		151	N2 Lots 7 & 8 Blk 25 City Baraboo form. Adams

72-B LOCATE NAME BY REFERENCE TO KEYTABLE IN FRONT OF THIS SECTION GRANTOR DATE OF RECEPTION NO. OF INSTRUMENT DESCRIPTION OF LANDS GRANTEE GIVEN NAMES L TO Z GIVEN NAMES A TO K HOUR PART KIND OF INSTRUMENT MONTH 2. PAGE SURNAME 438293 Appl. Tran 151 746 Mildred M. Hinze Reinhart Volume 334 on page 226 HINZE, Est 15 2:25 PM Apr 438603 1980 Q.C.Deed May 152 307 Judy K. 5 2:50 PM Robert L. Jackson, Sr., etuz Lot 5 & Pt. Lot 4 Plat of Raven Est. In. Baraboo HINZ James R. 1980 152 438881 Ella Edward A. Hinz, etux. Volume 255 of Mortgages on page 203. May\_21\_ 3:25 PM HINZ Satn. 770 1980 May 23 1:40 PM 152 818 Adeline 438917  $N_{2}^{1}SW_{4}^{1}$ ; pt.  $SW_{4}^{1}SW_{4}^{1}$ , Sec. 17, TllN, R5E etc. William L. Oetzman, etux W.Deed 440658 HINZ Garvin 1980 Aug Janice Edward A pt.  $SW_{4}^{1}NW_{4}^{1}$  Sec 18, T12N, R5E 28 3:50 The Baraboo National Bank Mortgage HINZ 156 259 158 Iot 8 Plat Tara Heights City Baraboo loc. NE4NW4, Sec. 35, Tl2N, R6E. 1980 441014 Edward A. John E. Lenerz, etux HINZ, etal Sep. 15 2:50 PM W.Deed 1980 442306 Pt. SWuNwu, Sec. 33, Tl2N, R5E Vil. Rock Springs form. Ableman. Cheryl M. Thomas R. The Reedsburg Bank 8:30 AM HINZ\_ Mortgage. Nov. 19 

LOCATE NAME BY REFERENCE TO KEYTABLE IN FRONT OF THIS SECTION.

Solid   Soli		FAULTLESS RECORD INDEX	E NAME DI REFERENC	LE TO REYTABLE IN F	RONT OF THIS SECTION.							H. C. MILLER CO MILWAUKEE Y-88984
State   Stat		1	GIVEN NAMES		GRANTEE	1	H	1				. DESCRIPTION OF LANDS
March   Secretar   S		HOLTZ			Grimshaw Chevrolet Inc.		1966 Feb.	9	8:30	AM		
March   Control   Contro	And the second s	antiquation and a magnitude of the continuence of the contract	Bernice	A parameter of the second control of the sec		348601	1966		1		327	
State   Stat			Dorothy			34876 <b>1</b>	1966	hΩ		11	328	
Martia   No.   Process   Martia   No.		Compressive to manifestations and make a contribute support.		Mary T.	and produced to the conference of the second section of the conference of the confer	349678	1966	1			329	· `
1007.   1007		HOLTZ		William D.	Roger H. Frambs, etux	W.Deed	May 1966	2	2:15	PM		Part SEANWA Sec. 33, Tl2N, R5E.
March   States   March   Convey   Emersh   Act   Convey   Emersh   Act   Convey   Emersh   Act   Convey   Emersh   Act   Convey   Emersh   Act   Convey   Emersh   Act   Convey   Emersh   Act   Convey   Emersh   Act   Convey   Emersh   Act   Convey   Emersh   Act   Convey   Emersh   Act   Convey   Emersh   Act   Convey   Emersh   Act   Convey   Emersh   Emersh   Act   Convey   Emersh		HOLTZ		(	William Doro, etux	W.Deed	May .	3	2:30	PM	367	
Section   Sect		HOLT, Estate	,,	Mary	Kenneth L. Holt, etal	Cert-Heif.	June	14	9:00	AM	27 <u>L</u>	NEANE Sec. 18. T12N. R6E.
BOLT		HOLT	Betty E.	Oliver	Kenneth L. Holt	_G.C.Deed_	July	1	9:40	ам	_527	NEANEA Sec. 18, T12N, R6E.
BOUTA, Detail   Second   Fall   Second   Secon		HOLT	m to a charter to the contract of the contract of	Roger S.	Kenneth L. Holt	Q.C.Deed	July				528	NEANEA Sec. 10, TIZN, ROL.
BOUTS, Natales   Pank   Seven Nat   Seve	-	HOLT	Dorothy Kenneth L.		Federal Land Bank	Mortgage	July	1	9:40	MA		E NE Sec. 18, Tl2N, RoE. (80 acres, more or less)
NEXT.   Bell   Stripe   Reymon A   Jessel N. Power of   1 str.		HOLTZ, Estate	-	Paul	Sara Holtz	CertTerm.			10:10	AI		Lot 15, Block 12, Village of Rock Springs.
MRATT		HOLTZ, Etal	Evelyn E.	Norman A.	Jessie B. Davis				8:30	AM	333 578	Part Lot 1 Block 11 Titus Add. City Reedsburg.
Marchel I.   Victoria G.   Develop Revision   Dev		HOLTZ	Gertrude	Raymond		352806 Easement	1966 Nov.	29	8:30	AM	333	
No. 1772		HOLT	Harold I.	Victoria C.		II 353238	T\20 (		1	1 1	230	
Solidar   Deally N.   Convent A.   Carles day Described.   Solidar   Solid						354020	∥ 1967				. 239 .	
## Action   Watcheria C.   Berelco Intitional Bank   357500   100		and a second second second second second second second second second second second second second second second	, ,	•			1967		i	1	336	totL16&17, Blk 2, South Park Add., City Reedsburg.
Seminor   Semi					`	357550	1967	1			243 243	
100177			Bernice	VICTORIA C.		357610	1967			1 1	340	AMAZONIAN NA NA NA NA NA NA NA NA NA NA NA NA N
SOUTH   State   Stat			Ivan		Pvan R. Sorge, etux	il .	1967	·			341	now Cityof Reedsburg.
Note   Note	,			Lyle_H	Jean M. Holtz	W.Deed-	Dec.	15		1 1	88 342	
Willis   See E. , Lettler   Series   See E. , Lettler   See E.   See E. , Lettler   See E.			* 1	Walterfords also the fine distance for large flavoring gave successors and	City of Baraboo, etal	-Easement-	Mar.		1	1 11	268	
MODITE			Evan E. Esth		LaVerne Schroeder	W.Deed_	Aug.	5	10:45	AM	17 <u>1</u>	Land in the Village of Ableman-See Record
Notice   N		HOLTZ	Donna		LaVerne_Schroeder	W.Deed	11		10:45	- AM	175 345	Land_in_the_Village_of_Ableman_See_Record
Carl R.   Cartrude Holtz   Nortrage   Oct.   1   8-30 At   265   N.   115.5.f.   Lot. 5   Rackey's First Add City of Reeds   Rackey   Ra		HOLTZ	Evan E.	f .	Harley Judd, etux	W.Deed.	Aug.	14.	8:30	AM		Part SE4 NW4 Sec. 33, Tl2N, R5E; Vil. Rock Sprin
Molle   Name		HOLTZ			Gertrude Holtz	_Mortgage_	Oct.		_8:30	AM		W 115.5 ft Lot 5 Mackey's First Add City of Reeds
Holf.   Stal   Rometh L.   Pederal Land Sank   Noticease   Peb. 20 215 PM 366   Start   Star	W.	HOLTZ	Evan E.	-	Larry W. Schroeder, etux		Nov.	21	4:00	PM	757	Part SE M Sec. 33, Tl2N, R5E;
HOLT   Syan B   Holt   Francisco   Sterling Milner, etux   Solid   1569   Holt   System   Sterling Milner, etux   Solid   1569   Holt   Sterling Milner, etux   Solid   1569   Holt   System   Sterling Milner, etux   Solid   1569   Holt   System   Sterling Milner   Holt   Ho		HOLT, Etal	Kenneth L.		Federal Land Bank	Mortgage	Feb.	20	2:15	PM		ENET Sec. 18; All Tl2N, R6E;
Roll	•	HOLTZ	Evan E.	and the state of t	Robert Doro, etux	W.Deed	Mar		9:50	AM.	687	Pt. SE NW Sec. 33 Tl2N R5E Village of Rock Spri
Boltz		HOLT	Ivan, Harold Bernice	'Victoria	I	W.Deed	Mar.	20	4:10	PM	172	The second secon
Bother   Richard Bernard Lozale, stux   Need Apr.   1   3:35   M   100		HOLT			Production Credit Association of Baraboo	Mortgage	Apr.	ı	2:15	PM	677	
Holtz		tradicki regili distanzimi kradije koji moji ki kradi vodi spila 1940. gani moznanje komentum i di dobi oditivalnje. U	Esther		Richard Bernard Lezala eta	364 <b>6</b> 03		11	3:35	PM	349 428	Village of Rock Springs.
Holtz		A STATE OF THE PARTY OF THE PAR	AND AND AND A SECTION AND ASSESSMENT OF THE PERSON AND ASSESSMENT OF THE PERSON AND ASSESSMENT OF THE PERSON ASSESSMENT O	William C.		364775	1969				349	
Holt   Permice   Van, Harold   Victoria   Roy Butler, etux   Roy But						364983	1969				253	
Holf   Holf			Bernice	approximate to the rest of a part of the second control of	The state of the s	11	1969				350	
Holf   Barbara L.   Ralph F.   State of Wisconsin, Dept. of Veterans Affairs   Mortgage   Aug. 5   1969   Mortgage   Aug. 5   1960   Mortgage   Aug. 5   1969   Mortgage   Aug. 5   1			CONTRACTOR OF THE PARTY OF THE		Farmers & Merchants bank	365891_	1969				252	
Holt		Andrew steen promoted to the promoted to the promoted of the promoted to the promoted of the promoted to the p	ALL IN DY	Lyle H.		366117			1.			Lot 1 Certified Survey #65 City of Reedsburg Lot 51, Block 4, Original Ev. Luth St. Johns Ceme
Holt				D-3-1- W	State of Wisconsin, Dept.	F. Jdt.	1969	15	1.4:30	PM	_243 2 <u>5</u> 2	Lam in the village of Ableman. See Record.  Lots 3,4,5,6,7,8,9,10,11,12, Block 3, Village of
HOLT   Ivan, Harold, Victoria   Roy Futler, etux   N.Deed   Sept   10, 3:50 FM   2ll.   Pt: NEW SE's Sec. 8, T12N RGE.			Bernice		oi veterans Affairs	Mortgage366939	∥ 1969	1	1	1 1	352.	
HOLTZ   Bernice   Lory Norman   Rick Norman Holtz   Order   Sept   23   h:15 FM   hIO   Order for change of name - see record   358   35				Victoria	Roy Butler, etux	W. Deed	_Sept	10.	3:50	PM	241	Pt: NE4 SE Sec. 8, Tl2N R6E.
HOLT   Ivan   Robert L. Klemm, etux   W.Deed   Mar.   3   1:30 PM   626   Pt: SW4SW4 Sec. 5, T11N R7E;Pt: Nw4 SW4 Sec. 5-11		HOLTZ	Bernice	Lory Norman	Rick Norman Holtz	Order	Sept	23	4:15	PM	410	Order for change of name - see record
HOLT		HOLT		!		W.Deed_	Mar.		1:30	PM	626	
HOLT Eileen M.  Robert D. Gates  O.C. Deed Feb. 1, 8:30 AM 309 TON RSE. NW: Sec. 31 TON RSE & Els NEW Sec. 36, TON RSE & Els NEW Sec. 37, TON RSE & SEC. 10, TON RSE & Els NEW Sec. 10, TON RSE & Els NEW Sec. 10,		HOLT	Barbara L.	Ralph F.		rs. Q.C.Deed	May	19	1:45	РМ.	281	Rock Springs.  Pt: Frac. S% SW Sec. 30 also described as: SF SW
HOLT, Etal Kenneth Kenneth Association of Baraboo Fin. St. Apr. 1971  HOLT Kenneth L. Dorothy Kenneth L. Credit Association of Baraboo Mortgage May 6 2:30 PM 504 NWAMSE4 All Sec. 3, T12N, R6E.  HOLT Kenneth L. Dorothy Kenneth L. Credit Association of Baraboo Mortgage May 6 2:30 PM 504 NWAMSE4 All Sec. 10, EARLASec. 18 all T12N, R6E. Hogs-Corn located on debtors farm or rented by debtor Sec. 3; 12N, 6E.  HOLT Harold Victoria The Baraboo National Bank Mortgage June 2 1:10 PM 113 Lot 9, Luebke's Addition City of Baraboo.  Theresa Walter E. Carl H. Brylla, etux W. Deed June 15 8:40 AM 271 Pt. NWA SWA Sec. 10, Tl2N RhE  HOLT, Etal Victoria Russell F. Janssen, etux W. Deed June 24 11:00 AM 271 Pt. NWA SWA Sec. 10, Tl2N RhE  HOLT, Etal Victoria Russell F. Janssen, etux W. Deed June 24 11:00 AM 271 Pt. NWA SWA Sec. 10 Plat City of Baraboo		HOLT		,		Q.C.Deed	Feb	1 4	8:30	AM	<u> </u>	T9N R5E. NW Sec.31 T9N R5E & E NE Sec.36, T9N F
HOLT Kenneth L. Credit Association of Baraboo Mortgage May 6 2:30 PM 504 Warfall Sec. 10, Earlage. 18 all T12N, R6E.  Dorothy HOLT Kenneth Association of Baraboo Fin. St. May 6 2:30 PM Filed debtor Sec. 3; 12N, 6E.  HOLT Harold Victoria The Baraboo National Bank Mortgage June 2 1:10 PM 113 Lot 9, Luebke's Addition City of Baraboo.  Theresa 375624 1971 HOLTZ Walter E. Carl H. Brylla, etux W. Deed June 15 8:40 AM 271 Pt: NW SW Sec. 10, Tl2N R4E  HOLT, Etal Victoria Russell F. Janssen, etux N. Deed June 24 11:00 AM 415 Lot 10 Blk 9 Orig Plat City of Baraboo	/ Linux III on organi Americani dinamina dinamina (Americani Americani	HOLT, Etal	Kenneth	e comment of the comm	Association of Baraboo		11		2:10	PM		SW4 SW4 Sec. 3, Tl2N, R6E.
HOLT Kenneth Association of Baraboo Fin. St. May 6 2:30 PM Filed debtor Sec. 3; 12N, 6E.  HOLT Harold Victoria The Baraboo National Bank Mortgage June 2 1:10 PM 113 Lot 9, Luebke's Addition City of Baraboo.  Theresa Walter E. Carl H. Brylla, etux W. Deed June 15 8:40 AM 271 Pt: NW SW Sec. 10, Tl2N RME  HOLT, Etal Victoria Russell F. Janssen, etux N. Deed June 24 11:00 AM 415 Lot 10 Blk 9 Orig Plat City of Baraboo		HOLT	Kenneth L.		Credit Association of Bara	aboo Mortgag	May .	6	2:30	PM		NWAIE all Sec. 10, EAE Sec. 18 all T12N, R6E.
HOLT Harold Victoria The Baraboo National Bank Mortgage June 2 1:10 PM 113 Lot 9, Luebke's Addition City of Baraboo.  Theresa Walter E. Carl H. Brylla, etux W. Deed June 15 8:40 AM 271 Pt: NW Sec. 10, Tl2N RhE  HOLT, Etal Victoria Russell F. Janssen, etux W. Deed June 24 11:00 AM 362 Lot 10 Blk 9 Orig Plat City of Baraboo.		HOLT			<b>!</b>	Fin. St.	May	6_	2:30	PM		
HOLTZ  Theresa Walter E. Carl H. Brylla, etux  W. Deed June 15 8:40 AM 271 Pt: NW SW Sec. 10, Tl2N RhE  HOLT, Etal  Victoria  Russell F. Janssen, etux  W. Deed June 24 11:00 AM 415 Lot 10 Blk 9 Orig Plat City of Baraboo	,			Victoria		375414_	1973	1			261	
HOLT, Etal Victoria RussellF. Janssen, etux W.Deed June 24 11:00 AM 415 Lot 10 Blk 9 Orig Plat City of Baraboo				Theresa			1 973	1			362	(Lot 155 Assessor's Plat City of Reedsburg)
37620¢   1971   262						375785	1971				362	
HOLTZ Clarence E. Farmers & Merchants Bank Mortgage July 15 10:50 AM 8 Lot 8, Blk. 1, Ellinwood & Stone's Add. City of		HOLTZ		170001 Tg	Farmers & Merchants Bank	376205_	1971			1 1	262	Lot_8, Blk. 1, Ellinwood-&-Stone's Add. City of

FAULTLESS RECORD IN GRANTOR DATE OF RECEPTION NO. OF INSTRUMENT 1. BOOK GIVEN NAMES L TO Z GIVEN NAMES A TO K GRANTEE DESCRIPTION OF LANDS KIND OF INSTRUMEN DAY HOUR 2. PAGE MONTH 1971 363 376351 164 W. Deed 21. Pt. NE SW , Sec. 11, T12N, RLE. HOLTZ July\_ \_8:25 Theresa Norman Allen Holtz AM (Being Pt: NW4 NW4 Sec. 10, T12N RLE.) ..376470 1971 .363 July ert.Term. 27 11:10 AM Lot\_5\_Blk\_1\_Mackey's\_Add\_City\_of\_Reedsburg\_w/except HOLTZ, Estate Evelyn A. Carl R. Holtz \_376878 1971 262 550 Gertrude Carl Holtz, etux 17 1:05 PM Volume 248 of Mortgages on page 265. HOLTZ\_ Satn. Aug. Phillip H. Grosskrueger, etux W. Deed Aug. \_\_363 532 Lot 5, Block 1, Mackey's Addition to the City of 17 1:05 PM HOLTZ Carl Marjorie Reedsburg, w/exceptions. 45632 Dorothy 1971 14 x 60 Madison Stave Silo & unloader located in FILED HOLT Kenneth L. Commodity Credit Corp. | 30 | 8:45 Fin.St. Sept. SW SW Sec. 3, Delton Township, etc. 366 Bernice 379441 1972 van, Harold Dorothy amesL. Schuenke, etux The Federal Land 531 265 634 HOLT Lot\_1\_Holt\_Pine\_Acres, Town\_of\_Delton\_\_\_\_\_\_Reamortization Agreement: Volume 250 of Mortgages on Victoria 12 W.Deed Jan. 1972 Feb. 4:20 379930 18 8:40 AM Bank of Saint Paul HOLT Kenneth L. eamor.Agmt \_page\_346\_ 380264 Bernice, Harol 367 522 1972 17 12:20 E 131.08 Lots 2 and 3 Holt Pine Acres, Tn.Delton. HOLT .Ivan Victoria Lee Luetkens, etux W. Deed Mar. 381009 1972 .368 now City of Reedsburg, etc. HOLTZ W.Deed .... 351 268 Jean M. 66 ft E 99 ft Lot 8 Mott's Second Add Village/ June D. Davis 4... May\_ 11:15AM 382179\_ 1972 The Baraboo National Bank 9:45 181 Lot 9, Luebke's Addition to the City of Baraboo. HOLT\_ Harold Victoria Mortgage 382192 June. 1972 268 23 11:55 AM 194 Pt: Lot 5, Block 12, Mott's First Addition to Reedsburg. HOLTZ Doro thy Robert The Reedsburg Bank Mortgage June\_ 383485. 1972 370 HOLTZ Evelyn E. Roger L. Spindler, etux St Lots 9 &10 Blk 11, Orig Plat City of Reedsburg Norman A. W.Deed .22 11:05AM .525. Aug. 383488\_ S 64 ft Lot 4 Blk 17, Orig Plat, City of Reedsburg 1972 269 HOLTZ Farmers & Merchants Bank 22 11:05AM except E 10 ft. Evelyn\_E. Norman\_A. Mortgage. .Aug... .476. 370 540 Bernice, Harold 383512 1972 22 3:35 PM W. Deed HOLT Ivan Victoria Roy Butler, etux Aug Pt: NELSE' Sec. 8, Tl2N, R6E. 384009 1972 270 HOLTZ Willis. W. Edward Karl Miller, etux 188 Satni 14 10:4dam Sept. Volume 236\_of\_Mortgages\_on\_page\_280-Bernice, .384285. 1972 371 HOLT Ivan, Harold Victoria 25 2:20 PM Marion R. Long, etux\_\_. \_W.Deed\_ ...299.. Lots.8. & 9. Holt. Pine Acres, Town of Delton Sept. Commodity Gredit Corporation ... 53644-Co-op wire crib 1100 bu cap. Sw Sw Sec.3 Delton 1972 FILED Fin. Stmt. HOLT Sauk\_County\_ASCS\_Office\_\_ 18 Kenneth. \_10:3DAN Township\_-\_security\_interest\_-\_see\_record. 271 Reedsburg 385181\_ 1972 Mortgage 398 E' NE Sec. 34, T12" RIE. 1 8:30 HOLTZ Gertrud**e** Farmers & Merchants Bank Nov. 372 179 385274 1972 Deppe Building Corporation W. Deed 11:20 AM Harold I. Victoria C. No Lots 11 and 12, Blk. 39, City of Baraboo form. Adams HOLT Nov. 1972 .372 .385941. 624 Gertrude Holtz 12:55 政 The Elevel Sec. 34, Tlan, Rue. Raymond rd.Sum.Set Dec. HOLTZ, Estate 385970-1972 Loren Olson, etux Gertrude HOLTZ 6-10:40 AM W.Deed .649. Ela NE Sec. 34, T12N RLE. Dec. Harold, Bernice 386621 1973 373 HOLT Ivan Victoria Gerald Roy Holt W. Deed Jan. 12 11:45 AM 367\_ Pt: NE SE' Sec. 8, T12N, R6E 273 386777 1973 Lot 17, Block 15, Clark's Second Addition to HOLTZ Marvin E. Farmers & Merchants Bank Jan. 23 10:00 AM Jean A. Mortgage ...179.. City of Reedsburg. 387155 1973 HOLT Gerald Roy Mary Feb. 14 9:30 The Baraboo National Bank Mortgage\_ AM 399 Pt: NE SE Sec. 8, Tl2N, R6E 388151 Eernice, HaroldI. 1973 .375 Lots 10 and 11, Holt Pine Acres, Town of HOLT Delton.

EzNW $_{\overline{+}}$  Sec. 4, Tlln, R4E;  $S_{\overline{-}}$ SW $_{\overline{+}}$ SW $_{\overline{+}}$  Sec. 33, Tl2n, R4E.

NW $_{\overline{+}}$ SE $_{\overline{+}}$ ; NE $_{\overline{+}}$ SE $_{\overline{+}}$ ; NE $_{\overline{+}}$ SU $_{\overline{+}}$ ; NE $_{\overline{+}}$ SU $_{\overline{+}}$ Sec. 4, Tlln, R4E W. Deed Victoria <u>Daniel H. Volk, etux '</u> Apr. 16 9:55 392529 1973 279 Mary T. Mortgage 392614 Nov. 14 8:30 AM William D. Farmers & Merchants Bank 20 HOLTZ. 379 Bernice 1973 Ivan, Harold Victoria W. Deed PM Lot 13 Holt Pine Acres Add. 1 Tn. Delton. Wayne Steffen, etux Nov. 19 1:35 213 HOLT 393550 W. Deed 380 1974 Lot 14, 15, & 17 Holt Pines Acres Add. 1 Town Bernice, Harold of Delton. Jan. 28 2:27 PM 263 Peter E. Schrofer HOLT Ivan Victoria 395047 1974 Bernice HOLT Ivan Harold May 1 4:02 PM 712 Wig lots 2 & 3, Holt Pine Acres, Town of Delton. Victoria Thomas L. Cone, etux . W.Deed 395787 W. Deed 382 674 Mary T. William D 1971 6 8:30 June Pt:  $NE_{L}^{1}SE_{L}^{1}$  Sec. 4, TllN, R4E John L. Spencer, HOLTZ Bernice 396627 502 Lots 18,19,20 Holt Pine Acres Add. 1, Tn. Delton. July 19 3:05 John H. Plamer, etux L.Contr. HOLT Victoria Ivan, Harold 68191 1974 all cattle and machinery now owned or acquired of Baraboo Mary FILED Production Credit Association Fin.St. 397882 all crops in  $E_2^1NW_{44}^1$  Sec. 4, TllN, R4E Sept \_3 2:30\_ HOLTZ William\_D. 284 1974 18:30 AM 265 Land in Mott's Second Add. City Reedsburg - See Record HOLTZ Alita A. Steven W. The Reedsburg Bank Oct. Mortgage 386 398889: 1974 Bernice, Harold Pt:  $NE_{4}^{1}SE_{4}^{1}$  Sec. 8, Tl2N, R6E \_5 |10:12 |AM| 13. HOLT: Peter Schrofer Land Contr Dec. Ivan Victoria Cons.R.E. Sec. Agmt 285 1974 HOLT Gerald Roy Mary The Baraboo National Bank \_33<sup>1</sup>4 Pt: NE4SE4 Sec. 8, Tl2N, R6E 13 1:40 399610 1975 HOLTZ Marvin E. 3 10:15 AM 612 Jean A. Henry G. Dreifke, etux W.Deed Feb. Lot 17, Blk. 15, Clark's 2nd Add., City Reedsburg. Bernice 401810 1975 388 HOLT Victoria | Bernard Monroe, etux June 30 2:52 PM 686 Ivan Harold W.Deed Lot 12, Holt Pine Acres, Add, One, Town of Delton 401823 1975 288 1 10:00 AM HOLTZ 178 Land in Mott's 1st Add. to Reedsburg. See Record. July Dorothy\_ Robert The Reedsburg Bank Mortgage 390 76 402777 1975 27 10:05 AM Pt: Lot 8 Mott's Second Add. City Reedsburg Steven W. Elmer R. Miller, etux W. Deed Aug. HOLTZ Alita A. 19**7**5 Sept Bernice I. 402871 390 2 1:50 PM HOLT W. Deed 123 Ivan M. and in the City of Baraboo. See record. <u>Roger A. LaMasney, etal</u> 403563 390 1975 Esther Pt:  $NE_{\mu}^{1}SW_{\mu}^{1}$  Sec. 33, Tl2N, R5E, Vil. Rock Springs HOLTZ Richard Bernard Lezala, etux 10 8:30 628 Evan E. W. Deed ΑM Oct. 403784 1975 391 Esther Maurice Gurgel, etux 20 Pt:  $NE_{4}^{1}NW_{4}^{1}$  Sec. 33, Tl2N, R5E, Vil. Rock Springs W. Deed Oct.21 3:55 PM HOLTZ Evan E. 392 405142 1976 Bernice HOLT 223 6 12:10 PM Ivan . Harold Victoria Sheila Palmer W.Deed Lots 18,19,20, Holt Pine Acres, Add. 1, Town of Delton Jan. 101 406179 Harold 197 \_341 Ivan, Bernide Victoria PM HOLT Mar. 15 1:22\_ Lot 16 Holt Pine Acres Add. One Tn. Delton. George M. Cook, etux W. Deed 406245 101 1976 Lots 17 and 16 Block 2 South Park Addition to 18 8:30 \_431 \_102 Norman Charles Jay Douglas, etux W. Deed. City of Reedsburg HOLTZ Evelyn 866 10:00 AM May Farmers & Merchants Bank Mortgage Pt: SW\(\frac{1}{4}\)NW\(\frac{1}{4}\) Sec. 10, Tl2N, R4E, City Reedsburg HOLTZ Norman A. 407562 103 461 Lot 9 Luebke's Add. City Baraboo HOLT Harold I. Victoria C. The Baraboo National Bank R.E.Sec.Agt. May \_24 \_3:0

P	LOCATE	NAME	BY	REFERENCE	то	KEYTABLE	IN	FRONT	OF THIS	SECTION.

	GRANTOR			1 NO OF WAR	DATE OF	RECEPTIO	N	1. BOOK	
SURNAME	GIVEN NAMES A TO K	GIVEN NAMES L TO Z	GRANTEE	1. NO. OF INSTRUMENT 2. KIND OF INSTRUMENT	[ <del></del>		PART OF DAY	1. BOOK 2. PAGE	DESCRIPTION OF LANDS
	<u> </u>			407527	1976			103	Lot 17 Blk. 2 Lot 16 Blk 2 South Park Add. City
OLTZ	Evelyn	Norman	Charles Jay Douglas, etu	407527 W.Deed 408342	May 24	8:30	AM	386	Reedsburg & Pt: Assessor's Lot 179 City Reedsbur
OLTZ	Evelyn E.	Norman A.	James P. Gerlach, etux	W. Deed	June 2	9 10:00	AM	104 607	Pt: Lot 4 Blk 17 Orig. Plat City Reedsburg
OLTZ	Evelyn E.	Norman A.	Henri C. Titus, etux	408694 Mortgage	1976	5 8 <b>:</b> 30	AM	105 152	Pt: Assessor's Lot 98 Assessor's Plat City Reed
	Dorothy	210211111 216	The Federal Land Bank	410871	1976	A 100 100 100 10 1 1 10		108	Saswa. Swasea. Sec. 3: Pt: Earwa: NWANEA Sec. 10
OLTZ	Kenneth L. Dorothy	•	of Saint Paul	Mortgage 411000	0ct. 2	8 2:10	PM	396 108	T12N, R6E
OLT	Kenneth L.		The Baraboo National Ban		Nov. 2	3:40	PM		$E_{2}^{1}NE_{4}^{1}$ Sec. 18, Tl2N, R6E
OLT	Harold I.	Victoria C.	The Baraboo National Bank	413125 Mortgage	Feb. 2	8 3:20	PM	802	Pt. $NW_{4NE_{4}}^{1}$ , Sec. 2-11-6.
TZ	Judith C. Dennis F.		The Baraboo National Bank	413297 Mortgage	1977 Mar. 9	1:40	PM	112 236	Lot 33 John Hoppe Sub. City Baraboo being Pt: 1 NW車 Sec. 35, Tl2N, R6E
per selection of the control of the	Dorothy			413875	1977	-		113	$E_{2}^{1}NE_{4}^{1}$ , Sec. 18-12-6.
<u> </u>	Kenneth L.		The Baraboo National Bank	414709	Apr. 1977	7 4:05	I I	254 114	Pt: Assessor's Lot 98 Assessor's Plat City Reed
LTZ	Evelyn E.	Norman A.	John C. Puhl, etux	W. Deed 414890	May 1	6 8:30	AM	520 114	Pt: NW <sup>1</sup> <sub>4</sub> Sec. 10-12-4
OLTZ -	Julaine M. Daniel C.		State of Wisconsin, Dept. Veterans Affairs	Mortgage		3 10:0	5 AM		Pt: SE <sup>1</sup> Sec. 1, Tl2N, R4E
LTZ	Daniel		Daniel Holtz, etux	416248 Q.C.Deed	1977 July 1	3 1:45	PM	117 27	Cert. Surv. 519 Vol. 3 Cert. Surv. Page 519
				416473	1977			117	
IIZ	Jean A.	Marvin E.	Carey William Otis Commodity Credit Corporat	W.Deed ion 91218	July 22	2 9:27	AM	402	Pt. $NE_{4}^{1}NE_{4}^{1}$ , Sec. 30-12-5.
LT	Kenneth L.		Sauk County ASCS	Fin. St.	Aug. 2	9 1:30	PM		Bin, etc. SETNET Sec. 18, T12N, RoE, Tn. Deltor
LT	Dorothy Kenneth L.		Production Credit Association of Baraboo	418100 Mortgage	1977 Sep. 2	3 1:55	PM	119 800	$S_{2}^{1}SW_{4}^{1},SW_{4}^{1}SE_{4}^{1},$ Sec. 3; Pt: $E_{2}^{1}NW_{4}^{1};$ Pt: $NW_{4}^{1}NE_{4}^{1}$ Sec. 10, T12N, R6E
		Pohor+	The Deedshing Deels	418671 Mortgage	1977	8 10;05		120	Pt: Lot 5 Blk. 12 Mott's FirstAdd. Reedsburg
OLTZ	Dorothy Bernice, Harol	Robert d	The Reedsburg Bank	420160	1977			122	
LT	Bernice, Harol Ivan Dorothy R.	Victoria	Peter Schrofer The Federal Land Bank	W. Deed 420310	Dec.	22 3:20	PM	894 123	Pt: $NE_{\mu}^{1}SE_{\mu}^{1}$ Sec. 8, Tl2N, R6E,
OLT	Kenneth L.		of Saint Paul	Mortgage 420402	Dec. 30	3:00	PM	167	Saswa; swasea; Sec. 3. Pt. Eanwa; pt. Wanea, 10-1
OLTZ	Judith C. Dennis F.		The Baraboo National Bank			2:30		123 297	Lot 33 John Hoppe Sub. City Baraboo in NINW
LT	Dorothy Kenneth L.		Production Credit Association of Bara	420791	1978 Jan. 27	2.)17	PM	123 842	Sec. 35, Tl2N, R6E $S_{2}^{1}SW_{4}^{1}$ , $SW_{4}^{1}SE_{4}^{1}$ , Sec. 3, Pt: $E_{2}^{1}NW_{4}^{1}$ ; $W_{2}^{1}NE_{4}^{1}$ w/exce Sec. 10, Tl2N, R6E
	Dorothy R.		Credit Association of Dara	422085	1978			1100 America / Lawrence Angelow Res	Lot 1 Certified Survey No. 703, rec. Vol. 3, pa
LŢ	Kenneth L.		Bruce W. Jackson, etal	W.Deed 422329	Mar. 29	11:45	AM_	125 825 126	703 loc. SELNWL & SWLNEL, Sec. 10-12-6.  Lot 87 Huntington Park Add. City Reedsburg and
LTZ	Evelyn E	Norman A.	Farmers & MerchantsBank	Mortgage	Apr. 3	1 8:45	MA	230	being Pt: $NW_{\frac{1}{4}}^{\frac{1}{4}}$ Sec. 11-12-4. Pt: $SE_{\frac{1}{4}}^{\frac{1}{4}}NE_{\frac{1}{4}}^{\frac{1}{4}}$ Sec. $\frac{1}{4}$ -12-4
OLTZ, Etal	Evelyn	Norman	Viking Village, Inc., etal	422629 Decl.Cov.	1978 Apr. 19	2:43	PM	126 780	Declaration of Protective Covenants of Huntington Park - See Record
OLTZ	Evelyn E.	Norman A.	Donald F. McMillen, etux	424114 W. Deed	1978	9 8:30	AM	129 202	Pt: $SE_{4}^{1}NE_{4}^{1}$ Sec. 4, Tl2N, R4E
лига	Esther	•	Donata 1. McMillen, Coux	426483	1978	5 0.30	N.1	132	Pt. $NW_{\frac{1}{4}}^{1}SW_{\frac{1}{4}}^{1}$ , Sec. 33-12-5, pt. Vill. Rock Spring
OLTZ	Evan E. Esther	* * * * * * * * * * * * * * * * * * *	Marvin E. Holtz, etux	Land Cont.	Sep. 2	0 8:30	AM	735	Pt. In. Excelsior; pt. $NE_{\mu}^{1}SW_{\mu}^{1}$ , Sec. 33-12-5, et
OLTZ	Evan E.		R. S. & L. Consolidated Co-op	426540 W.Deed	Sep. 2	1 2:20	PM	132 820	Pt. $NE_{4}^{1}SW_{4}^{1}$ & $NW_{4}^{1}SW_{4}^{1}$ , Sec. 33-12-5 Vill. Rock Sp
OLTZ	Jean Evan, Esther	Marvin	R. S. & L. Consolidated Co-op	427499 Optiom	1978 Nov. 2	2:50	PM	134 340	Lot 1 Cert. Surv. 799 in $NE_{\mu}^{1}SW_{\mu}^{1}$ & $SE_{\mu}^{1}SW_{\mu}^{1}$ Sec. 3 T12N, R5E, Vil. Rock Springs & Tn. Excelsion
HI I NO MODELLA DE ANTONIO E EL COSTO MODELLA DEL CONTROL E CONTROL E CONTROL E CONTROL E CONTROL E CONTROL E	Jean A.	Marvin	R. S. & L.	427500	1978			134	Springs
OLTZ	Ev <b>a</b> n, Esther		Consolidated Co-op	W. Deed 428506	Nov. 2	2:50	PM	136	Pt: $NW_{\frac{1}{4}}^{\frac{1}{4}}SW_{\frac{1}{4}}^{\frac{1}{4}}$ & $NE_{\frac{1}{4}}^{\frac{1}{4}}SW_{\frac{1}{4}}^{\frac{1}{4}}$ Sec. 33, Tl2N, R5E, Vil. Roo
OLT		Victoria C. Mary T.	The Baraboo National Bank	C.R.E.S.Agt 428721	Dec. 1	.3 2:30	PM	95 136	Pt: $NW_{\frac{1}{4}}^{\frac{1}{4}}NE_{\frac{1}{4}}^{\frac{1}{4}}$ Sec. 2, TllN, R6E $E_{\frac{1}{2}}^{\frac{1}{2}}NW_{\frac{1}{4}}^{\frac{1}{4}}$ Sec. 4, TllN, R4E and
OLTZ		William D.	William D. Holtz, etux	Q.C.Deed	Dec. 26	8:30	AM	435	SSNW Sec. 4, ILIN, N4E and SSSW SSW SES SEC. 33, TI2N, RHE NW LSE L; NE LSE L; NE LSW L; Pt: SE LNE L Sec. 4, TIIN,
OLTZ		Mary T. William D.	William D. Holtz, etux	428722 Q.C.Deed	1978 Dec. 26	8:30	AM	136 436	R4E w/except.
	Esther, Jean Evan E.		R. S. & L. Consolidated	429564	1979			_137_	Pt: NW市SW市 & NE市SW市 Sec. 33, Tl2N, R5E, Pt: NE市
OLTZ	Evan E.	Marvin	Co <b>-</b> Op	W. Deed 431188	Feb. 7	2;55	FM	736 140	& $NW_{4}^{1}SW_{4}^{1}$ Sec. 33-12-5, Vil. Rock Springs, etc. Lot 1 Cert. Survey No. 721, rec. Vol. 3, page 72
OLTZ	Evelyn E.	Norman A Mary T.	Linda E. Blakeslee	W.Deed 432416		10:45	AM.	229 142	loc. $SE_{\mu}^{1}NE_{\mu}^{1}$ , Sec. 4-12-4. $E_{2}^{1}NW_{\mu}^{1}$ Sec. 4, Tlln, R4E; $S_{2}^{1}SW_{\mu}^{1}SW_{\mu}^{1}$ Sec. 33, Tl2N,
OLTZ		William D.	Farmers and Merchants Ban	Mortgage	June 2	1 9:45	AM.	169	R4E, etc.
OLTZ, Etal		Sharyl	The Reedsburg Bank	432754 C.R.E.S.Agt	1979 July 6	10:40	AM	142 692	Lot 1 Cert.Surv. 789 Vol. 4 Page 789 w/except.
<b>,</b>	AND			432755	1979			11.0	Lot 1 Cert. Surv. 883 Vol. 4 Page. 883 in NWLSEL Sec. 18-11-4, Tn. Winfield
OLTZ, Etal	Bernice Herol	Sharyl	The Reedsburg Bank	Mortgage 432753	July 6			142	THE MANUEL POOR TO-TT-49 THE MANUELLE
OLT	Bernice, Harol Ivan Harold I.	Victoria	Gerald R. Holt, etux	W. Deed	July 6	10:05	MA	691	Pt. $NE_{ij}^{1}SE_{ij}^{1}$ Sec. 8, Tl2N, R6E
OLT	Ivan, Bernice		Gerald R. Holt, etux		1979 July 16	3:15	PM		Pt. $NE_{\frac{1}{4}}^{\frac{1}{2}}SE_{\frac{1}{4}}^{\frac{1}{2}}$ Sec. 8, Tl2N, R6E
OLT	Gerald R.	Mary E.	Baraboo Federal Savings and Loan Association	433269 Mortgage	1979   July 3	11:45	5 AM	143 493	Pt. $NE_{u}^{1}SE_{u}^{1}$ Sec. 8, Tl2N R6E
	Evan E. Esth	er	State of Wisconsin Depart-	433952	1979			144	Pt. NWLSWL Sec. 33, Tl2N, R5E; Pt. NELSWL Sec.
OLTZ, Etal	Jean A.	Marvin E.	ment Agri. Trade, etc. etal	Farm.Pres.	Aug. 2'			145	12-5; Pt. $SW_{+}^{1}SW_{+}^{1}$ Sec.33-12-5; Pt. $SE_{+}^{1}SW_{+}^{1}$ Sec.33-12
DLT	Gerald Roy	Mary	Lloyd T. Pollard, etux	W.Deed	Sep. 1	10:15	AM_		Pt. $NE_{\mu}^{1}SE_{\mu}^{1}$ , Sec. 8, Tl2N, R6E.
LTZ	M - AND - AND - MANAGEMENT - MA	Rick N.	Farmers and Merchants Bank	434492 Mortgage	1979 Sep. 19	11:05	AM.	145 585	W1 lots 4 & 5 Blk. 8 Mott's 1st Add. City Reeds
OLT	Jean L		Carl C Johnson, etal	436913 Q C Deed	1 วัด8ก			1)i0	Pt NW W Sec 9 Tl3n R6E City of Wisconsin Delin Cert Surv Map 350 Pt Lot 1
	ANTERIOR DE ANTERIORA ELECTRACIONA CONTROL PRODUCTION DE ANTERIOR DE ANTERIOR DE ANTERIOR DE ANTERIORA DE ANT	e for the time that the second control of the contr	· ·	437278	Jan 2 1980	2.20	ТЭВ.	150	
LT,	Dorothy	Robert F	Carl C Johnson, etal Production Credit	Q C Deed 439051	Feb 13			153	Pt NWHNWH Sec 9 Tl3N R6E City Wisconsin Dells S2SWH; SWHSEH; Sec. 3; Pt. E2NWH; W2NEH w/except
LT .	Kenneth L.			Mortgage	June 2	2:35	PM	~	Sec. 10, T12N, R6E Pt. $NW_{\frac{1}{4}}^{1}SW_{\frac{1}{4}}^{1}$ Sec 33; Pt. $NE_{\frac{1}{4}}^{1}SW_{\frac{1}{4}}^{1}$ Sec. 33; Pt. $SW_{\frac{1}{4}}^{1}SW_{\frac{1}{4}}^{1}$
LTZ, Etal	Evan E., Esthe	er Marvin E.	State of Wisconsin Depart Agri. Trade, etc, etal	439867 Farm.Pres.	1980 July	21 8:30	AM	154 321	Sec. 33; Pt. $SE_{\overline{4}}^{1}SW_{\overline{4}}^{1}$ Sec 33, Tl2N, R5E, etc.
	Bernadine			441000	1980		-	156	
OLTZ	Jonathon		Bank of Wisconsin Dells_	Mortgage 442604	Sep. 15			243 159 58	Survey Blk. 4 Dells Manor (Unit #1) Town Delton
HOLTZ	Evelyn	Norman A.	Walter M. Wallace, etal	W.Deed	Dec.	2:45	DM I	58	Lot 26 Eagle Add. Lake Redstone Sub.



GENERAL INDEX-GRANTOR DATE OF RECEPTION 1. BOOK GRANTEE DESCRIPTION OF LANDS GIVEN NAMES GIVEN NAMES SURNAME . KIND OF INSTRUMENT 2. PAGE **А ТО К** 1966 **2**34 349189 HORKAN George T. Albert Mislivecek, etux 28 Volume 206 of Mortgages on Page 652. Satn. 351021 Mar. 1:15 PM 236 1966 HORKAN 29 3:00 PM 244 Glen Lulu M. Conway July Volume 113 of Mortgages on Page 110. Satn. 353489 1967  $W_2^{\frac{1}{2}}$   $NW_4^{\frac{1}{2}}$ ;  $NE_4^{\frac{1}{2}}NW_4^{\frac{1}{2}}$  Sec. 6, Tl2N, R5E, according to Government Survey, containing 93 acres more or less. 238 HORKAN James P. Nancy Glen Horkan, etal 9:20 Feb. 196 AM 6739 Mortgage 1\_ 354406 HORKAN Thresa Emil Hammerschmidt, etux 17 8:30 'AM ~675 Apri] Satn. Volume 136 of Mortgages on Page 150. Esther A. 354634 1967 336 500 Part No NE4 SE4 Sec. 8, TllN. RLE: Raymond E. Schultz, etux HORKAN, Etal Joseph E. Part NW SE Sec. 8, Tiln, RLE; W.Deed May 355345 1967 240 HORKAN 20 Satned 8:30 AM 720 George T. Edward C. Hoff, etux June Volume 219 of Mortgages on Page 31. 21<sub>12</sub>2 586 1967 Vol. 135, Page 213; Volume 140, Page 328; Vol. 210, Page 165. 356921 HORKAN Satn. 8:30 George T. Edward C. Hoff, etux Oct. 9 AM 359253 342 676 1 968 HORKAN James E. Knudson, etux W.Deed 9\_ 8:30 AM George\_T.\_Jr Part Lot 8 Block 6, Original Plat, City Reedsburg. pr. 1968 247 361034 HORKAN George T. John E. Murray, etux 31 8:30 AM Satn. July 61 Volume 198 of Mortgages on Page 131. Bernice B. Janice F. 🤼 362862 1968 347 256 249 HOR KAN John B. Lawrence W. John J. Horkan, etux W.Deed Nov 1968 Pt: NW SW Sec. 36, T13N RLE 362970\_ Mortgage 18 8:30 HORKAN AM John J. LaReta A. Farmers & Merchants Bank Nov. 219 Land in Sec. 36, Tl3N, RhE; see record. Esther A. 1969 249 Part SW4 SW4 Sec. 36, Tl3N, RLE; 363522 HORKAN Joe E. John B. Horkan, etal Part. Rel. 6 | 8:30 AM Jan. 627 Volume 215 of Mortgages on Page 210. Bernice, B, Janice F. 1969 348 .363523 Order Discharge Lis Pendens filed in Volume 5 of HORKAN, Ptff's. John B. 113 Harry\_Swetland,\_etal,Dfdt Order 6 8:30 AM Lis Pendens, Page 176.
Na SW4 Sec. 36; SE4SE4 Sec. 35; Part NE4SE4 Sec. 35; Lawrence\_W. Jan. 348 363790 1969 HORKAN Lawrence W. John B. Horkan, etux 381 348 577 250 348 Janice F. W.Deed 31 2:30 Jan. Pt NWSE Sec. 35; Pt NESE; E NE (Pt.Sec. 35-13-4; ETC. 364024 W.Dæd John B. Bernice B. 1969 Part NENE Sec. 35; Part No NW4 Sec. 36; Tl3N RLE; Pt NWSE; NESE; Pt SWNE 25-13-4; etc.... HORKAN Lawrence W. Horkan, etux 20 2:50 PM Feb. Part NWNE; Pt SWNE; Nz SE Sec. 25; Pt NENE Sec. 35; Pt Nz NW Sec. 36; All Tl3N, RLE; etc... 1969 364025 HORKAN Janice F. Lawrence W. Federal Land Bank Mortgage Feb. 20 2:50 PM Esther A. 364350\_ 1969 250 Volume 215 of Mortgages on page 210 Pt: SE NW4, Sec. 21, T13N R4E; SE NE4; E SW1; HORKAN Joe\_E. John B. Horkan, etal Satn... Mar. 21 \_1:30|\_PM -576-The Production Credit 365242. 251 1969 N' SE' Sec. 21, T13N RLE. HORKAN Kathleen Robert P. Association of Baraboo Veterans Administration, Mortgage May\_ 1969 531 252 394 -2:15 PM Part NE Sec. 5, TllN, R3E, also known as Assessor's Lot 47, Village of Lime Ridge. HORKAN 8:05 AM Joyce J. Patrick Henry United States of America Mortgage July 7 Edna J. 366321 1969 Rel.Min.Lease July28 8:00 AM 351 452 HORKAN Duane F., Glen SW4 SE4 Sec.30, & NW4 NE4 Sec. 31, all T13N R5E Edward Kraemer & Sons, Inc Reedsburg 366723. 1969 253 HORKAN Mary\_Agnes\_\_ Bernard Farmers & Merchants Bank/ \_26 8:30 AM Mortgage Aug. N'z-of-Pt: Wz-NE'4-Sec.-3,-T12N-RLE--162-Ellen .366817... 1969 -352 St SEt Sec.30-13-5; St SW4 Sec.30-13-5; Pt: NW4-SE Glen\_Francis W.Deed 2 3:00 PM Sec. 30-13-5; Ez-NE4-SW4-30-13-5; NE4-31-13-5. Duane\_F.\_Horkan,\_etux\_ Sept <sub>-</sub> 130. .368008\_ 1969 353 HORKAN, Estate 501 356 486 William P. Mary Horkan Stafen, etal 25 11:10 AM Undiversint in Was SESSec. 18, T13N R5E.
PLot 18 Mott's Second Addition to Reedsburg, Being Fin.Jdgmt. Nov.370364 W. Deed 1970 Delta Langdon 8230 AM Jerome J. Lois L. June 1 Pt: SE4 NE4 Sec. 9, T12N, R4E. HORKAN, ETAL 370397 Mortgage 256 170 1970 June 2 Jerome J. Lois L. Delta Langdon 8:30 AN ORKAN Lot 3 Block 7, Titus' Addition to City of Reedsburg. ..373656. 1971 360 Undivided bof SWa Sec. 19, Tl3N R5E & SE' SEa Robert J. Horkan Patricia ORKAN, Estate 26 11:1d 24-13-4, etc. in. Jdgmt. Jan. -233 General Telephone \_373682\_ 1971 360 Kathleen t: SEANWA & SWANE A Sec. 21, T13N, RLE, Town of/ Robert P. Company of Wisconsin \_27 252 IORKAN Easement. Jan 8:30 AM June E. 374433 1971 260 John E. HORKAN Farmers & Merchants Bank 5 8:30 Mortgage AM Apr. 130 St SEt Sec. 3; Et NEt Sec. 10, T13N, RLE. 376095 Mortgage Lots 3h and 40 Oak Crest Park Sub., being Pt: SE4 Judy Edward F. 3级 658 9 Farmers & Merchants Bank 2:35 PM SE'4 Sec. 12, T12N, RIE. HORKAN 1971 377322 263 136 William A., Jr. Eugene H. Knuth, etux 13 8:30 AM HORKAN Satn. Sept. Volume 219 of Mortgages on page 283. Esther A. Assessor's Lot 70 except N 100 ft of W 110 ft & 377438 1971 HORKAN Joseph E. Joseph Pulvermacher, etux -8:30 AM 251 except N\_125 ft of E 61.2 ft., City of Reedsburg and Cont Sept 16 Edna J. General Telephone Company 365 1116 366 378144 1971 HORKAN Duane of Wisconsin Pt: SE'SE' Sec. 30, T13N R5E. 26 8:30\_ Easement\_Oct. Helen Winnie Siegman, etalW-CP-F.Jdgt. Pt.: Lot 10, Block 4, Mott's First Addition to the City of Reedsburg. 11972 2510:20 AM Theresa S. ]Jan. 685 HORKAN, Estate 381106 1972 General Telephone Company 368 HORKAN William A. 9 8:30 AM Pt: Els\_NW4 Sec.20, T13N R5E Town of Dellona Undivided 3/5 int in W2 SE4 Sec. 18, T13N R5E of Wisconsin Easement May. 418 Robert J. 381700 1972 369 William A. Jr W.Deed HORKAN, Etal John F. Horkan 8:30 AM <u>June</u> 87 381701... .369 1972 Undivided 1/5 of undivided > W> SE> Sec.18,T13N RSE HORKAN, Estate By Adm. Patricia John F. Horkan June . 88 Adm.Deed 8:30 AM Ellen \_382170 \_ .268 1972 Pt: SW4 SW4 ec. 31, Tl3N R5E Town of Dellona N. op Glens 7. James P. Horkan . e tux Pt.Release June. 23 8:30 AM 172 Volume 172 of Mortgages on page 51 382171 1972 369 HORKAN \_38**8**. W.Deed 23 8:30 AM ames P. ale\_Loomans,\_etux June Pt: NW4 NW4 Sec. 6, T12N R5E Town of Excelsior, etc. Reedsburg 383049... 1972 .269 HORKAN ohn J. Bernice B Mortgage 385937 W. Deed aReta A. Farmers & Merchants Bank Aug. 1972 3 10:00AM Pt: SW4 SW4 Sec. 36, T13N RLE. HORKAN John B. Henry C. Hansen, etux 5 11:30 AM 610 Pt: NE Sec. 35, Tl3N, RhE, Town Winfield. Dec. 1973 277 391303 HORKAN Mortgage NWANEA, Sec. 29, Tl2N, R3E. James Bernard Mary Agnes State Bank of Cazenovia 17 8:30 AM .596 Sept 391305 378 Esther A. 1973 HORKAN Joseph Pulvermacher, etux W.Deed 391815 Sept. 16 Pt. of Assessor's Lot 70, City of Reedsburg. 17 8:30 AM Joseph E. 378 Bernice B. 1973 Oct. 9 9:30 357  $NW_{4}^{1}SE_{4}^{1}$  Sec. 35, T13N, R4E, Town Winfield HORKAN John Ziech, etal AM John B. L.Contr. 392797 1973 Bernice B.  $SE_{\downarrow}^{L}SE_{\downarrow}^{L}$ ;  $NE_{\downarrow}^{L}SE_{\downarrow}^{L}$  Sec. 35, Tl3N, R4E, w/except. HORKAN W. Deed 3 8:30 AM 348 John B. Peter P. Meister, etal Dec. Pt:  $NW_{+}^{1}SW_{+}^{1}$  Sec/ 36, T13N, R4E Vol. 164 Deeds P. 280, Vol. 306 P.  $3^{42}$ .  $N_{\pm}^{1}Sec.36$ ;  $SE_{\pm}^{2}SE_{\pm}^{2}$  &  $NE_{\pm}^{2}SE_{\pm}^{2}$  Sec. 35, T13N,  $R_{\pm}^{2}E$ . 392799 197B 379 350 HORKAN John B. Albert O. Powell Affidavit Dec. 383 494 384 \_\_396611 W. Deed Esther A. 197 19 10:15 AM HORKAN Joan M. Johansen July Joseph E. Pt: Lot 3\_Blk\_l\_Orig. Plat\_City\_Reedsburg

197

Sept. 24 8:00 AM

-**5**86--

Pt: Lot 5, Blk 9 Titus Add. City Reedsburg

397761

W. Deed

Charles J. Barton

HORKAN

Mary Agnes

		LOCATE NAME BY RE	FERENCE TO KEYTAB	LE IN FRONT OF THIS SECTION.				
	FAULTLESS RECORD INDEX	GRANTOR	GIVEN NAMES	GRANTEE	1. NO. OF INSTRUMENT	DATE OF RECEPTION	1. BOOK	H. C. MILLER CO., MILWAUKER V-88884  DESCRIPTION OF LANDS
	SURNAME	A TO K	L TO Z	ONANTE	2. KIND OF INSTRUMENT	DF DA	2. PAGE	
	HORKAN	John_J.	LaReta A.	The Reedsburg Bank	399363 _Mortgage		1	Lot 22 Swan Add. to Lake Virginia Tn. Excelsion
	HORKAN .	Edward		Evalyn C. Hayes	399976 Rffidavit		387 1 <u>· 1</u> 40 387	W <sup>1</sup> NE <sup>1</sup> , Sec. 16-13-5. Vol. 131 P. 526. Vol.17 P. 428. Pt: N <sup>1</sup> 2SW <sup>1</sup> 4SW <sup>1</sup> 4
.•	HORKAN	Edward	, and the state of the property and the second of the state of the sta	_Evalyn C. Hayes, etal	400000 Affidavit		1 173	Sec. 16, T13N, R5E, Tn. Dellona   W2E2SE4 Sec.18, T13N, R5E and Pt: NW4SE4; Pt: NE4SE4;
	_HORKAN	Edward		Evalyn C. Hayes	400368 Affidavit		<u>и 418</u>	$SE_{+}^{1}SE_{+}^{1}$ Sec.17, T13N, R5E; Vol. 131, p.526; etc. See record.
	HORKAN	Bernice B. John B.		John Ziech, etux	401813 W.Deed	1975 July 1 8:30 AM	388 691	NW-3NW-SE-13, Sec. 35-13-4.
	HORKAN .	James Bernard	Mary Agnes	Robert J. Peterson, etu	402837 x W. Deed 403986	1975 Sept. 28:30 AM	- 17	NW <sup>1</sup> <sub>4</sub> NE <sup>1</sup> <sub>4</sub> Sec. 29, T12N, R3E
	_HORKAN	Kathleen	Robert, P.	The Federal Land Bank of Saint Paul	403906 Mortgage_ 404008		290 323 391	$SE_{\mu}^{1}NE_{\mu}^{1}$ , $N_{2}^{1}SE_{\mu}^{1}$ , $E_{2}^{1}SW_{\mu}^{1}$ . ;Pt: $SW_{\mu}^{1}NE_{\mu}^{1}$ Sec.21-18-4
2.	HORKAN	John J.	LaReta A.	Charles M. Krohn, etux	W. Deed 406705	Nov. 3 10:00 A	164 102	Pt: SW <sup>1</sup> <sub>4</sub> SW <sup>1</sup> <sub>4</sub> Sec. 36, T13N, R4E
	HORKAN	Bernice B. John B. Bernice B.,	Janice Fav	Lawrence W. Horkan, etux	Land Cont	Apr. 15 8:30 A	W 157	$N_{2}^{1}SW_{4}^{1}Sec.36$ ; $S_{2}^{1}NW_{4}^{1}Sec.36$ ; $S_{2}^{1}NW_{4}^{1}NW_{4}^{1}NV_{4}^{1}$ Pt; &SE4NE4 Sec.35
	HORKAN	John B. Bernice B.,	Lawrence W. Janicé Fay	Michael O. Morgan, Sr.		d July 20 8:30 AM	108	Lot 2 Cert. Surv. Map 400 Vol. 2 Cert. Surv. Page 400
	HORKAN ·	John B.	Lawrence W.	John J.Horkan, Jr., etux	W. Deed 411132	Oct 18 8:30 A	M 94 108	Lot 1 Cert. Surv. 400 Vol. 2 Surv. Page 400
	HORKAN ,	Jerome J.	Lois L.	The Reedsburg Bank .	Mortgage 411133	Nov. 9 10:00 AM	1 809	Lot 32 Ault's Add. Lake Virginia Tn. Excelsior
	_HORKAN	Jerome J.	Lois L.	The Reedsburg Bank	H 14 m 12 11 11 11 11 11 11 11 11 11 11 11 11	st.Nov. 9 10:00 AM	H	Land in Titus' Add. City Reedsburg - See Record
	HORKAN	Janice F.	Lawrence W.	Ernest D. Bohl, etux	W.Deed 413738	Apr. 1 9:20 AM	4 51	NEHSEH; pt. SEHSEH; pt. NWHSEH; SEHNEH, Sec. 10-11-3.
	HORKAN	Janice F.	Lawrence W.	Gilbert R. Grosskreutz, e	413730 ux W.Deed 413740	Apr. 1 9:20 AM	112	Pt. $NW_{\mu}^{1}NE_{\mu}^{1}$ ; pt. $SW_{\mu}^{1}NE_{\mu}^{1}$ ; $N_{2}^{1}SE_{\mu}^{1}$ , Sec. 25-13-4, etc.
	HORKAN	Janice F.	· Lawrence W.	James F. Gavin, etal	W.Deed 417961	Apr. 1 9:20 AM		$E_{2}^{\frac{1}{2}}NE_{4}^{\frac{1}{2}}SE_{4}^{\frac{1}{2}};$ $SE_{4}^{\frac{1}{2}}SE_{4}^{\frac{1}{2}};$ $Sec.$ 18-12-5 w/exceptions.
	HORKAN	Jerome J.	Lois L.	Robert H. Nelson, etux	W. Deed 418007	Sep. 19 11:30 AM	y 586	Pt: Lot 3 Blk 7 Titus' Add. City Reedsburg
	HORKAN	Bernard	Mary Agnes	Gavin Brothers, Inc.	Mortgage 418548	Sep. 20 8:30 AM	119 664 120	S\frac{1}{2} Lot 6 Block 17 City Reedsburg  Tn. Excelsion
	HORKAN .	Jerome J. Ellen	Lois L.	Delta Langdon	Mortgage 419678	Oct. 13 8:30 AM	473 122	Lot 32 Ault's Add.Lake Virginia Sec. 8, Tl2N, R5E/
	HORKAN	Glen Ellen		James P. Horkan, etux	Satn. 419679		182 122	Volume 172 of Mortgages on page 51
	HORKAN	Glen Ellen		James P. Horkan, etux	Satn. 419680	Nov. 29 9:45 AM	183 122	Volume 194 of Mortgages on page 369
	HORKĄN	Glen		James P. Horkan, etal	Satn. 419681	Nov. 29 9:45 A	м 184	Volume 238 of Mortgages on page 673 Pt: $SW_{+}^{1}$ Sec. 31; $NW_{+}^{1}SE_{+}^{1}$ Sec. 31, T13N, R5E. Pt: $W_{2}^{1}$
	HORKAN	James P.	Nancy I	armers & Merchants Bank	Mortgage 419878	Nov. 29 9:45 A	M 185	Nut; Nethut sec. 6, Tl2N, R5E  Swt Sec. 31 & NwtSet Sec. 31, Tl3N, R5E. W2Nwt; &
	HORKAN	James P. Bernice B.	Nancy	_James_LLiegel,_etux	Land Contr 419899		477 122	NELNW Sec. 6, Tl2N, R5E, w/except.
-	HORKAN	John B.  Bernice B.,		Richard S. Meister, etal	Satn. 420137		H	Volume 279 of Mortgages on page 194
	HORKAN	_John_B	Lawrence W.	Peter P. Meister, etal	W.C.Deed 421678	Dec. 21 4:25 F	м 857 125	Pt: $NW_{\mu}^{\frac{1}{4}}SW_{\mu}^{\frac{1}{4}}$ Sec. 36, Tl3N, R4E $NE_{\mu}^{\frac{1}{4}}SW_{\mu}^{\frac{1}{4}}$ Sec. 36; $S_{2}^{\frac{1}{2}}NW_{\mu}^{\frac{1}{4}}$ Sec. 36;
	HORKAN	Bernice B. John B.	Sandra L.	Lawrence W. Horkan, etux Baraboo Federal Savings		Mar. 9 8:30 A	99 × 1 × × × × × × × ×	Pt: SE <sup>1</sup> / <sub>4</sub> NE <sup>1</sup> / <sub>4</sub> Sec. 35, T13N, R4E
	HORKAN			and Loan Association .	Mortgage 424592			Pt: $NW_{4}^{1}NE_{4}^{1}$ Sec. 1, Tlln, R6E
	HORKAN			R. William C. Bladl, eta	14	July 6 9:45 AM	Market Transfer	Waswuseu Sec. 7, Tl3N, R4E, Tn. Winfield
	HORKAN	Gertrude A.	Thomas P.	Bank of Wisconsin Dells	Mortgage 428862	July 21 8:30 AM	1391	Pt: $E_{2}^{1}NE_{4}^{1}SW_{4}^{1}$ Sec. 4, Tl3N, R6E
	HORKAN		Martin D.	Joseph J. O'Boyle, etux State of Wisconsin Depart-	W. Deed	Jan. 2 3:05 PM	623 137	Pt: Lots 2 Blk 2 Peck's Add. City Baraboo Pt: SELNWL Sec. 21, T13N, R4E Tn. Winfield. Pt:
-	HORKAN	Kathleen	Robert P. Sandra L.	ment Trade, Agri., etc. etal Western Federal Savings	Farm. Pres 429978	s. Jan. 15 8:30 AM	37 138	NE <sup>1</sup> / <sub>4</sub> Sec. 21,T13N, R4E, etc.
	HORKAN	dam on second	Martin D.	and Loan Association	Mortgage 430368	Mar. 5 9:30 Al	M 415	NE::NW:: w/except.; Pt: NW::NW::;< <u>Pt:</u> SE::NW::; Pt: SW:::NE::
	HORKAN	Ka thleen	Robert P.	The state of the s	Land Contr. 431998	Mar. 26 8:30 AM	141	; $SE_{\mu}^{1}NE_{\mu}^{1}; E_{2}^{1}SW_{\mu}^{1}; N_{2}^{1}SE_{\mu}^{1} Sec. 21-13-4; Sec. 28$
	HORKAN		William A. Jr	. Eugene H. Knuth, etux General Telephone	Satn. 432175	June 4 8:30 AM	527_ 141	Volume 263 of Mortgages on page 137.
	HORKAN	John F.	Robert J.	Company of Wisconsin General Telephone	Easement 432832	June 11 1:45 PM	142	Pt. E2SE4SE4, Sec. 24-13-4 Town Winfield.
	HORKAN	Janice Fay	Lawrence W. Sandra L.	Company of Wisconsin	Easement 433310	July 10 11:45 At	143	Pt: S2NW1NV Sec.36,T13N,R4E, Tn. Winfield.
	HORKAN	and the state of t	Martin D. Margaret Nor		W. Deed 436611	July 31 9:30 AM	149	Lot 11 Blk 1 Wallace's Add. City Baraboo  EZSEL, NWLSEL, EZSWLSEL, WZSWLSEL, S3/8SELSWL,
	HORKAN		Patrick H.	James M. Horkan, etux State of Wis. Dept. Ag.,	Land Cont. 436594	1980	148	Sec. 17, T13N, R4E
	HORKAN, etal	James P. Edna J	Nancy	Trade & Con. Prot., etal	Farm.Pres. 436764	1980	149	WZNW & NE NE NE NE NE NE NE NE NE NE NE NE NE
	HORKAN	Duane F	Margaret Nore	1	W Deed 436849	Jan 15 8:30 A	149	NELSWI Sec 30-13-5 Th Dellona
	HORKAN	Carol J	Patrick H .	James M Horkan, etux	Q C Deed 436851	Jan 18 8:30 AM	149	W2NW4NE4 & NE4NW4 Sec 20 Tl3N, R4E
	HORKAN	James M	Margaret N	Patrick H Horkan, etux	Mortgage 436850	Jan 18 8:30 AM	149	$W_{2}^{1}NW_{4}^{1}NE_{4}^{1}$ & $NE_{4}^{1}NW_{4}^{1}$ Sec 20 T13N R4E
-	HORKAN	Bernice B	Patrick H	James M Horkan, etal  Mark J Birdsill, etux	Rel Gift Ta	1980	150	$W_{2}^{1}NW_{4}^{1}NE_{4}^{1}$ & $NE_{4}^{1}NW_{4}^{1}$ Sec20 T13N R4E
	HORKAN Etal	John B Kathleen	Patrick D Robert P	State of Wisconsin Depart-	437987	Mar 4 8:30 AM 1980 Mar 27 8:30 AM	구하	Pt SWLNEL Sec 25 T13N R4E Pt: SELNWL Sec 21, T13N R4E Tn Winfield. SELNEL;
	CHARGE TO LARGE TO A COMMENT OF THE	TO OUTER!!	ajamba k. salan dikumiya merakan dan perkembandan keresakan dan diku diku bilan sebilan sebilan dan diku bilan	Production Credit	438878	1980	152	$NE_{\overline{\mu}}^{1}SW_{\overline{\mu}}^{1}; NE_{\overline{\mu}}^{1}SE_{\overline{\mu}}^{1} & NW_{\overline{\mu}}^{1}SE_{\overline{\mu}}^{1}; SE_{\overline{\mu}}^{1}SW_{\overline{\mu}}^{1} Sec 21, T13N R^{1}E, etc.$
	HORKAN	C	Patrick D.	Association of Baraboo	Asgmt.L.C.	May 21 2:15 PM	766_	Reel_139, Image_4

(76-A)

FAULTLESS RECORD INDEX	GRANTOR			NO OF 1	DATE	OF R	ECEPTIC	И	1. BOOK	
SURNAME	GIVEN NAMES A TO K	GIVEN NAMES L TO Z	GRANTEE	1. NO. OF INSTRUMENT 2. KIND OF INSTRUMENT	MONTH	DAY	HOUR	PART OF DAY	1. BOOK 2. PAGE	DESCRIPTION OF LANDS
HORKAN		Sandra L. Martin D.	The Baraboo National Bank	439182 R.E.Sec.Agt	1980 June	9	2:20	PM	153 278 154 513	Pt. Nwinei, Sec. 1, Tlln, R6E.
DRKAN	Bernice B. John B.		The Baraboo National Bank Lawrence W. Horkan, etux	439998 W. Deed	1980 July	28	8:30	MA	154 513	Pt. NELNWL Sec 36, TL3N, R4E
RKAN	Joyce	Patrick H.	Wisconsin Finance Corpora	441733 tion Mtg.	1980 Oct.	22	9:25		157 467	Pt. NETNET, Sec. 5, Tlln, R3E a/k/a
ORKAN	Joyce	Patrick H.	Wisconsin Finance Corpora	441820	1980				157	Pt. NE <sup>1</sup> <sub>µ</sub> NE <sup>1</sup> <sub>µ</sub> Sec 5, TllN, R3E  (Assessor's Lot 47 Vil. Lime Ridge  Pt. NE <sup>1</sup> <sub>µ</sub> NE <sup>1</sup> <sub>µ</sub> Sec 5, TllN, R3E  (Assessor's Lot 47 Vil. Lime Ridge
ORKAN	Joyce	Patrick H.	Wisconsin Finance Corporati	441821	1980	27	9:30 9:30	AM	157	Pt. NELNEL Sec 5, Tlln, R3E
	Donald			442547 Land Contr	1980 Dec.				158	Pt Lots 3 & 4, Block 37, City of Baraboo, form
ORKAN	Edward		Meta_M. Manglos	Land Contr	рес.	_ 2	2:20	PM	905	re hots 5 & 4, block 57, city of Baraboo, form
									AN ORDER THAT AND AND AND AND AND AND AND AND AND AND	
		, and an absolution of articular lattice deleterations deleterates for these world are their ray or a sur-		g w cur neu neus comp comp active cur neu su pass an com cu pos						
							······			
	CONTROL OF A CONTROL OF THE CONTROL									
-							·		- W. ALONDON - W. A. A. A.	
				The state of the s						
				7 7 2 10 00 00 00000000						
er for the section of										
and the second of the second o	AND AND THE STATE OF THE STATE	M								
, , and another an an absolute , , and another and .	on pay and ? He of their bank haldesthamments as the formationships of the haldestham and hald haldest									
definitional district of the control		and the second s	*** Thromatelesische ** ** ** ** ** ** ** ** ** ** ** ** **		NAMES OF ADDRESS OF THE PARTY.					
				and the state of t					· As asserting the reconstruction of	
					·					
and the state of t		111 1 1 1 1 1 1 1 1 1 1 1 1 1 1 1 1 1	A PRODUCTION AND A SECOND SECO	**************************************						
	The state of the s	In a Personal State of the Committee of		e - Housemannelle (d) (m) (r) a ballatin (d) (r) a ballatin (d) (r) a ba	an apong mar on a st	ļ				
	Account of the second of the s						•			
	gge ga <sup>ng</sup> and a constitution where the constitution of the consti	MADE In a strongware later of one or on one order a 2 2 time cause of control of the control of		Astronomous and a second and a						
				mas and one controlled to provide the prov			>=====================================			
		- 1		The contract of the contract o						
			·	SANDAGERA, JOSEPH CONTROL SANDAGE STORM STORM SANDAGE STORM						1
		AND THE PERSON NAMED AND ADDRESS OF THE PERSON NAMED AND ADDRE		A MATERIAL PROPERTY OF THE STATE OF THE STAT						
har is a substitution of the substitution of t		M. C.		Management of the second secon						
of the contributions attailed the descent of the contribution of t	and annual constitution one of the constitution of the constitutio			and man and and areas or a 1 May a sail a sail a sail a sail a sail a sail a sail a sail a sail a sail a sail a	-					
							**************************************			
		ONE COMMITTEE CO				or a summanum	***************************************			
	nagaripanya ya muuniishiikishi ilikii iliki ilikii ilikii ilikii ilikii ilikii ilikii ilikii ilikii ilikii ilik				,					
	THE THE PARTY OF S S STATE OF SM SM SM S SERVENING AS S AS A SM SM S SERVENING AS S AS A SM S SM S S A SM S SM S S A SM S S A SM S S A SM S S A SM S S A SM									
									-	
	and the statement of the section of			A AND AND AND AND AND AND AND AND AND AN					-	
		TO A 1000 ON THE WORLD WAS A 12 MIN AND M. J					PARTITION OF THE PE			
	MANGANIN - 10 June Mangarakan - Inggrasi Mangarakan Mangarakan Mangarakan Mangarakan Mangarakan Mangarakan Man	THE CANADAM MANAGEMENT AND A CANADA AND A CA			,					
	I					_				
					ll.			. 1		
							ушинирга Ушейнагина		CHAIN AND AND AND AND AND AND AND AND AND AN	
						-				
						e e				
						e e	- /			



GENERAL INDEX-GRANTOR DO LOCATE NAME BY REFERENCE TO KEYTABLE IN FRONT OF THIS SECTION.

	FAULTLESS RECORD INDEX	RANTOR								H. C. MILLER CO., MILWAUKEE Y-88384
	SURNAME	GIVEN NAMES A TO K	GIVEN NAMES L TO Z	GRANTEE .	1. NO. OF INSTRUMENT 2. KIND OF INSTRUMENT			HOUR PAR	Z. PAGE	DESCRIPTION OF LANDS .
	HOWARD		Michael J. Rosa	Farmers & Merchants Bank	359049 Mortgage 359333	1968 Mar. 2 1968	26 8	3:30 AM	244 718 343	Land in Titus Add. to City of Reedsburg.
	HOWARD		Michael J.	Rosa Howard	W.Deed	Apr. 1	16 8	3:30 AM	20_	Part_Lot_4, Block_6, Titus_Add., City_Reedsburg.
	HOWARD,,Estate		Timothy	Nellie Gavin, etal	361718 Fin.Jdgmt.	Sept 1	10 1	1:30 AI	345 1 695 345	Pt: NW SW4 Sec. 11, T10N R3E
		John .	Michael	June Montgomery, etal	361719		10 1	1:30 A	1 699_	Pt: SW4 NW4 Sec. 11 T10N R3E, etc.
	HOWARD, Etal		Robert	Rose Howard	362571 Q.C.Deed 365768	0ct. 2	24 8	:30 A		Part SW4 NW4 Sec. 11, TlON, R3E;
	HOWARD		Rose	John R. Howard, etux	_L.Cont 367272	June_2 1969	- 1		352	Part_NWSW_11-10-3; Part_SWNW_11-10-3;
_	HOWARD		ZEONE	Howard's Motel Inc.	W.Deed 372942	Sept. 1970	30 1	10:140 Л	559 _359	Part NE NW Sec. 21, Tl3N, R6E;
	HOWARD	Albert	Viola_M	Roy E. Howard, etux	L. Contrac 373494		27 8	30 AM	_453_ 360	Lots 13 & 16, Block 62, Village of Lake Delton.
	HOWARD		Rosa	Michael J. Howard	W.Deed 382357	Jan. 1972	- 1		122 369	t: Lot 4 Blk 6 Titus Add to City Reedsburg. Pt: NW SW Sec. 11, TION, R3E. Pt: SW NW Sec. 11
	HOWARD		Rose Vivian	John R. Howard, etux	384334	July 1972			371	TION, R3E
	_HOWARD		Roger_S.	Circus World Museum, Inc. State of Wisconsin Depart-	Q.C.Deed_ 389551_	Sept 2			376	Pt: Nw Sw Sec.35, T12N R6E
	HOWARD	Hobart G		ment of Natural Resources State of Wisconsin Depart-		June 2	-		376	Lots 5 & 24 Blk. 8, Loch Mirror Park, Tn. Delton.  Lots 5 & 24, Blk. 8, Loch Mirror Park Tn. Delton.
	HOWARD	Hobart G. Betty A.	_	ment of Natural Resources The First National Bank &		1973		3:15   F	278	
-	HOWARD	Douglas G.	Mary K.	Trust Company of Baraboo The First National Bank &		Nov. 1973 Nov. 3		3:30 F	- #	Lot 18 Warren Park Add. City Baraboo
	HOWARD		Sammy S. Mary K.	Trust Company of Baraboo State of Wisconsin =	Mortgage 392782	1973	.	·	279	Land in Sec. 35-12-6, See Record.
	HOWARD	-	Sammy S. Marcia K. Roger L.	Dept. of Veterans Affairs Farmers a Citizens Bank	Mortgage 397818 Con.R.E. Sec.Agmt.	1974	07 0	3:00 PM	175 284	Land in Sec. 35-12-6, See Record.  Lot 15 The Windings in Gov. Lot 2 Sec. 25, T10N,  R6E, Tn. Prairie du Sac
	HOWARD, Etal		Vivian P.	Thomas A. Kaczmark	398088	1074	- !		1 385	Lot 2. Block 14. Lyons Sub.
	HOWARD	Albert	Viola	Bank of Wisconsin Dells	W. Deed 398376 Mortgage	1974 Nov	14.1	3:30 A	134 284 M 608	Pt: Lot 1, 2, 3, Blk 34 Orig. Plat Vil. Delton. peing Pt: NE4SE4 & Pt: SE4NE4 Sec.20-13-6
	HOWARD	Corinne M.	Robert D.	Western Federal Savings and Loan Association	403006 Mortgage	1975			289 W 273	Lot 1, Blk. 5, Dwinnell's Add., City of Reedsburg.
	HOWARD, Etal			Farmers & Citizen <b>x</b> Bank	78604 Fin. St.	1976 Feb		8:30 AI		All_equip-fixtures-accounts-inventory,etc
	HOWARD, Ptffs.	Albert	Viola M.	Roy E. Howard, etal, Dfdts	406373 Lis Pens.	1976 Mar.		8:30 A	5 M 267	Volume 359 of Deeds on page 453. Lots 13 & 16 Blk. 62 Vil. Lake Delton.
	HOWARD	Joyce E. Chester W.		National Savings & Loan Association	406533 Mortgage	1976 Apr.	7 1	.0:00 A	101 M 868	Lot 5 and Pt: Lot 6 & 4 Block 1 Lesson and Paar's Add. Village of Spring Green
	HOWARD	Joyce Ch <b>es</b> ter		William J. Schoenmann, et			24	8:30 AI	104 4 451	Lot 1 Cert. Surv. 13 in SELSEL Sec. 12, T8N, R3E Vil. Spring Green, etc.
	HOWARD	Joyce Chester		National Savings & Loan Association	408853 Mortgage			9:30 AI	105 4 364	Lot 3 Cert. Surv. 13 in SE <sup>1</sup> <sub>4</sub> SE <sup>1</sup> <sub>4</sub> Sec. 12, T8N, R3E Village of Spring Green
*	HOWARD	Joyce Chester		Gerald B. Coleman, etux	410312 W. Deed	1976 Sep. 30	0  8	:30	107 M 553	Pt: Lot 4; Lot 5; Pt: Lot 6 all Block 1 Leeson and Paar's Add. Vil. Spring Green
	HOWARD	Joyce Chester		Alfred L. Wilcox, etux	410434 W. Deed	l I		9:15 A	~ #	Lot 3 Cert. Surv. 13 in $SE_{4}^{\frac{1}{4}}SE_{4}^{\frac{1}{4}}$ Sec. 12, T8N R3E, Vil. Spring Green
	HOWARD	Joyce Chester		National Savings & Loan Association	410823 Mortgage	1976 Oct.	27	8:30 A	17	Lot 18 Fairview Terrace Vill. of Spring Green.
	HOWARD	Joyce Chester		John J. Stephens, etux	412315 W. Deed	1977 Jan.	10	8:30 A		Lot 18 Fairview Terrace Vil. SpringGreen
	HOWARD	Chester W.		National Savings & Loan Association	412485 Mortgage 412488	1977 Jan. 1	19	9:45	110 M 860	Lot 6 Fairview Terrace Add. Vil. Spring Green
	HOWARD	Chester W	•	National Savings & Loan Association	Mortgag e 412614		19	9:45	11	Terrace Lot 23 Fairview/Add. Vil. Spring Green
	HOWARD	Joyce Chester Joyce		Scotbar Enterprises, Inc.	412614 Mortgage 412615		26	8:30 A	104 104	ot 23 Fairview Terrace Add. Vil. Spring Green
	HOWARD	Chester		Scotbar Enterprises, Inc.	Mortgage 413612		26 8	3:30 A	106 112	Lot 6 Fairview Terrace Add. Vil. Spring Green Pt: Lots 1, 2, 3, Block 34 Orig. Plat Vil.
- <b>•</b>	HOWARD	Albert	Viola	Bank of Wisconsin Dells	C.R.E.S.Agt 413613		28	8:30 A		Delton form. Norris now vacated in Tn. Delton
	HOWARD	Albert	Viola	Bank of Wisconsin Dells	Mortgage 415263	Mar.		8:30 A	709 115	Lots 13 & 16 Blk 62 Orig. Plat Vil. Lake Delton
	HOWARD		Zeone	Howard's Motel, Inc.	Satn. 416894	June 1977	6	8:30 A	118	
	HOWARD	Chester W.		LaVarn Fargen, etux	W. Deed 416947	Aug. 9		30 A	118	Lot 23 Fairview Terrace Add. Vil. Spring Green
	HOWARD	Corinne M. Betty A.	Robert D.	Dale E. Fish	W. Deed 417118	Aug. 1977		LO:00 A	118	Lot 1 Blk 5 Dwinnell's Add. City Reedsburg
	HOWARD	Douglas G.		Gary D. Crawford, etux	W. Deed 417344	1977	, ,	9:50 A	118	Lot 18 Warren Park Add. City of Baraboo.
	HOWARD	Corinne M.	Robert D.,Sr	Richard D. Schulenburg, e	418176	Aug. 2			119	Lot 9 Sanders Sub. City Reedsburg  Lot 6 Fairview Terrace Add. Vil. Spring Green
	HOWARD	Chester W	M-11.	Russell L. Bauer, etux	W. Deed 418212	Sep. 2			120	being Pt: S\frac{1}{2}NW\frac{1}{4}NW\frac{1}{4}Sec. 18, T8N, R4E
	HOWARD , Est. by Per	··· — · · · · · · · · · · · · · · · · ·	Philip	Ronald P. Howard	Per.Rep.Deed 418324	1977			120	Pt: NWHSWH Sec. 35, T12N, R6E, City Baraboo
	HOWARD, Estate	Clara	Tr.2 _ 9 -	Philip Howard	Cert.Term. 419282	1977	- 1		121	Pt. $NW_{\overline{4}}^{1}SW_{\overline{4}}^{1}$ , Sec. 35-12-6, City of Baraboo.  Lots 13 & 16 Blk 62 Vil. Lake Delton
	HOWARD	Albert	Viola Mary K.	Roto Electric Company, et The First National Bank a	nd 420111	1977	ĺ		122	Pt. NWISWI, Sec. 35-12-6 City of Baraboo.
	HOWARD HOWARD		Sammy S.  Ronald P.	Trust Co. of Baraboo  The First National Bank an Trust Company of Baraboo	Mortgage d 422813 Mortgage	1978 Apr		3:05 P	127	Pt: NWLSWL, Sec. 35-12-0 City of Baraboo.  Pt: NWLSWL Sec. 35, Tl2N, R6E, City Baraboo
	HOWARD	Albert	Viola	Bank of Wisconsin Dells	Mortgage 424224 Mortgage	1978 June			129	Pt: Lots 1,2,3, Blk 34 Orig. Plat Vil. Delton form Norris, etc.
					-3-80			- J-   A	1-3/0	

LOCATE NAME BY REFERENCE TO KEYTABLE IN FRONT OF THIS SECTION FAULTLESS RECORD INDEX GRANTOR DATE OF RECEPTION NO. OF INSTRUMENT 1. BOOK GIVEN NAMES A TO K GIVEN NAMES L TO Z GRANTEE DESCRIPTION OF LANDS SURNAME KIND OF INSTRUMEN DAY HOUR 2. PAGE MONTH 428141 1978 The Field Corporation HOWARD Zeone O. W. Deed 28 8:30 AM Pt:  $NE_{4}^{1}NW_{4}^{1}$  Sec. 21, Tl3N, R6E, etc. Nov. 428828 State of Wisconsin Depart-1978 Mary K Sammy S. ment of Veterans Affairs 29 3:30 PM 578 Pt:  $NW_{4}^{1}SW_{4}^{1}$  Sec. 35, Tl2N, R6E, City Baraboo Mortgage Dec. HOWARD 140 224 431186\_ 1979 Lot 39 Lakewood Park Sub. Town Baraboo. HOWARD, Plaintiff George P. Howard, Defendan 2 2 9:00 AM Mary Gayle Jdgmt. \_May\_ 431323 Mortgage 1979 140 414 Patricia A. The Baraboo National Bank May\_ 7 2:45 PM Lot\_55\_John Hoppe\_Sub.\_City\_Baraboo.\_ HOWARD Joseph A. State of Wisconsin, \_145 183 434222 1979 Dept. of Natural Resources Lot 39 Lakewood Park Sub. Sec. 14, TllN, R6E Tn. Baraboo HOWARD 7 12:05 George P. Option Sep. 147 435581 1979 8 1:25 309 147 Lot 39 Lakewood Park Sub. Sec. 14, TllN, R6E, Gayle Rubin Affidavit Nov. PM HOWARD George P. State of Wisconsin Depart-435669 1979 Nov. 13 2:55 446 George P. ment of Natural Resources W. Deed PM Lot 39 Lakewood Park Sub. in Sec. 14, TllN, R6E HOWARD 436860 1980 149 Lot 55 John Hoppe Sub City Baraboo Pt. Lots 1,2,3, Blk 34 Orig. Plat Vil Delton form Jan 18 Employee Transfer Corporation W Deed 10:30 AM 349 HOWARD Joseph A Patricia A 1980 438303 151 8:3¢ AM 781 Bank of Wisconsin Dells gn.Apr Norris ,etc. Mtg.&Ass 16 HOWARD. Albert Viola 438356 Lot 15 The Windings in Gov. Lot 2 Sec. 25, 1980 151 Marcia K. Roger L. 874 Farmers and Citizens Bank Apr. | 17 4:00 PM TION, R6E, Tn. Prairie du Sac Mortgage HOWARD Lot 15 of the Windings in Gov. Lot 2 Sec. 25, 198o 153 439602 Marcia K. TlON, R6E, Tn. Prairie du Sac Banco Mortgage Company Mortgage 2 9:45 Roger L. July AM 876 HOWARD 154 58 The Windings
Lots 14 & 15/Gov. Lot 2 Sec. 25, TlON, R6E, Tn. Pr. du Sac Marcia K. 439678 1980 Well Agt. 7 2:30 PM Charles F. Wilhelm, etal HOWARD, Etal Roger L. July 156 441211 1980 Sep 26 | 10:25 Pt. NW4SW4 Sec 35, Tl2N, R6E, City Baraboo Ronald P The Baraboo National Bank Mortgage ΑM 549 HOWARD Pt. lots 1,2,3, Blk. 34 Orig. Plat Vill. Lake Delton form. Norris Tn. Delton, pt. NETSET & SETNET, Sec. 20-13-6. 441505\_ 1980 157 .E.Sec.Agt. 442737 Oct. 10 8:30 HOWARD Albert Viola Bank of Wisconsin Dells AM 159 274 1980 8:30 AM Village of Prairie du Sac, le Purchase Agreement - see record HOWARD, Etal James A. Ruth M. tal Agmt. Dec 16 Lot 1 Cert Surv. 871 Vol. 4 Page 871 loc. 442738 1980 159 Mortgage 8:30 AM 291  $NW_{LL}^{1}SW_{LL}^{1}$ , Sec 36-10-6 HOWARD, Etal James A.\_ Ruth M. Village of Prairie du Sąc Dec |16 442771 198d 159 Village of Prairie du Sac Ruth M. Dec 16 2:55 PM 349 Loan Agmt. Loan Agreement - see record HOWARD, Etal James A. . ....

LOCATE NAME BY REFERENCE TO KEYTABLE IN FRONT OF THIS SECTION. O., MILWAUKEE Y-88384 GRANTOR DATE OF RECEPTION 1. BOOK GIVEN NAMES A TO K GIVEN NAMES L TO Z GRANTEE DESCRIPTION OF LANDS . KIND OF INSTRUMENT 2. PAGE SURNAME MONTH HOUR 1966 328 Lots 3 & 4 of Block 35 of the Original Plat of the 349213 W. Deed 1:30 PM 601 Mar. 29 Village of Sauk City, HUERTH Leona Robert\_F.\_Rau,\_etux Lot 3, Blk 9, Orig Plat Village of Sauk City Etc. Also:Lot 40, 1st Add to Lazy Acres Subdiv. Tn Merrima Part Fraction 6, Sec. 31, T9N, R6E; an island in the Wis. River located in Sec. 20, T9N, R6E. 350936 1966 236 Mortgage 352305 26 11:10 AM 1917 333 Robert T HUERTH Joanne A. Farmers & Citizens Bank July 1966 Laura 8:30 AM HUERTH Robert Huerth Jr., etal Theodore Q.C.Deed ct. 151 334 1966 352935 8 Alois P. Krumenauer, etux 1:45 HUERTH Anton Meta W. Deed Dec. PM \_97\_ Lots 5 & 6 Block 3, Woodruff's Add. Vil. Sauk City. 354963 1967 .337 Lot 3 Blk 9. Orig Plat of Village of Sauk City. Robert T. Tilmer T. Tollefson, etux 4:10 PM HUERTH Joanne W.Deed May 103 .365961 1969 . 351 Meta HUERTH, Etal Anton Howard Pape, etux July\_ 1970 上:10 PM Pt: NW NW Sec. 10, T9N\_R6E. \_102 W.Deed \_\_371175 W. Deed 357 466 28 HUERTH, Etal Anton Meta Glen Wegner, etux July 2:05 PM Pt: SW4 NW4 Sec. 10, T9N, R6E. .363 216 376415 1971 Lot 40, First Add. to Lazy Acres Sub., Town of Merri **HUER TH** Robert T. Marie A. Bartholomie Joanne A. W. Deed July\_ 23 1:30 PM 365 -378528 1971 HUERTH 507 36 Francis A. Dederich, etux SEA SWA Sec. 19, T9N R6E; Pt: NEA NWA Sec. 30-T9N R6 etc W.Deed 10 10:45 AM Nov. 37,9891 1972 Meta F. Al I. <sup>B</sup>rickl, etux Pt: SWENWE Sec. 10. T9N R6E HUERTH, Etal M.Deed Feb. 194 Anton Dorothy 384441 1972 270 Pt: NW NW NW Sec. 13, T9N, R6E.
Pt: Frac. 6, Sec. 31, T9N, R6E; also W2 Frac. Lot 1
Sec. 20, T9N, R6E 547. HUERTH Arthur P. Farmers & Citizens Bank Mortgage Oct.. 2 8:30 AM 388267 Laura Theodore 1973 .375 Apr. 20 8:30 AM HUERTH Q.C. Deed 89 Robert Huerth, Jr., etal \_388376\_ W.\_Deed\_ 1973 .375 Apr. 26 12:35 PM Pt:\_SW4\_NW4\_Sec.\_10,\_T9N,\_R6E. Meta F. \_166 HUERTH, Etal Anton Al\_I.\_Brickl,\_etux .389075. 375 1973 W. Deed 396652 Meta F. **621** 383 HUERTH, Etal **May** 197 30 9:40 Pt:SW4 NW4 Sec.10, T9N, R6E. Lavina Elsing Anton W. Deed 22 11:28 518 Pt:  $SW_{4}^{1}SE_{4}^{1}$  Sec. 3, T9N, R6E, HUERTH . Etal Meta Randall S. Wendt July Anton Pt:  $NW_{\frac{1}{4}}NW_{\frac{1}{4}}^{\frac{1}{4}}NW_{\frac{1}{4}}^{\frac{1}{4}}$  Sec. 13, T9N, R6E. Pt:  $SE_{\frac{1}{4}}^{\frac{1}{4}}SW_{\frac{1}{4}}^{\frac{1}{4}}$  Sec. 11, T9N, R6E, etc. 405082 1976 HUERTH, Estate Theodore Arthur p. Huerth, etal Fin. Jdgm 2 PM 3:53 179 Jan  $NW_{\frac{1}{4}}^{\frac{1}{4}}NW_{\frac{1}{4}}^{\frac{1}{4}}$  Sec. 10, T9N, R6E w/except; Pt:  $SW_{\frac{1}{4}}^{\frac{1}{4}}NW_{\frac{1}{4}}^{\frac{1}{4}}$  Sec. 10, T9N, R6E;  $NE_{\frac{1}{4}}^{\frac{1}{4}}SW_{\frac{1}{4}}^{\frac{1}{4}}$  Sec. 3-9-6, etc. 406205 101 1976 16 11:50 AM W. Deed 374 Walter F. Wendt, etux Mar. HUERTH Meta Anton SEASEA, Sec. 10-9-6; NEANEA, Sec. 15-9-6; NWANWA, Sec. 14-9-6; SWASWA, Sec. 11-9-6; Frac.lot 8,22-9-6, etd. 105 **\_409189**. 1976 856 AM HUER TH Aug. 197 6. 9:30 Anton Meta Daniel\_Ballweg,\_etux W.Deed 110 412253 Mortgage 6 Farmers & Citizens Bank 8:15 Jan. 527 Pt: Lots 8 & 9 Blk 4 Steidtmann's Add. SaukCity Robert T. HUERTH Joanne A. Sauk City Prairie du Sac Sanitary Sewerage Commission 414111 113 Lot 1 Cert. Surv. 372 Vol. 2 Cert. Surv. Page 372 1977 W. Deed 2:05 PM Pt: Gov. Lot 4 - NW Sec. 13-9-6 HUERTH, Etal Apr. Joanne A. 417070 118 1977 292 Volume 116 on page 423 16 8:30 AM Affidavit Aug Laura A Joseph Roehrich HUERTH Volume 188 on page 546 417071 197 118 Volume 134 of Mortgages on page 489 16 8:30 AM 293 Theodore Arthur Huerth, etux Satn. Aug. HUERTH, Est. by Exec Pt. lot 1 Certified Survey No. 603, rec. Vol. 3, \_417187 1977 118 Dorothy 428 page 603 in Sec. 25-9-5.
Lot 28 Lazy Acres Sub. Tn. Merrimac. Pt: Lots 8 & Arthur Loreto Farms, Inc. W.Deed 419688 Aug. 1977 8:30 AM 1.9\_\_ HUERTH 122 Mortgage 29 11:10 AM 198 9 Block 4 Steidtman's Add. Sauk City Farmers & Citizens Bank Nov Joanne A. Robert T. HUERTH, Etal 427265 1978 133 4:05 PM 943 Harvey E. Bender, etux W. Deed Oct. 25 Pt. Frac. lots 1 & 2, Sec. 30-9-6 Susan HUERTH 1979 143 433354 Pt. SW#NW#, Sec. 10-9-6. 1 2:25 PM \_753 Anton Meta Dorothy M. Wendt, etal W.Deed\_ Aug. HUERTH 

GENERAL INDEX-GRANTOR DOCATE NAME BY REFERENCE TO KEYTABLE IN FRONT OF THIS SECTION R CO., MILWAUREE Y-88384 GRANTOR DATE OF RECEPTION NO. OF INSTRUMENT DESCRIPTION OF LANDS **GRANTEE** GIVEN NAMES GIVEN NAMES KIND OF INSTRUMEN 2. PAGE SURNAME HOUR MONTH A TO K 351437 1966 N. 19 feet of Lot 7, all of Lot 8, Block 6, Turner Elizabeth Ann Rodney LaVerne Farmers & Citizens Bank HUTTER Mortgage 22 8:30 AM 1490 238 Aug. & Grubb's Addition to Vil. Sauk City. 35293 4 1966 8 1:45 HUTTER Elaine Farmers & Citizens Bank Mortgage PM Lawrence Dec. Land in Village of Prairie du Sace 200 Mary C. Rudolph 1967 354330 336 April 11 | 1:30 PM Sauk County HUTTER Hwy Conv. 146 Part NW NW Sec. 2, T9N, R6E; The Farmers State Bank 1967 242 . 356 303 Clarence Mildred of\_Spring\_Treen Mortgage 70 Pt: Blk 8 Sec. 7, T8N RLE Village of Spring Green HUTTER 9:25 AM Aug. 356713 242 1967 HUTTER Wayne A. Farmers & Citizens Bank Corine A. Mortgage Part S2 SW4 Sec. 3, T9N, R6E; (Being Pt SESW 3-9-6; 22 3:50 PM Sept 435 243 -357867-1967 Land\_E\_of\_Blk\_8\_Village\_of\_Spring\_Green. William F. State Bank of Spring Gree HITTER Judine -8:30 AM Dec. 1968 .669. 358339 3号 William F. Hutter, etux Mildred Clarence G. 26 8:30 HUTTER Q.C.Deed Jan. Land EnoflElack 8, Village of Spring Green. 358706\_\_ Mortgag**e** 1968 HUTTER Judine William F. State Bank of Spring Green 26 8:30 AM 1499 Land in the Village of Spring Green. Feb. \_359634\_ 1968 .343 .. 358 350 37 HUTTER, Estate May 1969 Anthony C. Mary Anne Hutter rt.Term. 3:00 Lot 2 Blk 7 Orig Plot, Village of Plain. 365013 W. Deed 3:30 Elaine Lawrence Bank of Prairie du Sac May 5 Lots 8, 9, & 10 Block 5 Village of Prairie du Sac. HUTTER 365312 1969 .251 26 8:00 589 Volume 217 of Mortgages on page 26 Satn. May Mary\_ HUTTER Anthony\_C.\_Hutter,\_etal \_\_356 \_369924-1970 Pt: SE'a NE'a Sec. 36, "12N R6E City of Baraboo. Edward W. Hewitt, etux General Telephone Company \_74. W.Deed May. 1:55\_PM. HUTTER Pamela 356 1970 .370248 Pt: SW4 SW4 All Sec.8 T8N R4E, town of Spring Green 26 8:30 AM 350 HUTTER Clarence G. Mildred B. of Wisconsin Easement May village a of Spring Green. \_370249\_ 1970 356 General Telephone Company Pt: SW4\_SE4\_Sec.7, T8N\_R4E, Pt: NW4\_SE4\_7-8-4/ Pt: NE4\_SE4\_Sec. 7-8-4, May 197: 26 8:30 351. Clarence G. of Wisconsin Easement HUTTER Mildred B. \_373527\_ Pt: NW SW SW SW SW Sec. HUTTER Mildred L. Contra Clarence Thomas E. Porter, etux <u>t Jar</u> Undivided 7/15 int. in: Pt: SE NE Sec. 36, Tl2N. 360 \_373541. 1971 Baraboo Federal Savings R6E. City of Baraboo. 11:55 AM \_158\_ HUTTER, Rtal Pamela and Loan Association W.\_Deed Jan. 361 4 .... .374604. 1971 Philip C. Hutter, etux Rudolph Pt: NW NW Sec. 2, T9N R6E. HUTTER W.Deed Apr. 16 4:10 PM 201 Marlene S. \_261 128 .375426. 1971 Land in Sec. 2, T9N, R6E - See Record. Mortgage 8:30 AM Philip C. Evans Products Company HUTTER June ..376165.. -363 1971 HUTTER Clarence G. Mildred John Kenneth McCarville, tux W.Deed Pt: SW4 SE4 Sec. 7-8-4 July 11 264 \_8:30 AM 14 Karen L. First Federal Savings .379036. 1971 HUTTER Keith R. 2:10 660 Dec. Pt: NE SE Sec. 10, T9N, R6E, Town of Prairie du Sac and Ioan Association Madison Mortgage ..379755 =--1972 367 HUTTER,\_Etal Clarence -86-Arthur H. Blabaum, etux Affidavit. Feb. -9:30 AM Lot\_12 & N<sup>1</sup>g-Lot\_11-Blk-6-Vil-of Spring-Green. ..384649... 1972 .371 HUTTER Inthony C. Mary Ann Q.C.Deed 394042 0ct 1971 Village of Plain 10 4:15 PM 380 Vol. 231 pg. 455. Pt: NW4SW4 Sec. 8, T8N, R4E 7 8:30 664 with exceptions. Affidavit Mar. AM HUTTER Clarence G. Clarence G. Hutter 394044 1974 666 Pt:  $NW_{1}^{1}SE_{1}^{1}$  &  $SW_{1}^{1}SE_{2}^{1}$  Sec. 7, T8N, R4E. Clarence G. Mildred John Kenneth McCarville, tux W. Deed Mar 7 8:30 AM HUTTER Pt:  $SW_{4}^{1}SE_{4}^{1}$  Sec. 7, T8N, R4E. Pt:  $SW_{4}^{1}SE_{4}^{1}$  Sec. 7, 394055 197 8 8:30 HUTTER Mildred William F. Hutter, etux W. Deed Mar 671 \$8N, R4E. Pt:  $SE_{4}^{1}SE_{4}^{1}$  Sec. 7, \$8N, R4E, etc. Clarence G 197 Pamela S. United States of America 395075 Lot 1 DeCaryl No. 1 Sub. Tn. Prairie du Sac in Farmers Home Administration Mortgage 11:00 AN 339 May  $NE_{4}^{1}NE_{4}^{1}$  Sec. 11, T9N, R6E HUTTER Robert R. 395401 197 Pt:  $NW_{4}^{1}SE_{4}^{1}$  Sec. 7, T8N, R4E Q.C.Deed 17 | 11:15 AM May Clarence Mildred Leo Crary, etux HUTTER Gons Refe Pt: Lot 7 all Lot 8 Blk 6 Turner & Grubb's Add. Vil. 1974 Sauk City(Pt: NWuNEu Sec. 12-9-6 Pt: Lots 7 and all Lot 8 Blk 6 Turner & Grubb's Farmers & Citizens Bank Elizabeth 8:30 AM Rodney L. Dec. 10 HUTTER .399485 1975 22 Add. Vil. Sauk City (Pt: NW NE Sec. 12-9-6) 11:00 AM Farmers & Citizens Bank Jan. 658 HUTTER Elizabeth A. Rodney L. Mortgage 1975 404037 Diana L. 364 391 R.E.Sec.Agt.Nov 404754 1975 Pt:  $NE_{ij}^{1}SE_{ij}^{1}$  &  $SE_{ij}^{1}SE_{ij}^{1}$  Sec. 11, Tion, R5E 8:30 AM armers & Citizens Bank HUTTER John P. Diana L. 15 662 Gary M. Frosch, etux W. Deed 9:50 AM Lot 30 Har-Low Acres Sub., Tn. Praine du Sac Dec. HUTTER John P. 404812 1975 City United States of America Alice R. 16 4:10 PM 326 Lots 11 & 12 Blk 14 Turner & Grubb's Add. Vil. Sauk Farmers Home Administration Mortgage Dec. HUTTER  $Gregory_{-}T_{ullet}$ Diana L. 405614 Mortgage 1976 Feb. 100 | 475 | Pt:  $NE_{4}^{1}SE_{4}^{1}$  &  $SE_{4}^{1}SE_{4}^{1}$  Sec. 11, T10N, R5E 3 1:45 PM Farmers & Citizens Bank John P. HUTTER 406236 ~197*6* Elinor 418 Lots 1 & 2 Blk 5 Woodruff's Add. Vil. Sauk City Joseph W. Decker, etux Mar. 17 1:57 W. Deed HUTTER Arthur 103 \_52 407307 1976 State of Wisconsin Depart 12 10:25 ENWINEL Sec. 31, TllN, R7E, Tn. Merrimac Lawrence R. HUTTER Elaine E. ment of Natural Resources Option May 407879 1976 Karen L. W. Deed June 8 12:30 PM 921 Kenneth R. Schuck, etux Pt: NEuSEu Sec. 10, T9N, R6E Tn. Prairie du Sac HUTTER Keith R. 409812 106 1976 State of Wisconsin Depart-W. Deed Sep. 3 10:30 AM 825  $E_2^1NW_{\mu}^1NE_{\mu}^1$  Sec. 31, TllN, R7E ment of Natural Resources Elaine E. Lawrence R. HUTTER 116 Baraboo Federal Savings 415788 1977 24 10:00 AM 269 Lot 32 First Add. Lubec Meadows Vil. Prairie du Sac and Loan Association Mortgage June Mary Jon M. HUTTER,\_Etal 117 416476 1977 Alice R. 22 11:00 AM 405 Lots 11 & 12 blk. 14 Turner & Grubb's Add. Vill./ Ronald I. Wartzok, etux W.Deed HUTTER Gregory T. Diana L. July 127 452 423049 197 8:30 AM Farmers & Citizens Bank Mortgage May Pt:  $NE_{ij}^{1}SE_{ij}^{1}$  &  $SE_{ij}^{1}SE_{ij}^{1}$  Sec. 1], T1ON, R5E HUTTER John P. 127 828 423312 1978 May 18 8:30 W. Deed AM Pt:  $NW_{11}^{1}SW_{11}^{1}$  &  $SW_{11}^{1}SW_{11}^{1}$  Sec. 8, T8N, R4E Mildred Thomas E. Porter, etux HUTTER Clarence G 1978 425766 131 Pt:  $NW_{\overline{u}}^{1}NE_{\overline{u}}^{1}$  &  $NE_{\overline{u}}^{1}NW_{\overline{u}}^{1}$  Sec. 8-9-4 Vil. Plain 22 4:20 615 w. deed PM HUTTER, Etal Elaine E. Village of Plain Aug 131 425767\_ 1978 Consumers Co-operative Pt:  $NW_{\overline{\mu}}^{1}NE_{\overline{\mu}}^{1}$  &  $NE_{\overline{\mu}}^{1}NW_{\overline{\mu}}^{1}$  Sec. 8-9-4, Vil. Plain 22 4:20 PM 616 Elaine E. W. Deed HUTTER, Etal Oil\_Company\_ Aug. 429467 137 600 Alice R. 197 ll:00 AM Pt: Lot 4 Blk 32 Turner & Grubb's Add. Vil. SaukCity Mortgage 2 Bank of Prairie du Sac Feb. Gregory T. 431178. 1979 140 May 8:30 AM 211 Pt. NWLSEL & SWLSEL, Sec. 7-8-4-Vill. Spring Green, HUTTER, etal Judine William John\_Kenneth\_McCarville, tal\_ -Esmt 1979 141 432068. June 1980 6 11:45 AM 624 153  $E_{2}^{1}$  pt.  $NW_{4}^{1}SW_{4}^{1}$ , Sec. 36-12-6. Mortgage 439007 IDL Mortgage Corporation Karen\_L.\_ HUTTER

30 8:30 AM

30

Affidavit

May

Walter A. Kirch,Jr.

\_Wayne\_A.

HUTTER

Lot 20 Junge's S-& R-Sub. Vil.

Prairiedu Sac

LOCATE NAME BY REFERENCE TO KEYTABLE IN FRONT OF THIS SECTION.

CRANTER   CHANGE
ISENSERG   Clara A   Occar F   Ouy E Rogers   etw   Shibo   155   FW   92   Part 525   SW   Sec. 36-12-6.
ISENDERG
SEMBERG   Paul E.   Conservation Countisation   Deten   Nary Jean   State of Wisconsin/   State of Wisconsin
SEMBERG   Paul   State of Wisconsin   35511   1967   172   1967   172   1967   173   174   172   1967   174   174   175   17
ISENEERG   Clara   A.   Oscar F.   James M. Lewis, etux   M. Deed   E.   8   4:20   Fart SWNE   Sec. 1, Tilm, R6E, City of Baraboc;   35687   1969   N. Deed   N. De
ISEMERG   Clara   Cscar F.   Came M. Lewis, etux   M. Deed   Sel. 20   F8   Deed   Sel. 20   F8   Deed   Sel. 20   F8   Deed   Sel. 20   F8   Deed   Sel. 20   Sel.
ISEMBERG   Clara   A. Oscar F.   Engine L. Weston, etux   M.Deed   Mov.   S. 9:35   M. 218   2.218
SEMBERG   State   St
ISENERG, Etal   Clara   Clar
ISENEERG   Clara A   Oscar F   James F   Senberg   etal   Oscar F   James F   Senberg   etal   Oscar F   Satisfaction   June   24   2:15   Find   376   Etal   English   Engli
ISENBERG
SENBERG, Estate   Robert W.   Helen E. Isenberg   1972   18 10:00 Al   725   Pt: NEWW Sec. 36, T12N, Réf. Lot 6, Block 5, and Say 71   1973   385   1973   385
ISENBERG   James F.   Nona L.   The Baraboo National   Sangle   James F.   June   22   3:20   Pl   226   Volume   369 of Deeds on page   249.   381   1974   381   1974   382   1974
ISENBERG   James F.   Nona L.   James F.   Isenberg, etux
ISENBERG
SENBERG   Helen E.   Dale B. Williams, Jr.   W. Deed   June 7 2:20   PM   704   Pt: NE   Sec. 36, Tl2N, R6E City Baraboo
ISENBERG, Etal Helen E. Construction Co., Inc. da/ Decl. Amend. July 10 3:00 PM 93 27,26,25 First Add. Hyer's Add. City Baraboo 406095 1976 101 Amend. Cov. & Restr. Canterbury Courts Cond. Lot ISENBERG, Etal Helen E. Paul F. Krueger, etal Amend. Cov. Mar. 9 3:05 PM 218 29.28,27,26,25 First Add. Hyer's Add. City Baraboo 112 12 12 12 12 13325 1977 112 13325 1977 112 12 12 13325 1977 127 128 129.28,27,26,25 First Add. Hyer's Add. City Baraboo form. Adams
ISENBERG, Etal Helen E. Paul F. Krueger, etal Amend.Cov. Mar. 9 3:05 PM 218 29.28,27,26,25 First Add. Hyer's Add. City Barabo 413325 1977 112 ISENBERG James F. Nona L. The Baraboo National Bank Mortgage Mar. 10 3:10 PM 273 Lots 8,9,10 Blk. 34 City Baraboo form. Adams
ISENBERG James F. Nona L. The Baraboo National Bank Mortgage Mar. 10 3:10 PM 273 Lots 8,9,10 Blk. 34 City Baraboo form. Adams
ISENBERG James F. Nona L. The Baraboo National Bank RES Agt June 3 1:20 PM 143 Pt. Lot 7 Blk 34 City Baraboo form. Adams
A STORY CONTRACT OF THE PARTY O

DOCATE NAME BY REFERENCE TO KEYTABLE IN FRONT OF THIS SECTION.

		E NAME BY REFEREN	CE TO KEYTABLE IN F	RONT OF THIS SECTION.				-			H.C. NUTER CO. MILWADKEE, Y-8838A
	FAULTLESS RECORD INDEX	GRANTOR			1. NO. OF INSTRUMENT	DATE	OF RE	CEPTION		1. BOOK	H. U. MILLER LU., MILWAUKES T-00304
	SURNAME	GIVEN NAMES A TO K	GIVEN NAMES L TO Z	GRANTEE	2. KIND OF INSTRUMENT	MONTH	DAY	HOUR PAI	ти	2. PAGE	DESCRIPTION OF LANDS
				Sauk County Soil & Water	349207	1966			11	328	
	JACKSON, etal	John E. Helen D.	***************************************	Conservation_District	Option _351111	Mar. 1966	29	.8:10 A1	- 11	597 331	Pt: SE4 SE4 Sec. 12 TION R3E Town of Franklin
The second secon	JACKSON	John R.	e anna communicación de executación de la comité e mateira destruct executiva del del del de la comité de del del del del del del del del del	-Harry-LSaLoutos, etux-	W.Deed351980	Aug. 1966	-3-	4:10_PM	[]	271	Lot_21_Walnut_Hill_Subdivision_in_S <sup>1</sup> 2_SE_SE_26-12-6
	JACKSON	Helen D. John R.	s and commended and analysis of the last and state of a plant of the analysis	Anthony J. Gruber, etux	W.Deed 352958	Sept.	29_1	1A 00:0.		332 197	Lots 19 & 20, Walnut Hill Plat, Town of Baraboo.
		Hilma G.		State of Wisconsin, Conservation Commission	Option	1966 Dec.	12	10:45 A	М_:	334 113	Sec. 31, T13N, R6E.  Part Lot 1 Block 4, Virgin Pine Sub. Town Delton.
	JACKSON	Helen Edward	,	Edward Kraemer & Sons Inc.	353412 W. Deed	1967 Jan.	25	8:30 A	М -	33կ   5և7	Part SWASWA Sec. 6, TION, RAE Town Franklin, etc
	JACKSON	Hilma G.		State of Wisconsin Conservation Commission	354054 W.Deed	1967 Mar.		9:20 A	М	335 579	Lot 1, Block 4, Virgin Pine Subdivision, Sec. 31, T13N, RoE, Town of Delton
	JACKSON	Katherine A. Dale C.		Baraboo Federal Savings and Loan Association	354304 Mortgage	<b> </b> 1967		4:00 P		-239 -589	Part SE4 NE4 Sec. 2, TllN, R6E;
	JACKSON, Etal	John E.	, aparamenta manaman, rapuselle de sup exter-rapus dibbipologic de conservant describ	Sauk County Soil & Water Conservation District	354580	1967			-	336	
· · · · · · · · · · · · · · · · · · ·		Helen D.	***************************************		W.Deed 356314	11067	1 1	_11:30_	`	.338	Part SE <sup>1</sup> <sub>4</sub> SE <sup>1</sup> <sub>4</sub> Sec. 12, TION, R3E;  Lots 22 and 23, Walnut Hill Subdivision,  Town of Baraboo (Pt. of SE <sup>1</sup> <sub>4</sub> , SE <sup>1</sup> <sub>4</sub> Sec. 26-12-6)
4	JACKSON	John R.	, mar e mand ann de management ann ann an ann ann ann ann ann an ann an a	Robert G. Hansel, etux	W. Deed 357346		28   :	1:35_PM	ſ.	716 243	Village
	JACKSON	Carol Helen D.	Raymond J.	Administrator of Vet Affai	rs Mortgage 358223	Nov. 1968	2	4:05 PM	1	191	Pt: SE NW Sec. 33, T12N R5E, Orig. Plat/Rock Spring Lot 18, Walnut Hill, City of Baraboo, being part
	JACKSON	John R. He <b>len</b>		Edna L. Maier .	W.Deed 3582կկ		15	2:50 PM	I a	458	SEK SEK Sec. 26, T12N R6E.
	JACKSON	Edward		Edward Kraemer & Sons, Inc	• W.Deed	Jan.	17	1:35 PI	M P	481	Part NE NW Sec. 7, TlON, RAE, Town Franklin
	JACKSON.	Helen D. John R.		Helen D. Jackson	_359365 _Q.CDeed_	1968 Apr.	18	1:00 P	М	343 _70	Pt: St SE SE Sec. 26, Tl2N R6E, City of Baraboo et
	JACKSON	Helen Edward		Sauk County	360215 W.Deed	1968 June		8:30 A1	<u> </u>	344 147 344	Pt: St SE SE Sec. 26, T12N R6E, City of Baraboo et SE SE Sec. 1; Part NE NE Sec. 12; T10N, R3E; SWSW Sec. 6; NEW Sec. 7; Pt SENW S.7; T10N R4E;
	JACKSON ,	Helen D.		Roger J. Caldwell, etux	360268 W.Deed	1968 June	19 1	.O:00 A1	1	194	Part SE4 NW4 Sec. 35, Tl2N, R6E;
	JACKSON	Helen D. John R.		Robert G. Hansel, etux	360485 W.Deed	1968 July	3	3:30 PI		344 412	Lots 13 & 14, Walnut Hill Sub., City Baraboo.
	JACKSON	Helen D.		Rodger J. Caldwell, etux	360783 Land Cont.	1968	1		1	3/1/1	Pt. SE' NW' , Sec. 35, T 12 N, R 6 E.
	JACKSON	Helen D.		Robert G. Hansel, etux	361031 L.Cont.	1968 .h.1	37	1:30 PI 8:30 AM		345 111 <sub>4</sub>	Lots 4 & 5, Walnut Hill Sub.
	JACKSON	Jan W.	Rita	Farmers State Bank of	362074			8:30 AM		248 211	Land in Dane County; Recorded in error.
	allian vannings vangerere de fordelt energe and alle angestight de le par marie, alma a ann amangger a an e			Spring Green	Mortgage 363114	<b>1</b> 968		1:25 PM	1	347	*** The state of t
	JACKSON	Helen D.		Rodger J. Caldwell, etux	W•Deed 363569	1969		1:45 1		348	Part SE NW Sec. 35, T12N, R6E; Pt SENW 35-12-6; Undivided int in & to: E NE Sec. 13; E SE SE Sec.
	_JACKSON	John E.	Sandra H	Helen Fingerhut	Q.C.Deed 364514	Jan. 1969		2:40 P		150 349	12-10-3; Pt: SW SW Sec.7; Pt:NW NW 18-10-4, etc.
	JACKSON	Helen	~	W.Howard Shale, etux	Land Cont	Apr 1969		11:50 A	М		Lot 22, Walnut Hill Sub. City of Baraboo
	JACKSON	Helen		W. Howard Shale, etux	L. Cont.	June 1969	3	9:55 AI	M	415 350	Lot 22, Walnut Hill Sub., City of Baraboo.
	JACKSON	Helen D.	1.6	Robert G. Hansel, etux	W.Deed	June	10	9:45 A1	1	509	Lots 4 & 5, Walnut Hill Subdivision.
	JACKSON	Helen D.		Clarence L. Tucker, etux	366427 W.Deed	1969 Aug.		4:50 P	M		Pt: SE4 Sec. 26-12-6. Lot 16, Walnut Hill Sub. City of Baraboo
	JACKSON	James W.	Maxine_I	United States of America Farmers Home: Administration	_366798 _Mortgage	1969 Aug.	_29_	1:50 P	М	_253 _202	Lot 1, Blk 16, Orig. Plat, Village of Sauk City.
	JA CKSON	Alan Gail	Ruth Ann	Farmers & Merchants Bank	366843 Mortgage	1969 Sept	4	8:30 A	M	253 233	Assessor's Lot 7, Assessor's Plat-Vil. LaValle. Land in Sec. 22, T13N, R3E;
	JACKSON, Etal	John E.	Sandra H.	Gen. Telephone Co. of Wis	367837 Esmt	1969		8:30 AM	л II	353 342	NWNE; SWNE 6-10-4; SWSW 7-10-4;
	The last transfer and the second seco	t tages and in advices an account of the first state of the first stat	Mary Ellen		368814	1970				35),	
	JACKSON	**************************************	_Milo_Raymond	Milo Raymond Jackson, etux	372363	1970		8:30 AM		359	SE' SW Sec. 2, T13N RuE.
	JACKSON .	Helen D. Everett W.		Robert G. Hansel, etux General Telephone Company	L.Contract 372369	1970				359	Lot 12, Walnut Hill Subdivision, City of Baraboo.
	JACKSON, Etal	Everett W. Ethel G. John Darrell June	Thiau	of Wisconsin Baraboo Federal Savings	Easement	0ct.	16	8:30_AM	1   _	121 259	t: SWANE NWASE Sec. 9, Tl3N, RhE, Town of Winfield
	JACKSON	Bruce W. Clarice		and_Loan_Association	Mortgage 373871		29.	_3:50 P	М	17_	Lot_5_Lehman's_Sub_to_City_of_Baraboo,
	JACKSON	A. Gail Clarice	. Malassa din di saliki isi sa a mininga pengga dang penggahangan dang saliki saliki saliki saliki saliki salik	Dean O. Beier, etux	Affidavit 373872	Feb.	12_	11:35	Z.N	382	Pt, all Tl3N, R2E, etc. SW4SE4 Sec. 34; SE4 SW4 Sec.34 & SW4 SW4 Sec.34 Pt
	JACKSON	A. Gail	A valuation about as the Value and the Value and A value above on a substitute with the same	Dean O. Beier, etux	W. Deed	Feb.	12	11:35	AM	383 260	all Tl3N, R2E, etc.
	JACKSON	June Bruce W.		Baraboo Federal Savings and Loan Association			14	11:40A	M	221	Lot 5 Lehman's Sub to City of Baraboo
	JACKSON	Helen D.		John Stephen Willson, etux	375830 W.Deed	197 <b>1</b> June	28	_8 <u>*</u> 40 A	м	_362_  _446_	Lot 15 Walnut Hill Sub. City of Baraboo
	JACKSON	,	Sandra H.	General Telephone Company of Wisconsin	376292 Easement	1971		11:10 A	11 _	_363	Town of Franklin Pt:SW4 frac. NE4 & Pt: SE4 frac. NW4 Sec.6, TION RUE/
		June Bruce W.		Baraboo Federal Savings & Loan Association	_376397 Mortgage	1971				262	ot 8, Blk 1 Moore and Frown's Add to City of Baraboo
	JACKSON	une Bruce W.	e-sepasasseps von samenatentreterenter en de etteration et	Baraboo Federal Savings and	274701	1971		9:45 AM		262	Lot 5 Lehman's Sub City of Baraboo
	The state of the s	17.5 WOU 11.0		Loan Association Baraboo Federal Savings and	377517	1971		الم 10 Pl الم 10 Pl	2	263	
	JACKSON		Marilyn _	Loan Association State of Wisconsin, Depart-		1971			2	263	Lot 9 Blk.8 City of Baraboo formerly Adams w/except.
	JACKSON		Richard G.	ment_of_Veterans_Affairs Baraboo Federal	Mortgage 377566	Sept_ 1971	-	.4 <b>:1</b> 0.P1		. 263	E 58' Lot 9 Blk 8 form.Adams, City of Baraboo
A ADMINISTRAÇÃO DE CASA DE CAS	JACKSON -	Helen D. June	i manus taaban innaannis a aan alaa siidaan si taan ee ee ee ee	Savings and Loan Associati Baraboo Federal Savings	on Mortgage 377668	1971	.			. 338 263	State 1, Blk. 47, City of Baraboo form. Adams.
	JACKSON	Bruce W. June		and Loan Association  Baraboo Federal Savings	Mortgage 378267		1 28	4:35 P	М	405 264	Land_in_the_City_of_Baraboo - See Record.
	JACKSON	Bruce W. Katherine A.		and Loan Assocattion  Baraboo Federal Savings	Mortgage 378 <b>7</b> 66	Oct. 1971		_2:30 P	M		Lot 5, Lehman's Sub. City of Baraboo.
	JACKSON	Dale C.		and Loan Association	Mortgage	Nov.		3:35 PM	1 7	451	Pt: SEINE Sec. 2, TllN, R6E.
	JA CKS ON	Helen C. Herbert A.		Rolland H. Caine, etux	381277	1972 May	5_	3:00_P	n —		Pt: NE NE Sec. 36, Tl2N, R6E, City of Baraboo.
	JA CKSON	June Bruce V.	,	Baraboo Federal Savings and_Loan_Association	381412 Mortgage	1972 May	_22	<b>1:</b> 50 F		_267 _325_	Pt: NM <sub>4</sub> SE <sup>1</sup> <sub>4</sub> Sec. 15 TllN, R7E
· <b>  </b>					II	H	1 1		.11		

i engentarior		LOCATE NAME BY RE	EFERENCE TO KEYTAB	GENERAL LE IN FRONT OF THIS SECTION.	INDEX-	-GRAN	HOR	, 	Ballinte malijalija versor aka		
=	FAULTLESS RECORD INDEX	ODANE -								H. C. MILLER CO., MILWAUKÉE Y-86384	(
	SURNAME	GRANTOR  GIVEN NAMES A TO K	GIVEN NAMES L TO Z	GRANTEE	1. NO. OF INSTRUMENT 2. KIND OF INSTRUMENT	DATE OF RE	HOUR P	ART DAY	1. BOOK 2. PAGE	DESCRIPTION OF LANDS	
	JACKSON	Helen D. June		Russell O. Enoch, etux	_382230 _W.Deed _382275	1972 June 26 1972	3:05 F	PM	369 431 369	Lot 17, Walnut Hill Sub. Town of Baraboo	
	JACKSON	Bruce W.		Wayne L. Smith, etux	W.Deed	June 28	_1:30_P	M.	461_	ot_8, Blk_1_Moore_&_Drown's_Addition,_City_of_Bara	00
_	JACKSON	Helen D.		Lloyd D.Drescher, etux . Reedsbur	383255 W.Deed g_383654	1972 Aug. 14	9:45 A		370 358	Lots 1,2 & 3 Walnut Hill Sub. City of Barabee Pt: Lot 3 Assessor's Plat City of Reedsburg in NE	
	JACKSON .	James T.	Mary R.	Farmers & Merchants Bank	Mortgage	Aug. 29 1	L1:15 A	M	_642	NW NW Sec. 11, T12W R4E.	
	JA CKSON	Flora M. June		Hazel I. Kinney, etal.	Q.C. 381,850 Q.C. Deed		4:05 PI			South of Lake Street t: Lots 1 & 2, Block 12, Baraboo, old plat lying/	
	JACKSON	Bruce W.		Baraboo Federal Savings and Loan Association	385764 Mortgage 385835 W. Deed	1972 Nov. 28	.8:50_\I	м	272 195	Lot 5 Lehman's Sub City of Baraboo Pt: NW4 SE Sec.15, Tiln R7E Pt: SE SW4 Sec. 22, T13N, R3E & being known as Lot	7
-	JACKSON	Alan Gail	Ruth Ann	Edward F. Pillow, etux	386024	1972			372	Assessor's Plat of Vil. LaValle.	` ` .
	JACKSON	Helen D	·	W.Howard Shale, etux Baraboo Federal Savings	Land Cont	1973			683 <b>273</b>	Lot 23 Walnut Hill Sub. City of Baraboo	
	JACKSON	Helen D. Deborah		and Coan Association	Mortgage 386948	Jan. 29	3:45 F		273 236 273	Lot 24, Walnut Hill, City Baraboo.  Lot 7 & 12, Block 6, Vil. Ironton; Na Lot 8 & Na L	otil
	JACKSON	James		The Reedsburg Bank	Mortgage	_Feb. 2_8	8:30 A	M_	279	Block 6, Village of Ironton.	
	ACKSON	Carol Everett W.	Raymond J.	Mortgage Associates, Inc.	387383 Mortgage 387868	1973 Mar. 1	8:30 A		273 572 374	Pt: SE NW4 Sec. 33, Tl2N, R5E SW4 NW4; SE4 NW4; SW4 NE4; NE4 SE4; Pt: NW4 SE4,	
-	JACKSON, Etal	John Darrell	'	Richard F. Stalzer, etal	W. Deed 388468	Mar. 29 1	LO:00 A	M	602 375	all Sec.9, Tl3N, RuE.	
	JACKSON	June Bruce W.		Richard Forbush, etux	W. Dee d. 388686	May 1 9	):15_A	M	226	Land in the City of Bara to o - See Record.  Lots 9 & 10 & S 6 ft Lot 8 Walnut Hill Sub. City B	araboo
	JACKSON	Helen D. June		Thomas E. Birkle, etux	W. Deed	May 10	1:55 P	M	378 375	Lots 9 & 10 & S 6 ft Lot 8 Walnut Hill Sub. City B being in Sase Selase Sec. 26-12-6 & W. H. Jacob's Add	
	JACKSON	Bruce W.	Lavina B. Leon E.	Clifford W. Anderson, etu	x W. Dee d	May 15	10:15	<u>A<b>M</b></u> :.	145 275	Iot 5, Lehman's Sub. City Baraboo. Pt:NEANE & SEANE Sec. 1,TllN,R6E; Lots 19 & 20	
	JACKSON -	Faith A.	Leon E. Robert L., Sr Lavina B.	The Baraboo National Bank First Federal Savings and	Mortgage	May 30:	10:35 A	M.	_443_	Block 12, Vil. of Rock Springs, formerly Ableman.	AND THE RESIDENCE OF THE PROPERTY OF THE PROPE
	JACKSON , , , , , , , , , , , , , , , , , , ,	÷	Lavina B. Leon E.	Loan Association of Wisco	nsin Mtg.	June 14 1973	.8:30. A1	м 🗀	275 663 376	Lot 19 and 20 Block 12, Village of Ableman now Village of Rock Springs	
	JACKSON	. Helen		W. Howard Shale, etux	W. Deed. 390225	July 11 1973	11:35	AM	472	Lot 22, Walnut Hill Sub., City of Baraboo.	
	JACKSON .	Helen D. June		W. Howard Shale, etux Baraboo Federal Savings	W. Deed 390439	July 26	3:00 P	М	377 3	Lot 23 Walnut Hill Sub., City Baraboo.	
	JACKSON	Bruce W.		and Loan Association .	Mortgage	Aug.6	2:35 P	M·	712	Lot 3, Blk. 12, Village of Rock Springs.	
		June Bruce_W	-	Baraboo Federal Savings and Loan Association		1973 Sept. 19	3:55 P	M	<b>277</b> <b>681</b> 379	Pt. NWASEA, Sec. 15, TllN, R7E.	-
<b>b</b> .	JACKSON	Helen		John R. Jackson II,etal	W. Deed_	Nov. 20	4:00 ]	PM	243	Lot 6 Walnut Hill Sub., City Baraboo.	
[	JACKSON	Helen D.		Rodger J. Caldwell, etux	392837 W. Deed 393085	1973 Dec. 4 2	2:40	PM	379 388	Pt: $SE_{\mu}^{1}NW_{\mu}^{1}$ Sec. 35, Tl2N, R6E; Pt: $SE_{\mu}^{1}NW_{\mu}^{1}$ Sec. 35,	T12N, R6E
	JACKSON, Etal	Judith H.	Leslie A.	Ben A. Thielitz, etu	W. Deed	Dec. 19				Pt: Lots 1 & 2 Blk 12, Baraboo (old plat)	
94	JACKSON	George R.	Jr.	Farmers & Citizens Bank	393508 Mortgage	1974 Jan. 24	8:30 A	М		Lots 5 & 6 Blk 3 W. H. Jacobs' Sub. Vil. Prairie d	
	JACKSON	Deborah James		Harold Hynek	395482 W. Deed 396146	1974 May 22 1974	8:30 A	М		Lots 7 and Lot 12 Blk 6 Village of Ironton; Pt: Lo & Pt: Lot 11 Blk 6, Vil. Ironton.	t O
	JACKSON	Helen D.		John R. JacksonII, etal	396146 W. Deed 396147	June 25	1:45			Lots 7,8,11 Walnut Hill Sub., City Baraboo	
	JACKSON	Kay Ann John R. II	Name of the Parket of the State	Robert G. Hansel, etux	L.Contract	June 25	1:45 F	PM	188	Lot 6 Walnut Hill Sub., City Baraboo	
.	JACKSON	Katherine ADale C		Baraboo Federal Savings and Loan Association	396274 Mortgage	1974 July 1 1	11:40 A			Land in the Old_Village of Baraboo- See Record.	
		Deborah L. James S.		The Reedsburg Bank	396334 Mortgage	1974 July 3	10:00 A	M	282 523	Pt. SE4SE4, Sec. 9-13-3, Town of LaValle.	
	JACKSON	Helen D.	) or the part of the section for the section of the	Robert G. Hansel, etux	396737 W. Deed	1974 July 26	10:35 A	AM.		Lot 12 Walnut Hill Sub., City Baraboo	
	JACKSON, Estate	Irene_A			398318 Ord.Sum.Set.		9:45	AM_		Lots 4,5,6, Blk. 3 Vil. Spring Green	
	JACKSON .	June Bruce W,	and the second s	Baraboo Federal Savings and Loan Association	398834 Mortgage	1974 Dec. 2	10:20 A	AM	285 206	Pt: NWHSEH Sec. 15, TllN, R7E Pt: Lobs 8,9,10,11 blk. 7 Orig. Plat Vil. LaValle.	
	JACKSON, Estate	Harvey W.		Pearl Jackson	400333 Ord.Sum.Set	1975 Apr. 1 10	D:31 A	TM	392	Pt:Lot 7 Blk 9 Orig. Plat Vil. LaValle, etc.	
	JACKSON	June Bruce W.		Maurice Gurgel, etux	W. Deed	1975 Aug. 22	2:59 P	M		Lot 3 Blk 12 Vil. Rock Springs	<b>•</b>
	JACKSON	Kathleen E	l l	Baraboo Federal Savings and Loan Association	403378 Mortgage		3:00	PM		Pt: Lots 11 & 12 Blk 5 Baraboo form. Adams	,
		Judy Eileen Gaylord Rober	t	The Reedsburg Bank	404475 Mortgage	1975 Nov. 26	9:30 A	М 📗	291 85	Sauk_County Survey Map 300	
	JACKSON	June Bruce W.	MF No No. No Notice Statement (No. 10 depth (reference belong a Application of the Control of th	James R. Ford, etux	405050 W. Deed		10:10	41	392 154	Pt: $NW_{4}^{\frac{1}{4}}SE_{4}^{\frac{1}{4}}$ Sec. 15, TllN, R7E	
	JACKSON	June Bruce W.		Baraboo Federal Savings and Loan Association	406145 Mortgage		11:25	AM	101 294	Pt: $NW_{\frac{1}{4}}^{\frac{1}{4}}SE_{\frac{1}{4}}^{\frac{1}{4}}$ Sec. 15, TllN, R7E	
-	jackson	June Bruce W.		Baraboo Federal Savings and Loan Association	Mortgage	1976 Mar. 17	9:45			Pt: $NW_{\overline{\mu}}^{1}SE_{\overline{\mu}}^{1}$ Sec. 15, TllN, R7E	
-	JACKSON	James A.	Rosalynn_A	Wisconsin Finance Corp.	407559 Mortgage 407640	1976 May 24	_ 2:35 _		103 456	Lot l Bluff View Vil. Mazomanie Pt: Outlot 5 Village of LaValle described as	
	JACKSON		Rosann Dorow	Daniel W. Dorow	407640 Q.C.Deed 409726	1976 May 27 9	9:00 A	М	103 572 106	Assessor's Lot 58 Vil. LaValle(Pt:NW\(\frac{1}{4}\)NW\(\frac{1}{4}\) Sec.27-13	-3
	ACKSON	James A. June	Rosalynn	Marvin J. Mueller, etux	409726 Assign.L.C. 409762	Aug 31	8:45	**	704 106	Reel 101 Image 590	
	ACKSON	Bruce W.		Charles V. Goeb, etux Baraboo Federal Savings	W. Deed 409766		10:47		755	Pt: $NW_{\mu}^{1}SE_{\mu}^{1}$ Sec. 15, TllN, R7E, etc.	
	ACKSON	June Bruce W. June		and Loan Association	409766 Mortgage 410042	1976 Sept. 1 1976	10:47	AM	L06 761 L07	Lot 37 Warren Park Add. City Baraboo	·
	JACKSON	Bruce W. June		Howard D. Finnegan, etux	W. Deed 410219		8:30 A	м і	L90	Pt: SE <sup>1</sup> / <sub>4</sub> NW <sup>1</sup> / <sub>4</sub> Sec. 33, Tl2N, R5E, Vil. Rock Springs	
	JACKSON	June Bruce W		Dennis C. Rose, etux	W. Deed	Sep. 24	4:00 1		107 419	Lot 37 Warren Park Add. City Baraboo	-

DEPLOCATE NAME BY REFERENCE TO KEYTABLE IN FRONT OF THIS SECTION.
---

	GIVEN NAMES	GIVEN NAMES	GRANTEE	2. KIND OF INSTRUMENT	'   <sub>                                    </sub>	11011 1 1 1 1 1	RT 2 DAGE	DESCRIPTION OF LANDS
SURNAME	GIVEN NAMES A TO K	GIVEN NAMES L TO Z			MONIH DAY	HOUR OF		
JACKSON	June Bruce W.		Baraboo Federal Savings and Loan Association	411303 Mortgage		2:20 PI	109 1 134	Pt: $SE_{\frac{1}{4}}^{1}$ Sec. 34, Tl2N, R6E & Pt: $SE_{\frac{1}{4}}^{1}$ Sec. 34, Tl2N, R6E.
ACKSON	June Bruce W.		Eugene L. Mueller, etux	413127 W.Deed	1977 Feb. 28	3:20 1	M 805	Pt. NW4SE4, Sec. 15-11-7.
JACKSON	June Bruce W.	,	Charles V. Goeb, etux	413336 W. Deed	1977 Mar. 11		112 AN 288	Pt: $NW_{4}^{\frac{1}{2}}SE_{4}^{\frac{1}{2}}$ Sec. 15, T11N, R7E
	Kay A,		Arthur B. Smith, etux	413380 LandContr	1977		112 PM 366	Lot 7 Walnut Hill Sub.
JACKSON , By Pr. At	Dorcas June		-	415387	1977		115	
ACKSON, Etal	Kenneth O.		Glen R. Steinmetz, etal Baraboo Federal Savings	Agmt. 415462	June 9		115	Sz lot 1 Blk. 47 City of Baraboo form. Adams.
ACKSON	Helen D. Kay Ann	- distribution - desirab distribution (des files de des des des des des des des des de	and Loan Association	Mortgage 415664	June 13		116	Lots 24 & 25 Walnut Hill City of Baraboo.  Lot 7 Walnut Hill Sub. City Baraboo being Pt: S.
JACKSON	John R. II		Arthur B. Smith, etux	W. Deed 416495	June 20	3:25	M 76	SE <sup>1</sup> Sec. 26, Tl2N, R6E pt. lots 11 & 12 blk. 5 City of Baraboo, form.
ACKSON	Kathleen E. Judy Eileen	Thomas A.	Ellen M. Powell	W.Deed 416602	July 22 1977	3:30 P		Pt. NW4SE4, Sec. 35-12-6, City of Baraboo.
ACKSON	Gaylord Rober	t	The Reedsburg Bank	Mortgage 416687		9:35	M 575	Sauk County Survey Map 300
ACKSON	Deborah L. James S.		The Reedsburg Bank	C.R.E.S.Agt	. Aug. 1	8:30 A		Pt: $SE_{\mu}^{1}SE_{\mu}^{1}$ Sec. 9, T13N, R3E, Tn. LaValle
ACKSON	Kathleen E.	Thomas A.	Baraboo Federal Savings and Loan Association	417080 Mortgage	1977 Aug. 16	9:30 AM	118	Lot 42 First Add. Lubec Meadows Vil. Prairie du
TACKSON, etal	Bruce W.	Commission (Commission Commission	Baraboo Federal Savings and Loan Association	418054 Mortgage	1977 Sep. 21		119	Pt. NW4SW4, Sec. 11-12-4 a/k/a Assessor's Lot 218 City of Reedsburg.
M 111 C	de alleine. Le ser ser ser se en ser se en ser ser ser ser ser ser ser ser ser ser	annum um um um um um um um um um um um um u	Baraboo Federal Savings	418780	1977 Oct. 21		120	
JACKSON, Etal	Bruce W.		and Loan Association . Baraboo Federal Savings	Mortgage 419269	1977		121	
ACKSON, Etal	Bruce_W		and Loan Association	Mortgage 419851	Nov. 9	2:30 I	M 568 122	Pt: $W_{2}^{1}NW_{4}^{1}$ Sec. 20, Tl2N, R7E, etc.
ACKSON, Etal	Bruce W.		Kenny J. Fuller, etux	W. Deed 420313	Dec. 7	8:30 A	M 438 123	Lot 7 Blk 1 Brown's Add. City Baraboo
ACKSON, etal	Bruce W.		Wilton E. Nelson, etux	W.Deed	Dec. 30	3:40 P	1   172	Pt. W2NW4, Sec. 20-12-7.
FACKSON .	Kenneth 0.	M = 0 = 0 = 0 = 0 = 0 = 0 = 0 = 0 = 0 =	Adams Marquette Electric Cooperative	421588 Esmt.	II 1 '	1:45		Lot 25 Plat of Fox Hill Heights Tn. Delton
JACKSON, Etal	Bruce W.		Vanelia Cridelich	422012 W. Deed	1978 Mar. 24	11:10	125 M 728	Pt: NW\(\frac{1}{4}\)SW\(\frac{1}{4}\) Sec. 11, T12N, R4E
JACKSON, etal	Bruce W.		Baraboo Federal Savings and Loan Association	422086 Mortgage	1978 Mar. 29	11.45 AI	125	Lot 1 Cert.Survey No. 703, rec. Vol. 3, page 7
ACKSON, etal	Bruce W.	n millionistat kalladaksi ini uru uru kapidapit kashi sikus mempunan samaksi mer	-	422112	1978		125	Lot 1 Cert.Survey No. 703, rec. Vol. 3, page 70
			John W. Schwanbeck, etux	422155	1978		125	Undivided one-fifth int. in: NEuSWu & SEuSWu
JACKSON	Ethel June	The second secon	Everett W. Jackson, etux State of Wisconsin Depart-	W. Deed 422854	1978	8:30 AI	127	Sec. 31, T12N, R7E & $NE_{\frac{1}{4}}^{1}NW_{\frac{1}{4}}^{1}$ Sec. 6-11-7
JACKSON	Bruce W. June	A STATE OF THE STA	ment of Natural Resources State of Wisconsin, Dept.	Option 423626	May 1	2:45 ]	M 150 128	$SW_{\mu}^{1}SE_{\mu}^{1}$ Sec. 15, TllN, R7E, etc.
JACKSON	Bruce W.  June E.	annualituarituarituarituarituarituarituarituar	of Natural Resources Baraboo Federal Savings	W. Deed 424419	May 31	9:55 A	M_369_	$SW_{4}^{\frac{1}{4}}SE_{4}^{\frac{1}{4}}$ , Sec. 15-11-7, etc.
FACKSON	Bruce W.	as a shoulding of all hillions to the determinant control of the state	and Loan Association	Mor tgage	June 29	11:45		Lot 3 Bluebird Add. Lake Redstone Sub.
ACKSON	Bruce		Dale A. Thomas, etux	424907 Satn,	July 19	11:50		Reel 117 Image 746
ACKSON	Kay Ann John R.		Dr. Robert G. Hansel, etu	426267 * W Deed	1978 Sep 11	12:40	132 PM 431	Lot 6 Walnut Hill Sub. City Baraboo
	June Bruce W.	a / to decemberate and , a monoto (butle , , / ti	Ronald E. Seefeld, etux	426668	1978	1:52 F	133 M 34	Pt. NELSEL, Sec. 34-12-6 Vill. West Baraboo for
ACKSON	Bruce W.		Charles F. Luce	W.Deed 427065 W. Deed	1978 Oct. 17	1 1	133	
JACKSON, Etal		MONTH		427086	1978 0ct. 18	1 1	133	Pt: SE Sec. 34, Tl2N, R6E, Vil. West. Baraboo  A 1/9 int. in Assessor's Lot 30 City Reedsburg
ACKSON, Est. by Per	June E.	na	Gerald Jackson Baraboo Federal Savings	W. Deed 427554	1978	1 1	134	Lots 10 & 11 Koch's Sub. Vil. West Baraboo. Pt:
ACKSON	Bruce W. Judy Eileen		and Loan Association	Mortgage 427720	Nov. 3		M 413 134	Sec. 34, Tl2N, R6E w/except.
ACKSON	Gaylord Robe		The Reedsburg Bank Baraboo Federal Savings	Mortgage 428327	Nov. 13	9:00 A	M 649 135	Sauk County Survey Map #300. Lots 10 & 11, Koch'sSub. Vil. West Baraboo &
ACKSON	Bruce W.		and Loan Association	Mortgage 428370		11:40 A	M 721	Pt: SE <sup>1</sup> Sec. 34, T12N, R6E.
CKSON	Faith A.	Robert L. Sr.	Michael Drohomyrecky, etux	W. Deed	Dec. 7	2:20 1		Pt: $SE_{4}^{1}NE_{4}^{1}$ Sec. 1, TllN, R6E, Tn. Baraboo
ACKSON		Pearl	Edward L. Clark, etux	429207 W. Deed	1979 Jan. 18	8:30	137 AM 222	Pt: Lot 7 Block 9 Orig. Plat Vil. LaValle
TACKSON	June E. Bruce W.		Baraboo Federal Savings and Loan Association	431882 Mortgage	1979 May 30	11:15 AI	141,	Lots 10 & 11 Koch's Sub. Vill. West Baraboo.  Pt. SE1, Sec. 34-12-6 Vill. West Baraboo form.
				431885	1979		141.	
JACKSON	Helen D.		Dennis J. Luetkens, etux	Land Cont.	1979		142	Pt. lot 1 Blk. 47 City Baraboo form. Adams.
JACKSON	James T.	Mary R.	Farmers and Merchants Bank	432600	June 28 1979		142	Lot 40 Eagle Add. Lake Redstone Sub. Pt. Assessor's Plat City Reedsburg, (Lot 3),
JACKSON	James T.	Mary R. Marilyn	Donald F. Hamilton, etux State of Wisconsin, Dept.	W.Deed 433777	June 28	11:00 A	422 144	Pt. NETNWTNWT, Sec. 11, T12N, R4E.
JACKSON		Richard G.	of Veterans Affairs	Mortgage	Aug. 17	3:00 P	1 456	Pt. lot 9 Blk. 8 City Baraboo, form. Adams.
JACKSON	Faith A.	Robert L.,Sr.	Dennis D. Kowalke, etux	433841 W. Deed 433855	1979 Aug. 21 1979	10:00	144 547	Pt. $NE_{\mu}^{1}NE_{\mu}^{1} * SE_{\mu}^{1}NE_{\mu}^{1}$ Sec. 1, Tiin, R6E
JACKSON	Faith A.	Robert L.,sr	. John C. Darrow, etux	W. Deed	Aug. 21	1:30 P	1 575	Pt. $E_2^{\frac{1}{2}}NE_4^{\frac{1}{4}}$ Sec. 1, TllN, R6E, Tn. Baraboo
JACKSON	Faith A.	Robert L.,Sr	. The Baraboo National Bank	434074 Mortgage	1979 Aug. 31	10:25 A	и   144 1891	Lot 4, Fox Meadows Sub., Tn. of Baraboo.
FACKSON	Kay Ann John R. II		. The Baraboo National Bank Baraboo Portage Reedsburg, Bauk-Prairie Wisconsin Del School Districts etc.by Tr.	ls 434598 W.Deed	1979	1:47 P	145	Pt. lot 8 Walnut Hill Sub. City Baraboo.
JACKSON	June Bruce W.	A Maritie for an A for a change for an accommunity	John E. Lee, etux	W.Deed 435656 Land Contr	1979		1 743 147 M 425	SW $\frac{1}{u}$ NW $\frac{1}{u}$ NE $\frac{1}{u}$ Sec. 20, Tl2N, R7E
the after ( at a second		Ϋ́	Knutson Mortgage and Financial Corporation	435880	1979	11:15	147	Pt SW <sup>1</sup> <sub>1</sub> NE <sup>1</sup> <sub>1</sub> Sec 2 TllN R6E
JACKSON	Dennis J	Sue A		Mortgage 436568	1980		148	
JACKSON	Bruce W June E	e daer de de destalle dispersar produktivelder und dervenbersahrindenden de	Village of West Baraboo Bruce W.	Amend Notice 437738	1980	3:00 P	150	Order for vacation -see record
JACKSON	Bruce W		Jackson Agency, Inc	W Deed	Mar 13	2:22	РМІ 860	Pt SE L Sec 34 T12N ROE



86-B

DO LOCATE NAME BY REFERENCE TO KEYTABLE IN FRONT OF THIS SECTION.

FAULTLESS RECORD INDEX	GRANTOR			I	2475	05.5	) C C C D T I C		<u> </u>	
SURNAME	GIVEN NAMES A TO K	GIVEN NAMES L TO Z	GRANTEE	1. NO. OF INSTRUMENT 2. KIND OF INSTRUMENT	MONTH	DAY	HOUR	PART OF DAY	1. BOOK 2. PAGE	DESCRIPTION OF LANDS
JACKSON	Helen D		Michael A Haller .	437802 W Deed 438462	1980 Mar 1980	17	2:20	PM	150 936	Lot 6 Blk 5 City Baraboo form Adams
JACKSON	Faith A.	Robert L.,Sr.	James R. Hinz, etux	Land Cont 438604	1980 1980	. 24	9:30	MA O		Lot 5 & Pt. Lot 4 Plat of Raven Est. Tn. Baraboo
_JACKSON	Faith A.	Robert L.Sr.	James R. Hinz, etux	Land Contr 438748			2:50	PM	152 308 <b>152</b>	Lot 5 & Pt. Lot 4 Plat of Raven Est. Tn. Baraboo
JACKSON, Etal	Bruce W. Kay Ann		John W. Schwanbeck, etux	W. Deed 439043	May 1980	14			153	
JACKSON	John R. II		James H. Armbruster, etal	439121	June 1980		10:3		153	Lot 11 Walnut Hill Sub. City Baraboo
JACKSON Etal	James T.  Bruce W.	Mary R.	Jay N. Peterson Baraboo Federal Savings and Loan Association	W Deed 439434 Mortgag	June 1980 June		8:30	1 1	193 153 618	Lot 140 Eagle Add to Lake Redstone Sub Lot 11 Blk 9 City Baraboo form. Adams
JACKSON,_Etal JACKSON	June Bruce W.		Ralph Blum, etux	440955 W. Deed	1980	11		1 1	156 183	Lots 14 & 15 Koch's Sub. Vil. West Baraboo
JACKSON, Etal	Bruce W.		Baraboo Federal Savings and Loan Association	441058 Mortgage	1980 Sep	17	10:5	5 AM		Lot 56 John Hoppe Sub. City Baraboo
ACKSON	June Bruce W.		J. A. Verthein Construction Company, Inc		1980 Oct.	17	11:15	AM		Lots 1,2,3,4, Koch's Sub. Vill. West Baraboo.
JACKSON	James A.	Rosalynn_A.	Baraboo Federal Savings and Loan Association	441941 Mortgage			1:30	PM		Pt. $SW_{\mu}^{1}NE_{\mu}^{1}$ Sec 34, Tl2N, R6E
JACKSON	June Bruce W.		Ralph Blum, etux	442013 Land Cont. 442102	1980 Nov. 1980		_2:35	PM	157 851 158	Lots 16,17,18,19 Koch's Sub. Vill. West Baraboo.
JACKSON	June Bruce W. June E.	ANTHE CHIEF BUTTON ANTENDERVOLUTION ANTENDERVOLUTION OF ST. M. M. V.	Charles M. Stocking, etux Baraboo Federal Savings	Assign.L.C. 442880	Nov. 1980	10	2:30	PM		Reel 157 Image 851  Lot 3 Bluebird Add. Lake Redstone Sub.
JACKSON	Bruce W.		and Loan Association .	Mortgage	Dec.	23	10:22	AM.	523	Pt. SET, Sec. 34, Tl2N, R6E Vil. West Baraboo et
						******				
							ANT IV / M			
									-	
		I have a place desiration and desirate agency of continue transformation from a		*						
		·			**************************************		ar ar ar ar ar ar			
	and one one productions or interdedictions are productive or or the contract of the contract or or the contract or or the contract or or the contract or or the contract or or the contract or or the contract or or or or or or or or or or or or or				THE STATE SECTION STATE STATE COMMANDATION		AND THE STATE OF A			
									•	
	***************************************	- Angular And to the last first time and the last time and the last time and the last time and the last time and the last time and time an								
7								r 500 500		
	- 40 40 100 100 100 100 100 100 100 100 1				, , ,	* ***				
	anno anti a / w mo w s pe latingen data y / w mi a latinosiscationesiscano	o en en encommunicación de constitución escentialmente esta en esta esta esta esta esta esta esta esta								
	OOMS OF THE FEET A STATE HAS BOOKED AND AN A TO THE AND AND AND AND AND AND AND AND AND AND	- ALTON - AMERICAN AND AND AND AND AND AND AND AND AND A								
		· · · · · · · · · · · · · · · · · · ·		AMERICAN AND AND AND AND AND AND AND AND AND A					. ,	
			<u>.</u>				s annua ann ann ann ar ann a			
was a same of the						. managim disease e	outradistation surrounds assured to	one organization management is		
		C THEOREM CONTROL AND ADDRESS MADE NO. 12 OF J. J. J. PARSON. 1931 19.								
				and the state of t		. <u>.</u>				
					, ,	;				
			<u> </u>				71.7 Man 7 H 7 F W			
					11			1	***************************************	
	***************************************	THE RESERVE AND ADDRESS ASSESSMENT AND ADDRESS AND ADD							and antique as assessment assessment as as	

DE LOCATE NAME BY REFERENCE TO KEYTABLE IN FRONT OF THIS SECTION.

	FAULTLESS RECORD INDEX					1			<del></del>		H. C. MILLER CO., MILWAUREE Y-88384
		GRANTOR GIVEN NAMES	GIVEN NAMES	GRANTEE	1. NO. OF INSTRUMENT	-	1	ECEPTION	PART	1. BOOK 2. PAGE	DESCRIPTION OF LANDS
	SURNAME	а то к	L TO Z		2. KIND OF INSTRUMENT	MONTH	DAY	HOUR	F DAY		
	JENSEN		Luella William R.	Soil Service, Inc.	348537 W.Deed	1966 Feb.		10:20	AM	327 626	Lots 5, 6, 7 and Part of Lot 8, Block 1, Hubbard's Add to Village of Prairie du Sac.
A CONTRACTOR OF THE PARTY OF TH	TENOTAL	73		U33 D C-215 -1-3	348635	1966				233	and the second s
	JENSEN	Edna		Harland R. Smith, etal	Satn. 349079	Feb 1966	14	_8:30	AM.	328	Volume 225 of Mortgages on Page 167 Part: SE NW of Sec. 33, T12N, R5E.
	JANZEN	Durlin	Lorraine	William D. Holtz, etux	W.Deed 349457		21_	_8:50	AM.	472	Lot 4, Gruber's Grove, in Sec. 24, TlON, R6E.
,	JENSEN .	Clarence N.	Thalia C.	Oscar O. Emond etux	W.Deed	Apr.		L0:00		117_	
	JANZEN	Durlin	Lorraine	Rock Farmers State Bank Spring	349584 Mortgage	1966 Apr.	26	4:40	PM	234 568	Was Lot 2, Block 9, City of Baraboo, formerly Adams. Pt: SF NW Sec. 33, T12N, R5E
	JANZEN, By Ex.	Alvina K.		Ed Kaldenberg, etux .	350001	1966		1:15	H	329 660	Lot 14, Block 2, Lieder's Addition to the Village
			V3 - V	First National Bank &	Ex. Deed 350006	1266				235 156	of North Freedom. Part SEANE Sec. 1, Tiln, R6E; Part SE Corner of SEANE Sec. 1, Tiln, R6E;
	J ENSEN	Fred C.	Viola W.	Trust Company of Baraboo	Mortgage	1966	24	3:00	PM	330	SEANEA Sec. 1, 111N, ROE;
	JANZEN	Durlin	Lorraine	Harry W. Birch, etux First National Bank &	_W.Deed350399	June_ 1966	10	10:00	AM	_235 235	Pt: SE4 NW4 Sec.33, Tl2N, R5E.
	JANSSEN	Edna	E James Production & San Description of the Control	Trust Company, Baraboo	Mortgage 352230			2:10 F	M	483	Lot 6, Block 18, City of Baraboo, formerly Adams.
	J ANZEN	Arthur E.		Northern Natural Gas Co.	Easement	Oct. 1966	17	8:30	MA	333 61 333	Part NW4NE4 SW4NE4 Sec. 27, Tl2, R5.
	JANSSEN	Edna		Russell W. Bryan, etux	352816 W.Deed	Nov.		2:00	PM	703	Lot 6 Block 18 City Baraboo, formerly Adams.
	J ANSSEN	Edna B.	Russell F.	First National Bank & Trust Company, Baraboo	352992 Mortgage	1966 Dec.		11:00	AM	238 255	South 44 feet of Lot 6, Block 17, City of Baraboo,
	JANSEN		Ronald Myrtle I.	Carolyn Hitchcock	3532日4	1967				334	Undivided 2/3 interest: E SW Sec. 24, No No No No No No No No No No No No No
			1	First National Bank and		1968		8:30		246	Sec. 25, Tl3N, R5E. South 44 feet of Lot 6, Block 17, City of Baraboo,
	JANNS SEN	Edna B.	Russell F.	Trust Company of Baraboo	Mortgage 361334	June 1968	1	9:00	AM	242 - 247	Formerly Adams.
	JENSEN	Donald G.	Phyllis L.	Lake "edstone Development Corp.	Mortgage	Aug.	20	1:00	PM	_310	Lots 61 & 62 in Goldfinch Add to Lake "edstone Sul e
	JANSEN, Estate	Carl .		Myrtle I. Jansen, Etal	361561 _Fin.Jdgmt.	1968 Aug.	30	8:30	M	345 540	Also land in Columbia County  Es SW4 Sec. 24 & No NW4 Sec. 25, T13N R5E.
	JENSEN	_Donald_G•	Phyllis L.	Lake Redstone Development	361985 Q.C.Deed	11968	1 1		11	346 196	Lots 61 & 62 in Goldfinch Add to Lake Redstone Subl
		,		· · · · ·	362045	且968	1		- 1	248	, P
		Donald_G		Lake_Redstone_DevCorp First National Bank and	Mortgage_ 362111 Mortgage	1968	30	_4:55. 1:35	DM	248 253	Iot l in Certified Survey Number 44 South 44 feet of Lot 6, Block 17, City of Baraboo, formerly Adams; Part NW-SW4 Sec. 2-11-5;
	JANSSEN	Edna B.		Trust Company of Baraboo	362112	1968				218	
	JANSSEN	Edna B.	Russell F.	Roger K. Zimmerman, etux	Mortgage 364596	Sept. 1969		1:35	PM	256	Part NW SW Sw Sec. 2-11-5; etc
	JANSSEN	Edna B.	Russell F.	Zelma Mattke	W.Deed	Apr.	11	11:45	ΔM	349 424	Pt Lot 6 Blk 17; City of Baraboo, for. Adams.
	- <del>其象以家民刘</del> ×	XXXXXXXXXXXXXXXXXXXXXXXXXXXXXXXXXXXXXXX	Morraine	xzgringk Azekyhekyhekykakkx	Sach.		*****	XXXXX	AM		X83HM8x33Hx81xM8kthak888kauxbak8x3688x
		Durlin		Springs Farmers State Bank, Rock	364718 Mortgage	1969		9:50	AM	251 .   116	known as Adams.  W's Lot 2 Blk 9 of that part City of Baraboo formerly
-physical ph	B) 181 ( Panis )		Married Married Co. Co. Co. Co. Co. Co. Co. Co. Co. Co.	Bank_of_Prairie_du_Sac	364753	1969					Lots 20,21 & 22 Blk 1, W.T.Kelsey's Add to Village of Prairie du Sac except N 60 ft W 100 Ft Lots 21 & 2
	JENSEN	James L.	Mary L.		_Mortgage 364765	Apr. 1969	1 1	1:10	1	349	
	JENSEN, Estate By Exe	<u>cEdna</u>		Harland Smith, etux	366089	Apr. 1969	21	3:45	PM	550 252	Lot 3 Blk 5, Orig Plat, Village of Spring Green.
	JENSEN	Kathleen M.	Richard I	Citizens Bank of Mukwonago	Mortgage		14	1;15	PM	479	Lot 29 Mourning Dove Add to Lake Redstone Sub.etc. Village of Spring Green.
A SALES AND	JENSEN'		Orley	Lorin Sprecher, etux	W. Deed		21	4:05		_ 13_	Part Lots 7 and 8 Block 2 Original Plat /
	JENSEN		Patricia Lawrence Thor	Sauk City as Farmers & Citizens Bank	367547 Mortgage	Oct.		1:35	PM	674	Lot 7 & Pt Lot 6 Blk 2, Oak Grove Sub. Vil. Pr. du Sac.
	JE NSE N	Bernice Harlan	adelpida i Palananggagana, vala autoria ira ara Vilaria yapunggagan. Valan Apinah ira ara Vilari 180	GenTelephone_Coof_Wis.	369732 _Easement_	1970	22	.8 <b>:</b> 30_	۸ M	355 568	Pt: NW SE Sec. 9, T9N, R3E.
	Andready and the state of the s	June E.		Baraboo National Bank	369826	1970	1 1			255	
	JENSEN	Gordon L.			Mortgage 371133	1970		3:40		357	Part Sw A NE Sec. 3, TION, R7E;
	JANZEN	Durlin	Lorraine .	Duane A. Jones, etux	W. Deed e 371145	July 1970	24	4:15	PM	43 <b>1</b> 25 <b>7</b>	Wa Lot 2, Block 9, City of Baraboo, for. Adams.
	JENSEN,_Etal	Delores A.		Household Finance Corporat	on_Mortgage	July	27	_8:30	AM	688	Pt: SW4 NE4 Sec. 3, T12N R7E Town of Fairfield
	JANZEN	Durlin	_Lorraine	Springs Farmers State Bank, Rock /	372477 Mortgage	1970 Oct	_22	1:30	PM	258 105	Pt: NW SE Sec. 31, Tl2N, R7E. Lot 1, Regenberg Subdivision, Village of Prairie du
	JANZEN		Martha Peter_R•	United States of America Farmers Home Administration		1970 Nov.	9	_4:00	PM		Sac. (Pt: NM NE Sec. 1-9-6)
	JENSEN		Luella M.	Gerald J. Trudell, etux	371/1/06	1971 Apr.	1	11:15	AM	361 38	Pt: NE SE Sec. 10, T9N, R6E, Town of Prairie du Sac
			Luella M.			1971 Apr		10:20	1	361	Pt: NE' SE' Sec. 10, T9N R6E Town Prairie du Sac.
	JENSEN			Glenn J. Ruhland, etux The First National Bank &	375787	1971				261	Lot 10 Blk 9 Original Plat, City of Baraboo
	JANSSEN	Edna_B	Russell F.	Trust_Company_of_Baraboo	Mortgage 375788	June 1971	1	11:00	AM	389 362	Pt: NW SE' Sec.2-11-5 etc.
er anna an	JANSSEN	Edna_B	Russell_F	Lawrence L. Hanson, etux Branigar Lake				11:00	MA	416 263	Pt: NW SE Sec. 2, Till R5E.  Lot 30 Mourning Dove Addition to Lake Redstone
	JENSEN, Etal	_Kathleen_M		Properties of Wisconsin, In	c. Mortgage	Sept.	17_	10:40.	MA		Subdivision
	JANZEN	Durlin		Farmers State Bank of Rock Springs		1971 Nov.		1:10	PM		Pt: NW SE Sec. 31, Tl2N R7E etc.
	JENSEN	Betty_Lou	•	United States of America Farmers Home Administration	48938 n_Fin.St	1972 Mar.		8:30		FILED	rops, livestock, supplies, farm prod. equip./on www.NE'4, NeW4 Sec. 6, SE4NW4 Sec. 7, T13N, R2E.
	JENSEN	Betty Lou	Marvin J.	United States of America Farmers Home Administration	380290	1972		_8:30	Щ	. 266	Pt: SEA NWA Sec. 7, T13N R2E  NWA NEA; Pt: Na NWA Sec.6, T13N R2E,
		Dixie M.			380566	1972				_266	
	JENSEN	Gary_J Dixie M.		Farmers & Citizens Bank State of Wisconsin	Mortgage	1972		12.55		266	t: Lot 3 Blk. 28 Original Plat Vil. Sauk City.
	JENSEN	Gary_J	Virginia	Department of Veterans Aff Branigar Lake Properties		e Apr.	111	_12 <b>:</b> 55	PM		Lake Sub.
	JANSEN		Ralph F.	of Wisconsin, Inc.	Mortgage 383313	Aug. 1972		11:50	AM		Lot 340 Sioux Trails Add Branigar's Dutch Hollow/
	JANZEN, Estate		Myrtle	Arthur E. Janzen	Cert. Term.	Aug.	15	3:00	PN	417	WinEia Sec. 27, SwanEia Sec. 27, all Tl2N, R5E, etc.
	JANZEN	Arthur E.	,	Grace Radtke	383806 Land_Cont	1972	1 Z 1	8:30	AM	370 724_	NW4 NE4Sec.27; SW4 NE4 Sec.27; all Tl2N R5E w/
					Janu-Uont.	Sept-	1		#	14	VI VI VII VII VII VII VII VII VII VII V

MILLER CO., MILWAUKEE Y-88384 FAULTLESS RECORD GRANTOR 1. BOOK GRANTEE **DESCRIPTION OF LANDS** GIVEN NAMES A TO K GIVEN NAMES SURNAME HOUR 2. PAGE MONTH L TO Z 384143 Cert. Term. 37<u>1</u> 205 19 11:45 AM JENSEN, Estate Orley. Medora A. Jensen Sept. Lot 2, Block 10, Original PlatVillage of Sauk City .387298. 1973 374 26 Lawrence L. Hanson, etuk Russell F W. Deed 10:15 Pt: NW SE Sec. 2-11-5, Vil. North Freedom. **JANSSEN** Edna\_B. Feb. \_203 Lot 10, Block 9, Original Plat, City Baraboo Lots 9 & 10 Block 1, Victory Heights City Baraboo w/except. The First National Bank & .387457\_ 1973 JANSSEN 5. 11:45 Edna B. Russell F. Mortgage 636 Trust Company of Baraboo \_Mar. 56426 1973 All farm equip.livestock, & young owned or acquired. FILED 6 8:30 **JENSEN** Earl D. Lois R. Cottage Grove State Bank Fin.St. Mar. ec. 3. & 4 Tl2N, R5E, Excelsior Tushp. 387703 W. Deed Lots 20, 21 & 22, Block 1, W. T. Kelsey's Add. to 374 501 197 20 9:30 Clarence E. Harrison, etu Mar. Mary L. **JENSEN** James L. Village of Prairie du Sac. w/except. 388358 W. Deed 1973 26 8:30 NE NE Sec. 13, TllN, R7E. **JENSEN** Neil Terry Lee Easler, etux AM Joanne Apr. .375 388**6**35. 1973 Russell F. W.\_Deed 8\_ JA NSSEN \_12:30\_PM Lot 10, Block 9, Orig. Plat City Baraboo. Margaret J. Pilger \_331 Edna B. \_May 1973 275 Carlotta Charles T. 388655 JA NESEN .9. 9:45 \_80 Lot 11 Luebke's Add. City Baraboo. The Baraboo National Bank Mortgage\_ May. 275 \_95 973 May 10 388679.... Mortgage **JENSEN** Kathleen M. Richard I. Citizens Bank of Mukwonagd 10:30 Lot\_29 Mourning Dove Add. to Lake Redstone Sub.etc 388769 1973 375 <u> 11,7</u> 278 <u>May</u> 1973 W. Deed Es of Ss Outlot 2, w/except. Orig. Plat Vil. Ironton. Robert L Cason R. Whitehurst, etux 15 10:19 JENSEN Aurelia 391793 Kathryn J. 8 9:50 AM Pt:  $NE_{11}^{1}SE_{11}^{1}$  Sec. 32, T12N, R5E. 203 Carl F. Ribbke Mortga**ge** Oct. JANZEN Arthur Perry Kathryn J. 395445... 1974 281 Farmers & Merchants Bank **JANZEN** Arthur Perry May 21 8:30 AM 580 Land in Sec. 32-12-5, See Record. Mortgage 282 396189 1974 8:30 AM 386 June 27 **JENSEN** Aurelia Ann Robert L. Charles Dehler Pt. Lots 8 & 9, Blk. 1, Village of Ironton. Mortgage. United States of America 396281 1974 .282 481 285 John L. Monica L. Farmers Home Administration Mortgage 398709 July 1974 **JENSEN** \_1 3:45 PM Lots\_1,2,3,\_Blk\_2\_C.H.Holt's\_Add.\_Vil.\_North\_Freedo United States of America 111 Nov. 22 9:15 AM Lot 3 Blk 1 Wilke's Add. City Reedsburg. Farmers Home Administration Mortgage JANZEN Dean A Rose E. 386 399431 1975 17 4:20 PM 471 **JENSEN** James Mary L. W.Deed Pt. NE SEA, Sec. 12-11-7. Richard M. Rhey, etux. Jan. Carlotta 1975 286 Charles T. The Baraboo National Bank **JANSSEN** Mar. 31 1:40 PM 525 Lot\_11 Luebke's Add. City\_Baraboo 287 Luella M. 400740 1975 Russell Pieper, etux 24 11:03 AM **JENSEN** Raymond H. 71 Satn. Apr. Volume 266 of Mortgages on page 679. 388 Dixie M. General Telephone 401559. 1975 Esmt. 401750 554 388 June 16 Pt: Lot 3 Blk 28 Orig. Plat Vil Sauk City Company of Wisconsin .8:30 JENSEN Gary J. AM 1975 June 26 3:27 W.C.Deed PM Pt:  $SE_{ii}^{1}SW_{ii}^{1}$  Sec. 3, Tl2N, R5E JENSEN Earl D. Lois R Walter H. Barker, etux 402147 1975 July 22 8:30 AM Lot 6 & Pt: Lot 7 Blk 3 Young, Perry & Stewart's Add. City Reedsburg JENSEN Marjorie A. Terry T. March, etux Land Contr. 326 402622 1975 .389 Aug 18 ΡŅ Pt:  $SW_{4}^{1}NE_{4}^{1}$  Sec. 25, TllN, R5E, Tn. Freedom. W. Deed 1:50 666 Edward E. Jensen, etux **JENSEN** Alma C.  $NW_{\mu}^{1}NE_{\mu}^{1}$ ; Pt:  $N_{2}^{1}NW_{\mu}^{1}$  Sec. 6, T13N, R2E. Pt:  $SE_{\mu}^{1}NW_{\mu}^{1}$ 402768 289 United States of America 1975 on Mortgage 27 AM 78 Farmers Home Administrati 8:30 Sec. 7, T13N, R2E, etc. **JENSEN** Betty Lou Marvin Aug. 402870 1975 289 Betty J. Edward E. Baraboo Federal Savings Sept. Mortgage 2 1:50 PM 178 **JENSEN** Pt: SW NEL Sec. 25, Tlln, R5E, Town of Freedom. and Loan Association 403421 1975 390 2 10:05 Pt:  $NW_{L}^{1}NE_{L}^{1}$  Sec. 27, Tl2N, R5E Deed 536 Everett A. Janzen Oct. JANZEN, Est. by Per Rep. Arthur 391 355 404323 1975 18 10:40 AM n. Jdgmt. Nov. JANZEN, Estate Arthur E. Shelby Kurabelis, etal Land Contract Interest in Vol. 370 on page 724 406584 1976 101 12 8:30 Lot 11Blk 2 Mackey's Third Add. City Reedsburg The Reedsburg Bank Apr. 1976 AM 935 Craig D. Susan L. Mortgage 102 Pt: Lots 9 & 10 Blk 1 Victory Heights, City 407209 The First National Bank 7\_ AM 859 Baraboo. Lot 13 Plat of Westdayl, Vil. West Baraboo JANSSEN Edna B. Russell F. & Trust Company of Baraboo Mortgage May 9:15 407311 1976 103 MΑ **JANSSEN** Russell F. Anna M. Stieve W. Deed May 12 11:37 Edna B. Pt: Lots 9 & 10 Blk 1 Victory Heights City Baraboo 407959 1976 Baraboo Federal Savings Charlene D. June 11 80 Pt: Waselswine Sec. 1, Tlln, R6E Jeffrey J. and Loan Association Mortgage 3:30 **JENSEN** 409133 1976 105 Wilbert E. Schultz, etux **JANZEN** Everett A. 785 Pt. NW4NE4, Sec. 27-12-5. Land Cont. 4 1:10 PM Aug. 409584 1976 106 Kathryn J. W. Deed 410884 Aug. 24 Ray A. Astle, etux 2:45 PΜ 497 Pt:  $NE_{4}^{1}SE_{4}^{1}$  Sec. 32, Tl2N, R5E JANZEN Arthur\_Perry 1976 Oct. 29 108 8:30 AM JANSEN 420 Paul E. Bank of Prairie du Sac Mortgage Lot 36 First Add. Lazy Acres Sub. Tn. Merrimac 411859 1976 Mortgage Dec. 17 | 8:30| AM| 937 Lots 1,2,3, Blk 2 C.H.Holt's Add. Vil. North Freedom JENSEN John L. Monica L. The Reedsburg Bank 411871 1976 110 Lot 1 Cert. Surv. 499 Dec. 17 10:00 AM John L. Monica L. The Reedsburg Bank Mortgage 13 **JENSEN** 1976 110 412130 Lotll Blk 2 Mackey's Third Add. City Reedsburg W.C.Deed 412340 Dec. BO 357 Susan L. 10:15 AM JANZEN<sup>~</sup> Craig D. Janzen June E. 110 Pt:  $S_{2}^{1}NE_{4}^{1}$  Sec. 3, TlON, R7E Jan. 11 10:50 657 JENSEN, Etal Gordon L. The Village of Merrimac Esmt. 413285 1977 Lot 1,2,3, Block 2 C.H. Holt's Add. Vil. North 112 Mar. 9 211 Monica L. James L. Erickson, etux W. Deed 9:40 MA **JENSEN** John L. Freedom, etc. 414646 114 8:30 AM Lot 30 Mourning Dove Add. Lake Redstone Sub., etc. Q.C.Deed May | 12 421 **JENSEN** Kathleen M. Richard I. Thomas J. Meronek, etux 114 414775 1971 May 18 Lot 29 Mourning Dove Add. Lake Redstone Sub., etc. W. Deed **JENSEN** David J. Clohesey, etux 620 Katheleen M. Richard I. 9:50  $NW_{\overline{\mu}}^{1}NE_{\overline{\mu}}^{1}$ ; Pt:  $N_{\overline{2}}^{1}NW_{\overline{\mu}}^{1}$  and Pt:  $SE_{\overline{\mu}}^{1}NW_{\overline{\mu}}^{1}$  Sec. 7, Production Credit 415366 1977 115 8:30 AM June 9 555 115 JENSEN Marvin J. Association of Sparta Mortgage T13N, R2E Betty 415514 1977 Carlotta The Baraboo National Bank 3:26 PM Lot 11 Luebke's Add. City of Baraboo. **JANSSEN** June 14 794 Charles T. Mortgage 416269 117 1977 JENSEN, Etal Pt:  $SE_{4}^{1}NW_{4}^{1}$ ,  $NE_{4}^{1}SW_{4}^{1}$ ,  $SW_{4}^{1}NE_{4}^{1}$ ,  $NW_{4}^{1}NE_{4}^{1}$  Sec. 10, T9N, R3E Ralph C. Jerry A. Crist, etux and Contr. July 14 8:30 AM 53 Charlene D. 416831 117 Baraboo Federal Savings 1977 **JENSEN** Jeffrey J. 2:05 PM Pt:  $W_2^1$ SE $_4^1$ SW $_4^1$ NE $_4^1$  Sec. 1, TllN, R6E 900 and Loan Association Mor tgage Aug. Lot 1 Cert. Surv. 499 in  $NE_{4}^{1}SW_{4}^{1}$  Sec. 20, Tl2N, 417072 118 1977 **JENSEN** John L. The Reedsburg Bank R7E, In. Fairfield Monica L 294 R.E.S.Agi Aug. 118 June E. 417206\_ 1977 451 Pt.  $SW_{\mu}^{1}NE_{\mu}^{1}$ , Sec. 3-10-7, etc. 19 3:00 PM W.Deed Gordon L. Lorraine J. Adams Aug. **JENSEN** 417209 1977 118 June E. Mortgage 19 3:00 PM The Baraboo National Bank 455 Pt.  $SW_{+}^{1}$ , Sec. 6-11-7 Town of Greenfield. Aug. JENSEN Gordon L.\_

FAULTLESS RECORD INDEX		· · · · · · · · · · · · · · · · · · ·								(88 <u>-</u> A)
	GRANTOR	_	CDANTEE	1. NO. OF INSTRUMENT	DATE	OF F	RECEPTIO	N	1. BOOK	DESCRIPTION OF LANDS
SURNAME	GIVEN NAMES A TO K	GIVEN NAMES L TO Z	GRANTEE	2. KIND OF INSTRUMENT	МОИТН	DAY	HOUR	PART OF DAY	2. PAGE	DESCRIPTION OF LANDS
JANZEN	Kathryn J. Arthur P.		Farmers & Merchants Bank	418256 Mortgage	1977 Sep.	30	10:00	AM	120 68	Pt. lot 2 blk. 7 Titus' Add. City of Reedsburg.
JANSEN		Paul E.	Bank of Prairie du Sac	418642 Mortgage	1977		9:45		120 612	Lot 36 First Add. Lazy Acres Sub. Tn. Merrimac
Anna da la companya de company	Barbara L.	Marcus J.	Baraboo Federal Savings	418654 Mortgage	1977	1	1:00		120	Lot 11 Blk 3 Orig. Plat Vil. Sauk City
JENSEN			Sisters of St. Mary Third	418829	1977	ļ			120	A STATE OF THE PARTY OF THE PARTY OF THE PARTY OF THE PARTY OF THE PARTY OF THE PARTY OF THE PARTY OF THE PARTY OF THE PARTY OF THE PARTY OF THE PARTY OF THE PARTY OF THE PARTY OF THE PARTY OF THE PARTY OF THE PARTY OF T
JENSEN	Elizabeth J.	Raymond J.	Order of St. Francis	W. Deed 419551	1977	1	2:10		121	Pt: Lots 1 & 2 Blk. 3 Warrens Add, City Baraboo
JENSEN	Joseph R.	Lucille	Faith DeYoung	W. Deed 419560	Nov.		8:30	AM	944 122	Pt: Assessor's Lot 55 Assessor's Plat City Reedsbu
JANZEN		Susan L.	Craig D. Janzen Western Federal Savings	Q.C.Deed 419561	Nov.		9:27	AM		Lot 11 Blk 2 Mackey's Third Add. City Reedsburg
JANZEN	Craig D.		and Loan Association	Mortgage 419754	Nov. 1977	22	9:27	Al		Lot 11 Blk 2 Mackey's Third Add. City Reedsburg
JENSEN	Joseph	Lucille E.	Earl Price, etux United States of America	Mortgage 421117		2	8:30	AM	290 124	Lots 7 Blk A Carlyn's Sub. Vil. Prairie du Sac NW14NE1; and N2NW14 w/except. Sec. 6, Tl3N, R2E
JENSEN	Betty Lou	Marvin J.	Farmers Home Administration		Feb.	14	8:30	AM	353 125	Pt: SEinwi Sec. 7, Tl3N, R2E Undivided one-half int. in: Lot 1 Cert. Surv. 694
JENSEN	Earl D.	Lois R.	Norbert H. Schuster, etux	W. Deed	Mar	_	4:13	PM	282	Pt: NW <sup>1</sup> Sec. 3, Tl2N, R5E, Tn. Excelsion
JANSSEN	Edna B.	Russell F.	Anthony E. Caparelli, etu		1978 May	25	2:42	PM	128 198	Lot 13 Plat of Westdayle Vill. West Baraboo.
JANSSEN	Edna B.	Russell F.	The First National Bank and Trust Co. of Baraboo	424397 Mortgage	June	28	3:15	PM	129 590	Lot 11 J.A. Verthein First Add. City Baraboo in SE4NW4 Sec. 36, T12N, R6E, City Baraboo
JENSEN	Fred C.	Viola W.	The First National Bank and Trust Co. of Baraboo	425893 Mortgage	1978 Aug.	28	2:45	PM		Pt: $SE_{\mu}^{1}NE_{\mu}^{1}$ & Pt: $SE_{\mu}^{1}NE_{\mu}^{1}$ Sec. 1, TllN, R6E
jensen	John: L.	Monica	Wisconsin Finance Corporat	425926 ion Mortgage	1978 Aug.		11:1	5 AM	131 839	Lot 1 Cert. Surv. 499 Vol. 3 Page 499 Tn. Fairfield in $NE_{4}^{1}SW_{4}^{1}$ Sec. 20, Tl2N, R7E, Tn. Fairfield
JANZEN	Kathryn J. Arthur P.		Farmers and Merchants Bank	425972	1978 Aug.	1	9:45		131	Pt. N\frac{1}{2} lot 4 Blk. 1 Orig. Plat City Reedsburg;
JENSEN	Beverly J. Gary A.		State of Wisconsin Depart ment of Veterans Affairs	1.000	1978		12:0		133	Pt: $NW_{\underline{u}}^{\underline{l}}NE_{\underline{u}}^{\underline{l}}$ Sec. 32, Tl2N, R5E
JANZEN	Kathryn J.	- > - COMMENT AND AND A SEC AND AS A SEC ASSESSMENT	John P. McSweeney, etux	427441	1978 Nov.		11:20		134	Pt. lot 2 Blk. 7 Titus' Add. City Reedsburg.
JANZEN	Diane R. Gary D.	e materia finar fina di selección e della como e e e e e e e e e e e e e e e e e e	Farmers & Citizens Bank	W.Deed 428119 Mortgage	1978	}	3:25		251 135 366	Lot 44 Countryside Sub. Vil. Sauk City in NW4 Sec. 12-9-6
JENSEN	Betty	Marvin J.	The Federal Land Bank of Saint Paul	428279 Mortgage	1978 Dec.		8:30		135	Pt: $NW_{\frac{1}{4}}^{\frac{1}{4}}NE_{\frac{1}{4}}^{\frac{1}{4}}$ , $N_{\frac{1}{2}}^{\frac{1}{2}}NW_{\frac{1}{4}}^{\frac{1}{4}}$ Sec. 7, Tl3N, R2E
JENSEN	John L.	Monica	Wisconsin Finance Corp.	428359 Mortgage	1978 Dec		11:30		135	Pt: NELSWI Sec. 29, Tl2N, R7E, Tn. Fairfield being Lot 1 Cert. Surv. 499 Vol. 3 Page 499
JENSEN		Sharon K.	State of Wisconsin Depart	10000	19	79	11:50		137 342	Lot 5 Cert. Surv. 52 Vol. 1 Cert. Surv. Page 52 in SW NW Sec. 18, T12N, R7E, Tn. Fairfield
JANSSEN	Carlotta	pharon R.	- 1 1 1 1 1 1 1 1 1 1	429503	1979	•	2:55		137 654	Lot 11 Luebke's Add. City Baraboo
	Charles T.  John L.	Vendoe T	The Baraboo National Bank	C.R.E.S.Agt 429915	1979		11:0		138	Lot 1 Cert. Surv. 499 Vol. 3 Cert. Surv. Page 499 in NEuSWu Sec. 20-12-7 Tn. Fairfield
JENSEN	Kathryn J.	Monica L.	The Reedsburg Bank	Mortgage 430377	Mar. 1979				139	
JANZEN	Arthur P.		Farmers & Merchants Bank	Mortgage 431133	Mar. 1979		10:30		140	Pt: N <sup>1</sup> / <sub>2</sub> Lot 4 Blk 1 Orig. Plat City Reedsburg Sec. 6-12-4 etc.
JENSEN	Ida Laridaen		Par-For Company, etal	Q.C.Deed 433368	<u>May</u> 1979		11:25		143	Pt. N2NE4 & PT. NW4NW4, pt. NE4NW4, pt. SE4NW4, /
JENSEN		Marjorie A.	Robert E. Tetsch	W. Deed 433441	Aug. 1979	2_	8:30	AM	143	$S_{\frac{1}{2}}^{\frac{1}{2}}$ Lot 2 Blk 21, Orig. Plat Vil. now City Reedsbur
JENSEN	Elizabeth	Paul J.	Production Credit Assoc.	Mortgage 433523	Aug. 1979		8:30		890 144	Pt. $NW_{\mu}^{1}SW_{\mu}^{1}$ Sec. 11, T9N, R6E
JANSEN		Paul E.	Paul E. Jansen, etal Commodity Credit Corporati	W. Deed on 105351	Aug. 1979	7	2:15	l " ' "	1	Lot 36 FirstAdd. Lazy Acres Sub. Tn. Merrimac
JENSEN, Etal	Earl D.		Sauk County ASCS	Fin.St. 433999	Aug. 1979	10	8:30	AM	FILED 144	Steel Bin, etc./ $NW_{4}^{1}SW_{4}^{1}$ Sec.3, Tl2N, R5E
JANZEN	Craig D.		Ronald L. Wagner, etux	W. Deed 434987	Aug. 1979	28	9:45	AM	794 146	Lot 11 Blk 2 Mackey's Third Add. City Reedsburg Lot 36, First Add. to Lazy Acres Sub.,
JANSEN, Etal		Paul E.	Bank of Prairie du Sac	R.E.S.Agmt.	0ct.	11	8:30	AM		Town of Merrimac.
JENSEN		Marjorie A	Darol W Lange, etux	W Deed	Nov	30	10:4	AM.	111.	Lot 13 Blk 2 Mackey's Second Add City Reedsburg Undivided ½ int in Lot 3 w/except Blk 28
JENSEN	Dixie M		Gary J Jensen	437522 Q C Deed	1980 Feb	29	3:25	PM	1	Orig Plat Vil Sauk City
JANTZEN	Herman H	Minnie M	Green Spring Farms, etal	437851 Land Contr	1980 _Mar	.20	8:30_	AM	151	Pt NE <sup>1</sup> <sub>4</sub> SW <sup>1</sup> <sub>4</sub> Sec 33, T9N, R3E
JENSEN, Etal	Dixie M.D.		Baraboo Federal Savings and Loan Association	439876 Mortgage	A Property of the Party of the	21	9:15		154 341	Pt. $NE_{ij}^{1}NE_{ij}^{1}$ Sec 11, T12N, R7E
JENSEN	June Gordon L.		Wisconsin Finance Corpora	440402 tion Mortgag	1980 Aug.	18	9:45	AM	155 170	Pt. SW1, Sec. 6, TllN, R7E Town Greenfield.
JENSEN	James L.	Mary L.	Baraboo Federal Savings and Loan Association	442336 Mortgage	1980		10:00		158	Wa lots 28,29,30 Blk. 2 J.M. Clifford's Sub. Vill. Prairie du Sac w/exceptions.
JENSEN	Elizabeth	Paul J.	Production Credit Association of Madison	442388_ _Mortgage_	1980		8:30		158	Pt. NW LSW L, Sec. 11, T9N, R6E.
JANSEN, etal		Paul E.	Bank of Prairie du Sac	442394 Mortgage	1980 Nov.				158 667	Lot 36 lst Add. Lazy Acres Sub. Town Merrimac.
JENSEN, etal	Joanne F.		Bindl's Hillside Farm eta	442827	1980		2:15		159	Pt. SET, Sec. 13, TION, RSE Th. Franklin. No No. 19-10-4 etc.
JENSEN, Est.	renewal and the second	Wallace W.	Donna M. Jensen	442981 br.Ord.Sum.	1980		10:45		159	Lots 1 & 2 Plat of Wismar Forest Tn. Spring Green.
€ المتحدد و المتحدد و المتحدد متحدد	THE RESIDENCE OF THE PARTY OF T	III III	- John M. Ochoch			۔ ج				
	announce of the substitute factor of the state of the substitute o									
			3			. ~			a commence and commence and a commence	
							ļ			
	1	1		II	11	I	I	ιI	I	



LOCATE NAME BY REFERENCE TO KEYTABLE IN FRONT OF THIS SECTION. MILLER CO., MILWAUKEE Y-88384 GIVEN NAMES A TO K GIVEN NAMES L TO Z GRANTEE DESCRIPTION OF LANDS . KIND OF INSTRUMENT 2. PAGE 336 680 337 575 354806 1967 Exec. Deed May 1967 No NE SW4 also Pt Wa NW4, all Sec. 7, Tl2N R7E. JANTZ, Estate By/ Gordon F. Krueger, etux 15 2:45 PM Harry\_ 355425 W-CProb-FJdt Kathleen Jantz Klipp, etal St NE SW Sec. 4, Tl2N, R7E;, ETC.... June 27 10:00 AM JANTZ, Estate Harry 250 620 1969 364427 Lester Beardsley, etux Margaret L. JA NTZ Harry Jr. Mar. 26 2:05 PM Volume 223 of Mortgages on Page 25. **Satn** 372676 258 1970 Gordon F. Krueger, etux Commodity Credit Corp. JANTZ, Etal Satn. 52428 272 Volume 240 of Mortgages on Page 252. Harry Jr. No.v. GBD 24.5 Drying Bin Circle Steel, Fdn Ring, ladders, etc. on SEANE Sec. 31, Fairfield Twn. 1972 Sauk County ASCS Office Fin. St. Aug. Margaret Harry **JANTZ** 385431 Lease 1972 372 R7E. Pt: NE SE Sec. 31, East Pt. of Fairfield T12-13N Margaret Chas. O. Brandt Harry Jr. 10 9:30 AM 271 384 JA NTZ Nov. 197 397950 738 Pt: SW11NW1 Sec. 34, T12N, R6E Connie L. Kehoe 1:37 Clarence I Mary E. W. Deed Oct. JANTZ 400555 Q.C.Deed Jack T. Janz Mary E. Lot 2 Mourning Dove Add. Lake Redstone Sub., etc. JANZ ....

LLER CO., MILWAUREE Y-88384 GRANTOR DATE OF RECEPTION 1. BOOK GRANTEE DESCRIPTION OF LANDS GIVEN NAMES GIVEN NAMES SURNAME KIND OF INSTRUMENT 2. PAGE First National Bank & 348386 233 284 1966 Marion H. **JOHNSON** Gerald R. Trust Company of Baraboo 21 2:00 Lot 4, Warren Park & Add. to City of Baraboo. Mortgage Jan. Baraboo Federal Savings 348488 233 1966 **JOHNSON** Evelyn Lester Mortgage 348573 Jan. 27 Lot 19, Sunrise Shore, Town of Merrimac & Loan Association 3:20 PM 371 233 Baraboo Federal Savings 1966 JOHNSON Warren F. Cenyth 435 & Loan Association 7 4:20 PM Mortgage Feb. Outlot 53, Assessor's Plat, Vil. of Merrimac Nora 348641 1966 328 JOHNSON, Etal Marion Farmers & Merchants Bank Agreement Feb. 8:30 AM See\_Record 349100 1966 328 Sa NWasea: Swasea Sec. 19: Part NEANWA Sec. 30: Ernest W. Leatha Johnson JOHNSON, Estate 22 11:30 AM dt-Sum.Set. Mar. 1,98 All Tiln, Rhe, Etc... 349164 1966 328 S\frac{1}{2} \text{NW}\frac{1}{4}\text{SE}\frac{1}{4}; \text{SW}\frac{1}{4}\text{SE}\frac{1}{4} \text{Sec. 19, Part NE}\frac{1}{4}\text{NW}\frac{1}{4} \text{Sec. 30;} Ernest W. JOHNSON, Estate Leatha Johnson 25 11:45 AM dt-Sum-Set. Mar. 560 Part: SE\_Cor. SW4\_Sec. 19, TllN, RLE, ETC. Ida E. 349721 1966 234 Baraboo National Bank Elmer G. JOHNSON 672 Lot 10, Block 1, Peck's Add., City of Baraboo. Mortgage\_ 4 4:15 May\_ Betty B. 349723 1966 234 Edward W. JOHNSON The Reedsburg Bank 675 Mortgage. 350786 May 1966 Part\_of\_Sec.\_36,\_Tl2N,\_R6E,\_See\_Records \_8:30\_AM Shirley A. 330 **JOHNSON** 14 8:30 AM Paul A. Morgan Olstad, etux W.Deed  $SW_{4}^{1}SW_{4}^{1}$  Sec. 6, T8N, R3E. July 690 1966 236 First National Bank & 350818 Trust Company of Baraboo Wilbur L. Mortgage 351139 July 66 331 **JOHNSEN** Constance J 3:00 Lot 9, Block 3, City of Baraboo, formerly Adams. 8:30 AM Aug. Andrew A. Northern Natural Gas Co. 327 JOHNSON Verena Easement  $SW_4^1$  Sec. 25, T13, R3. 351238 W.Deed 331 435 1966 Wilbur L. Robert J. Burnett Sr. etuk JOHNSEN Constance J 1:25 PM  $\mathtt{Aug}_ullet$ Part Lots 1 & 2 Blk. 2 City Baraboo, For. Adams. Ida E. 351425 1966 331 JOHNSON Elmer G. Thomas B. Shinko Q.C.Deed Aug \_19] \_11:10AN \_649 Pt: SE NE Sec. 11, T11N R6E. Ida E. 351426 1966 .331 JOHNSON Elmer G. W.Deed Aug. 196 651 237 Thomas B. Shinko Pt: 'SE' NE Sec. 11 T11N R6E Ida E. Elmer G. 352330 **JOHNSON** Oct. 24 8:30 AM Baraboo National Bank Mortgage 3534**5**2 Part  $NE_{4}^{1}NE_{4}^{1}$  Sec. 11, T11, R6E. 1967 334 Part Assessor's Lot 48, City of Reedsburg & S2 JOHNSON, Etal Gene Lois Delta-Viking Corp. SWA Sec. 3, T12N, RLE.
SA NWASEA; SWASEA Sec. 19; Part NEANWA Sec. 30; E. C. SA NWASEA; SWASEA Sec. 19; Part NEANWA Sec. 30; E. C. SWASEA SEC. 19; Part NEANWA Sec. 30; E. C. SWASEA SEC. 19; Part NEANWA Sec. 30; E. C. SWASEA SEC. 19; Part NEANWA Sec. 30; E. C. SWASEA SEC. 19; Part NEANWA Sec. 30; E. C. SWASEA SEC. 19; Part NEANWA Sec. 30; E. C. SWASEA SEC. 19; Part NEANWA SEC. 30; E. C. SWASEA SEC. 19; Part NEANWA SEC. 30; E. C. SWASEA SEC. 19; Part NEANWA SEC. 30; E. C. SWASEA SEC. 19; Part NEANWA SEC. 30; E. C. SWASEA SEC. 19; Part NEANWA SEC. 30; E. C. SWASEA SEC. 19; Part NEANWA SEC. 30; E. C. SWASEA SEC. 19; Part NEANWA SEC. 30; E. C. SWASEA SEC. 19; Part NEANWA SEC. 30; E. C. SWASEA SEC. 19; Part NEANWA SEC. 30; E. C. SWASEA SEC. 19; Part NEANWA SEC. 30; E. C. SWASEA SEC. 19; Part NEANWA SEC. 30; E. C. SWASEA SEC. 19; Part NEANWA SEC. 30; E. C. SWASEA SEC. 19; Part NEANWA SEC. 30; E. C. SWASEA SEC. 19; Part NEANWA SEC. 30; E. C. SWASEA SEC. 19; Part NEANWA SEC. 30; E. C. SWASEA SEC. 19; Part NEANWA SEC. 30; E. C. SWASEA SEC. 30; E. C. W.Deed 30 8:30 AM 646 an. 353638 196 335 JOHNSON Leatha Calvin J. Johnson, etux All Tlin Rhe; Part SE Cor. SWA Sec. 19, Tlin, Rhe Sanwase4; Swase4 Sec. 19; Part NEANWA Sec. 30; W.Deed 10 3:30 PM 124 Feb. United States of America <sup>-</sup>1967 239 353639 Dorothy J. Calvin J. **JOHNSON** Farmers Home Administration Mortgage 10 3:30 PM 43 All Tiln. RhE; Part SE Cor. SWASec. 19 Tiln RhE ETC Feb. 353723 196 335 JOHNSON Leatha Marvin Schulenburg, etux W.Deed 17 236 336 8:30 AM Feb. Part NEWN Frac. Sec. 30, TllN, RLE; Town of Field Beverly J. 354680 Lots 6, 7, 8, Riverview, Sec. 25, TlON, R6E, Town of Prairie du Sac. 8 **JOHNSON** Charles A. 8:30 AM May 556 Armold V. Greene, etal W.Deed 240 -35480**2**. 196 The First National Bank & JOHNSEN 240\_ Wilbur L. 15 11:50 AM Lot 13. Blk 11. Moore & Drown's Add to City Barabo \_Constance\_J Trust\_Company\_of\_Baraboo\_ Mortgage May BEENER XXXX XXX **XX** MAKOK KOK XXX MOUNTAIN **EXEMPEXACK**XM XXXXXXX XXXXXXX Max MXXXXXXXXXXXXXXXX .339 208 356581 196' **JOHNSON** Flossie B. Reinhart Knuth W.Deed 356704 Part Lot 7, Block 12, Vil. of Baraboo, Old Plat 14.[3:30\_ 339 333 1967 JOHNSEN Wilbur L. Constance J Dale G. Chesley, etux 22 1:45 PM W.Deed Sept Lot 9, Block 3, City of Baraboo, formerly Adams. 242 356771 196 Part of Lots 24 & 25, Block 3, W. H. Jacob's Farmers State Bank Irma V. Abner H JOHNSON 27 1:00 472 Subdivision, City of Baraboo. Mortgage Rock Springs. Sept. 356837. 1961 -339 Wisconsin Power and Light JOHNSON \_3-|8:30-Pt: SW4 NW4 Sec. 20, Tl3N R6E. Town of Delton Easement--1,68 Marianne\_S.\_ AM Company\_ Oct 357021 242 1967 Thorp Finance Corporation 16 11:20 AM JOHNSON Mortgage 676 Lot 19, Sunrise Shore, Town of Terrimac. Evelyn Lester N. Oct 370 357233 W.Deed 1967 195 Lot 6, Block 6, Village of Sauk City. Carolyn J. Edwin J. Webster, etux Oct. 30 | 8:30 **JOHNSON** Roy E. AM 357241 1967 340 Robert CL Rabyor, etux JOHNS ON Grace 3d 11:2d AN 201 Outlot 37, Assessor's Plat, Vil. Merrimac; W.Deed Oct. 357386 1967 .340 334<u>1</u> Pt: St NE Sec. 5, TllN R3E Village of Lime Ridge JOHNSTON Villiam Henry Jr. Ralph Cohoon, etux Nov Q.C.Deed 1967 357945 JOHNSON, Estate Frieda A. Irvin T. Johnson 19 4:50 PN ert.Term. Dec. 171 Part SW SE Sec. 9, Tl2N, RhE, City of Reedsbur 358298 1968 341 532 342 Leslie Jan. 1968 JOHNSON, Estate Marjorie Johnson Cert.of Term 23 9:30 AM Lot 19, Blk 3, Stanley's Sub. City of Baraboo State of Wisconsin Conservation Commission 358620 174 137 244 Part NW SE Sec. 29, Tl3N, R6E, etc... Marianne JOHNSON, Etal Option Feb. 4:00 PM Carol A. Clarence R. 1968 358903 Mortgage in SE cor SW SW Sw4 SW4 Sw2 Su T12N R5E except 1 acre Farmers & Merchants Bank JOHNSON Mar. 13 | 8:30 AM 622 358904 1968 Carol A. 31+2 357 Reedsburg Real Estate Loan SW4 NW4 & N2 NW4 SW4 Sec. 21-12-5. Clarence R. W.Deed Mar. 13 8:30 and Investment Corp. Reedsburg Real Estate Loan <u>JOHNSON</u> 342 Carol A. 359050 1968 Clarence R. W.Deed 26 8:30 AM **JOHNSON** and Investment Corp. Mar. 507 SW4NW4 N2 NW4 SW4 Sec. 21-12-5; 1968 343 359574 JOHNSON Marjorie Charles G. Murphree, etux W.Deed May .2. 2:15 PM 291 Lot 19, Blk 3 Stanley's Sub. City of Baraboo WHY AND THE SHOP B59792 Naderq 1968 343\* \*\*486\* vosekhxaxegazax\*&&& \*X\*XXOXXHOK HaxaxxxX 20 8\*30\*AM nay 361136 1968 345 See record. 198 247 179 Cert. Term. 6 11:30 AM Arleen Bender Judith A. Floyd E. Bender Land inVillage of Rock Springs, formerly Ableman/ JOHNSON, Estate Aug. 1968 Farmers State Bank of 361168 Mortgage 361476 Part NE SW4 Sec. 7, T8N, RLE; JOHNSON Harry Z. 8 | 1:15 PM Spring Green Aug. 345 464 1968 State of Wis. JOHNSON, Etal Marianne S. Q.C. Deed Part NW4 SE4, S29, T13N, R6E 27 8:30 AM ept.\_of\_Natural\_Resources Aug. 24.8 362555 1968 Lots 3 & 4, Baker's Add to Village of Spring Richland Center Federal Savings and Loan Association Mortgage JOHNSON 23 8:30 AM Gosta J. Linda G. 608 Oct. Green, in SW1 Sec. 7, T8N RhE. 1968 347 362783 187 348 **JOHNSON** W.Deed Part NW4 SW4 Part W4 NW4; Sec. 20, Tl3N, R6E; Lot 8 & 9, Block 1, Miner & Bohns Add to Village Marianne S. Barbara S. Hawes. Nov. 1969 6 \_8:30 AM 363509 Q.C.Deed 102 **JOHNSON** Frank 3 1:15 PM Mary Marion Johnson, etux Jan. of Lime Ridge, being part SE SE Sec. 32-12-3; Juan 1969 249 363553 Mortgage 363605 W.Deed Albert L. St SEt Sec. 31, TON RIE, etc JOHNSON achel Robson Wahl, etvir Jan 643 348 1969 Jan• JOHNSTON, ETAL Axie, Harriet William William J. Johnston, etal 15 11:55 AM 175 Part NE Sec. 8, TllN, R3E; United States of America, 1969 363606\_ JOHNSTON Harriett A. William J. Part NE Sec. 8, TllN, R3E; 15 11:55 AM ~680 Farmers Home Ad. Jan. Mortgage

LOCATE NAME BY REFERENCE TO KEYTABLE IN FRONT OF THIS SECTION.

N	FAULTLESS RECORD INDEX	GRANTOR		,	1. NO. OF INSTRUMENT	DATE	OF R	ECEPTIC	ON	1. BOOK	DESCRIPTION OF LANCE	
	SURNAME	GIVEN NAMES A TO K	GIVEN NAMES L TO Z	GRANTEE .	2. KIND OF INSTRUMENT	MONTH	DAY	HOUR	PART OF DAY	[	DESCRIPTION OF LANDS	
	TOUNGON DAGE	Dr. 7 17		Toston M. Johnson, D.C.	363754	1969 Jan.	20	8:30	A26	348 333	Lot 10 Sunnian Chang Torm of Manning - 1	
	JOHNSON, Ptff.	Evelyn E.		Lester M. Johnson, Dfdt.		1969		,		348	Lot 19, Sunrise Shore, Town of Merrimac, etc.	
	_JOHNSON	_Althea_E		Alherta A. Findley .	W.Deed364351	Feb. 1969	1 1			349	Lots 9,10 & 11 Blk 24, Village of Lake Delton.	
	иогиноц	Ferne	B and Machine Machine A stage dark water and the second states of the S	Lawrence_ADurand,_etux	W.Deed 364861	Mar. 1969	21	1:55	РМ	177 251	Na Lots 4 & 5, Blk 22, Orig. Plat, City of Reedsburg.	
	JOHNS ON	Hoyt C.	Marcia P.	State Bank of Spring Green	Mortgage 364914	Apr. 1969	28	8:30	AM		Lot 5, Baker's Add., Vil. Spring Green.	
	JOHNSON	•	Lillian	Thomas E. Johnson	Q.C.Deed_	Apr.	30	11:00	A A	690	Part NWSW Sec. 24; Pt NESE Sec. 23 SESE 23; ETC	
	JOH NSO N		Marian M. Leonard L.	The Reedsburg Bank .	3649 <b>6</b> 5 Mortgage	1969 May_	_2_	9:45	AM		City of Reedsburg. Lot 1, N 10 Ft. Lot 2 Block 3, Friede's Addition,	
	JOHNSON	. Hoyt C.	Marcia P.	State Bank of Spring Green	365061 Mortgage	1969 May	9_	8:30	AM	25 <b>1</b> 387	Lot 5, Baker's Add., Vidlage of Spring Green.	
	JONSSON .	Audrene Ingvar W.		Walter C. Nadolny, etux	365186	1969	16	3.1.5	PM	350 192	Lots-9-&-10-Lazy-Acres-SubTown-of-Merrimac	
Ï	and a supplication of the state	Juan	a a company of the co	Raymond G. Marklein, etux	W.Deed 365304 W.Deed	_May_ 1969		8 <b>:</b> 50			Pt: NE' SW & NW SE' Sec. 34, T9N RLE.	
H		Albert Betty	e en inchesse a deservición de meste esta de entre en entre en entre en entre en entre en entre en entre en en		365671	1969	1			350	Communication of the communica	
		Arnold Ida E.		Johnson-0'Malley, Inc.		June 1969				350	Pt: 8W SW Sec. 21, T13N R6E.	
	JOHNSON	Elmer_G:		Perry E. Ramsey, etux	W.Deed 365877	June 1969			1 1	35 <b>1</b> .	Lot 10, Blk 1, Peck's Add to City of Baraboo.	A-1-1-1-1-1-1-1-1-1-1-1-1-1-1-1-1-1-1-1
	JOHNSON .	Cenyth	Warren F.	Dale C. Singleton, etux	W.Deed ·	June_1969	30	_3:55	PM	37 351	Outlot 53 Assessor's Plat, Village of Merrimac Lot 3 & 4 of Blk 4, W.H.Jacob's Sub of a Pt: NW 1	
	JOHNSON, Estate		Volney C.	Celia M. Johnson	Fin.Jdgmt 366002	July 1969	1_	9:55	AM		SE <sup>1</sup> Sec. 1, T9N R6E, Prairie du Sac.	
	JOHNSJ N	John W.	Margaret H.	State Bank of Spring Gree	n Mortgage	July 1969		8:30	AM	14714	Lot 6, Baker's Add., Village of Spring Greens, being Part of NE SW Sec. 7-8-4;	
	JOHNSON	Glenise Clarence N.		Willis Holtz .	366051 W.Deed	July	ro	3:10	PM		Part SE W Sec. 32; Tl2N, R5E; Vil. Rock Springs	
	JOHNSON	, _	Ursula Robert V.	Capp-Homes, Inc.	366145 Mortgage	1969 July	17	8:30	AM	252 517	Pt: Nw Sw Sec. 36, T12N R6E.	
	JOHNSON	Kolleen M. Andrew A.	Verona B.	Federal Land Bank .	366417 Mortgage	1969 Aug.	i - I		1 1	252	SW4, Part NWSE, Sec. 25; Part SWSW; Pt NSW, Pt SSW, Sec. 27; Pt SENE Sec. 28, All Tl3N, R3E;	and the second s
	JOHNSON			Andrew A. Johnson, etux	366442	1969 Aug.				351 572	Part SWSW; Pt NaSWa; Pt Sa NW; All Sec. 27113-3; etc	
	and the state of t		VOI OIR D		XXXXXXX	XXXX				XXX	KOTK XX XBKBK XK XM MATROMA AX MERKARAR AXXXX AN AX XMXXXXXXXXXXXXXXXXXXXXXXXXX	
programme was				xanix xaxxxxxxxxxxxxxxxxxxxxxxxxxxxxxxxx	367133	<b>XXXXX</b> 1969	1 1			352	A KHEKEEX MAXXX HOXIX IN XN XX XXX KEEX XEE TO TO TO TO TO TO TO TO TO TO TO TO TO	III TRANS ARTURN AN A CONTRACTOR STATE CONTRACTOR STATE AND A STATE OF THE ANALYSIS OF THE ANA
	JOHNSON, Estate		Muriel Mrs. Wm. C.(H	Donald H. Johnson azel)General Telephone Comp	Jdgmt.Sum.Se	tŠept 1969	23	11:115	PM	1,20 352	Lot 10 Blk 3 Crawford's Add to City of Raraboo.	
	JOHNSON	William ago especial and distribute a state of the advance companying all and the assembly and the assembly as	William C.	of Wisconsin	Easement 368041	Sept 1969	29	1:15	PM	499 <b>254</b>	NEL SWa Sec. 16, TION R3E. N 29' Lot 8; All Lot 9 Blk. 1, Re-Plat of W. H.	
	JOHNSON	Donald G.	Sharon A.	Bank of Prairie du Sac	Mortgage	Nov.	28	10:15	AM	244	Jacob's Sub., Village of Prairie du Sac.	
	JOHNSON	Judith A. Harry		Kenneth Duren, etum	368109 W.Deed	1969 Dec.	4	11:15	AM		Part NE SW Sec. 7, T8N, RLE;	
	JOHNSON, Etal	James:	Patricia D.	Kenneth Duren, etux	368110 W.Deed	1969 Dec.	4	11:15	AM	353 590	Part NE4 SW4 Sec. 7, T8N, RLE;	
:	JOHNSON, Etal	James:	Patricia D.	Harry Johnson, etux	368111 Q.C.Deed	1969 Dec.				353	Part NE SW Sec. 7, T8N, R4E;	
	JOHNSTON		Virginia Melvin K.	Gen. Telephone Co. of Wis.	368202 Esmt•	1969 Dec.		8:30		353	SlaSEla; Sla Swla Sec. 8, Tlln, R3E;	
	JOHNSTON	AND THE RESIDENCE AND ASSESSED FOR THE PARTY OF THE PARTY	Raymond	Gen. Telephone Co. of Wis.	368235	1969			1	353		The second designation of the second
,	POLITICAL STATE OF A SECURE OF SECURE ASSESSMENT ASSESSMENT ASSESSMENT OF SECURE ASSESSMENT ASSESSMENT OF SECURE ASSESSMENT ASSESSME	white the section of the second section of the sect	C Profit of Material Section Control of Cont	Federal Land Bank of	Esmt • 369365	Dec.			11	255	Lot 53, Assessors Plat, Vil. of Lime Ridge.	Manufacture of makes 1, its commence special and when
	JOHNSON .	Geneva J.  Dorothea	Roger F.	Saint Paul State of Wis., Department	Mortgage 369374	Mar. 1970		2:50	PM	. 331 . 355	Waswanea, Neanwa, Sa Nwa Sec. 36-12-3;	meets to assume the constitutional description of the day of the constitution of the c
	JOHNSON .	Archie	g ago, magastron, and palation of any season to the agost the season of the	of Natural Resources .	Option	Mar.	26	10:4	5 AN	£ 285	E-2 SW-4 NE-4 Sec. 19-11-7; Town of Merrimac.	Annual Control of the
	JOHNSON	Dennis T.		Thomas Johnson .	Mortgage		30	1:20	PM	255 359	Was NEW; NEW NWas Sec. 32, T12N R7E.	
	JOHNSTON, Estate	S deministra de las ser la secución de las compansos de las compansos de las compansos de la companso de la com	Mary	William Henry Johnston Jr.	369433 Cert. Term.	1970 Mar.	31	- 2 <b>:</b> ∐5	PM	355 311	Pt: NE Sec. 5, Tiin R3E.	Ministration de confidence in consecuence consecuence (SEC 1978) 1 m
	JOHNSON, Incompetent	By Gon Gd-		W.J. Coenen	369526 _Gdn!s_Deed	1970	1			- 355	Pt: SE4 Sec.36, T10N R6E	
	JOHNSON	Donald H	TIG AIRC	The Baraboo National Bank		1970 Apr.	1 1		!	255	Lot 10 Block 3 Crawford's Addition City of Baraboo.	
	JOHNSON	Herbert V		Gen. Telephone Co. of Wis.	369736	1970 Apr.	1 1		1 1		Pt: N NE Sec. 4 T8N, R3E.	
-	PT - NAME OF THE ALTONOMERS AND AND THE REAL PROPERTY AND A SECURIOR AND ADMINISTRATION OF THE ALTONOMERS AND ADMINISTRATI	Dorothea	THE PROPERTY OF THE PROPERTY O	State of Wisconsin (Depart	369980	1970	1	/		356		FOR THE PROPERTY OF THE PROPER
	JOHNSON	Archie Geraldine M.		ment of Natural Resources)	370037	1970				356	Els SEls NEls Sec. 19, Till RTE, Town of Merrimac.  Lots 24,25,28,29,30 & 31, Mirror Lake Park located in the	he Town
	JOHNSON, Etal	David R. Juan	a happening on the season the transfer of the transfer of	James E. Rehwald, etux. General Telephone Company	W. Deed 370259	May		.8:00.	AM		of Delton.	kan rikuskingan a matamatanan kantanan nya matamatan parian a ana daripin majambankan sebagai ngibindakan
	JOHNSON, Etal	Albert L. Juan	and the second s	of Wisconsin	_Easement	May	26	8:30	A.M		Pt: SELNW SW4 NE4 Sec. 34, Ton Rue Town Spring Green.	And the standard and th
	JOHNSON	Albert L	CONTRACTOR OF THE PARTY OF THE	General Telephone Company of Wisconsin	Easement	May	26	_8:30	AM	_363	Pt: NE'NW Sec. 2 T9N R4E Town of Troy.	managantalus (speedigalis naboe e evigors in insception e evigors in insception)
	X *X*X*X*X*X*X*NOZNNOK	X*X*X*X*X*X*X X*X*X*X*X*X	*X*X*X*X*X*X			X JAN NEX	X2X	XIX59	XXX		**************************************	
	JOHNSON ' -	Geneva J.	Roger F.	The Production Credit Association of Baraboo	370865 Mortgage	1970 July	7	3:00	PM		: W SW NE , NE , NE , NW Sec. 36, Tl2N, R3E.	
	JOHNSON		Nora Marion	Lola F. Edwards	370940 L. Contrac	1970 t July			,	- 357	Lot 8, Block 1, also Lot 9 Block 1 Miner and Bohns Addition to the Village of Lime Ridge.	
٠	en en skaneraden ett et en en en en en en en en en en en en en	ио] и		.,	371403 Hwy.Conv.	1970		3:10		357	Pt: SW4 NW4 NW4 Sec.12-12-6.SW4 SW4 Sec.1.	
	JOHNSON	Helen V Dorothea		Sauk County State of Wisconsin	3711,61,	1970			1 1	358	E SE 4 NE Sec. 19, Tiln, R7E, Town of Merrimac.	
	JOHNSON	Archie		Department of Natural Resou The First National Bank &							City of Baraboo	
	JOHNSEN .	Constance J.	Wilbur L.	Trust Company of Baraboo	Mortgage 371900	1970		11:3		358	Lot 13, Block 11, Moore & Drown's Addition to the	
	JOHNSON	Darleen Dwars		Mallace F. Miller, etux	W.Deed	Sept. 1970	11	2:15	PM	371 P	Lot 7 Pt: Lot 6 Blk 12 Village of Rock Springs.  Lots 3 & 4 Bakers Add to Village of Spring Green-	
	JOHNSON	Gosta J.	Linda G.	Wisconsin River Development Corporation		Sept. <b>1970</b>	14_	8:30	_AM	383	in SWM Sec. 7; T8N R4E.	
	JOHNSON	(1)	Ruth F.	Donald_MAnderson,_etux	WDeed					1_25	:_SW4_SE4_Sec22, TllN, R6E, etc	
	,	<u> </u>	I		II	L	1 1		1	l .	μ	

DO LOCATE NAME BY REFERENCE TO KEYTABLE IN FRONT OF THIS SECTION.

	LOCATE	NAME BY REFEREN	CE TO KEYTABLE IN I	FRONT OF THIS SECTION.				<del></del>			(92-A)
	FAULTLESS_RECORD_INDEX	RANTOR				DATE	OF P	ECEPTION	<del>-</del> 1		H_C_MILLER_CO., MILWAUKEE_Y-88757
			GIVEN NAMES	GRANTEE	1. NO. OF INSTRUMENT 2. KIND OF INSTRUMENT	MONTH	DAY		—-II	1. BOOK 2. PAGE	DESCRIPTION OF LANDS
•	SURNAME	GIVEN NAMES A TO K	GIVEN NAMES L TO Z					bı	F DAY		
					372474	1970				258	
	JOHNSON	Mrs. Grace		N. M. Nordquist, etux	Satn. 373758	0ct.	22	10:00	AM	104 360	Volume 232 of Mortgages on page 662.
	JOHNSON		Rose Marie	Arnold E. Gasner, etux	W. Deed	Feb.	2	11:00	AM	300	E's of Lots 1 and 2, Block 9, of the Original Plat of the Village of Sauk City.
and the second of the second o				_	37/1320	1971		- 1	l	360	Lot 14, Block 11, Drown's Addition to the
وه محمد بالمحدد الماسي	JOHNSEN	Constance J.	Wilbur L.	Dean Gray, etux	L. Contract	Mar.	26	10:35	MA	1	City of Baraboo.
		Glenise		Wiggensin Pinana Comment	374574	1971	,,	٦. ځ د اس	wc	260	Pt: SE NW4 Sec. 32, Tl2N R5E Village of Rock Springs
	JOHNSON	Clarence N.	Rosalia F.	Wisconsin Finance Corporat	fonMortgage 374615	1971	1 1	1:55 F	- 1	361	Clty
	JOHNSON .		Leonard M.	John B. Rieder, etux	W.Deed_	Apr.	19	10:55	AM	204	S10 ft Lot 10 Blk 25 Turner & Grubb's Add Vil.Sauk/
	TOTTICON	Horrt C	Maraia P	Dr. Gerald C. Kempthorne, M	374697_ D. W.Deed	1971 Apr.	21	8:00 A	M I	_361 _263	Pt: NWanwa Sec. 6, T8N, RLE.
	JOHNSON	Hoyt C.	Nora	Pr . Gorara o Wombonor de du	374794	1971		1	l	361	
	JOHNSON, Etal			Otto V. Pawlisch, etux	Q.C.Deed	Apr.	27.	2:50 F	M.	335	Pt: SE4 NW4 Sec. 32, T13N R3E.
			Nora	A	374795	1971	27	2050	м.	_361_	Land in Sec. 32, 13N R3E - see record.
, and an analysis of the state	JOHNSON, Etal		Marion	Armond H. Hamburg, etux	W.Deed 42365	1971	C	2:50 F	- 14		Two house trailers, all items of personal property
	JOHNSON .	Arlyn G.	Melvin C.	Irma C. Clark	Fin. St.	May	3	2:40 F	M	FILED-	located in trailers & restaurant E SW 4 9-13-6.
a majorgatura de distribuir amente, compe se e additionale de distribuir a distribu		Carol A.		Byron B. Becker, etux	375127	1971	ا م	8.20 4	,,	361_	clarification of mich per
	JOHNSON	Clarence R		DATOR D. Decker, erax	Land Contra	ct May 1971		<b>∪:</b> 3∪ [A	714	604 362	Shimaswa Sec. 21, T12N, R5E.  Lot 5, Baker's Addition to the Village of Spring
	JOHNSON	Hoyt C.	Marcia P.	Kenneth E. Maxwell, etux		June	7	8:30 A	M	165	Green.
e des annates de la fina de la completa de la completa de la completa de la completa de la completa de la comp		Ida E.			375621	1971				261	
	JOHNSON	Elmer_G.	The state of the s	The Baraboo National Bank	Mortgage			8:35 A	М.	278	Pt: NE NE NE Sec. 11, T11, R6E Pt: NE NE NE Sec. 32, T12N R7E.
	JOHNSON		Thomas	Dennis T. Johnson	375837_ Pt.Rel.	1971 June		2:30 P	<sub>M</sub> ∥	261 437	Volume 255 of Mortgages on page 359
commission was a supplied and desired absolutes the second state of the second state o	O OHNOON	,	- IIOneao	OHILO	_375838	1971	1.54		•••	362	
A CONTRACTOR OF THE PARTY OF TH	JOHNSON .	Dennis T.		Jerome G. Sefkar, etux	W.Deed	June	28	2:30.	PM		Pt: NE ANW Sec. 32, T12N R7E.
	Votate at-	Joyce D.		Baraboo Federal	375873	1971		0-20			Dt. Molecule Co. O. MILIN DEE City of Barrier
	JOHNSON .	Gerald W.	·	Savings and Loan Association	n Mortgage 376069	June 1971	29	2:30	rm		Pt: NE SE Sec. 2, TllN, R6E, City of Baraboo.
	JOHNSON	Carol A. Clarence R.		Byron B. Becker, etux	W. Deed	July	8	3:05	PM	362 676	Nasanwaswa Sec. 21, Tl2N, R5E.
Carrier and the second of the		OTEL BILCE IL			376508	1971	ΙI			_262_	
province and annual and are a considered and are a	JOHNSON		Ursula Robert V.	The Baraboo National Bank	Mortgage		28	3:10	PM	223	Pt: NWASWA Sec. 36, Tl2N, R6E. Lot 4 Dutch Hollow Addition of Branigar's Dutch
	JOHNSON	Lillian	Norman	Branigar Lake Properties of Wisconsin, Inc.	377077 Mortgage	1971 Aug.	30	11:55	AM		Hollow Lake Sub.
is a management of contracting and the contraction of the contraction			sentative, etal		378171		[	,//		365	
CONTROL FOR A SERVICE OF SALES FOR SEVER SALES SALES SALES SALES	JOHNSON, Estate By/		k	Dale Stanley Haroldson, etc	x W.Deed	Oct.	26 -	10:45	AM	175	Lots 3 & h Blk h W.H. Jacobs' Sub. of Pt: NW SE 1-9-6
	JOHNSON			Production Credit Associat	lion_47454	1971	1 1	2:25 F		-FILED	16x50 Kast Rite Silo in W Sec. 25, 12N 3E.
	O OTHYOUN	<del>                                     </del>	rigition	of Baraboo	Fin.Stmt. 379565	1972	ľ	´		366	
· · · · · · · · · · · · · · · · · · ·	JOHNSON	Carol		Ralph Kolan, etux.	Q.C. Deed	Jan.		8:30 A	M	649	Lots 9 & 10 Block 13, Village of Spring Green.
	TOUNGON	יי די די	William C.	Bonk of Coming Croon	379592_	1972	ا عد	8:30 A	м	265 366	Pt. SELSEL Sec. 15 TIN ROR
, <u>, •</u>	JOHNSON	Hazel L.	n uTTTISM (°°	Bank of Spring Green	Mortgage 379718	1972		الم درون	•	367	Pt: SE SE Sec. 15, TllN, R3E.  Village of Lake Delton
	JOHNSON, Etal	Arlyn G.	Melvin C.	Village of Lake Delton	Easement	Feb.	2	3:15 E	PM	50	NE' SW' Sec. 9. T13N R6E & Pt: SE' SW' said Section
· · · · · · · · · · · · · · · · · · ·				440	379874	1972	1		H	_367	Land in Village of Lavalle
and the second s	JOHNSON ·		Verena	Ray Rabuck, etux	W.Deed 380117	Feb.	14	4:00	ĻΜ		Pt: Mill reserve on NE NE Sec. 28, T13, R3.
	JOHNSON, Estate	 Edward		Frank Johnson, etal	380117 Order Sum Assign		7	3:35 PM	1	388	Lots 1,2, & 3 Blk 2 Schafer's Add to Village of LaValle
					380261	1972				367	
	JOHNSON	Hazel	William	William H. Boswell, etux	L.Contract		17.	8:30	AM		Signifa; Naswa, Sec. 16, TION, R3E.
	JOHNSON		Lester N.	Evelyn E. Johnson	380573 Q.C.Deed	1972	,,	3:50	<sub>M</sub> q		Also land in Bayfield County Lot 19 Sunrise Shore Town of Merrimac, w/except.
The state of the s				Meran a comison	380722	1972	:			_368	
AL NO. 100. 14.17 of the Chapter In	JOHNSEN	Constance J.		Dean Gray, etux	W.Deed	Apr.	20	9:40	AM		Lot 14 Blk 11 Moore & Drown's Add City of Baraboo Lot 6 and No Lot 5, First Addition to
	IOTHGON		Marian M.	The Reedsburg Bank	381266 Mortgage	1972 May	12	11:00	ΔМ	191	Baumgarten's Addition City of Reedsburg.
	JOHNSON		Marian M.	Fire needanding park	381267	1972				267	Lot 1, and N ten ft of Lot 2, Block 3, Friede's_
	JOHNSON		Leonard L.	The Reedsburg Bank	R. E. Sec.	'May	15	11:00	ΑM	193	Addition to City of Reedsburg.
	P	ersonal Repre		n n	381601	1972	1 1			267	Walliam 215 of Montages as an inches
	JOHNSON, Estate by/	Celia M.	-	Ernest E. Mabie, etux	Satn. 381627_	May 1972		2:20	۲Μ    	463 369	Volume 215 of Mortgages on page 600 .
	JOHNSON	Geneva J.	Roger F.	General Telephone Company of Wisconsin	Easement	June		8:30	$_{\mathtt{AM}} \ $	31	Pt: NE NW Sec. 36, Tl2N, RLE, Town Ironton.
g was sin with a sa		GOTES ANT OF	Marian M.	,	382010-	1972				369	burg
	JOHNSON		Leonard L.	Robert E.Brissey, etux	W.Deed	June	16	10:5\$	AM	269 369	Lot 1 & N 10 Lt Lot 2 Blk 3 Friede's Add City Reeds/
	JOHNSON	Ernest Wilfor	d Norma I.	Harry L. Doubler, etux	382015_ W. Deed	1972 June		8:30	MA		Lot 21, Plat of Pineland, Lake Add. Tn. Spring Green.
	JOHN DOLL	Joan V.	1		<b>∯</b>	71	, ,		11	-	1
	JOHNSON	Eugene E.		State Bank of Cazenovia	382016 Mortgage		19	8:30	AM		ot 52 Chickadee Add. to Lake Redstone Sub.
						1972			H	369	I WE SENDER OF THE PROPERTY OF
, , is suitable and the second of the second	JOHNSON	Irma Frances	Russell Alfre	Paul Anthony Wientczak	W.Deed 382352	June 1972	19	12:45	РM	282 268	Pt: NW Sw Sec.20, TION R3E, etc.
	JOHNSON	John W.	Margaret H.	Bank of Madison	Mortgage	July	1 1	8:30	AM		Pt: NW Sec. 6, T8N, RLE, Town Spring Green.
		Anna M.			382399	1972				369	
and the second of the second o	JOHNSON	Howard R.		Richard W.Lang, etal	W.Deed	July		11:20	AM		Pt Lot 3 & Pt Lot 4 Blk 56, Orig Plat Sauk City
	JOHNSON	Kathleen K. Dennis		Commodity Credit Corporation Sauk County ASCS Office	Fin.Stmt.	1972 Aug.		9:50	<sub>АМ</sub>		20x70 Rochester Silo-roof, dormer, chute, tripod sild unloader, motor, etc. SE4 NE4 Sec. 32 Tl2N R7E, etc.
on and a second second contract the second contract to the second co	OIMOON ,	Deloris M.	1	Madison	38 38 54	1972	:		H	270 .	Lot 2, Block 2, w/except. Junge's Rodneydale Sub.
	JOHNSON	Carl R.		<u>irst Wisconsin National Bar</u>	nk/ Mortgage	Sept	_7	11:15	_AŢ	59_	Vil. Sauk City, being Pt: SE SW Sec. 1-9-6.
•		Deloris M.		State of Wisconsin,	383855	1972		11:15	ΔM	270 62	Iot 2, Block 2, w/except. Junge's Rodneydale Sub.
artigan (artigan) (b. 1900	JOHNSON	Carl R.		Department of Veterans Affa The First National Bank	airs Mortgag   383957	Sept   1972		11.12	ALT.	270	The second control of the second of the seco
	JOHNSEN .	Constance J.	Wilbur L.	& Trust Company of Baraboo	Mortgage	Sept.		3:40	PM	145	Lot 13, Block 11, Moore & Drowns Add. City Baraboo.
		T-A C	-	First Federal Savings and	384573	1972		_			Lot-8-Blk-C Carlyn-SubVil-ofPrairie-du-Sac.
	JOHNSON .	JoAnn C.	Larry D.	Loan Association of Madiso	h Mortgage —   384597—	0ct. 1972	6.	10:2	AM		(Being replat of Blk 6 Jacob's Sub.in NW4-SE4 1-9-6) (Being Pt: NE4-SW4Sec. 7-8-4)
	JOHNSON	John W.	Margaret H.	Robert L. Nachreiner, etux	W.Deed	Oct.	9	8:30	AM	490	Lot-6-Baker's Add Village of Spring Green
		Dorothea I		State of Wisconsin Depart	#384628_	1972			į	371_	
. ~	JOHNSON .	Archie A.	<u> </u>	ment of Natural Resources	<u>Option</u> 385060			9:00	AM	<u>523</u> <u>3</u> 72_	SENW4 & SWANE: Sec. 18, TllN, R7E, Tn Greenfield etc
•	JOHNSON,_Estate		Ruth M.	Rhoda E. Lorton, etal	bridg.Fin.J			8:30	AM		Secured Int in Vol. 243 "tgs on page 509.
er vissen in megapapalah dalam kembalah dan pada dan kebupatan dan kebupatan sebesah dan sebahan mengan dan sebahan mengan dan sebahan sebesah sebahan	_			First Federal Savings and	385232	1972				271_	
Les Contingentes de la contraction de la contrac	JOHNSTON	Bonnie	_LaMonte_N	Loan-Association of Madison	Mortgage	Nov.	. 2	10:10	.AM	450	Pt:SW4-SE4-Sec12,-T8N-R3E
	I	1	l .		11	H -		1 1	- 1	İ	

DO LOCATE NAME BY REFERENCE TO KEYTABLE IN FRONT OF THIS SECTION.

F	( 92-B ) FAULTLESS RECORD INDEX			ABLE IN FRONT OF THIS SECTION.							H_G_MILLER.CO., MILWAUKEE-Y-88757.
	G F	RANTOR		GRANTEE	1. NO. OF INSTRUMENT	DATE OF	-		II ¹·	1. BOOK	DESCRIPTION OF LANDS
	SURNAME	GIVEN NAMES A TO K	GIVEN NAMES L TO Z	*	2. KIND OF INSTRUMENT	MONTH DA	DAY HO	OUR OF	PART 2.	2. PAGE	
_		_		State of Wisconsin Departme		1972		<del></del>	7	271	Dt. Gricol. Co. 30 mov. Don
N.		Bonnie Kolleen M.	La Monte N.	of Veterans Affairs	Mortgage 385508	Nov 1	14 9:	:40 A.	tt t	648 372	Pt: SwasE4 Sec. 12, T8N, R3E.
JC	T .	Andrew A.		Stanley Wiet, etal	Land Cont.	Nov. 1	เร  8	`: 30 A	AM	322	Pt: W Sw Sec.25, Tl3N R3E Town of La Valle.
)T.	OHNSON, Etal	John W.	·	Howard L. Correll	385589 lssign.L.C.	1972 Nov. 17	7   12	1:50	PM	372 371	Assigns Volume 360 of Deeds on page 321.
				Commodity Credit Corporat	on 54494	1.972				FILED	TOX-0-WIK Dryer, 370 Bu Cap. Security interestsee record.
J(	OHNSON	Albert		Sauk County ASCS Office	Fin.Stmt. 387511_	Nov. 2 1973			ΛΜ	374	NW4 SE Sec.34, Spring Green Township.
_  J	OHNSON	Geneva J.	Roger F.	Loren D. Holmen, etux	W. Deed	Mar.	7 9	:15	AM	367	E-NW-4; SW-4NW-4; & W-SW-4NE-4 Sec. 36, Tl2N, R3E
.π.	JOHNSON	Glenise .Clarence N.	\ <u>\</u>	Springs   Farmers State Bank, Rock/	387616 Mortgage	1973 Mar. 1	4 7.	:30 P		273 742	Pt: SEINM Sec. 32, T12N, R5E, Vil. Rock Springs.
I		Carol A.			387890	1973		1		374	
∦ J	JOHNS ON	Clarence R. Carol A.	١.	Stanley M. Kallin, etux	W. Deed 388011_	Mar. 3	10   9	- 1		621	Wisswaswa, Sec. 21, T12N, R5E.  Eisswaswa w/except. Sec. 21, T12N, R5E, and Sissia.
_    . J	JOHNSO N ·	Clarence R.		Byron B. Becker, etux	W Dood	1973 Apr. 5	<b>5</b> 9	:15 A	- 14	687	NWaSWa Sec. 21, T12N, R5E
J	JOHNSON		Thomas	Dennis T. Johnson	388541 Satn.	1973 May	3 10	.0:15	7	275	Volume 255 of Mortgages on page 359.
		Kathleen K. Dennis T.			388542	μ973		0:15	1 2	275	
			Marcella J.	The Baraboo National Bank	389432	1973				275	Pt: Wanea & Nelanwa Sec. 32, Tl2N, R7E
_J	JOHNSON		Larry W.	The Baraboo National Bank	Mortgage	June 1	5 3	:145 P.	PM	700	Lot 10, Blk. 3, Cases! Sub., City of Baraboo.
J	OHNSON	Juan Albert L.		Bank of Spring Green	389489 Mortgage		19 ]	10:25	AM.	275 741	Lot 3, Pleasant Acres Add. Vil. SpringGreen.
		Kathleen K.			38,94,98_	1973		ſ		376	
	JOHNSON	Dennis T. Dorothy		Jerome G. Sefkar, etux General Telephone	W. Deed 389858	1973		T	-	376	Pt: NE NV Sec. 32, T12N, R7E  Pt: NE Frac. NV Sec. 30 T11N, R4E; Pt: NE Frac. NV Sec. NV Sec. 30, T11N, R4E, Tn. Westfield.
JC	DHNSON	Calvin		Company of Wisconsin	Easement	July	·	:30	AM		
_   J	JOHNSON	Barbara A.	Paul M.	Bank of Spring Green	389867 Cons.Mtg.		9 8:	: 30 A	\ <u>M</u>	276 288	SWa; SWASEA Sec. 13; NWANEA; Pt: NEANEA; & NAWA Sec. 24; Pt: SEASEA Sec. 14, T9N, R3E
_		Dorothea I.		State of Wisconsin(Depart-	389998	1973				376	
J	OHNSON	Archie A.	1	ment of Natural Resources)	390091	July 1 1973				276	$SE_{\mu}^{1}NW_{\mu}^{1}$ $SW_{\mu}^{1}NE_{\mu}^{1}$ Sec. 18, Tlln, R7E
. 🏻 บ	JOHNSON	Geneva	Roger F.	State Bank of Cazenovia	Mortgage	July	19 8	:30 A	M/	449 276	Pt: NETNET Sec. 32, T13N, R4E. Pt: WZ NET Sec. 2, T11N, R6E, City Baraboo being
	JOHNSON	Esbert W.	Ruby K,	The Baraboo National Bank	390387 Mortgage	1973   Aug.		9:40	- 11 -	276 662	Pt: W NE Sec. 2, Tlln, R6E, City Baraboo being Pt: SW NE Sec. 2-11-6
∥.		Dorothea I.		State of Wisconsin,	390750	1973				377 369	
J	OHNS ON	Archie A.		Department of Natural Res	391961	Aug. 21	. [			378	SE¼NW¼, SW¼NE¼, Sec. 18, Tlln, R7E. Pt: Nw¼SW¼ Sec. 24; Pt: NE¼SE¼ Sec. 23; SE¼SE¼ Sec. 23
J	OHNSON	June J.	Thomas	Russell E. Greenwood, etu	L.Contr.	11 Jij		9:35 A	AM	469	Pt: Frac. 10 Sec. 23, Pt: Lot 11 Sec. 23, T12N, R7E etc. Lots 8 & 9 Blk. 15 Village of Prairie du Sac, being
Jo	OHNSON	June J. John A.		Bank ofPrairie du Sac	392045 Mortgage	Oct. 2	53 10	):00 F	AM	368	Pt: NWLNEL Sec. 1-9-6. Lot 31 Assessor's Plat Vil. Prairie du Sac.
·	-	Donald G.	Sharon A.	Bank of Prairie du Sac	392516	1973	Ī			279	Pt. Lot 1, Blk. 6, Orig. Plat, Vill. Prairie du Sac.
İ		umttu us			<b>Mortgage</b> 392623	Nov. 13		i		379.	Pt. Lot 8, Lot 9, Blk. 1, Re-plat W.H.Jacobs Sub., Vill.Prairie du Sac.
JC	OHNSTON, Etal		Raymond Viola K.	Cefford G. Riberich, etux	W. Deed	Nov.	20 8	1:30 £	AM	223	Lots 7 & 26 Blk 21, Waukeegan Daily, News Sub. Washburn Co.
.    .1	JOHNSON .			The Reedsburg Bank	392709 Mortgage	1973 Nov. 2	27   11	:40	AM		Land in the Village of North Freedom - See Record
		· · · · · ·	,	• • • • • • • • • • • • • • • • • • • •	393103 Pr.Atty.	1973 Dec. 2		·   -		379 635	
J	OHNSON		Samuel C.	Robert C. Hart, etal	393104	1973			13	379	Power of Attorney - See Record.
.	JOHNSON	H. F.		Robert C. Hart, etal	Pr.Atty	Dec. 21	. 8.	: 30 AI	АМ∥ 6	637	Power of Attorney - See Record.
_    _T	OHNSON, Etal	Herbert F.	1	Justice Mortgage Investors	393106 Sub.Agmt.	1973 Dec. 2	1 8.	:30 1		435	Vol. 265 Mtgs. P.549. Vol. 272 Mtgs. P.1. Vol.275
`	• 1	Glenise			393131	1973	I		Ĭ	379 V	pl. 311 Page 606. Pt: SE章 NW章 Sec. 32, T12N, R5E,
∥. J	JOHNSON	Clarence N. Glenise	10	Clarence N. Johnson, etux	393132	Dec. 2				695 379	Village of Rock Springs
J	JOHNSON	Clarence N.	ו בי יי	Paul H. Woltmann, etux	W. Deed	Dec. 2		:40 F		697	Pt: SE 1 Nars Bldg Upper Level South Sec in Books
.	JOHNSTONE	-	Richard W. Russell W.	UOP Federal Credit Union	393531 Mortgage	1974 Jan. 2		:50 F	PM	279 703	Unit 11 Mars Bldg. Upper Level South Sec. in Rocky
	JOHNSON		Thomas	Russell E. Greenwood, et	393897	1974				380 563	Amendment to Land Contract:  Volume 378 Page 469.
					393898	1974		`		380	Pt: $NW_{\overline{\mu}}^{1}SW_{\overline{\mu}}^{1}$ Sec. 24; Pt: $NE_{\overline{\mu}}^{1}SE_{\overline{\mu}}^{1}$ Sec. 23; $SE_{\overline{\mu}}^{1}SE_{\overline{\mu}}^{1}$ Sec. 23;
.   J	JOHNSON	TD:-	Thomas	Russell E. Greenwood, etux		Feb. 20	26   2	:06	PM	565	Pt: $NE_{\mu}^{1}SW_{\mu}^{1}$ & $SE_{\mu}^{1}NW_{\mu}^{1}$ Sec. 24, Tl2N, R7E.
. ∥.	JOHNSON	Dorothy A Calvin J	•	Dean M. Clute, etux	L.Contract	Mar. ]	12 8:	:30 1	АМ	380 694	$N_{2}^{\frac{1}{2}}NE_{4}^{\frac{1}{4}}$ Sec. 25, Tlln, R3E; $NW_{4}^{\frac{1}{4}}NW_{4}^{\frac{1}{4}}$ ; & Pt: $NE_{4}^{\frac{1}{4}}NW_{4}^{\frac{1}{4}}$ Sec. 30, Tlln R4E, etc.
	JOHNSON	U	Rose Marie		396010	1974			İ	282	200 Bo of B 100 Bo
				Braniger Lake Properties	Sec. Agmt. 396040_	June 18				273 383	Pt: SE <sup>1</sup> / <sub>4</sub> Sec. 15, T10N, R5E
	JOHNSON	Eileen K.		of Wisconsin, Inc.	W. Deed	June 19	9 11	L:15 .	- 11	105	Lot 212 Alpine Add. Branigar's Dutch Hollow Lake Sub.
),T	OHNSON .	• • •	Malanie A. Lonnie R.	Western Federal Savings and Loan Association	396648 Mortgage	1974 July 22	2 10	):3d	AM	··· · · · · · · . • • • • • • • • • • •	Lot 22 Yellow Thunder Valley and Pt: Lot 1 Yellow Thunder Valley
·		Kathleen	•••	The Production Credit	397170_	1974		-   ·		283	
	OHNSON	Dennis		Association of Baraboo	Mortgage 397208	Aug. 1 1974	∔ İ		l li	430 384	$W_{2}^{1}NE_{4}^{1}$ & $NE_{4}^{1}NW_{4}^{1}$ Sec. 32, Tl2N, R7E, w/except.
JC	OHNSON, Etal	John W.		Paul J. Hartung, etal	W. Deed	Aug. 2	ir   8;	:30	ΑM	161 283	Lot 6 Blk 24 Orig. Plat Vil. Spring Green
	JOHNSON, Etal	John W.	·	Bank of Spring Green	397209 Mortgage	1974 Aug. 2		:30		460	Lot 6 Blk 24 Vil. Spring Green
- 11 .					397314	1974	.	- 1		283	
1	JOHNSON	Evelyn E.		Wisconsin Finance Corpora	397454	1974				M 516 283	Lot 19 Sunrise Shore w/except, Tn. Merrimac  Pt. Lot 8, Lot 9, Blk. 1, Replat W.H.Jacobs Sub. Vill.
٠	JOHNSON		Sharon A.	Citadel Finance, Inc.	R.E.Sec.Agt	Sep.	6 8	30 A	AM	703	Prairie du Sac; Pt. lot 1, Blk. 6, Orig. Plat, Vill. Prairie du Sac
J	JOHNSON		Nora Marion	Lola F. Edwards, etal	397589 W.Deed	1974 Sep. 1		1.	·	384 461	and Lot 9 Lot 8, Blk. 1, Miner & Bohn's Add., Vill. Lime Ridge.
	JOHNSON		· [	. 1	398011	1974		1		284	
•	- Samoon	John M.	Linda H.	The Baraboo National Bank	Mortgage 398129	0ct.		3:55 A		344 385	Lots 3 & 4, Vernon Albert's Add., City of Baraboo.
J.	OHNSON	Carole J.		Lavina M. Johnson	Q.C.Deed	Oct.	17 8:	:30		159	Lot.12 Blk. 5 Vil. Spring Green
	JOHNSON	Kolleen M. Andrew A.		The Federal Land Bank of Saint Paul	398266 Mortgage	1974 Oct. 2	15 B	:42	<b>М</b>	284 524	Pt. Sw4, Sec. 25; pt NW4SE4, Sec. 25; pt. Sw4Sw4, Sec. 28-13-3.
	,		:	_	398508	1974				385	An undivided 1/15th interest in & to: E SW Sec. 21,
·    J	JOHNSON	Della			Q.C.Deed 398509 -	Nov.   1974		.10 A		449 385	Pt:SW $\frac{1}{4}$ NE $\frac{1}{4}$ ; E $\frac{1}{2}$ NW $\frac{1}{4}$ ; Pt:SW $\frac{1}{4}$ NW $\frac{1}{4}$ Sec.28,Tl2N,R7E.  An undivided 1/15th interest in & to: E $\frac{1}{2}$ SW $\frac{1}{4}$ Sec.21,
_ <b> </b> J	JOHNSON	Della		Ralph Weirich		Nov. (	8 hz.	:10 A	/М	305 _450	Pt:SWLNEL; EZWL; Pt:SWLWL Sec.28, Tl2N, R7E.
11				<u> </u>		¶					<b>Ψ</b>

		_
$\alpha$	$\sim$	

FAULTLESS RECORD INDEX	DANTOS			T		ECE			
SURNAME	RANTOR  GIVEN NAMES A TO K	GIVEN NAMES L TO Z	GRANTEE	1. NO. OF INSTRUMENT 2. KIND OF INSTRUMENT	DATE OF F	HOUR	PART OF DAY	1. BOOK 2. PAGE	DESCRIPTION OF LANDS
	A IU K	L 10 Z		398584	1974			385	
JOHNSON, Etal	Deborah K	` .	James E. Woodruff	W.Deed 398965	Nov. 14	8:00	MA		$W_{2}^{1}NE_{4}^{1}SW_{4}^{1}$ & Pt: $S_{2}^{1}NW_{4}^{1}SW_{4}^{1}SSW_{4}^{1}SW_{4}^{1}$ & $SE_{4}^{1}SW_{4}^{1}$ Sec. 18-1
JOHNSON	Anna M. Howard R.		Village of Sauk City	W. Deed	Dec. 11	8:30	AM	71	Pt: Lot 3 all Lot 4 Blk 57 Orig. Plat Vil.SaukC
OHNSON, By Conservat	or Ernest E		Norbert R. Squires, et al	399246 Deed by Con	1975 s. Jan. 6	1:37	PM	386 296	Lot 5 Blk. 2 Village of Manchester being Pt: N $NE_{\mu}^{1}$ Sec. 1, TllN, R6E, City Baraboo
	or Hineso E			399253	1975			386	
JOHNSON		Thomas	Russell E. Greenwood, ett	399290	Jan. 6	2:45		386	Pt: Lot 11 Sec. 23, T12N, R7E.  An undivided $1/15$ int. in: $E_{\overline{2}}^{1}SW_{\overline{4}}^{1}$ Sec. 21, Pt:
JOHNSON	Della		Ralph Weirich Western Federal Savings	Q.C.Deed 399338	Jan. 8	4:00	PM	33 <sup>1</sup> 4 285	$NE_{+}^{1}$ , $E_{2}^{1}NW_{+}^{1}$ , & PT: $SW_{+}^{1}NW_{+}^{1}$ Sec. 28, Tl2N, R7E.
JOHNSON, Etal	Gene R.		and Loan Association	Mortgage	Jan. 13	10:00	MA o	560	Pt: Lots 3 & 4 Blk 9 Titus Add. City Reedsbrg
JOHNSON	Betty B. Edward W.		The Reedsburg Bank	400207 Mortgage	1975 Mar. 21	8:30	MA	286 431	Land in Sec. 36, Tl2N, R6E, City Baraboo
OHNSTON, Estate	,	Rollin H.	James Hasse, etal	400586 Abr.F.Jdgmt	1975 Apr. 1	9:3	7 AM	387 594	Pt: Lot 2 & 3 Blk 46 City Baraboo form. Adams.
arrage already like page a layer our page on a "		T. 7. 7. 7		400786	1975	3:35		387	wlant. & glmnl goo 16 mion par
JOHNSON	Hazel	William	William H. Boswell, etux	400809	1975			719 388	$N_2^1SW_{\frac{1}{4}}^1$ ; & $S_2^1NW_{\frac{1}{4}}^1$ Sec. 16, TION, R3E.  Assessor's Lot 46 and 47 Assessor's Plat Vil. 1
JOHNSON, Estate	Cecile Kathleen K.		Ilis Mueller, etal United States of America	Fin. Jdgmt. 72953	Apr. 29	10:1	LH AN		being Pt: NE <sup>1</sup> <sub>4</sub> NW <sup>1</sup> <sub>4</sub> Sec. 27, Tl3N, R3E  Farm and equip. supplies. inventory. etc.
JOHNSON	Dennis T.		Farmers Home Administration		Apr. 30	1:20	PM	388	Farm and equip. supplies, inventory, etc. W2NE4 NENW Sec. 32, Tl2N, R7E
JOHNSTON		Raymond	LaVerne Mueller, etux	W. Deed	May 20	8:30	AM	236	Land in Vil. Lime Ridge-See Record
JOHNSTON		Virginia V. Melvin K.	United States of America Farmers Home Administration		1975 June 5	2;05	PM	FILE	
JOHNSON	Barbara A.	Paul M.	Bank of Spring Green	401531 Mortgage	1975	8:30	MA C	287 657	$SW_{\mu}^{\frac{1}{4}}; SW_{\mu}^{\frac{1}{4}}SE_{\mu}^{\frac{1}{4}}$ Sec. 13; $NW_{\mu}^{\frac{1}{4}}NE_{\mu}^{\frac{1}{4}};$ Pt: $NE_{\mu}^{\frac{1}{4}}NE_{\mu}^{\frac{1}{4}};$ & $N_{2}^{\frac{1}{2}}NW_{\mu}^{\frac{1}{4}}$ Sec. 24; Pt: $SE_{\mu}^{\frac{1}{4}}SE_{\mu}^{\frac{1}{4}}$ Sec. 14, T9N, R3E
1 1 1 1 1 1 1 1 1 1 1 1 1 1 1 1 1 1 1	Joyce D.			401689	1975	]		388	
JOHNS ON	Gerald W.		Dennis J. Quandt, etux The First National Bank	W.Deed 401754	June 23	12:10	O_PM	288	
JOHNSEN	Constance J. Juan	Wilbur L	& Trust Company of Baraboo		June 26	_3:27	PM	107	Lot 13 Blk. 11 Moore and Drown's Add. City Bare $S_{\overline{2}}^{1}SE_{\overline{4}}^{1}$ Sec. 34, T9N, R4E; $NW_{\overline{4}}^{1}NE_{\overline{4}}^{1}$ ; $NE_{\overline{4}}^{1}NW_{\overline{4}}^{1}$ ; & $NW_{\overline{4}}^{1}$
JOHNSON	Ju <b>a</b> n Albert L.	a l des des des les es des des des des des des des de la constitue de la const	Albert L. Johnson	W. Deed	1975 July 23	2:25	PM	349 288	NW <sup>1</sup> w/except. Sec. 3; NE <sup>1</sup> NW <sup>1</sup> Sec. 2, T8N, R4E
JOHNSON	Evelyn E.		Wisconsin Finance Corpora	402567 ion Mortgag	1975 • Aug. 14	2:20	PM	288 664	Pt: Lot 19 Sunrise Shore Tn. Merrimac
JOHNSON		Margo J. Roger W.	The Reedsburg Bank .	403147	1975	8:30	1	289 352	Pt. $SW_{+}^{1}SE_{+}^{1}$ , Sec. 32-12-3, now known as Assessor's Lot 26, Village of Lime Ridge.
	*	And the final facilities of the control generalization in the final facilities and the control generalization in the final facilities and the control generalization in the final facilities and the control generalization in the final facilities and the control generalization in the final facilities and the control generalization in the final facilities and the control generalization in the final facilities and the control generalization in the control g	Western Federal Savings	Mortgage 403446	1975			289	
JOHNSON, Etal	Gene R. Betty B.		nd Loan Association	Mortgage 403766	Oct. 3		1	290	Pt: Lots 4 & 3 Blk 9 Titus Add. City Reedsburg
JOHNSON	Edward W.	N man remains or all approximately to the deliber the des draws managements and	The Reedsburg Bank	403766 Cons. R.E. Sec. Agmt. 403933	0ct. 21 1975	8:30	AM.	147 391	Pt: $NW_{4}^{1}NW_{4}^{1}$ Sec. 36, Tl2N, R6E, City Baraboo
JOHNSON, Estate	Kenneth K.	anna magamaganan magana manahabar o n man / o n s sanganan .	Margaret J. Johnson	Abr.Fin.Jdg	. Oct. 30	8:30	MA	118	Lot 5 Third Unit of Dells Manor Tn. Delton
JOHNSON	June JJohn_A.	MERILIANIAN ANTINONIAN ANTINONIAN ANTINONIAN ANTINONIAN ANTINONIAN ANTINONIAN ANTINONIAN ANTINONIAN ANTINONIAN	David W. Pudlo, etux	404044 WDeed_	1975 Nov. 4	10:10	AM	192	Lots 8 & 9 Blk 15 Vil. Prairie du Sac Orig, Pla being Pt: NW#NE4 Sec. 1-9-6
JOHNSEN	Constance J	. Wilbur L.	•	404312 11 of Sale	1975 Nov. 18			391 341	All household goods and furnishings, furniture appliances, etc at 614 Second Ave. Baraboo-
ATT A STATE OF THE	About a record of the first of the second of			404313	1975			391	Volume 387 of Deeds on page 691. Lot 12 Blk 11
JOHNSEN	Constance Barbara J.	-	Barbara Kreul tate of Wisconsin Depart-	Q.C.Deed 404503	Nov. 18			291	Moore and Drown's Add. City Baraboo
JOHNSON	George L.	PROCESSOR AND ADDRESS AND PROPERTY AND ADDRESS AND ADD	ment of Veterans Affairs Baraboo Federal Savings	Mortgage 77896	Nov. 28	2:00	PM	.,	Land in Titus Add. City Reedsburg - See Record Furn., fixtures & equipment located at debtor's
JOHNSON, Etal	Jerrold F.	Patricia A.	and Loan Association	Fin.St.	Dec. 22	3:20	PM	FILED	premises in William Sec.22, T13N, R6E, etc. See re
JOHNSON	Esbert W.	Ruby K.	John I. Marvell, etux	404895 W.Deed		11.:37	AM	392 23	Pt. NE Swiz, Sec. 35-11-7, Town of Merrimac.
JOHNSON, etal	Jerrold F.	Patricia A.	Baraboo Federal Savings and Loan Association	404901 Mortgage	1975 Dec. 22			_291 _408	Pt. Nw4Nw4, Sec. 22-13-6, etc.
•				405186	1976			291	t de mar a companya de la companya del companya de la companya del companya de la
JOHNS ON	Edward	Frances M.	Bank of Prairie du Sac United States of America	Sec.Agmt. 405200	1976	10:00		631 291	Lot 39 1st add. Ferry Point Park, Village Merr
JOHNSON	Kathleen M	. Laurens S.	Farmers Home Administrati United States of America	n Mortgage 405515	Jan. 8	4:10 	PM	633	Lot12 Blk 25 Turner & Grubb's Add. Vil. Sauk Ci
JOHNSON	Kathleen M	. Laurens S.	Farmers Home Administration	Mortgage	Jan. 28_	2:01	_PM	330	Lot 12 Blk 25 Turner & Grubb's Add. Vil. Sauk C
JOHNSON	Dorothea I. Archie A.	N 80 F F B B B BORDON BOOK	State of Wisconsin(Depart- ment of Natural Resources)	405625 Q.C.Deed	1976 Feb. 4	8:30	AM	100 491	SENW $\frac{1}{4}$ ; SW $\frac{1}{4}$ NE $\frac{1}{4}$ Sec. 18, Tlln, R7E
JOHNSON	David N.		John A. Hoppe	406363 Mortgage	1976 Mar. 29	10:3	O AM	101	Lot 20 John Hoppe Sub. City Baraboo
and discontinuous and advantagement of the state of the s	Kathleen		Lawrence L. Selje, etux	406638	1976 Apr. 13		1	102	Pt: NW NW Sec. 33, Tl2N, R7E, Tn. Greenfield
JOHNSON	Dennis T.		Baraboo Federal Savings	406938	1976			102	Tl2N, R6E)
JOHNSON	David N.		and Loan Association First Wis.National Bank of	Mortgage	Apr. 27	9:33	AM E	475	Lot 20 John Hoppe Sub. City Baraboo ( $SE_{4}^{1}SW_{4}^{1}$ Se All debtor's fixt. equip., owned or acquired, e
JOHNSON	David N.		Madison	Fin.St.	1976 Apr. 30	9:45	AM	FILED	Pt:Lot 1, Cert. Surv. #295, Vol. 2, Cert. Sur., p. 295.
JOHNSON	David N.		First Wisconsin National Bank_of Madison	407026 Mortgage	1976 Apr. 30	9:45	AM		Pt. Lot 1 Cert. Surv. 295 Vol. 2 Cert. Surv. P.
JOHNSON, Est.		Mildred	Glen P. Johnson	407589 Cert. Term.	1976 May 2	5 9:40	AA C	10: 1 494	Pt: Lot 12 Blk. 16 City Baraboo form. Adams
e .		Malanie A.	Employee Transfer Corpora	407842	1976	1		103	Lot 22 & Pt: Lot 1 Yellow Thunder Valley
JOHNSON		Lonnie R.		408089	1976			104	
	Frederick J.	Mary A.	Lester F. Johnson, etal	Mortgage 408134	June 17 1976	l		104	Pt. Frac. lot_3, Sec34-13-7.
JOHNSON	Ellen A.	Lloyd A.	Bank of Spring Green	Mortgage 408483	June 21	8:30	AM		Lots 7 & 8 Blk 3 Post & Hoxie's Add. Vil.Spring
JOHNSON	Edward W.		First Wisconsin National Bank of Madison	Mortgage	1976 July 6	10:15	AM	-799	Pt: NW NW Sec. 36, Tl2N, R6E, City Baraboo du Se
JOHNSON	JoAnne A.	Steven J.	State of Wisconsin Department of Veterans Affairs	409375 Mortgage	1976	10:0	1	106	Pt: $SE_{\mu}^{1}NE_{\mu}^{1}$ & $SW_{\mu}^{1}NE_{\mu}^{1}$ Sec. 30, Tion, R6E, Tn. Prairies
ANDRES COSTS AND 1 11 1 2 7 10 2 10 10 10 10 10 10 10 10 10 10 10 10 10				410010	1976			107	Green  Lot 10 & $S_2^1$ Lot 11 Blk 2 Orig. Plat Vil. Spring
JOHNSON	Barbara J. Dorothy A.	Richard L.	Bank of Spring Green	Mortgage 410231	Sep. 16 1976		1	107	
JOHNSON	Calvin J.		Farmers & Merchants Bank	Assign.L.C. 410930	Sep. 27	10:00	AM	434 108	Assigns Volume 380 of Deeds on page 694 Lot 28 Chickadee Add. to Lake Redstone Sub.
JOHNSON	Doug		Stephen L. Mate, etux	Rel. Deed		8:30	I AM		Reel 100 Image 82

Miller Company | Milwaukee, Wisconsin

DOCATE NAME BY REFERENCE TO KEYTABLE IN FRONT OF THIS SECTION.

G	RANTOR		GRANTEE	1. NO. OF INSTRUMENT	l <del></del>	OF R	ECEPTIO		1. BOOK	DESCRIPTION OF LANDS
SURNAME	GIVEN NAMES A TO K	GIVEN NAMES L TO Z	GRANTEE	2. KIND OF INSTRUMENT	MONIA	DAY	HOUR	PART OF DAY	2. PAGE	DESCRIPTION OF LANDS
XMMXMX	XXXXXXXXX	CXXXXXXXXXXXXXXXXXXXXXXXXXXXXXXXXXXXXX	XWXWXXXXWWXWXXXXWXWX VWWXYYWXXXXXXXXXXXX	A Commence of the commence of	XXXXX	XXXX	<u>**</u> ***	¢ <b>Χί</b> κέχ		xrxxxneaswaxxssxxxxxnyxrxeyxxnxxmexxxmexx
MNNSMXXXXXXX	XXXXXXXXXXXXXXXXXXXXXXXXXXXXXXXXXXXXXXX	XXXXXXXXXXXXXXXXXXXXXXXXXXXXXXXXXXXXXX	XHAXXWAKXAXXXXXXXXXXXXXXXXXXXXXXXXXXXXXX	XXXXXXXXXXXXXXXXXXXXXXXXXXXXXXXXXXXXXXX	XXXXX	XX28	X <b>XXX</b> Ø	XXXX		rxxxnn4nn4xxexxxxxxxxxxxxxxxxxxxxxxxxxxx
JOHNSON	Frances M.		Edward A. Johnson	411016 Q.C.Deed	1976 Nov.	_3_	11:25	AM	108 630	Lot 39 Ferry Point Sub. Town of Merrimac.
JOHNSON	Esbert W.	Ruby K,	The Baraboo National Ban	U	197 Nov.	6 <b>1</b> 9	9:10	AM		Pt: WINE Sec. 2, TllN, R6E, City Baraboo
JOHNSON	and the first of the second second second second second second second second second second second second second	Nora Marion	Robert G. Condon, etux	411563 W. Deed	1976		10:00		109 522	$W_2^1SE_{\mu}^1$ Sec. 25, Tl2N, R3E
JOHNSON, Etal	James Davi	a	Bank of Spring Green	411582 Mortgage	1976 Dec		3:30	PM	109 549	Pt: SWLSWL Sec. 6, T8N, R4E
OHNSTON	Bonnie A.	LaMonte N.	First Federal Savings and Loan Association of Ma	411787	1976	***************************************		4 1000 1000 100 100	109	Pt: $SW_{\mu}^{1}SE_{\mu}^{1}$ Sec. 12, T8N, R3E
JOHNSON, Est.	Betty B.		Edward W. Johnson,	411789 Cert. Term.	1976				109	Pt: NW L Sec. 36, Tl2N, R6E, City Baraboo
autor con la ju a y y de got - y raig 🥊 resons moy je sustantisti nemodelistatisti entropolistatisti entropolis	Annian transfer for the second		James A. Wright, etux	411843 Per.Rep.De	197	6			109 916	
JOHNSON, Est, by Per		. w.•		412107 W. Deed	197	6		1	110	A CONTROL OF THE PROPERTY OF T
JOHNSON	Helen V.		Gerald B. Johnson	412113	Dec.	6			110	SW4SW4 Sec. 1; W2NW4 Sec. 12, T12N, R6E w/except
OHNSON	Ellen_A	Lloyd A.	Jerry L. Johnson, etux Spring Green Development	Land Contr 412414	197	7	8:30		110	
OHNSON	Herbert F.		Inc.	Assign. 412466	Jan. 1977			,	768 110	
OHNSON	Dennis T.	Lena E.	Thomas J. Johnson	Mortgage 412504	Jan.	18	4:20	PM	835 110	The state of the s
OHNSON, Etal	Anita E.	Verner H.	The Village of Merrimac United States of America	Esmt. 412533	Jan. 197	20	1:20	PM	886	Land in Sec. 1, TlON, R7E. Vol. 306 Deeds on Page 132 Pt: Lot 1 Cert. Surv. 295 Vol. 2 Cert. Surv. Page
OHNSON	David N.	Viola K.	Farmers Home Administratio		Jan. 1977	21	1:05	PM		295 in $NW_{\overline{\mu}}^{1}NE_{\overline{\mu}}^{1}$ Sec. 36-12-6, City Baraboo
JOHNSON	· · · · · · · · · · · · · · · · · · ·	Lewis J.	The Reedsburg Bank	Mortgage	Feb.	9	8:30	AM	426	Land in the Village of North Freedom - See Record
JOHNSON	Evelyn_E		Wisconsin Finance Corporat	412975 on Mortgag	197 e Feb.	17	9:20	AM	600	Pt: Lot 19 Sunrise Shore Tn. Merrimac
JOHNSON	Donald G.	Sharon A.	First Wisconsin National Bank of Madison	413086 Mortgage		25	8;30_	AM	757	Pt: Lot 8 all Lot 9 Blk 1 Vil. Prairie du Sac Jacobs Sub.; Pt:Lot 1 Blk 6 Orig. Plat Vil. Prairie du Sac
johnson	Kathleen K. Dennis T.		The Baraboo National Bank	413214 Mortgage	197 Mar.	7	2:30		114 114	$W_{2}^{\frac{1}{2}}NE_{4}^{\frac{1}{2}}$ Sec. 32, T12N, R7E; Pt: $NE_{4}^{\frac{1}{2}}NW_{4}^{\frac{1}{2}}$ Sec. 32-12-7
OHNSON, Etal	au + management	William E.	Thorp Finance Corporatio	414900	1977 May	23	1:10		114 798	$SW_{\mu}^{1}NW_{\mu}^{1}$ Sec. 33, T13N, R6E. Pt: $NW_{\mu}^{1}NW_{\mu}^{1}$ Sec. 33, T13N, R6E, Tn. Delton
OHNSON, Etal	Jerrold F.	Patricia A.	Baraboo Federal Savings and Loan Association	415146 Mortgage	1977 June		1:37		115	$NW_{\frac{1}{4}}NW_{\frac{1}{4}}^{\frac{1}{4}}$ Sec. 22-13-6, etc.
OHNSON, Etal	Dennis	,	Delphine Selje, Etal	415147 Agmt.	1977 June	1	1:40	i	115	Pt: $NW_{+}^{1}NW_{+}^{1}$ & $SW_{+}^{1}NW_{+}^{1}$ Sec. 33, & $SW_{+}^{1}SW_{+}^{1}$ Sec. 28, T12N, R7E, Tn. Greenfield. Pt: $NW_{+}^{1}NW_{+}^{1}$ Sec. 33-12-7
JOHNSEN, etal		William S.	State of Wisconsin, Dept. of Veterans Affairs	415476	1977		8:00		115	Pt. SE <sup>1</sup> <sub>4</sub> SW <sup>1</sup> <sub>4</sub> , Sec. 29-12-6.
,	Joan V.	Transmittent N.	State Bank of Cazenovia	415681 Mortgage	June 197 June	7		AM AM	116 114	Lot 52 Chickadee Add. Lake Redstone Sub.
JOHNSON	Eugene E. Ida E. Elmer G.	1 c 2000 recommendation or since y the y y y y attended to contract the state of th		415805	1977				116	Pt: NEune Sub.  Tiln,  Pt: NEune Redstone Sub.  Tiln,  Pt: NEune Redstone Sub.
TOHNSON			D.	R.E.S.Agt. 415989	June 1977 July		3:05		116	Lot 43 Plat of Pineland Unit II in SELSEL
JOHNSON	Elmer	Mabel	Darold/Strine, etux	W. Deed 416077	1977		8:30		116	Sec. 7, T8N, R3E Pt: NW4NW4 Sec. 1, T1ON, R7E, Tn. Merrimac. Undivided
JOHNSON, Est.	trasternide/consideration/conford at cardinade and conditionation on on Acade absents	Verner H.	Lena E. Johnson The American Exchange	Cert. Term. 416073			8:35	AM	712 116	$\frac{1}{2}$ int. in Pt: $NW_{\mu}^{1}NW_{\mu}^{1}$ Sec. 1, TlON, R7E, etc.
OHNSON	John W.	Margaret H.	Bank of Madison	Mortgage 416400	July 1977		8:30	AM	705	Pt: NW <sup>1</sup> Sec. 6, T8N, R <sup>1</sup> E, Tn. Spring Green Blk. 3
JOHNSON,	Ellen_A	Lloyd A.	Jerry L. Johnson, etux.	W. Deed 416401	July 1977	20	8:30	AM	117 240 117	Iots 7 & 8/Post & Hoxie's Add. Vil. Spring Green. Blk. 3
JOHNSON	Jerry L.	Sherry	Bank of Spring Green	Mortgage	July	20	8:30	AM	241 117	Lots 7 & 8/Post & Hoxie's Add. Vil. Spring Green
JOHNSON	John M.	Linda H.	Bevra P. Cole	416457 W.Deed		21_	2:32	PM_	312	Lots 3 & 4 Vernon Albert's Add. City Baraboo.
JOHNSON	Josephine F	Nelson B.	John H. Gerber, etux .	416743 W.Deed	1977 Aug.	2	9:55	АM	117 781	Lot 36 Chickadee Add. Lake Redstone Sub.,etc.
JOHNSON,	Dennis	en and protokes amountains and applications and a con- con-	Commodity Credit Corp. Sauk County ASCS	91058 Fin. St.		15	2:40	PM	FILED	Bin, etc. on $SW_{\overline{\mu}}^{1}NE_{\overline{\mu}}^{1}$ Sec. 32, T.N7E Tn. Greenfield
TOHNSON ( ) ( ) ( ) ( )		Morten R.	Elaine Dorothy Davis	417315 Pr.Atty.	1977 Aug. 1977	25	8:30	AM	118 607	Power of Attorney - See Record
OHNSON	Gladys		Elaime Dorothy Davis .	417316 Pr.At <b>t</b> y	1977 Aug.	25	8:30	AM	118	Power of Attorney - See Record
JOHNSON	Elsie C. Alton B.		Joseph Lawrence, etux	418114	1977 Sep		***************************************			Lots 1 and 12 and Pt: Lots 2 & 11 Block 5 George Sanford's Add. Vil. LaValle
JOHNSON, By Atty in		Morten R.	James L. Brancel, etux	W. Deed 418162 W. Deed	197 Sep	7	, .		119	Lots 1,2,3,4,17,18 and 19 Block 5 Kingsley's Sub. Vil. Lake Delton
The second control of the second seco		Morten	James L. Brancel, etux	418163 W.C.Deed	1977				119	N <sup>1</sup> / <sub>2</sub> vacated Deer Trail adjacent to Lots 17 and
JOHNSON, By Atty in	,	110t. cett	Tomah Savings and	418259	1977				120	18 and 19 Blk 5 Kingsley's Sub. Vil. Lake Delton Lot 19 & W2 lot 18 Lower Dells Village Sub.
OHNSON .	Judith A.		Loan Association	Mortgage 418565	Sep. 1977 Oct.	30_	10:00	AM	73 120 501	Lake Delton now City of Wisconsin Dells. Pt: $NW_{\overline{\mu}}^{1}SW_{\overline{\mu}}^{1}$ Sec. 24; Pt: $NE_{\overline{\mu}}^{1}SE_{\overline{\mu}}^{1}$ Sec. 23; $SE_{\overline{\mu}}^{1}SE_{\overline{\mu}}^{1}$
JOHNSON		Virginia W.	Russell E. Greenwood, etux	W. Deed 418582	1977				120	Sec. 23, Tl2N, R7E, etc.
OHNSTON		Melvin K.	Farmers & Merchants Bank	R.E.Sec.Agt 419008	1977		8:30		519 121	SZSW4, Sec. 8-11-3, etc. Pt. lot 8, lot 9 Blk. 1 Replat W.H. Jacob's Sub. Vill.
OHNSON	Donald G. Grace E.	Sharon	Farmers & Citizens Bank	Mortgage 419081	Oct.	31	2:40	PM	200	Prairie du Sac. Pt. lot 1 Blk. 6 Orig. Plat Vill. Prairie
JOHNSON	Jacob Joan V.		Henry J. Schwartz, etux	Deed Agmt. 419179	Nov.		8:30	AM	121	Lot 37 First Add. Lazy Acres Sub. Tn. Merrimac
JOHNSON.	Eugene E.		Harold E. Collies, etux	W. Deed 419621	Nov.	1	2:00	PM		Lot 52 Chickadee Add. Lake Redstone Sub.
JOHNSON, Etal		William E.	Thorp Finance Corp.	Mortgage	Nov.		1:05_		-96	$SW_{\downarrow}^{1}NW_{\downarrow}^{1}$ & Pt: $NW_{\downarrow}^{1}NW_{\downarrow}^{1}$ Sec. 33, Tl3N, R6E
OHNSON, Etal	Edward	MARION CHARLES W. FO	Richard D. Sereg, etux	419829 W. Deed 419831	1977 Dec. 1977	6	2:27	PM	122 410 122	Pt: Gov. Lot 6 Sec. 17, TION, R7E, Tn. Merrimac, etc.
JOHNSON, Etal	Edward A.		Richard D. Sereg, etal	Esmt. Agt.	Dec.		2:27	PM		Lots 40 & 41 Summer Oak Coves Tn. Merrimac, etc.

LOCATE	NAME I	BY F	REFERENCE	то	KEYTABLE	IN	FRONT	OF	THIS	SECTION.

SURNAME .	A 11. Part	CIVET	GRANTEE	1. NO. OF INSTRUMENT 2. KIND OF INSTRUMENT		1	ECEPTIC	<del>,</del>	1. BOOK	DESCRIPTION OF LANDS
	GIVEN NAMES A TO K	GIVEN NAMES L TO Z		2. KIND OF INSTRUMENT	MONTH	DAY	HOUR	PART OF DAY	2. PAGE	
OHNSON	Gordon L.	Lillian V.	Vernon Electric Cooperative		1977 Dec.	16	8:30	AM	122 684	Pt. EZNWINEI, Sec. 32-13-2.
JOHNSTON, Incomp.	Harold C.		Robert Breininger	420750 Ltrs.Gdnshp		25	9:30	AM	123 779	Letters of Guardianship - See Record
OHNSON	David N	•	Bobby L. Gill, etux .	_420921 W. Deed	1978 Feb.	2	8:30	AM	124 88	Lot 20 John Hoppe Sub. City Baraboo
uvalaatija, min ministratuuri. 1972. 👊 as it a ahtuvatuskiis siinkiistra voonvoonvoonvat ahtuvat valtastiistoonvatii 👈	Barbara J.	, and a second the mercanic at the minimal definition of the minimal d	Knutson Mortgage and Financial Corporation	420924	197	8	8:30	1	124 94	
	George Ludwig			Mortgage 421060	Feb.	4		1	124	Pt: NWHWH Sec. 33, Tl3N, R6E.
JOHNSON, Etal	-	W. E.	Bank of Middleton	R.E.S.Agt. 421082	Feb. 1978	<u> </u> 9	2:42	PM	284 124	Pt: SWHNWH Sec. 33, T13N, R6E Pt: Lot 8 and all Lot 9 Blk 1 Replat of W.H. Ja
OHNSON	Donald G.	Sharon A.	Farmers & Citizens Bank	C.R.E.S.Ag	. Feb	10	2:45	PM		Sub. Vil. Prairie du Sac
JOHNSON	Donald G.	Sharon A.	Farmers & Citizens Bank	421003 Mortgage 421556	1978 Feb 1978	10	2:45	PM	309 125	Pt: Lot 1 Blk 6 Orig. Plat Vil. Prairie du Sac
OHNSTON, Deceased		Leona	Leona Johnston, Deceased	Death Cert	. Mar	6	8:30	AM	101	Death Certificated - See Record
OHNSTON, Est.	Clem		Robert E. Breininger,	421557 Dom.Ltrs.	1978 Mar.	6	8:30	AM	125 103	Domiciliary Letters- See Record
OHNSTON, By Gdn.	Hārold C.		Clem Johnston	421558 Satn.	1978 Mar.	, 6	8:30	O A		Volume 151 of Mortgages on page 517 Volume 131 of Mortgages on pge. 118
OHNSTON, Est.	Clem		Russell D. Hineman, etal		197 e ed _Ma	8				W <sup>1</sup> 2SE <sup>1</sup> 4 Sec. 30, Tl2N, R3E
OHNSON	Mrs. Grace A.	(minutes and sub-	Adina W. Chappell	422141 Pr.Atty.	1978		11:00		125	Power of Attorney - See Record
	Barbara J.		The second secon	422161	197	ŧ8 <sup>™</sup>	7.07 00 0000000	[ " ]	125	•
JOHNSON	George L.	Susan A.	Dean M. Hinze, etux Western Federal Savings	W. Deed 422526	Apr.		8:40	AM	126	Land in Blk 1 Titus' Add. City Reedsburg - See
JOHNSON		Michael A.	and Loan Association	Mortgage 423189	Apr.	17	10:30	ма р		Pt: $NE_{+}^{1}SW_{+}^{1}$ Sec. 22, Tl3N, R5E, Tn. Dellona
JOHNSON	Dennis		Gavin Bros, Inc.	Land Contr	May	12 1	11:10	MA	657	Pt: $W_{2}^{1}NE_{4}^{1}$ Sec. 31, T12N, R5E.SE $_{4}^{1}SE_{4}^{1}$ Sec. 30-12-5
JOHNSON	Gene R.		Western Federal Savings and Loan Association	423243 Mortgage	1978 May		9:35	MA E	127 724	Lot 52 Huntington Park Add. City Reedsburg being Pt: NW14 Sec. 11-12-4
			Western Federal Savings	423244	1978				127	Lot 51 Huntington Park Add. City Reedsburg
OHNSON	Gene R.	ALLEGER MICHIGAN MICHIGAN MICHIGAN AND AN AND A MICHIGAN PROPERTY.	and Loan Association	Mortgage 423400	May 1978				725 128	being Pt: NW <sup>1</sup> Sec. 11-2-4
OHNSON	Gerald R.	Marion H.	Lowell A. Follendorf	W. Deed 423573	May 1978	23	8:00	MA	11 128	Lot 23 & Pt: Lot 24 Hyer's Add. City Baraboo Lot 1 Cert, Survey No. 732 rec. Vol. 3, page 73
OHNSON	Herbert V.		Darwin_EWilson,_etux	W.Deed 424200	May	30	8:30	AM.	293	loc. NEHNWH, Sec. 4-8-3 Town Spring Green.
OHNSON, Est.		Lena Ellen	Ellyn Lorene Fulford, etal	424200 Fin.Jdgmt 424317	1978 June 197	21	9:30	AM	129 328 129	Pt; $NW_{\overline{L}}^{\frac{1}{2}}NW_{\overline{L}}^{\frac{1}{2}}$ Sec. 1, TlON, R7E, Tn. Merrimac. Und ed $\frac{1}{2}$ int. in: Pt: $NW_{\overline{L}}^{\frac{1}{2}}NW_{\overline{L}}^{\frac{1}{2}}$ Sec. 1, TlON, R7E
JOHNSEN	Constance J.	Wilbur L.	The Baraboo National Bank	Mortgage	June		2:35	PM	486	Lot 13 Blk 11 Moore & Drown's Add. City Baraboo
JOHNSTON, Est.	James Raymon	đ.	Henry Johnston, etal	424969 Fin.Jdgmt			3:10	PM		Pt: $NE_{\frac{1}{4}}^{1}NE_{\frac{1}{4}}^{1}$ Sec. 5, Tll, R3E
OHNSTON	Kay H. David K.	Nora V.	Wallace Nehls, Jr., etux	425747 W. Deed	1978 Aug.	22	9:3	D_AM		Pt: Gov. Lot 4 Sec. 18, T8N, R3E, Tn. Spring Gr
OHNSON		Marion S.	David Samuel Johnson	425778 W. Deed	Aug.	23	9:30	MA	131 630	Pt: NW LSW LSW Sec. 11, T12N, R4E being Assessor's Lot 216 City Reedsburg
TOHNSON	Georgia David Samuel		Farmers and Merchants Bank	425779 Mortgage	Same and the same	23	9:30	AM		Pt: NW4SW4 Sec. 11, Tl2N, R4E being Assessor's Lot 216 City Reedsburg
OHNSON	Gary D.	Susan M.	Bank of Spring Green	425903 Mortgage	197 Aug	8 • 29	8:30	MA	131 806	Pt: Lots 5 & 4 Blk 26 Vil. Spring Green
OHNSON, Etal	Donald G.		LeRoy Lamberty, etal	426104 Lease		6	8:30	AM	132 207	Lot 2 Assessor's Plat 1 Vil. Sauk City
OHNSON, Etal	Donald G.	Sharon A.	Farmers & Citizens Bank	426208 Sub.Agmt.	1978 sep	1	1:50	1	132	Reell21 Image 200. Reel 111 Image 757. Pt: Lot & Lot 9 Blk 1 Replat of W.H.Jacob's Sub. Prairied
and and the second seco	Katherine M.	THE RESIDENCE OF THE PROPERTY		426501	1978			"	132	
JOHNSON	Herbert G.	Hendles une manufaltellebestripperte à transferonspronterrefranchies e em ause.	David J. Juve	Land Cont. 426562	1978	,	_ 2 <b>:</b> 30		762 132	Lot 4 Ferry Point Park Vill. Merrimac.
OHNSON, Estate	Dorothea I.		Archie A. Johnson	Fin.Jdgmt. 426672	Sép. 1978	22	11:30	MA		N <sup>1</sup> / <sub>2</sub> lot 1 Blk. 31 City Baraboo form. Adams.
OHNSON, Estate	Cora L.	Makes to finding to the first to the first the second to the first to		.Fin.Jdgmt.	Sep.	27	2:00	PM	133 44	Pt. $SE_{ij}^{1}NE_{ij}^{1}$ , Sec. 13-12-6 Town Fairfield.
JOHNSTON	Bonnie A.	LaMonte N.	First Federal Savings and Loan Association	426903 Mortgage	1978 Oct.	9	9;30	AM	133 365	Pt: $SW_{4}^{\frac{1}{4}}SE_{4}^{\frac{1}{4}}$ Sec. 12, T&N, R3E
,	444 <b>0</b>	Viola K.	The Reedsburg Bank	427149 Mortgage	II "1	I ' I	8:30	[ ]	122	Pt: Lot 1 Draper's 2nd Add. Vil. North Freedom
OHNSON	And the second s	Lewis J.		427299	1978				134	Lot 2 Certified Survey No. 794, rec. Vol. 4, p
JOHNSON	John M.	Linda H.	The Baraboo National Bank	Mortgage 427379	_0ct.		2:25		_134	794 loc. NE载SW载, Sec. 26-12-6 Town Baraboo.
TOHNSON	Donald G.	Sharon A.	Vernon A. Bertrand	W.Deed 427381	0ct. 1978		2:12	PM_		Pt. lot 1 Blk. 6 Orig. Plat Vill. Prairie du Se Pt. lot 1 Blk. 6 Orig. Plat& pt. lot 8 & lot 9
JOHNSON	Donald G.	. AMERICANO I SANDO TRADOS AND AND THE ORDERS AND AND AND AND AND AND AND AND AND AND	Donald G. Johnson Commodity Credit Corp.	Affidavit 101169	0ct.	30		1 [	154	Replat W.H.Jacob's Sub. all Vill. Prairie du Se
TOHNSON	Dennis Kathleen K.	W. J. M. J. Ballin III A SECONDALISMON MICHAEL STOCKHOOM AND MALE S	Sauk County ASCS	Fin. St. 428366	Nov.		10:15	AM		Bin, etc. Switch Sec. 32, Tizn, Kit, In. Greeni
OHNSON	Dennis T.	and the second s	Cedar View Farms, Inc.	W. Deed 428367	Dec.	7	2:00	PM	786	
OHNSON	C Dennis T. Kathleen	MACHIMENTANIAN MACHINE FORMS AND STREET OF THE STREET OF THE AND AND STREET	Cedar View Farms, Inc.	Q.C.Deed	Dec.		2:00	PM	135 787	Pt: $SW_{\mu}^{1}SW_{\mu}^{1}$ Sec. 28, Tl2N, R7E, Tn. Greenfield,
OHNSON	Dennis		Cedar View Farms, Inc.	428368 Assign.L.C.	1978 Dec.	7_	2:00	PM	135 788	Volume 384 of Deeds on page 731
OHNSON	Kolleen Andrew A.	,	LaValle Telephone Cooperati	429172 ve Esmt.	1979 Jan.	17	8:30	AM	137 159	Land in Sec. 27, Tl3N, R3E
	Esbert W.	Ruby K.	The Baraboo National Bank	429327 R.E.Sec.Agt	1979 Jan.		3:15		137 390	Pt. $SW_{\frac{1}{4}}^{\frac{1}{4}}NE_{\frac{1}{4}}^{\frac{1}{4}}$ , Sec. 2-11-6 City of Baraboo.
OHNSON	. , , , , , , , , , , , , , , , , , , ,		Dennis T. Johnson	429409 Satn.	1979		8:30	1		Reel 110 Image 835.
OHNSON				429410 W. Deed	1979		8:30	1 1	1 137	$SE_{ij}^{1}SE_{ij}^{1}$ Sec. 30, T12N, R5E & Pt: $W_{2}^{1}NE_{ij}^{1}$ Sec. 31, T12N, F
OHNSON	Dennis		Peter W. Kalb	M THEFT	II (C) (III - )			1	, ,, , <del></del> -	IDDITORY DECEMBER 10 TELEPRENT IN COLUMN TO THE PROPERTY OF TH
OHNSON, Etal	Dennis	The second of th	Peter W. Kalb	429999	1979	<b>∮</b> ∣			1	
OHNSON	Jerrold F. Joy L. John F.	Patricia A	JFM Enterprises, etal Western Federal Sayings and Loan Association			5	3:50 10:0	PM	1 40 138	Pt:NW\(\frac{1}{4}\)NW\(\frac{1}{4}\) Sec. 22-13-6.  12.  Lot 41 Warren Park Add. City Baraboo (SW\(\frac{1}{4}\)NW\(\frac{1}

H.C.Miller Company

LOCATE NAME BY REFERENCE TO KEYTABLE IN FRONT OF THIS SECTION

	C	CIVEN NOTE	GRANTEE	1. NO. OF INSTRUMENT 2. KIND OF INSTRUMENT	I	1		PART	1. BOOK	DESCRIPTION OF LANDS
SURNAME	GIVEN NAMES A TO K	GIVEN NAMES L TO Z			MUNIA	DAY	HOUR	PART OF DAY	2. PAGE	
JOHNSEN	Debra	William S.	State of Wisconsin Depart- ment of Veterans Affairs	430207 Mortgage	1979 Mar.	16	4:10	PM	138 736	Pt: SE <sup>1</sup> uSW <sup>1</sup> u & SW <sup>1</sup> uSW <sup>1</sup> u Sec. 29, Tl2N, R6E, Tn. Bara
en congressioner ner mer av av en mer a men enge er heldfordelikk tilde ellef derhelde bilderske film	4	WILLIAM D.	AND COMMISSION AND REPORT OF THE PROPERTY OF T	430282	1979			' '	138 835	Vol. 355 on page 302. Reel 135 Im. 786. W2NE4 Sec. 32, Tl2N, R7E, etc.
JOHNSON	Dennis T.	-	Dennis T. Johnson, etal	Affidavit 430631	Már. 1979		1:50	PM	835	Sec. 32, Tl2N, R7E, etc.
JOHNSON, Etal	Jerrold F.	Patricia A.	JPM Enterprises, etal	Amend.Decl.	Apr.		4:10	PM	69	Amend. Decl. Cov. & Restr. Bayridge Condominium
JOHNSON, etal	Juan Albert L.		Wis. Dept. of Agriculture, Trade & Consumer Prot., et	al Farm.Pres	1979 .Apr.	13	8:30	AM	139 541	Saset, Sec. 34-9-4; Pt. NWTNWT, Sec. 3; NETNWT Sec. 2-8-4. Pt. EaswT, NWTSET, Pt. NETSET, 34-
OHNSON	Blanche A.	LeRoy L.	Charles R. Alt	430797 W. Deed	1979 Apr	j	2:35		139 588	Lot 1 Blk 3 Orig. Plat Vil. Sauk City
	Dianette A.	Ecnoy 11.	Johnson	431238	1979				140	
JOHNSON	Edward	2	Contracting and Builder	Affidavit:431239	May 1979	3	11:40	AM	288 140	Affidavit - See Record.
JOHNSON, etal	Edward		Gerald A. Young, etux	W.Deed_	May 1979		11:40	AM	289 140	Lot 41 Summer Oak Coves Town Merrimac.
JOHNSON, etal	John W.	* ************************************	Bank of Spring Green	431371 Mortgage	May	_9_	.8:30	AM	491	W1 lots 7,8,9 Blk. 8 Vill. Spring Green.
JOHNSON,_etal	Jerrold F.	Patricia A.	Baraboo Federal Savings and Loan Association	431624 Mortgage	1979 May	18 l	11:15	AM	140 840	Pt. $NW_{\frac{1}{4}}NW_{\frac{1}{4}}$ , Sec. 22-13-6, etc.
·	, '			431853	1979				141	Unit 1 Bayridge Condominiums loc. Cert. Survey
JOHNSON, etal	Jerrold F.	Patricia A.	Thomas L. Speranza, etux Virginia Uphoff	W.Deed 431933	May 1979	29_	12:07	PM_	_ <u>311</u> 141	pt. $NW_{\frac{1}{4}}^{\frac{1}{4}}NW_{\frac{1}{4}}^{\frac{1}{4}}$ , Sec. 22-13-6 Town Delton.
JOHNSON	Arlyn G.	Melvin_C.	Enterprises, Inc.	Lease 432127	June 1979	그.	.8:30	AM.	433 141	Pt. $NE_{\mu}^{\frac{1}{2}}SW_{\mu}^{\frac{1}{4}}$ & $SE_{\mu}^{\frac{1}{2}}SW_{\mu}^{\frac{1}{4}}$ , Sec. 9-13-6. Loc. Cert. Survey No. 875, pt. $NW_{\mu}^{\frac{1}{4}}NW_{\mu}^{\frac{1}{4}}$ , Sec. 22-
JOHNSON, etal	Jerrold F.	Patricia A.	Donald L. Haasl, etux	Land Cont.	June	_8_	3:30	PM	714	Unit 4 Bayridge Condominiums. Town Delton,
JOHNSON, etal	Jerrold F.	Patricia A.	Herbert G. Heneman III et	432195 x Land Cont	1979 June	12	8:30	AM	141 141	Unit 3 Bayridge Condominiums loc. Cert. Survey pt. NWHNWH, Sec. 22-13-6 Town Delton.
		AND THE PARTY OF T	•	432412	1979				142	Unit 5 Bayridge Condominiums Vol. 1 Cond. Imag
JOHNSON, Etal	Jerrold F		Patrick J. Baxter, etal	W. Deed 432411	June 2		8:30		163 142	Cert. Surv. 875, etc., Tn. Delton Pt. $NW_{\frac{1}{4}}^{\frac{1}{4}}NW_{\frac{1}{4}}^{\frac{1}{4}}$ Sec. 22, Tl3N, R6E
JOHNSON, Etal	Jerrold F.	Patricia A.	JPM Enterprises, etal	W. Deed 432752	June 1979		8:30	AM	160 142	Pt. NW <sup>1</sup> <sub>4</sub> NW <sup>1</sup> <sub>4</sub> & NW <sup>1</sup> <sub>4</sub> NW <sup>1</sup> <sub>4</sub> Unit 2 Bayridge Condominiums in Cert. Surv. 875
JOHNSON, Etal	Jerrold F.		Dale D. Day, etux	Land Contr	. July	6	9:40	AM	688	in NW <sup>1</sup> <sub>4</sub> NW <sup>1</sup> <sub>4</sub> Sec. 22, Tl3N, R6E, Tn. Delton
JOHNSON	,	Viola K. Lewis J.	The Reedsburg Bank	432745 Mortgage	1979 July	6	8:30	AM	142 678	Lot 1 Draper's 2nd Add. Vil. North Freedom
TW , h w 44 as to the transfer	Gi D	1 10,125 0		433076	1979				143	Lot 52 Huntington Park Add. City Reedsburg in
JOHNSON	Gene R.		Arthur W. Stevenson, etux	W.Deed 433819	July 2	<b>4</b> 3	10:00	AM	144	NW <sup>1</sup> Sec. 11-12-4
JOHNSON	Evelyn E.		Robert G. Zalkus, etux	Land Cont.		20	3:05	PM_	516 145	Pt. lot 19 Plat Sunrise Shore Town Merrimack.
JOHNSON, Etal	John W.		Bank of Spring Green	Mortgage	Sep.	21	3:30_	AM_	662	Lot 6,Block 24, Vil. Spring Green.
JOHNSEN	Constance_J.		The Baraboo National Bank	434545 Mortgage	1979 Sep.	21	1:15	PM _	145 _666	Lot 32, Pine Acres Sub., Town of Baraboo.
OHNSON, Est.	Abner H.		Irma V. Johnson	435041 Appl.Tran.	1979 Oct.			1	146 466	Volume 339 on page 411
- · · · •				435419	1979				147	
OHNSTON .	Harriet A.	William J.	Wisconsin Finance Corp.	Mortgage 435566	Oct. 1	31.	L2:30	PM_	68 147	Pt: NE <sup>1</sup> Sec.8, TllN, R3E. Lot 65 Plat Fairway Add. Reedsburg Country Clu
JOHNSON	Deborah E.	William S.	Farmers and Merchants Bank	Mortgage	Nov.	_7	10:00	AM	288 148	loc. NWT, Sec. 7-12-5 Town Excelsior.
JOHNSON	Edward A		Kurtis Johnson, etux	436452 W Deed	1979 Dec	27	2:15	PM		Lot 5 Ferry Point Park Vil Merrimac  NW1SW1 Sec 2-10-7
	Cathy Ann			436453	1979				148	Lot 5 Ferry Point Park Vil Merrimac
JOHNSON	Kurtis Cathy Ann	and the second of the second o	Bank of Prairie du Sac	Mortgage 436454	Dec 1979		2:15		148	NW4SW4 Sec 2-10-7 Lot 5 Ferry Point Park Vil. Merrimac
JOHNSON	Kurtis L	and one one on the second or the second or the second of t	Edward A Johnson	Mortgage 436878	Dec 1080	27	2:15	PM	716	$NW_{4}^{\frac{1}{4}}SW_{4}^{\frac{1}{4}}$ Sec 2-10-7 Reel 108 Image 735
JOHNSON	Doug		Stephen L Mate, etux	Rel Mtg	1980 Jan	21	8:30	AM		Lot 28 Chickadee Add Lake Redstone Sub
JOHNSON, Etal	Carl C		Carl C Johnson etal	436912 Q C Deed	1980 Jan	23	8:30	AM	149 426	Pt NW L NW Sec 9 T13N R6E City of Wisconsin Del Cert Surv Map 350 Lot 1
JOHNSON, Etal	Ardyce Kenneth E		Carl C Johnson, etal	436914 Q C Deed	1980 Jan	23	8:30	AM	149 430	Pt NW L NW Sec 9 T13N R6E City Wisconsin Dells : Pt Lot 1 Cert Surv Map 350
				436915	1980				149	
JOHNSON , Etal	Carl C		Holidel, Inc	Q C Deed 436930	Jan 1980	23	8:30	AM	432 149	Pt $NW_{4}^{1}NW_{4}^{1}$ Sec 9 Tl3N R6E City Wisconsin Dells
JOHNSON	Ferne		J Dennis Hanger	W Deed 436936			1:15	PM.	452 149	Pt $NE_{ij}^{1}NW_{ij}^{1}$ Sec 1 Tlln R6E Pt $SE_{ij}^{1}SE_{ij}^{1}$ & $SW_{ij}^{1}SE_{ij}^{1}$ Sec 18 & $NE_{ij}^{1}$ & Gov Lot 1 &
JOHNSON, Est by Co	Per Rep. Herb	ert F	Growth Realty Companies et		Jan 2	24	8:00	AM	485	Sec 19 & Gov Lot 6 Sec 20 T8N R4E In Spring Gr
JOHNSON	Mrs Grace A		Harold A Chappell, etux	#37253 W Deed	1980 Feb		11:20	AM	150 115	Lots 40 & 41 First Add Ferry Point Park
MANAGAN W MAY / W MAY M W M M M M M M M M M M M M M M M M M		Doman G	Richland Center Federal	437267	1980				150	Lot 41 Plat of Pineland Unit 2 Tn Spring Green
JOHNSON, Etal	Cathleen Ardyce	Roger S	Savings and Loan Associati	437277	1980 Feb		-common columns		150	
OHNSON, Etal	Kenneth E	***************************************	Carl C Johnson, etal	Q C Deed 437279	Feb 1		3:30	PM	144 150	Pt $NW_{\overline{4}}^{1}NW_{\overline{4}}^{1}$ Sec 9 Tl3N R6E City Wisconsin Dells
OHNSON, Etal	Carl C		Carl C Johnson, etal	ର C Deed	Feb :	13	3:30	PM	148	Pt $NW_{\frac{1}{4}}^{\frac{1}{4}}NW_{\frac{1}{4}}^{\frac{1}{4}}$ Sec 9 Tl3N R6E City Wisconsin Dells
OHNSON, Etal	Carl C		Holidel, Inc	437280 Q C Deed	1980 Feb :		3:30	PM		Pt $NW_{4}^{1}NW_{4}^{1}$ Sec 9 Tl3N R6E City Wisconsin Dells
JOHNSON	Frances M	,	Edward A Johnson	437303 Q C Deed	1980 Feb		2:45		150	Lot 5 Ferry Point Park Vil Merrimac in NW <sup>1</sup> <sub>4</sub> SW <sup>1</sup> <sub>4</sub> Sec 2-10-7
	to the control of the	B STATE OF THE THE PARTY AND ADDRESS OF THE THE THE THE THE THE THE THE THE THE		437355	1980				150 264	Lot 5 Ferry Point Park Vil. Merrimac in $NW_{4}^{1}SW_{4}^{1}$
DHNSON	Edward A Juan		Kurtis Johnson, etux State of Wisconsin Depart-	W Deed 437929	Feb 1980	20	2:00	PM	151	Sec 2-10-7 $S_{2}^{1}SE_{4}^{1}$ Sec 34 T9N R4E; $NW_{4}^{1}NW_{4}^{1}$ Sec 3 w/except.; N
OHNSON, Etal	Albert L		ment Agri Trade etc, etal	Farm Pres		25	8:30	AM	183 151	Sec 2 T8N R4E, etc.
OHNSON	Kolleen M Andrew A	e value en met venden er me enden en met enden en met en en enden en enden en enden en enden en enden en en en	Stanely Wiet, etux	437953 W Deed	1/0	05	1:30	PM	221	Pt $W_2^1SW_4^1$ Sec 25, T13N R3E Tn LaValle
OHNSON, Est. by Per		Lawrence W.	LeRoy L. Johnson, etal	438402 Per.Rep.Dee	1980	21	2:00		151 936	Pt. SEuNEu Sec 13, Tl2N, R6E, Tn. Fairfield
	Kolleen M.		Boyd J. Potter, Jr., etux	438938 Land Cont.	1980	CT		i I	152	_ ' ' ' ' ' ' ' ' ' ' ' ' ' ' ' ' ' ' '
JOHNSON	Andrew A.		boyd J. Potter, Jr., etux	439617	1980	27	8:30	1 1	853 153	Pt. SW# Sec 25, T13N, R3E Tn. LaValle
OHNSON, Etal	Helen		Florence Lowell, etal	Q.C.Deed	July	3	8:15	AM	900	Pt. SE <sup>1</sup> <sub>4</sub> SW <sup>1</sup> <sub>4</sub> Sec 25-12-6
OHNSON	Gene R.		Alan D. Larson, etux	439631 W. Deed	1980 July	*** ** * ·	10:00	AM	# mm	Lot 51 Huntington Park Add. City Reedsburg in NW1 Sec 11-12-4
4 2 2 2 2 2 2 2 2 2 2 2 2 2 2 2 2 2 2 2		THE PARTY OF THE P	Holidel, Inc.	439757	1980			1	154 156	Lot 1 Cert. Surv. 1024 in $NW_{\mu}^{\frac{1}{4}}NW_{\mu}^{\frac{1}{4}}$ Sec 9, T13N, City of Wisconsin Dells

DO LOCATE NAME BY REFERENCE TO KEYTABLE IN FRONT OF THIS SECTION.

SURNAME	GIVEN NAMES A TO K	GIVEN NAMES L TO Z	GRANTEE	1. NO. OF INSTRUMENT 2. KIND OF INSTRUMENT	-	DAY	HOUR	$\overline{}$	1. BOOK 2. PAGE	DESCRIPTION OF LANDS
JOHNSON, Etal	ATOK	Willard V.	Harold R. Siekert, etux	440192 Land Cont	198 . Aug	0 -		MA C	154 790	Pt. NWHNWH Sec 1, TlON, R7E Tn. Merrimac & Pt. old l Assessor's Plat Vil. Merrimac, etc.
,	No. doe to it of motion administration pro 1 or prison is own 1 o specialistic	, , , , , , , , , , , , , , , , , , , ,		440434	1980				155	
OHNSON	Blanche_A	LeRoy L.	Iyle G. Wilcox, etux	W. Deed 440492	1980		:20_	PM	220 155	Pt. SE中NE中,Sec. 13, Tl2N, R6E Town Fairfield. Lot 38 Summer Oak Coves Plat in Gov. Lot 6 Sec. 17, TlON, R7E, Tn. Merrimac
JOHNSON, Etal	Edward A.		Darwin J. Nelson, etux	W. Deed 440493	Aug. 1980	20	2:10	PM	303 155	Sec. 17, TION, R7E, Tn. Merrimac  Lots 38 & 39 Summer Oak Coves
Johnson, Etal	Edward A.	· Accounted the modern control of the control of th	Darwin J. Nelson, etal	Esmt. 440540	Aug. 1980	20	2:10	PM	304	Tn. Merrimac
DHNSEN	Constance J	. Wilbur L.	Allen D. Rathman, etux	W. Deed	Aug	22	4:10	PM	155 381	Lot 13 Blk 11 Moore & Drown's Add. City Barabo
OHNSON	Kathleen M.	Laurens S.	Baraboo Federal Savings and Loan Association	440786 Mortgage	198 Sep	4	10:30	AM.		Lot 17 Country Side Sub. Vil. Sauk City in NW 14 Sec 12, T9N, R6E
OHNSON	Kathleen M.	Laurens S.	Sylvester A. Wipperfurth,	440787 etal Mtg.	198 Sep.	ф  4	10:30	MA ¢	155 755	Lot 17 Country Side Sub. Vil. Sauk City in NW Sec 12, T9N, R6E
DHNSON	Kathleen M.	Laurens S.	Steven A. Seiler	440789 W. Deed	1980 Sep.	4	10:30		155 758	Lot 12 Blk 25 Turner & Grubb's Add. Vil. Sauk (
ann an an an an an an an teampleachaidh ann an an an an an an an an an an an an		Nora V. Marion S.	Farmers & Merchants Bank	441233 Mortgage	1980		11:30		156	Land in Mott's First Add City Reedsburg. Lot 1
OHNSON	Frank	Mary A.		441665	1980	)			157	Cert.Surv. 330 Vol. 2 Page 330, etc.
OHNSON	Kolleen M.	Robert V.	The Baraboo National Bank	R.E.Sec.Agt 441674	0ct.		2:30	PM		Pt. NW中SW中, Sec. 36, Tl2N, R6E.
OHNSON	Andrew A.		Boyd J. Potter, Jr., etux	Satn. 441676	0ct.	_20	8:30	AM		Reel 152, Image 855.
OHNSON	Betty	William C.	William_Bruce_Johnson	Land Cont.	Oct.	20	8:30	АМ	157 384	Pt. lots 7 & 8 Blk. 8 Vill. Spring Green.
JOHNSON		Nora V. Marion S.	Frank Johnson, etux	441844 W. Deed		28	8:30	AM		Pt. Blk 1 Mott's First Add. City Reedsburg
JOHNSON	Kenneth	Leonard, Micha Ludviga	el Ernest Norman, etal	442086 W. Deed	1980 Nov		10:1	5 AI	158 4 23	Gree Lots 27 thru 30 Plat of Wismar Forest Tn. Spri
				442340	1980	, k			158	
OHNSON, Estate	Joy L.	Ursula	Robert V. Johnson	Cert.Term. 442346	1980		1:30		158	Pt. NW SW , Sec. 36, Tl2N, R6E.  Lot 41 Warren Park Add. City Baraboo,
OHNSTON	John F.	. We see the second of the sec	Patrick J. Schultz, etux	Land_Cont.	_ Nov.	20	_3:35	PM	604	_ptSWជាWជ, Sec36-12-6
	The state of the s	and a factory forces on part and any a deboughed blinds and size show the show and								
		NO TO THE RESIDENCE OF THE PARTY OF THE PART					· to: - Andrewski sektorowe street			
	- 1						-			
				- reconstant : 111 reconstant						
		er indexes deleter consistences as a an angularization or access annual	Management of the state of the	**************************************		4 10041009 (8001	A4 8 A44 A4			
		. I was not not deletable common on the stops follow when the stops of plans of			· · · ·				, . , . , . , . , . , . , . , . ,	
	A	AND COMMISSIONS OF S CHARACTER COMMISSION STATES AND STATES AND ADMINISTRATE THAT AND ADMINISTRATE ADMINISTRATE AND ADMINISTRATE AND ADMINISTRATE AND ADMINISTRATE ADMINISTRATE ADMINISTRATE AND ADMINISTRATE AND ADMINISTRATE ADMINISTRATE AND ADMINISTRATE ADMINISTRATE AND ADMINISTRATE	- 1 Main response assistance registration of the Control for Section 2 - 2 - 2 - 2 - 2 - 2 - 2 - 2 - 2 - 2			e to mine on met out :	e nonmannous ar a			
		n . Martin Mit deri in	The state of the s	Market or secure jay provinces and the secure jay a	.,					
				FOR MINISTER CO. T. T.						
,		)								
. I decorational conditional accordance of the condition	The statement and the statement of the s			a sa sa y sa sa y sa sa y sa sa sa sa sa sa sa sa sa sa sa sa sa						
		to have a first the first state of the first state				-				
THE RESIDENCE AND ASSESSMENT AND ASSESSMENT AND ASSESSMENT AND ASSESSMENT AND ASSESSMENT AND ASSESSMENT AND ASSESSMENT AND ASSESSMENT AND ASSESSMENT AND ASSESSMENT AND ASSESSMENT AND ASSESSMENT AND ASSESSMENT AND ASSESSMENT AND ASSESSMENT AND ASSESSMENT ASSESSMENT AND ASSESSMENT ASSESS					, no					
			7000 T.	· manne an namen annum more period and						- 10 1 1 1 1 1 1 1 1 1 1 1 1 1 1 1 1 1 1
							y			
				AMERICAN AND AND AND AND AND AND AND AND AND A						
Annual contacts and the or entire Annual Control of the second of the se		a n un nom neuro nom au un monte e n n n								
, , parameta anna santa pair tare i del set ur sur furilla filoritàtico der ser un un un un un un un un un un un un un		The second secon								
	n de extensionem et et et ent ent elle elle e e end, he elle et en elle elle elle elle elle el		AND AND AS A SECOND OF THE PROPERTY OF THE PRO	e on so are record recording dissolvation in the distribution of the contract of		ļ				
ANNEAN MARIENTANIA (MARIENTANIA MARIENTANI		M & M & / M (MAN) THE THE PER A PER A PER A PER A PER A PER A PER A PER A PER A PER A PER A PER A PER A PER A PE		· c c ou or normal mark control to the mark of the mar						
territoria integrati esta del mentre del contra del mentre ampresa del mando del trata del mentre del mentre d										
		a au mar an	- Application and application of the control of the				00 PMC P1			
				AMAZINETE AN ANGARANTANIA ANGARANTANIA ORTOTE P			As a phone of		, or commonter a sec	
				· may may / a managemental // / those seconds contained the					4 7 200 A 74	
		4 14 - Ma - Ma - Maria							ar produced that is a rest of a second	
		W T A A SE WHY ME PROMISE IS PRINTED THAT CONTROL STREET	CONTRACTOR CONTRACTOR							
	A COMMAND PROBLET OF SECURITY	,	·						COMPANY MANUSCRIPTOR OF STREET	
	· NOTENOMENSTUMBERSTUMBERSTUMBERSTUM THE PILE FOR NO THE ARREST CONTROL	м С маганизателеногогогого може ме с передология паратерия от маганетогогогогогогогог	1 MAN 1000 (M. M. MAN 1. 1. 1. 1. 1. 1. 1. 1. 1. 1. 1. 1. 1.							
-						,				
mikrikalitas maikrilin ilin kantalah kalini kantalah arawa kana sila suparanyak manasak							lana ayak ka ayaya da ka ka ka ka ka ka ka ka ka ka ka ka ka			
		. , and the many my methodome and many as a think the hoofteen desiration date.	Annual material analysis and the first instances that the second of the					l	an applicable of the terms	
	I	I	II .		11	1	İ	1		A SECURE OF THE PROPERTY OF TH



GENERAL INDEX-GRANTOR CO., MILWAUKEE Y-88364 GRANTOR DESCRIPTION OF LANDS GRANTEE GIVEN NAMES GIVEN NAMES 2. PAGE SURNAME KIND OF INSTRUMEN HOUR MONTH A TO K 351154 1966 33**1** 358 Northern Natural Gas Co. **JONES** Elizabeth Lloyd 8:30 AM  $NE_{1}^{\frac{1}{2}}NE_{1}^{\frac{1}{2}}$  Sec. 9, T13, R3. SW $\frac{1}{4}$ NE $\frac{1}{4}$  N $\frac{1}{2}$ NW $\frac{1}{4}$ SE $\frac{1}{4}$  Sec. 33-11-6; Easement. Aug. 351799 1966 332... JONES, Etal 2**73** 336 Evelyn 15 8: 30 AM  $SE_{4}^{1}NW_{4}^{1}$ ;  $NE_{4}^{1}SW_{4}^{1}$ ;  $S_{2}^{1}NW_{4}^{1}SE_{4}^{1}$ ; Sec. 33-11-6; Walter E. Groth, etux Sept. Agreement 1967 354599 Margaret Maurice S. Richard N. Beckwith, etux 467 Part SE SW Sec. 36, TI2N, R6E; City Baraboo. 9:45 **JONES** AM W.Deed May 337 45" 1967 354927 Part SENE Sec. 8-13-6; City of Wis. Dells; Bertha L. Triad Development Co., Inc Мау **1**96**7 JONES** Robert R. W.Deed 23 8:30 356489 339 (Order for Change of Name) Bertha Lois Jones to Bette Lois Jones. 2:00 PM 7 **JONES** Bertha Lois Bette Lois Jones Order Sept. 129 21<sub>2</sub>2 1967 356494 The Farmers State Bank of Spring Green Mortgage Sept. 8 8:30 AM No Lot 12 and Lot 13, Baker's Add. Vil. Sp. Green **JONES** Joan M. Lawrence D. 356999 1967 339 Lucille M. Pearl Harmel W.Deed Oct. 2:50 PM Lot 2 Blk 1 Moore& Drown's Add City of Baraboo JONES Howard R. \_607\_ 340 631 357688 1967 JONES, Estate William L. Ruth M. Jones 29 11:00 Ass. Lot 48 (Part of) City of Reedsburg. Jdt-SumSet Nov. Betty \_358211 1968 -244 Prairie du Sac. Parmers & Citizens Bank Lots 4 & 5, Blk 4, W.T.Kelsey's Add Village of/
N's NN's SE's; SW's NE's; SE's NE's Except N 40 Rd of
W 40 Rd. all Sec. 33, Tlln, R6E; JONES Alden Earl Mort cage 358868 Timber Sale Jan. 1968 15 9:30 AM 199 342 Francis Kendrick JONES, Etal Evelyn L. Mar. | 11 | 11:40 AM 328 1968 .245 United States of America .359478 292 344 Jerrold L. **JONES** Linda D. Apr. 1968 26 1:45 PM Farmers Home Administration \_Mortgage Pt. NW SW of Sec. 30, T.9 N, R. 4 E. 360137 Ruth E. Hayden D. Groy, etux: 11 8:30 AM JONES, Est. by Ex. Ex.Deed Pt Ass. Lot 48, Assessor's Plat, City Reedsburg. June 74 360246 1968 18 8:30 AM Pt: Assessor's Lot 48, Assessor's Plat, City Reedsburg Hayden D. Groy, etux Exec.Deed\_ June JONES, Estate By Exec Ruth M. 361381 W.Deed 1968 Margaret Jack Aulik, etalk JONES 22 8:30 AM Part Gov. Fract. Lot 4, Sec. 15, T13N, R6E; Maurice S. Aug. 368245 1969 Sophie Eilenfeldt, Dfdts. NENW 33; SESE, NESE, SWSE, NWSE 28; 13-6; JONES, Etal, Ptff. Mrs. Helen ~229 Lis Pen. 11 2:10 PM Dec. w/exceptions; Also right of way. 355 218 NEWW 33; SESE; NESE; SWSE; NWSE 28; all 13-6; 369309 W.Deed 1970 Louis R. Cernocky, etal 20 3:55 PM **JONES** Helen w/exceptions; Mar. 355 Town of Spring Green.
Part NW & SW & SW & Sec. 4, T8N, RLE; 1970 369772 **JONES** Harlow J. Richard R. Kraemer 611 W.Deed 22 |1:20 | PM Apr. Lots 4 and 5 Block 4, W. T. Kelsey's Addition 369837 1970 Betty Alden Earl **JONES** 578 Farmers & Citizens Bank 27 1:15 PM Mortgage Apr. Village of Prairie du Sac. 370282 General Telephone Company 1970 356 ONES Harlow J. of\_Wisconsin Easement: May... .26 \_8:30|AM .389. Pt: Wa Sec.4, T8N R4E, town of Spring Green. 371135 Mortgage 1970 July 256 676 Eulaine M. 211 4:15 PM The Baraboo National Bank Pt: Lot 2, Block 9, City of Baraboo, For. Adams Duane A. Eulaine M. State of Wisconsin 371136 197 256 Pt: Lot 2, Block 9, City of Baraboo, for. Adams Mortgage 678 Department of Vet. Affairs 24, 4:15 PM July Duane\_A. 1970 Lot 13 and the No of Lot 12, Baker's Addition 371656 358 \_3:20 PM 181 JONES, Ptff. Jo Ann Lawrence D. Jones, Dfdt. Judgment\_ Aug. to the Village of Spring Green. -3726LiO. 1970 ..359 -197-3**59** Lot 13 & N Lot 12 Baker's Add to Vil. of Spring (rem JONES, Ptff. TOrder Jo.Ann Lawrence D. Jones, Dfdt. Mov. |11:35|AM Lot 13 and the N2 of Lot 12, Baker's Addition 372802 1970 JONES Nov. 13 11:30 AM \_333\_ W. Deed to\_the\_Village\_of\_Spring\_Green. JoAnn Ralph M. Haas, etux 372917 W. Deed 1970 **JONES** Jerrold Linda Lawrence C. Retrum, etux 2:35 Pt: NWa SWa Sec. 30, T9N, RLE.  ${ t Nov}_{ullet}$ 373222 1970 359. Lot 13 and No of Lot 12, Baker's Addition to the Joan M. Jones ( JoAnn) JoAnn(a/k/ 1:30 PM 644 **JONES** Affidavit Village of Spring Green. Joan M) Dec.\_ \_374740\_ 197 361 East 50 feet of Lot 3, Block 5, formerly Adams, Apr. 26 11:05 AN 296 JONES, ESTATE, ByAdm. Murley Martin Zellmer, etux dm. Deed City of Baraboo. 380552 1972 368 W. Deed Harlow J. Apr. 11 8:30 AM 21\_ Pt: SEANW Sec. 4, T8N, RhE, Tn Spring Green Lee A. Radel **JONES** Jean H. .382282 1972 268 Bank of Prairie du Sac June |28\_ Mortgage. .3:20 PM 259 JONES Jerry\_W. Lot 3 Blk C Plat of Carlyn's Sub. Vil.Pr. du-Sac. United States of America 382680 1972 268 Mary J. 551 Farmers Home Administration July 2:30 Lots 10 & 11, Oak Crest Park Sub. In. Reedsburg. **JONES** Terry L. \_17 <u> Mortgage</u> 383758 1972 370 687\_ Constance Josephine Z. King Sept | 1 | 10:30 | AM | Q.C.Deed **JONES** Lots 7 & 8 Block 14, Village of Spring Green. 385479 1972 Lot 810 Remington Add Branigar's Dutch Hollow Branigar Lake Properties Mortgage 14\_10:45\_AM JONES llta I. Morgan E. of Wisconsin, Inc. Nov. .664. Branigar Lake Properties \_385482 1972 271 Lot 826 Remington Add Branigar's Dutch Hollow Lake JONES ilta I. of\_Wisconsin, Inc. 114 10:45 AM Morgan\_E. Nov. . 667. 1972 372 JONES Elizabeth Oonald W. Ault, etal 345 272 W.Deed 386427 16 9:45\_ Nov. AM. NE4 NE4 Sec. 9 & Wa NW4 NW4 Sec. 10 all T13N R3E. Gwendolyn J. 1973 8:30 692 Pt. Swisswig. Sec. 30 & pt. Nwigwig. Sec. 31, allTl3NR **JONES** Aldro J. State Bank of Lone Rock <u>Mortgage</u> Jan. 390776 277. 1973 Volume 240 of Mortgages on page 372. form Orig. Plat of Lyons Robert R. Triad Development Co. Inc. Aug. 22 10:50 AM 203 JONES Bette L. Satn. 392564 Affidavit . 379 180 1973 Nov. Lots 1 thru 12 Blk 5 Lyons Sub. Vil. West Baraboo/ 16 8:30 AM Joint School Dist. No. 6 Maurice E. **JONES** 392635 279 Eulaine M. 1973 Cons. R.E. Pt: Lot 2 Blk 9 City Baraboo form. Adams. 80 The Baraboo National Bank Nov. 20 Duane A. \_2:35 JONES 393801 Ord.Sum.Set Pt:  $SW_{\mu}^{1}NE_{\mu}^{1}$  Sec. 34, Tl2N, R6E; Pt: Frac. Lot 3 1974 Hazel G. Jones Feb. 19 9:55 AM 464 JONES, Estate Floyd A. Sec. 34, T13N, R7E 394479 1974 606 8:30 AM Pt. Lot 18, Assessor's Plat, Vill. Prairie du Sac **JONES** Douglas A. Sherryl D. Bank of Prairie du Sac Con.R.E.Sec.Agmt.Apr. Branigar Lake Properties 395876 383 1971 Lot 864 Remington Add. Branigar's Dutch Hollow of Wisconsin, Inc. 11 10:15 AN 1 JONES Audrey A. Wencil T.\_ W. Deed June 384 .397188 1974 Pt:  $SW_{\overline{4}}^{1}NE_{\overline{4}}^{1}$  Sec. 34, Tl2N, R6E. Pt: Frac. Lot 3 Joshua M. Diehm, Jr., etux W. Deed JONES. Aug 20! 9:37 AM 147 Sec. 34, Tl3N, R7E Hazel G. Pt:  $NW_{ij}^{\perp}$  Sec. 19, T13N, R3E Lot 863 Remington 397249 Esmt. 197 23 9:45 Wencil T. Vernon Electric Cooperative **JONES** Audrey A. Aug. Sub. Dutch Hollow Lake Pt: SW\frac{1}{4}SW\frac{1}{4}\ Sec.30, Pt: \text{IW}\frac{1}{4}\text{IW}\frac{1}{4}\text{IW} 284 398070 1974 Gwendolyn J. Mortgage Oct. 11 B:30 373 Sec.31,T13N,R2E. JONES Aldro J. State Bank of Lone Rock 398390 197 284 \_627 388 **JONES** Richard L. Pt:  $SE_{\mu}^{\frac{1}{2}}NE_{\mu}^{\frac{1}{2}}$  Sec. 13, T12N, R6E Jacqueline Wisconsin Finance Corp. Mortgage Nov. <u> 10:28</u> 401318 197 Pt:  $SW_{4}^{1}NW_{4}^{1}$  Sec. 4, T8N, R4E. 377 2 | 8;30 AM W. Deed June Harlow J. Richard R. Kraemer JONES. 402878 1975 289 Pt:  $SE_{4}^{1}NE_{4}^{1}$  Sec. 13, Tl2N, R6E

187

Sept.

Mortgage\_

3 10:0d

Richard L.

Wisconsin Finance Corp.

Jacqueline

**JONES** 

GRANTOR DATE OF RECEPTION 1. BOOK **GRANTEE** DESCRIPTION OF LANDS GIVEN NAMES GIVEN NAMES SURNAME . KIND OF INSTRUMEN 2. PAGE MONTH HOUR а то к 404135 1975 Nov. 290 442 Lots 4 and 5 Block 4 W.T. Kelsey's Add. 7 11:30 AM **JONES** Alden Earl Farmers & Citizens Bank Mortgage Vil. Prairie du Sac 404469 1975 82 .E.Sec.Agt 26 Pt: Lot 18 Assessor's Plat Vil. Prairie du Sac Sherryl D 8:30 AM JONES Bank of Prairie du Sac Nov. Douglas A. 406123 101 1976 8:30 261 Ord.Sum.Set. Mar. 11 Pt: SW SW Sec. 30 Pt: NW NW Sec. 31, Tl3N, R2E JONES, Estate Gwendolyn Jones Aldro J. 407042 102 1976 The Baraboo National Bank Apr. BO 4:00 619 Thomas L. Mortgage PM Pt: Lots 1 & 2 Blk 2 City Baraboo form. Adams JONES, Etal State of Wisconsin, 407063 1976 102 649 **JONES** Donald E. Mary J. Pt. lots 3 & 4, Blk. 39, Orig. Plat. Vill. Sauk City irs Mtg 408939 Department of Veterans 1976 Mortgage July 27 8:30 519 Pt:  $SE_{\mu}^{1}NE_{\mu}^{1}$  Sec. 13, T12N, R6E Pacific Finance Loans  $Jacqueline_J$ Richard\_L JONES 409402 1976 Mortgage Pt:  $SW_{\mu}^{1}SW_{\mu}^{1}$  Sec. 30, Pt: $NW_{\mu}^{1}NW_{\mu}^{1}$  Sec. 31, T13N, R2E State Bank of Lone Rock 17 | 10:00 AM 216 Aug. JONES \_Gwendolyn\_J Vol. 159, page 7. Vol. 256, page 83. 410725 108 1976 WZ SW4, Sec. 4-8-4, Town of Spring Green. Oct. 21 8:30 AM **JONES** Harlow J. Harlow J. Jones Affidavit 192 Lot 1 Certified Survey No. 442 rec. Vol. 2, page 442, loc. Swanna & Nwaswa, Sec. 4-8-4, Town of Spring Green. 410726 ,108 1976 **JONES** Harlow J. David R. Radel W. Deed Oct. 21 8:30 AM 193 114 414501 1977 Paul D. JONES Richard Schulenberg, etux 2:55 PM 212 Pt. lots 12 & 13 Blk. 8 Vill. Rock Springs. Q.C.Deed May 114 414784 197 18 Pt: Lots 12 & 13 Blk 8 Vil. Rock Springs Paul D. Q.C.Deed 11:35 AM 637 JONES Richard Schulenburg, etux May 414803 197 114 18 2:50 Wisconsin Finance Corp. Mortgage May PM 670 Pt:  $SE_{4}^{1}NE_{4}^{1}$  Sec. 13, T12N, R6E Jacqueline J Richard L. JONES Lot 1 Cert.Sury. 570 Vol. 3 Cert. Surv. Page 570 415719 1977 168 being Pt:  $SE_{\mu}^{1}NW_{\mu}^{1}$  Sec. 4, T8N, R4E 22 8:30 AM W. Deed June **JONES** Harlow J. Kevin J. Bauer 415753 116 Baraboo Federal Savings 1977 Terry Lee Mortgage 416592 \_221 117 Pt:  $SE_{\mu}^{1}NW_{\mu}^{1}$  Sec. 35, Tl2N, R6E, etc. JONES, Etal and Loan Association.... June 23 | 11:30 Lisa A. United States of America Pt:  $NE_{ii}^{1}SW_{ii}^{1}$  Sec. 18, T13N, R4E, Tn. Winfield Steven R. 560 Farmers Home Administration Mortgage July 27 8:30 **JONES** 416621 117 1977 Lisa A. Steven R. July 28 8:30 599 Pt:  $SE_{\mu}^{1}NW_{\mu}^{1}$  Sec. 18, T13N, R4E, Tn. Winfield Q.C.Deed AM Richard A. Luebke, etux **JONES** 420451 123 Knutson Mortgage and 1978 Financial Corporation Pt: Lots 5 & 6 Blk 9 City Baraboo 369 William H. 9 8:30 Diane K. Mortgage Jan. JONES 124 Lot Cert. Surv. 626 being Pt: SE SSU Sec. 4, 420873 1978 Rep. Harlow er.Rep.Deed Feb. 1 8:30 22 T8N, R4E Melvin J. Lins, etux JONES, Est. by Per. 1978 423058. Eulaine M. 10:20 AM 462 Wa Lot 2 Block 9 City Baraboo Form. Adams 8 The Baraboo National Bank Mortgage May Duane A. JONES. 1978 423610 128 Jean H. 343 Gerald F. Halverson, etal May 30 Partnership Agreement - See Record JONES, etal Jerry W. Part.Agmt. 3:55 PM 129 41 1978 424001 Cert. Tem. June 14 1:30 PM John H. Grace L. Jones Apt. 2 Bldg. G. Bluffview Courts Tn. Sumpter JONES, Est. 424024 129 197 Eulaine M. 2:10 68 PΜ With Lot 2 Blk. 9 City Baraboo form. Adams The Baraboo National Bank Mortgage June 15 Duane A. **JONES** 1978 130 424814 Personal Representative Lot 12 N2 lot 11 Blk. 12 Vill. Spring Green. July 17 8:30 AM 210 Q.C.Deed JONES, Estate by/ Harlow J. Gary J. Gruca, etux 1978 426239 132 Pt:  $SE_{ii}^{1}SE_{ii}^{1}$  Sec. 12, T8N, R3E Kenneth E. Haas, etux Q.C.Deed 11 8:30 AM 407 JONES, Est. by Per. Rep. Harlow J Sep. 427745 134 1978 Lisa A. 13 12:01 687 W. Deed PM William H. Burns, etux JONES Nov. Pt: NELSWL Sec. 18, T13N, R4E, Town Winfield <u>Steven R</u> 137 157 429171 1979 Norma F. 8:30 Lloyd B. 17 AM Land in Sec. 35, Tl3N, R3E **JONES** LaValle Telephone Cooperative Esmt. Jan. 1979 430174 138 Peter H. Alan J. Albers 14. 2:25 PM 680 Pt.  $NW_{1}^{1}SW_{1}^{1}$ , Sec. 20-10-5, etc. **JONES** Joan M. Land Cont Mar. 1979 139 Mary J. .430639. 6 8:30 AM 350\_ JONES David C. Doro, etux W.Deed Lots 10 & 11 Oak Crest Park Sub. Town Reedsburg. Terry L. Apr. 1979 431191 140 May. 2 10:45 AM 233 141 Dorothy. John P. McSweeney, etal. Land in Blk. 24 Orig. Plat City Reedsburg. JONES, etal. W.Deed 1979 431891 30 375 Pt. SELNWL Sec. 35-12-6 City Baraboo etc. JONES, etal Terry Lee James R. Berlin, etux 2:45 W.Deed 141 1979 432205 Pt.  $SW_{+}^{1}SW_{+}^{1}$ , Sec. 30\_& pt.  $NW_{+}^{1}NW_{+}^{1}$ , Sec. 31-13-2. **JONES** Robert W. Bednar June 12 8:30 AM 827 Gwendolyn J. W.Deed 142 18 432308 1979 W. Deed June 15 3:55 PM Pt:  $NE_{ii}^{1}SE_{ii}^{1}$  Sec. 35, T13N, R3E, Tn. LaValle JONES, Etal Lloyd B. Norma F. VirgilP. Hartje, etux 432868 1979 July 11 142 876 Marlene C. Wayne T. The Peoples State Bank of Mazomanie 9:30 Lots 1 & 2 Blk 7 Post & Hoxie Add. Vil. Spring Green Mortgage **JONES** 434333 1979 145 Bank of Prairie du Sac Mortgage **JONES** Donald E. Mary J. Sep. 12 3:05 PM 347 Lot 2 Cert. Survey No. 792, rec. Vol. 4, page 792. 434766 1979 146 **JONES** Donald E. Michael J. Kohlman 2 8:30 Pt. lots 3 & 4 Blk. 39 Orig. Plat Vill. Sauk City W.Deed Oct. AM Mary J. <u>30</u>  $E_{2}^{1}NE_{4}^{1}$  Sec 12 TlON R3E;  $SE_{4}^{1}SE_{4}^{1}$  Sec 1 TlON R3E Pt:  $N_{2}^{1}NW_{4}^{1}$  Sec 7 TlON R4E, Tn. Franklin 147 435904 1979 Jean H 23 8:30 AM 799 Mark A Liegel, etal Land, Contr Nov JONES, Etal Jerry W 148 436333 1979 18 546 11:07 AM **JONES** Jacqueline 3 Richard L Wisconsin Finance Corporati on Mortgage Dec Pt  $SE_{4}^{1}NE_{4}^{1}$  Sec 13 Tl2N R6E 149 Baraboo federal Savings 436773 1980 **JONES** Terry L 15 Lots 27, 28, 29 Wren Add Lake Redstone Sub, etc 10:40 AM 224 and Loan Association Mortgage Jan 1980 Adams Marquette 437016 149 28 1:00 PM 685 Pt  $SE_{4}^{1}$  Sec 13-12-6 Esmt JONES Jacqueline J Richard L Electric Cooperative Jan 150 830 437720 1980 12 W Deed Már 12:50 **JONES** Diane K William H Kevin R Martz, etux Pt Lots 5 & 6 Blk 9 City Baraboo 151 304 **153** 438012 1980 Lot 4 & N2 Lot 5 Blk 2 Hill's Add Vil Spring Green Amortized Mortgages, INc JONES Gary B 1:25 PM Susan A Pt. Lot 3 Blk 6 Peck's Add. City Baraboo June 12 8:30 AM Kathryn P. Q.C.Deed 317 **JONES** Charles Whitman Jones Lot 11 Blk 4 Peck's Add. City Baraboo 1980 439455 153 <u>Ordórkozkshmmnyksektlementykbeekre</u>ebrð Ord.Sum.Set June 24 2:30 PM 646 Maurice Margaret E. Jones JONES, Est. 439917 1980 Lot 4 and  $N_{\frac{1}{2}}$  Lot 5 Blk 2 8:30 AM Mortgage Associates, Inc Mortgage July 23 408 JONES Gary B. Susan A. Hills Add. Vil. Spring Green 1980 440638 155 Lot 8 blk 13 Vil. (Westfield) Logarwil Lot 4 and  $N_2$  Lot 5 Blk 2 Hill's Add. JONES, Ptff. Patricia 530 157 Richard Quale, Dfdt. Order 441813 8:30 568 Oct. JONES Gary B. Susan A. Bank of Spring Green Mortgage 27 8:30 AM Vil. Spring Green 441988 1980 157 JONES Pt.  $NE_{+}^{1}SW_{+}^{1}$ , Sec. 17, TllN, R3E. 5 8:30 812 Annette Simon AM Ronald A. Goembel W.Deed Nov.

_			
	-1	_	
	On_	Λ	

	GRANTOR		CDANTEE	1. NO. OF INSTRUMENT	DATE	<del>,</del>	1		1. BOOK	DECORPTION OF LANDS
SURNAME	GIVEN NAMES A TO K	GIVEN NAMES L TO Z	GRANTEE	2. KIND OF INSTRUMENT	MONTH	DAY	HOUR	PART OF DAY	2. PAGE	DESCRIPTION OF LANDS
351	A TO K	L TO Z				<u> </u>		OF DAT		
				442424	1980				158	
JONES	Jacqueline_J	Richard L.	Wisconsin Finance Corporat Community Development Auth. City Baraboo	ion Mtg.	Nov. 1980	26	10:00	AM	711	Pt. $SE^{\frac{1}{4}NE^{\frac{1}{4}}}$ , Sec. 13, Tl2N, R6E.
			Community Development	.442670	1980				711 159 169	
IONES	Elsie		Auth. City Baraboo	Mortgage	Dec	10	2:30	PM	169	Lot 11 Blk 1 Moore & Drown's Add. City Baraboo
-						ļ				
						l				
						ļ				
		•				İ				- 1 1 10-1 1 1 1-1 1-1 1-1 1-1 1-1 1-1 1
				·				-		
									· · -	
THE PARTY OF THE P	ar a a an annual									
. The set of the statements of the statement that the statement that the statement of the s		and reaching that the a river rise and absolute different beautiful and the contract and th					1 -	'		
	·				l					
									l .	
	* ** - ********************************							ļ		
			-							
						<u> </u>				
										,
Normalist visibility allowed to the control of the	E AT N. AN AMMERICANIA AMMERICAN AMMERICANIA AMMERICAN	ANGUNE STEEN PORTUGEN STRANGE PROTECTION AND ANGUNE AND ANGUNE AT AN				<del> </del>				
THE THEORY MAN THE PROPERTY AND THE PROPERTY AND ADDRESS OF THE PROPERTY ADDRESS OF THE PROPERTY ADDRESS O			<b> </b>	I	ļ	<b> </b>		·	ļ	
	.									
months and traditions of our last or a first a room of room to constitute			<b> </b>				1			
								'	·	
			<b> </b>	or an emil I allow the collect action of many than after characteristics of		1		"		
									-	
					<b> </b>	<del> </del>				
				*					, .	
FR F F W M M M M M M M M M M M M M M M M M						1				
e er er da dan e - de e e e transcription en toerengenige	AMBER S REP S AND ES - F REPORTED OF THE THREE OF THE THREE OF THE THREE OF THE THREE OF THE THREE OF THE THREE OF THE THREE OF THE THREE OF THE THREE OF THE THREE OF THE THREE OF THE THREE OF THE THREE OF THE THREE OF THE THREE OF THE THREE OF THE THREE OF THREE	e e come e é a reson destante a come en desta e una esta e un			l	1				
										, , , , , , , , , , , , , , , , , , ,
		***************************************								
THE RESERVENCE OF A PROPERTY AND ADDRESS OF THE PROPERTY ADDRESS OF THE PROPERTY AND ADDRESS OF THE PROPERTY ADDRESS OF THE PROPER	At 1 - condition that the regions 1 and the last time the resident conditions are 2 at 2	The second property of the second sec					1			
									-	
errorenskelentrommutaliste finne ne jen klasikaliskaan kan as an prekortistrommutalist as distinglisk	THE	* 44. 14.000 (0.000)						1		
				-						
ментипация поститутичностичностичностичности пости пости пости пости пости пости пости пости пости пости пости	To tray . I see the a committee supplementary committee the desirable had committee the committee of the com					ļ				PRODUCTION PRODUCTION OF THE PRODUCT OF THE PRODUCT OF THE PRODUCT OF THE PRODUCT OF THE PRODUCT OF THE PRODUCT OF THE PRODUCT OF THE PRODUCT OF THE PRODUCT OF THE PRODUCT OF THE PRODUCT OF THE PRODUCT OF THE PRODUCT OF T
			·						ACAMAGAMATAN AND AND AND AND AND AND AND AND AND A	Mark on a 1 / 1007 h 1 / 1009 101 / 1009 1 / 101
The state of the s	Mark									
				Afficial and American American American						
or an extraordiscolor relativament or filters or one annotation assessment and one one one one one of the color of										
THE THE PROPERTY OF THE PROPER										
	.						l .			
ANNUAL MERCANIA MENTANTA MENTANTA MENTANTA MENTANTA MENTANTA MENTANTA MENTANTA MENTANTANTA MENTANTANTANTANTANTA		Amend and designation of color de stateller due of library car or more dans to a real or stateller date.						-	~	
										re e e e e e e e e e e e e e e e e e e
anning and the second of the s										
				and the second s						
								<del>                                     </del>	<del></del>	
				. May a reason and proceeding control of the control of					a a a a a a a a a a a a a a a a a a a	
		Mondaire enforchment of the Professional Control of the Control of					. ,		Ĭ ·	
e angulennamenta ang ang ang ang gan yan an mengangganye e a a e e and and an one an an an	1	e e manue se se mane e de la communició d'activa		·				• • •	_	
	- Allerando				1		_			
THE THE PROPERTY AND THE PROPERTY OF THE PROPE									1	
E TOURS OF THE PROPERTY OF THE PROPERTY OF THE PROPERTY OF THE PARTY O										
								-		
							[			
						-				
										- / //
		AMERICAN AT THE P AT PROPERTY AT P. SHAPE PROCESSES AND . AND . AS ASSAY THAT WAS AT THE						<del> </del>		
							Ι.			
	ANTONIO ANTONIO ANTONIO ANTONIO PROTES PROSTES ANTONIO PROTES ANTONIO ANTONIO ANTONIO ANTONIO ANTONIO ANTONIO							'		
										,,,,,,,,,,,,,,,,,,,,,,,,,,,,,,,,,,,,,,,
								1		
					L		L			
						1	- normanus indicatorisation	1		
				P. AR SAME RATION SERVICES AND APPLICATION OF ENGLISHMENT COLUMN TO			<u>.</u>			
					, ·	1		"	ľ	, , , , , , , , , , , , , , , , , , , ,
	_					-			* */ */******	
		The second secon					·			
C M W T E A M T E AND MAINTAINE MAINTAINE ME COMMITTEE THE C F M T E C M T E C M T E C M T E C M T E C M T E C										
						-	1			
THE CITY IS NOT A THE IS A CITY OF THE STATE								-		
					1					
		*					1	. 1	H	ıı
						-				



MILLER CO., MILWAUREE Y-86384 GRANTOR DATE OF RECEPTION DESCRIPTION OF LANDS GIVEN NAMES A TO K GIVEN NAMES L TO Z SURNAME 2. PAGE MONTH 359505 W.Deed 1968 343 Rudolph Fluegel GEORGE, Etal Lucile Apr. 29 4:15 PM Part SE NE Sec. 9, TllN, R5E; 210 362512 1968 SW SW Sec. 36, Tlln, R5E; etc. Lot 46 Plat of Pineland North Lake Add. Tn. LaVerne L. DeWayne H. Askey, etuat 21 11:20 AM GEORGE James T. W.Deed Oct. 119 1977 Sep. 14 8:30 417828 W. Deed 389 AM Rita A. Joseph Mollandin, etux Spring Green Kenneth R. EORGE 428092 Rose A. Paul M. 1978 135 Nov. 24 1:15 PM Lot 32 Catbird Add. Lake Redstone Sub.,etc. Louis D. Prete, etux 331 W. Deed EORGE 144 758 433968 W. Deed 1979 Aug. 27 8:30 Lot 1 Cert. Surv. Vol. 2 Page 362 Thomas T. Walter J. Bausch **GEORGE** -----

GENERAL INDEX-GRANTOR CO., MILWAUKEE Y-88384 DATE OF RECEPTION 1. BOOK NO. OF INSTRUMENT DESCRIPTION OF LANDS GRANTEE GIVEN NAMES GIVEN NAMES KIND OF INSTRUMEN 2. PAGE SURNAME HOUR MONTH Florence M. Lots 14, 15 & 16, Block 2, Junge's Rodneydale Sub., Vil. of Sauk City. (Pt  $SE_4^1SW_4^1$  Sec 1-9-6) 348358 327 445 1966 Werner Rauls JUNGE Herman T. 19 8930 W.Deed Jan. Lot 13, Block 2, Junge's Rodneydale Subdivision, Vil. of Sauk City. (Pt  $SE_4^1SW_4^1$  Sec. 1-9-6) 348359 Florence M. 1966 327 Werner J. Rauls W.Deed AM 446 JUNGE Herman T. Jan. 19 8:30 349031 1966 328 443 Bernard J. Sa NEASEA; Part NWASEA Sec. 35, NWASWA Sec. 36, DeWayne H. Askey, etux YOUNG Helen A. W.Deed Mar. 8:30 AM Lot Ten of Junge's Golden Sunset Acres in the 349218 1966 328 Florence 2:45 Town of Prairie du Sac, Sauk County, Wis. 607 JUNGE Herman T. Harry C. Stetzel W. Deed Mar. 350 306 Q.C.Deed 1966 330 Phyllis S. Earl L. Loyster, etux YOUNG H. Edwin June 14 8:30 AM Part Sa SWa Sec. 8. T8N. R3E. (5 acres-more or less) 273 Florence M. Lot 12, and Pt. of Lot 11, Block 1, Junge's 350472 330 1966 Rodneydale Subdivision of Sauk City. JUNGE Herman\_T. Delta-Viking Corp. etal W.Deed June .: 25... PM. \_417. South 40 feet Lot 11, All Lot 10, Block 1, Junge s 350487 1966 330 Florence M. Herman T. Rodneydale Subdivision, Sauk City. L.Cont. JUNGE Delta-Viking Corp. etal 8:30 AM 430. June 1966 350605 \_330 \_545 237 Easement July **1**966 8:30 AM YOUNG Amy L. General Telephone Company Pt: NE SW4 Sec. 10 TlON, R6E, Town of Sumpter. East Half of Lots 7, 8, and 9, Block 5, Village 352091 Spring Green Farmers State Bank 2:30 PM Mortgage Oct. Clara G. 247 of Spring Green. YOUNG, Est. By Ad. Florence M. 1966 .352444 \_333 Herman T. General Telephone Company 315 St NEt SEt Sec. 2 T9N R6E, Town Prairie du Sac. JUNGE Nov Easement .333 1966 Florence M. .352445. 316 2**37** Herman T. Easement 352582 Noy. 2 8:30 AM NW4 SW4 Sec. 1 T9N R6E, Town of Prairie du Sac. JUNGE General\_Telephone\_Company Helen A. Bernard J. YOUNG 10 PM DeWayne H. Askey, etux Satn. vov. 1:45 663 Volume 234 of Mortgages on Page 88. 352651 1966 333 Emil Leistikow Affdt 16 YOUNG Clarence 2:25 PM 544 Nov. See\_Record. South 40 feet of Lot 11 & all of Lot 10, Block 1, 352889 196 334 Florence M. W.Deed \_8**:**3d 56 Junge's Rodneydale Sub. of Village of Sauk City. Dec JUNGE Herman\_T. Walter H. Anlauf etux Florence M. 354519 1967 336 Lot 3; S 4 ft. Lot 4; Block 1, Junge's Rodneydal Rollie T. Eschenbauch. JUNGE Herman T. W.Deed <u> 365</u> Sub., Vil. Sauk City; (Being Part SESW 1-9-6) April .3551155 1967 337\_ Lot 7 & N/2 Lot 6, Blk 2, Junge's Rodneydale Sub. Florence M. Herman T. \_28\_9:25 AM JUNGE Russell Enerson, etux W.Deed June .\_600. Sauk City. Florence M. 355648 1967 ..**3**38. JUNGE W.Deed 355682 July 1967 - 7<u>1</u> 338 Lots 8 & 9, Junge's Golden Sunset Acres lerman T. Richard Fisher, etux .13\_4:00\_ Florence M. Herman T. 17 **9;**15 W.Deed Lot 15, Junge's Golden Sunset Acres JUNGE Ronald Zeman, etux July ~338° 1967 Florence M. 355785 Village of Prairie du Sac Herman T. 21 8:30 Part NW SW Sec. 1-9-6: W.Deed Ju**ly** AM 208 d.t.n. Lots 9 & 10, Blk 28, & Lots 11 & 12 Blk 28, 1967 -356379. .339. Ellis Pifer Village of Spring Green. Clara G. YOUNG, Est. By Adm/ Adm.Deed D.B.N..339 --357032-1967 Roy Radel, etux Lots 13,14, & 15 Blk 28, Village of Spring Green. YOUNG, Est. By Adm. / Clara G. Adm. Deed-Oct. -2:40 PM -644-D.B.N. 1967 -357033. -339. Paul\_Stanek\_ Adm.Deed 357603 1967 YOUNG, Est. By Adm./ Clara G. -646 Wz\_Lot\_9,\_Blk\_5,\_Village\_of\_Spring\_Green. \_2:40|PM YOUNG, Etal Arnita E. Lauren C. Raschein, etux 558 2:15 W.Deed Nov. 21 PM NWNE WanE NE Sec. 25-10-5; etc.... 1968 342 358754 YOUNG, Etal (Anton) a/k/a Robert Bernard McGaver, etux 250 Part SW4 NE4 Sec. 18, T8N, RhE; Town Spring Green. W.Deed 29\_ 8:30 AM Feb. Wikkage Sauk City. 1968 342 358806 Elizabeth Young YOUNG, Estate John 5 11:50 AM 279 Part Lots 14, 15, 16, Block 4 Turner & Grubb's Add. Idt-Sum.Set Mar. Florence M. 358976 1968 342 Lots 17 & 18, Block 2, Junge's Rodneydale Sub., Frank Kirchstein Jr. 449 Vil. Sauk City-Being part SE SW 1-9-6; JUNGE Herman T. W.Deed Mar. 1968 20 8:30 AM 343 329 359620 W.Deed Florence M. Herman T. Walter A. Kirch, etal 1:00 PM Lots 4 & 5 of Junge's Golden Sunset Acres. May 343 359685 L968  $E_{\geq}^{1}$  of Lots 7, 8, 9, Block 5, Village of Spring 10 2:05 404 Donald Brace Ad.Deed PM Green. YOUNG, Est. by Ad. Clara G. May 343 441 359742 W.Deed 1968 YOUNG, Vera B. Edward A. Alexander, etux SW4NE4 Sec. 28, Tl3N, R6E; etc.... 74 May 3:35 PM 1968 Florence M. Herman T. 360084 344 6 JUNGE Robert J. Dresen, etux W.Deed 2:00 35 June PN Lots: 1 & 2, Junge's Golden Sunset Acres. 3111 360715 Florence M. 1968 Ronald Zeman, etux July 16 9:15 AM Lot 14. Junge's Golden Sunset Acres. JUNGE Herman T. W.Deed 345 72 Lots 2,3,4,5,6,7,8, Blk 28 Vil.Sp.Green; Kakaxaxxxx 360978 F.Jdt. 1968 YOUNG, Estate Harland Young, etal Clara G. July 30 10:15 AM 249 555 1968 Florence M. Herman T. 363421 Lot 4, Block 1, Junge's Rodneydale Sub., Vil. of JUNGE Farmers & Citizens Bank 24 11:50 AM Mortgage Dec. Sauk\_City, except\_the South 4\_feet thereof. Florence M. .363588. 249 1969 UNGE Herman T. Frank Kirchstein, Jr. etux 13 1:30 PM 662 Satn. Volume\_244\_of\_rortgages\_on\_page\_661 Jan. Florence M. .363815. 348 1969 UNGE W.Deed 401 Herman T. Robert D. Ott. etux Feb Lot 7 Junge's Golden Sunset Acres (NE SE Florence M. .363920. 348 1969 Herman T. Florence M. Lot 11 Junge's Golden Sunset Acres.

Lots 19 & 20, Block 2, Junge's Rodneydale Sub. to Vil. Sauk City, being part SE 5 SW 1-9-6; UNGE W.Deed 364482 Feb 1969 491 349 Richard A. Hall, etux 13 11:55 AM JUNGE 11:25 AM 314 Dreistein Corporation Herman T. W.Deed  $\mathtt{Apr}_ullet$ 349 352 **1969** 364519 JUNGE M. E. Irene Duane Dale G. Vogel, etux 4 8:30 AM Wanwa Sec. 4; Ela NEla Sec. 5; Tlan, R5E; etc... Q.C.Deed Apr. 1969 251 City of Baraboo. Lots 40 & 41, First Add to St. Clare Acres Sub., 364788 166 YOUNG Shirley Kraft State Bank Mortgage Apr. 23 8:30 A<sup>11</sup> 25**2** 585 Baraboo Federal Savings 366330= 196 YOUNG Della Mae Pt: SWANEL Sec. 2, TIIN R6E Russell W. and Loan Association Mortgage July 28 1:35 PM 351 588 366462 1969 ..5... 2:50 PM Land in Village of Prairie du Sac. see record. Thelma E. John F. Young ldgmt.Sum.Set.Aug YOUNG, Estate Florence M. 354 \_\_368448 1970 157. 325 6 Lots 6,12 & 13 Junge's Golden Sunset Acres (NE SE2#96 JUNGE. Herman T. Kirch Building Services W.Deed Jan. 4:30 PM .369446... 1970 Pt: NE 2 SW 4 10-10-6; W 5 SE 4 SW 4 10-10-6; SE 4 NW 4 10-10-6 -330 256 159 OUNG erald A. Young, etal W.Deed. \_8:30 AM 1. Apr. .970 ..37,0380. 1 3:15 PM Lot 8 Block 2, Mrs. V. Wheeler's Add. City of Baraboo June YOUNG John B. Jr Susan A. The Baraboo National Bank Florence 356 1970 Nursing Homes, Inc. W.Deed 688 Pt:SW4SW4 Sec. 1, T9N R6E Village of Sauk City. 15 8:30 JUNGE Herman T. <u>June</u> 256 539 Baraboo Federal Savings 1970 Lot 11, Block 6, Moore & Drown's Addition to 370929 July 10 4:15 PM and Loan Association Mortgage YOUNG John A. Tonia M. the City of Baraboo.

1970 July

Mortgage

10

4:15

PM

State of Wisconsin Department 370930

of Veterans Affairs

YOUNG

John A.

Tonia M.

256 542

City of Baraboo.

Lot 11, Block 6, Moore and Drown's Addition to the

FAULTLESS RECORD I GRANTOR DATE OF RECEPTION 1. воок NO. OF INSTRUMENT DESCRIPTION OF LANDS **GRANTEE** GIVEN NAMES GIVEN NAMES SURNAME KIND OF INSTRUMEN MONTH HOUR 2. PAGE а то к Evelyn M. 371705 1970 Pt: Assessor's Lot 2 Assessor's Plat, Village of Gerald A. YOUNG Bank of Prairie du Sac-31 2:50 PM 297\_ Prairie\_du\_Sac.\_etc. Mortgage\_ Aug . Florence 1970 ..371916. -358 Herman T. Nursing Homes, Inc. JUNGE .14 8:00 ... .378. Pt: SW1 SW1 Sec. 1, T9N R6E Vill ge of Sauk City. \_W.Deed Sept. Evelyn M. 372157. 1970 358 YOUNG Gerald A. 29\_9:15 AM Land in Village of Prairie du Sac, see record. John R. Gieck, etux W.Deed. 576 Sept 1970 Sauk Prairie Cemi Assoc. Lot 11, R11, St of Lot 3, . 373023 2 \_9:45| AM 511 Rl4. Pioneer Cem. Assoc. Lot 6, Blk. 9, Lot 2, Blk 5. YOUNG, Estate Ervin Russell Young, etal Fin.\_Jdgmt \_Dec. 373099 1970 Undivided 11/15 int in NW SE NE Sec. 33-11-6. YOUNG, Estate Ervin Young 557 Cert.Term. Town of Sumpter. Stella Dec. 373166 Q.C. Deed 359 604 Florence M Herman T. 1970 JUNGE 14 8:30 Pt; SW SW Sec. 1, T9N, R6E. Village of Sauk City Dec. 1971 Feb. Lot 6, Block 1, Junge's Rodneydale Subdivision, Village 374018 .360 Florence M. Herman T. W.Deed 522 26 8:30 AM JUNGE Walter A. Kirch, etux of\_Sauk\_City,\_Being\_Pt:\_SE4\_SW4\_1-9-6. Florence M. 1971 Being Pt: SE SW11-9-6) 374047 360 Lot 8 Blk 1 Junge's Rodneydale Sub.Vil of Sauk City (Being pt: SE SW 1-9-6)
Lot 5 % St Lot 6/Junge's Rodneydale Sub.Vil.Sauk City Donald  $^{
m L}_{ullet}$  Santo 553 360 Herman\_T. W.Deed 2\_.8:30\_AM JUNGE. Mar. 374151 Florence M. 1971 11 4:20 PM 621 W.Deed James O. Becker, etux 🔹 Mar. JUNGE. Herman T. Lot 6, Block 1, Junges Rodneydale Sub., Village of Sauk City, Being Pt: SE4 SW4 1-9-6. 374731 1971 Florence M 1:55 JUNGE Herman T. Farmers & Citizens Bank Sub. Agmt. 341 Apr. Lot 7, Block 1, Junge's Rodneydale Subdivision Village of Sauk City, Being Pt: SE4SW4 Sec. 1-9-6. 374737 1971 .361 Florence M. 295 JUNGE Herman T. W. Deed 26 8:00 AM Donald Santo  $\mathsf{Apr}_{ullet}$ 1971 .375028\_ 260 Florence M. Herman T. 11 10:55 AM JUNGE \_548 \_Volume\_250\_of\_Mortgages\_on\_page\_666. Dreistein Corporation .. Satn. May\_ 375104 -..361 1971 YOUNG Della Mae Laurel B. Knight, etux Russell W. Pt: SW NE Sec. 2, TllN R6E W.Deed May 1971 14 3:35 P 578 361 375206. Florence Pt: NW SW Sec. 1, TON R6E Vil of Prairie du Sac Lots 11 & 15 w/except, Pt: Blk 2 J.M.Clifford's Suc 677 24 8:30 AM Herman Barbara J. Village\_of Prairie\_du Sac Sauk City Q.C.Deed May\_\_ JUNGE 375438... 1971 .261 of Blk 1 Riverside Sub of Village of Prairie du Sac YOUNG Francis P. Farmers & Citizens Bank 3 10:20AM 138 Mortgage June \_\_\_261 208 Florence M. Herman T. 375530 Satn. 1971 8 1:30 PM June Volume 259 of Mortgages on page 543. JUNGE Walter A. Kirch, Jr., etuk 375797 W. Deed 1971 \_\_\_362 421 Florence Pt: SW4SW4 Sec. 1, T9N, R6E, Village of Sauk City (Being Pt: SE4 SW4 Sec. 1-9-6) Hugh H. Heiney, etux 25 8:30 AM June JUNGE Herman T. Florence M. .376345. 1971 .363 Lot 5 Blk 1 Junge's Rodneydale Sub. Vil. of Sauk Cit W.Deed 20 2:40 PM 158 JUNGE Herman T. Walter\_A.\_Kirch July Florence M. .376404. 1971 -363 Herman T. JUNGE W.Deed \_223:55\_RM 204 Pt: SW4 SW4 Sec. 1, T9N R6E Village of Sauk City Daniel P. Ballweg July 262 Irene The Production Credit Association376882 1971 NEA SWA: No NWA SWA; Was Sta NW SWA Sec. 24. Tlan 4 Mortgage 377901 JUNGE 77 Duane H. of Baraboo Aug. E of Lots 7 & 8 Block 20, Original Plat of the Evelyn M. 1971 W. Deed 648 Gerald A. 12 | 8:30 AM Village of Sauk City. YOUNG Clayton Bohle Oct. 366 423 37,9292 1972 Pt: Assessor's Plat Lot 16, Assessor's Plat W. Deed Village of Prairie du Sac. 3 8:30 YOUNG Amy Gerald A. Young, etal Jan. Pt: Lot 8 Blk 2 Hubbard's Add Vil.Pr.du Sac. Pt: 380533 1972 Assessor's Lot 2 Assessor's Plat Vil. Pr. du Sac al 1 36-10-6. 10 11:00 AM Gerald A. Mortgage YOUNG Bank of Prairie du Sac. Apr. Lot 9 Blk 1 & Lot 11 Blk 2 Junge's Rodneydale Sub Florence The Housing Authority of 381686... 1972 Herman T. JUNGE the Village of Sauk City Option\_ 2\_\_3:00\_ -7.3to Village of Sauk City June\_ .382397. 1972 Gerald A. 5 11:00 YOUNG. Etal Stanley Marx, etux W.Deed Pt:: Assessor's Lot 16 Assessor's Plat Vil Prairie July Florence 382663 1972 .369 JUNGE Eunice C.Becker Herman T. July 17 12:10 PM W. Deed Pt: Lot 1 Blk 2 Junge's Rodneydale Sub to Vil Sauk City .691. Village of Sauk City. Florence -383142-1972 ---370 Herman T. David A. Fluegel, etall Lot 9 Blk 1 & Lot 11 Blk 2 Junge's Rodneydale Sub Lot 2, w/except. Block 2, Junge's Rodneydale Sub. Village of Sauk City, being Pt: SE SW Sec. 1-9-6. JUNGE -289 **371** .8-|-3:45- M Aug. 1972 Florence W.Deed JUNGE 7 11:15 AN Herman T. Sept. Carl R. Johnson, etux 1972 385277... Florence M. dfdts 2:35 PM Pt: Lot 4 Block 1, Rodney Dale Sub. Vil. Sauk City 243 Jerome R. Bartelme, etal/ Lis Pens. JUNGE, Ptffs. Herman T. Nov. \_3 Land Cont int(Lloyd A. Pansing etux) Pt: NE4 SW4 Sec. 385559. 1972 10.TION ROE In Sumpter Pt: SENWA NEW SW/10-10-6 16 | 11:09 YOUNG, Estate Gerald A. Young, etal Fin.Jdgmt.  $Nov_{\bullet}$ Sparta Federal Savings 386337 1972 -640 Lot 40 Yellow Thunder Valley Sub. Town of Delton-YOUNG. Hallie M. Robert F. Mortgage\_ Dec. . 27. .9:00 AM and Loan Association-Florence M. 386398... 1973 UNGE Herman T. Jerome R. Bartelme, etux W. Deed 2\_10:15\_AM Pt:\_Lot\_4, Blk.\_1, Rodneydale\_Sub.\_Vil.\_Sauk\_City Jan. Florence M. Volume 5 of Lis Pendens on page 243. .386399 1973 373 Jermme R. Bartelme, etal Dischg. L. Per. Jan Herman T. JUNGE, Ptffs. 2 10:15 Pt: Lot 4, Blk. 1, Rodneydale Sub., Village Sauk City 174 AM. 1973 Feb. Pt: SEAWA & NEASWA Sec. 10, TION, ROE, Town of Sumpter 386951 W. Deed 373 620 2 8:30 YOUNG, Etal Gerald A. Lloyd A. Pansing, etux Pt: NE SW Sec. 10, TION, ROE, Town of Sumpter, etc. 1 Co-op Corn Crib w/high pitch roof. Empire Credit Company Div. 56423 1973 Mar. FILED 6 8:30 AM M.E. Irene JUNGE Duane H. SEINE Sec. 24. TI2N, RLE. f Sioux Steel Co. Fin.St. 1973 .376 .389507 Lot 7. Seymours Add. City Reedsburg. YOUNG, Estate LaVerne J. 19 2:10 186 Christina Young Ord. Sum. Set. June PM . 389539.. 1973 376 e tux Alice Joseph F. Kaiser, Jr. June 21 1:30 PM 201 Pt: SWANE' Sec. 7, T8N, R3E. YOUNG, Etal L.Contr. 377 390681 1973 W. Deed Rep. James M Glen A. Betthauser, etux 17 10:00 AM 305 Pt: Lots 2 & 3 Blk. 14, Mott's First Add. City Reedsburg. YOUNG, Est. by Per. Aug. 378 Christina M. 391317 1973 Albert L. W.Deed 25 378 88 Young Robert G. Vogel, etux Sept. 17 10:05 AM Lot 7. Seymour's Add., City of Reedsburg, pt. N-NE1, 10-12-4. 1973 391419 Florence M. Village of Sauk City Junge W.Deed Sept. 19 Lot 30, Plat of Grandview, Sauk City, being pt. Swas, 1-9-6 Herman T. 392586 1973 Pt: Lots 2 & 3 Block 14, Mott's First Addition to the James M. Young Baraboo Federal Savings ord.Sum.Set 393615 Nov. 197 16 3:00 PM 199 280 Meta L. City of Reedsburg. YOUNG, Estate Lots 40 & 41 First Add. St. Clare Acres Sub. City Baraboo. and Loan Association Mortgage 31 3:52 23 YOUNG A. Shirley Jan. 393864 1974 Florence M. Lots 5 & 6 of Junge's S.& R. Sub. located NW L SW L Sauk Prairie Evangelical JUNGE erman T. Free Church W. Deed 25 2:31 PM 537 Sec.1, T9N, R6E, Vil. Prairie du Sac. Feb. Lot 12 of Junge's S. & R. Sub. in  $NW_{4}^{1}SW_{4}^{1}$  Sec. 1, Florence Sauk Prairie Evangelical 393895 1974 t Feb. JUNGE Herman T. Free Church L. Contrac 26 11:02 AM 561 T9N, R6E Vil. Prairie du Sac Lot 8 Junge's S&R Sub. in  $NW_{II}^{1}SW_{II}^{1}$  Sec. 1, T9N, 394472 381 197 Florence W.Deed 394587 R6E. Village Prairie du Sac JUNGE Donald J. Gattshall, 12:45 <u>HermanT.</u> Lot 1 Grandview Plat in the SW SW Sec. 1, T9N, Florence Lester S. Nachreiner, etux W.Deed Apr. 9 1:30 PM 347 JUNGE R6E, Vil. Sauk City. HermanT. 394654 197 Pt: Lot 8 Blk 2 Hubbard's Add. Vil. Prairie du Sac Bank of Prairie du Sac Mortgage Pt: Assessor's Lot 2 Assesssor's Plat Vil. Prairie du Sac, etc. YOUNG Marilyn L Apr. 12\_9:00 AM Gerald A.

DO LOCATE NAME BY REFERENCE TO KEYTABLE IN FRONT OF THIS SECTION.

FAULTLESS RECORD INDEX						1	
SURNAME	GIVEN NAMES A TO K	GIVEN NAMES L TO Z	GRANTEE	1. NO. OF INSTRUMENT 2. KIND OF INSTRUMENT	MONTH DAY HOUR OFDA		DESCRIPTION OF LANDS
JUNGE	Florence Herman T.		Sauk-Prairie Evangelical Free Church	396961 W. Deed	1974 June 20 11:22 A		Sec. 1, T9N, R6E, Vil. Prairie du Sac
YOUNG	John B.,Jr.	Susan A.	The Baraboo National Bank	396182 Mortgage	1974 June 26 2:17 PM	282 4 377	Pt: $SE_{\mu}^{1}SW_{\mu}^{1}$ Sec. 20, Tl2N, R6E
JUNGE	Florence	~upail Re		396307	1974	383	Lot 1, Junge's S & R Sub. loc. NW2SW2. Section 1.
	Herman T. Connie L.		Village of Prairie du Sac	W.Deed 396420	July 2 11:30 AM 1974 July 9 1:52 PM	282	T9N, R6E, Village of Prairie du Sac.
XONIG	Jackie D.	·	Bank of Spring Green	Mortgage 396879	1974	383	
YOUNG	John B., Jr.	Susan A.	Gary D. Crawford, etux	W. Deed 397888	Aug. 2 10:30 AM	284	Lot 8, Block 2, Wheeler's Add. to City of Baraboo.
YOUNG	Arnita E.		Lauren C. Raschein, etux	Satn. 398468	0ct. 1 8:30 AM	284	Volume 243 of Mortgages on page 416. Lot 7 & Pt: Lot 8 Blk 1 Simon's Add. Vil. Prairie du
YOUNG	Gerald A. Florence	Marilyn L		Mortgage 398900	1974	1 689 386	Sac. Pt: Assessor's Lot 61 Assessor's Plat, etc.
JUNGE	Herman_T.		Village of Prairie du Sac	W. Deed 399593	Dec. 6 8:30 AM	386	ot 1 Junge's S&R Sub. in $NW_{\frac{1}{4}}^{\frac{1}{4}}SW_{\frac{1}{4}}^{\frac{1}{4}}$ Sec. 1, T9N, R6E,/
YOUNG	Hallie M.	Robert F.	Lyman O. Trachsler, Jr.,	tux W. Deed 399655	Jan. 31, 9:50 AM	1 598 386	Lot 40 Yellow Thunder Valley Sub. Tn. Delton.
YOUNG	Alice Connie L.		Joseph F. Kaiser, Jr., etux	W. Deed	Feb. 5 8:30 AM	651	Pt: $SW_{\mu}^{1}NE_{\mu}^{1}$ Sec. 7, T8N, R3E
YOUNG	Jackie D.		Bank of Spring Green	399742 Mortgage	1975 Feb. 13 11:00 AM	1 112	Walots 4,5,6, Blk 23 Orig. Plat Vil.Spring Green
JUNGE	Florence M Herman T.	1•	Lloyd R. Mattix, etux	400168 W. Deed	1975 Mar. 19 9:55 AM	387	Lot 2 & 3 Plat of Grandview Vil. Sauk City in $SW_{4}^{\frac{1}{4}}$ Sec. 1, T9N, R6E, etc.
	Approximate communication and approximate and		The Federal Land Bank of	400390	1975	286	Pt:NEtSWt; Pt:SWtSWt; Pt:NWtSWt Sec. 13, Pt:SEt
JUNGE	Duane H.	M.E. Irene	Saint Paul	Mortgage	Apr. 3 2:15 P		Sec.14; $NE_{\downarrow}^{1}SW_{\downarrow}^{1}$ ; $N_{2}^{1}NW_{\downarrow}^{1}SW_{\downarrow}^{1}$ ; $SW_{\downarrow}^{1}NW_{\downarrow}^{1}SW_{\downarrow}^{1}$ Sec.24, T12N, R4E.
YOUNG		Michele I. Richard E.	Baraboo Federal Savings and Loan Association	402385 Mortgage	1975 Aug. 4 1:45 PM	288	Pt: NE <sup>1</sup> / <sub>4</sub> Sec. 32, Tl2N, R5E.
YOUNG	Gerald A.		James J. Kleinedler, etc	402623	1975 Aug. 18 2:00 P	389	Pt: Assessor's Lot 2 Assessor's Plat Vil. Prairie du Sac in Sec. 36, TlON, R6E etc.
`				403111	1975	390	
•	Arnita E. Florence			Power_Atty. 404103	Sep. 16 8:30 AM	391	$SE_{\mu}^{1}SE_{\mu}^{1}$ , Sec. 3-10-5, Town of Honey Creek. Lot 3 Junge's S & R Sub. in $NW_{\mu}^{1}SW_{\mu}^{1}$ Sec. 1,
JUNGE Atty in Fa	Herman T.		Richard C. Rach, etal	W. Deed	Nov. 6 8:30 AM	224	T9N, R6E, Vil; Prairie du Sac
YOUNG, Etal, by /	Arnita E.	Mary A.	Arno Brendemuehl, etal	404214 Land Contr 404566	1975 Nov. 12 3:55 PI	391 294 391	SE <sup>1</sup> <sub>4</sub> SE <sup>1</sup> <sub>4</sub> Sec. 3, TlON, R5E, Tn. Honey Creek
YOUNG		Mary A. Richard	William M. Metcalf, etu	w. Deed	Dec. 3 8:30 AM	539	Pt: NW\(\frac{1}{4}\)NW\(\frac{1}{4}\) Sec. 27, T13N, R5E  Lot 7 Pt: Lot 8 Blk 1 Simon's Add. Vil. Prairie du Si
YOUNG	Gerald A.	Marilyn L.	Bank of Prairie du Sac	405940 Mortgage		1 14	Pt: Assessor's Lot 61 Assessor's Plat, etc.
YOUNG	Gerald A.	Marilyn L.	Bank of Praririe du Sac	406053 Mortgage 406146	1976   8:30 AM	101 168 101	Lot 7 Pt: Lot 8 Blk 1 Simon's Add. Vil. Prairie du Sa Pt: Assessor's Lot 61 Assessor's Plat Vil. Prairie e Sauk City
JUNGE	Florence M. Herman T.		Lester S. Nachreiner, etux	W. Deed	1976 Mar. 12 1:14 PM	297	Lot 8 Grandview Plat in SW 1 Sec. 1-9-6 Vil./
YOUNG	Gerald A.	Marilyn L.	Richard L. Fallack, etux	406500 W. Deed 406767	1976 Apr. 5 1:10 PM	101 811 102	Lot 1 Blk. C Carlyn Sub. Vil. Prairie du Sac
_YO <b>U</b> NG	Gerald A.	Marilyn L	Richard L. Falleck, etux General Telephone		197 <b>6</b> Apr. 16 11:40 A		Lot 1 Blk C Caryln Sub. Vil. Prairie du Sac
JUNGE	Duane H.	M.E. Irene	Company of Wisconsin	Esmt.	Apr. 26 8:30 AM	435	E2NE4SW4 Sec. 24, T12N, R4E
JUNGE	Florence Herman T.		_Oakwood, Inc.	408329 W. Deed			
YOUNG	George J.	Candra "	Roger D. Young, etux	408671 W. Deed 408672	1976 July 14 8:30 AM	105 1 119 104	Lot 67 Plat of Pineland Unit III Tn. Spring Green in NEUSER Sec. 7, T8N, R3E Lot 67 Plat of Pineland Unit III Tn. Spring
YOUNG	Florence M.	Sandra K. Roger D.	Richland Center Federal Savings and Loan Associati		July   14   8:30 AM	1 120	Green in NE <sup>1</sup> <sub>4</sub> SE <sup>1</sup> <sub>4</sub> Sec. 7, T8N, R3E
JUNGE	Herman T.		Sungate Realty, Inc.	W. Deed	1976 Aug. 20 8:30 AM	378	Lot 14 Junge's S&R Sub., Vil. Prairie du Sac
YOUNG		Sandra K.	Richland Center Federal Savings and Loan Association	411168 n Mortgage	1976 Nov. 12 8:30 A	108	Lot 67 Plat of Pineland Unit III Tn. Spring Green in NEuSE4 Sec. 7, T8N, R3E
	Kathleen George Jr.		Farmers & Citizens Bank	412016 Mortgage	1976 Dec. 23 3:52 PM	110	Pt: SW <sup>1</sup> / <sub>4</sub> NW <sup>1</sup> / <sub>4</sub> Sec. 11-9-6 Tn. Prairie du Sac
YOUNG	Kathleen D. George W., J	r.	Farmers & Citizens Bank	412577 Mortgage	1977 Jan. 24 2:26 PM	111	Lot 1 Cert. Surv. 231 Vol. 2 Cert. Surv. Page 231 Pt: SWUSEL Sec. 6, T9N, R6E
YOUNG	T. GOOTEC W	Patsy J.	Western Federal Savings	412784	1977	111	
YOUNG, Est.	Tohn M	T. Richard	and Loan Association Helen I. Young	Mortgage 412842 Ord.Sum.Set	Feb. 7 10:00 A 1977 Feb. 9 2:20 Pi	1111	Lot 6 Roloff's Add. City Reedsburg
YOUNG, Est.	John M.	,		413190	1977	112	Lot 14 Blk 1 Peck's Sub. City Baraboo  Power of Attorney - See Record
in Fact	Elizabeth		Rose Breunig	Pr.Atty 413191	Mar. 2 11:03 AM	112	Power of Attorney - See Record  Pt: Lots 14, 15, 16 Block 4 Turner & Grubb's Add.
YOUNG, by Atty/	Elizabeth	Mom	Lauren C. Raschein, etux	W. Deed 413582	Mar. 2 11:03 AN	112	Vil. Sauk City
YOUNG, Est.	Goorge	Mary	Anton L. Young	Appl.Tran. 413787	Mar. 25 8:30 AM	113	Pt: SWLNWL Sec. 11-9-6 and
YOUNG	George, Jr. Florence M. Herman T.		Allen Weiland John Molis, etal	Land Cont. 413826	1977	113	Lot 11 Junge's S & R Sub., loc. NW#SW#, Sec.
JUNGE	Herman T. Florence Herman T.		John Molis, etal  George K. Shalabi, etux	W. Deed 414025 W. Deed	Apr. 6 8:30 AM 1977 8:30 A	113	1-9-6, Vill. Prairie du Sac. Lot 9 Junge's S & R Sub. in NWHSWH Sec. 1, T9N. R6E, Vil. Prairie du Sac
JUNGE	Florence	<u> </u>		414160	Apr. 18 8:30 A	113	Lot 10 Junge's S & R Sub. in NW SW Sec. 1, T9N,
JUNGE	Herman T. Barbara Francis		John J. Ganser, etux	W. Deed 414397 W. Deed	Apr. 25 8:30 AM 1977 May 3 8:00 AM	1 664 114 1 63	R6E, Vil. Prairie du Sac Lots 14 and 15 w/except. Blk 2 J.M. Clifford's
YOUNGYOUNG, Est.	Francis	Lorena	Gerald R. Bethke, etux Gerald Young	W. Deed 415302 Cert. Term.	1977	115	Sub. of Blk 1 of Riverside Sub. Vil. Prairie du Sac NE; SZNW; NW; SW; WZSE; Sec. 7, T9N, R3E
The second section of the section of th	Diene **		The Federal Land Bank	415486	1977	115	
JUNGE	Duane H.	M.E. Irene	of Saint Paul	Mortgage 415880	June 14 8:45 AM	116	NELSWL, NENWLSWL, SWLNWLSWL, Sec. 24-12-4.  NELSWL, NWLSWL, pt. SWLSWL, Sec. 13;
JUNGE	Duane H.	M.EIrene_	'	Land Cont.	June 28 8:30 AM	116	pt. $SE_{\frac{1}{4}}$ , Sec. 14, all 12-4. Lot 4 Junge's S & R Sub. in $NW_{\frac{1}{4}}SW_{\frac{1}{4}}$ Sec. 1, T9N,
JUNGE	Herman T.	,	Walter A. Kirch Baraboo Federal Savings	W. Deed 416245	July 8 8:30 AI 1977 July 13 L1:55 AM	M 802 117	R6E, Vil. Prairie du Sac Lots 40 & 41 First Add. St. Clare Acres Sub. City of Baraboo being Pt: SW L Sec. 36-12-6
YOUNG	A. Shirley		and Loan Association	Mortgage	July  13  11:55  AM	22	CICY OF BATABOO BEING Pt: SWANEA Sec. 36-12-6



GENERAL INDEX-GRANTOR LOCATE NAME BY REFERENCE TO KEYTABLE IN FRONT OF THIS SECTION 98-B GRANTOR DATE OF RECEPTION NO. OF INSTRUMENT воок DESCRIPTION OF LANDS GRANTEE GIVEN NAMES KIND OF INSTRUMEN GIVEN NAMES A TO K HOUR 2. PAGE SURNAME Florence M. 416350 Lot 2 Junge's S&R Sub. loc. NW\$SW\$, Sec. 1-9-6, 164 Norman E. Wagner W.Deed 18 | 11:35 | AM Village of Prairie du Sac. Herman T. July JUNGE Lot 67 Plat of Pineland Unit III Town of Spring Green loc. NEUSEU, Sec. 7-8-3. 117 Sandra K. Richland Center Federal 416437 1977 291 YOUNG Roger D. Savings & Loan Association July 21 8:30 AM Mortgage 117 765 Lot 7 Junge's S&R Sub. in  $NW_{\overline{\mu}}^{1}SW_{\overline{\mu}}^{1}$  Sec. 1, T9N, Florence M. 416731 1977 Sauk Prairie Herman T. 2 8:30 AM JUNGE Evangelical Free Church Land Contr Aug. R6E, Vil. Prairie du Sac 119 417893 Alva 1977 8:30 486 16 W. Deed Sep. AM Land in Vil. Prairie du Sac - See Record Otto Bloechl, etux John F. YOUNG 418086 1977 119 Lot 18 Junge's S & R Sub. in  $NW_{4}^{1}SW_{4}^{1}$  Sec. 1, Florence Herman T. W. Deed 23 830 784 Walter A. Kirch Sep. TON, ROE, Vil. Prairie du Sac JUNGE Connie L. 418357 1977 120  $W_{\overline{2}}^{1}$  lots 4,5,6 Blk. 23 Orig.Plat Vill. Spring Green. Jackie D. Bank of Spring Green Mortgage Oct. 2:30 PM 220 YOUNG Florence M. 418412 120 Lot 13 Junge's S & R Sub. loc.  $NW_{\overline{u}}^{1}SW_{\overline{u}}^{1}$ , Sec. 1977 294 121 JUNGE Herman T. 6 W.Deed 419388 1-9-6 Vill. Prairie du Sac. Edward N. Drab, etux 2:30\_PM Oct. 15 10:25 739 W. Deed Lot 12 Blk 1 Warren's Second Sub. City Baraboo Helen J. Robert D. Raymond L. Wagner, etux Nov. YOUNG 419402 1977 121 764 Nov. 15 3:15 PN Robert D. The Baraboo National Bank Mortgage Lot 45 John Hoppe Sub. City Baraboo YOUNG Helen J. Lot 16 Junge's S & R Sub. in NW SW Sec. 1, 419405 121 1977 Florence M. 769 TON, ROE, Vil. Prairie du Sac 8:30 MA Nov. 16 JUNGE Herman T. Gregg M. Coenen, etux W. Deed Florence M. Iot 15 Junge's S & R Sub. loc. NW4SW4, Sec. 1-9-6 Vill. Prairie du Sac. 1977 419995 JUNGE Herman T. John J. Ganser, etux W. Deed 15 1:45 PM Dec. 420208 123 #t:Waseaswa ; Seanwa; Neaswa; Pt: Seaswa Sec. 10, 1977 28 8:30 Russell Moely, etux Land Contr Dec. TION, R6E, w/except. YOUNG, Etal Gerald A. The Federal Land 420544 1978 123 Gerald eamor.Agmt. 12 3:00 PM 503 Volume 223 of Mortgages on page 473. YOUNG Bank of Saint Paul Jan. Lot 19 Junge's S & R Sub. in  $NW_{\overline{4}}^{1}SW_{\overline{4}}^{1}$  Sec. 1, T9N, R6E, Vil. Prairie du Sac 1978 123 670 420666 FlorenceM. W. Deed 20 8:30 Walter A. Kirch ΑN Jan. JUNGE Herman T. 1978 421165 124 Lot 1 Cert. Surv. 231 Vol. 2 Cer. Surv. Page 231 Kathleen D. George W., Jr 16 8:30 429 AM in SWisEi Sec. 6-9-6, Tn. Prairie du Sac W. Deed Feb David H. Haag, etux YOUNG Florence M. 421325 1978 124 Sauk City Electric and Pt: Lot 14 & 29 Grandview Add. Vil. Sauk City Herman T. Water Department Feb. 23 1:17 PM 719 JUNGE Esmt. 1978 Lot 21 Junge's S & R Sub. loc.  $NW_{\overline{\mu}}^{1}SW_{\overline{\mu}}^{1}$ , Sec. 422108 125 Florence 1-9-6 Vill. Prairie du Sac.
Lot 67 Plat of PinelandUnit III Tn. Spring Green
in NEuSEu Sec. 7, T8N, R3E 854 Durlin Construction, Inc. Herman T. Mar. 30 9:35 AM. JUNGE W.Deed 126 210 Richland Center Federal 1978 422314 Sandra K. Apr. |11 8:30 AM Roger D. Savings and Loan Association Mortgage YOUNG 423839 128 Lot 20 Junge's S & R Sub. in  $NW_{4}^{1}SW_{4}^{1}$  Sec. 1, 1978 Florence 670 Walter A. Kirch W. Deed 8:30 AM T9N, R6E, Vil. Prairie du Sac June 7 JUNGE Herman T. 128 423844 1978 Lots 10, 13, 20, 28 Grandview Plat in  $SW_{\frac{1}{4}}SW_{\frac{1}{4}}$ Florence 676 W. Deed 7 11:15 AM JUNGE Herman T. Oakwood, Inc. Jun Sec. 1, T9N, R6E, Vil. Sauk City 425208 130 1978 8:30 760 Satn. 2 ΑM Volume 243 of Mortgages on page 414 YOUNG Arnita E. Howard B. Lundgren, etux Aug. 426102 1978 132  $\mathbb{W}_{2}^{1}$  Lots 4, 5 & 6, Block 23, Original Connie L. Plat, Vil. of Spring Green. 6 8:30 AM 204 C.R.E.S.Agt Sep. YOUNG Jackie\_D. Bank of Spring Green 132 804 426531 1978 Robert William Schluter Pt.  $NE_{\overline{u}}^{1}NE_{\overline{u}}^{1}$ , Sec. 8 &  $SE_{\overline{u}}^{1}SE_{\overline{u}}^{1}$ , Sec. 5-9-4. YOUNG, etal W.Deed 21 11:15 AM Sep. 426532 132 1978 805 Pt. lot 1 Blk. 4 Orig. Plat Vill. Plain. Robert William Schluter Sep. 21 11:15 AM W.Deed YOUNG, etal 134 304 Lot 4 Plat of Clemens Sub. in NW4SW4 Sec. 1, T9N, R6E, Vil. Prairie du Sac Alva C. 427478 1978 John F. W. Deed 2 8:30 YOUNG Robert E. Morschhauser, et x Nov. 135 318 428082 Connie L. 1978 Nov. 24 8:30 AM W2 Lots 4,5,6 Blk 23 Orig. Plat Vil. Spring Green Jackie D. Bank of Spring Green Mortgage YOUNG 428377 135 800 Mary J. 1978 7 PM William H. Harrell, etux 3:42 JUNG Larry A. Land Contr Dec. Pt:  $SW_{4}^{1}SE_{4}^{1}$  Sec. 5, T13N, R6E Lot 7 Plat of Grandview in SW1SW1 Sec. 1. 429134 1979 Florence M. T9N, R6E, Vil. Sauk City 16 David J. Ederer, etux W. Deed 8:30 AM 91 JUNGE Herman T. Jan.  $NW_{\perp}^{1}NW_{\perp}^{1}$  Sec. 18;  $SW_{\perp}^{1}SW_{\perp}^{1}$  Sec. 7, T9N, R3E;  $NE_{\perp}^{1}SW_{\perp}^{1}$ 429600 137 787 State of Wisconsin Depart-1979 ment Trade, Agri.,etc.etal Feb. Farm.Pres 12 8:30 AM Sec. 7, T9N, R3E, etc. Gerald YOUNG, Etal 430604 1979 Pt:  $NE_{4}^{1}NW_{4}^{1}$  Sec. 8, T9N, R4E 1:42 310 Q.C.Deed Apr. 4 YOUNG Robert L. Young, etal Anton L. Lots 14, 16, 17, 18 Gradview Plat in  $SW_{\overline{\mu}}^{1}SW_{\overline{\mu}}^{1}$  Sec. 1, T9N, R6E, Vil. Sauk City 430605 1979 Florence M. Herman T. W. Deed 4 JUNGE 2:20 PM Oakwood Inc. Apr. Wis. Dept. of Agriculture, 430764 1979 NEជSWū, NWūSWū, Pt. SWūSWū, Sec. 13; Pt. SEū, Sec. 14-12-4. M.E. Irene Apr. 13 8:30 AM 543 Pt. NETSET, Sec. 17-11-4. NETSWT & SETSWT, Sec. 26-12-4, etc. Trade & Consumer Prot., etalFarm.Pres JUNGE, etal Duane H. 431075 1979 140 Lot 7, pt. lot 8 & pt. Assessor's lot 61 Vill. Prairie du Sac. Frac. NW 1 NW 1, Sec. 3 & SE 1 NE 1, Sec. 4-10-6 Marilyn L. Floyd L. Pelanek, etux 30 8:30 AM YOUNG Gerald A. Apr. W.Deed 70 General Telephone 1979 140 431089 30 11:58 AM Russell W. \_\_93. YOUNG, etal Company of Wisconsin Easement Apr. Town Sumpter. 1979 140\_ 431240\_ Marilyn L. Bank of Prairie du Sac Gerald A. Mortgage Lot 41 Summer Oak Coves Town Merrimac. YOUNG 11:40 AM 291 May\_ 1979 140 Lots 34 & 35 1st Add. Plat of Grandview Vill. 431535 Florence M. 16 | 8:30 AM Lloyd R. Mattix, etal Sauk City loc.  $SW_{\mu}^{1}SW_{\mu}^{1}$ , Sec. 1-9-6. W.Deed May JUNGE\_ Herman T. 1979 Lot 22 Grandview Plat loc.  $SW_{4}^{1}SW_{4}^{1}$ , Florence M. 431703 141 .8:30 AM May 23 Herman T. Gordon R. Culver, etux Sec. 1-9-6 Vill. Sauk City. W.Deed 432053 1979 141 6 8:30 AM 606 146 616 Asgmt.L.C. 435147 YOUNG George\_W.\_Jr Farmers & Citizens Bank June Reel 113, Image 129. 1979 in Fact/Arnita E. 18 PM W. Deed Oct. 2:17 SELSEL Sec. 3, TION, R5E, Tn. Honey Creek Arno Brendemuehl, etal YOUNG, Etal, By Atty 146 1979 Connie L. 435362 W2 Lots 4,5,6, Blk 23 Orig. Plat Vil.Spring Green 29 8:30 Jackie D. 935 AM YOUNG Bank of Spring Green C.R.E.S.Agt . Oct 436082 148 1979 Michele I Land Contr 437701 Dec 1980 173 150 Pt  $NE_{ij}^{1}$  Sec 32 Tl2N R5E YOUNG Richard E \_3 11:45 Craig A Schroeder, etux T Richard Patsy J Young ~807 Lot 6 Roloff's Add City Reedsburg YOUNG Q C Deed 11 9:50 AM Mar Lot 67 Plat of Pineland Unit III Tn. Spring Green Sandra K. 439382 1980 8:30 AN W. Deed 2φ Dennis J. Halgren, etux June in  $NE_{4}^{1}SE_{4}^{1}$  Sec 7, T8N, R3E YOUNG Roger D. 1980 The First National Bark 439863 154 Paul S/ YOUNG July 18 3:20 PM 313 Pt.  $SE_{4}^{1}$  Sec 34, Tl2N, R6E and Trust Co. of Baraboo Mor tgage Lots 11,12,15,19 & 29 Grandview Plat loc. SW中SW中, 1980 441581 Florence M. Oakwood, Inc. Oct. 15 2:00 PM Sec. 1, T9N, RoE Vill. Sauk City. JUNGE Herman T. W.Deed  $NE_{\overline{4}}^{1}SW_{\overline{4}}^{1}$ ; pt.  $NW_{\overline{4}}^{1}SW_{\overline{4}}^{1}$ ; pt.  $SW_{\overline{4}}^{1}SW_{\overline{4}}^{1}$ , Sec. 13; pt.  $SE_{\overline{4}}^{1}$ , Sec. 14, Tl2N, R4E & Pt.  $NE_{\overline{4}}^{1}SE_{\overline{4}}^{1}$ , 17-11-4 etc. 158 747 159 State of Wis. Dept. of 1980 442455

Ag, Trade & Con.Prot., etal Ohio Medical Employees

Credit Union

M.E. Irene\_

Nita

Duane\_H.\_\_

Gary W.

FarmPres 442636

Mortgage

Dec. 1980

Dec.10

1

8:30

10:30

AM

 $-Pt.-SW_{4}^{1}NE_{4}^{1} \& SE_{4}^{1}NW_{4}^{1} Sec 12, T9N, R6E$ 

JUNGE,\_etal

YOUNG

DO LOCATE NAME BY REFERENCE TO KEYTABLE IN FRONT OF THIS SECTION.

	FAULTLESS RECORD INDEX SURNAME	GRANTOR GIVEN NAMES	GIVEN NAMES	GRANTEE	1. NO. OF INSTRUMENT 2. KIND OF INSTRUMENT		OF R	ECEPTION	PART OF DAY	1. BOOK 2. PAGE	H. C. MILLER CO., MILWAUKEE Y-00384  DESCRIPTION OF LANDS
		A TO K	L TO Z	Gladys H. Kanelke	365892	1969				357	Land in the City of Baraboo, see record.
	KAPELKE, Estate  KAPELKE, Estate	Racaldinax	Max L.	Gladys H. Kapelke Geraldine P. Kapelke	t) 366267	1969 i July	22	9:20	AM	351 404	An Interest as Purchaser under L.C. From Nettie
	KAPELKE, Estate	***	Walter	Virginia Wargula, etal	375954 Order Sum. Assign.	1971 July	2	11:10	AM	568	Pt: SE SW Sec. 36, Tl2N, R6E, etc.  1/6 int in Pt: SE SW ; Sec. 36, Tl2N R6E.
·	KAPELKE, Etal	Helen Harold		Audrey_JSprecher,_etal	376142 W.Deed 388259	1971 _July	13	1:55_	PM	362 728_ 375	1/0 int in rt. Seg Swa; Sec. 30, Tien ros.
	KAPELKA, Estate		Ruth		388259 Cert. Term. 388594 W. Deed	1973	19	11:00	A	375 375	Lot 14, Blk. 1, Litchfield Add. City Baraboo.
	KAPELKE	Gladys H.	· .	Manny H. Bolz, etux	W. Deed	May	4	4:05	PI	300	Land in the City of Baraboo - See Record.
								·-··			
									_		
		`E									
· .	-			·						***********	
		٠.									
		-		·							
		. The state of the				and the second s					
							-				
								, a			
	-	describedaments de apostoque assistentes estatos estat	- Albert - Albert Advisor - Albert Advis								
	, -										
1											
		Norman discourse many and all states are a second of the s		,		· ·					
		again gain an All and an again to an again the anni an again		;							
				,							
								1000.0 \$0.000.0 \$0.000.00			
				. ^							
		an annual select again in material and a select and a select an annual selection of the sel				F 16 MOLENBURY	,		±		
		and an ambiguity design of the second section of the section of	pagasannag njagasan in, njamini a visike kakendoorisele se						-	The second section of the second second	
							,				
											<del>.</del>
										- 444	
		-									
-	·									,	
						· · · · · ·					
										I	II C

TO LOCATE NAME BY REFERENCE TO KEYTABLE IN FRONT OF THIS SECTION.

	FAULTLESS RECORD INDEX	GRANTOR							<del>_</del>		H. C. MILLER CO., MILWAUKEE Y-88384
	SURNAME	GIVEN NAMES A TO K	GIVEN NAMES L TO Z	GRANTEE	1. NO. OF INSTRUMENT 2. KIND OF INSTRUMENT	MONTH	DAY	HOUR	PART DF DAY	1. BOOK 2. PAGE	DESCRIPTION OF LANDS
	KAHN	Joann David L.		Lawrence L. Houghton etux	348915 W•Deed 349097	1966 Mar. 1966	8	11:15	AM	<b>328</b> <b>321</b> 234	#art: NW4SW4 Sec. 11, T9N, R6E.
	KAUN	Genevie M.	William D.Jr.	Mary Lane Stanton, by Gdn.			22	8:30	AM		Part: Lot 1, Block 4, Titus Add. to city of Reedsbur
	KAUN	Helen		Robert Rott	Receipt	July		10:45	AM	81	W\frac{1}{2}NW\frac{1}{4}Sec. 27, T13N, R2E; part SE\frac{1}{2}NE\frac{1}{4}Sec. 28, T13N, R2E; S\frac{1}{2}SW\frac{1}{4}; NW\frac{1}{4}SW\frac{1}{4}; Sec. 22, T13N, R2E.
	K AUN	Helen Arnold		Northern Natural Gas	351132 Easement		4_	8:30	AM	33 <b>1</b> _313	Part SE corner NE SW Sec. 6, Tl2, R4; SE NE Sec. 1, Tl2, R3.
	KAUN	John I	Marie	Arnold Kaun, etux	351705 Satn•	1966 Sept. 1967	7	8:30	AM	236 676 238	Volume 211 of Mortgages on Page 97.
	KA UN	Harold	Selma	Farmers & Merchants Bank	353347 Mortgage	Jan.	19	8:30	I II-		Lot 15, Seymour's Addition, City of Reedsburg.
	_KAUN	Hulda _Albert	Torres	Lorin_AKaun,_etux	353544 W•Deed		1_7_	_8:30.	AM .	25	No NW4 Sec. 21 T11N R3E. And No SE & SW4 NE 4 of Sec. 16, T10N R3E Town of Bear Creek.
_	KAUN		Lorraine Lorin A.	Albert Kaun_etux	-353545 -Mortgage-	1967 Feb	_7_	-8:-30	AM	-715	Ng NW4 Sec 21, T11N R3E and SW4 NE4 Sec. 16, T10N R3E.
	KAUN		Lorraine Lorin A.	James L. M. Gillespie Jr.	W.Deed	Mar.		8:40		523	No SE SE Sec. 16, TION, R3E, Town Bear Creek.
	KAUN		Lorraine Lorin A.	James L.M. Gillespie Jr.	355093 W.Deed			2:30	PM		Pt: N's SE' 16-10-3 Town of Bear Creek
	KAUN		Lorraine Lorin A.	William Johnson, etux	_355094 _Q.C.Deed	1967 June		2:30_F	M_	337 220	Pt: NW4 SE4 16-10-3 N2 NW4 Sec. 21; SW4SW4 Sec. 23; N2N2NW4; S2NW4NW4-
			Lorraine Lorin A.	Federal Land Bank of St.Pa		1967 June	1	_4:00_	.	604	N'z NW'a Sec. 21; SW'aSW'a Sec. 23; N'zN'zNW'a; S'zNW'NW'a- part; Sec. 26; All TllN, R3E;
	KAUN	Hilda	Louis	Harold Schroeder, etux	355665 Satn.		17+	1:30	PM	241 284	Volume_191_of_Mortgages_on_Page_205.
	KAUN	Harold	Selma	Farmers & Merchants Bank	Mortgage	1968 Feb.	5	8:30	MM	244 337	Lot15 Seymour's Add., City of Reedsburg
	KAUN		Louise C. Richard M.	Saint Paul The Federal Land Bank of/	Mortgage		22	2:25	PM	_ 245 608	SE4 Sec.7; SW4 SW4, NW4 SE4 SW4, Sec.8; NW4 NW4, Sec.17; NS NE4, SW4 NE4 Sec.18; all Tion Rue.
·	KAHN		Robert A.	John Bodendein, etal	364165 _Mortgage	1969 Mar.	6	10:05	AM	250 443	E's SW4; S's SE4 20-12-3; S's SW4 Pt SW SE 21-12-3;
/	·	Helen J. Arnold		Eugene A. Geitz, etal	リ るんりばっぱ し	1969 Apr. 1969			1 1	349 346	N's E's NE's NW's Sec. 2, Tl2N R3E.
	KAUN		Lorraine Lorin A.	Federal Land Bank	Mortgage	May	1	3:30 I	M	298	Nanwa Sec. 21; Swa Swa Sec. 23; Nanawa Part San Nanawa Sec. 26; All Tiln, R3E;
		Hulda Albert	*	Iorin A. Kaun, etux	365001 Satn	1969 May	5 3	10:30	AM	251_ 3b3 351	Volume 238 of Mortgages on Page 715.
	KAUN, Estate	Hilda		Louis Kaun	366105 Cert.Term.	H	15	10:35	АМ	220	Village of North Freedom. Lots 3,4, Block 1, Frank Hackett's Addition.
	KAUN, Estate	Hilda		Loùis Kaun	366808 Cert.Term	1969 Sept	2	.8:45	M.	352 118	Lots_3,4, Blk_l, Frank_Hackett's_Add_Vil.N.Freedom.
	KAHN, Estate	Alfred R.		Casper Kahn, Etal	367848 W-CP-F.Jdt	1969 Nov.	12_	9:30		353 353	No Lot 9; Lot 10, Block 38, Orig. Plat-Sauk City.
	KAHN	Clara Casper		Hill, Miller, Quale & Hartmann, a partnership	367884 Mortgage	1969 Nov.		2:35			
		Helen Arnold		Arnold Kaun, etux	3679844 W.Deedi	1969 Nov.		8:00	1 1	353 466_	E Part NENE Sec. 1-12-3; etc.
	KAHN, Incompetent/	Spl. Gdn. Kathryn C.		Joh n Slaney, etux	371811 Gdn's Deed	1970 Sept		2:15			A life estate in & to: Lot 10 & N Lot 9, Blk 38, Original Plat, Village of SaukCity.
	KAHN	Clara Casper G.		John Slaney, etux	371812 W.Deed	1970 Sept.	_4	_2:15	PM	358_ 309	Lot 10 & N Lot 9, Blk 38, Orig. Plat, Village
	KAUN	Helen Arnold		General Telephone Company of Wisconsin	374677 Easement	1971 Apr.	21			361	Pt: NV4 NV4 Sec. 6, Tl2N, R4E, Town of Reedsburg.
	KAUN	Helen Arnold		General Telephone Company of Wisconsin	374678_ Easement_	197 Apr.	h-	_8:00	1	361	Pt: E-NE-NE-Sec. 1, T12N, R3E, Town of Ironton.
	KAUN	Genevie M.	William D.	Jr. The Reedsburg Bank	376535_ Mortgage_	1971 July	1 1	9:45		262 242_	Pt: Lot_1, Blk. 4, Titus! Addition City of Reedsburg.
:	KAUN	,	Louise C. Richard M.	Commodity Credit Corp. Sauk County ASCS Office	_53156 Fin.Stmt.	1972 Sept.		9:55		- FILED	Harvestore 20x35 Silo, etc. NW4 NE4 Sec.18, Franklin Township - security interest see record.
	KAUN,		Lorraine Lorin A.	General Telephone Company of Wisconsin	396156 Esmt.	1974 June		8:30			
	KAUN	Helen_J.(Sc		_Jay_Hoendervoogt,_etux	396726 Q.C.Deed_	1974 July_	25_	3:45_		383	Pt: Outlot_6_Orig. Plat_Vil. LaValle
	KAUN		Louise C. Richard M.	The Federal Land Bank of Saint Paul	396892 Mortgage	1974 Aug.	2		1 1	283	SELA, Sec. 7; Swlaswla, Nwlaselaswla, Sec. 8; Nwlanwla, Sec. 17; Nanela, Swlanela, Sec. 18; all 10-4.
	KAUN		Lorraine Lorin A.	Karen D. Williamson	399355 LandCont	1975 Jan	14	8:30	1 1	388	Pt: $SW_{4}^{1}NE_{4}^{1}$ Sec. 16; Pt: $N_{2}^{1}SE_{4}^{1}$ Sec. 16-10-3
<b>*</b>	KAUN, Estate		Marie	John Kaun	399720 Ord.Sum.Set	197 Feb.	11			386 688	Lot 11 Block 10 Clark's Second Add. City Reedsburg
	KAUN Estate		Louise Richard M.	Edward G. Liegel, etux	400097_	1975		8:30		387	Pt: $SW_{\overline{\mu}}^{1}NE_{\overline{\mu}}^{1}$ Sec. 18, TlON, R4E.
,	KAUN	Joyce W.	Richard M. Robert A.	Carlton R. Sherman, etux	403084 W.Deed	1975		8:30		390	Pt. $NW_{4}^{1}NW_{4}^{1}$ & $SW_{4}^{1}NW_{4}^{1}$ , Sec. 15-12-3, Town Ironton.
	KAHN		Robert A.	The Reedsburg Bank	403086 Asgmt.Mtg.	1975		8:30		289	Volume 289 of Mortgages on page 316.
	KAUN KAUN		Louise C. Richard M.	General Telephone	407866	1976				103	
	A SECTION OF A CONTRACT COMPANY AND ADMINISTRATION OF PARTY ADMINISTRATION OF PARTY ADMINISTRATION OF PARTY ADMINISTRATION OF PARTY ADMINISTRATION OF PARTY ADMINISTRATION OF PARTY ADMINISTRATION OF PARTY ADMINISTRATION OF PARTY ADMINISTRATION OF PARTY ADMINISTRATION OF PARTY ADMINISTRATION OF PARTY ADMINISTRATION OF PARTY ADMINISTRATION OF PARTY ADMINISTRATION OF PARTY ADMINISTRATION OF PART		Richard M. Robert A.		Esmt. 412921 W. Deed	1977 Feb	1h	8:30 8:30	AM AM	901 111 528 s	Pt: $SW_{\overline{\mu}}^{\frac{1}{4}}NE_{\overline{\mu}}^{\frac{1}{4}}$ Sec. 18, T10N, R4E $E_{\overline{2}}^{\frac{1}{2}}SW_{\overline{\mu}}^{\frac{1}{4}}; SE_{\overline{\mu}}^{\frac{1}{4}}$ Sec. 20, T12N, R3E; $S_{\overline{2}}^{\frac{1}{2}}SW_{\overline{\mu}}^{\frac{1}{4}}; Pt: SW_{\overline{\mu}}^{\frac{1}{4}}SE_{\overline{\mu}}^{\frac{1}{4}}$ sec. 21, T12N, R3E, etc.
	KAHN KAUN		Lorraine Lorin A.	Robert A. Kahn, etux The Federal Land Bank of Saint Paul	413865 Mortgage	1977 Apr.	1 1	2:25	1 [	113	Ng nw น , Sec. 21; Sw นุรม น , Sec. 23; Ng ng nw น , pt Sg
	A STATE OF THE PROPERTY OF THE PROPERTY OF THE PROPERTY OF THE PROPERTY OF THE PROPERTY OF THE PROPERTY OF THE PROPERTY OF THE PROPERTY OF THE PROPERTY OF THE PROPERTY OF THE PROPERTY OF THE PROPERTY OF THE PROPERTY OF T		Lorin A.	of Saint Paul Lorin Kaun	Mortgage 413866 Affidavit	1977 Apr.		2:25		113	Pt. $NE_{\overline{4}}^{1}$ , Sec. 27-11-3.
	KAUN Est	TT3-3-			414106	1977				113	Pt: Lot 7 Blk 3 Orig. Plat City Reedsburg
	KAUN, Est.	Hulda	Lorraine	Albert E. Kaun  Karen D. Williamson	Ord.Sum.Set 414352 W. Deed	Apr. 1977 May	21	9:31 <sub>-</sub> 8:30	AM AM	114	Pt: Iot 7 Bik 3 Orig. Plat City Reedsburg  Pt: SWinEi Sec. 16, Tlon, R3E, etc.
	KAUN		Lorin A. Lorraine	The Federal Land Bank	421160 Mortgage	1978	8			124	WINE NON NON Sec. 21; Pt: NELINE Sec. 27,
	KAUN		Lorin A. Lorraine	of Saint Paul	421226	1978		3:05 8:30		418 124 4 581	Tiln, R3E $N_{1}^{2}NE_{1}^{1}NW_{1}^{1}$ Sec. 26; Pt: $NW_{1}^{1}NW_{1}^{1}$ Sec. 26; $SW_{1}^{1}SW_{1}^{1}$ Sec. 23, Tlln, R3E
	KAUN	***************************************		Ronald Dean Markley, e tux	W. Deed 422357	197	β	8:30		1_581 126 316	Pt: Lots 1,2,5,6 Blk 4 Titus Add. City Reedsburg
	KAUN		William Jr.	City of Reedsburg	Esmt.	Apı	9•-1	2_8 <b>:</b> 30	-AN		Titus Aud. City Reedsburg

FAULTLESS RECORD INDEX DATE OF RECEPTION . NO. OF INSTRUMENT 1. BOOK DESCRIPTION OF LANDS GRANTEE GIVEN NAMES GIVEN NAMES SURNAME . KIND OF INSTRUMENT DAY HOUR 2. PAGE MONTH а то к 127 498 423082 Genevie M. Kaun 9 8:30 Volume 312 Page 659. KAUN, Est. William D.Jr. ppl.Tran. May 428459 State of Wisconsin Depart-1978 135 Lorraine H. ment of Trade, Agri., etc, etal Farm. Pre. Dec.  $W_{2}^{1}NE_{4}^{1}$  &  $N_{2}^{1}NW_{4}^{1}$  w/except. Sec. 21, TllN, R3E KAUN, Etal Lorin A. <sup>-</sup>437052<sup>--</sup> 1980 Power of Attorney 724 Pr Atty 29 12:25 PW Jan Albert E Lorin Kaun  $W_{2}^{1}NE_{4}^{1}$  Sec. 21, TllN, R3E &  $N_{2}^{1}NW_{4}^{1}$  Sec 21, TllN 438183 Farm. Pres. State of Wisconsin Department of Agri., etc, etal 1980 Lorraine H 8 8:30 AM Apr RBE w/except. KAUN, Etal Lorin A SE<sup>1</sup><sub>4</sub> Sec 7; SW<sup>1</sup><sub>4</sub>SW<sup>1</sup><sub>4</sub>, NW<sup>1</sup><sub>4</sub>SE<sup>1</sup><sub>4</sub>SW<sup>1</sup><sub>4</sub> Sec. 8; NW<sup>1</sup><sub>4</sub>NW<sup>1</sup><sub>4</sub> Sec. 17; N<sup>1</sup><sub>2</sub>NE<sup>1</sup><sub>4</sub>, SW<sup>1</sup><sub>4</sub>NE<sup>1</sup><sub>4</sub> w/except. Sec. 18, TlON, R4E SE<sup>1</sup><sub>4</sub> Sec 7, SW<sup>1</sup><sub>4</sub>SW<sup>1</sup><sub>4</sub> & NW<sup>1</sup><sub>4</sub>SE<sup>1</sup><sub>4</sub>SW<sup>1</sup><sub>4</sub> Sec 8; NW<sup>1</sup><sub>4</sub>NW<sup>1</sup><sub>4</sub> Sec17; N<sup>1</sup><sub>2</sub>NE<sup>1</sup><sub>4</sub> Pt. SW<sup>1</sup><sub>4</sub>NE<sup>1</sup><sub>4</sub> Sec18; TlON, R4E 441193 Louise C. The Federal 1980 523 157 521 Richard M. KAUN Land Bank of Saint Paul Mortgage 441782 Sep 198d Louise C. 8:30 AM Richard M. W. Deed 24 Richard M. Kaun, etux . Oct. KAUN and the second s The second section of the second section is a second section of the second section section is a second section of the second section s \$1.55.0 Mark 10.5 mm 1 and with the second sec Managan garan and a gapa no and and an angle of the state 4.44.4 and the second of the second o The second secon والمستحدد والمراجع والمراجع والمراجع والمراجع والمراجع والمراجع والمستحدد والمراجع والمستحدد والمراجع والمستحدد .--with product a graph with a sign of the state of the stat ..... \_\_\_\_\_ MARKET BELLEVILLE STORM STATE OF THE STATE O THE PROPERTY OF THE PROPERTY O

GENERAL INDEX-GRANTOR LER CO., MILWAUKEE Y-08364 GRANTOR DATE OF RECEPTION NO. OF INSTRUMENT DESCRIPTION OF LANDS **GRANTEE** GIVEN NAMES GIVEN NAMES 2. PAGE SURNAME KIND OF INSTRUMEN MONTH HOUR A TO K L TO Z 1966 327 294 The  $E_2^1$  of Lot 3, Block 18, Original Plat of the 348246 KELLY Mida L. Elmer V. Krueger W. Deed Jan. 10 8:30 AM City of Reedsburg. 1966 329 349945  $SE_{\frac{1}{4}}$   $NW_{\frac{1}{4}}$ ;  $NE_{\frac{1}{4}}$   $SW_{\frac{1}{4}}$ ;  $NW_{\frac{1}{4}}$   $SE_{\frac{1}{4}}$ , all in Sec. 3, T13N, KELLEY Amanda A. Wagher 8:BO AM Ervin Wagner, etux W. Deed May 607 1966 350207 235 361 235 362 KELLY Alice M. Loraine C. Horne 2:15 PM Volume 235 of Mortgages on Page 301. Satn. June 1966 350208 Joseph L. Kirch. etux KELLY Alice M. Volume 234 of Mortgages on Page 347. June 2:15 PM Satn. 1966 235 350209 Alice M. KELLY Joseph L. Kirch, etux June 363 334 2:15 PM Volume 23h of Mortgages on Page 169. Satn. 1967 353231 L.Cont. Thelma G. Roger Steinhorst, etux KELLEY Donald A. Part SEANWA Sec. 11, T12N, RhE, Town of Reedsburg 8:30 Jan. 338 1967 355759 Wisconsin Power and Light KELLEY, Etal Donald A. 20 8:30 AM 185 Part SE4NW4 Sec. 11, T12N, RLE; Company Easement July L967 338 356335 KELLEY Donald A Elgin G. Fish, etux Thelma G. 745 342 Lots 19, 20 & 21 of Copper Springs Sub. Land\_Cont. Aug. \_10:30 359159 1968 KELLEY Nellie G. George O'Conner, etux 595 Lots 3 & 4, Clark's Second Add., City Reedsburg. Affdt. Apr. 1968 2 10:30 AM 343 359424 KELIEY, Estate н. н. Bernice Kelley Cert. Term. 23 11:25 123 343  $\mathtt{Apr}_ullet$ Was Swa Sec. 20, Tl2N, R7E Lot 5 Block 2, Original Plat, City of Reedsburg. Being Part SEANWA Sec. 10-12-4; 1968 359675 KELLEY Nellie G. Thomas Ryczek, etux 8:30 AM 394 W.Deed May Margaret B. Pt: NEA NW Sec, 33, SEA SEA, NEA SEA, SWA SEA 361137 1968 345 Robert KELLY, Etal lenry, Joan Michael Kozak, Q.C.Deed 6 1:05 PM NW SE Sec. 28, all Tl3N R6E, etc. 200 Aug. .968 346 .361900. 34-\_124 34-KELLEY Robert Litscher, etux Was Swa Sec. 20, Tl2N R7E Bernice Land Cont. 361903 i968 20 10:15 AM KELLEY Robert Litscher, etux W.Deed 20 2:05 Part SW Sw Sec. 20, Tl2N, R7E Bernice 126 Sept. 362534 968 346 669 348 700 W 99 ft of S 49 ft Lot 11 Mott's 2nd Add, City-Rdspg. Amanda Wagner Fin Jdgmt. Oct. 1969 KELLEY, Estate Carroll Kelley, etal Certificate of Limited Partnership: Business shall be carred on at 723 Water St., Prairie du Sac. 364157 KELIEY, Etal 5 4:00 PM Dale E. certificate Thurston Lane Associates: Mar. .348 364170. 1969 Pt: Was Swa Swa, all Sec. 20, Tl2N R7E. KELLEY 71)<sub>1</sub> 352 132 Bernice Robert Litscher, etux  $W_{\bullet}$ Deed \_4:15|.PM 366820 Inez W.Deed Clarence KELLY 2 4:40 Lot 3. Block 12. CityBaraboo, Old Plat. Francis L. Fish ÞΜ Sept 368878 255 Inez 1970 Clarence 0. 18 3:10 PM 88 Wisconsin Finance Corporat on Mortgage Feb. Land in the city of Baraboo - see record. 37,0062 1970 Lots 19,20 & 21 Copper Springs Sub. Tn. Excelsior.
Lot 1 Pt: Lot 2; Lot 11 PtLot 10 Blk 1; Lots 1 12 11:30 Donald A 177 Thelma G. W.Deed May <u>Elgin G. Fish, etux</u> 1970 370937 KELLEY July 13 8:00 AM 268 L. Cont. through 11, Blk 4 all of Blk 5 & 6, Schult's Sub., etc. Donald A. Thelma G. Roger Steinhorst, etux 370934 W. Deed 357 264 1970 8**:9**0 KELLEY, Etal Thelma G. July Pt: SE4 NW4 Sec. 11, T12N, R4E, Town of Reedsburg. Donald A. Edward J. Schulz, etux 1971 13 373546 Amended Agreement and Amended Certificate of Jan.15 8:30 AM KELLY, Assigning Limited John H. 447 Laabs\_and\_Associates\_ Agmt.Am.Cer Limited Partnership. See record. Inez H. \_378547\_ 1971 KELLY 2:50 PM Villiam J. Hopper Clarence\_0. W.Deed\_ Nov. -10 Land in the city of Baraboo --- see -record-The First National Bank Inez .383069. 1972. 3:00 KELLY nd Trust Company of Baraboo Clarence Assign.Mt Aug Assigns Volume 264 of Mortgages on page 269. .385257.. 1972 271 Lot 796 Green Knoll Add Branigar's Dutch Hollow Branigar Lake Properties KELLY lo:4dam ackson\_A. Lorraine M. of Wisconsin, Inc. Mortgage 473. Nov. The First National Bank 271 1972 385323 Trust Company of Baraboo Lot 15, Rolling Meadows Sub., City of Baraboo. KELLY Peter P. \_Mortgage\_ 3:20 PM \_524. 6 Nov. 1973 Undivided one-third int. in Pt: Lot 5; Pt: Lot 4 3<u>8</u>6732. 19 8:30 AM Q.C.Deed Dale E. Duane Engh Jan. Block 3, Original Plat, Vil. Prairie du Sac. KELLEY, Etal . 389528. 1973 276 Pt:\_NE SE Sec.\_10, T9N, R6E, Tn.\_Prairie\_du Sac. June 1973 21 10:15 AM 20. 5 Bank of Prairie du Sac Mortgage 391876 KELLY , Etal Inez H. Vol. 264 Mtgs. on page 269 Vol. 269 P. 150 250 Land in City Baraboo(Orig. Plat) See. Record Inez 12 11:25 William J. Hopper, etal Lis Pendens Oct. Clarence KELLY, Etal, Ptffs 392150 1973 Emil Laurencig, etux Oct. 26 599 Lot 796 Green Knoll Add. Branigar's Dutch Hollow Lake 8:30 Lorraine M. . Deed AM KELLY Jackson A. 1974 279 Sparta Federal Savings 393240 Pt: S1 Lot 7 Blk 1 Dwinnell's Add. City Reedsburg. 10:00 AM 512 Clifford C. nd Loan Association Mortgage Jan 3 Mary L. KELLEY Lot 5 Blk 1 Schulz's Sub. being Pt: NE4SW4 Sec. 11, Q.c. 393736 Q.c. Deed 1974 Feb. 12 8:30 AM T12N, R4E. Lots 4 & 7 Blk 1 Schulz's Sub., etc. Kenneth Kelley, etal Donald KELLEY 395724 197 382 \_4:05 520 Land in the City Reedsburg - See Record. Ord.Sum.Set .3. PN Donald A. Thelma G. Kelley June KELLEY, Estate 396035 Amendishr 1971 15 19 8:30 365 Certificate of Limited Partnership-See Record Dale E. <u>hurston Lane Associates</u> June KELLEY, Etal 386 .398969 1971 W. Deed 11 1:05 Lot 1 Blk 13 Mott's First Add. City Reedsburg Mida L. Le Roy Luetscher, etux Dec. M\_73 KELLY 399964 286 1975 272 387 Wisconsin Finance Corporation Mtg. 400615. KELLEY Clifford Mar 197 3. 10:50 AM Pt.Sz.Lot7.Blk.l.Dwinnell!sAdd.CityofReedsburg.etc Mary L. Inez William J. Hopper, etal, Drdts L. Pens Clarence 16 10:42 A 613 Volume 5 of Lis Pendens on page 250 KELLY, Etal, Ptffs Apr Maura B. 289 The First National Bank 402795 1975 Mortgage 27 1:45 PM 112 Lot 15 Rolling Meadows Sub. City Baraboo Peter P. & Trust Company of Barabod KELLY Aug. Lot:1 & Pt: Lot 2, Lot 11 Pt: Lot 10 Blk. 1; Lots thru 11 Blk 4 all Blk 5 & 6 Schulz's Sub. Town of 1976 405223 **8:**30 KELLEY W.Deed <u> 308</u> Thelma G <u>Roger Steinhorst, eth</u> 406040 101 Bonnie 1976 8:30 Pt:  $NW_{4}^{1}NW_{4}^{1}$  Sec. 7, Tl2N, R5E Tn. Excelsion The Reedsburg Country Club, Inc. W. Deed Mar. 4 AM 149 KELLEY Fred C. 105 867 1976 409197 KELLEY Clifford Mary L. Wisconsin Finance Corporation Mtg. 412940 Pt. Salot 7 Blk. 1 Dwinnell's Add. City Reedsburg. Aug. 1977 6 4:30 PM Sauk-Prairie 111 Pt: Lots 5 & 4 Blk 3 Orig. Plat Vil. Prairie du Sa KELLEY, Etal Dale E. W. Deed 15 2:10 PM 550 Veterinary Clinic, S.C. Feb. 413122 111 1977 Order Establishing the Age, Place of Birth and 28 2:10 PM 799 Parentage. Order Feb. KELLY Francis Joseph Francis Joseph Kelly 117 416355 1977 18 2:20 PM Volume 273 of Mortgages on page 140. 171 KELLEY, etal Satn. July Dale E. Duane Engh 416853 117 1977 Pt. NW#SE#, Sec. 16-13-6 Vill. Lake Delton, etc. 8\_ 8:30\_AM 932 KELLY Dean Wilma Bank of Wisconsin Dells Mortgage Aug. 119 167 Pt: Lot 7 Block 1 Dwinnell's Addition City of 417659 1977

KELLEY

Clifford

Mary L.

Mark A. Bergman, etux

8 8:30 AM

Reedsburg.

Sep.

W. Deed

	FAULTLESS RECORD INDEX	LOCATE NAME BY RE	EFERENCE TO KEYTAE	GENERAL  SLE IN FRONT OF THIS SECTION.							H. C. MILLER CO., MILWAUKEE Y-86384	
		GRANTOR GIVEN NAMES A TO K	GIVEN NAMES L TO Z	GRANTEE	1. NO. OF INSTRUMEN 2. KIND OF INSTRUME	,	1	RECEPTIO	PART OF DA	1. BOOK 2. PAGE	DESCRIPTION OF LANDS	
	KELLEY	Carroll		R. Thomas Arbogast, etal	426040 Land Cont	1978 Sep.	5	8:30	AM	132	Lot_13_Blk_6_Dwinnell's_AddCity_Reedsburg	
		Bernice_Glazie		Joseph F. Wolf, etux	431596 W.Deed 433565 W. Deed	1979 May 1979	17_	3:26	PM.	140 802 144	Lot 3 Blk. 5 Peck's Add. City Baraboo form. Adams.  Pt. NW4SE4 Sec. 21, T13N, R6E, Vil. Lake Delton  Lots 4,5,7, Blk 1 Schulz's Sub. Tn. Reedsburg in	
	KELLY Etal	Dean V. Kenneth	Wilma J.	Earl Sutherland, etux  Arthur Krolikowski	Lend Con	th. A110	. 1 27	า 8•วด	MΔ (	745	METCHI CO. 11 MION. DIE	
	KELLY .	Frances J.	Wilbert L.	The Baraboo National Bank	434090 Mortgage	1979 Aug.	31	1:50	PM	144 927	Lot 7 & Pt: Lot 8, Block 13, City of Baraboo, form. Adams.	
•				•				-				
				·								
· <del>· ·</del>										and would have		· · · · · · · · · · · · · · · · · · ·
	,		•		3				·			
			,	7		 -	<del> </del>	· .			·	
<u></u>										Therefore were the		
				•								
,	3			•		-			<u>.</u>			
				,								
					,				<u>  .                                   </u>			
						-						
							ļ					
			-	·			ļ <u>.</u>			-		
· ingrapherouse.						_	-			1 and mark 1		
- 1						-						Charles Visibilities - Sandalan - Artic Application and the American -
-						-   .						
# .m.								;.				
						H						
											N	
*******	ę			•							***************************************	
· r morrossu				2			<u> </u>					
·•						il .						
.,						-	-		1 1			*

GENERAL INDEX-GRANTOR R CO., MILWAUKEE Y-88384 GRANTOR DATE OF RECEPTION 1. BOOK GIVEN NAMES A TO K GIVEN NAMES L TO Z GRANTEE **DESCRIPTION OF LANDS** 2. PAGE HOUR MONTH Blanche A. 3521.76 Lot 6 Block 1 Schulz's Sub. of that part of E2 NE 1966 KELLER The Reedsburg Bank John F. 9:20 AM Mortgage 316 SW Sec. 11, T12N, RLE. Town of Reedsburg. 13 Oct. .353259\_ 1967 238 KELLER Myrtle Bernard O. Alling, etux Satn. Jan. llo\_ 10:20 AM 493. Volume\_187\_of\_Mortgages\_on\_page\_440. Blanché 1967 339 Pt:S NW4 Sec. 20-12-4; S SE4; Pt:SE4 SW4 Sec. 19 356541 T12N\_R4E. W2 SW4, NE4 SW4-212-4. KELLER John\_F. Sept 12 2:45 PM .. 175 George H. Wagner, etux -W.Deed-356640. Pt: S SE SE 23-10-6; E NE NW 36-11-5; NW NE NE 1967 .339 Theon J. Keller, etux Sept 19 11:00 AM KELLER. Estate By Executor Minna 36-11-5\_N2\_NE4\_NE4\_& Pt:\_S2\_NE4\_NE4\_5-10-6, etc. Exec.Deed. \_265. X. KXBXBX\*XBX\$X&X MXnKaX\* X X 356986 1967 339. 600 340 265 KELLER Hilda H. Theon J. Raymond J. Koci, etux W.Deed 357307 Oct. -8:30 AM Lots-9-&-10-Blk-3-Owen's-Sub-Prairie du-Sac. Lottie John W. Lange, etal KELLER 1 2:15 Part SW4 SW4 Sec. 36, Tl2N, R6E; W.Deed Nov. 365018 sgmt L.C. 1969 350 KELLER, Etal Rex W. Wiley James J. 8:30 May 41 Volume 347 of Codedses on Page 503 1969 365019 350 KELLER, Etal James J. Rex W. Wiley Q.C.Deed May B:30 42 Pent NEWNEY Sec. 29, T13N, R6E; .367639.. 1969 254 KELLER Herman Carl W. Enge Satn. 8:30 AM Volume 150 of Mortgages on page 31 Oct. 375310 ..362... 1971 Pt: SELSE Sec. 23, TION, R6E. Pt: Lot 8, Block 1, Dwinnell's Addition to the KELLER Hilda Theon Donald\_Santo\_\_etux W.\_Deed\_ May\_ 28\_ .8:30\_AM:||. \_37\_ 380057 W. Deed 197 8:30 324 City of Reedsburg. AM KELLER, Etal Helen Melvin Albers, etux. Mar. 381501 General Telephone 1972 KELLER Easement 26 8:30 674 Pt:\_NW\2SW\2 Sec. 13, T12N, R3E, Town Ironton. Joseph H. Company of Wisconsin May 370-State of Wisconsin .**3**83648. 1972 KELLER George J. Gen. Gdn (Department\_of\_Natural\_Resources)Option Aug. North 56 feet of Lot 3, and South 2 feet of Lot L 29 9:10\_ .616.. \_384390\_ 1972 Gdn. Deed 28 12:40 KELLER, Incomp./ John A. Schmit, etux Sept Block 39, Original Plat, Village of Sauk City. Herman .374. 1973 387339 .... Lot 43 Warren Park Add. City Baraboo. Cert. Term. Feb. 241 27 1:35 PM KELLER,\_Estate Myrtle E. Keller  $[George\_S.$ State of Wisconsin(Department of Natural Resources) 387612\_ 1973 374. W. Deed\_ 14 10:25 KELLER Mar. 460  $SW_2NW_4^1$  Sec. 20, T11N, R7E.  $George\_J$ . Ruth J. First National Bank 393286 1974 279 9:27 542 KELLER LeRoy L, of Waukesha Mortgage MA Lot 1007 Blue Ridge Add. Branigar's Dutch Hollow Lake Jan. 285 399215 1975 Blanche 486 8:30 AN Volume 242 of Mortgages on page 270 3 KELLER John F. Satn. Jan. George H. Wagner, etux 388 689 Blanche A. 401812 1975 KELLER Lot 6, Blk. 6, Dwinnell's Add., City of Reedsburg. John F. Glen Eastman, etux July 8:30 Land Cont. Helen J. 1976 Nov. 109 395 411483 Land Contr 29 9:30 AM KELLER Hubert W. Charles P. Blue, etux Certified Survey No. 475 116 415721 Lot 3 Plat of Keller-Blue in SE NE Sec. 3, 1977 Helen J June 22 8:30 AN 171 Tl2N, R4E, City Reedsburg W. Deed KELLER Hubert W. Charles P. Blue, eux 116 415923 1977 Lot 5 Plat of Keller-Blue City Reedsburg being Helen J. Hubert W. June 29 8:30 474 W. Deed AM Pt: SELNEL Sec. 3-12-4 ELLER Charles P. Blue, etux 420478 Lot 7 Plat of Keller-Blue City of Reedsburg in  $SE_{\frac{1}{4}}^{1}NE_{\frac{1}{4}}^{1}$  Sec. 3-12-4 1978 123 Helen J. Hubert W. Jan. 10 9:30 AM 409 KELLER Charles P. Blue, etux W. Deed 421861 125 Helen J. 1978 KELLER 511 Lot 1 Cert. Surv. 692 Hubert W. W. Deed Richard R. Liegel, etux Mar. 10:d5 421943 W. Deed 625 Helen J. 1978 21 PM 3:35 Lot 2 Cert. Surv. 692 Mar. Lester B. Thomas, etux KELLER Hubert W. 423413 128 Lot 4 Plat of Keller-Blue City of Reedsburg Helen J. Hubert W. May 23 Charles P. Blue, etux W. Deed 9:30 AM in  $SE_{4}^{1}NE_{4}^{1}$  Sec. 3, Tl2N, R4E KELLER 425740 1978 Wa Outlot 9 and E Outlot 10 Brown's Add. 131 W. Deed Aug. 21 1:34 PM 577 City Baraboo Wesley J. Kuntz, etux KELLER George J. 131 663 425802 Lot 3 Cert. Surv. 692 Vol. 3 Cert. Surv. Page 692 1978 Helen J. Hubert W. 24 9:45 in  $SE_{u}^{1}NE_{u}^{1}$  Sec. 3-12-4 W. Deed AM Howard M. Finnegan, etux Aug. KELLER 426919 1978 8:30 AM Oct. 10 416 W. Deed Lots 6 & 8 & Pt: Lot 7 Blk 9 Orig. Plat Vil. LaValte Evelyn Atkinson KELLER Joyce D. 426947 Helen J. Oct. 11 8:30 Charles P. Blue, etux Cert. Surv. 475 AM W. Deed 453 KELLER Hubert W. 436396 Pt S2SE4 Sec 23 TION R6E; W2SE4SW4 Sec 32 TIIN R5E 21 8:30 AM W Deed 632  $NW_{\overline{4}}^{1}NE_{\overline{4}}^{1}$ ;  $SE_{\overline{4}}^{1}NW_{\overline{4}}^{1}$ ;  $E_{\overline{2}}^{1}NE_{\overline{4}}^{1}NW_{\overline{4}}^{1}$  Sec 36 Tlln R5E Hilda Theon J Theon J Keller, etux Dec KELLER Lots 1, 6, 8 Plat of Keller-blue City of Reedsburg in  $SE_{4}^{1}NE_{4}^{1}$  Sec 3-12-4 150 595 437560 1980 Helen J Hubert W W Deed 8:30 AM Charles P Blue, etux Mar KELLER 1980 Lot 2 Plat of Keller-Blue City Reedsbrg in 437561 150 Helen J Hubert W W Deed Mar 8:30 AM 596  $SE_{4}^{1}NE_{4}^{1}$  Sec 3-12-4 Lawrence A Neises, etux KELLER, Etal 1980 Lot l Hillside Add. City Reedsburg loc. SE中NE中, Sec. 3-12-4. 440410 Helen J. 155 18 10:15 183 David E. Mundth Aug. Hubert W. W.Deed KELLER

107 GENERAL INDEX-GRANTOR DOCATE NAME BY REFERENCE TO KEYTABLE IN FRONT OF THIS SECTION CO., MILWAUKEE Y-88384 **GRANTOR** DATE OF RECEPTION DESCRIPTION OF LANDS GIVEN NAMES A TO K GIVEN NAMES L TO Z GRANTEE SURNAME 2. PAGE KIND OF INSTRUMEN HOUR MONTH 348548 1966 SWE NWA NEA; SWA NEA NWA SEA SWA SEA Sec. 12, Leon Kindschi Lloyd TON, RLE; ÉTC. SW NWANEA; SWANEA; W SEA all Sec. 12, N NWANEA; KINDSCHI Ellen L.Cont. 349258 1:30 PM Feb. 3 635 Donna Leon L 234 1966 Federal Land Bank Lloyd W. Ellen KINDSCHI 29<u>1</u> 329 SWANWANE4; Part NEANWA All Sec. 13, T9N, RLE. Apr. 1966 Mortgage 1:20 PM 349454 Margaret Gerhart Hammermeister KINDSCHI Essie 9:15 AM 112 Part NE NW Sec. 7, TllN, R7E. Willard-Lyman 0. W.Deed Apr. 18 etux Part of NE NW4, Section 7-11-7) 349639 1966 234 Volume 183 of Mortgages on Page 444 KINDSCHI 612 Willard. Kindschi, etux Pt. Rel Lyman\_0. Apr. Emma A. 351796 237 54 1966 Sept. 15 8:30 AM KINDSCHI Glen L. Dr. Paul R. Bishop, etux Volume 198 of Mortgages on Page 95. Satn. 1966 333 352631 Part NE4SE4 SE4SE4 Sec. 24, T10N, R6E ETC.... KINDSCHI, Estate Clarence Helen Kindschi SumSet-Jdt. 11:30 AM \_503. Nov. Donna .353452 1967 238 SW NW NE ; also SW NE ; W SE ; S NW; Pt: N Mortgage. KINDSCHI Ellen Lloyd W. Federal Land Bank St. Paul 27 2:15 PM  $SW_4$ ;  $Pt:-SE_4$  —  $SW_4$ ; -Sec.12;  $N_2$  -  $NW_4$  -  $NE_4$ , Sec.13A11 T9R Jan. --632-Emma. 354214 SW4 Fract NW4; SE4 Frac NW4; SW4 Frac. NE4; NW4-1967 \_336. -60 -336 -588 KINDSCHI Christ A. W.Deed 354705 \_2:00 PM -SE4; NE4-SW-all-Sec.-1-TION-R5E. Cameron\_Sandmire,\_etux. Apr 1967 Cert.Term 355520 W.Deed Lot 6, Block 1 J. W. Clifford's Sub. Vil.Pr.DuSac. KINDSCHI, Estate Edith L. Walter L. Kindschi May 196 4:00 PM 337 KINDSCHI Helen Erwin Kiemle, etux 8:15 July Part NE SE SE SE Sec. 24, TION, RoE; Tw Prdu Sac 662 355752 1967 \_338. KINDSCHI Helen Dietrich S. Kiemle, etux W.Deed July 19 4:00 PM Pt: NEW SEW Sec. 24 TION R6E Township of Pr.du Sac \_179\_ Lloyd, 363308. 1968 249 James Emma KINDSCHI, Etal o Willard, Willard Kindschi, etux Satn. 1:15 PM \_490. Volume\_183\_of\_Mortgages\_on\_page\_444. Dec. Pt: SW4 SW4 Sec. 5, TllN R7E. .364842. 1969 251 KINDSCHI Chris A. Alton E. Cady, Jr. etux Volume\_177\_of\_Mortgages\_on\_page\_591 1:20 PM Pt.Release Apr. \_215\_ .365836. 1969 252 Marvin F. Keskey, etux KINDSCHI Keith R. Lorraine Satn. 368134 274 254 300 Volume\_210\_of\_Mortgages\_on\_page\_538 June 1969 27 10:45 AM Production Credit Association of Baraboo Walter M. KINDSCHI SW4 SE4 Sec. 15, TllN, R7E; lortgage 369366 Dec. 8:10 Harry, Arlene H. Jerrald, Alice R. Elmer, Grace G. 355 SWSW 34-11-7; SESE 33-11-7 w/exceptions; Pt Elene 1970 KINDSCHI Kindschi's, Inc. W.Deed 25 3:40 4-10-7; Pt SWNE NWSE 4-10-7; ETC.... See Record. Mar. 269 356 370452 1970 June 571 N' NE' NW Sec. 4, T9N R6E w/exception, Tn. Pr. du Sac. KINDSCHI Donald The Nature Conservancy, Inc. Q.C.Deed 8:30 371161 256 1970 Keith R. Lorraine KINDSCHI Leon Kropp, etal 28.10:00 AM -692 Volume 193 of Mortgages on page 459. \_Satn • -July 371162 1970 .357 . Land in Sec. 31, Tl2N R7E, etc. KINDSCHI 28 10:00 AM ..456 Keith\_R. Lorraine W.Deed July. Junior Kropp.etux 360 33 373374 Q.C.Deed 1970 The Nature 8:30 Dec. NE<sup>1</sup> NW Sec. 33, TllN, R6E, KINDSCHI Conservancy, Inc. Donald 360 187 373581 1971 Inc.W.Deed KINDSCHI Walter M. 2:15\_PM Greenwood\_Forest\_Products SW4 SE4 Sec. 15, TllN, R7E. Jan. 376047 362 1971 KINDSCHI Donna F. Leon Bank of Spring Green Assign.L.C. July \_8\_ 8:30 AM 668 Assigns\_Volume\_360 of Deeds on page\_99. \_378329\_ 1971 .365 KINDSCHI lalter L. W.Deed \_2|\_8:30\_AM\_ Lot\_6\_Blk\_l\_J.M.Clifford's\_Sub.\_to\_Vil.Prairie\_du\_bac Nov. Sybil Tarnutzer The Nature Conservancy .379269 366 1971 KINDSCHI NW4 SE4 SEx, Sect.27, Tlln, R6E Town of Sumpter. of\_Wisconsin,\_Inc. Donald Q.C.Deed \_3d\_8:30 AM 410\_ Dec. Margaret Gerhart Hammermeister, etw. W.Deed 1972 Apr. 611:40 Willard CINDSCHI Pt: NE NE Sec. 7, TllN, R7E, Tn Greenfield 382471 Pt: SW4 SW4, Sec. 31, Tl2N R7E, in NW4 NW4 Sec.6. 1972 369 KINDSCHI Lorraine Junior Kropp, etux Keith R. 6\_4:00 583 TllN\_R7E\_Tn\_Greenfield,\_etc.\_ Q.C.Deed July... 387684 W. Deed 1973 19\_3:15 PI 494 Keith Lorraine E. C. Brown, etal NWANWA Sec. 1, Tion, RSE.  $_{
m Mar}$ Personal Representative, Etal 1973 390975 KINDSCHI, Estate by 30 | 8:35 AM 532 Wilbert Laubmeier, etux Aug. Pt:NWA\_SWA\_Sec.12, T9N, RLE, Town\_of\_Troy. Leon Q.C.Deed\_ .377. 532 390975 1973 30 8:35 AM Pt: NW Swa Sec. 12, T9N, R4E, Town of Troy. Wilbert Laubmeier, etux KINDSCHI, Etal Donna Q.C.Deed Aug. Swanwanea, Swanea, Wasea, Sawa, Pt. Naswa, pt. Seaswa Sec. 12: Naswanea, Swanwanea, pt. Neanwa, Sec. 13, 211 944. Personal Representative 391475 The Federal Land Bank 1973 8:45 AM Leon L. of Saint Paul Mortgage 21 KINDSCHI, Estate by Sept. Swigney, Swigney, Wissey, Signia, Pt. Niswa, pt. Seiswig Sec. 12; Nigwigney, Swignwigney, pt. Neighwig, Sec. 13, 211 9-44. Ellen 391475 Mortgage 277 733 The Federal Land Bank 1973 KINDSCHI, etal of Saint Paul ||Sept. 21 8:45 AM Donna Lloyd W. 393762 1974 Part.Release Feb. 14 11:40 AM Emma Chris A. 280 Volume 177 of Mortgages on page 591; Pt:SE4 SE4 KINDSCHI Alton\_E.\_Cady, Jr., etux \_137 Sec.6, TllN, R7E, Town of Greenfield. Admin., etal 396792\_ 1974 \_283 143 283 Volume 177 of Mortgages on page 591 July 1974 30 10:15 AM Alton E. Cady, Jr., etux Satn. 396792 KINDSCHI, Est. by Spl. Chris Alton\_E.\_Cady, Jr., etux\_ 30 10:15 AM 143. KINDSCHI, By Gdn., Etal Satn. July Volume 177 of Mortgages on page 591 Spl. Admin. Etal 1971 396793 283 KINDSCHI, Est. by Satn. Chris A Alton E. Cady, Jr., etux July 144 Volume 217 of Mortgages on page 554 1974 283 .396793. Volume 217 of Mortgages on page 554. Lot 11 and Pt: Lot 12 Blk 2, J.M. Clifford's KINDSCHI, By Gdn., et al Emma Alton E. Cady, Jr., etux Satn. July 30 10:15 A 144 398016 197 385 Gen. Gdn. 8 Lawrence E. Carlson, etux Gdn. Deed 9:30 AM Sub. of Blk 1 Riverside Sub. Vil. Prairie du Sac KINDSCHI, Incomp, by Emma Oct. 398210 Abr. Ord. Sum.Set. 197 Lot 11 Blk 2 & Pt: Lot 12 Blk 2 J.M. Clifford's Sub. 242 of Blk 1 Riverside Add. Vil. Prairie duSac, etc. KINDSCHI, Estate Christian A. Emma D. Kindschi Oct 22 10:55 AM Swanea; Swanea; Nwasea; Swasea, Sec. 12-9-4; pt. Nwanea; pt. Neanda, Sec. 13-9-4; Saswasea, 7-9-5, etc. Leon Kindschi Estate, by 400247 1975 387 KINDSCHI Ellen Mar. 25 8:00 AM Lloyd W. 334 Personal Representative W.Deed Swanea; Swanea; Nwasea; Swasea, Sec. 12-9-4; pt. Nwanea; pt. Neawa, Sec. 13-9-4; Sawasea, 7-9-5, etc. 387 340 Personal Representative 400251 1975 KINDSCHI, Estate by 8:00 AM Helen Been er Rep Deed Mar. Leon 400252 387 342 Rep., etal 1979 Mar. 25 8:00 AM KINDSCHI, Est. by Per. Affidavit Leon Helen Been Affidavit of Title - See Record 109 428 411506 1976` Fin.Jdgmt. 30 9:40 AM Pt:  $SW_{4}^{1}NW_{4}^{1}$  Sec. 12-9-4 Leon Donna Kindschi Soeldner Nov. KINDSCHI, Est. Grace G. 419776 197 122 Prairie du Sad 2 328 Pt: Lot 10 all Lot 11 Blk 11 Orig. Plat Vil./ Randall J. Breunig Land Contr 3:10 PM KINDSCHI Elmer D. Dec. Pt: SWisei Sec. 28, Tlln, R6E.
Pt: Sinei Sec. 28, Tlln, R6E
Pt: Enei Sec. 3, Tlln, R6E; Pt: NWinei Sec. 3, Tlln, R6E; Pt: NWinei Sec. 3, Tlln, R6E; Pt: NWinei Sec. 3, Tlln, R6E 421294 1978 124 8:30 AM KINDSCHI Lillian M. Ivan H. Kindschi Q.C.Deed Feb. 22 677 1978 421963 Land Contr Mar. 22 3:10 654 KINDSCHI Keith R. City of Baraboo Lorraine 426086 Reel 125 Image 654. Pt: NE Sec. 3, TllN, R6E 1978 132 Amend Contr. Sep 5 4:20 Keith R. Lorraine City of Baraboo PM 182 KINDSCHI Tn. Baraboo, etc.

429712

W. Deed

KINDSCHI

Keith R.

Lorraine

City of Baraboo

1979

Feb. 16 1:25 PM

137

\_930\_

Pt: NWHNEH Sec. 3, Tlin, RoE City Baraboo

	FAULTLESS RECORD INDEX	GRANTOR										
				٠	1. NO. OF INSTRU	MENT	DATE	OF RE	ECEPTIO	N	1. BOOK	H. C. MILLER CO., MILWAUKER Y-99384
	SURNAME	GIVEN NAMES A TO K	GIVEN NAMES L TO Z	GRANTEE	2. KIND OF INSTR	UMENT		DAY		PART OF DA	2. PAGE	DESCRIPTION OF LANDS
K.	INDSCHI		Margaret Willard	Karen A. Voeks, etal	430896 W. Deed		1979 Apr.	19	1:40	РМ	139 761 141	$NW_{\overline{4}}^{1}NW_{\overline{4}}^{1}$ & Pt: $NE_{\overline{4}}^{1}NW_{\overline{4}}^{1}$ Sec. 34, TllN, R6E.
			Lorraine	City of Baraboo .	431910 W.Deed		1979 May	31 1	0:00	АМ	141 403	Pt. $NW_{4}^{1}$ , Sec. 3-11-6 City Baraboo.
	INDSCHI	Keith R.	Lorraine	City of Baraboo .	432226 W. Deed	<u> </u>	May 3 1979 June 1979 Nov. 1980 Apr	12	11:30	АМ	141 403 141 855 147	Pt. NE <sup>1</sup> , Sec. 3-11-6 City Baraboo.
			Lorraine	City of Baraboo	43575 W.Deed	1	1979 Nov.	16	3:20	PM	147 566	Pt NEL Sec 3, TllN, R6E, City Baraboo
	INDSCHI .	Donald		The Nature Conservancy, Inc	438139 Q C Dee	d	1980 Apr	3	3:10	· P	151 M 506	Pt NE-NW-Sec & TON ROE To Prairie du Sac
	INDSCHI		Willard Margaret	Karen A. Voeks, etal	439638	- 11	July	3	10:10	AM	153 937	SE¼NW¼ & E½SW¼NW¼ Sec 34, Tlln, R6E         Undivided 1/3 int in         SW¼ & S½S½SE¼ Sec 29, Tlln, R6E
	INDSCHI	Edith		Keith Kindschi	W. Deed 442913 W. Deed		1980 Dec 2	9	9:45	MA	159 572	Undivided $1/3$ int in $SW_{\perp}^{\parallel}$ & $S_{\perp}^{\parallel}S_{\parallel}^{\parallel}SS_{\perp}^{\parallel}Sec$ 29, TllN, R6E
									Camera Carre		Taken and the second second	
,											A second to specie at	
	entropy of the property of the state of the	S. MIT (1990) (1990) (1990) (1990) (1990) (1990) (1990) (1990) (1990) (1990) (1990) (1990) (1990) (1990) (1990)		A CONTRACTOR OF THE PROPERTY O							La Marie Commission de la Marie de la Mari	
				-	The contraction was the contraction of						1 MA MARINGO SAFET SV. III.	
											, Make 15 Mars in	
				The second of th	t pu supporter as a second							
							-		·			
7									<u> </u>			
									•			
-	••••	A. ALLOS AND			Succession Supposed to 17 17	·					W Far & 1 A	
					Water Care Care Care Care Care Care Care Ca						Shar water or a retail to the	
	:		-		an arrange promote to an inches of the control of t							
-		· · · · · · · · · · · · · · · · · · ·			and the second of the second							
		•		•							Print Thinks Agend	
							A PALL ANGERGRAPH STATE STATE OF THE STATE O					
											L. W. Berrier . 2021 Vr	
· .		<u>.</u>	·						<u> </u>			
				•	and the second s				<del> </del>		- Li yaqaanaa Palifin yi Ahir	
_				recasa na arrainamenta anti anti anti anti anti en anti en este de este en el este de este de este de este de e		´ 1			areas and a second			
	Address reducted the talk determine the employment and the extrement of the talk of talk of the talk of the talk of the talk of talk				w.rw.water.add.rk.,	- 11						
				•	Nation and a single service.							
		TO COMMISSION THE STREET STREET, STREE	And the second s		4							
-		· · · · · · · · · · · · · · · · · · ·						_			-	
• #_			Company of the control of the contro		The transfer of the state of th	-;			addigues on the additional south a			
	•				**************************************					_	· ·	
-    -		a replace value of the few of the		and a constitution to the special content of the Co	THE THE THE STATE OF THE STATE	li li	****************					
		THE BUT THE SECTION AND THE SECTION AND THE SECTION ASSESSMENT AND THE SECTION ASSESSMENT ASSESSMEN	ydaw danida dhahada dhiranahur-Barr dhahadadhahar dhah shinna bi dadi									
					a sa			_	· ·			
		and the second s							, many expert a restaurable of the		The Section of the Se	
									er - 1800 - 1800 - 1800 - 180			
·		11_11_1		•	r a sa a sam a						Commence of the second of the second	
-					•	·	₽.		· · · · <del>- · · ·</del>			
		The second secon	. The contains at tradest taking the administration property and								THE PROPERTY OF STATES	
											, -	
		,							energypenin ir semira i			
		volugis hardradus desirantias (Val. ), in an international v. additional V.			and the second s						ingo to against seet.	
					ur n. zanggalen manaming. Mile t							
	7.0	nu D						_			ero londos filet analos add. a.o.r. p. 40.	

GENERAL INDEX-GRANTOR DOCATE NAME BY REFERENCE TO KEYTABLE IN FRONT OF THIS SECTION ER CO., MILWAUKEE Y-88384 GRANTOR DATE OF RECEPTION 1. BOOK GRANTEE DESCRIPTION OF LANDS GIVEN NAMES GIVEN NAMES KIND OF INSTRUMENT 2. PAGE MONTH HOUR а то к 1966 349446 23L 452 Verna E. Farmers & Merchants Bank KING, Etal Mortgage Part NE NW Sec. 33, T12N, R5E. 18 Apr. 1966 8:30 AM 234 N을 NE를; N를 NW를NW를; NE를NW를 Sec. 20; Also W를 NW를NW를 349660 8:30 AM KING K. L. State Bank of Cazenovia Mortgage May 630 Sec. 211; all in Tl3N, R3E. 1966 351523 \_332 25 8:30 AM Theo. J. Molzahn & Sons, W.Deed \_\_24. Pt: Lot 3, Blk 23, Orig. Plat City of Reedsburg. Laura E. Aug. KING 351784 1966 LaVera M. 237 KING 8:30 AM Charles Maynard State Bank of Cazenovia Mortgage Sept. 14 \_47  $NE_{4}^{1}SW_{4}^{1}$  Sec. 26, T13N, R3E. 354952 1967 337 unidvided 1/3 Int: Part NE NW Sec. 18, T8N, Richard D. King, etal Pearl ' KING, Estate -88 RLE: etc.... F. Jdt. 4:00 PM May .338 -356231 1967 Frank\_Raymon Dorothy Lot 6 Blk 1 Thomas Add to City of Baraboo. \_647\_ KING,\_Estate Robert\_King,\_etal Fin.Jdgmt. -Aug 22 10:30 AM Eleanor 340 grantors Harold & Robert Aing each conveying 1/3\_i#t \_357202. 1967 Harold Lawrence Stieve, etux n Lot 6 Blk 1 Thomas Add to City of Baraboo.
Name 1: Name 1: Name 2: N KING Robert .W.Deed. 0ct 1967 .26 11:00 AM 357232 Mortgage 87 K. L. State Bank of Cazenovia Oct. 30 8:30 KING All\_Tl3N, R3E; etc.... 244 1968 359070 KING Bliss L. Devereaux Melvin Mar. 8:30 AM Satn. 750 348 Volume 221 of Mortgages on Page 493. ENE Sec. 26-9-3; Pt Se Sec. 25; Sew4; Se NE 4; 363429 Affidavit 1968 KING Richard D. Nora Bridgeman 39 348 536 26 8:30 Dec. NEWNEW 25-9-3; Pt SW/ Fract. NW/ 30-9-4; ETC.... 363983 W.Deed 1969 Lots 11 and 12, and the West 20 feet of Lot 10, Carl Shield KING Alta L. Feb. 19 8:30 MA Block 14, Village of Delton. 364884 349 1969 W.Deed KING Pt: NWa SWa & SWa NWa Sec.1 TllN R6E Ida Harold C. King, etal Apr. 29 1:45 PM 649 1969 Baraboo Federal Savings an 368285. 254 KING Mortgage\_ Betty A. Peter J. \_366. St NE Sec. 19, T12N-R7E. Dec. Loan\_Association 369160 1970 .355 KING Lake Redstone Development/ Option Agmt Kenneth  ${f L}_i$ \_11:00AM Mar .67. SW & N & NW SE & & Pt:S NW SE Sec. 13, 113N R2E. Corp ...369161. 1970 .355. KING ake Redstone Development/Option Agmt Kenneth L Mar -69-Et: Wz NW4 NW4 Sec. 21, T13N R3E. 369353 1970 Baraboo Federal Savings KING Peter J. Betty A. 24 2:55 PM 322 St. NEt; Pt: NW4 SE4, all Sec. 19, Tl2N\_R7E and\_Loan\_Association Mortgage\_ Mar. 370019 1970 Pt: SW NE Sec. 19, Tl2N, R7E. 8 10:25 May 149 KING Betty A. Peter J. Joseph E. Janiak, etux Land Cont. 370832 197 357 Pt: SW4 NE4 Sec. 19, Tl2N, R7E, etc. W. Deed July 8:30 165 KING Betty A. Peter\_J. Joseph <u>E. Janiak, etux</u> 371129 SW4; NANW4 SE4; Pt: Saw4 SE4 Sec. 13, T13N, Branigar Lake Properties 1970 .357 K. L. W. Deed 24 1:15 PM 429 of Wisconsin, Inc. July .371600. 1970 358 KING, Etal Frank Dameron Leach Jr., et x Josephine 137 N's Lot 9. Blk 11. Village of Spring Green. W.Deed 358 184 371657 W. Deed Branigar Lake Properties of 1970 27 3:25 Wisconsin, Inc. Aug KING Kenneth\_L. Pt: NW NW Sec. 21, Tl3N, R3E, Town of LaValle. .372238. 1970 ,257 \_686 \_259 KING Hilda Peter J. \_Oct. rancis Hooker, et al Satn. .8:30 AM Volume\_189\_of\_Mortgages\_on\_page\_431 Lot 48, Ault's Addition to Lake Virginia Subdivision, Town of Excelsior. First Federal Savings and 373405 1971 KING Edward A. Patricia\_A. \_76 4... 1:30. PN Loan\_Association\_Madison\_ Mortgage Jan. 362 375269 1971 KING Charles Maynard LaVera 4:50 PM Pt: NE SW Sec. 26, T13N R3E. Winfried Bartz, etal \_8\_  $_{ t W}. { t Deed}_{ t }$ May\_\_ W. Deed 1972 Sept 1 10:30 AM \_\_370 \_688 KING Charles A. Birch, etux Josephine Lots 7 & 8 Block 14, Village of Spring Green. An undivided one-half int. in Pt: NW & SWANW & Sec. 1, TllN, R6E, City of Baraboo. 384819 Deed 371 643 KING 17 8:50 AM Robert L. Harold C. King ct. 385993 1972 Lot 1, Sauk County Survey Map #139 etc. KING Peter W. Deed 7 4:00 PM 670 Betty A. Chris W. Olson, etux Dec. 387745 Lots 4 and 15, Block 6, of the Village of 1973 374 KING, Estate by Per. Rep. Irene Mar. 1971 529. Ironton. Forrest\_M.\_Snyder,\_etux \_22\_8**:**30 284 Baraboo Federal Savings 398199 21 3:42 Lot 6 & Pt: Lot 5 Blk 18 Peck's Add. City Baraboo PM and Loan Association 462 Mortgage \_Oct. Douglas P. Lot 10 Langdon's Sub. of Lots 1, 2, 3, Block 1 1974 Dorothy Frances 398397 Langdon's Add. City Baraboo Harold Curti 3:10 PN <u> Marren Dennis Capener, etux</u> W. Deed Nov. KING 398596 1974 Pt:  $NW_{\frac{1}{4}}^{\frac{1}{4}}SW_{\frac{1}{4}}^{\frac{1}{4}}$  &  $SW_{\frac{1}{4}}^{\frac{1}{4}}NW_{\frac{1}{4}}^{\frac{1}{4}}$  Sec. 1, Tlln, R6E. PM 14 1:50 Harold C. Timothy O. Emerson, etux W. Deed Nov. 528 KING 291 \_88 404478 1975 Baraboo Federal Savings 26 1:35 PM Lot6 & Pt:Lot 5 Blk 18 Peck's Add. City Baraboo Douglas P KING and Loan Association Mortgage Nov. 406623 1976 102 Pt:  $NE_{\mu}^{1}SW_{\mu}^{1}$  Sec. 26, T13N, R3E Land Contr 410028 12 Charles Maynard LaVera 4:10 PM 47 KING Donovan Labansky, etux Apr. 1976 107 W. Deed Sep. 16 11:10 AM 173 Lot 6 & Pt: Lot 5 Blk 18 Peck's Add. City Baraboo Melvin F. Porter, etux Douglas\_P. KING 113 Carol L. 413927 1977 W.Deed 11 10:30 331 Lot 40 Lake Redstone Orig. Sub. etc. Benjamin F. Apr. Gilbert H. Burmester, etux KING Lot 1 Cert.Surv. 614 Vol. 3 Cert. Surv. Page614 419657 122 1977 United States of America Mortgage 420557 28 3:05 PM 148 in  $SE_{1}^{1}SE_{1}^{1}$  Sec. 9-13-5 Tn. Dellona Farmers Home Administration Nov. Norma B. KING **\_James**\_ 1978 123 Peter J., Sr. Kenneth E. Rathman, etux W. Deed 13 2:07 PM ~5**17** Pt:  $SE_{4}^{1}NE_{4}^{1}$  Sec. 19, Tl2N, R7E Betty A. Jan. KING 421068 124 1978 10 9:05 AM 293 Volume 303 page 485 Peter J. King, Sr. Appl.Trans Feb. Betty A. KING, Est. 1978 125 Lot 16 Walnut Hill Sub. City Baraboo being Pt:  $SE_{ij}^{1}$ Baraboo Federal Savings 422059 Jean L. James R. Mortgag e 27 2:05 PM 790  $SE_{+}^{1} Sec. 26-12-6$ KING and Loan Association Mar 1979 Jan. 136 824 429005 | 10 | 10:00 | AM W. Deed Robert L. Eugene R. Cook, etux Pt: Lots 7 & 8 Blk 3 Brown's Add. City Baraboo Eleanor KING Pt:  $NE_{4}^{1}SW_{4}^{1}$  Sec. 26, T13N, R3E. Land Contr. Vendor 429216 1979 18 1:40 PM 232 Reel 102 Image 47 in Pt:  $NE_{4}^{1}SW_{4}^{1}$  sec. 26-13-3 LaVera Charles Maynard King Cert. Term Jan. KING, Est. 137 380 141 1979 429317 25 8:30 AM Pt.  $NE_{u}^{1}SW_{u}^{1}$ , Sec. 26-13-3.... KING. Charles Maynard Donovan Labansky, \_etux W.Deed Jan. 432228 W.Deed 1979 857 144 12 11:40 AM Peter J. Chris W. Olson, etux Pt. SE如E中, Sec. 19-12-7 Town Fairfield. KING June 433590 Susan M. estern Federal Savings 1979 10 9:45 165 Assessor's Lot 251 City Reedsburg ΑŊ KING Richard A. and Loan Association Mortgage Aug 434865 Q.C.Deed 1979 Oct 146 5 174 8:30 Aaron King ΑM Susan KING Lot 3 Beau Riverain North Sub. Tn. Spring Green 150 889 Lot 48 Ault's Add to Lake Virginia a Sub in 437758 1980 Q C Deed Mar 14 11:40 AM Sec 13 Tl2N R5E Tn Excelsior Patricia Ann King Edward Adai: KING

440357

W. Deed

Wisconsin Wildernest

Properties, Inc.

KING

Aaron

1980

Aug.

15 8:30 AM

155 99

Lot 3 Beau Riverain North Sub. Tn. Spring Green.

LOCATE NAME BY REFERENCE TO KEYTABLE IN FRONT OF THIS SECTION. FAULTLESS RECORD INDEX GRANTOR DATE OF RECEPTION . NO. OF INSTRUMENT 1. BOOK DESCRIPTION OF LANDS GIVEN NAMES A TO K GIVEN NAMES L TO Z **GRANTEE** HOUR OF DA SURNAME . KIND OF INSTRUMEN MONTH DAY 2. PAGE 441118 1980 156 Jean L. James R. Lot 16 Walnut Hill Sub. City Baraboo in SELSEL Sec 26-12-6 Michael A. Snyder, etux KING W. Deed Sep 19 4:05 PM . .... العلام العلام العلام العلام العلام العلام العلام العلام العلام العلام العلام العلام العلام العلام العلام العلا . ------... - .. . ... • • • \* \* \* \* \* .... ----مستحوف والمراجع والمستحوف والمراجع والمراجع والمستحوف والمراجع والمستحوف والمراجع والمستحدد والمستحوف والمراجع e and the second of the second

GENERAL INDEX-GRANTOR CO., MILWAUKEE Y-88384 GRANTOR DATE OF RECEPTION 1. BOOK GRANTEE **DESCRIPTION OF LANDS** GIVEN NAMES GIVEN NAMES SURNAME 2. PAGE HOUR а то к 365271 1969 350 KLITZKE Alvin P. Alvin P. Klitzke, etal Affidavit. 22 SW4\_NW7; E2 SW4; W2 SE4 all Sec. 33, T13N R5E. May. .8:30 AM 262 \_365273 1969 .350 W.Deed 365788  $S_{5}^{1}$   $S_{4}^{1}$   $S_{5}^{2}$  Sec. 33, T13N\_R5E. William H. 264 KLITZKE  $Evaline_I$ . Herbert C. Rabuck, etux May. 22 \_8:30|AM 1969 350 696 KLITZKE Part St SW Sec. 36, Tl2N, RLE; Agnes Walter H. Sr. Allen Klitzke, etux June 25 W.Deed 8:30 AM 366398 252 Pt. Swa, NWSW, Pt. NWSW, NWSW, SW NW, Eschia, Farmers Home Administration 1969 Evaline I. William H. KLITZKE W SE Pt. Sec. 33, Tl3N, R5E.
Orig. Volume 210 of Mtgs. on Page 212. United States of America July 31 3:25 Mortgage Edna 366973 1969 David Klitzke, etal 15 8:00 AM KLITZKE Elmar 330 Satn. Rerecorded: Vol. 210 of Mtgs. on Page 480. Sept 380138 W. Deed 367 410 1972 Walter H. Klitzkes, Jr., 8:30 AM KLITZKE Walter H., Sr Agnes Mar. Naswa & Saswanwa Sec. 36, & Elanga Sea Sec. 35-12-4 368 General Telephone Company 380539 1972 Pt: Sw4 Nw4 Sec. 33, Tl3N R5E Town of Dellona of Wisconsin 10 2:35 PM 12 William Easement Apr. Evaline KLITZKE .380562. 1972 .368 Allen\_E. Beverly\_Klitzke KLITZKE,\_Estate Final Jdgmt 11 11:05 AM 29-Pt: St SW/4 Sec. 36, Tl2N RIE .Apr Pt:SW4 Sec.33,T13N R5E. SW4 NW4; E> SW4;W> SE4 w/ 381052 1972 United States of America .267. 17 368 675 KLITZKE Mortgage. 5. 11:25AM Evaline I. William H. Farmers Home Administration May except...33-13-5... Margaret General Telephone Company of Wisconsin 381502\_ 1972 May 8:30 AM Paul F, Mabel E Easement KLITZKE Ervin Pt: NW NE Sec. 18, T12N, RhE, Town Reedsburg. 373 386435<u>.</u> 197 8:30 AN Pt: SS A Sec. 36, T12N, RLE. etux L.Cont Jan Walter H. Klitzke, Jr., KLITZKE 214 Beverly 1973 Mar. 374 387625\_ W. Deed 15 KLITZKE, Etal Mabel Frank A. Wilcox, etux 11:39 Lot 5 Assessor's Plat #2 City Reedsburg. General Telephone 384 Margaret E 397561 1974 Company of Wisconsin \_Sept.\_12\_8:30 Paul F. 438 Pt:  $SW_{\overline{\mu}}^{1}NE_{\overline{\mu}}^{1}$  Sec. 18, T12N, R4E, Tn. Reedsburg. Esmt. KLITZKE Ervin H. 287 Production Credit Association 401013 w/except Sec.33-13-5,etd. 1975 William H. KLITZKE Evaline I. Mortgage 286 Pt:\_SW:\_Sec.\_33,\_T13N,\_R5E\_SW::NW::;E:SW::;W:SE:/ \_of\_Baraboo PM May\_ 2:50 aul, Mabel 388 267 401178 W.Deed 1975 May 22 8:00 AM Pt:  $NE_{\pi}^{1}SW_{\pi}^{1}$  Sec. 17, Tl2N, R4E SW $_{\pi}^{1}SE_{\pi}^{1}$  Sec. 23, Tl2N, R4E; Pt:  $W_{\pi}^{2}NE_{\pi}^{1}$  &  $E_{\pi}^{1}NW_{\pi}^{1}$ Harold E. Collies, etux KLITZKE Ervin Margaret 289 Janet M. 402703 197 United States of America Sec. 26, Tl2N, R4E; Pt:  $NW_{4}^{1}$ 22 11:55 AŅ 34 David A. Farmerz Home Administration Mortgage KLITZKE Aug. 403276 1975 Sept. 25 8:00 AM 455 Pt:  $NE_{\mu}^{1}SW_{\mu}^{1}$  Sec. 17, Tl2N, R4E W. Deed KLITZKE Ewald Harold E. Collies, etux 403716 W. Deed 197 390 727 17 10:00 AM KLITZKE Ewald Edward R. Zobel, etal Oct.  $SE_{4}^{1}NW_{4}^{1}$  Sec. 17, T12N, R4E. Pt:  $NW_{+}^{1}SW_{+}^{1}$  Sec. 29, Tl2N, R6E; Pt:  $NE_{+}^{1}SW_{+}^{1}$  Sec. 29, Tl2N, R6E; Pt:  $SE_{+}^{1}SW_{+}^{1}$  Sec. 29, Tl2N, R6E 405441 100 1976 KLITZKE Victorien M. Joseph M. Soeldner, etux Mortgage 218 23 4:25 PM Alvin P. Jan. 105 1976 July 408898 Lorna Naswit&saswinwi Sec. 36 & Eaneisei Sec.35-12-4 W.Deed Walter H. Klitzke, Jr 26 8:30 ΑŇ Walter H. KLITZKE 1976 The Federal Land 410097 Sep| PΜ 256 KLITZKE Alvin P. Victorien M Bank of Saint Paul Mortgage 20 1:20 Pt:  $NE_{\perp}^{1}SW_{\perp}^{1}$ ,  $NW_{\perp}^{1}SW_{\perp}^{1}$ ,  $SE_{\perp}^{1}NW_{\perp}^{1}$ ; Pt:  $SE_{\perp}^{1}SW_{\perp}^{1}$  Sec. 29, Tl2N, R6B Volume 355 of Deeds on page 455. Pt. NWHNWH, Sec. 26; pt. SWHNWH, Sec. 26; Pt. EZNEH, Sec. 27-12-4. 411365 109 Janet 1976 224 22 8:30 AM Agreement KLITZKE, etal David W. L. Hitchcock, etal Nov. 112 The Federal Land Bank 413397 197 AM 390 KLITZKE, Etal Alvin P. Victorien M Mortgage 15 8:50  $S_{2}^{1}NW_{1}^{1}$ ,  $SW_{1}^{1}$ ,  $NW_{1}^{1}SE_{1}^{1}$ ,  $N_{2}^{1}SW_{1}^{1}SE_{1}^{1}$  Sec. 27, T12N, R5E Mar of Saint Paul 91216 Commodity Credit Corportio SaukCounty ASCS 197 FILE Harvestore, etc.  $NE_{4}^{1}NW_{4}^{1}$  Sec. 26, Tl2N, R4E, Tn/ CLITZKE Fin.St. 29 1:30 David A. Aug. Pt:  $SW_{\overline{L}}^{1}$  Sec. 33, T13N, R5E.  $SW_{\overline{L}}^{1}NW_{\overline{L}}^{1}$ ;  $E_{\overline{L}}^{1}SW_{\overline{L}}^{1}$ ;  $W_{\overline{L}}^{2}SE_{\overline{L}}^{1}$  w/except. Sec. 33, T13N, R5E 419463 Mortgage 18 8:30 AM 837 KLITZKE William H. Evaline I. Thorp Finance Corporation  $Nov_{\bullet}$ 420299 123 152 1977 Land in Blk. 18 Peck's Add. City of Baraboo. KLITZKE,\_etal W.Deed 30 1:20 PM Virginia . Dec. Dawnene E. Riedel 130 411 424952 1978 SWANWA; EZSWA;NWASEA;NZSWASEA; Pt: NWASWA Evaline I. July 21 11:30 AM KLITZKE William H Thorp Finance Corp. Mortgage Sec. 33, Tl3N, R5E, Tn. Dellona  $SW_{\downarrow}^{1}NW_{\downarrow}^{1}$ ;  $E_{2}^{1}SW_{\downarrow}^{1}$ ;  $NW_{\downarrow}^{1}SE_{\downarrow}^{1}$ ;  $N_{2}^{1}SW_{\downarrow}^{1}SE_{\downarrow}^{1}$ ; Pt:  $NW_{\downarrow}^{1}SW_{\downarrow}^{1}$  Sec. 33, Tl3N, R5E, Tn. Dellona. 134 427702 1978 Evaline I. ...8:30 AM 628 William H. Thorp Finance CorporationMortgage Nov. 13. KLITZKE 429435 137 1979 Feb. 1 8:30 ΜA 535 Pt:  $NE_{4}^{1}SE_{4}^{1}$  Sec. 28, Tl3N, R6E Vil. Lake Delton Dale E. umbird Cheese Mart, Inc. Mortgage KLITZKE 1979 430750 139 The Federal Land Bank Pts. NETSWT, NWTSWT, SETNWT & pt. SETSWT, 29-12-6. 524 12 Alvin P. of Saint Paul Apr. 2:10 Victorien M. Mortgage KLITZKE General Telephone 431800 1979 141 Janet 25 2:20 PM David Easement May Pt. Wan Reedsburg. KLITZKE Company of Wisconsin 241 Pt. NWISWI, Sec. 33, Tl3N, R5E. SWINWI; E2SWI; Pt. W2SEI, Sec. 33, Tl3N, R5E. SWINWI; E2SWI; SWISEI Sec 18; SEISEI Sec 18 and NEISEI Sec 18 NWISWI Sec 17 Tl2N R4E 432580 Mortgage 1979 United States of America, June 28 8:00 AM William H. KLITZKE Evaline I. Farmers\_Home\_Administration 393\_ 149 52 153 436643 1980 Mortgage 439272 8 9:00 AM Ewald The Reedsburg Bank Jan KLITZKE 1980 Pt. NWLSEL Sec 27, Tl2N, R5E. Tn. Excelsion 376 W. Deed June 12 10:45 AM Alvin P. Victorien M. David L. Herritz, etux KLITZKE 1980 441134 156 429 22 8:30 SWASEA, Sec. 18, Tl2N, R4E. W.Deed 442936 AM KLITZKE Ewald Harlen C. Olson, etux Sep.  $NW_{\downarrow}^{1}NW_{\downarrow}^{1}$  Sec 26; Pt.  $SW_{\downarrow}^{1}NW_{\downarrow}^{1}$  Sec 26;  $E_{2}^{1}NE_{\downarrow}^{1}$  Sec 27; Tl2N, R4E & Pt.  $W_{2}^{1}NE_{\downarrow}^{1}$  &  $E_{2}^{1}NW_{\downarrow}^{1}$  Sec 26-12-4, etc. 159 615 State of WisconsinDeart. Agri. Trade, etc, etal 1980 Janet 8:30 AM Farm. Pres. 30 Dec David KLITZKE, Etal

GENERAL INDEX-GRANTOR DO LOCATE NAME BY REFERENCE TO KEYTABLE IN FRONT OF THIS SECTION CO., MILWAUREE Y-88384 GRANTOR DATE OF RECEPTION 1. BOOK NO. OF INSTRUMEN DESCRIPTION OF LANDS GIVEN NAMES GIVEN NAMES GRANTEE SURNAME 2. PAGE KIND OF INSTRUMEN HOUR 352272 1966 KNUTESON Donald W.Deed 0ct 196 8:15 AM 127 Lot 3 Blk 4 in the Village of Sauk City. Marcus J. Wenzel, etux 354938 337 KNUTESON, Estate Art Donald Knuteson F.Jdt. 23 11:30 AM Lot 3, Block 4, Village of Sauk City
Waway Sec. 14; SWSW Sec. 11; NENE Sec. 15-12-3; May 70 356601 W.Dæd 1967 Gertrude 339 Harold Sept. 15 3:00 NWSW Sec. 11, Tl2N, R3E; KNUDSON Frank Svoboda, etux 228 Gertrude 1968 342 358781 KNUDSON Harold James E. Knudson, etux 267 Land in Block 6, Titus Add., City of Reedsburg. 8:30 AM W. Deed Mar. Darleen C. 1968 359048 342 James E. Rosa Howard, etal 506 Land in Titus' Add. to City of Reedsburg. KNUDSON W.Deed Mar. 26 8:30 359254 L968 Darleen C. 8:30 AM Part Lot 8, Block 6, Original Plat, City Reedsburg Pt: SE4 SE4, E2 E2 SW4 SE4; PT; SE4 SW4 all Sec. 17, Mortgage Apr. 129 KNUDSON James E. Farmers & Merchants Bank 355 541 369705 1970 T9N, R3E. 8:30 AM Walter Iva Gen. Telephone Co. of Wisdonsin Eamt. KNUDSON Apr. 372085 1970 Gertrude 8:30 AM Frank Svoboda, etux · Deed Harold Sept. KNUDSON Pt: SE4 SW4 Sec. 11, T12N, R3E. Courts in Town of Sumpter .46369. 1971 J.E. Bank of Prairie du Sac KNUDSON Personal Property known as Apt 1 Bldg J.Bluffview/ Fin.St. 11 8:30  $\mathtt{Nov}_ullet$ \_381440\_ 1972 David B. KNUTZEN Margo M. Edward W.Kniola, etux W.Deed 641 Lots 1 & 2 Oriole Add Lake Redstone Sub-May .381922 369 1972 June 13 2:15\_ 214\_ Lot 12, Block 12, Baraboo (old plat), etc. Ord.Sum.Set KNUDSON, Estate Ethel Darby Theodore Knudson Co-Executors 382271 1972 369 458 June 28 Exec.\_Deed 11:25AM Pt: Lot 12, Blk 12 Baraboo (old plat) etc. KNUDSON,\_Estate\_By/\_parby\_Theodore Virgil Parsons, etux The Federal Land 386485 1973 746 Pt:SE45W4;SE4Sec. 17, T9N, R3E Bank of Saint Paul Jan. 3:00 PM KNUDSON Robert E. Mortgage Gloria J. 373 || 242 SE4; PT: SE4SW4 Sec. 17T9N, R3E. 386484 1973 W. Deed 3:00 PM KNUDSON Iva Walter Robert E. Knudson, etux Jan. 386711 Mortgage 197 Jan. '18| 8:30 SE's: SE'sSW' w/except. Sec. 17, T9N, R3E. Robert E. Walter Knudson, etux KNUDSO N Gloria J. 273 401 Darleen C. 387156 1973 Pt: Lot 8, Blk. 6, Orig. Plat City Reedsburg.

Certain personal property known as Apt. 1 in Bldg KNUDSON James E. Farmers & Merchants Bank Mortgage Feb. 9:30 AM 1974 65362 Fin. St. 26 8:30 AM Bank of Prairie du Sac Apr. J, Bluffview Courts, Tn. Sumpter KNUDSON J. E. 403742 Pt: Lot 8 Block 6 Orig. Plat City Reedsburg. 1975 290 Darleen C. 124 Mortgage KNUDSON Farmers & Merchants Bank Oct. 20 9:15 AM James E. 426308 1978 132  $SE_{4}^{\frac{1}{4}}$ ; pt.  $SE_{4}^{\frac{1}{4}}SW_{4}^{\frac{1}{4}}$ , Sec. 17-9-3 493 KNUDSON Gloria J. Robert E. Knudson Q.C.Deed 12 2:05 PM Sep. The Federal Land Bank 426309 1978 132 494 Pt.  $SE_{4}^{1}SW_{4}^{1}$ ;  $SE_{4}^{1}$ , Sec. 17-9-3. 2:05 KNUDSON Robert E. of Saint Paul Mortgage Sep. 426353 Satn. 197B Sep. 14 Volume 273 of Mortgages on page 124 1:50 Walter Robert E. Knudson, e tux KNUDSON Iva 426375  $SE_{\mu}^{1}$ : Pt:  $SE_{\mu}^{1}SW_{\mu}^{1}$ , Sec.17, T9N,R3E. 1978 132 8:30 AM KNUDSON 15 Mortgage Sep. .585.  ${ t Robert_{-}E_{ullet}}$ Walter\_Knudson,\_etux\_ Lot 3 Plat of Honey Creek Assessor's Plat 1 Tn. Honey Creek in SE4SW4 Sec. 18, TlON, R5E Baraboo Federal Savings 135 Patricia A. Robert L. 428293 1978 667 2:00 PM KNUDISON and Loan Association Mortgage Dec 432871 1979 142 Darleen C. 880 Pt: Lot 8 Blk 6 Orig. Plat City Reedsburg Farmers and Merchants Bank Mortgage July 11111:00 KNUDSON James\_E. 146 General Telephone 434935 1979 280 9 2:00 PM SELSELSWL Sec. 17, TON, R3E, Tn. Bear Creek Esmt. Oct. KNUDSON Robert E. Company of Wisconsin 

GENERAL INDEX-GRANTOR LOCATE NAME BY REFERENCE TO KEYTABLE IN FRONT OF THIS SECTION TILLER CO., MILWAUKEE Y-88384 **GRANTOR** DATE OF RECEPTION NO. OF INSTRUMENT 1. BOOK DESCRIPTION OF LANDS GRANTEE GIVEN NAMES GIVEN NAMES 2. PAGE SURNAME KIND OF INSTRUMEN 351068 1966  $NW_4^1SE_4^1$  Sec. 3, TllN, R7E;  $NE_4^1SE_4^1$  Sec. 3, TllN, R7E; George Edward Esther M. Cook 215  $W_2^1$   $NW_4^2SW_4^1$  Sec. 2, TllN, R7E. COOK, Estate 2 10:00 AM F. Jdt. Aug. 11966 332 351964 Part NW4SW4 Sec. 35, T12N, R6E. Leonard W. Leonard W. Cook Jr. etux W.Deed 28 2:00 PM 470 Sept. 351965 1966 Baraboo National Bank 2:00 PM 177 Part  $NW_{4}^{1}SW_{4}^{1}$  Sec. 35, Tl2N, R6E. Jerri Anne Leonard W. Jr. Sept. COOK Mortgage 351976 F.Jdt. Original Land Contract: 332 1966 8:30 AM 484 Carl B essie Cook Assignment of Land Contract: Vol. 313 Page 178 COOK, Estate Sept. Delilah 332 Part SEASEA Sec. 2; Part NEANEA Sec. 11; No NWA 352153 1966 Jack Harrison, etux W.Deed 1:35 PM  $NE^{\frac{1}{4}}$  Sec. 11. All Tl2N, R7E. KOCH Elmer 724 Pct. Persis M. 352656 Lots 1-4 inclusive; Lots 12-19 inclusive Koch's 1966 Theodore S. Philip Mechanic KOCH W.Deed Nov. Sub. Vil. West Baraboo. 352750 238 1966 8:30 AM Volume 214 of Mortgages on Page 525. Harold Miller, etux COOK Bessie Satn. Vov. E'z NE'a Sec. 32; E'z SWa SE'a Sec. 29; SE'a SE'a Sec. 29 354193 1967 \_336 AM Franklin F. Cook, etux 3 9:00 Myrtle\_ W.Deed \_\_31 COOK  ${ t Forrest\_S}$  .  $\mathtt{Apr}_{ullet}$ E's NE's Sec. 32; E's SW's SE's Sec. 29; SE's SE's Sec. Charlene J. .354196. 1967 .239. 3 10:00 AM \_470. all Tl2N R7E. Franklin F. Mtg... Apr. Forrest S. Cook, etal. .354368. 1967 ..239. Pt: NW Sw Sec. 35, Tl2N R6E. COOK Jerri Anne The Baraboo National Par 1:00 PM 640 Leonard W. J Mtg  $\Delta pr$ 241 21 355419 1967 KOCH Household Finance Corp. Laura R. Lot 9 Block 14 Moore & Drowns Add., City of Barabo Mortgage 27 8:30 AM June 338 1967 355612 COOK, Estate Elmer Jesse Dorothy P. Cook No Lot 7 Blk 1, Peck's Add., City of Baraboo. 10 dt-Sum.Set July 11 9:30 1967 340 357474 436 14 1:00 PM Pt: NW cor. El NE SE Sec. 2, TllN R5E. Alice Willis James Wedekind, etux W. Deed KOCH Nov. 340 357621 .967 574 Part St NEt Sec. 9, TllN, R5E; KOCH Alice Willis C. Nov. 1968 Ernest Shimniok, etal. 4:00 PM L. Cont. 358351 Persis M. 341 James H. Girling, etux 587 11:45 AM KOCH Theodore S. Lots 5, 6, 7, Koch's Sub., Vil. West Baraboo. L. Cont. Jan. 342 LaVona 1968 358819 Robert H. COOK 297 Part SW4 SE4 Sec. 10, Tl2N, R6E; City of Baraboo, etal 2:30 PM W.Deed Mar. 1968 345 360882 KOCH, Etal Ruby Village of Prairie du Sac Q.C.Deed July 24 8:30 AM Land in Sec. 36-10-6; .360963 1968 -345 COOK Dorothy P. W.Deed 361956 248 248 No Lot 7, Blk 1 Peck's Add to City of Baraboo. Virgil C. Parsons, etux \_29\_3:30|PM 1968<sup>y</sup> Gertrude M. Leonard M. Speth, etux 24 2:50 Satn. Sept. PM 133 Volume 222 of Mortgages on Page 545. 250 531 1969 364283 KOCH Effie 0. Roy F. Farmers & Merchants Bank Part Lot 8, Mott's Second Add., City Reedsburg. 8:30 AM Mar. Mortgage .365298 1969 .350 KOCH Betty M. Raymond W. Harold K. Higginbotham, etux \_W.Deed .8:30 AM ...288... .May\_ Pt: SE4 NE4 Sec. 12, T8N R3E. .252. Patsy .365914 1969 Mortgage **366258** July **1**969 Steven 351 Ptlots 14 & 15, Blk 14, Clark's Second Add City-Reeds-Harry P. Hearn 4:20\_PM Merna 351 COOK Melbourne F. Gen. Telephone Co. of Wis. 8:30 AM Esmt. July 395 Part NWSE Sec. 26. Town of Franklin. 368497 1970 .354 Alice Willis C. 199 St NE Sec. 9, TIIN R5E, with exception. Ernest Shimniok, etal W.Deed 4:35 PM Jan. LaVona 368733 1970 Mortgage COOK Robert H. Thorp Finance Corporation 698 S' SE' Sec. 10, T12N R6E. Feb Part NW4 NW4 Sec. 26; Part SW4 NW4 Sec. 26, E2 NE4 Sec. 27, All Tl2N, RLE; 355 291 1970 369386 KOCH, Etal 8:30 AM Q.C. Deed W. L. Hitchcock Mar. Idana 369833 .970 ررر 675 27 Lot 10 Withington's Addition City of Baraboo. COOK, Etate Fin. Jdgmet Apr 10:05 Forrest S. Myrtle E. Cook Al 255 619 369917 1970 Volume 192 of Mortgages on page 39. COOK 8:30 AM May Roy H. Becker, etux Satn. Bessie 370888 General Telephone Company 1970 357 t: S14 SE4 Sec. 2 T8N. R3E, Town of Spring Green. Raymond W. Betty M. Easement 8:30 AM 226 July of Wisconsin .371281 1970 Lots 23,24,25,26,27,28,29,30 of Blk 7, Unit #1 COOK Bessie Katherine Malisch Phelps Dells Manor, Villageof Lake Delton.
Lots 8,9,10 & 11 Koch's Sub. Vil. West Baraboo. Lot 1 W.Deed Aug. 1970 373193 359 KOCH, Estate Persis M. Theodore S. Koch Blk 3 & Lots 10,11,12,13,14 & 15 Bk 4 Vil.N. Freedom 15 11:30 AM 624 rt.of Term. Dec 373859 W. Deed 360 375 1971 Feb. 11 10:55 AN KOCH Theodore S. James H. Girling, etux ots\_5,6,7, Koch's Sub., Village\_of\_West\_Baraboo.\_ Lots 8, 9, 10 and 11, Koch's Subdivision 1971 360 373877 W.Deed Theodore S. 1:15 PM 392 Philip J. Edwards Feb. 12 KOCH Village of West Baraboo. 375577 362 234 1971 Florence A. Albert E. 8:30 AM Pt: FNW Sec. 9, T8N, R3E, Town of Spring Green. 10 Thomas T. George Q.C.Deed KOCH June 376921 W. Deed 1971 363 556 Lot 48 Second Addition to Lazy Acres Subdivision Judith 20 8:30 AM Donald Lee Gibbs, etal Aug. Town of Merrimac. Donald COOK 363 702 1971 Aug. 377107 Abr.Sum.Set 10:20 AM Charles E. 31 Daisy E. Cook Pt: Lot 5, Blk. 8 Vil. now City of Baraboo. COOK, Estate 366 ..379286. 1971 KOCH Alex Laverne Joseph F. Kosik, etux 417 265 Sw4.Nw4 Sec. 22, TllN R7E except E 10 acres Lot 9, except North 10 feet; and Lot 10, all Block W.Deed 379868 Dec. 1972 30 3:00\_PM Feb. 8:30 AM E. D. Gruber 592 Bruce M. Leora L. Mortgage 1, Owen's Add. Village of Prairie du Sac. KOCH Lot 24, First Addition to Luck's Sub. Vil. Prairie 1972 266 380321 Bank of Prairie du Sac 10:05 AM du Sac being Pt: SWANE Sec. 1, T9N, R6E. KOCH Bruce M. Leora L. Mortgage Mar. 23 197 AXXXXXXXXXXX XXXXXXX XXXX XXX XXX WXXXXXXXXXX KRAKKKK. WAXXX BIXXXBW Streenery XX xdeedxoodex x xectox x XXXX First Federal Savings and Judith A. Lot 8 Blk 4 & Lot 8 Blk 5 all Lake View Sub. in .382269... 1972 COOK Dean R. Loan Association of Madison Mortgage ! June 245 SE4 NW4 Sec. 31-13-6 Town of Delton 28.9:25 AM 382794 W. Deed 370 56 1972 21 3:05 PM COOK John D. Sonja I. Cook July Lot 10, Blk. 4, Case's Sub. City Baraboo. 269 LaVona 383627 1972 Aug. 621 Sty SEtsSec. 10, T12N R6E w/exception. 28 1:15 PM COOK Robert H. Wisconsin Finance Corporation Mortgage General Telephone Company ..384162. 1972 371 KOCH Raymond W. Pt: No No NE NE Sec. 12\_T8N\_R3E\_In\_of\_SpringGreen 20 8:30 AM 230. of Wisconsin Easement. Sept. Lot 9, Block 14, Moore and Drown's Addition, City 1972 .385356 of Baraboo & south side of vacated alley adjacent W. Deed 220 Dorothy E. Kopecky Laura\_Rosella Nov.

272

135

8:15 AM

Pt: NWASWA Sec. 35, T12N R6E Pt: Sasea Sec. 2, T8N, R3E. Pt: NELANEL Sec. 12, T8N, R3E & Pt: Selanel Sec. 12, T8n, R3E, etc.

<u> ...38571</u>0.

Mortgage

386908 Judgment

The Baraboo National Bank

Betty M. Koch, Dfdt.

COOK

KOCH, Ptff.

Jerri Anne

Leonard W. Jr

Raymond W.

1972

Nov.

27

1973 Jan. 31 8:30 AM

	()	LOCATE NAME BY R	EFERENCE TO KEYTAB	BLE IN FRONT OF THIS SECTION.					
	FAULTLESS RECORD INDEX	GRANTOR			1. NO. OF INSTRUMENT	DATE OF RECEPTION	N 1. BOOK	H. C. MILLER CO., MILWAUKEE Y-88384	
	SURNAME	GIVEN NAMES A TO K	GIVEN NAMES L TO Z	GRANTEE	2. KIND OF INSTRUMENT	MONTH DAY HOUR	PART 2. PAGE	DESCRIPTION OF LANDS	
	COOK, Etal	. Frieda L.	. Leward A.	The Baraboo National Bank	388934	May		Assigns Vol. 368 of Deeds on page 222.	
!	COOK, Estate	Jesse W.	O cancela was mandame militare are functional entires. Part	Alice Cook, etal	Cert.Det.Des 388935	cent   22 11:30   1973	375	Lot 4/Block 3 of Tuttle's Sub. to City of Baraboo.	
	COOK, Estate	Jesse W.	La Vona	Alice Cook	Cert.Term. 392449	May 22 11:30	AM 530 278	Lot 3, Block 3, of Tuttle's Sub. to City of Baraboo.	
	COOK .:		Robert H.	Wisconsin Finance Corporat		Nov. 9 8:30	AM 701 381	Pt: S2SE4 Sec. 10, T12N, R6E	
	COOK	.Daisy		Charles H. Thompson, etal		Apr. 16 1:15	PM 473	Pt:Lot 5, Block 8, Original Plat, City of Baraboo.	
	KOCH	Bruce M.		Bank of Prairie du Sac	Mortgage	Apr. 26 9:45	•	Bt: Lot 9; Lot 10 Blk. 1 Owen's Add. Vil. Prairie d	u Sac.
	_KOCH .	Emilie M.	Raymond W.	Richland Center Federal Savings and Loan Associati	n_Mortgage	1974 _May_30_8:30_		Lot_34_First_Add_to_Hiawatha_at_the_Dells	
	KOCH, Ptff.			Dfdt. Betty M. Koch(Rautenkranz)	396058 Order	1974 June 20 8:30	383 AM 120	Order Confirming Title to Real Est.: Pt: NELNEL Sec. 12, T8N, R3E; & Pt: SELNEL Sec. 12, T8N, R3E	
	косн		Raymond W.	Leonard A. Pletzer	396536 W. Deed	1974	383 AM 446	Pt: SE <sup>1</sup> <sub>4</sub> NE <sup>1</sup> <sub>4</sub> Sec. 12, T8N, R3E	
	KOCH	und Secundarity and the continuents of them and desirable of the contents	Raymond W.		396690 W. Deed	1974 July 24 8:30	383	Pt: $NE_{\mu}^{1}NE_{\mu}^{1}$ Sec. 12, T8N, R3E	
	COOK		LaVona Robert H.	Wisconsin Finance Corporat	397113	1974	283	Pt: $S_{2}^{\frac{1}{2}}SE_{4}^{\frac{1}{4}}$ Sec. 10, T12N, R6E	
		TI-P-P2 - ^		Steven W. Holtz, etux	397881	1974 Oct. 1 8:30	384		ond
	KOCH_	• Effie O.	Roy F.		398359	1974	385	Land_in_Mott's_Second_AddCity_ReedsburgSee_Red Pt: SW\(\frac{1}{4}\)NE\(\frac{1}{4}\) Sec. 26, TlON, R4E, Tn. Honey Creek	oru
	COOK	Judith L.	Melbourne F	Baraboo Federal Savings	Q.C.Deed 401634	0ct. 31 9:50 1975	287		
	KOCH	David_M.	LaVona	and Loan Association	Mor_tgage_ 402445	June 18 10:12	288		
	COOK	*	Robert H.	Wisconsin Finance Corporat	ion Mortgag 405381_	e Aug. 6 3:45	PW 585	Pt: $S_{2}^{\frac{1}{2}}SE_{1}^{\frac{1}{4}}$ Sec. 10, T12N, R6E.	
	КОСН	Alice	Willis C Patsy	Clarence Koch, etux General Telephone		Jan. 21 8:40	AM 133	$S_{\overline{2}}^{1}NE_{\overline{4}}^{1}$ Sec. 4, TllN, R5E	· · · · · · · · · · · · · · · · · · ·
	KOCH	· · · · · · · · · · · · · · · · · · ·	. Steven	Company of Wisconsin	Esmt	Apr. 26 8:30	AM 436 I	t: Lots 14 & 15 Blk 14 Clarks Second Add. City Reed	s <b>t</b> urg
	соок	Elaine		Reva Klagos	Pr. Atty.			Power of Attorney - See Record	
F70-9644 - 4	COOK, Ptff.	Franklin		Henry R. Kluender, etal Dfo	ts. Jdgmt.	May 28 8:30	AM 607	Pt: $NE_{4}^{1}SE_{4}^{1}$ , $NW_{4}^{1}SE_{4}^{1}$ & $W_{2}^{1}SW_{4}^{1}SE_{4}^{1}$ Sec. 29-12-7	NO 17 MA AN ARMADO AND THE ARMADO AND THE ARMADO AND AR
	COOK, Ptff.	Franklin		enry R. Kluender, etal,Dfd				Pt: $NE_{ij}^{1}SE_{ij}^{1}$ , $NW_{ij}^{1}SE_{ij}^{1}$ & $W_{2}^{1}SW_{ij}^{1}SE_{ij}^{1}$ Sec. 29, T12N, R7E,	
	КОСН	Gertrude		Harold P. Kirch, etux	407989 W. Deed		104 3 PM 133	Pt: Lots 4 & 3 Blk.8 Orig. Plat Vil. Sauk City	ana ana na nananakan mana manaya madak dalamahin akin ta mamanjaan (, ana san san san san san san san san san
	KOCH, Estate	\ raiseemak	Roy F.	Effie Koch App.Tr	407991 ans.Jt.Prop.	1976 June 15 8:20	104 AM 134	Volume 312 of Deeds on page 070.	
	KOCH .	Idana Clare <b>n</b> ce	The state of the s	,	408111	June 15 8:20 1976 t June 18 11:40		Pt: $S_{2}^{1}NE_{4}^{1}$ Sec. 4, TllN, R5E	,
	COOK	Cheryl R. George E.,	Jr.	Western Federal Savings and Loan Association		1976	106	Pt: Lots 2 & 3 Blk 24 Orig. Plat City Reedsburg	
		George ₽••			409632 W. Deed	1976 Aug. 26 8:30	106	Lot 13 and Pt; Lot 12 Blk 14 City of Reedsburg being Pt: SELNWL Sec. 10-12-4	
	KOCH	T_1	Russell Mary Tana	Buford H. Mallo, etux	410022	1976	107	Lots 18 and 19 in the Windings in Gov. Lot 2	
	косн	John J.	Mary Jane	Bank of Prairie du Sac	Mortgage 411128_	Sep. 16 10:30	108	Sec. 25, TlON, R6E, Tn. Prairie du Sac Lot 24 First Add. Luck's Sub. Vil. Prairie du Sac	To the company of the last of the company of the co
	KOCH	Bruce M.	Leora L. LaVona	Roy G. Lindquist, etux	W. Deed 411485	Nov. 9 10:00	109	The second secon	y ar collection agreement from the depletional or deleterated extension our reactions of a
	COOK .	- acceptable for finished the case of the contract of the cont	Robert H.	Harold Machtan	Mortgage 412719	Nov. 29 9:50	AM 398 111	V. SZSEL Sec. 10, Tl2N, R6E Undivided one-half int. in Lot 34 First Add.	
	косн	Emilie M.	N 1188 No. Burr of N 1972an of Bibliotic Administration (Balance Co. 1972an )	Raymond W. Koch	Q.C.Deed 413009	Feb. 1 11:10	******* /-	Hiawatha at the Dells Sub., Vil. Lake Delton	
	косн		Theodore S.	Robert Koch	Land Contr.	Feb. 18 2:58	PM 648	Lot 15 & Pt: Lot 14 Blk 4 Vil. North Freedom form	loom
	KOCH, Est. by Per. 1	Rep.	Theodore S.	The Zenco, Inc.	413162 Q.C.Deed	1977 Mar. 1 10:40		Pt: Lot 13 and Pt: Lot 14 Block 4 Vil. North Freedom, form. Vil. Bloom	The second of the second of the second are should be a second as the second of the sec
	KOCH, Est. by Per. 1	_	Theodore S.	Robert Koch	413163 Q.C.Deed	1977 Mar. 1 10:40	112 AM 37	Lot 15 and Pt: Lot 14 Block 4 Village of North Freedom form. Vil. Bloom	
* 0794aws.	косн	, a	Robert	The Zenco, Inc.	413164 W. Deed	1977 Mar. 1 10:40	112 AM 38	Lot 15 and Pt: Lot 14 Block 4 Village of North Freedom form. Vil. Bloom	,
	COOK	i matematica i i i i i i i i i i i i i i i i i i	Nancy L.	Baraboo Federal Savings and Loan Association	416057 Mortgage	1977 July 5 12:50	116 PM 679	Assessor's Lot 9 Assessor's Plat Vil. Prairie du Sac in SE4 Sec. 36-10-6 w/except.	
* manuser so	KOCH	angelen form versen vir dere die aller verschaftellichen furren Sp. diese despuns		Reedsburg Country Club, Inc.	416106 Mortgage	1977:]	1 7116	Lot 68 Plat of Fairway Add. Reedsburg Country Club	
		T-1		,	416642	1977	117	Lots 18 and 19 of the Winding in Gov. Lot 2	
~ ** * * * * * * * * * * * * * * * * *	KOCH	Į.		Bank of Prairie du Sac	419287	July 29 9:50	121	Sec. 25, TlON, R6E, Tn. Prairie du Sac Lot 6 Plat of Happy Acres in SE <sup>1</sup> / <sub>4</sub> NW <sup>1</sup> / <sub>4</sub> Sec. 8, Tl2N,	
	KOCH	Clarence E	And strategypopolitic (p. 46 - 1912) on an analysis surrossession, in	Victor J. Conway	W. Deed 419584	Nov. 10 1:45	122	Lots 6,7,8,9 Blk 3 A.G.Tuttle's Sub. City Baraboo	The second of the second party and the second secon
	COOK, Est.	e y man, com control en en entre en entre en en en en en en en en en en en en en	Walter L.		Abr. Fin.Jdg 419955	1977 22 3:50	122	& Pt: SE <sup>±</sup> SW <sup>±</sup> Sec. 21, Tl2N, R6E	
	KOCH	Gertrude M.		David H. Moss, etux	W.Deed 421107	Dec. 13 11:15	AM 580 124	Lot 5 pt. lot 4 Blk. 8 Orig. Plat Vill. Sauk City.	Committee and the committee of the commi
	KOCH, Est.		Willis C.		rd.Sum.Set.	Feb. 13 1:40	701	land in Sec. 2, TllN, R5E - See Record	
	COOK, Est.	Freida L.	Vicki M.	Leward A. Cook	Abr 421349 Ord:Sum.Set. 423678	Feb. 24 3:02		Sec. 6, Tl2N, R6E  Volume 376 of Deeds on page 109 to 113. Lots 8 &	
	KOCH, Etal	in any lay lay to him the second of phone that you are made to	Michael G.	Jack Olson, Etal	Agment.	June 1 2:27	PM 442	9 Orig. Plat Christmas Mtn.  Lot 8 Orig. Plat Christmas Mountain Tn. Dellona	
	косн		Vicki M. Michael G.	Baraboo Federal Savings and Loan Association	423679 Mortgage	197β June 1 2:27	PM 4444 128	in NE Sec. 14. TION. RSE. etc.	
	соок		LaVona Robert H.	Joseph G. Holverson, etux	423736 W.Deed	1978 June 2 4:25	PM 520	AND ADDRESS OF THE PARTY OF THE	
	COOK, Est. by Per. 1	Rep. Bessie		George E. Winters, etux	423769 Per.Rep.De	1978   ed June <b>5 11:</b> 59	128 5_AM566_	Lot 1 Cert. Surv. 3 being Pt: Frac. Gov. Lot 1 Sec. 25, T13N, R6E, etc. Lots 1 & 2 Cert. Surv. 508 Vol. 3 Cert. Surv. Page	
	COOK		Sidney M. te Melbourne l	Irish Valley Cheese Co., Ltd.	423987 Q.C.Deed	1978 June 14 8:30	AM 23	508 in $NW_{4}^{1}SE_{4}^{1}$ Sec. 26, TlON, R4E, Tn. Honey Creek	
	COOK .	s memorimental control organization de la control de la co	Merna Melbourne F.	Irish Valley Cheese C. Ltd.	423988 Q.C.Deed	1978 June 14 8: 30	129		
	The second secon					- 10 30		1 1 1 1 1 1 1 1 1 1 1 1 1 1 1 1 1 1 1	

DE LOCATE NAME BY REFERENCE TO KEYTABLE IN FRONT OF THIS SECTION.

SURNAME	GRANTOR  GIVEN NAMES A TO K	GIVEN NAMES L TO Z	GRANTEE	1. NO. OF INSTRUMENT 2. KIND OF INSTRUMENT	·····	DAY	HOUR	$\overline{}$	1. BOOK 2. PAGE	DESCRIPTION OF LANDS
COOK		Merna Melbourne F	C. Monte Cook, etux	423989 Q.C.Deed	1978 June	14	8:30	AM	129 25	Pt: NW <sup>1</sup> / <sub>L</sub> SE <sup>1</sup> / <sub>L</sub> Sec. 26, TlON, R4E
COOK		LaVona Robert H.	Jerry P. Harrison, etux	424033 W. Deed	197 June	3 15	3:20		129 83	Lot 3 Cert. Surv. 698 Vol. 3 Cert. Surv. Page 69 in SE4SE4 Sec. 10-12-6, Tn. Delton
KOCH		Russell	Buford H. Mallo, etux	424094 W. Deed 424555	1970 June 1978		8:30	AM_	129 173 129	Lot 13 and Pt: Lot 12 Blk 14 City Reedsburg Pt: SE4N4 Sec. 10-12-4 Lots 14 and 15 Block 14 Clark's Second Add. City
косн		Patsy Steven	Farmers & Merchants Bank	Mortgage			10:30	AM	1	of Reedsburg w/except. Lot 2 Cert. Surv. 698 Vol. 3 Cert. Surv. Page 69
OOK		LaVona Robert H	Gerhard Kallus, etux	W. Deed	July	12	12:2	5 PM	82	$SE_{4}$ Sec. 10-12-6 Tn. Delton
COCH, Est.	Judith L.	Viola L.	Russell F. Koch	426172 Ord.Sum.Set 427121	1978 Sep. 1978	7	1:32	PM	132 301 <b>133</b>	Pt: Lots 12 & 11 Block 9 Clark's Second Add. City of Reedsburg
косн	David M. Judith L.	or a statement designation designation than accompanies of the statement o	James M. Halbach; etux	W.Deed_ 427784			9:15	AM		Pt. NWHNWH, Sec. 36-12-6 City Baraboo.
ОСН	David M.		The Baraboo National Bank Western Federal Savings	429006	1979		_ <b>1:</b> 45	İ	136	Reel_134_Image 145.
OOK	Eugene R. Judith L.	Sandra Marie	and Loan Association	Mortgage 429328	Jan. 1979	10	10:00	AM	825 137	Pt: Lots 7 & 8 Blk 3 Brown's Add. City Baraboo
OCH	David M.		The Baraboo National Bank			25	3:15	PM_	391 138	Reel 134, Image 145. Reel 136, Image 676.
ОСН	Clarence	Margaret	Albert_VStrubel, etux The Federal Land Bank	L.Contr430164	Mar. 1979	1_	8:40	·AM		Pt:SW4SE4 Sec.2,TllN,R5E, Vil.North Freedom.
COOK	Bette	Mervin A.	of Saint Paul	Mortgage 431446		14.	1:40	PM.	664	Pt. $NE_{\mu}^{1}NW_{\mu}^{1}$ ; $SE_{\mu}^{1}NW_{\mu}^{1}$ ; $E_{2}^{1}SW_{\mu}^{1}$ , Sec. 35-13-6.
COOK	C. Monte	Patricia L.	Melbourne F. Cook, etux	Q.C.Deed		11_	8:30	AM	592 140	Pt. $NW_{4}^{1}SE_{4}^{1}$ , Sec. 26-10-4.
OCH	ACCURATE AND ACCUSATION AND AND AND AND AND AND AND AND AND AN	Raymond W.	John C. Rasmussen	431540 W.Deed	May	16.	8:30	AM.	713	Pt. $NE_{\mu}^{1}NE_{\mu}^{1}$ , Sec. 12-8-3.
ОСН	Idana		Clarence Koch	431611 Asgmt.L.C.		18	8:45	AM	140 825	Reel 104, Image 288.
OCH	Idana Clarence		William C. Koch, etux	431612 W.Deed	1979 May 1979	18_	8:45	AM	140 826 142	Pt. S2NE, Sec. 4-11-5, Lot 1 Certified Survey No. 387. Lot 8 Orig. Plat of Christmas Mountain Tn.
осн	).	Vicki M. Michael G.	Baraboo Federal Savings and Loan Assœ ia tion	432629 Mortgage	June	29	11:55		503	Dellona in NE <sup>1</sup> / <sub>4</sub> Sec. 14, Tl3N, R5E, etc.
оок	THE ALL MANAGEMENTS THE PROPERTY OF THE ALL WAS ALL WA	Merna Melbourne F.	C. Monte Cook	432703 Q.C.Deed		3	8:30	AM	142 606	Pt: $NW_{ij}^{1}SE_{ij}^{1}$ Sec. 26, TlON, R4E
00K	Audry O. Dudley M.		_Richard A. Christian, etc			11	9:30	AM		Pt: $NE_{+}^{1}SW_{+}^{1}$ Sec. 36, Tl2N, R6E City Baraboo
OK, etal	C. Monte	Patricia L.	Russell Sprecher, etal Esm				8:30	AM	144 299	Iot 1 Cert. Survey No. 949 rec. Vol. 4, page 91 pt. NWHNWH & NEHNWH, Sec. 30, TION, R5E.
OOK	C. Monte	Patricia L.	Bank_of_Spring_Green	433679 Mortgage	1979 Aug.	14	8:30	AM	144 304	Iot 1 Cert. Survey No. 949 rec. Vol. 4, page 91 pt. NWT & NETNWT, Sec. 30, T10N, R5E.
OOK	Cheryl R.		George E. Cook, Jr.	435050 Q.C.Deed		15	8:30	AM	146 475	Land in Orig. Plat City Reedsburg
OOK	C Monte	Patricia L	Bank of Spring Green	436363 CRES agt	1979 Dec	20	8:30	AM	148 589	Lot 1 Cert Surv 949 in Vol 4 Page 949 in $NW_{+}^{1}NE_{+}^{1}$ $NW_{+}^{1}$ Sec 30 T10N R5E
OOK		Sandra L Richard L	Adams Marquette Electric Cooperative	437001 Esmt			1:00	PM	149 670	Lot 7 Fox Hill Heights Tn Delton Sec 10-12-6
OOK, etal	J	Leward A.	Baraboo Federal Savings and Loan Association	440707 Mortgage	1980 _Aug.	29	1:15	PM	155 634	Pt. lot 5 Blk. 3 English's Add. City Baraboo.
OOK, etal		Leward A.	Andrew T. Ott, etal	1440712 Land Cont.	1980 Aug.	29	3:30	PM	155 640	$SW_{4}^{1}SE_{4}^{1}$ , Sec.6, Tl2N, R6E.
									ANTON AMERICAN AS I MELANCIPAN MAN AS A	THE REPORT OF THE PROPERTY OF
	The in-column control of the column control of the column	1 No. 10		**   AND A C AND THE STREET AND A C AN						
	THE CONTRACTOR OF THE BANKS AND A STATE OF THE STATE OF T									
	. I come to a second control of the									
				productional confidence of the passe const.					. May program assure or constitutive and constitutive or const	The second second section and the second section of the second section of the second section of the second section section of the second section secti
- 10 and	P STANDARD MADES P AS F.P. AS LESS MADESTERS MADESTERS	I I AND							, , , , , , , , , , , , , , , , , , ,	
A meaningsonational parameter of the second			1.							
pa indikantikusi nike nori (194 mel lahtumannen fin diner dir ananomannihusinga ) ( ) ( ) ( ) ( ) ( )	F F F F F F F F F F F F F F F F F F F		•							
						,,,,,,,,,,,,,,,,,,,,,,,,,,,,,,,,,,,,,,,		MARKET DE SERVICE AND ACTAL	and all all the property of	
ì										
		· <b></b>						-		
Anticological Annual An										
									A	
nastadora entrescripcio del galeccionida escensivi històrico el articolor el el como el co										
								-,-,	2 1 1 1 1 1 1 1 1 1 1 1 1 1 1 1 1 1 1 1	
						-			WALL STORMS ARRAY AND A 7	
	1	1								
						!				
						,				
					,					



117 GENERAL INDEX-GRANTOR ILLER CO., MILWAUKEE Y-88384 DATE OF RECEPTION GRANTOR 1. BOOK GRANTEE DESCRIPTION OF LANDS GIVEN NAMES A TO K GIVEN NAMES SURNAME KIND OF INSTRUMEN 2. PAGE HOUR MONTH L TO Z 351121 1966 KOENECKE Easement Aug. 8:30 Lorraine Northern Natural Gas Co. 4  $NE_{4}^{1}NW_{4}^{1}$   $SE_{4}^{1}NW_{4}^{1}$ ;  $NW_{4}^{1}NW_{4}^{1}$  Sec. 16, T12, R4. 291 351120 1966 KOENECKE Donna J. Roger D. Northern Natural Gas Co. 289  $NE_{4}^{\frac{1}{4}}NW_{4}^{\frac{1}{4}}$   $SE_{4}^{\frac{1}{4}}NW_{4}^{\frac{1}{4}}$ ; Sec. 16, T12, R4.Easement 351119 8:30 AM Aug. 331 287 1966 KOENECKE Joyce A. Rubin A. Northern Natural Gas Co.  $NE_{4}^{1}NW_{4}^{1}$   $SE_{4}^{1}NW_{4}^{1}$   $NW_{4}^{1}NW_{4}^{1}$  Sec. 16, T12, R4. 8:30 Easement Aug. 351122 33**1** 293 1966 KOENECKE, Etal Harold H. Northern Natural Gas Go. Aug. 8:30 AM NE 1 NW SE NW NW NW Sec. 16, 712, RL. Easement  $S_{2}^{1}SE_{4}^{1}SW_{4}^{1}$  Sec 20-12-4;  $NW_{4}^{1}NW_{4}^{1}$ ;  $SE_{4}^{1}NW_{4}^{1}$ ;  $NE_{4}^{1}NW_{4}^{1}$ ; Sec. 352772 1966 Albert E. Koenecke, Estate KOENECKE Edna Q.C.Deed Nov 16-12-4: Bart SanEasEa: Pt NWasEa Sec 17-12-1 Part SW4NW4 Sec. 1h, T12N, RhE;
Part N2N 2 NW4 Sw4 Sec. 1h, T12N, RhE;
Lot 16, N 1/2 of Lot 17, Block 2, Cummings' Addition to Village of Prairie du Sac. 1966 333 .352797. Wisconsin Power and Milton KOENECKE 8:30 AM Light Company  $Nov_{ullet}$ 672 Easement. .238 522 353282 1967 \_Mortgage\_ KOENIG Doris M. Roman R. Bank of Prairie du Sac. 12 [8**:**30\_ AM Jan. 353897 1967 .335 KOENIG Doris M. Roman \_8:30 AM Sauk County W.Deed Mar. \_443 Pt: SW4 NE Sec. 3 T9N R5E. 353921 -335 1967 KOENIG, Estate Ernest H. Blanche Koenig Pt: NW4 SW4 Sec. 19 TllN R5E SE4 Sec. 24, TllN R4E; Pt NE4 Sec. 24. Pt: NW4 SW Fin.dgmt. Mar. .11:55 AM -461 L967 -353922 -335 Pt SW SW all Sec. 19 TllN R5E. Blanche KOENIG Irvin White, etux W.Deed Mar .353983. 1967 3½ SE¼ SW¼ 20-12-4; NW¼ NW¼; SE¼ NW¼; NE¼ NW¼ 16-12-1 .335 t: NE SE4; NW4 SE4, 17-12-1.
Part SW4SW4 Sec. 9, TllN, RLE; Town of Westfield 10:00 AM 507 Albert\_E. Fin.Jdgmt. Mar. 14 KOENECKE,\_Estate\_ Lorraine\_Koenecke,\_etal 239 717 1967 .354465. KOENECKE, By Conservator, Anna Gerhart Peper, etux Volume 120 of Mortgages on Page 166. Pt. Rel. 355190 April 1967 20 8:30 AM Lot 6, Block 2, Schwarz's Add. to Vil. of Sauk City; Being part of SW SE Sec. 1-9-6; Bank of Prairie du Sac Mortgage KOENECKE Rubin A. 1:35 Joyce A. June -**1**96 355297 Volume 138 of Mortgages on Page 595; Martin Koenecke, etux 8:3q ~681 June AM KOENECKE, By Conservator Anna Satn. 16 City of Reedsburg. 355342 ~1967 337 Arlene C. Calvin J. 20 8:30 AM KOENIG June 477 Part Lots 3 & 4, Block 12, Mott's First Addition; Harold T. Gullick, etux W.Deed 1967 SE4 Sec. 11, Part SW4 W4 Sec. 3; W2 SW4 Sec. 3-part; NWNW Sec. 10; N4NW4NE4 Sec. 4; All 11-4; 337 657 355513 W.Deed 1:55 PM July KOENECKE Della Martin Sr. Martin Koenecke Jr., etux 355511 1967 241 Marlene Martin Jr. SWAWA; Part WaSWA Sec. 3; NWAWWA Sec. 10; All Tiln, RhE; Lots 1 & 2, Except S 15 feet of Lot 1, Block 3, Federal Land Bank KOENECKE Mortgage July 1:55 PM 112 355553 W.Deed etux Donald Joseph Ringelstetter 1967 337 6 11:20 AM KOENECKE Joyce Alice Rubin Albert July 700 W.T. Kelsey's Add., Vil. Prairie du Sac. Joyce, Donna, Harold H. 356778 Roger D., Lor Rubin A. 1967 339 aine D. 419 340 KOENECKE, Etal W.Deed Loretta L. Dempsey 28 Sept. 8:30 Part NE 4 NW 4 Sec. 16, Tl2N, RLE 357110 1967 Willage of Sauk City. KOENIG, Etal Edna E. Norma Noller W.Deed 22 E 60 ft. of S of Lot 3, Block 28, Original Plat Oct. 23 8:30 AM 357216 Part SEANE Sec. 4-11-4; NW SEA; NEASWA; 1967 340 KOENECKE Della Martin Sr. Norman L. Ahlstrom, etux 8:30 AM 178 W.Deed Oct. NE SE Sec. 4, TllN, RLE; 357429 Frieda 1967 340 KOENIG Carl A. Sauk County 9 1:05 PM Part NW NE NE NE Sec. 34, Tlln, RhE; Hwy. Conv. Nov. 385 358127 1968 \_341 3157 W. Deed Jan. 1968 KOENECKE Irene Ellsworth E. Olson, etux 2:20\_ PM Lot-5, Blk 2\_Clark's Add\_to\_City\_of\_Reedsburg. 358156 W.Deed Part St NE Sec. 17; SWAW Sec. 16, 12-4; Part No. NE SE Sec. 17, T12N, RhE; 10:55 388 Jan. AI KOENE CKE ESTHER Walter Kenneth Koenecke, etux Part St NEt Sec. 17; SWaWd Sec. 16, 12-4; Part No NE NEt Sec. 17, T12N, RLE; 1968 244 LaVonne 358157 KOENE CKE 157 Walter Koenecke, etux Kenneth 10:55 <u>Mortgage</u> Jan 342 243 358742 L.Cont. 1968 Marlene Part NE SW Sec. 32, Tl2N, REE; KOENECKE Peter Peterson, etux 8:30 AM Martin Jr. Feb. \_358964 1968 342 KOENIG Doris M. Roman R. Edward Smith, etux \_W.Deed Mar. 19 9:00 AM 432 Pt: SE4 NW Sec. 3-9-5. 360531 1968 344 446 Part No Lot 6, Block 25, Original Plat, Vil..of KOENIG, Etal Edna E. July 1968 8 8:30 AM Keith N. Witwen, etux L.Cont. Sauk City 344 478 360572 Bertha Edward Kraemer & Sons, Ind Min.Lease July 9 8:30 AM Was Sea, Easwa, Seanwasec. 11, Tlln, R3E; Edmund KOENIG 361831 1968 248 KOENECKE Satn. 16 Esther Lawrence Lawrence L. Schara, etux Volume 223 of Mortgages on page 599 361930 Marlene Martin Jr. 2:25 PM Mortgage Sept. 23 112 SE4 SW4 Sec. 32, Tl2N, R4E; KOENECKE Production Credit Assin. 349 303 251 320 364469 1969 Part SW4 Sec. 16, Tl2N, RLE;
SE4SW4 Sec. 27; N 2/3 of NE4 Sec. 34; NW4NW4;
Sec. 35; TllN, RLE; KOENNECKE Edward W. Harms Kenneth W. LaVonne J. 1 8:30 MM W. Deed Apr. 364968 Mortgage Norene A. 1969 2 11:20 AM A., As. Ex. KCENIG Frieda, Carl May Federal Land Pank General Telephone Company 365278 1969 350 KOENIG Roman R. Doris M. Easeme nt. May\_ of Wisconsin\_ 22 8:30 269 Wa NW4 NW4 SE4 NE'Sec. 3, T9N R5E town of Troy. AM 365566 1969 350 524 KOENIG Delores I. Bivin, etvir Doris M. Roman Pt: Swia NEia Sec. 3; Pt: Nwia SEia Sec. 3 all T9N R5E 8:30 Land Cont June 351 365825 1969 KOENECKE 26 Edward W. Harms, etux W.Deed 4:30 PM LaVonne J. June \_15 Part SW4 NW4 Sec. 16, T12N, RLE. Kenneth · **\*** \* \* Kennash×x×x×x×xexebhd×x×x×xvxxxex+keanaekex×askx×x× KOKNEKSKEX\* 366286 Pt. Rel. 252 Part SWAWA Sec. 16, Tl2N, RLE; 1969 KOENECKE Esther Walter Kanneth Koenecke, etux July 23 8:30 AM Volume 244 of Mortgages on Page 157. 551 366435 351 565 352 1969 Pt: SW SW Sec. 1, Tlan R5E. KOENECKE Wilma W.Deed Aug. James Vivian P. McDonough, etux 4 11:20AM 366726 General Telephone Company 1969 LaVonne Kenneth NE NE SW Sec. 16, T12N RLE. KOENECKE of Wisconsin Easement 8:30 AM Aug. 352 General Telephone Company . 366727. 1969 26 SW NW Sec. 16, T12N RLE. 8:30 AM 40 Layonne KOENECKE Kenneth of Wisconsin Easement\_ Aug. 352 . 366730. Lorrane D. Roger G. General Telephone Company 1969 NW NW Sec. 16, T12N RLE. 26 8:30 AM .43 Ruben A. Easement Harold H. of Wisconsin Aug. KOENECKE, Etal 367085-W.Deed 1969 Pt: NEW SEW Sec. 10, T9N R6E Town Prairie du Sac. Village of Sauk City. 364 22 Sept 1969 11:25 AM June\_H.\_\_ KOENIG\_ Willis\_E. Donovan\_Carpenter\_ 353 367786 Frieda Ernest M. J. Henry Gingras, etux W.Deed Nov. 7 10:20 AM 304 Part Lots 1 & 4, Block 32, Turner & Grmbbs Add. KOENIG 1969 353 367975 Esmt. 24 8:00 AM 455 Part SENE Sec. 8-11-4; Town Westfield. LaVerne Nov. KOENIG Enola Gen. Telephone Co. of Wis. 368440 354 146 Land in Turner and Grubb's Addition to the Vil. Frieda **LEXISTAN** 1970 Jan.

6

1970

Mar.

Q.C.Deed 369417\_

Mortgage\_

ll:05 AN

-30-2:20 PM

255

-364-

of Sauk City.

S12 SE14 w/exception-Sec.30-Pt:-N12-SW14-Sec.32 allT1

**KOE NIG** 

KOENECKE

Robertxix

Martin Jr.

Marlene

Ernest M.

Robert W. Koenig, etux

Saint Paul The Federal Land Bank of/

Appropriate of the second	()· ·· · Þ	LOCATE NAME BY RE	FERENCE TO KEYTAB	BLE IN FRONT OF THIS SECTION.							
	FAULTLESS REGORD INDEX	GRANTOR				DATE	E OF PE	EPTION	7		H. C. MILLER CO., MILWAUKEE Y-08384
	SURNAME	GRANTOR  GIVEN NAMES  A TO K	GIVEN NAMES L TO Z	GRANTEE	1. NO. OF INSTRUMENT 2. KIND OF INSTRUMENT	DATE MONTH	DAY	HOUR OF	ART	1. BOOK 2. PAGE	DESCRIPTION OF LANDS
	KOENECKE	James	Wilma	Saint Paul The Federal Land Bank of	Mortgage	1970 Aug. 1970	18	2:00 F		257 168 257	NWISEI; NEISWI; Wig SWIK w/exception, Sec. 1, Tl2N P5E.
-	KOENECKE, Estate, By	Exec., Anna		Gerhart Feper, etux .	Mortgage 373387	Aug. 1970		8:30		2110	Volume 120 of Mortgages on page 166. Pt: Was SWa Sec. 26, Till Rue.
	KOENIG see to	Carl A.	Norene	Erwin Schuck	Mortgage 373413	Dec. 1971	31_1	:20 P		50 259	
ļ	KOÈNECKE KOÈNECKE	. Della	Martin, Sr.	Norman L. Ahlstrom, etux Thomas LaBansky, etux		Jan. 1971	-	:25_1		360	Volume_243_of_Mortgages_on_page_73.
	KOENIG	Carl A.	Milton Norene A.	Saint Paul The Federal Land Bank of	W.Deed 373836 Mortgage	Jan 1971 Feb.	'	:30 / :40 I		259_	Pt: SWA NWA & NWA SWA Sec. 14, T12N RhE  Pt: Was SWA Sec. 26, T11N RhE.
			Roger, Lorrai Rubin A.	ne Harold Koenecke	373936 W.Deed	1971		:30 A		360	Pt: NE NW Sec. 16, Tl2N, RLE.
	KOENIG	Enola	LaVerne	General Telephone Company of Wisconsin	Easement	1971 Feb.		:00	AM_		Pt: SE NE Pt: NE Sec. 8, Tlln, RLE, Town_of_Westfield.
	KŒNIG	Doris	Roman Marlene	James A. Kraemer, etux	376374 W Deed 376908	1971 1971	21	L:40 P	PM	_363 _179 _262	Pt. Swane, Sec. 3, T9N, R5E; pt. Nwase, 3-9-5. Pt. Swane, Sec. 29; Nwa Sea Sec. 29, Nea Sea Sec. 29
	KOENECKE		Martin, Jr.	The Production Credit Associate Production Credit	iation Mtg.	Aug.	19 2	2:20 P	M	581	w/ except, all Tl2N, RhE, etc. Pt: Star Sec. 30; Pt:Ntar Swar Sec. 32, all Tl2N RhE.
	KOENECKE		Martin Jr.	Association of Baraboo	Mortgage 379853 Satn.	Jan.	20 2:	25 PM		_337 265	SWa NWa; Wa SWa Sec. 3; NWa NWa Sec. 10; all Tiln RhE
	OENECKE	Esther	Walter	Kenneth Koenecke, etux	380565	1972				368	Volume 244 of Mortgages on page 157.
	KOENIG, Etal .  KOENECKE	Edna E.  James	Wilma	Gary J. Jensen, etux General Telephone	380757	Apr. 1972				368	Pt: Lot 3, Blk. 28, Original Plat, Vil. Sauk City. Pt:N-SW4 & NW-SE4 Sec. 1, Tl2N, R5E, Town Excelsion.
	KOENECKE	Kenne th	LaVonne	Company of Wisconsin General Telephone Company of Wisconsin	Easement 381504 Easement	1972	1 1	:30_A		368	Pt: Naw & Nwaska Sec. 1, 112N, RSE, Town Excessior.  Pt: Sinnia Sec. 17, T12N, Rie, Town Reedsburg.
	, , ,	Delphine A.	Merle F.	Branigar Lake Properties of Wisconsin, Inc.	383417	1972			_	269 412	Lot 377 in Sioux Trails Add. of Branigar's Dutch Hollow Lake Subdivision.
	KOENECKE, Etal		Rubin A.,Roger Lorraine	<b>D.</b>	386818 Restrictions	1973 Jan.			1	373	NWANWA SEANWA NEANWA w/except. Sec. 16, T12N, RLE. Pt: NEASEA Pt: NWASEA Sec. 17, T12N, RLE.
	KOENECKE, Estate	Emma		Forrest Koenecke, etal (	387039 Ord.Sum.Assi 387089			1:20 P	M	373 ll	Assessor's Lot # 253 City Reedsburg
	KOENECKE, Etal	Forrest.D.		Farmers & Merchants Bank	Mortgage 388038	Feb. 1973	9	B:30 A	M		Land in Section 9, Tl2N, RuE, See Record
	KOENECKE	Della	Martin Sr.	Ewald E. Beth, etux	Satn 388040	Apr.	9 8	3:30	ı	358 27և	Volume 239 of Mortgages on page 291.
	KOENECKE	Della	Martin,Sr Martin	The second second and the second seco	Satn.,	Apr. 1973				360 376	
	KOE NECKE KOENECKE	Della Fred H.	Patricis G.	Theo. Bakken Farmers & Merchants Bank	W. Deed	June 1973		0:20 A		271	Pt: NW SW Sec. 10-12-4.  Lot_32 in Bluebird Add. to Lake Redstone Sub.
	KOENECKE, etal	Donna J. Les Jeyce A.		Harold Koenecke	Mortgage	1973 Aug. 1973	1 -		li li	377	Pt. NE NH Sec. 16, TI2N, RhE. Pt. SE $\frac{1}{4}$ NN $\frac{1}{4}$ ; Pt. SW $\frac{1}{4}$ Sec. 14; $\frac{1}{4}$ N $\frac{1}{4}$ N $\frac{1}{4}$ ; Pt. SW $\frac{1}{4}$ N $\frac{1}$
	KOENECKE		Milton	George F. Laukant	391282 L.Contract	Sept.	14	10:20	AM	715	all Sec. 14, Tl2N, R4E with exceptions.
_	KOENIG	Joyce P.	Lois M. Robert W.	Village of Sauk City	393118 W. Deed . 396292	1973 Dec.	21 8	30 A		379 648 282	Land in Turner & Grubb's Add. Vil. Sauk City, being Pt: Gov. Lot #1 NE <sup>1</sup> Sec. 12, T9N, R6E Lot 3 Kahl's Addition to The Windings in Gov. Lot
	_KOENIG	James E.	Marlene	Bank of Prairie du Sac	Mortgage	July 1974		:45 AM	M.	492 383	2 Sec. 25, TlON, R6E, Tn. Prairie du Sac
· _	KOENECKE	,	Martin,Jr Marlene_	Peter Peterson, etux	396904 W. Deed 397071	Aug. 1974	5 8	30 A		.704 384	Pt: $NE_{\mu}^{1}SW_{\mu}^{1}$ Sec. 32, Tl2N, R4E
-	KOENECKE		Martin E.,Jr.	Dan R. Miles, etux	W. Deed 398416	1974	1 1	:45_  I	- ∦ .	66 385	Pt:S2SE4, Sec.30,T12N,R4E.
	KOENIG, Etal  KOENECKE	Doris	Marlene Martin Jr	George W. Kenyon, etux The Federal Land Bank of Saint Paul	W. Deed 398642 Mortgage	1974 Nov.	-	.0:30 2:21 P			Pt: NE <sup>1</sup> / <sub>4</sub> NW <sup>1</sup> / <sub>4</sub> Sec. 19, TlON, R5E  Pt: S <sup>1</sup> / <sub>2</sub> NW <sup>1</sup> / <sub>4</sub> Sec. 30,  Tl2N,R4E.
:	KOENECKE, Etal	Forrest	Martin, Jr	Fred Puhl	403296 W. Deed	1975	}	LO:15	-	390 470	Land in Sec. 9, Tl2N, R4E
	KOENIG, Estate	Della			404351 br.Fin.Jdgt	1975 Nov.	19 9	:30 A		391 375	Sec. 28, TION, R6E $SW_{\frac{1}{4}}^{\frac{1}{4}}NW_{\frac{1}{4}}^{\frac{1}{4}}$ Sec. 27, TION, R6E; $SE_{\frac{1}{4}}^{\frac{1}{4}}NE_{\frac{1}{4}}^{\frac{1}{4}}$ /
	KOENECKE		Marlene Martin, Jr	William A. Behn, etux	404659 W. Deed	1975 Dec.	9 10	D: 40 A		391 592	Pt: NE <sup>1</sup> <sub>4</sub> SW <sup>1</sup> <sub>4</sub> Sec. 32, T12N, R4E
	KOENIG	Blanche	J	Irvin White, etux	406506 Part.Rel. 406507	一フ <b>ー</b> フ	5 3	20 F		101 822	Volume 239 of Mortgages on page 272. Pt: $N_2^1 SE_4^1$ Sec. $24$ , $n-4$ , Pt: $NW_4^1 SW_4^1$ Sec. 19, TllN, R5E
	KOENIG .	Blanche	and the second s	Irvin White, etux	W. Deed 407099	Apr. 1976	5 3		PM	101 823 102	Pt: NW <sup>1</sup> <sub>4</sub> SW <sup>1</sup> <sub>4</sub> Sec. 19, Tlln, R5E
	KOENECKE, Estate		Lawrence	Esther Koenecke	Abr.Fin.Jdg 407312	t. May	4 9	:15 A	М	702	Pt: ElnEunw Sec. 19, Tion, R5E,
	KOENIG .	Arthur S.		Andrew Haskins, etux	Land Contr.	1976				104	Pt: Lots 7 & 8 Blk 1 City Baraboo form.Adams. $SE_{\mu}^{1}$ , pt. $NE_{\mu}^{1}$ , Sec. 24-11-4; pt. $NW_{\mu}^{1}SW_{\mu}^{1}$ , Sec. 19-11-5;
	COENIG KOENIG	Blanche Doris M.	Roman R.	Irvin White, etux  Bank of Prairie du Sac	W.Deed 409897 Mortgage	1970	6	59 Al	1	107	N2SW4SW4, Sec. 19-11-5.
	KOENECKE		Roger D.	A. Albert Lee Furhrman	411363 Land Cont.	1976		:30 A		109	Lot 15 First Add. Gruber's Grove Tn. Sumpter  NWTNWT, SETNWT, NETNWT, Sec. 16-12-4, w/exceptions.  Pt. SZNETSET, Sec. 17-12-4.
	KOENIG	Blanche		Irvin White, etal	412046 Satn.	1976 Dec.	27	- 1	PM	110 249	Volume 239 of Mortgageson page 272
	COENECKE	Kenneth_	LaVonne	Myron Daugs, etux I The Federal Land Bank	414105 and Contr. 414723	1977	21 8	3:30 A		113 588 114	Pt: $N_{2}^{1}SW_{4}^{1}$ Sec. 16, Tl2N, $R_{4}E$ . Pt: $S_{2}^{1}NE_{4}^{1}$ Sec. 17; Pt: $SW_{4}^{1}NW_{4}^{1}$ Sec. 16, Tl2N, $R_{4}E$ , etc.
	KOENIG	Carl A.	Norene A.	of Saint Paul	Mortgage 414988	197 May 1977	16	2:17	РМ		Pt: W2SW4 Sec. 26, Tlln, R4E
	KOENECKE, Plaintiffs			Evan Hinrichs, etal, Defdt	LisPens 415054	May	26	_ `		275 115	Pt. N-SW-, Sec. 16-12-4. Pt. SW-, Sec. 16-12-4.  Lot 10 and Pt: Lot 9 Block 2 Victory Heights
J.	OENIG		Mary Jane	Harold J. Machtan  George W.Kenyon, etux	W. Deed 416116 Satn.	1977 May 2 1977 July	7 3:		PM	99	Add. City Baraboo  Volume 284 of Mortgages on page 644
	DENIG, Etal	Doris			u Soth	134 [ 40 ]		いっつだしん	. 8.51	'/h7	I Valence Dill at Marchesen an arm Chi

4
Sompany
C.Miller C.
H.C.

•										
FAULTLESS RECORD INDEX	RANTOR				DATE	05.5	ECEPTIO	N		
SURNAME	GIVEN NAMES A TO K	GIVEN NAMES L TO Z	GRANTEE	1. NO. OF INSTRUMENT 2. KIND OF INSTRUMENT	<u> </u>	DAY	HOUR	PART OF DAY	1. BOOK 2. PAGE	DESCRIPTION OF LANDS
				418191	1977				119	
COENIG	June H.	Willis E.	Farmers & Citizens Bank	Mortgage 419423	Sep. 1977	27	1:20		119 924 121	$NW_{\downarrow}^{1}NW_{\downarrow}^{1}SE_{\downarrow}^{1}$ Sec. 15, T10N, R5E, w.except Pt: $SW_{\downarrow}^{1}SW_{\downarrow}^{1}$ & $N_{2}^{1}SW_{\downarrow}^{1}$ Sec. 16, T12N, R4E, Pt: $SW_{\downarrow}^{1}$ Sec. 16, T12N, R4E, etc.
KOENECKE	Kenneth	LaVonne	Evan Hinrichs, etux	Q.C.Deed 420343	Nov. 1978	16	11:25	AM	787 123	Sec. 16, Tl2N, R4E, etc.
COENIG, Est. by Per.	Rep. Blanch	<b>e</b>	Mathias J. Matko, etux	W. Deed 420846			11:45	MA	220	Pt: NW4SW4 Sec. 19, TllN, R5E
COENIG	June	Willis E.	Marquardt Agency, Inc.	W. Deed	Jan.	31	8:30	AM	123 927	Pt: NW4NW4SE4 Sec. 15, T1ON, R5E
KOENECKE, Etal		Martin, Jr.	The Reedsburg Bank	422335 Mortgage	1978 Apr.	11	8:45	MA	126 225	Lot 1 Cert. Surv. 352 Vol. 2 Cert. Surv. Page being Pt: Lots 5,6,7 Blk 2 Logan's Add. Vil.Log
OENECKE	,	Martin Jr.	Guy J. Wink, etux	427407 W.Deed	1978 Oct.	31	10:40	AM	134 200	Lot 1 Cert.Survey No. 806 rec. Vol. 4, page 806
DENECKE	Ÿ	Marlene Martin Jr.	The Federal Land Bank of Saint Paul	427874 Mortgage	1978 Nov.	16	9:35	AM	134 904.	$W_{2}^{1}SE_{4}^{1}$ Sec. 25, Tl2N, R3E. $SW_{4}^{1}NW_{4}^{1}$ , Pt: $W_{2}^{1}SW_{4}^{1}$ Se $NW_{4}^{1}NW_{4}^{1}$ Sec. 10, TllN, R4E
ENECKE		and the total of the control of the	Guy J. Wink, etux	428172 W. Deed	1978	}	9:45		135	Lot 1 Cert. Surv. 806 Vol. 4 Page 806
ENECKE	e az nadministerilőgenővéttsen a novegyde mer provincentan plannosattováttováttováttováttovát	Marlene	Production Credit	428436	1978	1			135	$W_{\frac{1}{2}}^{\frac{1}{2}}SE_{\frac{1}{4}}^{\frac{1}{4}}$ Sec. 25, Tl2N, R3E. $SW_{\frac{1}{4}}^{\frac{1}{4}}NW_{\frac{1}{4}}^{\frac{1}{4}}$ , Pt: $W_{\frac{1}{2}}^{\frac{1}{2}}SW_{\frac{1}{4}}^{\frac{1}{4}}$ , N $W_{\frac{1}{4}}^{\frac{1}{4}}$ Sec. 10, TllN, R4E
PENTECKE		Procedure Control of the Control of	Association of Baraboo State of Wisconsin Depart-	Mortgage 428569	197	78	1:57		136	Pt: SETNET Sec. 8, Tlln, R4E. Pt: SETNET Sec. 8
ENIG, Etal	Enola Bertha	the second section of the second section secti	ment Agri.Trade,etc.etal State of Wisconsin Depart-	Farm. Pres. 429105	Dec.	18	8:30	AM	194	TllN, R4E, etc. $W_2^{1}SE_{4}^{1}$ Sec. 11, TllN, R3E, Tn. Washington. $SE_{4}^{1}N$
ENIG, Etal	Edmund W.		ment Trade, Agri., etc. etal	Farm Pres. 429239		15	8:30	A1	t _ ~~~	Sec. 11, T11N, R3E. $E_2^1$ SW $\frac{1}{4}$ Sec. 11, T11N, R3E, w,
ENECKE		Martin Jr.	Guy J. Wink, etux	Land Contr.	Jan.	19	8:30	AM	263	Lot 2 Cert. Surv. 806 Vol. 4 Page 806
ENIG, etal	Arthur S.		Andrew Haskins, etal	430694 Ext.Agmt.	1979 Apr.		10 <b>:</b> 15	AM	139 449	Pt. lots 7 & 8 Blk. 1 City Baraboo, form. Adam
	and a sum and a submitted supervision	Administration of a sub-decomposition decomposition of the sub-	•	433022 .Fin.Jdgmt.	1979				143 158	Pt. Outlot 7 Unit 4 Lake Delton Sub. etc.
DENIG, Estate	_Fritz_W			434166			11:00 8:30			
ENECKE		-	. Robert Zietlow, etux	W.C.Deed 434169	Sep 1979	5_	l	t I	104 145	$SE_{\mu}^{1}NE_{\mu}^{1}$ Sec. 6, Tl2N, R4E,
DENECKE		Martin E., Jr	. Helen Wegner	434169 Q.C.Deed 435221	1979 Sep 1979	5	8:30	Am	145 107 146	Pt. $NW_{ij}^{1}SW_{ij}^{1}$ Sec. 5, Tl2N, R4E, Tn. Reedsburg, et Pt. Outlot 7 and Pt. Lots 36 and 38 Unit 4
DENIG	Anna	Andropolitical carbonisms manifestate that I am have been described interesting distributions.	Gunther L. Schwarz, etux	Land Contr.	Oct.	22	10:30	MA	721	Lake Delton, Sub., etc. Vil. Lake Delton
ENIG		Willis E.	Floyd Goerks	435620 Q.C.Deed	1979 Nov.	13	8 <b>:</b> 30	AM	147 368	Pt. SW <sup>1</sup> <sub>4</sub> NW <sup>1</sup> <sub>4</sub> Sec. 15, TION, R5E
ENIG, Etal	Bertha Edmund W		State of WisconsinDepart- ment Agri Trade etc,etal	437571 Farm Pres	1980 Mar	4.	8:30	AM	150 617	$W_2^{\frac{1}{2}}SE_{ij}^{\frac{1}{4}}$ Sec 11 T11N R3E Tn Washington. $SE_{ij}^{\frac{1}{4}}NW_{ij}^{\frac{1}{4}}$ Sec 11 T11N R3E, etc. w/except
			General Telephone Company	437703	1986 Mar	3	12:		150	Di opiemi de oli mary pin me tredesola
ENIG	Albert J Frieda		of Wisconsin General Telephone	Esmt _437704	1980				150	Pt $SE_{\mu}^{1}NE_{\mu}^{1}$ Sec 34 Tlln R4E Tn Westfield Pt $NE_{\mu}^{1}NE_{\mu}^{1}$ Sec 34 Tlln R4E Tn Westfield
DENIG	Frieda Carl A	Norene	Company of Wisconsin	Esmt 438380	Mar 198	•	12:4	5 PM		Pt NETNET Sec 34 Tlln R4E Tn Westfield Lot 43 Mocking Bird Add. Lake Redstone, Reedsbu
OENECKE	Fred H. Bertha		Patricia G. Koenecke	Mortgage	Apr.	21	8:30	AM	907	& Lot 32 Bluebird Add. Lake Restone Reedsburg
OENIG	Edmund		The Federal Land Bank of Saint Paul	438831 Mortgage	1980 May	19	12:55	PM	152 692	$SE_{\mu}^{1}NW_{\mu}^{1}$ , $E_{2}^{2}SW_{\mu}^{1}$ , $W_{2}^{1}SE_{\mu}^{1}$ , Sec. 11, T11N, R3E.
OENECKE		Patricia G.	Fred H. Koenecke	439368 Q.C.Deed	1980 June		8:30	AM_	153 525	Lot 43 Mocking Bird Add. & Lot 32 Bluebird Add. Lake Redstone
OENECKE,		Martin E., Jr	Production Credit  Association of Baraboo	439608 Assign.L.C	1980		2:05	PM.	153 889	Reel 109 Image 934
OENECKE		Marlene		439668	1980				154 40	
OEMECKE	Frieda	Martin E.,Jr	Farmers State Bank of Hills The Federal Land	439695	July 1980		10:3	UAM	154	Pt. $SW_{\overline{\mu}}^{1}NW_{\overline{\mu}}^{1}$ & $NW_{\overline{\mu}}^{1}SW_{\overline{\mu}}^{1}$ Sec 5, Tl2N, R4E, Tn. Reed
OENIG	Carl_A	Norene A.	Bank of Saint Paul	Mortgage 439901	July 1980	8_	1:3	PM	154	$SE_{\mu}^{1}SW_{\mu}^{1}$ Sec 27; N2/3NE <sub>\u00e4</sub> Sec. 34; NW <sub>\u00e4</sub> NW <sub>\u00e4</sub> Sec 35-
OENIG, Etal	Edna E.		Keith N. Witwen, etux	W.Deed 441323	Jily 1980	22	8;30	AM	381 156	N2 Lot 6 Blk 25 Orig. Plat Vil. Sauk City w/ex
OENECKE	Kenneth	LaVonne	Keith Koenecke, etux	Land Contr	11 -		8:3	ф дм		Pt. $N_{\overline{4}}^{\frac{1}{2}}SW_{\overline{4}}^{\frac{1}{4}}$ Sec 16, Tl2N, R4E. Pt. $S_{\overline{2}}^{\frac{1}{2}}NE_{\overline{4}}^{\frac{1}{4}}$ Sec 17, Pt. $SW_{\overline{4}}^{\frac{1}{4}}NW_{\overline{4}}^{\frac{1}{4}}$ Sec 16, Tl2N, R4E, etc.
DENECKE		Marlene Martin E.,Jr	Production Credit  Association of Baraboo	Assign.L.C.	Oct.	2	2:00	PM	748	Reel 109 Image 934.
ENECKE	e agglacemente homborhomme en principalitationne en manifest de la companya del companya de la companya del companya de la companya del la companya de la co	Martin E. Jr	. Reedsburg Country Club, I	441736 nc. Mtg.	1980 Oct.		10:30	AM	157 471	Lot 130 Plat Eagle Ridge Add. Reedsburg Country
		NOV MINISTER								
The control of the co	engger considerations interests interest of the second of	The est office and the second				- "			Acceptance on the secondarion	
	anniantinininininininininininininininini									
	And the commence and commence dates dates date and a discontinue to the commence of	Management of		,			· · · · · · · · · · · · · · · · · · ·	* ********		
						_				• • • • • • • • • • • • • • • • • • • •
	and the second s				_					
	10000000 00 2 10									
	A REAL PROPERTY AND PROPERTY AN	Annual property and the second					<del>-</del>			
	Englished was not use the vertice of the state of the sta	A MANAGE CHARACTER COMMITTEE OF THE STREET O				_			~~-	
					<u> </u>	_				
and and the state of the state	Anniamori en la companion manore e con									
									· on anticopolisations	
,										
	****				1				- M 5 FEMAL M	
	e de descente missano de e missano e e e e e e e e e e e e e e e e e e e	Makananahikani-in, posinyan ar citor or certagnic anticellor querran propananae								
						-	-			
•					1		l			The second section is a second
				1		ļ				The second section of the section of the

**GRANTOR** DESCRIPTION OF LANDS GIVEN NAMES L TO Z GRANTEE GIVEN NAMES A TO K SURNAME KIND OF INSTRUMENT 2. PAGE MONTH HOUR Pt: SW4SW4 Sec. 14, TllN, R3E & Pt: SW4SW4 Sec. 1 375902 517 July 1 8:30 KORTH Amanda Marvin Korth W. Deed TIIN, R3E. 377775\_ 1971 \_263 State Bank of Cazenovia 8:30 AM NW NE Sec. 22, TIIN, R3E. Gary W. Amanda Marlene Mortgage 499 Oct. KORTH, Etal 378295\_ Satn. 1971 Nov. 264 105 10:55 AM Ervin H. Vollbrecht, etal Charles Volume 133 of Mortgages on page 356. KORTH, by Per. Rep. 1972 270 383962 154 Pt: SWASWA Sec. 14, TllN, R3E. 12\_8:30 Marvin State\_Bank\_of\_Cazenovia Mortgage Sept KORTH .384045. 1972 371 Donald C. Stevens KORTH Marvin W.Deed 157 Pt: SW SW Sec.14. TllN R3E. Sept 396322 1974 General Telephone \_8:30|AM Gary Esmt. 400234 \_July 1975 Pt:  $NW_{\mu}^{1}NE_{\mu}^{1}$  Sec. 22, TllN, R3E, Tn. Washington \_KORTH,\_Etal\_ Company\_of\_Wisconsin\_ 454 Pt:  $SW_{+}^{1}SW_{+}^{1}$  Sec. 14, T11N, R3E 24 8:30 AM Marvin State Bank of Cazenovia Mortgage Mar. KORTH Doris 403121 ..390 ..323 1975 Marvin Land in Sec.14,TllN,R3E. W.\_Deed\_ .16\_10:5d\_AM KORTH Doris William L. Pfaff, etux 407412 103 1976 Pt:  $NW_{\overline{\mu}}^{1}NE_{\overline{\mu}}^{1}$  Sec. 22, TllN, R3E  $NW_{\overline{\mu}}^{1}SW_{\overline{\mu}}^{1}$  &  $SW_{\overline{\mu}}^{1}SW_{\overline{\mu}}^{1}$  Sec. 15; and  $NE_{\overline{\mu}}^{1}NW_{\overline{\mu}}^{1}$  Sec. 22, TllN, R3E W. Deed 17 1:57 William E. Kohlmeyer, etuk May 199 KORTH, Etal Gary W. 119 743 418060 1977 22 8:30 AM Q.C.Deed Paul H. Meyer Sep KORTH, Etal Gary 1978 424158\_ 129 268 134 Lot\_34\_Plat\_Birdie\_Add.\_Reedsburg\_Country\_Club\_etd. June 20 9:25 AM KORTH Marlene Reedsburg Country Club, Ind Mortgage Gary\_ 1978 427326 SWINWI & SEINWI; NEINWI, Sec. 22-11-3, Washington Two 76 Oct. 27 8:30 AM KORTH, etal Gary W. Edward Kraemer & Sons, Inc. Min.Lease 141 1979 431738. \_59\_ 143 William E. Kohlmeyer, etal Pt.  $NW_{L}^{1}NE_{L}^{1}$ , Sec. 22-11-3. 24 8:30 AM May\_ KORTH,\_etal Gary W. \_Option\_ 433045 1979 July 20 1:35 PM 196 147 Pt. NWTNET, Sec. 22, Tlln, R3E. W.Deed 435497 KORTH Gary Marlene Theodore M. Jaquish, etux  $NW_{11}^{1}NE_{11}^{1}$  Sec. 22, Tlln, R3E 2 3:10 184 PM Korth Leasing, Inc., et al Lease Nov. KORTH, Etal Gary W. 437272 1980 13 137 Pt NWLNEL Sec 22 Tlln R3E KORTH, Etal State Bank of Cazenovia Mortgage Feb . 3:25 PM Gary W land in Sec. 14, TllN, R3E. Volume 130 page 597. 153 824 439570 1980 9:30 AM Volume 186 page 32 Rosa Korth Affidavit July 1 KORTH Gary W. 153 825 1980 439571 9:30 AM William Pfaff, etal Easment July pt. SWhSWh Sec 14, TllN, R3E, etc. KORTH, Etalby Gdn. Rosa 439572 1980 9:30 AM July 1 Rosa David S. Gudenschwager Q.C.Deed land in Sec. 14, TllN, R3E KORTH, By Gdn.

., MILWAUKEE Y-88384 GRANTOR DATE OF RECEPTION NO. OF INSTRUMENT 1. BOOK DESCRIPTION OF LANDS GRANTEE GIVEN NAMES GIVEN NAMES SURNAME KIND OF INSTRUMENT 2. PAGE MONTH HOUR **А ТО К** Josephine 350009 1966 KOHL Eugene L. Harland Wickus, etux 671 sgmtL.Cont 24 3:00 PM Volume 329 of Deeds on Page 443. May Albert Malinda 331 350887 1966 Betty-Helen Orville-Lyle COLE 21 4:00 PM K. Parry Harding, etux W.Deed July 52. Lots 5 through 16, Block 14, Vil. Lake Delton. 351400 Outlot 14 of Assessor's Flat, Village of Lime Ridge 1966 \_331 William I. The Otterbein Home (Pt: SE4 SE Sec. 32 Tl2N R3E.) COLE W. Deed -631 -17 4:30 PM Aug. Betty 332 351625 Lyle E. 1966 Helen COLE Orville E. Mary Lots 17, 18, 19 & 20 Block 14, Vil. Lake Delton. W. Deed Aug. 1967 B1 11:45 Albert H.\_Cole,\_etux 239 354049 North Half Lot 4 Block 5, Original Plat, Lots State Bank of Cazenovia COLE Russell G. Mortgage ~387 20 8:20 13, 14 & 15 in Block 5, Village of Ironton. Mar. 337 238 1967 Wisconsin Power and Light Company 355110 COLE Donald K. Lois J. Part NE SW Sec. 19, T13N, R6E; 8:30 June Easement Lots 13, 14, 15 & N Lot 4, Blk 5, Orig. Plat Mary .356469. 1967 339 of the Village of Ironton. Allen\_Gudenschwager\_ COLE Russell G 113 W.Deed Sept 7\_ 8:30\_ AM 356901 1967 \_339 6 539\_ 24**3** Harvey . Ward, etux W.Deed Oct. 1:30 PM Lots 3 & 4, Blk 45, Village of Delton COLE Albert H. Malinda\_A. 1967 357182 Baraboo Federal Savings and Loan Association Bonneviere Mortgage Oct. 2:35 PM Lot 4, Block 5, Peck's Add., City of Baraboo. SW4 Sec. 35; E 10 rods SE4 SE4 Sec. 34, T13N Edgar W. 55 COLE 358407\_ 1968 341 Hans W. Schlecht, etux KOHT Land Cont 648 Jeanette Eeb. a interest in & to: Pt: SW NE Sec. 2, TllN R5E, \_358492. 1968 -342  ${\mathbb F}$ eb, COLE Gertrude Carl Mielke .W.Deed 7 11:30 AM 22. Village\_of\_North\_Freedom. \_358993 L.Cont. 1968 342 DORO THY Stanley COLE Johnny Wehrmann 21 8:30 AM 462 N2 NW4 Sec. 16, Tlln, R3E; Mar. Bevra P. Baraboo Federal Savings .363077 1968 249 David W. and Loan Association <u>Mortgage</u> 22 1:00 \_313. Pt: St SE's Sec. 34, Tl2N R6E, etc. Nov. \_364841 1969 .349. 25 11:20 AM .609. Lots 11 & 12 Blk 25, Village of Lake Delton COLE, Estate Lucinda\_Cole ert.of\_Ter \_Apr \_365887\_ 1969 .252. Russell G. Allen Gudenschwager Volume 243 of Mortgages on page 63. COLE 334 Satn. July 255 184 1970 369031 NESW; E NEW; E SEW Sec. 19, T13N, R6E; COLE Donald K. Bank of Wisconsin Dells Mortgage 8:30 AM Lois J. Mar. 356. .370435.. 1970 COLE, Estate 3:50 Lot\_16, Blk. 3 Ellinwood & Stone's Add. City\_of/ Freeman Lucille Cole \_551. Cert. Term June 370750\_ Mortgage Arlene A. 1970 416 10:05 30 Lot 7, Blk 7, City\_of\_Baraboo, formerly\_Adams. COLE James\_Allan The Baraboo National Bank June 1970 258 NE4 SW4; E2 NE4 NW4; E2 SE4 NW4 all Sec. 19, 373066 COLE Donald K. Lois J. Mortgage 1:30 PM 558 T13N, R6E. The Reedsburg Bank Dec 1970 General Telephone Company 373285 .359. COLE Donald Lois J. of Wisconsin Dec 699 Pt: E SE NW Sec. 19, TI3N, ROE, Town of Delton Easement 366 378985 1971 Harvey C. Ward, etal COLE Albert H. Lots 3 & 4 Blk 45 Village of Lake Delton 3:25 PM \_174. Affidavit\_ Dec. -381097-\_368. 1972 COLE \_8:30|AM| 12 int Pt: Sw4 Nw4 Sec.22, T13N R5E Pt: Sw4 Sec.22-13-5 \_413 Q.C.Deed Sylvia Roger\_Cole. May\_ .381098. 1972 Pt: Swa Nwa Sec. 22, Tl3N R5E. Pt: Swa Sec. 22, .267. COLE Roger Bank\_of\_Wisconsin\_Dells Mortgage. May\_ .8:30 AM \_41 1972 267 Bonneviere Baraboo Federal 381344 COLE 2:20 PM \_268\_ Lot 4, Blk. 5, Peck's Addition to City of Baraboo. Edgar W. Savings\_and\_Loan\_Association\_Mortgage\_ May\_ Beverly A. Lots 20 and 21, Block 7, South Park Addition to 270 384179. 1972 nited States of America COLE 315 271 Ervin R. Farmers Home Administration Branigar Lake Properties the City of Reedsburg.
Lot 132 Staghorn and Lot 737 Green Knoll Addition Mortgage 384772 Sept. 1972 Valerie L. KOHLS of Wisconsin, Inc. \_\_78 372 Branigar's Dutch Hollow Lake Sub. LeRoy R. Mortgage Oct. 16 10:15AM 385212 Amend.Ord. 1972 Lot 3, Block 1, Holt's Add. Village of North Freedom. COLE, Estate Grace M. Mona Nehring, etal 1 11:10 AM 146\_ Nov. Lot 7 Blk. 7, City Baraboo form. Adams Pt:NW4 NE4 Sec. 2, TllN, R6E Arlene A. 385888. 272. 1972 COLE Mortgage\_ Dec 4 10:10 AM James A. The Baraboo National Bank \_275\_\_ Bevra P. 386023. 1972 David W. Fredric Coller, etux W.Deed Dec. \_8 1:40 PM \_\_682\_ Baraboo Federal Savings 386045 Bevra P. 1972 272 SE'SE' Sec. 2, Tl2N, R7E, w/except. Mortgage 397 1:10 David W. and Loan Association Dec. 386955 1973 373 Lot 14, Blk. 15, Clark's Second Add. City Reedsburg KOHL, Estate by Per Rep. Jeanette V. 8:45 2 622\_ Carol A. Kemp AM Dee d\_\_\_ Feb. 387090\_ 1973 KOHL, Estate by Per. Rep. Jeanette V. Feb. 9\_8:30\_AM Lot 15, Blk. 15, Clark's Second Add. City Reedsburg. Carol A. Kemp Deed 388310 1973 KCHL, Estate 24 10:55 AM 118 Vender's Int. in Land Contract Vol. 341 on page 648. Jeanette V. Fin. Jagmt Ruth Geringer Apr. 1973 \_390705\_  $NE_{L}^{1}SW_{L}^{1}$   $E_{2}^{1}NE_{L}^{1}NW_{L}^{1}$ ; &  $E_{2}^{1}SE_{L}^{1}NW_{L}^{1}$  Sec. 19, T13N, R6E. COLE Q.C. Deed Aug. 20 8:30 AM 317\_ Lois J. Cole Donald K. .380 270 393567\_ W.Deed 1974 8:30 AM  $N_{\overline{\mu}}^{1}NW_{\overline{\mu}}^{1}$  Sec. 16, TllN, R3E Jan. 29 COLE Stanley Johnny Wehrmann Dorothy 286 Baraboo Federal Savings 399925 Bonneviere Mortgage Feb. 27 9:50 AM 245 Lot 4 Blk 5 Peck's Add. City Baraboo Edgar W. and Loan Association COLE 400268 ns. R.E. ec. Agmt. 404705 Arlene A. 286 1975 Lot 7 Blk 7 City Baraboo form. Adams. Pt: NW4 The Baraboo National Bank COLE James A. Mar. 25 \_1:42 PМ  $NE_{4}^{\perp}$  Sec. 2, TllN, R6E 391 Arlene A. 1975 W. Deed James Allan \_631\_ Lot 7, Block 7, City of Baraboo, formerly Adams. COLE Gary F. Eastman, etux Dec. 11 1:45 PM 404718 1975 Arlene A. 11 3:00 PM Pt: SE LNE Sec. 34, T12N, R6E, Vil. West Baraboo. Mortgäge COLE 275 The Baraboo National Bank Dec. James A. 405750 1976 Mortgage Feb. 12 8:30 AM 406165 1976 C.R. Sec.Agt. Mar. 15 8:30 AM 668 COLE Karen M. Roger N. Bank of Wisconsin Dells Pt. Swawa, Sec. 22-13-5; pt. Swawa, Sec. 22-13-5 COLE Karen M. Roger N. Bank of Wisconsin Dells \_323 111 Pt:  $SW_{4}^{1}NW_{4}^{1}$  Sec. 22, T13N, R5E, etc. 413124 1977 Arlene A. W. Deed 801 Pt:  $NW_{\overline{4}}^{1}NE_{\overline{4}}^{1}$  Sec. 2, TllN, R6E Harold I. Holt, etux Feb. 28 3:20 PM COLE James A. 416458 1977 Bevra P. Baraboo Federal Savings July 21 2:32 PM 313 118 COLE David W. and Loan Association Mortgage 417460 Lots 3 & 4 Vernon Albert's Add. City Baraboo. 819 Margaret Mary Cole Ord.Sum.Set. Aug. 30 3:50 PM Pt: Lot 1 Blk 2 Peck's Add. City Baraboo John L. COLE, Est. 1978 420499 123 438 Jan. 11 8:30 AM Lot 17 Beau Riverain North Sub. Town Spring Green. COLE, etal Myron D. Steinberg, etal Q.C.Deed Michael A 420500 1978 123 Lot 16 Beau Riverain North Sub. Town Spring Green. Myron D. Steinberg, etal Q.C.Deed Jan. 11 8:30 AM 439 Michael A. COLE, etal 1978 \_420501\_ Q.C.Deed | Jan. 11 | 8:30 AM Lot 15 Beau Riverain North Sub. Town Spring Green. COLE, etal 440 Michael A. Myron D. Steinberg, etal

DOCATE NAME BY REFERENCE TO KEYTABLE IN FRONT OF THIS SECTION FAULTLESS RECORD INDEX **GRANTOR** DATE OF RECEPTION 1. BOOK NO. OF INSTRUMENT DESCRIPTION OF LANDS GRANTEE GIVEN NAMES . KIND OF INSTRUMEN 2. PAGE SURNAME HOUR 126 222 422323 W. Deed Apr. 11 8:45 Pt: SWLNWL, NWLSWL, NELSWL Sec. 22, Tl3N, R5E AM COLE Karen M. Roger Roger Hagi, etux 1978 424164 129 Arlene A. Pt. SEHNEH, Sec. 34-12-6 Vill. West Baraboo. June 20 10:55 AM 278 W.Deed James A. Cyril J. Hoffman COLE Baraboo Federal Savings and Loan Association 424401 1978 Pt:  $NW_{4}^{1}SE_{4}^{1}$  Sec. 31, Tl2N, R7E Mortgage 3:30 COLE, Etal James A. June Lots 4 & 5 Beaver Creek Sub. Tn. Dellona and Pt: NW4SW4 Sec. 23, T13N, R5E, Tn. Dellona 1978 425791 8:30 647 24 Bank of Wisconsin Dells Mortgage Aug. Karen M. Roger N. COLE 135 128 427980 1978 Nov. 20 12:20 PM Pr. Atty. Power of Attorney - See Record Margaret M. Jeffrey L. Cole COLE Lot 12 John Hoppe Sub. City Baraboo being Pt;  $NE_{+}^{1}$   $NE_{+}^{1}$  Sec. 35, T12N, R6E 428044 1978 135 Arlene A. James A. Mortgage 428309 22 11:22 271 COLE The Baraboo National Bank Nov. 1978 135 693 137 847 5 4:00 Pt:  $NW_{L}^{1}SE_{L}^{1}$  Sec. 31, Tl2N, R7E PM Edward R. Pike W. Deed Dec. COLE, Etal James A. 429643 1979 Arlene A. Mortgage Feb. 13 3:30 PM Lots 3 & 4 Blo 60 Vil. Lake Delton James A. Bruce W. Jackson COLE 1979 431014\_ 139 Sauk County Apr. 912 Pt.  $NW_{4}^{1}SW_{4}^{1}$ , Sec. 23-13-5 Town Dellona. COLE Roger 25 2:15 PM Hwy.Convey. 431015\_ 139 914 1979 Pt. NW1SW1, Sec. 23-13-5 Town Dellona. COLE Roger Sauk County Hwy Convey Apr. 142 432542 1979 26 Pt.  $NW_{4}^{1}SW_{4}^{1}$ , Sec. 23, T13N, R5E, Town Dellona. 1:05 PM 345 Hwy.Convey June COLE Karen M. Roger N. Sauk County 1979 435729 147 Arlene A. Nov 15 2:35 PM 531 Reel 132 Image 374 Assign.L.C Dennis G. Jameson, etux. COLE James A. 149 1980 436711 Arlene A 10 144 Reel 147 Image 532 2:15 PM COLE James A The Baraboo National Bank Assign Mtg Jan Lots 4 & 5 Beaver Creek Sub. Tn. Dellona and 439308 1980 153 16 pt. NWLSWL Sec 23, Tl3N, R5E, Tn. Dellona Karen M. Bank of Wisconsin Dells RES Agt June 8:30 AM 435 Roger N. COLE 156 847 1980 441414 Robin H. 7 10:45 Mortgage Oct. AM Lot 4 Blk. 6 Ellinwood & Stone's Add. City Reedsburg Michael\_A. IDL Mortgage Corporation COLE 1980 441701 157 20 3:27 PM Power Atty 423 Power\_of\_Attorney, See\_Record. COLE Margaret M. Cole Oct. Jeffrey L. 441805 1980 157 Arlene A. 24 3:40 PM Reel 147 Image 532 James A. Dennis G. Jameson, etux Satn. 554 COLE the second secon and the second s والمعارض والمراجع والمراجع والمحاجب والمعارض والمراجع والمراجع والمراجع والمسترين والمسترين والمسترين

DOCATE NAME BY REFERENCE TO KEYTABLE IN FRONT OF THIS SECTION.

	FAULTLESS RECORD INDEX										H. C. MILLER CO., MILWAUKEE Y-86384
		GRANTOR	GIVEN NAMES	GRANTEE	1. NO. OF INSTRUMENT	<del>                                     </del>	OF RE	CEPTION	4	1. BOOK	DESCRIPTION OF LANDS
	SURNAME	GIVEN NAMES A TO K	GIVEN NAMES L TO Z	J. D. D. L. L. L. L. L. L. L. L. L. L. L. L. L.	2. KIND OF INSTRUMENT	MONTH	DAY	HOUR OF	PART F DAY	2. PAGE	
			D			1968		)- 2-		341	Town of Bear Creek
		. 1	1	Richard Schmid, etux	358530	1968	1	3:00.		244	Pt: SW4 XXXXXX Sec. 17-10-3. NE4 NW4 Sec. 20-10-3/
	KOHLMAN, Etal	Mrs. Geneviev		Edward J. Ballweg, etux	Satn.	Feb. 9	9 B		AM	399	Volume 197 of Mortgages on Page 400.
	COLEMAN, Estate	shadden dage to transported orders and	Thomas E.	Catherine Head Coleman, et	W. ,C.Prob	July	18	8:30	AM	281	Will & Certificate of Probate. See Record.
	COLEMAN, Estate		Thomas E.	Thomas E. Coleman Trust, by Jerome Reed Coleman, trust	st 366161i. II	1969 July 1	1	1		35 <u>1</u> 297	SE SE ; Part Lots 3 & 4, All Sec. 33, Tl3N R7E.
	•	Bernice M.	I		380373	1972	2			367	Also land in Sec. 34, Tl3N, R7E, Town of Fairfield.
	KOHLMAN	A. William Jeanine M.		#	W. Deed	Mar.	. 28	8:30	MA		Land in Village of Prairie du Sac - See Record.  Lot 394 Sioux Trails Add. Branigar's Dutch Hollow
	COLEMAN,	Jeanine M. Daniel W.		Branigar Lake Properties	385929 Mortgage	1972 Dec.	1_5 1	10:00	t tt -	300	Lake Sub.
	COLEMAN		Ruth	Donald A. Schafer, etal	387549_ Land Contrac	1973 t Mar	, ا و ا	8:30	AM	. 374. 391	SEASEA; SWASWA; Pt: NEASWA Sec. 13-13-4 Tn Winfield Pt: WASWASWA Sec. 18-13-5 Town Dellona.
				_	11 . 11	1 973	1 1			374	<u>                                     </u>
	COLEMA N		Ruth	Donald A. Schafer, etal Farmers & Citizens Bank,	\$\$ mark a mark - no construction of construction \$\$	Mar . 1973	19	8:30	MM	393 275	Pt: NW NW Sec. 24, T13N, R4E.
	KOHLMAN	Jane_A.	Michael H.	Sauk City	Cons.Mtg.	May	111  1	11:50	MA	114	Pt:NEANE Sec. 32, TlON, R6E, Town of Prairie du Sac.
	KOHLMAN	Jane A.	Michael H.	State of Wisconsin, Department of Veterans Affairs	Cons.Mtg.	1973 May	111 1	11:50	AM		Pt:NEANE Sec. 32, Tlon, R6E, Town of Prairie du Sac.
				The Big Store Home Furnishings, Inc.	389994 Satn.	1973	1	8:30 A		276	
	COLEMAN,_Etal		Lauvern		392431	1973	3		1-1	379	Volume 227 of Mortgages on page 250.  NE <sup>1</sup> / <sub>4</sub> Columbia Co.
	KOHLMAN	Harry H.	Rose M.	Clifford G. Kohlman, etux	W. Deed	Nov.	8	8:30	MA	27	$x = R \times NW_{\frac{1}{4}}^{\frac{1}{4}} \text{ Sec. } 32; \text{Pt: } NE_{\frac{1}{4}}^{\frac{1}{4}} / \text{Sec. } 31, \text{T10, R7E} /$
WARRING N. W. MARRING MARRING NAME OF THE PARTY	COLEMAN, Estate by/	Personal Repres	sentative Lauvern	William H. Hong, etux	403000 W.Deed		9	8:30	AM		Pt. lot 2, Blk. 3, Orig. Plat, City of Reedsburg.
	Total Control of the	Florence E.	1		409251	1976			<b>l l</b> .	105	Lot 68 2nd Add. Lazy Acres Sub. Town of Merrimac.
	KOHLMAN	John W. Florence E.		Harold_WColtharp,_etal	W.Deed 409839	1976	<b>3</b>	9:40.A	I II.	106	Lot 3 and Pt: Lot 4 Blk 3 Steidtmann's Add.
	KOHIMAN	John W. Jacquelyn M.	ļ	Harless M. Rethard, etux	W.Deed 410313	Sept. 1976	7 8	8:30		107	Vil. Sauk City Pt: Lot 4; Lot 5 and Pt: Lot 6 all Block 1
	!!	Gerald B.		Bank of Spring Green	Mortgage	Sep.	30	8:30	AL	1 554	Leeson and Paar's Add. Vil. SpringGreen
	KOHLMAN, Estate	Albert H.		Bertha Kohlman	417135 Fin.Jdgmt.	1977	1			118 367	Lots 12 & 13, pt. lot 14 Blk. 1 Oak Grove Add. Vill. Prairie du Sac.
		S AND STATE OF A PARTY WAS ASSESSED. THE STATE OF THE STA		The Peoples State Bank	421281_	1978	3			124	The second secon
	COLLMAN	Daniel J.		of Mazomanie	Mortgage 422234	1978		9:45		126	Pt: Lots 2 Blk 1 Post & Hoxie's Add. Vil.SpringGreen Pt: Lots 4 & 5 Block 1 Leeson and Paar's Add.
	COLEMAN	Gerald B.		Jacquelyn M. Coleman	Q.C.Deed	Apr.	6	8:30		96	Vil. Spring Green
	COLEMAN	Gerald B.		Jacquelyn M. Coleman	423913 Q.C.Deed	1978 June	12	8:30	AM		Pt. lots 4 & 6, all lot 5 Blk. l Leeson & Paar's Add. Vill. Spring Green.
,				The Peoples State Bank	426105	1978				132	Pt: Lot 2, Block 1, Post & Hoxie's
	COLLMAN	Daniel_J		of Mazomanie, Wi.		1979		8:30		145	Add. to Vil. of Spring Green. Lot 5, pt. lot 6, pt. lot 4, Blk. 1,
A STATE OF THE STA	COLEMAN	Jacquelyn M.	,	James F. Effinger, etux	W.Deed	Sep.	10   8	8:30 A	MM.	206 146	Leeson & Paar's Add. Vill. Spring Green.
,,	KOHLMAN	Jane A.	-	Michael H. Kolhman	435242 Mortgage		23 8	8:30	AM	749	Pt. NEuNEu Sec. 32, TlON, R6E, Tn. Prairie du Sac
	KOHLMAN		Michael H.	Jane A. Kohlman	436439	1979	1	2:05 F		148	Pt. NEuneu, Sec. 32, TlON, Roe Tn. Prairie du Sac.
	,				436917	1980				149	
	COLEMAN	Beryl	Ruth	Donald A Schafer, etal	W Deed 438826_	Jan 1980	23	8:30	MA	152	Pt SE <sup>1</sup> <sub>4</sub> SE <sup>1</sup> <sub>4</sub> Sec 13 T13N R4E
	COLLMAN	Charles A.		James A. Miller	W.Deed	May	19/1	11:15	AM	686	Pt. NW\(\frac{1}{4}\)Sec. 2, Tl2N, R7E.  Vol. 388 Deeds on page 514. Pt. SW\(\frac{1}{4}\)NE\(\frac{1}{4}\)
	KOHLMAN, Etal, Ptff.	John W.	1	Joseph F. Kosik, etal, Dfdt	441242 ts Lis Pens	1980 Sep		2:45	PM	5 4 315	Vol. 388 Deeds on page 514. Pt. SWHNEH Sec. 34, T12N, R6E
	EUGI, ETII.								1		
a graph materials of the state		radi Piri - mali dan bindanah dilama merendah salaman ramada anga .				<b>  </b>			I	1	
			<u> </u>			¶]	1		·		
	1	\								4	
						1	一				
		A - Marine Carlo C				<b> </b>	-	The second secon	t}	4	
						¶	<u> </u>		<u> </u>	1	
			and relation to be a consideration of recovery			1			-  -		
		, in a television of the transferred and annual			<b> </b>	4	1			1	
						<b>  </b>	-		1	T)	
<u> </u>		<u> </u>	<u> </u>		1	4	+		4	1	
						1				1	
			1		I I I I I I I I I I I I I I I I I I I	4			1	ţ	
							-		1		
		,	ļ.			<b>  </b>	<del>  -</del>		1		
		-	<u> </u>		1	¶l	<u> </u>				
2		\			H						
					1	4	1				
					<b> </b>	<b>  </b>	1		1-		
	1	A SAMELAN COLOR OF WHITE OF MICHAEL AND THE	AT ALL OF 1 1 1 1 1 1 1 1 1 1 1 1 1 1 1 1 1 1			ŲÌ	1		1	\	
			1			1	1			1	
					ļ	4	1		1		
			( <u> </u>	1		<del>  </del>	+		1-	1	
		<u> </u>	<u> </u>	1	-	-	-		Ш	<b>\</b>	
				-		1					
			1	1	<u> </u>	H		_ 1		¥	
										١	

O. MILWAUKEE Y-80384 GRANTOR DATE OF RECEPTION 1. BOOK GRANTEE DESCRIPTION OF LANDS GIVEN NAMES GIVEN NAMES SURNAME . KIND OF INSTRUMEN 2. PAGE MONTH Pt:  $E_2^1$  Sec. 18 T8N, RLE, Pt: Sec. 17, T8N, RLE, Fract. Lot 5, Sec. 20, T8N, RLE, ETC. 1966 348334 KRAMER, Etal Edith Marcus Peterson, etux 405 W.Deed 348889 Jan. 1966 17 9:30 AM  $\mathbf{E}_{2}^{\perp}$  of Lots 4, 5, & 6, Block 23, Original Town 328 KRAMER, Etal Edith Andrew Peterson 2:20 PM 293 328 Wa Deed Mar. Plat\_of\_the\_Village\_of\_Spring\_Green. 349272 1966 Lot 18, Block 44, Village of Delton: Q.C.Deed 349409 4 9:25 646. KRAEMER, Etal Marian V. Theodore R. Wyss, etux James Apr. 1966 234  $\mathbb{W}_{2}^{1}$  of Lot 1, Block 6, Dwinnell's Addition to the KRAMER John W. Marian H. Mortgage Associates, Inc. 12 City of Reedsburg.
(Part NW4NE4 Sec. 18, T8N, R4E, Vil. Sp. Green) 2:45 PM Apr. 423 Mortgage. 235 350060 1966 KRAMER, Etal Edith Marcus Peterson, etux Pt. Rel. 3:05 PM 227 Volume 233 of Mortgages on Page 186. May E's SW4, also N's SE4, also Pt. S's NE4, also SW4 SE all in Sec.14; NE4 NW4 Sec.23; all in T9N RLE. 1966 235 Federal Land Bank of 350469 Mortgage June 24 534 11:00 AM KRAEMER Dorothy Leon\_J Saint Paul  $E_{2}^{\frac{1}{2}}SW_{4}^{\frac{1}{2}}; N_{2}^{\frac{1}{2}}SE_{4}^{\frac{1}{2}}; Sl_{2}^{\frac{1}{2}} rods of S_{2}^{\frac{1}{2}}NE_{4}^{\frac{1}{2}}; SW_{4}^{\frac{1}{2}}SE_{4}^{\frac{1}{2}} Sec. Il;$   $NE_{4}^{\frac{1}{2}}NW_{4}^{\frac{1}{2}} Sec. 23, all in T9N, RLE.$ Production Credit 350500 1966 235 KRAEMER Dorothy Leon Association of Baraboo Mortgage\_ June\_ 27 \_1:20 PM 568 s. Wendell 351286 1966 331 Sauk County Wendell KRAEMER 511 331 Part\_NW4SE4 Sec. 23, Tl2N, R3E. 11 10:00 AM Hwy . Conv ... Aug. 351288 1966 Part  $SE_{\frac{1}{4}}^{\frac{1}{4}}$   $NW_{\frac{1}{4}}^{\frac{1}{4}}$  Sec. 23, T12N, R3E.  $S_{\frac{1}{2}}^{\frac{1}{2}}$   $NW_{\frac{1}{4}}^{\frac{1}{4}}$   $E_{\frac{1}{2}}^{\frac{1}{2}}$   $NW_{\frac{1}{4}}^{\frac{1}{4}}$  Sec. 12;  $SE_{\frac{1}{4}}^{\frac{1}{4}}$   $NE_{\frac{1}{4}}^{\frac{1}{4}}$  Sec. 11, T10N R3E. KRAEMER Harold Phyllis Sauk County 517 331 689 Aug. 10:00 AM Hwy Conv. 351462 Fred Victor Rudolph 1966 KRAEMER, Etal Edward John F. Shanahan Q.C.Deed 23 10:45 AM Aug. Part SW NE1; (Volume 233 of Mortgages on Page 186) 351670 \_\_ Pt. Rel. 1966 236 2 3:20 PM 660 KRAMER, ETAL Edith Marcus Peterson, etux. Part Government Lot 5, Sec. 20, T8N, RLE. Sept. 351885 237 Vol. 233 Mtgs. Page 186; Part Gov't. Lot 5, Sec. 20, T8N, RLE; Part SWANE Sec. 18, T8N, RLE. 1966 KRAMER, Etal Edith Marcus Peterson, etux Pt. Rel. 22 4:45 PM Sept. 116 Lucille .352450 1966 333 8:30 AM Wa NE SWa Sec. 10, T9N, R4E, Town of Franklin. KRAEMER Easement 2\_ \_321 Vincent General Telephone Company Nov. Lucille 352451 1966 333 Sw NE Sec. 9, T9N RLE, Town of Franklin. 1/2 Interest: Parcel of land in Village of Plain Part Sa Sw Sk Sec. 5, T9N, RLE. KRAEMER Vincent General Telephone Company Easement 353518 -322 334 Nov 1967 \_8:30|AM| KRAEMER Alphons Charles Wichmann, etux W.Deed PM 711 3 1:30 Feb. 353520 1196 335 Part Lots 7 and 8, Block 12, Village of Spring CRAMER Victor Evelyn Schreier Bernice 6 8:30 AM Q.C.Deed Feb. Green. 239 149 1967 Farmers State Bank of 353789 KRAEMER Francis A. Mary Jane 8:30 AM Wa Lot 2 Block 18, Vil. of Spring Green. Feb. 23 Spring Green Mortgage .354805. 1967 ..336... ½ interest in Pt: Lot 1, Blk 4, Orig.Plat Village KRAEMER W.Deed\_ 1:00 PM .67.8. of Plain.Full interest in E 24-ft Lot-1-Blk-4. lbert\_G. Mathilda.  $May_{-}$ William Schluter, etal -354983 1967 .337 . Pt:..Lots.4 & 5.Blk 57.Village of Delton (formerly. Norris now Mirror Lake) Pt: NE%-SW%-Sec.-21-T13N-R&E. CRAMER, Etal-Virginia W.Deed May\_ 11:19 \_AN \_\_129\_ Eugene L. Kent, etux Caroline -355098. 1967 ...337... Pt: Assessor's Lot 48 Assessor's Plat Village of Prairie du Sac (Being Pt: Fraction & Sec. 36-10-6) Lots 7 & 8, Blk. 12, Vil. of Spring Green, Except 30 ft. off W end and 40 ft. off E end of Lot 8. Maude  $^{
m M}$ . Wilcox W.Deed 223 337 344 Denman G. KRAMER. Etal June 355215 F.Jdt. 1967 CRAMER, Estate 12 John E. 10:3DAM June Evelyn Schreier, etal Gisela -355482 1967 -337.. KRAEMER Edward Norman . Liegel, etux. 29 3:35 PM .624 Lot 4, Blk 13, Nachreiner's Add to Village of Plain. W.Deed\_ June .356003.. 1967 ..338. Lots 4 & 5, Block 13, Nachreiner's Add to Village RAEMER Frederick Margaret dward Kraemer, etux W.Deed 4:40. PM -401-Aug. Cecilia M. 1967 242 Pt: NM4 NE4 Sec. 2, T8N R3E; Pt: NE4 SW4 Sec. 7, ..356372.. The Farmers State Bank KRAEMER Mortgage 356825 31\_10:35\_AM .123 T8N\_RLE. Edwin\_J. Aug. of-Spring-Green-339 1967 Bert J. Agnes Comte 2 10:45 AM KRAMER W. Deed 1,60 242 Iot 4, Block 2, Peck's Subdivision, City Baraboo 1967 Farmers State Bank of 356927 Elmer F. Mortgage 594 Ruth M. KRAEMER 8:30 AM Lot 10; Sz Lot 11 Baker's Add., Vil. Spring Green. Spring Green Oct. 9 357.866\_ 1967 .243. William F. Hutter, etal CRAMER Victor 14 \_8:30 AM Volume 205 of Mortgages on page 528. Satn. \_667\_ Dec. .358130\_ 1968 244 4 2:40 PM Francis Swafrac.Swa 18-9-4; Pt: SEa Frac Swa 18-9-4, etc. Mary Jane George Blau, etal .133 KRAEMER Mortgage. Jan. \_358176... 1968 244 John W. V.J. Kleinschmidt, etux Wolume\_230\_of\_Mortgages\_on\_page\_493. Jan. KRAMER Marian H. Satn. -11 \_9:15 AM 174 2111 102 9 10:30 AM Part NE NW Sec. 7, T8N, RLE; etc... KRAEMER Donald F. Gertrude M. Baken Mortgage Feb. 1968 The Farmers State Bank 358631 KRAEMER Francis A. Mary Jane 15 2:45 PM Part NE NE Sec. 13, T8N, R3E; of Spring Green Mortgage Feb. 446 Lot 5, Block 13, Nachreiner's Addition, Village 342 667 359237 Gisela Edward 1968 KRAEMER \_8\_ 2:10 PI Alfred F. Wiest, etux Apr 1968 of Plain. W.Deed 343 64**1** Assessor's Lot 35, Ass. Plat, Vil. Prairie du Sac Land in Sec. 36, TlON, R6E; 359967 Jdt-Sum. Set Elsie Cramer James D. 31 9:25 AM CRAMER, Estate May 36038其 Gisela, 1968 246 Robert A. Nachreiner, etux 27 KRAEMER Satn. 9:30 AM 282 344 444 Volume 233 of Mortgages on Page 463. Edward\_ June 1968 Lots 7 and 8, Block 38, Village of Delton now. 360527 Virginia M. Solomon Leslie, Marlys Patricia July 8 8:30 CRAMER Joseph H. Albert J. Sandore W.Deed 'M Lake Delton. Trene K. Allen S. 1968 360882 Vil. of Prairie du Sac Land in Sec. 36-10-6; GRAMER, Etal Q.C.Deed July 24 8:30 AM 4 Calvin\_O. 345 416 361399 1968 Part NWANE NE NE Sec. 8, T9N, RLE; Sauk County 22 10:00 AM KRAEMER Alfred H. Rudolph Hwy .Conv. Aug. .361885... 1968 346 KRAEMER Francis A. 19 1:20 PM 115 Mary\_Jane Floyd L. Kraemer W.Deed. Sept. Pt: NEW NEW Sec. 13, T8N R3E. 248. \_36**1**886\_ 1968 Pt: NE4 NE4 Sec. 13, T8N R3E.
1/4 Int: Part NW4SW4 Sec. 11-10-3;
Part SW4 NW4 Sec. 11, T10N, R3E; Mortgage 362571 KRAEMER Sept. 1968 19 1:20 M Floyd L. . Albert G. Kraemer, etux 347 Q.C.Deed 24 8:30 AM KRAEMER, Etal Bessie Rose Howard Oct. E'z Swa; & S 1'z rods S'z NE'4; Swa SE'a Sec. 14; NE'4 1968 Production Credit Association Baraboo on-362935. NW = Sec. 23, all T9N RLE. 183 Dorothy KRAEMER Leon 15\_|2:15\_PM Mortgage. Nov. Lot 12 Blk 1 H.H.Potter's Add to City of Paraboo 36 32 95 1968 347 623 348 KRAMER, Estate Laurel Cert.Term. 363500 11 ll:00AM (Being Pt: NW4 NW4 Sec. 1-11-6) Ida Kramer Dec. 1969 97 KRAEMER W. Deed Jan. 3 8:30 AM Part SW Sec. 5, T9N, RhE; Frederick Margaret Edward Kraemer, etux Gisela 348 1969 363501 Frederick Kraemer W. Deed 8:30 AM 98 KRAEMER Part Swia Sec. 5, T9N, RhE; 3 Edward Jan. Fredrick V. Jacque Victor A Margaret 363558 348 1969 KRAEMER, E,al Edward, Gisela Rudolph L. Marion Edward Kraemer & Sons, Inc · W.Deed t: SW Sec. 5, T9, R/E, etc Jan. 139. 363710 250 1969 KRAEMER Donald F. William Schlimgen \_8:30 AM Mortgage Jan. 24 .26... Pt: NEWNW Sec. 7, T8N RLE Pt: Lots 14 & 15 Luck's Sub. Pt: Lots 2 & 3, Blk 3 Caroline E.  ${ t Concordia}$   ${ t United}$   ${ t Methodist}$ <u> 3</u>63955\_ 1969 -348-Denman G. \_8:00 AM KRAMER <u>Church, Prairie du Sac</u> Feb. 17 515 Cumming's Add Village-of-Prairie-du-Sac-W.Deed-

FAULTLESS RECORD IN DATE OF RECEPTION 1. BOOK NO. OF INSTRUMENT DESCRIPTION OF LANDS GRANTEE GIVEN NAMES . KIND OF INSTRUMENT 2. PAGE SURNAME HOUR MONTH A TO K Hisconsin Power and Light 350 1969 ..365622. Alfred H. Norman 555 350 Pt: NW NE Sec. 8, T9N Rue Village of Plain KRAEMER ompany June 1969 Easement 365623 16. ..8:30. isconsin Power and Light Pt: NW4 NE4 Sec. 8, T9N RhE, Village of Plain 16 8:30 Alfred H. Norman Easement June KRAEMER 351 381 Mary Sylvester 366244 1969 Gen. Telephone Co. of Wis. ENW4.NE4 Sec. 15, ESWNE E of Hwy. 15-9-4; 22 8:30 AM KRAEMER Easement July 351 396 1969 Lucille 366259 KRAEMER 22 8:30 AM Easement Vincent Gen. Telephone Co. of Wis. NW SE Sec. 15, TON, RIE; July t: NWANE Sec. 18, T8N RuE, Village of Spring Green. 252 -366376 1969 Volume 233 of Mortgages on page 186 KRAMER, Etal. -dith Marcus Peterson, etux Pt.Releas July -366933-1969 -303 352 538 Edith KRAMER, Etal Satn. 367246 Marcus Peterson, etux olume-233-of-Mortgages-on-page 186 Pt Assessor's Lot 30, Vil. Prairie du Sac, Part SWSE Denman Kramer, etux W.Deed 29 4:20 PM 36-10-6; KRAMER, Etal Caroline Sept. 253 679 367557. The Farmers State Bank of 1969 Lot 80 Honey Creek Circle, Westbrook Sub. Vil. Plair SE SE Sec. 25-9-4; Pt: Seswa Sec. 30-9-5; NW SE Sec. 13-9-4; Pt: SW NE Sec. 13-9-4. etc. KRAEMER David R. Linda Mortgage 22 8:30 Oct. Spring Green 367963 1969 353 445 Calvin J. Schneller, etux W. Deed Nov.21 1:00 KRAMER, Etal Caroline 1970 254 482 368433 6 8:30 AM Part Lot 14, Assessor's Plat, Vil. of Plain. KRAEMER Florence Linus Bank of Spring Green Mortgage Jan. 254 1970 368556 Lucille Part SWNE; Wig NESE; NWSE; SESE; SWSE; All in Bank of Spring Green. 564 KRAEMER 15 8:30 AM Vincent Mortgage Jan 🗸 Sec. 15, T9N, RLE; 369501 1970 255. \_1,13\_ \_355 The Federal Land Bank of/ SWA, NWA SEA, Sec. 16; Pt: NEA SEA Sec. 17 all T12N R3 KRAEMER Elizabeth\_L. Paul L Apr. 3:10\_ Cecilia Marie 1970 Pt: NW4 NE4 Sec. 2 T8N, R3E. Pt: NW4 SE4 Sec. 2 T10N R7E. Edwin J. KRAEMER 587\_ Easement\_ Apr. 22 8:30 len.\_Telephone\_Co.\_of\_Wis. 356 1970 ... 370603. Outlot 69 Assessor's Plat Village of Merrimac; Stella Volk etal Mrs.)Hedwig June 16 9:20 AM CRAMER, Estate -C-P.-F.J. 371147 MSW NW 14-10-3. SE NW 14-10-3. N 15 SW 14-10-3 1970 S'S NE 15: NE NW 15: S'S NW 15: N'S SW 15-10-3 St. Patricks Estates Maureen Dwyer W.Deed 27 11:00 KRAEMER. Etal July.371308... 1970 Pt: NW4 SW4 SW4 NW4 Sec. 4, T8N, R4E, Town of Spring Green Lot 10 and the S2 of Lot 11 of Baker's Addition to \_8:30\_AM 52 Richard R. Bank of Spring Green . Mortgage KRAEMER Aug. 257 116 371448\_ 1970 13 | 1:20 Mortgage Elmer F. Ruth M. Aug. Bank of Spring Green the\_Village\_of\_Spring\_Green. KRAEMER 358 371614 1970 Marian H. KRAMER Estate John W. Kramer Cert.ofTer 25 2:10 PM \_148\_ Wis Lot 1 Blk 6 Dwinnell's Add to City of Reedsburg .Aug.\_ \_\_358 \_192 \_371668\_ 1970 Was of Lot 1, Blk. 6 Dwinnell's Add. City of Reedsburg. Aug. 28 8:30 John W. Paul F. Schultz, etux W. Deed KRAMER 1970 .372098\_ Assigns Volume 287, Page 158. (Deeds)
Standard NET Sec. 11; Was NET excep S 1 rod NWT NET SEC. 23; all Tl2N R3E. KRAEMER 24 4:00 Francis Mary Jane Bank of Spring Green sign.L.C. Sept. 258 Sharon The Federal Land Bank 372557.... 1970 171 of Saint Paul 28 4:00 PM KRAEMER *l*endell Mortgage Oct. 258 458 Lucy .372935... 1970 KRAEMER Leo Nov. 25 2:10 PM Volume 229 of Mortgages on page 111. Jan E. Kraemer, etux Satn. Colleen A. 258 .372936 1970 Pt: Lot 6 Blk 13, Nachreiner's Add to Vil. of Plain.
NW NEW; St NEW; Es NEW SEC. 15, TON, RAE KRAEMER Jan E. 25 2:10 PM \_459\_ Leo Kraemer, etux Mortgage\_ Nov. 373255 1970 L. Contract Dec 359 Mary Sylvester 1970 22 ll:ODAM KRAEMER Allan Kraemer, etux with exceptions.
Lots 2 & 3, Block 3, Post & Hoxie's Addition Village 373772 1971 etux W.Deed Feb. 360 306 1:40 PM KRAMER Elizabeth R. Marvin P. Richard Allen Rockweiler, of Spring Green except North 10 feet of Lot 2. 259 1971 Lucille .373913 Pt: SW4 NE4; W2 NE4 SE4; IW4 SE4; SE4; SE4; SW4 SE 486 17 8:30 AM Bank of Spring Green Feb. Vincent Mortgage KRAEMER JoEllen M. 259 1971 \_\_373914\_ W 30 ft Lot 7 Blk 11 Orig Plat, Vil of Spring Green Pt: Was NE's; Pt: SE'NW'A, all Sec. 26, T12N Rue and KRAEMER Donald V. Mortgage 374275 Feb. 1971 Bank of Spring Green 17 8:30 Inez Pt: NE NE Sec. 26, T12N RLE. 23 8: 30 689 KRAEMER Carl E. Edward A. Brooks, etux Land Cont. Mar. 375214 1971 .361 Victor A. Christina Voelkel 682 KRAEMER Jacquell. Q.C.Deed May\_\_\_ 24 11:05 AM Lot7, Blk 9 Original Plat Village of Plain Pt: NW Sec. 1, T9N, R6E, Village of Prairie du .375447 \_ 1971 Sac. Vol. 353 of Deeds on page 527. Vol. 360 page 30 KRAMER, Etal · · Denman <u>Affidavit</u> June Denman Kramer, etal · 375449 1971 Caroline Pt: NW4 NE4 Sec. 1, T9N, R6E, Vil. Prairie du Sac .3. 149 Carl W. Regenberg, etal I. Deed 3:30 PMKRAMER, Etal June Denman 375450 1971 362 Caroline \_\_Denman Pt; NW NE Sec. 1, T9N, R6E, Vil. Prairie du Sac. Se SW SE 29; NE SE; NW SE; NW NE; E NE SW NE 32-9-\_3|\_3;30|PM 150 KRAMER, Etal Carl W. Regenberg, Etal. Q. C.Deed June 376040 1971 261 Volume 150 of "ortgages on page 470 Mrs. Mary Herman Feiner, etal 1:10 PM 583 KRAEMER July Satn. SwaFrac.Swa, 18-9-4; pt.SEaFrac.Swa, 18-9-4; pt. NwaFrac. 363 376361 1971 Sw 4, 18-9-4; Maw Frac. w 4, 19-9-4; Make Frac. W 4, 19-9-4, etc. KRAEMER 21 8:30 AM 171 Francis Gerald Frederick Mary Jane Affidavit July SWarrac.SWa.18-9-4; pt.SEarrac.SWa.18-9-4; pt. NWarrac. 376364 1971 363 W. Deed KRAEMER 21 8:30 Swa; 18-9-4; Mawarrac. wa, 19-9-4; Navearrac. wa, 19-9-4, etc Francis <u>Mary</u> Jane Gerald Fredrick, etux July Eileen M. .376375... 262 1971 KRAEMER 21 1:40 PM Pt. SWANE Sec. 3, T9N, R5E; pt. Wasely, 3-9-5.
Lot 80 Honey Creek Circle. Westbrook, Subdivision, James A. Bank of Prairie du Sac Mostgage. July 128 Mortgage 1971 Sept. 13 263 134 8:30 AM KRAEMER Linda Bank of Spring Green David R. Village of Plain. The Production Credit 263 377378 1971 Elizabeth L. aul L. Association of Baraboo Mortgage\_ 14 1:05 PM 177 SW4, NW4 SE4 Sec.16; Pt: NE SE4 S road Sec.17, all T12N R3E. KRAEMER Sept 378134.... 1971 365 Victor A. Joseph J. Voelkel 22 3:20 PM 135 Lot 7 Blk 9 Orig Plat Village of Plain KRAEMER Jacquell Q.C.Deed Oct. Vil.Pr.du Sac) 378383 1971 264 Caroline Carl W. Regenberg d/h/a. Pt.Release Lot 14 First Add Regenberg Sub. (Pt:NW4 NE4 1-9-6/ KRAMER, Etal 155 Denman Nov own and Country Builder 365 Sharon L. 378407 1971 383 Nov. 4 Pt: SWANE Sec. 23, Tl2N, R3E. 1:20 KRAEMER Wendell T. Steve H. DeLong, etux Land Contr .379378. 1972 Incoporated 366 KRAEMER Mary L. beth, Wilbert Land Cont. .7. 2:55 PM 492 Pt: NE NE Sec. 7, T8N RLE, etc. onald F. Jan. ickapoo Oil Company, \_\_\_\_ Jerry I., Elizabeth, Wilber Josephine line William S. 379380.... 1972 366 Fred Schreiner W.Deed Lot 13 Blk 8 Villageof Plain. ot 15, First Add. Regenberg Sub. being Pt: WANE CRAMER **.7**.. 3:20 PM 496. Jan. 379557 art. Rel. 1972 Caroline Denman 21 12:25 PM KRAMER, Etal Carl W. Regenberg, etal Sec. 1, T9N, R6E, Vil. Prairie du Sac. Vol. 261 Mtgs. P. 145 Jan. Pt: SW4 Sec. 23, Sanda; NW4NW4; SanE4NW4 Sec. 23. 37,9815 The Production Credit 1972 265 Harold J. 10 | 2:05 PM 542 Phyllis J. Association of Baraboo Mortgage. T12N, R3E KRAEMER Feb. .379990\_ 1972 \_265 Volume 253 of Mortgages on page 211. KRAEMER Frederick V Charles O. Hail, Jr., etuk Satn. Feb. 25 9:15 AM ..695 367 528 Lot 5 and 6, except the east 19 feet of Lot 5, Block \_380278\_ 1972 21 10:50 Ord.Sum.Set. Mar. 3, Wallace's Addition City of Baraboo. Orville\_0. KRAMER, Estate Ann Kramer

DOCATE NAME BY REFERENCE TO KEYTABLE IN FRONT OF THIS SECTION.

	LOCATE	NAME BY REFERENCE	CE TO KEYTABLE IN I	FRONT OF THIS SECTION.					(126-A)
	G I	RANTOR				DATE OF	F RECEPTION	1. воок	
	SURNAME	GIVEN NAMES A TO K	GIVEN NAMES L TO Z	GRANTEE	1. NO. OF INSTRUMENT 2. KIND OF INSTRUMENT	MONTH DA	AY HOUR PAR		DESCRIPTION OF LANDS
	SORTAME		L TO Z				0,0		
,	KRA EMER	Gisela Edward		Gerald G. Baumgardt, etux	380312	1972		367	
	With Figure	Edward		derain - Danngardo, etux	W.Deed 380313	Mar. 2	22 3:55 PM	559 - 367	E Lot 2 Blk 18 Village of Spring Green, etc.
	KRAEMER .	,	Margaret L.	Gerald G. Baumgardt, etal	Q.O.Deed		22 3:55 PI		E's Lot 2 Blk 18, Village of Spring Green, etc.
,			Lucille	•	380472	1972		266	Pt: Wanwarea Sec. 9; Pt: Swarea Sec. 9; Waseanwa Sec.
	KRAEMER -		Vincent	Bank of Spring Green	Mortgage 380830	Apr. 1972	4 1:50 PM	343 368	10;Pt: WENE SWA Sec. 10; Pt: NW SWA Sec. 10,T9N,RLE, Lot 11 & Pt: Lot 12 Blk. 3, W. T. Kelsey's etc.
	CRAMER		Lucille	Kenneth Cramer	Q.C.Deed	Apr.   26	6   11:4d A	230	Add. Vil. Prairie du Sac.
and the second second section of the second second section of the second section secti					380831	1972		266	Lot 11 & Pt: Lot 12, Blk. 3, W. T. Kelsey's
	CRAMER	Kenne th	Sharon L.	Bank of Prairie du Sac	Mortgage		6   11:44 А		Addition Vil. Prairie du Sac.
	KRAEMER			Steve <sup>n</sup> . DeLong, etux	380983 W.Deed	1972 May 3	12:10 PM	368 338	Pt: SW4 NE4 Sec. 23, T12N R3E.
The State on Transport State and State and State of the State of the State of the State of St	A CONTRACTOR OF THE PARTY OF TH		Sondra M.		381281	1972		267	Lot 91 Westbrook Vil of Plain; Also E cor of Out Lot 1
11 10 10 10 10 10 10 10 10 10 10 10 10 1	KRAEMER		Thomas G. Sharon L.	Bank of Spring Green	Mortgage	May 16	6. 8:30 AM	368	117 ft x 57.72 ft x 104.43 ft. Westbrook Vil Plain
	KRAEMER		Wendell T.	General Telephone Company of Wisconsin	381492 Easement	1972 May_ 2	26 8:30 A1		Pt: WWEL & NWASEL Sec. 23, TI2N, R3E, Tn. Ironton.
AL STANDON MET (METALINIA A TRAIN TO ARTHUR THE STANDON OF THE TRAIN METALINE METALINE METALINE METALINE METALINE		JoEllen	and the second s		382493	1972	.0. 0. 0. 0.	268	
THE WAY THE CHARGE OF MANAGEMENT AND AND AND AND AND AND AND AND AND AND	KRAEMER	Donald V. JoEllen	to a manufactural annual annual pro-	Bank of Spring Green	Mortgage		0 8:30 AM	71	Pt: Lot 7 Blk 11 Orig Flat Vil Spring Green
		Donald V.		Bank of Spring Green	382494	1972	0 8:30 AM	268	W 30 ft Lot 7 Blk 11 Orig Plat Vil Spring Green
		JoEllen M.			Mortgage 382609	1972	0 0.50 A	369	Pt: Lot 7 Blk 11 Orig Plat Vil of Sprring Green
COLUMN TO THE STATE OF THE STAT	and the second s	Donald V.		John E. Doyle	- Easement -	July 14	8:30 AM	654	t: Lot 7 Blk 11 Orig Plat Vil of Spring Green
•	KRAMER, Etal	Caroline Denman		Carl W. Regenberg, etal	383160	1972	8:30 AM		Lot 19 First Add Regenberg Sub. beingPt: NW. NE
And a second second second second second second second second second second second second second second second	Michrient, Eloat	JoEllen M.			Pt.Release 383361	1972	יות טכייט	269	Sec.1, T9N R6E Vil Prairie du Sac.Vol.261 Mtgs P.115 W 30 ft Lot 7, Blk. 11, Original Plat Vil. Spring
	KRAEMER	Donald V.		Bank of Spring Green	_Mortgage	Aug. 17	8:30 AM		Green; Pt: Lot 7, Blk. 11 Orign. Plat Vil.Spring Green
	VD A DMDD		Lucille Vincent	Bank of Spring Green	383363 Mortgage	1972   Aug. 1	.7 8:30 AM	269 358	Pt: SWANEA; Also WaneaseA; NWASEA; SEASEA; and SWASEA Sec. 15, TON, RUE.
The an application of the second state of the	KRAEMER	Barbará A.	vincent	bank of ppring dreen	II .	1972		_269	5 WAE 2 De C. 175 17N54D6
	KRAMER	Gary. L.		The Baraboo National Bank	Mortgage	Aug. 1	7 10:35 AM	370	Pt: SE' Sec.34, Tl2N R6E
					384173_	1972	22.00	270	Lot 8 and Lot 9, Pleasant Acres Addition to the
I MINISTRATO AND MAN THE STATE OF THE STATE	KRAEMER	Francis	Mary Jane	Bank of Spring Green	Mortgage		20 11:00 A		Village of Spring Green. Volume 261 of Mortgages on page 145.Lot 13 First Add
•		Caroline Denman		Carl W. Regenberg, etal	Pt.Release		16 1:30 PM		Regenberg Sub.being Pt: NW4 NE Sec. 1, T9N R6E
THE PARTY WHEN THE A SECURE PROPERTY AND A CONTRACT OF THE PARTY AND A SECURE AS A SECURE	, , , , , , , , , , , , , , , , , , , ,	t a management of the control of	T W		384921	1972		371	TO THE PROPERTY OF THE PROPERT
And the state of t	CRAMER	The second secon	Lucille M.	Theodore Huerth	Pt.Rel.Lien 385442	0ct. 1 1972	19 1 <b>:1</b> 5 P	720 <u> </u>	NW 2 acres NW NW NW Sec. 13, TON ROE Th. Pr. du Sac Lot 10 and Sw of Lot 11, Baker's Addition to
	KRAEMER	,	Ruth M.	Shawn Riley, etux	W. Deed		3 10:45 A		Village of Spring Green.
The second secon		Caroline			385567	1972		271	Volume 261 of Mortgages on page 145. Lot 17, First
	KRAMER, Etal	Denman -		Carl W. Regenberg, etal	Pt.Release		6   3:30 PM	11	Add Regenberg Sub. being Pt: NW NE Sec. 1, T9N R6E
	KRAEMER	Francis	Mary Jane	Bank of Spring Green	-385744 Mortgage	1972 Nov. 2	8 8:30 AM	-272 171	Lot 8 & Lot 9 Pleasant Acres Add Vil of Spring Green
ramana ramana aran aran aran aran aran a		riancis	J. 2. 3	Fair of opting of our	385766	1972		372	Plain)
ing the second of the second o	KRAEMER, Estate			Sylvester Kraemer	Cert.Term.	Nov. 2	8   9:20 AM	453 272	Pt: NE' NW Sec.8, T9N RLE (Assessor's Lot 17 Vil.
	KRAEMER	Albert G.	(Matilda) Mathilda	Floyd L. Kraemer	386032 Satn.	1972   Dec. 11	1 8:30 AM		Volume 248 of Mortgages on page 81.
	numbrinite,	. WIDELO G.	12 OILLUA	rioyd D. Kraemer	386033_	1972		372	1 1 1 1 1 1 1 1 1 1 1 1 1 1 1 1 1 1 1
the second of th	KRAEMER	Floyd L.		Roger A. Alt, etux	W. Deed 386870 Real Estate Sec. gmt.	Dec.	11 8:30 A		Pt: NEANE Sec. 13, T8N, R3E.
	KRAEMER	John A.	Mary	Bank of Spring Green	Real Estate	1973	29 8:30 AI	273 231	Lots 3 & 4, Lady Bird Sub-division, Village of Spring Green, being Pt: NE NW Sec. 18-8-4
	- INGELIAL	OOM 124	<u>y</u>	Dank Of Spring Steen	386988	1973	19 0: 0 P	373	Lots 3 & 4 Lady Bird Sub-division, Village of
with make a superior and the superior an	KRAEMER	John A.	Mary	Marion M. Cummings	Land Contrac	Feb.	5 8:30 A1		Spring Green being Pt: NE W Sec. 18-8-4.
	KRAEMER		Lucille	Bank of Spring Green	387293	1973	( 0, 20 4)	273	White Sec. 9 S of Honey Creek; Pt: Swhite Sec. 9:
A comment of an hour property and after the processing of the processing of the second process of the second p	VUNDAFIK	To Fillon M	Vincent	Daik of Spring dreen	_Mortgage	Feb. 2	6 8:30 AM		Wisselawia Sec. 10; Pt: Wisnelaswa Sec. 10-9-4, etc. Pt: Lot 7, blk. 11, Orign. Plat Vil. SpringGreen.
The same of the sa	KRAEMER	JoEllen M. Donald V.		Bank of Spring Green	Mortgage	Feb. 2	6   8:30 AM	-273 505	Pt: Lot 7, Blk. 11, orig. Plat, Vil Spring Green
	KRAMER.		Myrtle M. Otto J.	Towns A Dodlin other	387412 W. Dee d	1973 Mar. 2	9:20 A	374	Rt: Lot 3, Blk. 4, City Baraboo form Vil. Adams,
received the second second	•			James A. Redlin, etux	387838	1973 Mar. 28	9:20 A	374	
	KRAEMER	John A.	Mary	David G. Sailing, etux	W. Dee d	Mar. 28	8:30 AM		Pt: Lot 4, Ladybird Sub., Vil Spring Green.
	KRAEMER	Francis Alber	t. Many Jana	Alvin W. Anderson, etux	388500 W. Deed	1973 May	2 8:30 AM	375 250	W Lot 2, Block 18, Original Plat, Vil. Spring Green.
	ena ng gast AldAN	Caroline			388704	1973		275	Vol.261 Mtg.P.145, Lot 16-1st Add. Regenberg Sub. Being
	KRAMER, Etal	Denman		Carl W.Regenberg, etal	Pt.Release	May 1	1   1:10 PM	118	Pt:NwanEaSec.1, T9N, R6E, Vil. Prairie du Sac.
	KRAEMER	,	Sharon Wendell	The Federal Land Bank of Saint Paul	388968 Mortgage	1973 May 2	3 2:40 F	275 M 315	Shwanea; Swanea, all Sec. 11; Pt: Wanea, Nasea Sec. 23, all Tien, Rise
	MINITE	Barbara A.	METIGETT		390010	1973	1.	376	
	KRAMER	Gary L.		John W. Ayres, etux	W. Deed		6   3:15   P	y 565	Pt: SE <sup>1</sup> Sec. 34, Tl2N, R6E
	777) A 3 47747)	Tabe T		Bank of Wisconsin Dells	391768 Mortgage	1973 Oct.	5 8:30 A	278 187	Pt: $NE_{\overline{u}}^{1}SW_{\overline{u}}^{1}$ Sec. 7, T13N, R6E
	KRAMER	John E.	· · · · · · · · · · · · · · · · · · ·	Bank of Wisconsin Dells,	Mortgage 393097 Affidavit	1973	7 0. 30 M	1	Volume 233 of Mortgages on page 681.
المناسب الماسية والماسا الماسية	KREMER	John		form. Farmers & Merchants	State Bank	Dec. 2	0 2:00 P	633	Lot 8, Hiawatha at the Dells Sub., Lake Delton. Lot 80 Homey Creek Circle Westbrook Sub.,
		D D	Timin O	Dudolph I Vycomov	393218 L. Contr.	1974	2 12:05 P	380	Village of Plain
, a see a see a see a see a see a see a see a see a see a s	KRAEMER,	David R.	Linda C.	Rudolph L. Kraemer	393881	Jan. 1974	د اید، ۱	280	VIIIage of Train
	KRAEMER	Francis	Mary Jane	Bank of Spring Green	393881 Cons.R.E. Sec. Agmt.	Feb	26 8:40 A	209 380	Lots 8 & 9 Pleasant Acres Add. Vil. Spring Green.
		7.1. 7		Talan El Varanca abase	393954	1974	1 8.20 1		Pt: $NE_{u}^{1}SW_{u}^{1}$ Sec. 7, Tl3N, R6E
, is an a constant that we will be a constant of the constant	KRAMER	John E.		John E. Kramer, etux	W. Deed 394728	Mar. ]	l  8:30   AI	595 381	To HEHDMH DEC. 19 TTOM TOE
	KRAEMER	David R.	Linda	Rudolph L. Kraemer	W. Deed	Apr.	16 8:30		Lot 80 Westbrook Sub., Vil. Plain.
	Term A Tria from		m. n. n. n.		394729	1974		281	2
	KRAEMER Gdn		Rudolph L	Bank of Spring Green	Mortgage 395706	Apr. 1974	16 8:30	MM 63 ∭ 382	Lot 80 Honey Creek Circle Westbrook Sub. Vil. Plain.
	KRAEMER, INCOMP. By	en. Clara:M	lae	LaVerne T. Gher, etux	Gdn. Deed	June 3	3  11:14 AI	512	Assessor's Lot 156 Assessor's Plat City Reedsburg
······································					395952	1974		383	
and the state of t	CRAMER	y they designed as enther the common task the the stategy of t	Maud E.	Lucille M. Archer	Pr.Atty396641	June   1 1974	14 2:50 P	4 46 383_	Power of Attorney - See Record.  SE <sup>1</sup> <sub>4</sub> NE <sup>1</sup> <sub>4</sub> Sec.5,TlON,R5E;
	KRAMER	,	Lillian M.	Don R. Kramer	Q.C.Deed	July	22 9:40 A	II 503 M 509	NET SET Sec. 5. TION. R5E.
	,				396657_ Per.Rep.Dec	1974	00 2 27 -	383	Lot 6 and Pt: Lot 5 Block 3, Wallace's Addition
	KRAMER, Est. by Per.	Rep. Anna		Ralph B. Krainik, etal	Per.Rep.Dee	D ORTA	22 3:07 P	282	to the City Baraboo.
	KRAEMER	Francis	Mary Jane	Francis G. Thomson, etux		July 30	0 8:30 A	383 604	Lot 9 Pleasant Acres Add. to Vil. Spring Green
to the control of the		- transferring particular states after 2 miles to are 19 2 19 miles are state (	a magazi da de maria de esta de composições de maria de m	Committee Committee of Exercise the Let elementation and destroyed and the Committee of the	398554	1974		385	
v valganden van de komponier van de komp	CRAMER, Est. by Pe	r.Rep.	Maud E.	George R. Burgess, Jr., e t	px Per.Rep.	Nov.	12 10:45 A	491_	Land in Peck's Add. City Baraboo - See Record.
lj.			•		I c. trans			!	

DO LOCATE NAME BY REFERENCE TO KEYTABLE IN FRONT OF THIS SECTION.

	( 120 <b>-</b> B )	LOCATE WAILE DI	THE EXERCISE TO KETT	ABLE IN FRONT OF THIS SECTION.							
	FAULTLESS RECORD INDEX					1			. 1		H. C. MILLER CO., MILWAUKER - Y-88757
	G .	RANTOR		GRANTEE	1. NO. OF INSTRUMENT	# 1	OF RE	CEPTION	II	1. BOOK	DESCRIPTION OF LANDS
	SURNAME	GIVEN NAMES A TO K	GIVEN NAMES L TO Z		2. KIND OF INSTRUMENT	MONTH	DAY	HOUR	PART OF DAY	2. PAGE	
						-					
	VD 4 D MDD	Eileen M.		General Telephone Company	_398622	1974			- 1	385 553	
	KRAEMER	James A.		of Wisconsin	Easement		18	8:30	AM		Pt. Swane, Sec. 3-9-5, Town of Troy.
	KRAMER, etal	Denman		Carl W. Regenberg d/b/a Town & Country Builders	398872	1974	1.	9 - 20	. 36	285 242	Wolling 261 of Mantagage on name 71.5
	munitary coal	DCIMICAL		lown & country bullders	Satn.	Dec.	4	8:30	AM		Volume 261 of Mortgages on page 145.
-	TATO A TIMETINO	Donald F.	Mary R.	Kickapoo Oil Company, Inc.	399721 W. Deed	1975	77	3:45	TOM	_ 386 _ 696	Di amianti di Giornia Din Dia Malanti di Giornia
٠,	KRAEMER	Donard F.	. Mary K.	Rickapoo off company, inc.	H			3:47	LM	287	Pt: $NE_{+}^{1}NW_{+}^{1}$ Sec. 7, T8N, R4E. Pt: $NE_{+}^{1}NW_{+}^{1}$ Sec. 7-8-4
-	YET) A FIN CEID	El anomas		Village of Plain	399864 Affidavit	197	ا باد	11:0	المر	_387   49	Affidavit - See Record.
	KRAEMER	Florence	Lucy	VILLAGE OF FLAIM	400866	197	5			287	Allidavic - See Record.
	KRAEMER		Leo	Jan E. Kraemer, etux	Satn.	May		11:0	7 AM	163	Volume 258 of Mortgages on page 459
	RIGHERIEN .	Colleen A.	1.100	0411 111 111 444 111 111 111 111 111 111	400867	1975				287	Volume 1/0 of her ogages on page 1//
	KRAEMER	Jan E.		Bank of Spring Green	Mortgage	May	1	11:0	7 AM		Land in Nachreiner's Add. Vil. Plain, See Record
	RIVARMINE	oan n		Daini, or Spring, droom,	401555	1975				388	Pt: Lot 2 & 3 Blk. 14 Nachreiner's Add. Vil. Plain
	KRAEMER	Albert G.	Mathilda	Bernadine Meise, etal	W. Deed	June	16	8:30	AM	542	in $N_{2}^{1}N_{4}^{1}NW_{4}^{1}$ Sec. 8-9-4
		,			401922	197	5 I	I		389	¥3/
	KRAEMER	Albert G.	Mathilda	Charles H. Drew, etux	W. Deed	Jul	7 8	8:30	AM	42	Pt: Assessor's Lot 29 AVil. Plain in NW LNW Sec. 8-9-4
ŀ	1				402283	1975				389	
	KRAEMER, Etal	t in statement to the second at the transfer of the	Norman	Village of Plain	Esmt.	July \$	29 2	10:50	AM	437	Pt: $NW_{\downarrow}^{1}NE_{\downarrow}^{1}$ Sec. 8-9-4
					402285	197		, ]			Pt: Lots 11 & 12 Blk 4 W.T. Kelsey's Add. Prairie
$\longrightarrow$	CRAMER, Estate		Oris H.	Mildred A. Cramer	Fin. Jdg	11 - 1	<u>, 29</u>	11:45	AM -		du Sac & Cemetery Lot 30 Blk 11 Prairie du Sac
	:				_402982	1975				289	Pt: Lot 3, Assessor's Plat, City of Reedsburg, Pt: Lot 3,
	KRAEMER	Harold	Phyllis	The Reedsburg Bank		Sept.	8.  3	10:05	AM	258	Assessor's Plat, City Reedsburg, loc.in W Sec. 11-12-4.
	. TO A MITTED	Dam P	]	Paul H Daimeald atus	403231 Land Contr	1975 Sept.	22	3:05	DN		Lot 1 Cert. Surv. Map 276 located in SZSELNEL
	KRAMER	Don R.		Paul H. Reinwald, etux	404590	1	- 69	2.00	- 1	201	Sec. 5, TlON, R5E, Tn. Honey Creek
	KRAMER	Don R.		Edward J. Otis, etux	Land Contr	1975 Dec.	<sub>]4</sub>  -	3:26	PI	551	Pt: SaNasanne Sec. 5. TION. RSE. Th. Honey Creek
· · · ·	TUMPLET	Thom V.		Landra De Corb, Cour	405026	1975	- <u></u>		- 7	392	Pt: S\frac{1}{2}N\frac{1}{2}SE\frac{1}{4}NE\frac{1}{4} & Sec. 5, TlON, R5E, Tn. Honey Creek
	KRAEMER, Estate	Edward		Gisela Kraemer .	Cert. Term.		30	11:35	ΔМ		Pt: SW Sec. 5, T9N, R4E
• • •	Transmir, Egogog	Enward			H	11	27				
	KRAMER	Don R.		Joseph E. March, etux	, 405132 Land Cont.	1976 Jan.		4:28	РМ	392 2 <b>1</b> 5	N-N-SE-ANE-4, Sec. 5-10-5.
			-		405467	1976		460		100	Pt: $SW_{\frac{1}{4}}$ Sec. 23; $S_{\frac{1}{2}}^{\frac{1}{2}}NW_{\frac{1}{4}}^{\frac{1}{2}};NW_{\frac{1}{4}}^{\frac{1}{4}}; & S_{\frac{1}{2}}^{\frac{1}{2}}NE_{\frac{1}{4}}^{\frac{1}{4}}NW_{\frac{1}{4}}^{\frac{1}{4}} Sec. 23$
	KRAEMER	Harold J.	Phyllis J.	Ronald R. Kalepp, etux		1976 Jan.	26 la	3:14	Piv	252	TI2N, R3E
	ALLON MILLION	TREE OTHER OF				1976	[ ]·	J: '		100	
	KRAEMER	Frederick	Margaret	Gisela Kraemer	Q.C.Deed	Feb.	12 /	8:30	AM	657	Pt. SELSWa, Sec. 5-9-4, Village of Plain.
•					406453	1976			H	101	
	KRAEMER	Francis	Mary Jane	Frank W. Metcalf, etux	W. Deed	Apr.	2 8	8:30	AM	748	Lot 8 Pleasant Acres Add. to Vil. Spring Green
, 1			1		407089	197	6			102	
*	KRAEMER		Rudolph L.	Edmund F. Bettinger, etux		May	4 8	8:30	AM	688	Lot 80 Westbrook Sub., Vil. Plain
į				•	407450	1976				103	Pt: $NE_{\frac{1}{4}}^{1}NW_{\frac{1}{4}}^{1}$ Sec. 8, T9N, R4E, also known as Assessor's Lot 17 Vil. Plain
;	KRAEMER		Sylvester	Albert Reisinger, etw	W. Deed	May		10:5	MA C	271	Assessor's Lot 17 Vil. Plain
			· · ·		407563	197	6.1	0.50		103	
	KRAMER, Est. by Per	Rep. Ida N	<b>[•</b>	Delores E. Christian	Per Rep.Dee	11		3:50	PM	·	Lot 12 Blk. 1 H.H.Potter's Add. Vil. now City Baracoo
	cn as cm	T3 T	.	7 Commo Tombrios otur	407657	1976 May	ا هم	8:30	ΛM	103	Lot 5 Raven Add. Lake RedstoneSub.
٠ ا	CRAMER	F. Jean		Z.George Zephries, etux	W. Deed 408937	1976	20 10	0:30	AM	105	Loc 3 haven Add. bake Redscollebub.
	KRAEMER ·	Francis	Mary Jane	Bank of Spring Green	Assign Mtg.	July	27	8:30	AM	W 1001	Reel 102 Image 53
		Debra M.			409093_	1976			- 1	105	
	CRAMER	James T.		Bank of Prairie du Sac	Mortgage	Aug.	3	10:0	AM C		Pt: $NE_{L}^{1}NE_{L}^{1}$ Sec. 17-9-6
					412177	197	7			110	Lot 22 and Pt: Lots 21 and 23 Blk. 2 Jacob's
	KRAMER, Etal	Denman		Terry J. Maschman, etal	Land Contr.	. Jan	<u>.3 8</u>	8:30	AM		Sub. and replat of Vil. Prairie du Sac, etc.
			Marlys		413182	1977				112	Lot 10 and Pt: Lot 9 Blk. 4 Orig. Plat Vil.
	CRAMER		Leslie	Bank of Prairie du Bac	C.R.E.S.Agt 414262		2	8:30	ΑM	71	Prairie du Sac
	750477777777777	473 and C		Wothilds Vy-sway	Cert. Term.	1977 Apr.	27 8	8.30	ΔМ	113 829	Leonard J. Berg Mtg. Volume 192 of Mortgages on page 172
	.KRAEMER, Est.	Albert G.		Mathilda Kraemer	414278	1977	21	3.30	AM	- 1	Lot 2 Blk 1 Orig. Plat Vil. Plain
l'	KRAEMER	Harold J.	Phyllis J.	Township of Ironton	W. Deed	Apr.	28	9:30	AM	113 848	Cert. Surv. 533 Volume 3 Page 533
					414279	1977				113	
	KRAEMER, Etal	Harold J.	Phyllis J.	Township of Ironton, etal	Well Agmt.	Apr.	28	9:30	. 11		Well Agreement - See Record
' '			· · ·		415236	1977				115	One-half int. in:Pt: $S_{2}^{1}SW_{4}^{1}SE_{4}^{1}$ Sec. 5, T9N, R4E
·	KRAEMER	Alphons		Charles Wichmann, etux			3 1	2:45	PM	115 368	Village of Plain
		JoEllen M.			415254	1977				115	
	KRAEMER	Donald V.		Bank of Spring Green	Mortgage	June	6	8:30	ΑM	398	Pt: Lot 7 Blk 11 Orig. Plat Vil. Spring Green, etc.
	,	JoEllen M.	İ	_	415255	1977				115	
).	KRAEMER	Donald V.		Bank of Spring Green	Mortgage	June	.6	8:30	АМ ∥	400	Pt: NE <sup>1</sup> <sub>4</sub> SW <sup>1</sup> <sub>4</sub> Sec. 7, T8N, R4E, Vil. Spring Green
.	7270 4 770			Production Credit	415904	1977		_		116	Słnwinei, swinei, sec. 11; winei, nłsei,
.	KRAEMER		Wendell	Association of Baraboo	Mortgage	J <u>un</u> e	28	3:05	PM	447	Sec. 23; all 12-3.
	KID V ENVEND		Linda Liegh Martin Robert	Franklin Plain Corporatio	415915 n <b>N.</b> Deed	1977	20	8-20		116 464	Tat 08 Wasthman Gab Will Diete
	KRAEMER	- y 94 +4 ; s 4 A4	martin kobert	1		June	<b>4</b>	U: 30	ΑM	`	Lot 98 Westbrook Sub. Vil. Plain
	KRAEMER	Dorothy	Teon T	The Federal Land Bank of Saint Paul	416358	1977	ופר	2:24	DIA.	117 175	Pt, SZNET, EZSWT, WZSET, NETSET, Sec. 14;
$\vdash$	and and Mill	TOT OUTA	Leon J. Linda Leigh	OI Daint Laur	Mortgage 418005	1977	10	£ . £4	TIM	770	1111411149 NCC+ CJ9 CHI 7-7+
	KRAEMER		Martin Robert	Bank of Spring Green	Mortgage	Sep.	20	8:30	AM		Lot 58 Westbrook Sub. Vil. Plain
			1	Baraboo Federal Savings	418144	1977		,	l	119	Pt: Lots 1,2,3,4,5, and all Lots 6 & 7 Block 9
	KRAEMER		Sharon L.	and Loan Association	Mortgage	Sep.	26	11:5d	AM	865	Orig. Plat Vil. Rock Springs
					419260	1977			l II	121	(
	KRAEMER, Etal	Alfred H.	Norman	Farmers & Citizens Bank	Mortgage	H . I		10:40	. 11	1	Pt: SW4SW4 Sec. 1, T9N, R6E, Vil. Sauk City, etc.
.	**************************************				419567	1977 Nov.		70.00		<u>122</u> 9	Vol
	KRAEMER		Mathilda	Leonard J. Berg, etux	Satn.		22	10:20	AM		Volume 192 of Mortgages on page 172
le I	KRA EMED 13 - 4	October 7		The second second	419874	1977		ا میر		122 469	Pt: Assessor's Lot 238 City Reedsburg.SE <sup>1</sup> / <sub>4</sub> NW <sup>1</sup> / <sub>4</sub>
	KRAEMER, Est.	Carl E.		Inez Kraemer	rd. Sum.Set 419885	Dec. 1977	<del>/ </del> 2	2:18	_PM	122	Sec. 36-12-4. Land Contr. 360 Page 689  SW4NW4 Sec. 27, & E2NE4 Sec. 28, TION, R3E
	KRAEMER, Etal		William J.	Bank of Spring Green	Mortgage	Dec.	8 1	8:30	$_{ m AM}$		Pt: $NW_{+}^{1}SW_{+}^{1}$ Sec. 27 & $NE_{+}^{1}SE_{+}^{1}$ Sec. 28, T10N R3E, etc.
) ·	•	•			419930	1977				122	
	KRAEMER		Slyvester	Allan Kraemer, etux	W.Deed		12	1:35	$_{\mathrm{PM}}$	547	NWHNEH; SENEH; EZNEHSEH, Sec. 15-9-4 w/exceptions.
			İ	-	421161	1978			- 11	124	$S_2^{\perp}NW_{\downarrow}^{\perp}NE_{\downarrow}^{\perp}$ , $SW_{\downarrow}^{\perp}NE_{\downarrow}^{\perp}$ Sec. 11 and Pt: $W_2^{\perp}NE_{\downarrow}^{\perp}$ , $N_2^{\perp}SE_{\downarrow}^{\perp}$
.	KRAEMER		Wendell	Sharon Kraemer	Mortgage	Feb.	15	3:40	PM		Sec. 23, Tl2N, R3E
	7/10 A Y19 (1777)			Man 2-17 77		1978	00	g. 50	A3.	124 610	$S_{2}^{\frac{1}{2}}NW_{4}^{\frac{1}{4}}NE_{4}^{\frac{1}{4}}$ , $SW_{4}^{\frac{1}{4}}NE_{4}^{\frac{1}{4}}$ Sec. 11; and $W_{2}^{\frac{1}{2}}NE_{4}^{\frac{1}{4}}$ w/except.
	KRAEMER		Sharon	Wendell Kraemer	Q.C.Deed 422290	reb.    1978		8:30		126	$N_{\overline{2}}^{1}SE_{\overline{4}}^{1}Sec.$ 23, Tl2N, R3E Pt: $N_{\overline{2}}^{1}NE_{\overline{4}}^{1}$ ; Pt: $SE_{\overline{4}}^{1}NN_{\overline{4}}^{1}Sec.$ 26, Tl2N, R4E & Pt: $NE_{\overline{4}}^{1}$
	KRAEMER	Inez		Edward A. Brooks, etux	W. Deed	Apr.		11:20	- 11		NE <sub>11</sub> Sec. 26, Tl2N, R4E, etc.
					423172	1978					$E_{2}^{\perp}NE_{4}^{\perp}$ & Pt: $NE_{4}^{\perp}SE_{4}^{\perp}$ Sec.27, TION, R3E and
	KRAEMER, Etal	<b>v</b>	illiam J.	dward Kraemer & Sons, Inc.	Min. Lease	May	12	8:30	AM	127 633	$S_{2}^{\frac{1}{2}NW_{4}^{\frac{1}{4}}}$ & $NE_{4}^{\frac{1}{4}SW_{4}^{\frac{1}{4}}}$ Sec. 27, Tlon, R3E
			· · ·	Formons & Citizens Devis	425221	1978		· · · · · · · · · · · · · · · · · · ·	İ	130	
	KRAEMER, Etal	Alfred H.	Norman	Farmers & Citizens Bank	Mortgage	Aug.	2 8	8:30	AM	774	Pt: $SW_{\frac{1}{4}}^{\frac{1}{2}}SW_{\frac{1}{4}}^{\frac{1}{2}}$ Sec. 1, T9N, R6E, Vil. Sauk City
L			1	Į .	1	jj l			ĮĮ.		H

- P	LOCATE	NAME	BY	REFERENCE	TO	KEYTABLE II	N	FRONT	OF	THIS	SECTION.

	CDANTOD					0	RECEPTIO	100		
SURNAME	GRANTOR  GIVEN NAMES A TO K	GIVEN NAMES	GRANTEE	1. NO. OF INSTRUMENT 2. KIND OF INSTRUMENT	DATE MONTH	DAY	HOUR	PART OF DAY	1. BOOK 2. PAGE	DESCRIPTION OF LANDS
SURNAME	A TO K	L TO Z						OF DAY		
KRA EMER	Douglas A.	Stephanie J.	Bank of Spring Green	425441 Mortgage	1970 Aug.	9	8:30	AM	131 153	Assessor's Lot 8 Assessor's Plat Vil. Plain
RAEMER	Colleen A. Jan E.	The set of the second of the continuous and these are parenteed too.	Bank of Spring Green	425912 Mortgage	1978		8:30	' ' '	131	Lot 1 Cert. Surv. 757 in Vol. 3 Page 757 in NW Sec. 11, T9N, R4E, Tn. Troy
W ANT A A A A A A A A A A A A A A A A A A	Colleen A.			425913	1978	1			131	
RAEMER	Jan E.		Bank of Spring Green General Telephone	Mortgage 426367	Aug. 1978		8:30	AM	820 132	Pt: Lot 6 Blk 13 Nachreiner's Add. Vil. Plain
RAEMER		Wendell Lucille	Company of Wisconsin	Esmt.	Sep 1978	. 1	3:40	PM	576 134	Pt: Wantana Sec. 23, T12N, R3E
RAEMER, etal		Vincent	Wis. Dept. Agriculture, et Trade & Consumer. Protection	n/ Agmt.	Nov.	1	8:30	AM	227	WZNWINEL, Sec. 9; pt. SWINEL, Sec. 9; WZSELNWL, Sec. 10; pt. WZNELSWL, Sec. 10-9-4 etc.
TRAEMER	Cecelia Edwin J.		Mary Jane Maher	427866 Q.C.Deed	1978 Nov.	16_	8:30	AM		Pt: NELSWL Sec. 7, T8N, RLE, Vil. Spring Green
RAEMER	Colleen A. Jan E.		Lucy Gruber	428301 W. Deed	1978 Dec.	5	2:00	PM	135 682	Lot 6 Blk 13 Nachreiner's Add. Vil. Plain
RAEMER, Etal	Dorothy	Leon	State of Wisconsin Depart- ment of Agri. Trade, etc., et	428458	1978	12	8:30		135 928	$E_{2}^{1}SW_{L}^{1}$ , $W_{2}^{1}SE_{L}^{1}$ , $NE_{L}^{1}SE_{L}^{1}$ , $S_{2}^{1}NE_{L}^{1}$ pt. Sec. 14, T9N, R4E
,	A A A A A A A A A A A A A A A A A A A		·	429964	1979		· .		138	
CRAEMER	John A.	Mary	David G. Sailing, etux	W. Deed 430070	Mar 1979	l	ŀ	1	138	Pt: Lots 3 & 4 Lady Bird Sub. Vil. Spring Green Pt: S\(\frac{1}{2}\S\Vec{1}\) Sec. 5, T9N, R4E(Assessor's Lot 8 Assessor's Plat Vil. Plain)
RAEMER	Douglas A.	Stephanie J.	Bank of Spring Green	C.R.E.S.Agt. 430141	Mar. 1979	9	8:30	AM	531 138	Assessor's Plat Vil. Plain)
CRAEMER , Etal		Norman	Ihor A. Galarnyk	W. Deed	Mar.		2:50	PM	625	Pt: NW\(\frac{1}{4}\)NE\(\frac{1}{4}\) Sec. 8-9-4 Vil. Plain  Lot 1 Certified Survey No. 276 loc. S\(\frac{1}{2}\)SE\(\frac{1}{4}\)NE\(\frac{1}{4}\),
KRAMER, etal	Don R.		Paul H. Reinwald, etux	430704 W.Deed	1979 Apr.		4:25	PM.	139 461	Sec. 5-10-5 Town Honey Creek.
CRAMER	John E.	Marietta	Scott L. Nelson, etux	431305 W.Deed	1979 May	7	9:30	AM	140 391	Pt. $NE_{u}^{1}SW_{u}^{1}$ , Sec. 7-13-6.
		Linda Leigh	,	431330	1979				140	, , , , , , , , , , , , , , , , , , ,
CRAEMER	JoEllen M.	Martin_Kobert	Bank of Spring Green Golden,	Mortgage 431647	May 1979	-	8:30		429 140	Lot 58 Westbrook Sub. Vill. Plain.
RAEMER	Donald V.	-	Samuel and Rubinoff, Inc.	W.Deed 432358	May 1979		8:30	AM_	874 142	Pt. lot 7 Blk. 11 Orig. Plat Vill. Spring Green
KRAEMER	Florence	Linus	Bank of Spring Green	C.R.E.S.Ag 432399	t. Jun 1979	e 19	8:30	MA C	91 142	Pt. Lot 14 Assessor's Plat Vil. Plain Pt. S2SW4SE4 Sec. 5, T9N, R4E (a/k/a Assessor
KRAEMER	Douglas A.	Stephanie J.	Darrell James Kraemer	W. Deed	June	20	8:30	AM	148	Lot 8 Assessor's Plat Vil. Plain
KRAEMER	Darrell Jam	es	Bank of Spring Green	432400 Mortgage	1979 June	20	8:30	AM		Pt: S2SW4SE4 Sec. 5, T9N, R4E (a/k/a Assessor' Lot 8 Assessor's Plat Vil. Plain
CRAMER?	DonaR.		Edward J. Otis, etux	434142 W. Deed	1979 Sep	4	   11:2'	 7 AM	145 62	$S_{2}^{\frac{1}{2}N_{2}^{\frac{1}{2}}SE_{4}^{\frac{1}{2}}NE_{4}^{\frac{1}{2}}}$ Sec. 5, T10N, R5E, Tn. Honey Creek
CRAMER	Don R.	-		434419	1979	1	ļ ·		145	
		_	Richard E. Appleyard, etux The Federal Land Bank	435254	1979		8:30		146	$NE_{\frac{1}{4}}^{\frac{1}{4}}SE_{\frac{1}{4}}^{\frac{1}{4}}$ , Sec. 5, TlON, R5E. Pt. $S_{\frac{1}{2}}^{\frac{1}{2}}NE_{\frac{1}{4}}^{\frac{1}{4}};E_{\frac{1}{2}}^{\frac{1}{2}}SW_{\frac{1}{4}}^{\frac{1}{4}};W_{\frac{1}{2}}^{\frac{1}{2}}SE_{\frac{1}{4}}^{\frac{1}{4}}$ ; Sec. 14 and $NE_{\frac{1}{4}}^{\frac{1}{4}}NW_{\frac{1}{4}}^{\frac{1}{4}}$ Sec. 23, T9N, R4E.
KRAEMER	Dorothy	Leon J.	of Saint Paul	Mortgage 435639 W. Deed	1979	l .	10:0		147	
KRAMER	Don R.	-	Richard E. Appleyard, etw	W. Deed 437410	Nov. 1980	-	8:30	AM.	396 150	$NE_{\mu}^{1}SE_{\mu}^{1}$ Sec. 5, TlON, R5E
KRAEMER	Edwin J	Cecilia Marie	Harold G. Peck	Land Cont.	Feb.	25	8:30	AM.	392	Pt. $NW^{\frac{1}{4}}NE^{\frac{1}{4}}$ , Sec. 2, T8N, R3E.
KRAEMER	James		Robert Leidig	438726 FarmLease		13	8:30	AM.		Pt. SW4NW4, Sec. 3, T9N, R5E.
KRAEMER	Janice H.	Ri'chard M.	United States of America Farmers Home Administration	438913 n Mortgage	1980 May	23	11:20	AM	152 810	Lot 1 Cert. Survey No. 1057 rec. Vol. 4, page pt. NEWNEW, Sec. 13, T8N, R3E Vill. Spring Green
KRAEMER, Etal		Lucille Vincent	State of Wisconsin Depart- ment of Agri.Trade, etc, etc		1980		8:30		153 98	$W_{2}^{\frac{1}{2}}NW_{4}^{\frac{1}{4}}NE_{4}^{\frac{1}{4}}$ Sec. 9-9-4,etc.
and the contract cont	to a south comment of the control of	1.		440009	1980				154	
KREMER, Etal	JoEllen	Mary Ann F.	Clara A. Hutchinson, et al	W. Deed 440085	1980	Ф	2:15		154	Assessor's Lot 23 Vil. Plain
RAEMER	Donald V.		Bank of Spring Green	Mortgage 442114	1980	1	8:30	1 -	158	Pt. $NE_{ij}^{1}SW_{ij}^{1}$ Sec 7, T8N, R4E, Vil. Spring Green
KRAEMER	John L.		Robert J. Brummer, etux	Land Cont	. Nov	12	8:30	MA	63	Lot 10 & Pt. Lot 11 Blk 1 Vil. Spring Green
					<u> </u>	-				
									-	
* N + O three-manufactures and advances of the state of t										
		e e e e e e e e e e e e e e e e e e e								
to their publication and assume the state of									, man 2 2 mm	
						-				
alam karana munumanan karana karana karana karana karana karana karana karana karana karana karana karana kara							- Space condition disciplinates saw			
	and the control of th									
		<b> </b>					.,	·  - · · · · ·		
					<b> </b>			-		
		·								
		Access contactions there are administrative decisions the speciments and when a consequence and								
A									,	
			,							
						<del> </del>	1	-	l	
	İ	1		<b> </b>	1	1	1	1		AND AND ASSESSED OF THE PROPERTY OF THE PROPER



GENERAL INDEX-GRANTOR GRANTOR DATE OF RECEPTION 1. BOOK DESCRIPTION OF LANDS GRANTEE GIVEN NAMES GIVEN NAMES SURNAME KIND OF INSTRUMEN 2. PAGE HOUR а то к 352265 1966 KRAUSE Herman Mathilda Helen L. Wastlick  $W_{2}^{1}$  SW Sec. 18, T13N, R2E. 18 2,50 PM W.Deed oct. 353125 1966 .238 29 8:30 AM .377 Helen L. Wastlick Satn. Dec Volume 237 of Mortgages on page 381 KRAUSE. Mathilda Herman State of Misconsin 364020 (Department of Natural Rescurcesion 364838 Lots 11, 12 13, 14, 15, 16, 17, 18, 19, 20, 23, 24, Blk 5, Virgin Pine Sub. Town-of-Delton 1969 \_348 575 251 212 Feb. 1969 1:45 PM KRAUS Genevieve J Volume 238 of Mortgages on Page 381. Mathilda 10:00 Raymond Wastlick, etux Satn. Apr. KRAUSE Herman Lots 11, 12, 13, 14, 15, 16, 17, 18, 19,20, 23, 24, State of Wisconsin Department 366626 351 1969 Mrs. H.H. KRAUS Blk. 5, Virgin Pine Sub. Lake Delton, Sec. 31, T13NR6E. 18 of Natural Resources W. Deed 1:05 Aug. Genevieve J. General Telephone Company 359 372997 1970 183 259 of Wisconsin\_ Pt: NW4SW4 Sec. 17, T13N R6E Town of Delton. KRAUS Lillian M. Dec 1971 \_8:30| AM Easement 374210 17 11:0d 704 Volume 188 of Mortgages on page 592. Dexter Alfred Meske, etal Satn. Mar. KRAUSE Harold W. 375539 1971 Order Sum Assign 203 State 5 & 6 Blk 3 W.H. Jacob's Sub. City of Baraboo 8 4:20\_ KRAUSE, Estate Margaret A.\_ Frederick O. Krause 392749 ~197B 379 Nov. 29 10:40 AM Pt:  $SW_{\perp}^{\perp}NE_{\perp}^{\perp}$  Sec. 21, TllN, R5E. Thomas W. Armbruster, etuk L.Contract 316 KRAUSE Harold The LaVern R. Krause 392994 379 1973 Declaration of Trust - See Record. amily Estate(A Trust), etal Decl. Trust Dec. 13 3:25 506 LaVern R. KRAUSE 403954 290 1975 294 Volume 251 of Mortgages on page 434 Oct. 31 9:20 Mathilda Raymond R. Wastlick, etux Satn. KRAUSE Herman 77262 1975 FILED Alan L. Schultz, etal KRAUS Donald J. 8:30 AM Inventory-fixture-equip.-etc Fin. St. Nov. 19 100 405586 1976 424 Thomas W. Armbruster, etux W. Deed 2 11:35 AM KRAUSE Harold Feb. Pt:  $SW_{\overline{u}}^{1}NE_{\overline{u}}^{1}$  Sec. 21, TllN, R5E, Declaration of Krause Condominium: S2 Lots 5 & 6 406893 1976 Frederick O. Krause 11:50 Blk 3 W.H.Jacob's Sub. City Baraboo Decl. Cond. Frederick O Apr. KRAUSE Unit No. 2 Krause Condominium on  $S_2^1$  Lots 5 & 6 Blk 102 407102 1976 4 10:20 3 W.H. Jacob's Sub. City Baraboo, etc. W. Deed AM 706 KRAUSE Frederick Joanne Shanks TRUSTEES The LaVern R. Krause Family 407731 1976 103 Termination of Trust - See Record \_\_715\_ Estate (A Trust) Term.Trust 3:00 PM KRAUSE FAMILY ESTATE (A TRUST) LaVERN R., BY June 407733. 1976 103\_ \_Pt:\_NW1\_Sec.\_36,\_T12N,\_R6E The Baraboo National Bank Mortgage June 1\_ \_3:00|PM|\_718\_ KRAUSE Alice\_M. \_LaVern\_R.\_ .408016\_ 1976 104 ... LaVern R. Krause Family KRAUSE June 15 11:08 AM 164 LaVern R. Affidavit. Reel\_103, Image\_715. Estate\_(A\_Trust) 105 409065 1976 Land in Sec. 2-11-5, Village of North Freedom.

Lot 1 Cert. Surv. 486 Vol. 3 Page 486 being Pt:

NW 1 NW 2 E 1 NW 2 Sec. 17, T13N, R6E, Tn. Delton P.R.Deed 700 KRAUSE, bequestee, etal Fred A. Nehring, etux Aug. 197 2 11:50 AM Marcia\_ 412404 110 Jan. 14 11:00 AM KRAUS Lillian M. Michael E. Klainos, etux W. Deed 755 Lots 1,2,3,4,5,6,15 Block 3 W. H. Jacob's 417091 1977 Abr.Fin.Jdgt. Aug. 16 11:40 AM 315 Sub. City Baraboo Marcia Krause in Trust KRAUSE, Est. Frederick Otto 421146 1978 124 8:30 AM 396 124 Reel 114 Image 879 Satn. Feb. 15 KRAUSE, Etal Evelyn Raymond P. Glenn A. Getgen, etux Pt:  $NE_{\mu}^{1}SW_{\mu}^{1}$ ; Pt:  $NW_{\mu}^{1}SW_{\mu}^{1}$ ; Pt:  $SW_{\mu}^{1}SW_{\mu}^{1}$ ;  $SE_{\mu}^{1}SW_{\mu}^{1}$  Sec. 8 421399 1978 3:10 PM 823 Pt:  $NW_{\overline{u}}^{1}SE_{\overline{u}}^{1}$ ; Pt:  $SW_{\overline{u}}^{1}SE_{\overline{u}}^{1}$  Sec. 8, T8N, R4E, etc. W. Deed Feb. 27 KRAUSE, Etal Dorothy I, Dwight Marit, etux 425428 131 1978 Pt: SELNWL & NELNWL Sec. 36, Tl2N, R6E, City Baraboo The Baraboo National Bank 8 1:50 PM Mortgæg e 135 KRAUSE James P. Linda R. Aug 1978 134 427663 KRAUSE 8 2:10 PM Pt. NW4, Sec. 36-12-6 Q.C.Deed 577 Alice M. LaVern R. Krause Nov. . 134. \_427724. 1978 654 138 Reel 110 Image 756. TRAUS Satn. Lillian M. Michael E. Klainos, etux 10:15 AM Nov. 13. 430190 1979 707 Mar. 15 12:15 PM Pt:  $SW_{\perp}^{1}NW_{\perp}^{1}$  Sec. 15, Tl3N, R6E,, etc. Laura M. Johnson KRAUSE Thomas G. W.C.Deed J.A. Verthein 433464 1979 Joanne L. 6 10:05 AM Construction Co., Inc. Repur.Option Lot 10 Crestview Heights Vil. West Baraboo KRAUSE Aug. Algene A. 438290 1980 Joanne L. Apr. 15 1:50 PM Mortgage KRAUSE Lot 10 Replat of Crestview Heights Vil West Barabdo The Baraboo National Bank Algene A. . . . . . . . .

GRANTOR DATE OF RECEPTION 1. BOOK GIVEN NAMES L TO Z GRANTEE DESCRIPTION OF LANDS GIVEN NAMES SURNAME 2. PAGE MONTH HOUR А ТО К Part: NE4SW4 Sec. 1, TllN, R6E. 349012 KRUEGER, Estate Jennie 433 Paul Krueger 1994 Cert-Term. Mar. 15 3:05 PM Part: SW Corner NE4SW4 Sec. 1, TllN, R6E. 328 349104 1966 KRUEGER Harold R. Krueger 509 328 .Harold R. PM Affdt. Mar. 1:45 349105 1966 A life estate in: Part: SW Corner NE4SW4 Sec. 1, 510 328 Paul O. Harold Krueger KRUEGER, By Guardian 22 1:45 PM Gdn. Deed Mar. TIIN. R6E. 349106 1966 Dolores Part: SW Corner of NE SW Sec. 1, Tiln, RoE. Harold R. W.W. Deppe, etux 512 328 KRUEGER W.Deed Mar. 1:45 PM Mary L. 1966 349114 Richard Arthur Soiltest, Inc. 22 KRUEGER W.Deed Mar. 3:45 PM 517 E NW Sec. 22, T12N, R5E, Dolores E. 1966 349140 \_328 Part: SEANWA Sec. 35, Tl2N, R6E. KRUEGER Harold R. Robert W. Miller, etud -550 234 Mar. 1966 W.Deed. 24\_10:00\_AM Dolores E. 349146 First National Bank & KRUEGER Harold R. Part  $E_2^1$  SE $\frac{1}{4}$ NE $\frac{1}{4}$  Sec. 34, Tl2N, R6E. 24 11:30 AM Trust Company Mortgage Mar. \_176 Pt: NE' SE', Sec. 2, TllN R6E City of Baraboo 351606 1966 236 Mortgage Pt: SE NE Sec. 2 TllN R6E - Pt of Outlot 1 30\_ 4:35 PM \_605 Willis\_F. The <u>Paraboo National Bank</u> Aug. KRUEGER Betty J. 237 215 237 352043 1966 The Reedsburg Bank KRUEGER Elmer V. Mortgage 352530 3 10:55 AM Land in City of Reedsburg, Motts First Add. Oct. 1966 Lot 1 Ritz Comers Sub., Vil. West Baraboo, being Part NWANEA & SWANEA Sec. 34-12-6. Baraboo National Bank KRUEGER Verne L. 9 |8:20 AM ~573 Dorothy E. Mortgage  $Nov_{\bullet}$ 352617 333 1966 Victor Bates KRUEGER Edna 15 W.Deed 8:30 AM 474 Part\_Assessor's\_Lot\_60,\_City\_of\_Reedsburg.  $\mathtt{Nov}_{ullet}$ 1966 352761 Willis F. Neil Braun, etux 641 KRUEGER Betty J. 25 3:00 PM Parcel of land in Sec. 2, TllN, R6E City Baraboo. W.Deed Nov. .352848. 1966 .334 Walter F. 4:15-\_18 KRUEGER, Estate Cert.Term. Edna\_Krueger Dec. Pt: Assessor's Lot-60, City-of-Reedsburg. Baraboo Federal Savings ....353968. 1967 239 S 72 ft of Lot 8 & S 72 ft of W2 Lot 9, Blk 13, Moore & Drown's Add-to-the-City-of Baraboo.

Lots 12 & 13 Block 1 Hubbard's Add., Vil. Prairie du Sac KRUEGER Loan Association Mortgage 354046 1967 \_3:45 PM KRUEGER Arthur A. Mitzi M. Bank of Prairie du Sac Mortgage 20 8:10 AM Part NaNE Sec. 1-9-6. Mar. 382 1967 239 354047 Lots 12 & 13, Block 1, Hubbard's Addition, Village KRUEGER Mitzi M. Arthur A. Mortgage Twin City Forms, Inc. 384 Mar 20 8:10 AM Prairie du Sac (Being Part NENE Sec. 1-9-6) Geraldine M. 354072 1967 239 Part Lot 8 & 10; All Lot 9; Block 1, W.H. Jacob's KRUEGER Frederick A Baraboo National Bank 396 Sub.: Part NW SE Sec. 36 T12N R6E AllCity Baraboo 21 11:30 AM Mortgage Mar. Mary L. Richard Arthur 1967 336 354272 KRUEGER Louann Van Zelst 2:45 PM NEWNEW Sec. 21-Tl2N R5E; SWANW Sec. 22 Tl2N R5E W. Deed Apr. \_89 .354807... 1967 .240. KRUEGER Mortgage Gordon F. Sandra L. The Baraboo National Bank May. .2:45 PM - 248 No NE SW4; also Pt Wo NW4; all Sec. 7-T12N, R7E. 1967 .240.. 354808 NE SW: also Pt: Wa NWa; all Sec 7 Tl2N R7E. Part Block 12, Moore & Drown's Add., Vil. Baraboo. KRUEGER Gordon F Harry Jantz, Jr. etal Baraboo Federal Savings and Loan Association May 1967 Sandra L Mortgage 3549**5**11 Iva M. May 4:15 PM 390 Part SW4 SW4 Sec. 35, Tl2N, R6E; Alfred R. Mortgage KRUEGER 1967 Wanwa Sec. 29+11-5; Part SE Cor. SEANE Sec. 30-15; Part SENE 30-11-5; NENW SENW all 29-11-5; 355309 Emma 16 2:45 L.Cont. June PM 448 KROEGER Walter Kroeger, etux Charles 355310 1967 337 Emma Walter Kroeger, etux KROEGER 16 2:45 Agreemen June PM See Record Charles 450 241 355469 1967 KRUEGER Beryl (Mrs) Farmers State Bank Rock Springs Mtg. 29 9:50 AM 82 tBlk 3 Village of Rock Springs.
Part Block 3, Original Plat, City Baraboo. June 21<u>1</u> 355956 1967 Inc. Irene Volume 206 of Mortgages on Page 629. KROEGER, etal Humane Barn Equipment Co. Aug. 1967 9:15 Pt.Rel. Edmund <u>338</u> 355957 Edmund Humane Barn Equipment Co. Volume 296 of Deeds on Page 354. KROEGER, Etal 9:15 AM 362 Affdt. Aug. 1967 338 356194 Part SESE Sec. 18, Tl2N, R5E;, etd... Milton Krueger ~59**7** KRUEGER Louise W.Deed 21 8:30 AM Aug. Mary L. 1967 242 Part SW4 SE4 Sec. 23, T12N, R5E; NWNE 26-12-5 356540 Mortgage Richard A. Baraboo National Bank NWNW Sec. 22, T12N, R5E; KRUEGER 12 10:30 AM 266 Sept. Lots 1 & 2, Blk 6; Logs 9, 10, 11, 12, Blk. 7; 1967 Marna D. 242 356725 Mortgage KRUEGER Lester H. 25 9:00 Sept 451 Dells Manor, Unit One, Village of Lake Delton. AN Baraboo National Bank 1967 242 356776 Mortgage 27 |2;15 Arthur A. Sept. 474 Part NE SE Sec. 2, T9N, R6E; KRUEGER Mitzi M. Bank of Prairie du Sac Amy Arthur H. 1968 245 359137 The Reedsburg Bank KRUEGER 1:30 Apr. PM 28 Part Block 23, Original Plat, City Reedsburg. Mortgage 1968 3597.82 Dolores John I. Weldy W.Deed 360031 W.Deed KRUEGER, Etal Lot\_3, Blk\_2, Thomas\_Add\_to\_City\_of\_Baraboo\_ May\_ 17 | 1:10 PM \_479\_ 1968 June 343 3:15 PM 4 Dorothy Lawrence F. Luedtke, etux Part Lot 8, Block 40, City Baraboo, for. Adams. KRUEGER 1968 Pt: SW SW Sw Sec. 15-12-5. 362270 346 ert. of Ter Floyd\_Krueger\_ Oct. 8 1:20 PM \_433 Pt: Nz SE4 SE4 16-12-5 Town of Excelsion. KRUEGER, Estate Irene Martha 362529 1968 346 Robert H. Bymers, etux Fred A.by Atty in fact 22 8:30 AM 665 KRUEGER W.Deed Oct. Lot 3 Blk 5 Mott's First Add to City of Reedsburg 347 555 347 .363204. 1968 4 8:30 AM Robert John Haidl, etux N. Deed' ... 363242 Pt: SW4. SW4; Sec. 15, T12No R5E all popular on Floyd KRUEGER Dec. 1968 Myrtle G. Village of West Baraboo Q.C.Deed Pt: NW NE Sec. 34, Tl2N\_R6E. 6 2:25 PM 572 Dec. Paul F. KRUEGER, Etal 249 455 363270 1968 Rock Springs Farmers State Bank, Mortgage 10 | 8:50 AM Part Block 3, Village of Rock Springs. Dec. KRUEGER Mrs. Beryl .968 347 363273 597 SWASE Part SELSEL Sec. BO, Tl2N, RLE; 10 | 1:10 PM F.Jdt. Dec. KRUEGER, Estate Amelia Henry Krueger 1968 249 363440 The Federal Land Bank of 571 Pt: St SEt, Sec. 30, Tien Rie. 26 Henry A. 3:15 PM Mortgage Dec. Lots # 3 & 4 in Blk 1 of Fage's Sub of Lots 5.6.7 1969 349 364414... W.Deed 365721 Esther KRUEGER Hollis E. Zink\_ Mar. 1969 26 8:30 AM & 8 Blk 1 Orig Village of Fern Dell, Town of Delton Harold R. First National Bank & Trust ~188*.* June 19 | 2:20 PM Part E SE NE Sec. 34, Tl2N, R6E; KRUEGER Dolores E. Mortgage Company of Baraboo. 1969 351 Lots 3,4,5,6,7,8,9,10,11,12, Block 3, Village of 366464 (Mrs) 5 4:00 PM 590 Ralph F. Holt, etux W.Deed Aug. Rock Springs.\_ KRUEGER Beryl Mary L. 367871 NW NW 22-12-5. 1969 254 111 353 675 KRUEGER Pt. SW/SE4 Sec. 23 T12N R5E & Pt: NW4 NE4 26-12-5 Richard A. The\_Baraboo\_National\_Bank Mortgage 368210 13 10:35 AM Nov. Rubina KRUEGER Dec. 11 8:30 AM William Gen. Telephone Co. of Wis. Esmt. E SW SW Sw Sec. 4; Pt NWNW Sec. 9; 11-3; Myrtle 254 499 Pt: E 1/8 NW Sec. 34, T12N R6E. Pt: NE Sec. 34, T12N 1970 368467 7 10:30 AM Farmers & Citizens Bank Mortgage KRUEGER Paul F. Jan. 369416 1970 .355 KRUEGER, EST. BY ADM. Henry \_2:20\_PM \_\_305\_ W4 SE4-&-SE4SE4 Except-8-rod-of-E-10 rods, Martin\_E.\_Koenecke,-Jr.-Adm.Deed. Mar. -30-

FAULTLESS RECORD IN GRANTOR DATE OF RECEPTION 1. BOOK . NO. OF INSTRUMENT GRANTEE DESCRIPTION OF LANDS GIVEN NAMES GIVEN NAMES 2. PAGE SURNAME KIND OF INSTRUMEN HOUR MONTH 369483 355 Pt. SW4SE4 SE4 SE4, Sec. 30, Tl2N, RLE. KRUEGER, ESTATE By Adm. Henry Adm. Deed 369806 366 355 April 1970 Martin\_E.\_Koenecker\_Jr. \_6. 2:45 Lots 1, 2, 3, 4, 5, 6, 7, 8, 9, 10, 11, 12, Block Myrtle Paul F 5, Vilaage of West Baraboo. KRUEGER 646 Berkley, Inc. 23 3:55 PM W.Deed Apr. 370201 1970 356 Sergeant Edward D. Edward R. Krueger KRUEGER 311 1:00 PM en Pr.Atty ..May... See\_record 257 576 .372079 1970 No NE SWa; Pt: Wa NW Sec. 7, T12N, R7E. KRUEGER Baraboo National Bank. 23 3:50 Gordon F. Sandra L. PMMortgage Sept 372425 W. Deed to City of Baraboo.
Pt: Lot 8 & 9, Block 13, Moore & Drown's Add. 1970 Dorothy E. Kopecky 3:15 PM Rose (Kowalke Oct. KRUEGER 360 General Telephone 373954 1971 448 George J. Wilma L. Company of Wisconsin Easement\_ 22 8:00 AM Pt: SE4 SW4 Sec. 33, Tl3N, R4E, Town of Windfield KRUEGER Feb. .373955 . 1971 360. General Telephone Wilma L. KRUEGER George J. Pt: NW4 NE4 Sec. 4, Tl2N, RhE, Town of Reedsburg. 22 8:00 AM وبليا. Company of Wisconsin\_ Easement\_ Feb. Rubina Wig NE Swig Sec. 4, Tiln, R3E; Eis SwigSwig Sec. 4, Pt: NwgNwig Sec. 9, NwigSwig Sec. 4, Tiln, R3E, etc. 374162 1971 L. Contract Mar. 12 3:55 629 William Harold L. Baker, etux KRUEGER 374663 1971 Garland Jinkins, etux . W. Deed Apr. 20 | 1:30 PM 232 KRUEGER Floyd Pt: NSE SE 16-12-5, Town of Excelsior. 1971 261 375403 Branigar Lake Properties Lot 40 Dutch Hollow Add Branigar's Dutch Hollow Lake/ 8:45 2 107 KRUGER of Wisconsin, Inc. Mortgage <u>June</u> lice L Lot 134 Staghorn Unit Branigar's Dutch Hollow 375994 261 1971 Branigar Lake Properties of 558 363 Mortgage 376575 Wisconsin, Inc. July 1971 6 11:45 Lake\_Sub. Eugene T. KRUEGER Lorraine E. Dolores Harold R. 2:55 2 333 John F. Putz, etux W. Deed Aug. Pt: SW4 NE4 Sec. 2, TllN, R6E. KRUEGER .376756. 1971 262 N's NE's Sw's; Pt: Ws Nw's all Sec.7, T12N R7E Vendor's Interest in land Contract with Walter Kroeger Gordon\_F. The\_Baraboo\_National\_Bank\_ 11 9:55 432 KRUEGER Sandra\_L. Mortgage\_ Aug 👡 364 677 377920 1971 Cert. Term KROEGER, Estate Carl Emma Kroeger Oct. 12 3:45 PM & Helen Kroeger, Vol. 337 of Deeds page 448. LaVerne 379046 Mortgage 1971 Dec. 264 671 13 3:35 PM KRUEGER Willard A. Barneveld State Bank Pt: SESW Sec. 3, Tl2N, RLE. Myrtle Assignment of Purchaser's Interest in Land Contract. .366 ....379303 Paul F. Michael J. Przybylski 1,28 367 KRUEGER Assign.L.C 380371 Volume 321 of Deeds on page 328. \_**3**!3:45\_PM Marna D. 611 Ft: Lots 1 & 2, Dells Manor Unit #1, Block 6, Vil Lake Delton. Easement Mar. 28 8:30 Lester H. Village of Lake Lelton KRUEGER 1972 personal property located on Harold Kowalke farm 50288\_ FILED Fin.Stmt. May 12 | 2:35 PM ec.18-11-5\_Town\_of\_Freedom. Harold P, Kowalke, etal KROEGER. Helen\_D Walter\_W. 267 Irene .381457... 1972 Human Barn Equipment Co., 24 10:15AM 368 Volume 206 of Mortgages on page 629. Satn. Edmund May\_ KROEGER, Etal 1972 .369 .381655 KROEGER Helen D. Walter W. Jerome E. Taylor, etux W.Deed Note 12 & 13, Blk. 1, Hubbard's Add. Vil. Prairie du June 1972 381721 W. Deed 98 Mitzi M. William D. Harris June \_11:50\_AN Sac w/except. being Pt: NeNE Sec. 1-9-6. KRUEGER Arthur A. Myrtle 381816 1972 KRUEGER Paul F. Jack E. Haskins, etux W:Deed. 9... 10:55 AM 158 Pt:NW4 NE4 Sec. 34, T12N, R6E Vil of West Baraboo June Lots 1 & 2, Blk. 6; Lots 9, 10, 11, & 12 Blk. 7, 382061 1972 268 Marna D. Lester\_H. 81 all Dells Manor Unit 1, Vil. Lake Delton. June 20 10:35 AM KRUEGER The Baraboo National Bank Mortgage\_ Pt: SE4 NE4 Sec. 2, TllN R6E being Pt: Outlot 1 .383615.. 1972 KRUEGER Willis F. The Baraboo National Bank Betty J. Aug. 28 10:20 AM 615 according to rec.plat Brown!s Add City of Baraboo. Mortgage Myrtle G. 383631 1972 370 602 Paul F. KRUEGER Paul Sobieck Jr. etux 8 3:15 Aug. Pt: NWA NE Sec. 34, Tl2N R6E Vil of West Baraboo W.Deed 384002 W. Deed 371 128 1972 An Easement on: 8:30 AM 11 Pt: SE SW Sec. 33, T13N, RLE KRUEGER Wilma Russell Mittlesteadt, etux Sept George J. NWA NWA Pt:SWA NWA Sec.4, 12N RLE; Pt: NEW NWA .384261. 1972 371 Thomas M. Kobishop, etux Sec.4, SE% NE% Sec.5 T12N RhE w/except., etc.
Lot 771 Green Knoll Addition to Branigar's KRUEGER Wilma Land Cont. Sept 25 .8:30 AM 290 eorge First Wisconsin National Carol J, . 385690\_ 1972 272 KRUEGER 24 8:30 Eank of Southgate Mortgage 109 Bernard E. Nov. 385954 1972 372 Marna D. KRUEGER W. Deed 5 3:35 Katherine Malisch Dec. 634 & 2 Block 6, Dells Manor Sub. Lester H. Sig Nig Swia Seia & Sig Nig Seia Seia Sec.33, 113N R6F Marna . 386129... 1972 KRUEGER Lester H. The Baraboo National Bank Dec. Lots 3,4,& 5 Blk 7 Unit No. One Dells Manor Mortgage Wanwa Sec. 29, Tlin, R5E; & Pt: SENE Sec. 30; & 386482 W. Deed 1973 NEANWA; & SEANWA Sec. 29, Tlln, R5E, WANWA Sec. 29, Tlln, R5E; &Pt: SEANE Sec. 30; & NEANWA; & SEANWA Sec. 29, Tlln, R5E. KROEGER Walter Kroeger, etux 5, Emma. 2:40 PM 211 Jan 386483. 1973 272 5\_ KROEGER Emma\_Kroeger\_ Mortgage\_ \_Jan. 2:40 PM Helen Walter Wanwa Sec. 29, Tlln, R5E; & Pt: SEANE Sec. 30; NEANWa; & SEANWa Sec. 29, Tlln, R5E. Judgment of Divorce; Lot 40 Dutch Hollow Add. Eranigar's 386524 197 KROEGER 2:05 Helen Walter L.Contr. 8 PM Charles J. Marking, etal Jan. 1973 375 383 388691 11 8:30 KRUGER, Ptff. Alice L. Duane E. Kruger, Sr., Dfdt. Jdgmt. May Dutch\_Hollow\_Lake\_Sub. Louise General 388720 1973 375 May Pt: WanEase Sec. 18, T12N, R5E, Tn. Excelsion. Milton KRUEGER Telephone Company of Wisconsin Esmt. 8 30 375 E 1/8 NW Sec. 34, T12N, R6E; Pt: NE Sec. 34, T12N, R6E; 653 Pt: NW NE Sec. 34, T12N, R6E, Vil. of West Baraboo. 389123. Myrtle 1973 W. Deed Krueger's Log Lodge, Inc. 1 9:25 AM KRUEGER Paul F. 653\_ June Dolores E. 390304 1973 54 31 3:15 PM Pt:  $E_2^1 S E_4^1 N E_4^1$  Sec. 34, Tl2N, R6E, Vil. West Barabo Village of West Baraboo Easement July KRUEGER Harold R. 278 1973 391723 Volume 272 of Mortgages on page 744. Satn. Oct. 3:20 157 KROEGER Walter Kroeger, etux \_3 Emma Vol. 337 P. 448; Vol. 364 P. 677. Pt: SE \( \frac{1}{4}\) NE \( \frac{1}{4}\) Sec. 30, Tlln, R5; \( \frac{1}{4}\) NE \( \frac{1}{4}\) Sec. 30, Tlln, R5E; \( \frac{1}{4}\) NE \( \frac{1}{4}\) Sec. 30, Tlln, R5E; \( \frac{1}{4}\) NE \( \frac{1}{4}\) NE \( \frac{1}{4}\) Sec. 30, Tlln, R5E; \( \frac{1}{4}\) NE \( \frac{1}4\) NE \( \frac{1}4\) NE \( \frac{1}4\) NE \( \frac{1}4\) NE \( \frac{1}4\) NE \( \frac{1}4\) NE \( \frac{1}4\) NE \( \frac{1}4 378 293 391724 Affidavit 1973 Oct 3:20 PM KROEGER Walter Charles Kroeger 3 378 1973 391725 Sec. 29, TllN, R5E. Charles J. Marking, etal W. Deed 3:20 PM 294 KROEGER Oct. Helen Walter 392703 ert. Term. 379 289 27 11:15 AM  $W_{3}^{1}SW_{4}^{1}$  & Pt:  $SE_{4}^{1}SW_{4}^{1}$  Sec. 36, Tl2N, R3E Herbert R. Krueger LaVera KRUEGER, Estate 392707 379 1973  $W_{\frac{1}{2}}^{\frac{1}{2}}SW_{\frac{1}{11}}^{\frac{1}{2}}$  & Pt:  $SE_{\frac{1}{12}}^{\frac{1}{2}}SW_{\frac{1}{12}}^{\frac{1}{2}}$  Sec. 36, Tl2N, R3E. W. Deed 27 11:30 AM Nov. 292 LaVerne Krueger, etal KRUEGER Herbert R. 1973 279 392708  $W_{2}^{1}SW_{4}^{1}$  & Pt:  $SE_{4}^{1}SW_{4}^{1}$  Sec. 36, Tl2N R3E. Lots 3, 4, 5, Blk 7, Unit No. One, Dells Manor. Mortgage 394874 122 Nov. 27 11:30 AM LaVerne\_H. The Reedsburg Bank KRUEGER Herbert R. 281 1974 Marna 187  $S_{2}^{1}N_{2}^{1}SW_{4}^{1}SE_{4}^{1}$  &  $S_{2}^{1}N_{2}^{1}SE_{4}^{1}SE_{4}^{1}$  Sec. 33, T13N, R6E 2B 10:45 AM The Baraboo National Bank Mortgage KRUEGER Lester H. Apr. 396743. 1974  $W_2^{\perp}NW_4^{\perp}$  Sec. 29, TllN, R5E; & Pt: SE $_4^{\perp}NE_4^{\perp}$  Sec. 30; &  $NE_{\mu}^{1}NW_{\mu}^{1}$ ; &  $SE_{\mu}^{1}NW_{\mu}^{1}$  Sec. 29, T11N, R5E, w/except. W. Deed 396861 581 KROEGER iuly\_26 1974 Helen Charles J. Marking, eta Walter Myrtle 677 Lot 6 Krueger's Sub. Vil. West Baraboo LandContr 1 10:45 AM Aug. Paul F. Mile Dragisich, etux KRUEGER, Etal Pt:  $NW_{\overline{4}}^{1}$  Sec. 24, T13N, R2E Lot 134 Staghorn Sub. Dutch Hollow Lake .397250... 1974 Aug. 23 9:45 AM Vernon\_Electric\_Cooperati∳e KRUEGER Eugene\_T Lorraine

हिंद	
er Comp	
H.C.Milly	

G F	RANTOR			1. NO. OF INSTRUMENT	DATE OF	RECEPTION	1. воок	
SURNAME	GIVEN NAMES A TO K	GIVEN NAMES L TO Z	GRANTEE	2. KIND OF INSTRUMENT	MONTH DAY	HOUR PART OF DAY		DESCRIPTION OF LANDS
KRUEGER	Betty L.		United States of America Farmers Home Administration	397428 Mortgage	1974 Sept. 4	11:55 AM		Lot_9_Blk_1_Wallace's_AddCity_Baraboo
RUEGER, Etal		Myrtle Paul F.	Frank J. Egberts, etux	398038 W. Deed	1974 Oct. 9	4:12 PM	385 80	Lot 3 Krueger's Sub. Vil. West Baraboo
RUEGER	Amy Arthur H.		The Reedsburg Bank	398904 Mortgage	1974 Dec. 6	10:00 AM		Land in Orig. Plat City Reedsburg-See Record
RUEGER	James F.	Virginia_M	. Douglas L. Lewis, etu	399044 x W. Deed	1974 Dec. 18	8:45 AM	386 135 386	Lot 2 Cert. Surv. 205 City Reedsburg
RUEGER	James F.	Virginia M.	Robert J. Fry, etux	399046 W. Deed 1		8 8:45 AM		Lot 1 Cert. Surv. 205 City Reedsburg
RUEGER, Estate	e companies de la companie de la com	Willard A.	LaVerne Krueger	399200 Cert.Term.	1975 Jan. 2 1975	12:58 PM		Pt: SE <sup>1</sup> <sub>4</sub> SW <sup>1</sup> <sub>4</sub> Sec.3,T12N,R4E.
RUEGER	reduces delaterally sub-delater there describes also especial consecutive consecutive to a sec-	_LaVerne	Leon_PPiepenburg,_etux he_Reedsburg_Bank_Lime_Rid	399264 W. Deed 400033	Jan. 7 1975	10:00 AM		Pt: $SE_{\pm}^{1}$ $SW_{\pm}^{1}$ Sec.3,T12N,R4E.
KRUEGER	Carol A.	Paul 1 Mabel J.	he_Reedsburg_Bank_Lime_Rid	re_C.R.E.Sec 400109	Mar. 7	MA 0E:8		$W_{2}^{\frac{1}{2}}SE_{+}^{\frac{1}{2}}Sec. 9; NE_{+}^{\frac{1}{2}}NE_{+}^{\frac{1}{2}}Sec. 16; Pt: W_{2}^{\frac{1}{2}}SE_{+}^{\frac{1}{2}}SE_{+}^{\frac{1}{2}}Sec. 9-11$
KRUEGER			Farmers and Merchants Bank		Mar. 14	8:30 AM		Pt: Lot 2 Blk 1 Dwinnell's Add. City Reedsburg.
KRUEGER	Herbert R.	LaVerne H.	Gilbert Harms, etux	W. Deed 401603	Mar. 19	8:30 AM		$W_{2}^{1}SW_{4}^{1}$ & Pt: $SE_{4}^{1}SW_{4}^{1}$ Sec. 36, Tl2N, R3E. 9-11-3
KRUEGER	Carol A. Dolores E.	Paul	The_Reedsburg_Bank	Mortgage 401941	June 17	10:10AM	708 389	$W_2^1 S E_4^1 S e c. 9; N E_4^1 N E_4^1 S e c. 16; Pt: Pt: W_2^1 S E_4^1 S E_4^1 S e c.$
KRUEGER	Harold R.	IIIANIANIANIANIANIANIANIANIANIANIANIANIA	John Bennin, etux J. A. Verthein	W.Deed 401983	July _8	1:30 PM		Pt: $SE_{\frac{1}{4}}^{\frac{1}{4}}NE_{\frac{1}{4}}^{\frac{1}{4}}$ Sec. 34, Tl2N, R6E, Vil. West Bara Amend. Decl. Vol. 383 Page 695. Lots 30,29,27,
KRUEGER, Etal	to agree to the entire that the state of the entire that the e	Paul Leona	Construction Co., Inc.		July 10 1975	3:00 PM	93 389	25 First Add. Hyer's Add. City Baraboo Sec.36-11-3
KRUEGER	ov and and any account support or the second school	Oscar	Carol Krueger, etux		Aug. 1	10:50 W		$NW_{\downarrow\downarrow}^{1}$ Sec. 31, Tlln, R4E; & $NE_{\downarrow\downarrow}^{1}NE_{\downarrow\downarrow}^{1}$ , $SE_{\downarrow\downarrow}^{1}NE_{\downarrow\downarrow}^{1}$ & $NE_{\downarrow\downarrow}^{1}SE_{\downarrow\downarrow}^{1}$ /
KRUEGER, Estate	Dolores E.	Reinhold I	. Emma M. Krueger,			3:05_ PA	207	Lot 16 Blk 1 South Park Add. City Reedsburg
KRUEGER	Dolores E. Harold R.		James A. Cole, etux	W. Deed 404961	Dec. 11	3:00 PM	636	Pt: $SE_{\frac{1}{4}}^{\frac{1}{4}}NE_{\frac{1}{4}}^{\frac{1}{4}}$ Sec. 34, Tl2N, R6E, Vil. West Barabo
KRUEGER	residence of the state of the s	Mabel J. Roger C.	Farmers & Merchants Bank	Mortgage	1975 Dec. 26	8:30 AM	291 448 291	Pt:Lot 2,Block 1, Dwinnell's Add. to City Reeds
KRUEGER	Barbara M.	Paul R. Myrtle G.	The Baraboo National Bank	Cons.R.E. Sec.Agmt. 406095	1 - 1	2:20 PM		Pt: NW4SE4 Sec. 9, T12N, R6E, Tn. Lake Delton Amend Cov. & Restr. Canterbury Courts Cond. Lo
KRUEGER, Etal		Paul F. Rubina	Paul F. Krueger, etal	Amend. Cov. 406290	Mar. 9	3:05 P	218	29,28,27,26,25, First Add. Hyer's Add. City Ba
KRUEGER		William Myrtle	Harold L. Baker, etux	W. Deed 407014	1976 Mar. 22	8:30 AM	101 500 102	EZSWISWI Sec. 4; Pt: NWINWI Sec. 9; NWISWI, WEISWI Sec. 4, TIIN, R3E
KRUEGER	MOOT IS A IN A RECOGNISHMENT OF ST. AMERICAN STREET, MINES AND STR	Paul F. Rubina	Rado Vidos, etux	W. Deed 407528	1976   Apr.   29   1976	3:20 P	580	Pt: NELNW, SELNW, NW, NW, SW, SW, SW, Sec. 34, T12N, R6E, Vil. West Baraboo
KRUEGER	THE THEORETICAL STREET, IN THE HEISTER SEC. I T WE SEE HER SE	William F.	Harold L. Baker, etux	W. Deed 407630	May 24	MA 05.8	38°	Pt: $W_{\overline{Z}}^{1}SE_{\overline{L}}^{1}SW_{\overline{L}}^{1}$ Sec. 4, TllN, R3E
KRUEGER	Betty J.	Willis_F	The Baraboo National Bar		1976 gt.May 26	2:40 PM	558 105	Pt: SEuNEu Sec. 2, TllN, R6E, etc.
KRUEGER	· · · · · · · · · · · · · · · · · · ·	Paul F.	Mile Dragisich, etux	W. Deed 409778	July 23	11:15 AM		Lot 6 Krueger's Sub. Vil. West Baraboo
KRUEGER	Betty J.	Willis F. Mary L.	The Baraboo National Bank		Sept. 1		776 106	Pt: $SE_{\frac{1}{4}}^{\frac{1}{4}}NE_{\frac{1}{4}}^{\frac{1}{4}}$ Sec. 2, TllN, R6E, etc. NW $\frac{1}{4}$ NW $\frac{1}{4}$ Sec. 22, Tl2N,
KRUEGER	Dolores	Richard A.	The Baraboo National Bank		Sep. 8	3:35 PA		Pt: $SW_{\frac{1}{4}}SE_{\frac{1}{4}}^{\frac{1}{4}}$ Sec. 23, T12N, R5E, &NW $\frac{1}{4}$ NE $\frac{1}{4}$ Sec. 26-
KRUEGER	Harold R.	a comp a c c m g a comp and and and and and and and and and and	Steven M. Blum, etux	W.C.Deed 411317		2:35 PA		Pt: $SW_{\frac{1}{4}}^{\frac{1}{4}}NE_{\frac{1}{4}}^{\frac{1}{4}}$ Sec. 2, TllN, R6E
KRUEGER	James Joseph	· · · · · · · · · · · · · · · · · · ·	Farmers & Merchants Bank	Mortgage 413977	Nov. 19	9:10 AM	153	Lot 8 Blk 2 Mackey's Second Add. City Reedsburg Pt. NW4SE4, Sec. 9-12-6, etc. Lot 1 C.S. 306, r
RUEGER	Barbara M.	Paul R.	The Baraboo National Bank The Federal Land	Mortgage 414116		11:00 AM	398-A	Vol 2 page 306pt. NW SEL, Sec. 9-12-6 Town Del
CRUEGER,	Carol A.	Paul W. Maureen T.	Bank of Saint Paul First Wisconsin National	Mortgage 414412		2:55 PM		
RUEGER	por pour discontinue i possesse unit e e pe discontinue i posses e e e e e e e e e e e e e e e e e	Martin F.	Bank of Fond du Lac	Mortgage 414667		4.30 A		Pt: Assessor's Lots 173A, 173,175 City Reedsbubeing Pt: WasEi Sec. 10-12-4 NWINEL Sec. 33, TL2N, R6E; Pt: SWINEL Sec. 33,
RUEGER, Est.by Per.	ep. Arthur F	•	Edward R. Krueger	Per.Rep.De	ed May 12	2 3:05 PM		R6E
RUEGER	Gordon F. Dolores E.	Sandra L.	he Baraboo National Bank	Mortgage 415012	May 18	2:20 PM		Pt: $W_{\overline{2}}^{\frac{1}{2}}WW_{\overline{4}}^{\frac{1}{4}}$ ; $N_{\overline{2}}^{\frac{1}{2}}NE_{\overline{4}}^{\frac{1}{2}}SW_{\overline{4}}^{\frac{1}{4}}$ Sec. 7, Tl2N, R7E
UEGER	Harold R.		James W. Hillmer	Land Cont. 415401	May 26	3:23 PM	115	Pt, SF <sup>1</sup> / <sub>4</sub> NE <sup>1</sup> / <sub>4</sub> , Sec. 34-12-6 Vill. West Baraboo. SW <del>INET, Sec. 4-12-3</del> , Lots 12,13 & 2 14, Blk. 2
KRUEGER	Elvadora	<u> IaVerne</u>	The Reedsburg Bank, Lime R	dge Sec.Agt 415765	June 10 1977	8:30 AM	610	Village of Ironton.
RUEGER	Gordon F.	Sandra L.	The Baraboo National Bank	Mortgage 415799	June   23	3:05 PM	240	Pt: $W_{2}^{1}NW_{4}^{1}$ & $N_{2}^{1}NE_{4}^{1}SW_{4}^{1}$ Sec. 7, Tl2N, R7E Pt: $NE_{4}^{1}NE_{4}^{1}$ Sec. 10, Tl2N, R4E, etc.
UEGER, Est.	ina casa consequence cor no not self-televided that the state war or tood tout as	Virginia A.	James/Krueger, Est.	Fin.Jdgmt. 416068	1977 June 24 1977		116	64 68 68 68 68 68 68 68 68 68 68 68 68 68
RUEGER	James Joseph	S P AND AR SELECT AND ARE FOR THE COMMUNICATION AND AREA MARK MAN MAN S AMAR P P C	Phillip R. Denman, etux	W. Deed 417128	July 6	] [	700	Lot 8 Blk 2 Mackey's Second Add. City Reedsburg
KRUEGER	James Joseph	Nancy F.	Farmers & Merchants Bank	Mortgage 417427	Aug. 17	10:00 AM		Lot 3 Blk. 5 Orig. Plat City of Reedsburg.
RUEGER		Lawrence G.	John R. Van Tassel, etal	W.Deed 417761	Aug. 30	8:12 AM	773	Pt: Lot 3 Blk 3 English's Add. City Baraboo NW LNW Pt: SW LNW Sec. 4, Tl2N, R4E, tn. Reedsbi
RUEGER	George	Wilma Nancy F.	Thomas M. Kobishop, etux Baraboo Federal Savings	W. Deed 417920	Sep. 13	8:30 AM	295 119	etc. Lots 5 & Pt:Lot 7 Block 2 Victory Heights Add. City Baraboo
CRUEGER		Lárry G	and Loan Association	Mortgage 418539	Sep. 16	2:05 PM	529 120	
	Izero Grace S Amy	agen	Mary E. Lindsay	W. Deed 419117	0ct. 1 1977	L2 2:10 PM	462 121	E2W2 Outlot 3 Blk. 5 Hill's Add. Baraboo
	Arthur H. Dolores E.		The ReedsburgBank	Mortgage 420989	1978	10:00 AM	124	Pt: Land in Blk. 23 Orig. Plat City Reedsburg
RUEGER	Harold R.		James W. Hillmer	W. Deed 421363	Feb. 6	11:00 AM	124	Pt: Lot 7 Hill St. Sub. $SE_{\mu}^{1}NE_{\mu}^{1}$ Sec. $34-12-6$
RUEGER	Herbert R.	LaVerne H.	Gilbert Harms, etux	Satn.	Feb. 27	8:30 AM	771	Volume 291 of Mortgages on page 44

130-B GRANTOR DATE OF RECEPTION воок DESCRIPTION OF LANDS **GRANTEE** KIND OF INSTRUMEN GIVEN NAMES HOUR . PAGE GIVEN NAMES A TO K MONTH SURNAME Debra L. Western Federal Savings 1978 422039 Pt:  $NE_{L}^{1}SW_{L}^{1}$  Sec. 36-12-6 KRUEGER Bradley F Mortgage 759 & Loan Association Mar. 27 9:59 423368 1978 127 4:02 PM 907 Pt:  $SE_{u}^{1}NE_{u}^{1}$  Sec. 2, TllN, R6E Willis F. The Baraboo National Bank C.R.E.S.Agt. May 19 KRUEGER Betty J. 423666 1978 128 SŻŅWĖSEĖ; ĘŻSWĖSEĖ; Pt. SŻNEĖSEĖ; pt. SEĖSEĖ, Sec. St. Paul Mildred NETNET; SETNET; NETSET; Sec. 36-11-3. NWT, Sec. 31-11-4. KRUEGER Carol The Federal Land Bank of \_1 1:30 PM 423 June Mortgage\_ 129 94 424039 1978 State of Wisconsin Depart-ment of Natural Resources 4:02 PM15 Pt:  $SE_{\mu}^{1}NE_{\mu}^{1}$  Sec. 14, TllN, R6E Vernon I Option June KRUEGER Dorothy 129 577 424388 1978 June 28 Willis F. The Baraboo National Bank 2:15 PM Pt: SWINE Sec. 2, TLIN, R6E, City Baraboo Mortgage Betty J. KRUEGER 424519 197β 129 10:30 764 Lot 8 Blk 5 Clark's First Add. City Reedsburg AM Farmers & Merchants Bank July 3 KRUEGER James J. Mortgage 424999 130 474 1978 Mabel J. 24 Farmers & Merchants Bank Mortgage 425000 10:30 AM Lots 12 & 13 Copper Springs Sub. In. Excelsion July KRUEGER Roger C. 1978 .30 Mabel J. 476 C.R.E.S.Agt. July 24 Roger C. Farmers & Merchants Bank 10:30 AM KRUEGER Lots 12 & 13 Copper Springs Sub. Tn. Excelsion 1978 425004 Mabel J. 480 D & R Management 24 Roger C. W. Deed July 10:30 AM Pt: Lot 2 Blk 1 Dwinnell's Add. City Reedsburg KRUEGER State of Wisconsin Depart 425833 1978 131 719 Dorothy ment of Natural Resources KRUEGER Vernon L. W. Deed PMPt:  $SE_{u}^{1}NE_{u}^{1}$  Sec. 14, TllN, R6E Aug. 426292 1978 132 472 12 10:10 AM Levi H. Ord.Sum.Set Lots 14 & 15 Copper Springs Sub., Sec. 7-12-5. KRUEGER, Estate Leone Krueger Sep. 426519 1978 132 Charlene N. Wisconsin Savings Association Mortgage 790 Lots 15 & 16 Blk. 11 Dells Manor Unit No. 1 Vill. Take Delton. KRUEGER Guy L. .21 .8:30 AM. \_Sep. 133 1978 .426723 Baraboo. 3:40 PM Willis F. John C. Otto, etux 29. 103 Pt.  $SE_{\mu}^{1}NE_{\mu}^{1}$ , Sec. 2-11-6 pt. Outlot 1 Brown's Add. City/ KRUEGER Betty J. W.Deed Sep. Lots 15 & 16 Blk. 11 Dells Manor Unit No. 1 133 838 Charlene N. 427188 1978 Wisconsin Savings Association Mtg. 23 8:30 AM KRUEGER Guy L. Oct. Village Lake Delton. Marna sanaswisei & sanaseisei, sec. 33-13-6; Lots 427421 1978 134 KRUEGER Lester H. The Baraboo National Bank 2:22 217 <u> Mortgage</u> Oct. PM 3,4, & 5 Blk. 7 Unit No. One Dells Manor. 134 Dolores E. The First National Bank 427455 1978 Lot 55 Warren Park Add. City Baraboo. Pt.  $NW_{\overline{1}}^{\overline{1}}$ , Sec. 1-11-6 City Baraboo.  $S_{\overline{2}}^{\overline{1}}NW_{\overline{1}}^{\overline{1}}SE_{\overline{1}}^{\overline{1}}$ ;  $E_{\overline{2}}^{\overline{1}}SW_{\overline{1}}^{\overline{1}}SE_{\overline{1}}^{\overline{1}}$ ; Pt.  $SE_{\overline{1}}^{\overline{1}}SE_{\overline{1}}^{\overline{1}}$ ; Pt.  $SE_{\overline{1}}^{\overline{1}}SE_{\overline{1}}^{\overline{1}}$  Sec. 2:21 PM 1 271 KRUEGER Harold R. and Trust Company of Baratoo Mortgage Nov. 428399 1978 135 The Federal Land Bank 8 Mortgage 2:10 PM 852 Mildred Dec. 26,  $NE_{\overline{u}}^{1}NE_{\overline{u}}^{1}$ ,  $SE_{\overline{u}}^{1}NE_{\overline{u}}^{1}$ ,  $NE_{\overline{u}}^{1}SE_{\overline{u}}^{1}$  Sec. 36, Tlln, R3E, etc. Carol of Saint Paul KRUEGER 1979 .140 431151 1:15 PM Farmers and Merchants Bank 180. James J. Mortgage KRUEGER, etal May Pt. lot 1 Blk. 1 Orig. Plat City Reedsburg. 141 Lot 2 Certified Survey No. 120, rec. Vol. 1, page 1979 431755 ...86 142 120 loc. pt. Assess. lot 3 & NEuNWuNWu, Sec. 11-12 Lot 1 Cert. Surv. 306 Vol. 2 Cert. Surv. Page 306 James J. Farmers and Merchants Bank Mortgage 432654 KRUEGER May 1979 9:45 AM in  $NW_{4}^{1}SE_{4}^{1}$  Sec. 9-12-6, Tn. Delton, etc. W. Deed 2 537 9:20 AM David H. Engford, etux July KRUEGER Barbara M. Paul R. Lot 10 Blk 1 Remington, Jacobs, Thomas & Prentice Resub- City Baraboo & Pt:  $NW_{4}^{1}SE_{4}^{1}$  Sec. 36-12-6 432659 9:20 543 2 AM July The Baraboo National Bank Mortgage KRUEGER Barbara M. Paul R. 1979 144 Charlene N. 433659 Lots 15,16,17,18 Blk. 11 Dells Manor Unit No. 1 Vill. Lake Delton. Pt.  $E_{\overline{2}}^{1}NW_{\overline{4}}^{1}$ ; Pt.  $SW_{\overline{4}}^{1}NE_{\overline{4}}^{1}$ ; Pt. W Frac  $\frac{1}{4}$   $NW_{\overline{4}}^{1}$ ;  $N_{\overline{2}}^{1}NE_{\overline{4}}^{1}$ 8:30 AM 272 14 KRUEGER Guy\_L. Wisconsin Savings Association Mortgage Aug. 147 214 State of WisconsinDept. 435513 1979 arm. Pres. 8:30 AM Sec. 18, T11N, R5E Agri., Trade, etc, etal Nov. Helen D. Walter W. KROEGER, etal 148 436081 1979 Debra L Bradley F 11:00 AM 172 Pt NEdSWd Sec 36-12-6 W\_Deed\_ KRUEGER Melanie J Miller Dec 148 815 436524 State of Wisconsin Depart-1979 Mortgage 31 1:40 PM ment of Veterans Affairs Lot 3 Blk 19 Peck's Add City Baraboo Dec KRUEGER, Etal Rajean 436905 1980 416 Sauk County Housing Authority Mtg 22 9:50 Jan AM Lot 9 Blk 1 Wallace's Add City Baraboo KRUEGER Betty L 437151 916 8:30 AM Kèith C Harry I Page, etal Mortgage Feb Lot 8 Ulrich's Add City Reedsburg w/except KRUEGER, Etal  $E_2^{\frac{1}{2}}NW_{\frac{1}{4}}^{\frac{1}{4}}$  Sec 18 w/except.; Pt W Frac  $\frac{1}{4}$   $NW_{\frac{1}{4}}^{\frac{1}{4}}$  Sec 18; Pt  $N_{\frac{1}{2}}^{\frac{1}{2}}NE_{\frac{1}{4}}^{\frac{1}{4}}$  Sec 18 T11N R5E 150 614 437570 1980 State of Wisconsin Depart-8:30 4 AM ment Agri Trade, etc, etal Farm Pres Mar Helen D Walter W KROEGER, Etal 152 468 Lot 3 Blk 2 Pine Oak Acres Tn. Spring Green 438700 198þ Bonnie F. Land Contr 12 8:30 AM KRUEGER Roger F. Bass, etux Мау in NW# Sec 9, T8N, R3E David Lot 1 Cert, Survey No. 1041 rec. Vol. 4, page 1041, loc. NEuSWu, Sec. 33-13-4 Town Winfield. 1980 438731 Wilma L. KRUEGER Warren L. Heidrich, etux 13 531 George J. W.Deed May 1:15 PM 439804 1980 Farmers and Merchants Bank KRUEGER July16 10:45 AM James J. Mortgage 229 Pt. Lot 1 Blk 2 Friede's Add. City Reedsburg SWISEI; NWISEI; SEISEI, Sec. 32-Tl3N, R4E. NWINEI, 441695 198d Amy KRUEGER, etal Jesse M. Scholl, etal Oct. 20 11:30 AM Easement 411 Arthur H. Sec. 5, Tl2N, R4E Tn. Reedsburg, etc. 442025 1980 157 874 Amy Arthur H. 6 8:30 AM Elmer Swanson, Jr. NE Frac  $NW_{4}^{1}$  Sec 5, Tl2N, R4E W.Deed Nov. KRUEGER Baraboo Federal Savings 442476 1980 158 Lot 2 Plat Raven Estates loc. SETNET, Sec. 32, Tl2N, R6E Town Baraboo.
Pt. NW NE Sec 22, Tl3N, R6E, Tn. Delton being Pt. Lots 1 & 3 Cert. Surv. 220 Vol. 2 Page 220 785 KRUEGER, etal Kevin N. and Loan Association Mortgage. 1 10:40 AM Dec. Floyd G. 159 80 442621 1980 8:30 AM Bank of Wisconsin Dells Mortgage Dec KRUEGER Beverly 442696 1980 159 11 4:00 PM 208 Pt.  $NE_{4}^{1}NE_{4}^{1}$  Sec 10, Tl2N, R4E Carol Ann Krueger br.Fin.Jdt Dec KRUEGER, Est. James F.

LOCATE NAME BY REFERENCE TO KEYTABLE IN FRONT OF THIS SECTION.

	FAULTLESS RECORD INDEX	GRANTOR			1				-1		H. C. MILLER CO., MILWAUKEE Y-06364
	SURNAME	GIVEN NAMES A TO K	GIVEN NAMES L TO Z	GRANTEE	1. NO. OF INSTRUMENT 2. KIND OF INSTRUMENT	<del> </del>	DAY	HOUR OF	ART DAY	1. BOOK 2. PAGE	DESCRIPTION OF LANDS
	KRUSE	H.N.		Augusta Kruse	350003 Rel. Lien		24_	2:15 P	м	329 664	(Release of Gift Tax Lien) Lots 1,2,3,4 & 5, Block 6, Village of Loganville except Hwy. Conveyances.
	KRUSE	Carl H.	Mary .	The Baraboo National Bank	350655 Mortgage 350703	1966 July 1966	6	4:30_P	. 11	235 664 330	Lot 4 Blk. 2 Wallace's Add. to City of Baraboo, etc
	KRUSE	Carl H.	Mary	Harold J. Gavin, etal	W.Deed	July 1966	.8.	1:35.P		609	Pt: E SE Sec. 26, Tl2N R4E.
	KRUSE	Gloria H.	Robert E.	Lawrence Hanusa, etux	Q.C.Deed	1966 Aug. 1966	29	8:30	ΔM		Part SW Sec. 19, TllN, RLE.
	KRUSE		Marie	Clarence C. Pieper etux	352223 W.Deed 352742		17	8:30 A	M	238 238	Lot 15 Block 1 Mackey's Second Add., City Reedsburg
	KRUSE	Edwin J.		Alfred S. Kruse, etux	Satn. 355688			_1:30 F		53 _241	Volume 208 of Mortgages on page 613.
	KRUSE	Edwin J. Harold, Card		Alfred Kruse, etux	_Satn	July	17_	1:45 P		_3.07	Volume 154 of Mortgages on page 99.
	KRUSE	John M.	Lena	Sauk County	357426 Hwy.Conv. 357427	1967 Nov. 1967	9	1:05 P	м	_340 _376 _340	Pt NWNW Sec. 33; Part SWSW Sec. 28, Tlln, R4E;
	KRUSE -	Janice	Laverne	Sauk County	Hwy . Conv.	Nov.		1:05	PN	379	Part NW4NW4 Sec. 33, TllN, RLE;
	KRUSE		Margaret M. Russell H.	Farmers State Bank of Spring Green	360552 Mortgage		8	2:10	PM		See Record:
	KRUSE	Gloria	Robert E.	Bank of Prairie du Sac	361196 Mortgage	1968	9	1:10_F	M	192	Lot 13 & 33 ft off N side Lot 12, Blk 3 except strip 10 ft wide off W end Owen's Sub Vil. Pr. du Sag.
		Eva E.			364431	1969				_349	SW4 NW4 Sec. 30-10-5; SEANE4; NEASE4; SE4 SE4 Sec.
	and the state of t	Herman.C. Carla O.	widdrawraendarun ddirlan addirla arddilla filmadillagilai falandail film	General Telephone Company	Land Cont	Mar. 1969		10:30 A			25; NE4_SW4_NW4_SW4_with exceptions, Sec.36-10-4
		Harold, John,	Lena	of Wisconsin General Telephone Company	Right of Hay	June 1969				465 352	Part NE NE Sec. 32, Tlln, RLE;
	KRUSE	Janice Carla O.	Lavern	of Wisconsin General Telephone Company	_Easement_		_29	1:15 P	м	519	SE' NE' Sec. 32, TIIN RIE.
	KRUSE	Harold G., J	ohn M., Lena	of Wisconsin	367221 Easement	Sept	29	1:15 P	М	352 _511	NEA NEA Sec. 32, TIIN RLE NWA NWA: SWA NWA SWA Sec.28, TIIN RLE,
	KRUSE	Edwin E.	Mrs. Marie	General Telephone Company of Wisconsin	367223 _Easement_	1969 Sept	29	7.75 P	м -	3 ばつ	1
		Survey and an according to the survey of the	Annual control of the	And It / Administration is I make a A / Ampropriate to the American Company	367847	1969	20	ا ع <sub>داد</sub> م		254	NE' SE' Sec. 17-11-4 & NW SW, town of Westfield.  Part Lots 1,2,Blk 28 Barabob-For. Adams; Pt SWSE 5
	KRUSE		William C.	J. E. Prothero	Mortgage 367835	1969	3	8:45 A	M	124 _353 _340	
	KRUSE	Edna	Paul G.	Gen. Telephone Co. of Wis.	Esmt. 372154	Nov.	12	8:30 A	<u>M</u>	<b>340</b> 358	Part NE SE Sec. 17-11-4; Town Westfield  NW W Sec. 14; NE NE NE & NW NE Sec. 15; SW SE , Pt:
· · · · · · · · · · · · · · · · · · ·	KRUSE	Alfred	Marie	Lawrence H. Kruse, etux	Land Cont.		29	8:30 A	M	573	SEcorner Sec.10; Pt: SE SE 10-10-4, etc.
	KRUSE, Etal	Edwin	Paul	Elsie Kruse	373651 Q.C.Deed 373655	Jan. 1971	26	9:40	М	360 _223 360	Pt: Sty NEw NEw; also Pt: Sty NWA NEw, all Sec. 17, TIIN The, Village of Loganville. Pt: Sty NEw NEw; also Pt: Sty NWA NEw, all Sec 17,
	KRUSE, Estate	Conrad G.	eria mendela partende del specia de la parterio a terro ingritorio permenentario habitato de	Elsie Kruse, etal	VC.PE.J.	Jan.	.26	10:05	- AM	228	Tll N_RLE_Village_ofoganville_also_land-in-Flor_da
Friedrick (1980) (1980) (1980) (1980) (1980) (1980) (1980) (1980) (1980) (1980) (1980) (1980) (1980) (1980) (1980)	KRUSE	Beverly E. Don H.	t i dia wantaka ndanaka waka naka ka na na na na na na na na na na na na na	The Baraboo National Bank	_374057 Mortgage		2	2:35 PI	M_	259 574	
-	KRUSE	_Carl_H	Mary	TheBaraboo_National_Bank_	378652 _Mortgage	1971 Nov	17_	.8:15-A	M -   -	264 342	Lot 4 Blk 2 Wallace's Add City of Baraboo, etc.
	KRUSE	Elsie		The Village of Loganville	380583 W.Deed	1972		9:15_A	┈	368 43	Pt: NE NE Sec. 17, TllN RLE Village of Loganville
	A MANAGEMENT OF		Phyllis E.	The Wisconsin Society for Ornithology, Inc.	380704 W. Deed	1972 Apr	19	11:50 A	- 1.	368 136	Pt:NW4 NE4 Sec. 14, TION, Rie & Pt: Sw4 SE4 Sec.11, TION, Rie, Town of Honey Creek.
	KRUSE	Gloria		Bank_of Prairie_du_Sac	381301 Mortgage	1972 May	16	10:30		267 223	Lot 13 & Pt: Lot 12 Blk 3 Owen's Sub Vil Pr.du Sac
_	KRUSE	New regions a subsequent whole its as indicate seconds is a second secon	Paul G.	Marvin W. Kruse, etux	386857W. Deed	1973 Jan.	26	_8:30 A	M		SEINWA; WINE SEIN Sec. 35, T12N, RhE, etc.
	KRUSE	larold G., Car		The Federal Land	387034	1973	1 1	- 1	1	273	Pt: SWaNWa, Pt: Waswa Sec. 28; Saswasea Sec. 29; Pt: NEanela Sec. 32 all Tiln, Rie, etc.
The second secon	15. AMALIAN SELECTION CONTROL AND AND AND AND AND AND AND AND AND AND	J <sub>O</sub> hn_M•		Bank of Saint Paul	Mortgage	1973			-    .	374	SWANE   28-11-4; NE   SE   & SE   W   32-11-4; Pt: NW
	KRUSE		Paul	Lavern Kruse, etux	W. Dee d	Feb. 1973	21	_10:50_	AM	174 374	W4 33-11-4; Pt: W4SE4 28-11-4, etc. Rtx NE4SE4 Sec. 20; NW4SW4 Sec. 21 pt; W4NE4SW4
	KRUSE, Estate	Edwin E.	D 41- A	Marie Kruse The Federal	Fin. Jdgmt.	_Apr.		2:55 P	M	_655_	Sec. 21; Pt: NE SW Sec. 21-11-4, etc.
	KRUSE		Ruth A. Marvin W.	Land Bank of Saint Paul	388262 Mortgage	1973 Apr	9	2:40 F	M	27 <u>4</u> 537	Eswisec. 26; NEIANWa; Pt: SEIANWa Sec. 35, T12N, RLE.
	KRUSE	Gloria	Robert E.	Bank of Prairie du Sac	Mortgage 388/12 Cons. Real. Est. Sec. Agmt	Apr.	30	_8:30	AM	274 649	Village of Prairie du Sac.
	KRUSE, Estate	Edna D.			Ord.Sum.Set.	Dec.	(2.	10:15	II .	374	Pt: $SE_{\overline{\mu}}^{1}SW_{\overline{\mu}}^{1}$ Sec. 18, TION, R5E. $PXX$ $NW_{\overline{\mu}}^{1}NW_{\overline{\mu}}^{1}$ Sec. 14, $NE_{\overline{\mu}}^{1}NE_{\overline{\mu}}^{1}$ & $NW_{\overline{\mu}}^{1}NE_{\overline{\mu}}^{1}$ Sec. 15; $SW_{\overline{\mu}}^{1}SE_{\overline{\mu}}^{1}$ ; all TION, R4E, etc.
	KRUSE	Elsie	V Transcolori - Francisco de Allia anno de Antonio	The Village of Loganville	398059 W. Deed	1974	1	8:20	- 11	385	Pt: NE LNE LSec. 17, TllN, R4E, Vil. of Loganville.
AMERICAN ST. S. COMMITTER ST. S. SANGERS AND ADMITTAL STATE OF THE STA	W14-0-2- 49-0-1	ر مسلمان مستوسد و التحالم المح	Ruth A.	The Federal Land Bank	400170	197	6 1		ii ii	286	
	KRUSE		Marvin W. Phyllis E.	of Saint Paul	Mortgage 405065	Mar. 1975	19	T:30   I	MY.	423 392	E $\frac{1}{2}$ SW $\frac{1}{4}$ Sec. 26; NE $\frac{1}{4}$ NW $\frac{1}{4}$ ; PtSE $\frac{1}{4}$ NW $\frac{1}{4}$ Sec. 35, Tl2N, R4E. NW $\frac{1}{4}$ NW $\frac{1}{4}$ Sec. 14; NE $\frac{1}{4}$ NE $\frac{1}{4}$ & NW $\frac{1}{4}$ NE $\frac{1}{4}$ Sec. 15; SW $\frac{1}{4}$ SE $\frac{1}{4}$ Parcel of Land in Sec. 10; PT:SE $\frac{1}{4}$ SEc.1-10-4, etc.
	KRUSE		Lawrence H	Lawrence H. Kruse, etux	405065 Q.C.Deed 406214	1970	6	1	- !!	101	44 - 1 - 1 - 1 - 1 - 1 - 1 - 1 - 1 - 1 -
	KRUSE	I THE ARM BANK SAME TO AND PARTY TOTAL METERS AND AND AND AND AND AND AND AND AND AND	Paul G.	Marvin W. Kruse, etux	W. Deed 409153	Mar. 1976	17	8:30	AM	388 105	Pt: NE <sup>1</sup> <sub>4</sub> SE <sup>1</sup> <sub>4</sub> Sec. 17-11-4 w/except.etc.
	KRUSE	Janice L.		Lavern F. Kruse	Q.C.Deed 409154	Aug. 1976	5	2:05	PM	812 105	$W_{2}^{\perp}NE_{4}^{\perp}$ Sec. 33 $E_{2}^{\perp}W_{2}^{\perp}SE_{4}^{\perp}$ Sec. 28 $NE_{4}^{\perp}NW_{4}^{\perp}$ Sec. 33,Tlln,R4 $SW_{4}^{\perp}NE_{4}^{\perp}$ Sec. 28-11-4; $NE_{4}^{\perp}SE_{4}^{\perp}$ & $SE_{4}^{\perp}NE_{4}^{\perp}$ Sec. 32-11-4;
	KRUSE	Janice		Lavern Kruse	Q.C.Deed 410984	Aug.	5	2:05	- II		Pt: NWHAWH Sec. 33-11-4, etc. Pt: NEWSEN Sec. 20: Pt: NWWSWN Sec. 21: WANEWSWN
	KRUSE, Est.		Marie	Edward E. Kruse	Fin. Jdgmt 411148	Nov.	2	11:07 A	M	575	
	KRUSE, Est. by Per.R	ep.	Marie M.	Edward E. Kruse	W. Deed 411197	Nov.	10	8:30	AM		
	KRUSE	Carl H.	Mary Ruth A.	The Baraboo National Bank	C.R.E.S.Agt	Nov.	12	4:10	- 11		Lot 4 Blk 2 Wallace's Add. City Baraboo, etc.
	KRUSE		Marvin W.	The Federal Land Bank of_Saint_Paul	413435 Mortgage 416821	1977 Mar.	16	2:40	PM_		$E_{4}^{1}SW_{4}^{1}$ Sec. 26; $NE_{4}^{1}NW_{4}^{1}$ ; Pt: $SE_{4}^{1}NW_{4}^{1}$ Sec. 35, Tl2N, R4E
	KRUSE	Ervin W.		Russell H. Kruse, etux	W. Deed			10:30	AM A		Pt: SWLSEL Sec. 5, T9N, R4E (Assessor's Lot 5 Assessor's Plat Vil. Plain
		arold G., Car		The Federal Land Bank of Saint Paul	417776 Mortgage	1977 Sep	כו	10.15	Δλ	119	Pt: $SW_{\pm}^{1}NW_{\pm}^{1}$ Pt: $W_{2}^{1}SW_{\pm}^{1}$ Sec. 28; $S_{2}^{1}SW_{\pm}^{1}SE_{\pm}^{1}$ Sec. 29
	KRUSE	John M.	Lena D.		Mortgage 419637 C.R.E.S.Agt	1977	28	10:15 8:30	M	313 122 123	Pt: NEHNEH Sec.32 Land in Sec. 33, TllN, R4E  Lot 13 and Pt Lot 12 Block 3 Owen's Sub. Vil. Prairie
		Gloria Beverly E.	Robert E.	Farmers & Citizens Bank The Barahoo National Bank	425353	197	β			131	wizercest. Wi Sec. 19, Tlln, R6E, w/except. Pt: Ni
	KRUSE	Don H.		The Baraboo National Bank	Mortgage	Aug.	4	3:05	PM 	30	$SE_{+}^{1} Sec. 24$ , TllN, R5E

	LOCATE NAME BY D	EFERENCE TO VEYTAGE	GENERAL  SLE IN FRONT OF THIS SECTION.	INDEX-	-GR	AN		R			
FAULTIESS RECORD INDEX	LOGATE NAME BY R	- LILINGE TO KETTAE	I					t		H. C. MILLER CO., MILWAUXEE_Y-80394	-
SURNAME	GRANTOR  GIVEN NAMES A TO K	GIVEN NAMES L TO Z	GRANTEE	1. NO. OF INSTRUMENT 2. KIND OF INSTRUMENT	MONTH	DAY	RECEPTION HOUR	PART OF DA	2	DESCRIPTION OF LANDS	
. KRUSE	Beverly Don		The Baraboo National Bank		1978 Aug. 1978	4	3:05	P	131 1 34 134	Reel 131 Image 32  Pt: NW-NW- Sec. 10 and NE-NE- Sec. 9 and Pt: NW-NE-	
KRUSE, Etal		Ruth A.	Marian Patterson	427492 W. Deed	Nov.	2	1:30	PM	332	Pt: NW\(\frac{1}{4}\)NW\(\frac{1}{4}\) Sec. 10 and NE\(\frac{1}{4}\)NE\(\frac{1}{4}\) Sec. 9 and Pt: NW\(\frac{1}{4}\)NE\(\frac{1}{4}\) Sec. 9, T12N, R5E  Lot 3 Plat of Honey Creek Assessor's Plat 1 Tr	
KRUSE, Est. by Per.	RepAlfred		Robert L. Knudtson, etux	428292 W. Deed 429878	1978 Dec. 1979	5	2:00	PM	135 666 138	Lot 3 Plat of Honey Creek Assessor's Plat 1 Tn.  Honey Creek in SELSWL Sec. 18, TlON, R5E  NWL Sec. 14, NELNEL & NWLNEL Sec. 15; SWLSEL;	
KRUSE, Est. by Per.	Rep. Alfred	·	Lawrence H. Kruse, etal.	W. Deed	Feb.	27	.2:35	PM	266	Pt: SE <sup>±</sup> <sub>4</sub> SE <sup>±</sup> <sub>4</sub> Sec. 10, TlON, R4E, etc.	_10. h
KRUSE, etal .		Ruth Marvin W.	Wis. Dept. of Agriculture, Trade & Consumer Prot., et	430764 alFarm.Pres. 432972	1979 Apr. 1979	. 13	8:30	AN	139 543 143	NEជSW $\frac{1}{4}$ , NY ជSW $\frac{1}{4}$ , pt. SW $\frac{1}{4}$ SW $\frac{1}{4}$ , Sec. 13; pt. SE $\frac{1}{4}$ , Sec. 14-Pt. NE $\frac{1}{4}$ SE $\frac{1}$	-12-4. -4, etc.
KRUSE	Kathryn K. Frederick C.	Jr.	Karl F. Koch, etux	W. Deed	July	17	9:00	1 1	88	Lot 29 Ritz Corners Sub. in NWHNEH & SWHNEH Sec. 34 12- Lot 2 Cert Surv 1042 in Frac WSSWH	-6
KRUSE	Beverly E Don H		Anees Hemaidan, etux	437912 Land Contr 438780	1000			1	150	Lot 2 Cert Surv 1042 in Frac W2SW4 Sec 19 TllN R6E Tn Baraboo	
KRUSE, Estate .	Albert Beverly E.		Josephine Kruse Abr.  The Baraboo National Bank	Ord.Sum.Set. 439442	May 1980	15_	2:25_	PM	152 613 153 631	Pt. EZSWUSWUNEU, Sec. 1, Tlln, R6E. WZ Frac SWU Sec 19 Tlln, R6E pt. NZSEU Sec 24, Tlln, R5E	
KRUSE	Don H.		The Baraboo National Bank	C.R.EAgt. 440196	June 1980	23	3:10	PM	631 154	∥ ·	
KRUSE	Josephine Beverly E.		Doint 20 20 20 20 20 20 20 20 20 20 20 20 20	440484	1980		2130		155	Pt. E2SW4SW4NE4 Sec 1, TllN, R6E  Lots 2 & 1 Cert. Surv. 1042 Vol. 4 Page 1042 in	
KRUSE	Don H.	Ruth A.	The Baraboo National Bank The Federal Land Bank	442220	Aug.	20	8:5	AN	290 158	Frac. W2SW4 Sec 19-11-6 Tn. Baraboo, etc.  E2SW4, Sec. 26; NE4NW4, pt. SE4NW4, Sec. 35, Tl2N, R4	
KRUSE	Cindy Iou	Marvin_W	of_Saint_PaulBaraboo Federal Savings	Mortgage442345	1980	ΦI			<b>158</b>		E.
KRUSE etal	David_C	Ruth A.	and Loan Association State of Wis. Dept. of Ag,	Mortgage_ 442455	1980		_3:35		158.	Ict 6 Blk. 7 City Baraboo form. Adams.  NEUSWU; pt. NWUSWU; pt. SWUSWU; Sec. 13; pt. SEU,	
KRUSE, etal	•	Marvin W.	Trade & Con. Prot., etal	rarmpres	nec.		_0:30	MA		Sec. 14, T12N, R4E & pt. NE4SE4, 17-11-4 etc.	
				4							
	,				# - 1621 - 2.100 TM3 274, pr						
				A STATE OF THE RESIDENCE AND A STATE OF THE							
. ,											
		The state of the s								: · · · · · · · · · · · · · · · · · · ·	
											1
	-						<u> </u>				
	to the make parks, were an experience about about a consistion to the con-	a da row (quanta ao dada adapagata andara Albert de Polador Pare									and additional to a state of the state of th
									A series series		the control of the co
		THE REPORT OF THE PROPERTY OF							A addition from the control of the c		,
					Service violence resident to the same		i naku yar matakanaka		- managament open per service complete control de la complete contro		
	-										,
			· · · · · · · · · · · · · · · · · · ·								Principal de destruire sala de entago aguas escondamentos e experio en el tradicione
					l				Service Control of th		
		-									
	Colored Control to Market State Colored Colore										
	£										
		The second section of the second section of the second section of the second section of the second section of the second section of the second section of the second section of the second section of the second section of the second section of the second section of the second section of the second section of the second section of the second section of the second section of the section of the second section of the section of the second section of the sect									
											we are consigned and any of party areas a second second second
)—											
								+	TO SEE A CONTRACTOR OF THE SEE		
	· · ·										
					. 144						

ER CO., MILWAUKEE Y-88384 GRANTOR NO. OF INSTRUMENT DESCRIPTION OF LANDS GRANTEE GIVEN NAMES GIVEN NAMES . KIND OF INSTRUMENT 2. PAGE SURNAME HOUR MONTH A TO K L TO Z Lot 4 Block 2, Garyville Addition to the Village Evelyn L. 349273 1966 LACHMUND 11:00 AM 648 of Sauk City. Carl C. Sylvester A. Wipperfurth e tux W.Deed Apr. Part of Block 2, Cumming's Addition to the Village Evelyn L. Carl C. 351801 W.Deed 332 1966 Sept. 15 9:25 AM LACHMUND 276 of Prairie du Sac. Eagle Homes, Inc. 1967 ..353960 335 Roger C. Ruhland, etux Carl C. LACHMUND 495 338 ot\_5 & Pt\_Lot\_6, Blk\_2, Garyville Add to Sauk\_City. W.Deed Mar. -10:10 Evelyn L. .356208 1967 Carl C. LACHMUND Francis H. Neumaier, etux 609 W.Deed 21 2:25 PM Lot 2, Block 2, Garyville Add. to Vil. Sauk City. Aug. 356745 1967 339 Lot 1 Blk 1, Garyville Add to Village of Sauk City Carl C. Evelyn L. W.Deed Sept 375 LACHMUND Robert J. Shower, etux Lot 8, Part Lot 7, Block 2, Garyville Addition 359200 1968 *3*42. Carl C. Dr. Norman E. Wagner, etux LACHMUND W.Deed 8:30 637 to\_Village\_of\_Sauk\_City.\_\_ Apr. 353 554 Evelyn L. \_368065 1969 Forrest M. Zantow, etux W.Deed 368185 LACHMUND 2 10:10 AM Carl C. Dec. Lots 1 & 2 Blk "A" Carlyn Sub. Village of Prairie du/ Part Lots 1,2,3,4,5, Part Lots 6,7,8,9,10, Block A; Pt Lots 1,2,3,4,5, Blk B Pt Lots 6,7,8,Blck C ETC Carlyn's Sub.Pr.du Sac Evelyn Carl 353 648 LACHMUND Village of Prairie du Sad 11 8:30 AM Esmt. Dec. 368789 1970 354. LACHMUND Carl C. W.Deed Feb. 437 Sylvester A. Wipperfurth, 10 11:30 AM Lot #8 Blk 3, Garyville Add to vil. of Sauk City. 1970 356. 370135 tot 6, 7, 8, Block C, Carlyn's Sub. Village of Eyelyn L. LACHMU ND Gilbert Gasner 18 1:15 PM Warranty Deed May Prairie du Sac; Pt: NW SE Sec. 1-9-6. \_37054**0**\_ 1970 .356 William A. Clement Jr. etux 664 358 Lot\_6,\_Blk\_3\_Garyville\_Add\_to\_Village\_of\_Sauk\_City. LACHMUND Carl\_C. .W.Deed 10 4:40 PM June. 371526 1970 Lot 6, Blk 3 Garyville Add Village Sauk City. Carl C. Carl C. Lachmund, etux \_73\_ LACHMUND Affidavit 2:45 PM Aug. General Telephone Company of Wisconsin Pt: Lot 3 Block A. Carlyn's Subdivision (MISE) 1970 \_\_372370\_\_ 359... Evelyn 16 8:30 14 Easement\_ Oct. Sec. 1, T9N, R6E) Village of Prairie du Sac. AM LACHMUND Carl 372371 1970 Pt: Lot 4 Block A. Carlyn's Subdivision (NWaSE'a .. 359 General Telephone Company Evelyn Section 1, T9N, R6E) Village of Prairie du Sac. LACHMUND Easement \_8:30| AM| Carl Oct. 16 of Wisconsin Pt: Lot 5 Block A, Carlyn's Subdivision (NW SE Sec. 1, T9N, R6E) Village of Prairie du Sac. Evelyn Carl 372372 1970 . 359.... General Telephone Comapny LACHMUND Easement Oct of Wisconsin \_16 General Telephone Company 1970 Pt: Lot 1 Block B Carlyn's Subdivision (NWSE) \_372373\_ -359 Evelyn Section 1, T9N, R6E) Village of Prairie du Sac. LA CHMUND \_8:30|.AM Carl of Wisconsin Easeme nt\_ Oct. 16 \_\_17\_ Pt: Lot 2 Block B Carlyn's Subdivision (NW SE Sec. 1, T9N, R6E) Village of Prairie du Sac. .37.2374. 1970 --359--Evelyn General Telephone Company \_8:30|.AM|. LA CHMUND Easement. Oct. --18. Carl \_of\_Wisconsin\_ 16 Pt: Lot 3 Block B Carlyn's Subdivision (NWSE) General Telephone Company \_\_372375\_ 1970 --359 Evelyn Sec. 1, T9N, R6E) Village of Prairie du Sac. \_8:30|.AM|. LACHMUND \_Carl of Wisconsin Easement. Oct. \_19. Pt: Lot 4 Block B Carlyn's Subdivision(NW SE' .372376... 1970 -359 General Telephone Company Evelyn LACHMUND Sec. 1, T9N, R6E) Village of Prairie du Sac. 16 .8:30 AM Carl of Wisconsin Easement... Oct. Evelyn L. (Being Pt: NW4 SE4 Sec. 1-9-6) ...376271... 1971 LACHMUND Carl C. Donald Santo Lots 3,4,5,Blk A Carlyn Sub. Vil of Prairie du Sac-W.Deed July The Housing Authority of Evelyn 1972 Lot 4 except S 20 ft. & S 10 ft Lot 3 Blk 4 Gary-381683. .369 the Village of Sauk City LACHMUND ville Plat Village of Sauk City.
Lot 6,7,8,9, & 10, Blk A; & Lots 1,2,3,4, & 5,Blk B Carl C. Option June . .2.... 3:00 PM .70 · Evelyn L. 382617 1972 369. LACHMUND Carl Herman Statz, etux July 14 11:00AM W.Deed 660 all Carlyn's Sub Vil Pr.du Sac Being Pt: NW SE 1-9-5. Plat of Sauk-City \_383143.. 1972 .370 Evelyn LACHMUND Carl\_C. David\_A.Fluegel,\_etal W.Deed\_ \_Aug•. 8-1-3:45 PN \_\_290\_ Lot\_#4\_except\_S\_20\_ft\_&\_S\_10\_ft\_Lot\_3\_Blk\_4\_Garyville

CO., MILWAUKEE Y-88384 GRANTOR DATE OF RECEPTION 1. BOOK DESCRIPTION OF LANDS GRANTEE GIVEN NAMES GIVEN NAMES 2. PAGE SURNAME . KIND OF INSTRUMEN MONTH HOUR A TO K 351209 Release 1966 (Rel. of Gift Tax Lien) Assessor's Lot 276 of the 331 Murrel C. 8 Ernest Roloff, etux 8:30 AM Ass. Plat of City of Rdbg. & now Roloff's Add. LANGE Aug. 408 33**1** 351301 1966 LANGE, Etal John W. Murrel Roy Rammelt, etal 531 12 1:20 PM Volume 122 of Deeds on Page 568. Agreement Aug. 331 Part Lot 12; Part Lot 11, Block 2, Original Plat, 1966 351303 Village of Spring Green.
Property in the Village of Rock Springs, all in the Ruby Graham Dorothy Reiger LANG W.Deed 12 1:20 PM 534 ug. 1966 236 351313 Mortgage Donna Jean Kendall B. First National Bank and 12 3:20  $W_2^{\frac{1}{2}}$  of  $NW_4^{\frac{1}{4}}$  Sec. 33, Tl2N, R5E. 412 LANGE Trust Company of Baraboo Aug. 1966 .35160**3**. Nellie DuBois William J. Egerer, etux LANGE W.Deed Aug. 96 Pt: Lot 5, Blk 4, Wallace's Add to City of Baraboo Wisconsin Department of L967 .240. .354570. Dorothea Mac Arthur Veterans Affairs Lot\_3.\_Blk\_13\_Clarks\_2nd\_Add\_to\_City\_of\_Reedsburg. LANGE -58 Mortgage. Apr. 27 2:50 PM 1967 337 \_355137\_ Murrel John R. Prosser, etux t: Lots 11 & 12, Blk 34, Baraboo formerly Adams. John W. LANGE, ETAL 3:00 PM ...269 June Land\_Cont\_ Lot 3, Block 10, Village of Lyons in Township of Bonnie Dennis Baraboo Federal Savings \_355374\_ Mortgage 240 1967 732 LANGE 22 2:30 PM Baraboo, now being the Vil. of West Baraboo. and Loan Association . June Emanuel Evangelical United 357941 1967 .341 Brethren Church of Baraboo Affidavit 359008 167 342 Lot 1 & E 39 Ft Lot 2 Blk 23 City of Baraboo/Adams John W. Déc. 1968 2:40 PM LANGE 19 W.Deed 22 LANGE Dorothea MacArthur LeRoy T. Hinze, etux 8:30 AM Lot 3. Block 13, Clark's Second Add; City Reedsburg. Mar. 477 1968 342 683 359260 Part SE | NE | Sec. 9, TllN, R5E; LANGE, Estate Clara Hazel Albers, etal Apr 1968 11:00 F.Jdt. 343 Adeline Clifford 359505 Part SE4 NE4 Sec. 9, TllN, R5E; Rudolph Fluegel Apr. 210 LANGE, Etal W.Deed 4:15 PM 245 First National Bank and 359579 3:20 PM 390 Pt: NE4 NW4 SE4 Sec. 2, TllN R6E. Trust Company of Baraboo Mortgage May LANGE Blandine M. Waynce C. State of Wisconsin, Dept. .359580. 1968 245 Wayne C. of Veterans Affairs LANGE Blandine M. Pt: NE' NW' SE' Sec. 2. TllN R6E. 3:20 PM May ...393. Mortgage\_ Reedsburg. .360374\_ 1968 \_ 344. Mary K. Held LANGE Dorothea  ${ t MacArthur}$ Lots 8, 9, & 10, Blk 13, Clark's Second Add City of W.Deed June-303 -360984 1968 -345 -W.Deed Lot.3.&.S.5/6\_Lot-4-Blk-34-Village-of-Sauk-City. LANGE. Homer L. Randall, etux July-\_30|-1:45-PM----80 Clarence\_J The First National Bank and \_362429-1968 -21ı8. Donna Jean Pt: W NW4 Sec. 33 T12N R5E.Pt: S NE4 SE4 21-12-5 LANGE 15-1:55-FM Kendall P. Trust\_Company\_of\_Baraboo Mortgage. Oct. -518 250 Lot 12 Blk 1, Bloom's Add to North Freedom, being 1969 ..364054. Mortgage\_ LANGE 25 8:45 Pt:\_SENE4\_Sec.\_2-11-5.  $^{
m Mary}$  C. Bank of North Freedom -Feb. AM \_374. 365089 .350. 1969 Bonnie Lot\_3 Blk\_10 Village\_of\_Lyons\_now\_Vil.W.Baraboo. \_W.Deed May 12 11:10 \_AM ...96 Dennis Robert M. Donner, etux\_ ..365265. 1969 350 Raymond C. Shimniok, etal LANGE, Estate By Adm. Harold May SW SE Sec. 4: No NE Sec. 9, all Tiln RSE. 257 Adm.Deed Bonnie J. \_365827\_ 1969 252 LANGE Dennis A. International Homes, Inc. Farmers & Merchants Bank Mortgage\_ June-.27.1.8:30\_AM\_ -258 Pt:\_NW4-SW4-Sec.-20,-T12N-R7E. burg Audrey P. 1969 252 - 366344. 598 **353** W 6 rods Lot 8 Mott's Second Add to City of Reeds. 29 8:30 LANGE Evan J. Reedsburg July 1969 | AM Mortgage 367864 Iillian W. LANGE 12 Melvin Sr. Marjorie L. Fish W.Deed Nov. 3:00 PM 370 Lot 7, Block 1, Brown's Add., City of Baraboo. 254 \_368572 1970 LANGE Cooper Ruth. Wisconsin\_Finance\_Corpora 16 2:05 PM -582ion\_Mtg. Jan. Lot-1-Blk-17-,-Plat-of-Lyons,--etc. 370707 Mortgage 1970 256 382 LANGE Pt: NW SE, SW SE Sec. L. Tl2N R7E In Fairfield Dorothea M. MacArthur Russell Van Hoosen, etux 4:15 PM June Bonnie J. Baraboo Federal Savings an 372112 1970 .257. LANGE Dennis A. Loan Association Mortgage\_ 25. \_3:55. PM Pt: NW4 SW4 Sec. 20, T12N R7E .59**1** Sept. 50 year lease on land in Bluffview Courts on which Apt. 14, Bldg. 1 is situated. 1971 .362 \_\_375296\_ May... .8:30.AM LANGE, Estate Armin E. Arthur Lange, etal Fin.Jdgmt. .31 Undivided 1/4 int in Apt 14 Bldg 1 Bluffview Courts ..375381\_ 1971 .362 ANGE Bill\_of\_SaleJune 2 8:30 AM 89\_ rown\_of\_Sumpter.\_ Irthur Dorothy A.Atkinson Assignment, Acceptance & Consent of Asssignment ...375382.... \_∥1971 Alma 2 8:30 AM See record. (Apt 14 Bldg I Bluffview Courts.) ANGE Arthur Dorothy A.Atkinson ssign.Lease June Undivided 1/4 int in Apt 14 Bldg I Bluffview Courts . 375383 ..... 1971 362 Fill of Sale June 8:30 AM Town of Sumpter. Hazel Dorothy A.Atkinson 92 Otto ANGE Assignment, Acceptance & Consent of Assignment .375384 ...... 1971 See record (Apt 14 Bldg I Bluffview Courts.) Hazel Dorothy A.Atkinson Otto 8:30 AM 93 . sign.Lease! June .375385 .... 1971 362 Undivided 1/4 int in Apt la Bldg l Bluffview Courts, own of Sumpter. Bill of Sale June 2 8:30 AM .95. Paul\_W. Dorothy A.Atkins on LANGE Assignment, Acceptance & Consent of Assignment 362 PaulW. Dorothy A.Atkinson See record (Apt 14 Bldg I Bluffview Courts.) 8:30 AM ssign.Lease June 2 .96 ANGE 362 Undivided 1/4 int in Apt 14 Bldg 1 Bluffview Courts \_375387 \_\_\_ 1971 Bill of Sale June 2 8:30 AM Max... orothy A. Atkinson .98. Town of Sumpter ..... ANGE. Assignment, Acceptance & Consent of Assignment Mildred 375388 \_\_\_ 1971 .362 Dorothy A. Atkinson See record (Apt 14 Bldg 1 Bluffview Courts) Max ssign.Lease June ANGE 263 377126 1971 Baraboo Federal Pt: Wase Sec. 4, Tl2N, R7E. MacArthur Dorothea Aug. LANGE Savings & Loan Association \_Mortgage 2:55 PM 2 31 364 377300 W.Deed 1971 Lot 12 Blk 1 Bloom's Add to Vil of North Freedom. 149 Sept Clarence M. Vorndran, etux 9 10:50 AM LANGE Mary C. 37.9042\_ 1971 264 Bonnie J. Baraboo Federal Savings Mortgage Dec. 13 2:45 PM 662 Pt: NW SW Sec. 20, Tl2N, R7E. and Loan Association Dennis A. LANGE .266 Kathleen M. United States of America \_380235\_ 1972 Donald T. LANGE 'armers Homes Administratidh .Mortgage. Mar. 15 1:35 PM ..125 W3/4 Lot 11, Block 1, Peck's Sub., City Baraboo. 36073h 380706 XXXX XXX XXXXXXXXXX xxxxx 368 **Laxine** <u>. acaaratkakakatelekacekinnakakikekikekalekakakakaka</u> 1972 W. Deed 137 368 19 2:35 PM Pt:SW4 SW4 Sec. 36, Tl2N, R6E. Apr Murrel C. Roland L. Blakewell, etux LANGE, Etal John W.\_\_ 381545 1972 26 3:45 PM 711 Pt: Waseawa Sec. 34, Tl2N, R5E, etc.
Lots 13 & 14 Block 3, Dells Manor in the Town of Affidavit May John W. Hugo Jolitz LANGE 268 1972 382020 June 19 8:30 AM .33 Delton. Mortgage Richard W. Bank of Wisconsin Dells LANGE Eleonore\_H. 369 \_382400\_ 1972 Clarence . Lang Farmers & Citizens Bank LANG 532 268 July 1972 Evelyn R. Richard\_W. 5-W.Deed -\_11:20 AN Pt: Lot\_3, Pt: Lot\_4, Blk\_56\_Orig\_Plat\_Vil\_Sauk\_Chty \_382401\_ Clarence J. LANG earl M. Sauk City Mortgage July 1972 Pt: Lot 3 & Pt: Lot | Blk 56 Orig Flat Vil Sauk Cilty 358 382402\_ 369 Pt: Lot 3 & Pt: Lot 4 Blk 56 Orig Plat Vil Sauk City Clarence J. Pearl M. Richard W.Lang, etux July 1972 -533.... -370. 5 11:20 AM Land\_Cont. LANG\_ 382982\_ Lots 6 & 7 Blk. 13, Clark's Second Add. City Reeds-LANGE Dorothea MacArthur .8:30\_AM Winfried P. Bartz, etux \_W.\_Deed\_ Aug. \_160\_\_burg,\_etc.

Ruth M.   Branigar Lake Properties   383732   1972   269	eck's Add. City of Baraboo.  Blk 31, Baraboo formerly Adams.  1, Tl2N, R6E.  -21, Tl3N-R6E.  chorn Addition of Branigar's
SURNAME  GIVEN NAMES A TO K  Ruth M. Walter J.  Branigar Lake Properties of Wisconsin, Inc.  Mortgage Aug. 31. 12:05 PM 710 Lot 606 Rhine Add 384,463 1972  LANGE, Estate  Hilda L.  William A. Lange  LANGE, Etal  John W.  Murrel  John R. Prosser, etux  Nellie DuBois  Richard A. Barreau, etux  Ruth M. Wacarthur  Branigar Lake Properties 383732 1972  Mortgage Aug. 31. 12:05 PM 710 Lot 606 Rhine Add 384,463 1972  371  Lange  John R. Prosser, etux  Nellie DuBois  Richard A. Barreau, etux  Nellie DuBois  Richard A. Barreau, etux  Routh M.  Month Day  HOUR PART ANORTH DAY HOUR PART ANORTH DAY HOUR PART ANORTH DAY HOUR PART ANORTH DAY HOUR PART ANORTH DAY HOUR PART ANORTH DAY HOUR PART 2. PAGE  3. PAGE  3. PAGE  3. PAGE  3. PAGE  3. PAGE  3. PAGE  3. PAGE  3. PAGE  4. PAGE	Branigar's Dutch Hollow Lake Sub.  T12N, R7E.  ck's Add. City of Baraboo.  Blk 3l, Baraboo formerly Adams.  1, T12N, R6E.  -21,-T13N-R6E  rhorn Addition of Branigar's Sub.
LANGE   Walter J.   Of Wisconsin, Inc.   Mortgage   Aug.   31   12:05 PM   710   Lot 606 Rhine Add   384463   1972     3:45 PM   572   Pt: Wast   Sec. 4, 384633   1972     371   Lange   Lange   Lange   Savings and Loan Association Mortgage   Oct.   2   3:45 PM   572   Pt: Wast   Sec. 4, 384633   1972     371     1972     371     1972     372     1972     10:00 AM   21   21   21     21   21   21     21   21   21     21     21     21     21     21     21     21     21     21     21     21     21     21     21     21     21     21     21	Tl2N, R7E.  eck's Add. City of Baraboo.  Blk 3li, Baraboo formerly Adams.  i, Tl2N, R6E.  -21,-Tl3N-R6E  rhorn Addition of Branigar's Sub.
LANGE Dorothea M. MacArthur Savings and Loan Association Mortgage Oct. 2 3:45 PM 572 Pt: WSE4 Sec. 4, 384633 1972  Ahr Cert. Oct. 10 10:40 AM 528 Land in Blk. 3, Pe 12	eck's Add. City of Baraboo.  Blk 34, Baraboo formerly Adams.  4, T12N, R6E.  -21, T13N-R6E  rhorn Addition of Branigar's Sub.
LANGE, Etal John W. Murrel John-R. Prosser, etux W. Deed Oct. 24 10:00 AM 21 385210 1972  Nellie DuBois Richard A. Barreau, etux W. Deed Nov. 1 11:05 AM 145 Pt: Sw Sw Sw Sec. 34 385782 1972	Blk 3l, Baraboo formerly Adams.  1, Tl2N, R6E.  -21, Tl3N-R6E  rhorn Addition of Branigar's Sub.
LANGE   Nellie DuBois Richard A. Barreau, etux   385210   1972   372   372   145   Pt: SW SW Sec. 31	-21,-T13N-R6E rhorn Addition of Branigar's Sub.
	chorn Addition of Branigar's Sub.
	Sub.
LANG Darlene J.   Walter, Jr.   of Wisconsin, Inc.   Mortgage   Feb. 15 10:30 AM 426   Dutch Hollow Lake	12, T9N, R5E, Town Troy.
390689    1973	DION DIZE DE
391929   1978     378	City Baraboo, form. Adams.
LANG. Ptff. Clarence J. Pearl M. Richard W. Lang, etal Lis Pens. Feb. 8 8:30 AM 251 4 Blk 56 Orig. Pl	on page 533. Pt: Lot 3 and Pt: Lot Lat Vil. Sauk City.
	n_AddBranigar's DutchHollow Lake Sub
LANG Darlene Walter Jr. Branigar Lake Properties 393958 1974 280 Lot 299 Matterhor Mortgage Mar. 1 10:05 AM 258 Hollow Lake Sub.	n Addition of Braniga's Dutch
LANG, Plaintiffs Clarence J. Pearl M. Richard W. Lang, etal, Dfdts. Jdgmt. June 11 1:57 PM 12 Pt. lots 3 & 4, B	
Ruth M Branigar Lake Properties 397747 1974 384 LANGE Walter J. of Wisconsin, Inc. W. Deed Sept. 23 10:00 AM 580 Lot 606 Rhine Add	. Branigar's Dutch Hollow Lake Sub.
397912   1974   284	ortgages_on_page_123
The Four Lakes Council, 399166 1974 386  LANGE John W. Murrel C. Boy Scouts of America Q.C.Deed Dec. 30 3:40 PM 228 Pt. SEASEA, Sec.  Production Credit 72027 1975 Supplies, livest	17-11-6ock, feed, grain, machy., equip.,etc.
LANGE . William Association of Baraboo Fin. St. Feb. 24 2:30 PM FILED SELNWL, SWLNEL, NWLN Lois N. 401320 1975 388	$E_{\mu}^{1}, NE_{\mu}^{1}NW_{\mu}^{1}$ , Sec. 28, T14N, R2E, Juneau Co.
405616 1976 100	3 of Deeds on page 561 Blk 14 City Baraboo form Adams
407132 1976 102	
LANGE, Estate Frederick E. Alta Lange Jt. Prop. June 8 9:00 AM 908 Volume 285 on pag	
Milton H.  LANGE  Lois N.  The Baraboo National Bank Mortgage June 10 4:00 PM 33 Lot 6 & Pt: Lot 7  Lois N.  407924 1976   104   33 Lot 6 & Pt: Lot 7	Blk 4 Victory Heights City Baraboo
LANGE   Milton H. Brian A. Menue, etux   W.Deed   June 15 12:25 PM   173   Lot 7, Blk. 9, Cit 408911   1976   105	
412753   1977   111	Bender's Add. Vil. Rock Springs
413143   1977   111	3 Dells Manor Tn. Delton
State of Wisconsin, Depart 415144 1977 115 Land in City of H	Reedsburg - See Record
<del></del>	Sec. 4, Tl2N, R7E, Tn.Fairfield
LANGE, Etal	
LANGE   Blandine M.   Wayne C.   Works Commission   Agreement   Sep. 9 8:55   AM   218   Pt: NE <sup>1</sup> / <sub>4</sub> SE <sup>1</sup> / <sub>4</sub> Sec. 2, 420148   1977   122   Lots 167, 168, 168	TllN, R6E, City Baraboo 9 Hiawatha Sub. Lake Delton, etc.
LANGE       Eleonore H.       Richard W.       James N. Vendegna       Land Contr. Dec. 22 8:30 AM 875	of Reedsburg - See Record
LANGE Melville City of Reedsburg Esmt. Apr. 12 8:30 AM 328 Pt: Lot 3 Blk 5	Pitus Add. City Reedsburg
LANGE Eugene G. Sylvia M. Dale C. Davig, etux 426800 1978 133 204 Lot 4 Raven Add.  Bonnie J. Bonnie J.	Lake Redstone Sub.
LANGE Edward A. Farmers State Bank Mortgage Oct. 6 8:30 AM 312 Pt: NW\(\frac{1}{4}\)SE\(\frac{1}{4}\) Sec. 5	5, Tl3N, R2E, Tn. Woodland
428990 1979 136	x 24 Orig. Plat Vil. Sauk City, etc. 3 Dells Manor Vil. Lake Delton
LANGE Ellen Steven Roger A. Friede W. Deed Jan. 24 8:30 AM 355 Land in City of 1	Reedsburg - See Record
1,00(23	k 24 Orig. Plat Vil. Sauk City, etc.
LANGE Donald T. Wisconsin Finance Corp. Mortgage Feb. 15 9:30 AM 875 Pt: Lot 11 Blk 1	Pecks Sub. City Baraboo
LANG Carol Lawrence A. Eric H. Breunig Land Contr. Mar. 7 1:45 PM 492 Pt: Lot 1 Blk 24 430063 1979 138 Pt. Land in City	Orig. Plat Vil. Sauk City, etc. of Reedsburg. Reel 115 Image
LANGE       Ellen       Steven       Steven J. Lange, etal       Affidavit       Mar.       8       10:25 AM       523       226. Reel 115 Ima         LANGE       Blandine M.       Wayne C.       Loran G. Fernstaedt, etum       W. Deed       Apr.       17       10:15 AM       645 Pt: NELNWLSEL Sec.	The state of the s
LANGE Blandine M. Wayne C. The Baraboo National Bank Mortgage Apr. 20 1:45 PM 788 Pt. NETSET. Sec.	2-11-6 City Baraboo.
	e Square Condominium in L2N, R6E, City Baraboo

	_	
٦	36.	_ ^

G	RANTOR			1, NO. OF INSTRUMENT	DATE	OF R	ECEPTIO	N	1. воок	75557775101 05 14475
SURNAME	GIVEN NAMES A TO K	GIVEN NAMES L TO Z	GRANTEE	2. KIND OF INSTRUMENT	монтн	DAY	HOUR	PART OF DAY		DESCRIPTION OF LANDS
ANGE	Blandine M.	Wayne C.	The Pershap Notional Bank	434088 C B E S Aget	1979 _Aug.	21	1:50	DM.	144	Pt: NE <sup>1</sup> / <sub>4</sub> SE <sup>1</sup> / <sub>4</sub> Sec.2,TllN,R6E, City of Baraboo.
		wayne C.	The Baraboo National Bank			1 1		ļ	145	
NGE, Estate	Cooper J. Elizabeth J.		Ruth Lange United States of America,	App.Tr.Prop 435995	1979		4:00		394 148	Vol.255,page 111; Vol.237,p.213.
NGE	Brent D.		Farmers Home Administration	n Mortgage 436054	Nov. 1979		2:30	PM_	148	$E_{\overline{2}}^{\frac{1}{2}}E_{\overline{2}}^{\frac{1}{2}}$ Outlot 4 Litchfield now City Baraboo.
NGE	Darol W	Shirley E	The Reedsburg Bank	Mortgage 439730	Nov 1980	_30	_10:45	A		Lot 13 Blk 2 Mackey's Second Add City Reedsburg
NGE	Iora Schilstr	<u>k</u>	June E. Mathewson United States of America	Pr of Atty	July 1980	10	3:15	PM	129 155	Power of Attorney - See record
NGE	John V.	Michelle L.	Farmers Home Administration	m Mortgage	Aug	12_	10:4	AM.	18 155	Lot 25 First Add. Ritz Corner Sub. Vil. West Bar
NGE, by Atty-in-fac	tIora M. Schi	.lstra	Carlton W. Schultz, etux	Land Contr.	Sep. 1980	2	12:5	PM	692 159	pt. Lots 4 & 5 & 6 Blk 12 City Baraboo
NGE	Donald T.		Wisconsin Finance Corporat	ion Mtg.	Dec.	10	9:30	AM	105	Pt. Lot 11 Blk 1 Peck's Sub. City Baraboo
ANGE, Etal	Kenneth I.		Elizabeth Evenson, etal	442963 Amend. Decl	19 <b>8</b> 0 • Dec	30	3:00	PM	107	First Amendment to the Oirginal Declaration of Northridge Square Condominium
	anny recorded as proportional rate of the differentiation on to to to						, <u>-</u> -, -,			
		e de sottagenta que naturalmente entre est es en en en en en en entre en en entre en en entre en en entre en e								
			· · · · · · · · · · · · · · · · · · ·							
		* 7 * 6 * Mile Annew Mandaughing (1940 (19								
	A AND MARKET THE PER STRAINS AND AN ADVANCE OF THE PER STRAINS AND ADDRESS OF THE PER STRAINS									
and the first that the second	infinitely for a a few manufactures of the second of the s	F - No Association and a confidence of a community of a community continuous and a community of the continuous and a confidence of the continuous and contin			, ,					
	11 Marie - Las Management accesses						-			
						<u>                                     </u>				
						an dissolistancini		at 1 more no. 14		
	A TANK TO AN ADMINISTRATION OF PARTIES AND ASSESSMENT OF THE ASSES						. ,			
	and the same companional chairs considerate and interesting the same party.								-	
							~			
										)
				Accomplisation of a first or a final discount of the firs						
propriedingstonerstand on an experience below the control of the make the second of the control of	and a second and a second , a st									
otto o se se sense e e e e e e e e e e e e e e		* P** P* 1 * 1 * 1 * 1 * 1 * 1 * 1 * 1 *							-	a a second of the second of th
	- Marie and controlled the second sec			11 11 11 11 11 11 11 11 11 11 11 11 11						
					<b> </b>					
	and a contract transfer of the contract of the	78 T PAP A 18 NO SECURIO COM QUANTIFICATION COMPANY								
							,			
	and a manufact file for the first file file file for the file file file file file file file fil		`					.		
						-				
	AND ADMINISTRAÇÃO CONTRACTOR COM CASO AND CONTRACTOR AND CONTRACTOR CONTRACTO								a dala a dala a mandalata da dala a mandalata da da mandalata da manda	
						-		-		
·	-					-				
· · · · · · · · · · · · · · · · · · ·							Boots was appear	. ,		
		·								
			<u> </u>						49 ANTONIA COMPANIA MARIANTANIA ANTONIA MARIANTANIA ANTONIA MARIANTANIA ANTONIA MARIANTANIA ANTONIA MARIANTANIA	



LOCATE NAME BY REFERENCE TO KEYTABLE IN FRONT OF THIS SECTION.

	FAULTLESS_RECORD_INDEX								11		H. G. MILLER CO., MILWAUKEE - Y-98787
	SURNAME	GIVEN NAMES A TO K	GIVEN NAMES L TO Z	GRANTEE	1. NO. OF INSTRUMENT 2. KIND OF INSTRUMENT	l 1	OF RE	HOUR	———	1. BOOK 2. PAGE	DESCRIPTION OF LANDS
	LaRUE, Estate	Bernard	χ.	Mamie LaRue	354700 Sum.Set.	1967 May	9 1	0:15	AM	336 574	Lots 1, 2, 3, 8, 9, and 10, Block 11, Village of Ironton.
	LaRUE		Mamie	William H. Brown, etux	361716 Land Cont.	1968 Sept. 1969	i	İ	ij	345 688	all Sec.16, T12N RTE NE4 SE4; SE4 NW4; SE4 NE4 SW4 NE4; Pt:NE4 NE4/
	LA RUE, Estate		Pauline	Bernard LaRue, etal	364146 A, F. Jat.	1969 <b>M</b> ar 1969	24	3:10	PM	348	Lot 1 Block 12, Add. to Vil. of Ironton, etc
	LA RUE		Mamie	Beimard LaRue, etux	Affdt.	Mar. 1969	10	2:15	РМ	21 349	Land in Sections 15 & 16, T12N, R3E;
	IA RUE, Est. by Ad.			Mamie LaRue	364201 Ad. Deed 364202					27 349	Undivided 2/3 Int; Part NESW Sec. 15, T12N, R3E; E-NWSW 15-12-3-Pt; Pt NESW 15-12-3;
	LA RUE		Mamie	Robert A. Kahn, etal	L.Cont. 403083	Mar. 1975	ı i	i	ij	29 390	Land in Sections 15 & 16, Tl2N, R3E;
•	LA RUE	Deborah L.		Robert A. Kahn, etux Production Credit	W.Deed 406839	Sep. 1976	15	8:30	МА	290 102	Pt. $NW_{\overline{4}}^{1}NW_{\overline{4}}^{1}$ & $SW_{\overline{4}}^{1}NW_{\overline{4}}^{1}$ , Sec. 15-12-3, Town Ironton.
	LA RUE	Daniel J.		Association of Baraboo	Mortgage 412023_	Apr.	. 20	2:12	PM	1 345 110	Pt: Lots 5 & 6 Mackey's First Add. City Reedsburg Pt: NELNEL; SINEL; NELSEL; SELNWL Sec. 16; WINWL; WI
	LA RUE		Mamie Mamr	Robert A. Kahn, etux  Maurice W. LaRue, etal	W. Deed 413994 W.Deed	Dec. 1977		8:30 2:42 I	AM MG	113	$NW_{\frac{1}{4}}^{\frac{1}{4}}SW_{\frac{1}{4}}^{\frac{1}{4}}; Pt: E_{2}^{\frac{1}{2}}NW_{\frac{1}{4}}^{\frac{1}{4}}SW_{\frac{1}{4}}^{\frac{1}{4}}; Sec. 15, Tl2N, R3E, etc.$ $E_{2}^{\frac{1}{2}}NW_{\frac{1}{4}}NE_{\frac{1}{4}}^{\frac{1}{4}}; pt. NE_{\frac{1}{4}}NE_{\frac{1}{4}}^{\frac{1}{4}}; Sec. 16-12-3 etc.$
	LA RUE LA RUE, Etal Intr. P	tff. John B.	Mary	Wisconsin River Develop- ment Corp. etal Dfdts.	418711 Lis Pend	1977				5_ 277	Pt: SE <sup>1</sup> <sub>4</sub> SE <sup>1</sup> <sub>4</sub> & SW <sup>1</sup> <sub>4</sub> SE <sup>1</sup> <sub>4</sub> Sec. 18 and NE <sup>1</sup> <sub>4</sub> & Gov. Lots  1 & 2 Sec. 19, T8N, R4E, etc.
	ny rione noar imprie	orre " comi ne									
	A										
								;- · ·			
			· · · ·				_			1	
	<i>y</i>	<u></u>	· · · · · · · · · · · · · · · · · · ·								
		- 							_		
										-	
	- / - <del>-</del> /		A V								
		<del></del> .									
		·							.	•	
			- · · · · ·								
······································											
					TO THE CONTRACT OF THE CONTRAC						
· · · · · · · · · · · · · · · · · · ·			, * <u>-</u> "-				•	*			
			v								
										,	
· · · · · · · · · · · · · · · · · · ·										Agency to the little Medical States and a state of	
		-									
				·			_				
			-								
				,						<u></u>	
,		THE EXPOSES THE PARTY OF THE PA							- !!		
								a water or a transfer			•
		The state of the s		*							

CO., MILWAUKEE Y-88384 GRANTOR DATE OF RECEPTION 1. BOOK NO. OF INSTRUMENT DESCRIPTION OF LANDS GRANTEE GIVEN NAMES GIVEN NAMES 2. PAGE SURNAME . KIND OF INSTRUMEN HOUR **А ТО К** L TO Z 233 392 348506 1966 LEE Robert E. Baraboo National Bank Pt: SW SW Section 25, Tl2N, R6E. ETC. Barbara 28 4:15 PM Mortgage Jan. 328 348760 1966 LEE Doris Lawrence G. Wisconsin Tele phone Co. 144  $N_{\frac{1}{2}}^{\frac{1}{2}}$  of the NW $\frac{1}{4}$  of Sec. 3, Tl2N, R6E. Feb. Easement 23 1:30 PM 1966 330 350491 Q.C.Deed Edith M. Kenneth D. 436 Part SW Corner SW NW Sec. 9, TllN, R7E. 27 9:35 AM LEE June Selma Lynch 353273 1967 334 LEE Barbara Robert E. W.Deed ..380. John M. Sprecher, etux Jan. 2:50 PM Pt:\_Standard Sec.\_25, Tl2N\_R6E. 353813 1967 Edith M. 335 339 Pt: SW NW Sec. 9. TIIN R7E V.Deed Feb. Kenneth D Jerry K. Lee etux LEE 335. Edith M. 353814 1967 Richard L. Lee W.Deed \_340. Pt:\_SW4\_NW4\_Sec.\_9, TllN\_R7E. LEE Kenneth\_D. Feb. .353815 1967 .335 Edith M. 24 11:00 AM \_341 Pt\_SW NW Sec. 9, TllN R7E. W.Deed Feb. Kenneth D Hank W. Lee, etux 353816. 1967 335... Edith M. 342 241 W.Deed 24 11:00 AM Pt\_SW4 NW4 Sec. 9, TllN, R7E LEE Kenneth D. Robert K. Lee, etux 355668 Edith Lot 7 & 8, Block 1, Hill's Add., City of Baraboo. Baraboo National Bank 14 2:35 July PM 286 IEE, Etal Kenneth Mortgage 338 1967 Nancy L. 356344 W.Deed ·757 Pt: Swa Nwa Sec. 9. TllN R7 Kenneth D. Lee, etux Aug LEE Robert K 339 Edith Kenneth 356486 1967 LEE Lillian Quindt, etvir 7 1:10 Lots 7 & 8, Block 1, Hill's Add., City Baraboo. W.Deed Sept. 339 1967 356879 Part SW4SW4 Sec. 25, Tl2N, R6E; City of Baraboo; City of Baraboo Barbara Robert E. 0ct. 1968 -515 248 11:10 AM W. Deed (for street and sewer purposes) 362148 Household Finance Corp. LEE Francis H. Laura May Lot 8, Block 2, Village of Valton. 284 8:30 AM Oct. Mortgage 1969 352 378 367096 Reinhold A. Gehrke, etux Pt: SW Sw Sec. 36, Tl2N R6E. Sept 4:05 PM LEE Carol W.Deed 255 651 Farmers State Bank, 369970 1970 May Lot 8. Blk 2. Village of Valton rancis H. Laura May Hillsboro  ${ t Mortgage}$ 370597 1970 356 Pt: SW4 SW4 Sec. 25, T12N R6E 705 Robert E. Alvin Wilzewske, etux 15 4:45 PM LEE <sup>3</sup>arbara W.Deed June. 1971 \_374399. LEE The Baraboo National Bank Jerry K. Sharron 31 2:35 PM Pt: SW4 NW4 Sec. 9, Tlln H7E Mortgage\_ Mar. \_101. 374898\_\_\_\_ W. Deed \_361 425 Edith M. Kenneth D 1971 | 11:4dAM| Frederick J. Liebhaber, etux May Pt: SWANWA Sec. 9, TllN, R7E. LEE 260 375037 1971 May Mortgage LEE Patricia The Baraboo National Bank 111:10 PM 559 Hank W. Pt: SW4NW4 Sec. 9, TllN, R7E. 1971 375145 18 2:25 PM 638 The Baraboo National Bank Pt: Saswaswa Sec. 25, Tl2N, R6E. Barbara Robert E. Sub. Agmt. May 262 376597 1971 Pt: SW NW Sec. 9, TllN, R7E The Baraboo National Bank 3 9:40 AM 304\_ LEE Sharron Mortgage\_ Aug. Jerry K. -376814. 1971 .363 W.Deed 377037 W. Deed LEE, Etal Ida Marjorie Mary Esther Howard P. Hanson, etux 490 363 Pt: Wa NEW Sec. 2, TllN R6E Aug. 1971 13 11:10 AM 11:45 AM 642 27 LEE Barbara Robert E. John D. Imray, etux Aug. Pt: SSW SW Sec. 25, Tl2N, R6E Circus City Funland Park, Inc. 377122 1971 .363 \_717 <sup>L</sup>orraine Pt: SE4 SE4 Sec. 11, T11N R6E. rm. Baraboo Coin Machine Co Inc. W. Deed 31 \_2:25 PM LEE. Raymond .Aug. Hortense G. Lot 411 Summit Addition of Branigar's Dutch 378881 Mortgage Branigar Lake Properties 3 9:40 AM Carlton J. Hollow Lake Sub. of Wisconsin, Inc. .265 1972 .380037. Laura May Household Finance Corporation Mortgage Francis H. \_8:30.AM 719 Lot\_8\_Blk\_2\_Village\_of\_Valton Mar. State of Wisconsin Department 381394 368 1972 NENE NE Sec. 21, TllN, R7E, Town Marrimac LEE of Natural Resources Option . 9:25 MA 611 Frank V.  $\mathtt{May}_{-}$ 267 .381955\_ 1972 LEE 1:05 PM 731. Volume 247 of Mortgages on page 391 Daniel J. Vosen, etux Satn. Mrs. Frank., June 14 -382256. 268 1972 Volume 247 of Mortgages on page 390 Lot 780 Green Knoll Add Branigar's Dutch Hollow Mrs. Frank, Jr. Satn. 27. \_3:10 PM DanielmJ. Vosen, etux etex June-Priscilla D. Branigar Lake Properties -385118-1972 271 Lake Sub. of Wisconsin, Inc. Mortgage 385902 Oct. 1972 Hortense G. Branigar Lake Properties W.Deed 10:10 AM 548 Lot 411 Summit Add Branigar's Dutch Hollow Lake Su LEE Dec. \_4, Carlton J. of Wisconsin. Inc. State of Wisconsin (Depart Kathryn E. 386114 1972 372 EE ment of Natural Resources) W.Deed 731 NE NE NE Sec. 21, Tlln R7E 13\_11:2DAM Frank V. Dec SW4SW4 Sec. 5, Pt: NW4SE4 Sec. 8; Pt: SE4SW4 Sec. 8 Richard Bland Lee V, etal W. Deed 1973 LEE Janice F.Richard Bland PM Pt: NW SW 2 Pt: NE'S 4 Pt: SE W 2 Sec. 8-13-3, etc. 4;20 360 Mar. One Madison Silo 20x65, Swa Nwa Sec. 8, LaValle Township T13N, R3E. 57193 1973 FILED LEE, Etal Fin.St. 1:25 PM Richard Bland Commodity Credit Corp. Janice F. Apr. 375 52 Edith M. 388215 1973 Pt. Swanwa, Sec. 9, Tlln, R7E LEE Kenneth D. W. Deed Jerry K. Lee, etux  $Apr_{\bullet}$ 275 293 ... 388898. 1973 Pt: MigWig Sec. 22, Tl3N, R6E, Vil. Lake Delton. 21 10:15 AM May Judith A. Richard F. Monona Grove State Bank Mortgage LEE Unit No. 3, Heritage Heights Comdominium in Lots 19, 20, 21, 22 & Pt: Lot 23 First Add. Hyer's Add. City Baraboo, etc. 390548 1973 The Baraboo National Bank .28 ...378 LEE Rose Ellen Mortgage 391873 Aug. 197 10 3:30 PM Lorraine P. Pt:  $S_{2}^{\frac{1}{2}}NE_{4}^{\frac{1}{4}}NW_{4}^{\frac{1}{4}}$  Sec. 13, TllN, R6E, etc.  $E_{2}^{\frac{1}{2}}$  Fr'1  $NW_{4}^{\frac{1}{4}}$ ; Pt:  $NE_{4}^{\frac{1}{4}}$ ; Pt:  $E_{2}^{\frac{1}{2}}NE_{4}^{\frac{1}{4}}$  Sec. 1; Pt:  $NW_{4}^{\frac{1}{4}}$ ; Pt:  $NW_{4}^{\frac{1}{4}}SE_{4}^{\frac{1}{4}}$  Sec. 8,13-3 405 The Silverdale Resort, Inc The Federal Land Bank of Oct. 12 10:20 AM Raymond W. Deed LEE 392329 1973 8:10 Richard Bland V. Mortgage 5 Janice F Saint Paul Nov. LEE, Etal 392552 W. Deed 1973 Nov. \_ 379 172 Reinhardt Quindt, etux 15 9:20 Pt:  $NW_{4}^{1}NW_{4}^{1}$  Sec. 1, TllN, R6E LEE, Etal Kenneth AN  $NE_{+}^{1}$  Erac.  $NW_{+}^{1}$  Sec. 7, Pt:  $NW_{+}^{1}NE_{+}^{1}$  Sec. 7 & Pt:  $NW_{+}^{1}NW_{+}^{1}$ 394335 Esmt. 197 146 26 8:30 AM R. Bland Dairyland Power Cooperativ Mar. Sec. 8 Tl3N, R3E, etc. Janice F. LEE, Etal 394515 1974 280 3 8:30 AM 635 Lot 8 Block 2 Vil. Valton. Household Finance Corporation Mortgage Francis H. Laura May Apr. LEE 280 .394531 197 4\_8:30 Satn. AM 674 Volume 254 of Mortgages on page 250, LEE, Est. by Per. Rep. William D. John Richards, etal Apr. 1974 Comodity Credit Corp. **67755**. FILED 1 Madison Silo SW $\frac{1}{4}$ NW $\frac{1}{4}$  Sec. 8, Tl3N, R3E, Tn. LaValle 2:18 PM 23: Sauk\_Co.\_ASCS\_Office\_ Fin. St. July Janice\_F. Richard Bland LEE 384 1974 \_397340\_ 268 384 Lot 19 Blk 1 Victory Heights Add. City Baraboo Pt: S\(\frac{1}{2}\)SW\(\frac{1}{4}\)SW\(\frac{1}{4}\)Sec. 25, T12N, R6E. Pt: SW\(\frac{1}{4}\) Q.C.Deed Robert A. Lee, etal Jean\_A. Robert\_A 397519\_\_\_ Cert. Tem. 1974 391 Sept. 10 9:15 AM Sec. 25-12-6(Land Contract), etc. Robert E. Barbara Lee LEE, Estate 1974 384 397610 Pt:  $S_{2}^{1}SW_{4}^{1}SW_{4}^{1}$  Sec. 25, T12N, R6E Barbara Steven P. McMahon, etux Land.Contr Sept. \_13\_9:00 AM 471 LEE.

FAULTLESS RECORD INDE GRANTOR DATE OF RECEPTION 1. BOOK NO. OF INSTRUMENT GRANTEE GIVEN NAMES GIVEN NAMES DESCRIPTION OF LANDS SURNAME . KIND OF INSTRUMENT 2. PAGE HOUR MONTH A TO K 398856 The First National Bank Chung J. 233 Lot 12 & S1 Lot 11 Hill St. Sub. Vil. West Baraboo 2 3:55 PM& Trust Company of Baraboo Mortgage Dec. James K. 399024 | 1974 Rel.Per.Liab.Dec. 285 350 LEE, Etal Richard Bland V G. Mitchell Kane, etal 16 4:20 ΡŅ Janice F. Volume 278 of Mortgages on page 610\_\_\_ 286 491 400278 1975 Household Finance Corporation Mortgage 26 8;30 AM Lot 8 Blk. 2 Vil. Valton Laura M. Mar. 401797 1975 30 11:17 AM The Silverdale Resort, Inc. Satn. 157 LEE Lorraine P June Volume 278 of Mortgages on page 251. Edith M. .390 281 403068 1975 Pt.  $NW_{11}^{1}NW_{11}^{1}$  &  $SW_{11}^{1}NW_{11}^{1}$ , Sec. 9-11-7. LEE Kenneth D. John W. Lee, etux W.Deed 403676 12 11:40 Chung J. W. Deed 16 8:40 AM 704 Lot 12 & S Lot 11 Hill Street Sub. Vil. West Baraboo Bernard J. Rabata, etux Oct. LEE James K. 403693 1975 290 90 16 1:22 Lot 8 Blk 2 Vil. Valton Farmers Btate Bank, Hillsboro Mortgage Oct. PM Laura May 403789 1975 Gay L. **EXX**  $NW_{\overline{L}}^{1}NW_{\overline{L}}^{1}$  &  $SW_{\overline{L}}^{1}NW_{\overline{L}}^{1}$  Sec. 9, Tlln, R7E 21 4:05 ~159 The Baraboo National Bank Mortgage Oct. LEE John W. State of Wisc., Dept. of 403989 1975 31 3:15 PM 326 Lot 17 Yellow Thunder Valley Sub. In. Delton. Mortgage Oct. Veterans Affairs John E. Edith M. 404150 1975 391 251 Kenneth D. LEE 7 John W. Lee. etux 1:05 PM Pt. NW2NW2 & SW2NW2. Sec. 9-11-7. W.Deed Nov. Gay L. 404151. 1975 290 LEE The Baraboo National Bank ..7. Pt. NWaNWa & SwanWa. Sec. 9-11-7. John W. 4:05\_PM 453 Mortgage Nov. 404320 1975 346 Raymond W. Cert.Term. Nov. 18 10:30 AM Volume 278 of Mortgages on page 251 LEE, Estate Lorraine P. Lee The Federal Land Bank Earrac.  $NW_{+}^{1}$ ; Pt:  $NE_{+}^{1}$  Pt:  $E_{2}^{1}NE_{+}^{1}$  Sec. 7, Pt:  $NW_{+}^{1}$  Pt:  $N_{2}^{1}SW_{+}^{1}$ ; Pt:  $NW_{+}^{1}SE_{+}^{1}$  Sec. 8, T13N, R3E +06598 1976 Janice F. Richard Bland V of Saint Paul Apr. 12 9:00 AM LEE Mortgage 407366 1976 103 Pt:  $SW_{+}^{1}NW_{+}^{1}$  Sec. 9, TllN, R7E 14 | 2;35 | 142 Jerry K. Sharron Donald J. Kestel, etux W. Deed May PM Edith M., Jerry K. Nancy, Sharron Hank W., Kenneth D., Patricia Kenneth D., Edith M. Edith J. Kenneth D. 407605 1976 Hank W. Lee, etal 4:10 Pt:  $SW_{L}^{1}NW_{L}^{1}$  Sec. 9, TllN, R7E. Agmt. May 25 LEE, Etal Lot 1 Cert. Sury. 403 Vol. 2 Cert. Surv. Page 403 being Pt: SW4SW4 Sec. 9, TllN, R7E, Tn. Greenfield 409852 1976 106 7 2:15 Peter Wessinger, etux W. Deed PM 889 LEE Sep. WN Sec. 9 & SWLSWL Sec. 4, TllN, R7E, Tn. Greenfield Pt: NWLNWL & SWLNWL Sec. 9, TllN, R7E Edith M. 409896 1976 Kenneth D. 9 LEE 9:35 John W. Lee, etal Well Esmt. Sep. AM 3 409917 1976 107 Pt:  $S_{2}^{1}SW_{4}^{1}SW_{4}^{1}$  Sec. 25, Tl2N, R6E Lowell A. Follendorf, etux Q.C.Deed Sep. 10 2:25 LEE PM 30 Barbara 410054 1976 107 Sep. 17 Pt:  $SW_{\mu}^{1}NW_{\mu}^{1}$  Sec. 9, TllN, R7E W. Deed 4:27 PM 205 Jerry K. Sharron Donald J. Kestel, etux 411677 1976 109 Pt:  $S_{2}^{1}SW_{1}^{1}SW_{1}^{1}$  Sec. 25, Tl2N, R6E 8 669 LEE Steven P. McMahon, etux W. Deed 3:35 Barbara Dec. 411724 1976 LEE 10 2:20 PΜ Pt:  $S_{2}^{1}SW_{4}^{1}SW_{4}^{1}$  Sec. 25, T12N, R6E Steven P. McMahon, etux W. Deed Dec. 732 Barbara 412174 110 Marvis Edward Kraemer 1977 Jan. 3 8:30 414 LEE Merton Pt:  $NW_{\mu}^{1}NE_{\mu}^{1}$  Sec. 30, T10N, R4E & Sons, Inc. Lease AM 415036 115 Lots 8 Block 2 Vil. Valton, Tn. Woodland and Lots 1977 May 27 11:00 AM 73 and 2 Blk 2 Orig. Plat Vil. Valton, Tn. Woodland LEE Laura May Wanda M. Randles W. Deed 415862 1977 116 Lot 12 Bobwhite Add. Lake Redstone Sub. June 27 2:30\_ 386 LEES Candy E. Schwenkhoff, etal. W. Deed PM Edward J. Lot 1 Certified Survey No. 278, rec. Vol. 2, page 278 pt. NWHNWH & SWHNWH, Sec. 9-11-7, etc. Gay L. 416361 1977 117 William M. Bletsch, etux LEE W.Deed John W. July 18 179 3:15 417644 197 119 Volume 238 of Mortgages on page 513 148 Sep. 7 2:50 PM LEE Barbara John M. Sprecher, etux Satn. Lot 1 Cert. Surv. 403 Vol. 2 Cert. Surv. Page 403 417683 119 1977 Edith J. Sep. 8 4:10 in  $SW_{\mu}^{1}NW_{\mu}^{1}$  Sec. 9, TllN, R7E, Tn. Greenfield W. Deed PM 194 Kenneth D. Peter Wessinger, etux LEE 417752 1977 119 Edith J. W. Deed ~286° Kenneth D. Sep. 12 2:30 PM Pt: SWinWi Sec. 9, TllN, R7E Hank W. Lee, etux 91974 1977 Commodity Credit Corporation FILE Sauk County ASCS Sep. 19 11:15 Silo, etc.  $SW_{\mu}^{1}NW_{\mu}^{1}$  Sec. 8, Tl3N, R3E, Tn. LaValle Fin. St. Richard Bland EzFrac, NWt; pt, NEt, pt. EZNEt; Sec. 7. Pt. SETSWT 418058 The Federal Land Bank 1977 119 pt.  $NW_{\overline{4}}$ ; pt.  $N_{\overline{2}}SW_{\overline{4}}$ ; Pt.  $NW_{\overline{4}}SE_{\overline{4}}$ , Sec. 8-13-3. 740 LEE Janice F. Richard Bland V of Saint Paul Mortgage Sep. 21 2:52 419498 121 Edith M. 1977 Frederick J. Liebhaber, etux W. Deed Nov. 18 3:00 PM 880 Lot 2 Cert. Surv. 666 LEE Kenneth D. 121 Mortgage Nov. 18 4:20 PM 900  $SW_{4}^{1}SE_{4}^{1}$  Sec. 26, Tlln, R5E. Jean A. Robert A. The Baraboo National Bank Lots 19 thru 23 and Pt: Lot 24 First Add. Hyer's 421934 1978 125 J. A. Verthein LEE, Etal Construction Co., Inc., Etal Amend. Decl. Mar. 21 11:30 AM Rose Ellen Add. City Baraboo 606 424322 1978 129 Lot 9 Blk 3 Orig. Plat Vil. Sauk City Volume 128 page 833 LEE Rose Wilson Affidavit June 27 8:30 AM 492 Robert G. June 431006.... 1979 139 902 Apr. 25 John E. 9:30 Lot 17 Yellow Thunder Valley Sub. Town Delton. Eugene G. Stack, Jr. W.Deed Baraboo Federal Savings 431096\_ 1979 140 June John E. and Loan Association Mortgage Apr. 30 2:07 PM 103 Pt. Frac. lot 3, Sec. 31-13-7 Town Fairfield. 1979 .140 . 431249 .... Robert G. Hanson, etux May 2:05 PM Lot 2 Sunrise Shore pt. Frac. 3, Sec. 36-11-7 Tn. Merrimac. Jean A. Robert A. Land Cont. 301 431725 \_ 1979 141 Eugene G. Stack, Jr. May 23 .2:30 PM Lot 18 Yellow Thunder Valley Sub. Town Delton. John E. W.Deed \_ .40 143 Lot 16 Yellow Thunder Valley Sub. loc. SW LNE & SE LNE L, Sec. 33, T13N, R6E, Town Delton. 433352 1979 751 W.Deed 433613 Aug. 1979 John E. 2:15 Stanley S. Shields, etal PM General Telephone Pt. NWLSWL Sec. 29, T9N, R5E 192 LEE, Etal Diane C. Company of Wisconsin 10 4:05 PM Esmt. Aug. 1979 145 Baraboo Federal Savings 434697 28 3:30 PM Pt. SETSWT, Sec. 35, Tl2N, R6E. LEE 875 Rose Ellen and Loan Association Mortgage Sep. 1979 434700 145 Unit No. 3 Heritage Heights Cond. loc. lots 19 theu Century 21 Boardwalk 28 3:30 PM 880 23 pt. lot 24 lst Add. Hyer's Add. City Baraboo. Sep. Rose Ellen W.Deed Realty, Inc.  $E_{2}^{1}$  Frac  $NW_{4}^{1}$ ; Pt  $NE_{4}^{1}$  Pt  $E_{2}^{1}NE_{4}^{1}$  Sec 7; Pt  $NW_{4}^{1}$ ;  $SE_{4}^{1}SW_{4}^{1}$ 436247\_\_ 1979 148 The Federal Land Janice F LEE Richard Bland  $N_{2}^{I}SW_{1}^{1}$ ;  $NW_{1}^{I}SE_{1}^{I}$ ; Sec. 8 Tl3N R3E Bank of Saint Paul 12 10:15 AM 426 Mortgage Dec June 438046 198d 151 Baraboo Federal Savings  $_{
m LEE}$ John E 364 Pt: Lots 7 & 8 Blk 25 City Baraboo form Adams and Loan Association Mortgage Mar 31 11:35 438890 June M. 1980 22 12:35 PM Francis Hohl LEE John E. Mortgage May Pt. Frac Lot 3 Sec. 31, T13N, R7E Tn. Fairfield-

LOCATE NAME BY REFERENCE TO KEYTABLE IN FRONT OF THIS SECTION R CO., MILWAUREE Y-88384 GRANTOR NO. OF INSTRUMEN DESCRIPTION OF LANDS GRANTEE GIVEN NAMES GIVEN NAMES SURNAME KIND OF INSTRUMENT 2. PAGE MONTH а то к Evelyn J. 1966 233  $E_{2}^{1}$  of Lots 12 and 13, Block 1, Litchfield Add. 348431 Thorp Finance Corporation LEHMAN August F. 25 Jan. 1:45 to the City of Baraboo. Mortgage 327 1966 Part:  $SE_4^1$   $NW_4^1$ ;  $NE_4^1SW_4^1$   $NW_4^1SE_4^1$ , All Sec. 19, Tlon, 349233 328. LEHMANN, Etal Mary Ann Mary Ann Lehmann etvir Mar. 30 2:45 PM W.Deed 617 349234 1966 328 Part:  $SE_{4}^{1}NW_{4}^{1}$ ;  $NE_{4}^{1}SW_{4}^{1}$   $NW_{4}^{1}SE_{4}^{1}$ , All Sec. 19, TlON, Herschel H. Brockman, etux L.Cont. Fred L. Mary Ann LEHMANN 30 2:45 PM 618 Mar. Part: Lot Six Block Five, Orginal Plat of Village 349246 1966 234 Judy First National Bank & Tr. Co. Mtg. 280 of North Freedom 1:45 PM John A. Mar. LEHMAN 1966 329 1 Int.: NW4NW4, Part NW Corner SW4NW4 Sec. 15, 349602 TION, R5E; SEANER Sec. 16, TION, R5E, ETC.

NWANWA: Part NW Corner of SWANWA Sec. 15, TION, R5E; SEANER Sec. 16, TION, R5E; ETC. LEHMANN Walter Marvin Lehmann 265 9:30 AM W.Deed Apr. Ruth 349603 1966 329 LEHMANN Marvin Marvin Lehmann, etux Q.C.Deed 9:30 AM 267 Apr. Ruth 234 NwaNwa; Part NW Corner SwaNwa Sec. 15, TlON, R5E, 349604 1966 Walter Lehmann LEHMANN Marvin 575 235 SEANE Sec. 16, TION, RSE; ETC.... 9:30 AM Mortgage Apr. 1966 Lot 5, Block 1, Mackey's Second Addition to the 350120 LEHMAN Harold L. The Reedsburg Bank Nora A. 287 Mortgage June 8:30 AM City\_of\_Beedsburg. General Telephone Company 351166 1966 .331 Part SW4SE4 Sec. 12, T10N, R5E. LEHMANN Louisa of Wisconsin 8:30 Easement 4 374 331 Aug. 351330 1966 LEHMAN Jane E. Robert W. Walter C. McMahon, etux W.Deed 1:00 PM 559 Aug. Lot 13 Blk 3, Crawford's Add to City of Baraboo. .351371 1966 .331 17 8:00 AM Q.C.Deed\_ Aug. \_598\_Pt.SWz\_SEz\_W\_Hwy,\_Sec.\_12\_T10N\_R5E,\_Tn.\_Honey\_Creek. LEHMANN Louisa Armin R. Lehmann, etux \_351372. 1966 .331 LEHMANN Aug. 171.8:00 AM -599-Pt: SW4 SE4, Sec. 12, T10N R5E, Town of Honey Cree Louisa Jo-Ann Grigg Q.C.Deed .351373. 1966 .331 ... N 1/3 consist 5.23 acres more or less of Sec. 12 LEHMANN 17 8:00 AM TION R5E, N2, SW SE4 E HWY, Town Honey Creek. Louisa .Q.C.Deed... Susan Lehmann Richards .Aug. The S 1/3, consist 5.23 Acres, more or less of Sec .351374. 1966 .331 ... LEHMANN Q.C.Deed 12, T10N, R5E, N, SW4 SE4 E HWY, Town Honey Creek Louisa 17.8:00\_AM\_ 601. Roger\_Lehmann Aug. 351375 1966 .331... The Center 1/3 consisting of 5.23 acres, more or less LEHMANN Sec. 12, T10N, R5E, Nz, SW4, SE4 E HWY Tn.Honey Creek Sandra Lehmann Buntrock Q.C.Deed Aug. .333 576 352682 1966 Lot 12, Block 2, Ferndell Subdivision, Tl3N, R6E; State of Wisconsin. 18 8:30 MA Option 352695 Nov. LEHMANN Viola M. Conservation Commission Sec. 31, Town of Delton. 333 587 333 1966 Walter 18 10:45 AM LEHMAN Helen John M. Herriott, etux W.Deed Nov. Part NE4NW4 Sec. 36, Tl2N, R6E, City of Baraboo. 352817 1966 Lot 9 Block 2. Stanley's Sub., to City of Baraboo being part SE SW Sec. 36-12-6. (745 Third Street 29 2:20 LEHMAN Nov. 704 Annie Ernest A. Lehman, etux Q.C.Deed 196' -334---353191 Lot 5 Blk 4 A.G. Tuttles Sub to City of Baraboo. (625 Eleventh Street, Baraboo, Wisconsin) LEHMAN, Estate By Ahm. 320 334 685 Tressa rder Sale 353491 Jan. 1967 Robert D. Frank, etux. .3 4:30 - PM LEHMAN, Est. by Ad. Tressa Robert D. Frank, etux Lot 5 Block 4, A.G. Tuttle's Sub., City Baraboo 11:15 Ad. Deed Feb. 1967 Evelyn J. 353820 239 Baraboo Federal Savings Es Lots 12 & 13, Blk 1 Litchfield Add City Barabdo LEHMAN. -183-August F. & Loan Association Mortgage. Feb. 24-12:00-PM-SEŁ NWŁ; NEŁ SWŁ; SEŁ SWŁ; WŁ WŁ NWŁ SEŁ; WŁ SWŁ .239 Constance .353954. 1967 NE'4 & E'2 W2 NW4 SE'4 all Sec. 9 TllN R6E, etc. The Baraboo National Bank LEHMAN Mar 9 2:15 PM 293 Clarence Mortgage State of Wisconsin 354055 1967 335 Lot 12, Block 2, replat of original plat of Fern 580 239 W.Deed Viola M. 20 9:20 AM LEHMANN Conservation Commission= Mar. Dell, Sec. 31, T13N, R6E; ~1967 354314 LEHMAN April Harold L. Nora A. The Reedsburg Bank 11|9:30 AM 599 240 Mortgage 355054 Lot 5, Block 1, Mackey's Second Add., City Reedsbur 1967 Land in City of Baraboo, See Record; Lot ll Block 2, Lieder's Add., Vil. N. Freedom. LEHMANN 31 10:45 AM Mortgage May 502 Fred L. Mary Ann Baraboo National Bank 337 184 355055 1967 Lot 14, Block 2, Lieder's Add., Vil. N. Freedom. 31 10:45 AM L. Cort. May LEHMANN Fred L. Mary Ann Jerrold R. Klingenmeyer .240 355191 1967 . 597 337 LEHMANN June 1967 9 Satn. .2:00\_PM Volume 178 of Mortgages on page 137. C . . . H .  ${ t Earl\_G}$  .  ${ t Tiffany}$  ,  ${ t etux}$  . 355398 Harwood J. Stellmacher 557 LEHMA N Walter H. 26 9:40 AM Lot 5, Lehman's Sub., City of Baraboo. Helen U. June W.Deed Also Siz vacated alley adjoining said lot on North .355740. .338... 1967 W.Deed 357273 July **1967** 2:45 PM \_164 Lot 13 Blk 14 Moore & Drown's Add to City of Baraboo Fred L. Irma Vignali 19 LEHMAN. Mary Ann 340 Clarence Albert Lehman 236 340 Lot 10, Block 2, City of Baraboo, known as Litchfiel LEHMAN 31 11:30 Affidt. Oct. 357274 1967 Robert L. Ziegler, etux Lot 10, Block 2, City of Baraboo, known as Litchfield Anna W. Deed 31 11:30 AM 237 LEHMANN Oct. 357522 1967 243 350 341 489 LEHMAN Volume 84 of Mortgages on page 268. Anna Harry Neitzel, etux Nov. 1968 358249 \_9:15 AM Genevieve Robert Richard Schulenburg, etux Part Lots 1 & 2, Block 13, Vil. Rock Springs LEHMAN L.Cont. 358250 2:30 PM 17 Jan. 1968 341 Genevieve Robert Richard Schulenburg, etux 17 | 2:30 PM LEHMAN W.Deed Jan. 491 Part Lots 1 & 2, Block 13, Vil. Rock Springs. 1968 244 358499 Fredrick M Marianne E. Baraboo National Bank LEHMANN 365 Feb. 7 4:45 PM Lot 1, Block 1, Pecks Sub., City of Baraboo. Mortgage State of Wisconsin, Dept. of Veterans Affairs 244 367 1968 \_358500\_ Fredrick M. Marianne E. LEHMANN 4:45 PM Lot 1, Block 1, Pecks Sub., City of Baraboo. Feb. Mortgage 245 330 City of Reedsburg 1968 359510 Lot 5, Block 1, Mackey's Second Addition, 29 4:50 PM Mortgage LEHMAN Harold L. Nora A. The Reedsburg Bank Apr. 245 W 212 ft of Lot 4 & the E 23 ft of Lot 5, Blk 36, 359986. 1968 City of Baraboo, formerly Adams.
West 16 feet of Lot 2, all of Lot 3, Block 7, Mortgage June 1:05 PM 706 The Baraboo National Bank EHMANN. Fred\_L. Mary\_Ann. 344 197 1968 360273 W.Deed Charles H. Ringelstetter, June 19 11:20 AM Mary Ann LEHMANN, Etal Original Plat. City of Baraboo. 1968 361377 247 Clarence Lehman, etux 353 Volume 145 of Mortgages on page 287 Satn. Aug. LEHMAN Anna Undivided & int in NW4 NW4 & Pt: SW4 NW4 Sec. 15, 361588 1968 345 Ruth Leon Lehman, etux 569 T10, R5, & SE4 NE4-Sec. 16, T10, R5, etc. W.Deed 3 -8:50 AM LEHMAN Marvin Sept -3**61**589.-1968 247 Undivided & int in NW4 NW4 & Pt: SW4 NW4 Sec.15, Mortgage 361967\_\_ T10, R5, & SE NE Sec. 16, T10, R5, etc. W 21 ft Lot 4, E 23 ft Lot 5, Blk 36, City of \_\_ LEHMAN Sept 3. 8:50 AM . 566. Doris Ann Leon. 1968 248 Mortgage LEHMANN Sept. red L. Mary Ann Nationwide Development/ .25|8:30\_AM 137 Baraboo, formerly Adams 250 643 364450 Judy John A. First National Bank & **LEHMAN** Trust Company of Baraboo. 28 3:20 PM Part Lot 6, Block 5, Orig. Plat, Vil. N. Freedom. Mortgage Mar. 252 Farmers State bank of \_365912\_ 1969 Robert A. EHMAN Genevieve R. 348 Rock Springs Mortgage July Pt: NE NW4, Sec. 33, Tl2N R5E, Village of Rock Springs .366151. 1969 351 LEHMAN Q.C.Deed 366224 270 351 361 Carl H. Pauline E. Anthony C. Canepa 1969 Land in Section 1, TllN R6E. 17|-11**-**35|-AM Gen. Telephone Co. of Wis. LEHMANN, Etal Fred L. Mary Ann 8:30 AM July 22 Easement NE SWNE & BENN Sec. 19-10-4:

		LOCATE NAME BY RE	EFERENCE TO KEYTAB	LE IN FRONT OF THIS SECTION.	The second secon			and an are constructed as the	1	
-	FAULTLESS REGORD INDEX	GRANTOR			1. NO. OF INSTRUMENT	DATE OF RECEP	TION	1. BOOK	H, C, MILLER CO., MILWAUKEE Y:88384	
	SURNAME	GIVEN NAMES A TO K	GIVEN NAMES L TO Z	GRANTEE	2. KIND OF INSTRUMENT		Inan	1. BOOK T 2. PAGE	DESCRIPTION OF LANDS	
	LEHMANN, Etal	Fred L.	Mary Ann	Gen. Telephone Co. of Wis.		1969 July 22 8:3	MA OS	35 <b>1</b> 388	Part SWNE Sec. 19-10-4;	
	LEHMAN	Ernest A.	Leora M.	The Baraboo National Bank	366638 _Mortgage	1969 Aug. 19 9:	50 AM	253 102	(Being Pt: SE% SW% Sec. 36-12-6) Lot 9 Blk 2, Stanley's Sub. to City of Baraboo	
	LEHMAN	Genevieve	Robert .	Clifford Henry, etux .	367477 W•Deed	1969 Oct. 16 8:		353	formerly Ableman. Pt: Lots 1 & 2 Blk 13 Orig Plat, Vil. Rock Springs,	
	LEHMAN	Helen	Walter	Matthew_LPinion,_etux	368622 W.Deed	1970   Jan. 22 10:		354		
	<b>DEHMAN</b>	Ernest A.	Leora M.	Baraboo National Bank	369063	1970 Mar. 6 4		255	Lot 9, Block 2, Stanley's Sub., City of Baraboo, Being part of SE SW Sec. 36-12-6;	
	TIMINAN	Hazel M.	LaVerne F.	The Reedsburg Bank	372291	1970 Oct. 8 8:3	I	258	No NE Sec. 25, Tl2N, R3E; Pt: SW4 SW4 Sec. 19, Tl RLE; S2 NE4 Sec. 25, Tl2N, R3E.	2N,
	<u> </u>	nazer n.	Mary E. LaVerne E.	Julius E. Giebel, etux	Mortgage372793 L. Cont.			359 1 321	El of Outlot 9. Brown's Addition City of Baraboo.	
	LEHMAN	Jud <del>y</del> John A	raverue_r.	First National Bank	373230	1970		258		The sea down
	LEHMÁN	Evelyn J.		& Trust Company of Baraboo	374215	Dec. 18 9:1		259	Pt: Lot 6, Block 5, Origianl Plat Village of North	
-	LEHMAN .	August F Clarence	g utur daan eteruandaskansan arruste er taar sandanermen agemisinere e	The Reedsburg Bank G. A. Greenwood Forest	Mortgage 376379	1971	İ	363	Lots 12-&-13 Blk 1 Litchfield Add to City of Bar	ab 00
	LEHMAN	Constance Evelyn J.		Products, Inc. Portage Household Finance Corporate	W. Deed ge 376582	July 21 2:		262	E Lots 12 and 13, Block 1, Litchfield Addition	
		August F.			378505	Aug 3 8: 1971 Nov. 9 10:	30.IAM	291 365 4 489	Pt: Lots 9 & 10 Block 3, and also being Pt: N2	
	LEHMAN, Etal	Esther P.		Francis J. Dowd, etux	378637	1971		365	NE <sub>4</sub> _Sec. 1-9-6.	
	LEHMAN	Helen	Walter	Fred Rafeld, etux	W.Deed 378867	Nov. 16 11	1	1 26h	Lot 5, Block 1, Mackey's Second Addition to the	
	LEHMAN	Harold	Nora	The Reedsburg Bank	Mortgage 379361	Dec. 2 1:	45 PM	366	City of Reedsburg.  SEANVA; NEASWA; Pt: NWASEA; Pt: SENEA w/ except, Sec. 19, T10N, RLE, etc.	
	LEHMANN	Fred L.	Mary Ann	Herschel H. Brockman, etc	1					
	LEHMAN	•	Paul	Charles H. Nicoly		11972	- 1	11	N = Lot -1 & E -6 = ft - N = Lot - 2 - Blk - 8 - City - of Baraboo/	
	LAYMAN	:	Ralph R.	Ralph R. Layman, etux	Q.C.Deed380088	Mar. 2 8:	30. AM	367	Pt:_NW4; Pt:_NW4 SW4_Sec.6,_TlON_R3E,_etc.	
	LAYMAN	· ·	Ralph R.	Ralph R. Layman, etux	Q.C.Deed: 380388	Mar. 7 8:	30_AM	354 36 <b>7</b>	Pt: NW4; Pt: NW4 SW4 Sec.6, T10N R3E, etc.	
	LEHMAN, Estate	Ervin J.	AND THE RESERVE OF THE PROPERTY OF THE PROPERT	Adena B. Lehman	Ord.Sum.Set. 383508.	Mar. 28 11	:35_A	M 635	Pt: Lots 9 & 10, Blk. 5, Clark's First Add. City Re Undivided 1/5 int in Pt:SE Sec. 9, T12N Rue	edsburg
	LEHMAN, Etal	Alvin W		Alvin W. Lehman .	W.Deed	Aug. 22 2:	25 PM	537	Undivided 1/5 int in Pt: SE4 Sec. 9, T12N R4E see record Undivided 1/5 int in Pt: SE4 Sec. 9, T12N R4E	
	•	Harry		Alvin W. Lehman	W.Deed383510	Aug. 22 2:	25. PM	538	see record Undivided 1/5 int in P : SE Sec. 9, T12N R4E	
	. + 1	Ervin	Lila	Alvin W. Lehman	W.Deed 3844440	Aug. 22 2:3	25 PM	539 371	see_record	
	LEHMA NN	Evelyn J.	Robert	Edmund J.Schrang, etux First Federal Savings and	_WDeed	_Oct. 28:	30 AM	. 399	Lot 3, Blk. 3 Wilke's Add city Reedsburg	
	LEHMAN	August F. Constance E.	·	Loan Association of Madiso	I IYOT OKOKO I				Et Lots 12 & 13 Blk 1 Litchfield Add City of Barab E 70ft of Lot 10, Ritzenthaler's Add. City Baraboo	00
	LEHMAN	Clarence A.		The Baraboo National Bank	ii i	1972 Oct. 13 3:2	5 PM	11	being Pt:SWANWA & Pt: NWANWA Sec. 36-12-6.	
	·LEHMANN	Evelyn Jane		Mary Graves, etal	384790 W.Deed		05 PI	371 619	Pt: SE <sup>1</sup> / <sub>4</sub> Sw <sup>1</sup> / <sub>4</sub> Sec. <u>36-6</u> City of Baraboo	•
	LEHMANN	Fred L.	Mary Ann	The Baraboo National Bank	Mortgage	1973   Feb. 2 3:	40 P		Pt: Lot 5, Blk. 3, English's Add. City Baraboo	
	LEHMAN .	Evelyn J. August F.		Household Finance Corpora		Feb. 26 8:	30. AM		Ez Lots 12 & 13, Blk, 1, Litchfield Add. City Bara	000
	LEHMANN	Fred L.	Mary Ann	etux Jerrold R. Klingenmeyer,/	W.De ed	1973 June 15 3:1	5. PM	376 130	Lot 14, Blk. 2, Lieder's Add., Vill. North Freedom	1 resident financial part and advance on the second
	LEHMAN	Evelyn J. August F.		Household Finance Corp.	391736 Mortgage	1973 Oct. 4 8:	30 AM		$E_{\overline{2}}^{\frac{1}{2}}$ for Lots 12 and 13, Block 1, Litchfield Add. City Baraboo.	
	LEHMAN	Doris Ann	Ruth Leon, Marvin	General Telephone Company of Wisconsin	392215 Easement	1973 Oct. 30 8:	30 AI	378 633	Pt: SW SW Sec. 13, TlON, R5E, Tn. Honey Creek.	- CONTROL OF THE PROPERTY OF T
	LEHMAN	Ida		Ruth L. Lehman	392483 W.Deed	1973 Nov. 12 8:3	O AM	379 4 66	Pt: Lot 6 Blk 1 Dwinnell's Add. City Reedsburg.	<u> </u>
	LEHMAN .	and the second s	Ruth L.	Ida Lehman	392484 Mortgage	1973 Nov. 12 8:3		278 726	Pt: Lot 6, Blk 1, Dwinnell's Add. City Reedsburg.	
	LEHMAN ,	er treen i deem i deelleste dissolven engagement open jaks sie automobilise over	Ruth L.	Carl C. Lehman, etal .	392485 Satn.	1973 Nov. 12 8:3	O AM	278 4 728	. #1	
	LEHMAN	June	Paul E.	Carl C. Lehman, etal.  The Baraboo National Ban	Cons. R.E. Sec. Agmt.	1974 Mar. 7 2:	15 PM	280 4 305	Lot 24 Blk 2 Victory Heights Add. City Baraboo.	
	LEHMAN	Judy John A.		The First National Bank & Trust Company of Baraboo	395180 Mortgage	1974   May   7   11:		281	Land in Orig. Plat Vil. North Freedom, -See Record.	
	LEHMAN	Evelyn J. August F.		Household Finance Corporat	397303	197#   _		283 511	$E_{\frac{1}{2}}^{\frac{1}{2}}$ Lots 12 & 13 Blk.1 Litchfield Add. City Baraboo	
	LEHMAN	Constance E	•	Arthur E. Puttkamer	401412 W.Deed	1975 June 5 2:		388 W 423	B SE <sup>ll</sup> SE <sup>ll</sup> Sec. 9. TllN. R6E.	
,	LEHMAN .	Constance E. Clarence A.	THE PARTY OF THE P	Arthur E. Puttkamer, etal	401418	1975		388	$S = \frac{1}{4}NW_{+}^{\frac{1}{4}}; NE_{+}^{\frac{1}{4}}SW_{+}^{\frac{1}{4}}; W_{-}^{\frac{1}{4}}NE_{+}^{\frac{1}{4}}; W_{-}^{\frac{1}{4}}NW_{+}^{\frac{1}{4}}SE_{+}^{\frac{1}{4}}; Pt: NE_{+}^{\frac{1}{4}}NW_{+}^{\frac{1}{4}}$ Sec. 9, Tlln, R6E w/except, etc.	
	LEHMAN		Mildred Buck		401426	1975 June 6 10:		_ 388 1 441	Land in Sec. 1, TllN, R6E - See Record	
	LEHMAN	-	Phoebe D. Otto F.	Orland P. Breunig	401661	1975 June 19 10:		388 M 617		
	ar er	Lolita M.	The Baraboo National Bank	404939	1975		291	NWaSwa. Sec. 24; pt. Essa. Sec. 23; pt. Frac.		
	LEHMAN	Judy John A.		The First National Bank and Trust Company of Bara	404969	1975		291		ord.
	LEHMAN	- Harold	Nora	The Reedsburg Bank	405790 Mortgage	1976 Feb. 13 10:		I TOO	B Lot 5 Blk 1 Mackey's Second Add. City Reedsburg	-
	LEHMAN	an accommission of the second of the second or the second of the second	Phoebe D. Otto F.	Orland P. Breunig	409479 W.Deed	1976   Aug. 19 3:		106	The state of the s	Rec.
	LEHMAN	Harold		Marshall & Ilsley Bank	409591 Mortgage	1976		106		
	LEHMAN	to the medication of the second secon	A COLUMN TO THE RESIDENCE OF THE PROPERTY OF T		411074	Nov. 5 4:0	. 1	1 509 108 724 724	Lot 9 Blk 2 Stanley's Sub. City Baraboo being  Pt: SELSW Sec. 36-12-6	
	THEITHIM	Ernest A.	Leora M.	The Baraboo National Bank	_C.R.E.S.Ag			<u> </u>	10. pmfpuf_pec. 20-TK-0	

DO LOCATE NAME BY REFERENCE TO KEYTABLE IN FRONT OF THIS SECTION.

FAULTLESS RECORD INDEX			T		1	<del></del>			T T	
	GRANTOR	CIV	GRANTEE .	1. NO. OF INSTRUMENT 2. KIND OF INSTRUMENT	.	1	ECEPTION		BOOK	DESCRIPTION OF LANDS
SURNAME	GIVEN NAMES A TO K	GIVEN NAMES L TO Z		2. KIND OF INSTRUMENT	MONTH	DAY	HOUR OF	ART 2.	PAGE	
				411394	1976				109	Tn. Greenfield
LEHMANN_	Jane S.	Robert F.	M & I Bank of Watertown	Mortgage 411774	Nov.	23	8:30 AI	M 2	268	Lot 3 Cert. Surv. 125 Book 1 Cert. Surv. Page 125 $\frac{1}{2}$ Ne. Sec. 25, Tl2N, R3E; Pt. SW. Sw. Sec. 19,
LEHMAN	Hazel M.	LaVerne F.	Gerald L. Lehman, etux	Land Contr.	Dec.		8:30			Tl2N, R4E and $S_2^{-}$ NEL Sec. 25, Tl2N, R3E
	Secretary of the secret			413351	1977			1	112	
LEHMANN	Fred L.	Mary Ann	Claude L. Dlask, etux	W. Deed 414869	Mar.	<u> </u>	1:50		316 114	Pt: Lots 4 & 5 Blk 36 City Baraboo form. Adams
LEHMANN	Fred L.	Mary Ann	David C. Doro, etux	W. Deed	May	20	3:15	11		Pt: Lots 5 Blk 3 English's Add. City Baraboo
LEHMAN, Estate		LaVerne F.	Hazel M. Lehman	414989 Cert.Term.	1977 May	26	9:50	AM .	114 923	Int. L.C. Gerald Lehman, etux. Reel 109, Image
ILIMAN, IBOUCC				416015	1977				116	
LEHMAN ,_ Etal	Anna I.	T410 W	The Baraboo National Bank	Mortgage 416125	July 1977	1_	3:50		623 16	Pt: $NE_{+}^{1}SW_{+}^{1}$ Sec. 36, Tl2N, R6E, City Baraboo
LEHMANN		Lila M. Robert L.	The Reedsburg Bank	C.R.E.S.Agt	July	7	10:35	11	_~	Land in Columbia County
		Lila Robert L.	The Reedsburg Bank	416126 Mortgage	1977 July	7	10:35		116_ 782	Lot 5 Plat of Keller-Blue City Reedsburg being
LEHMANN		MODEL C TI	The Reedsburg Bank	417339	1977		10.57		118	Pt: SE <sup>1</sup> <sub>4</sub> NE <sup>1</sup> <sub>4</sub> Sec. 3-12-4
LEHMANN		Marianne E.	The Baraboo National Bank	C.R.E.S.Agt	. Aug	. 2	5 11:05		643	Lot 1 Blk 1 Pecks Sub. City Baraboo
LEHMAN	Connie R., Haz	el M.	The Federal Land Bank of Saint Paul	418741 Mortgage	1977 Oct.	20	2:05	11 ~ ~	120 750	$NE_{4}^{1}$ Sec. 25, T12N, R3E, Pt: $SW_{4}^{1}SW_{4}^{1}$ Sec. 19-12-4
	Judy G.			420338	1978				123	Reedsburg
EHMAN	John A. Judy G.	***************************************	The Reedsburg Bank	Mortgage	Jan.		9:30	AM 2		Lots 12 & 13 First Add. Baumgarten's Add. City/
LEHMAN	John A.		The Reedsburg Bank	420339 C.R.E.S.Agt	197 Jan.	3	9:30			Pt: Lot 6 Blk 5 Orig. Plat Vil. North Freedom
T THE CARE	,	Mary E.		421028	1978	. 1		1	24	ElOutlot O Promis Add City Paraba
LEHMAN		LaVerne E.	Julius E. Giebel, etux	W. Deed 422692	Feb.		4:00	.PM	241 126	E2Outlot 9 Brown's Add. City Baraboo
JEHMAN	Harold	Nora	The Reedsburg Bank	Mortgage	Apr.	24	8:30		868	Lot 5 Blk 1 Mackey's Second Add. City Reedsburg
LEHMAN	Judy G. John A.		Robert E. Molitor, etux	423209 W. Deed	197 May		9:10		127 683	Lots 12 & 13 First Add. to Baumgarten's Add
	Judy		The First National Bank	424032	1978				129	,
LEHMAN	John A.		and Trust Co. of Baraboo	Mortgage	_ IS	15	3:20		81	Pt: Lot 6 Blk 5 Orig. Plat Vil. North Freedom
EHMAN	Helen	Walter H.	Clifford W. Anderson.etux	425140 Land Contr	1978 July	31	9:15	AM .	130 672	Lot 4 Lehman's Sub. City Baraboo
A SEA SEASON AND THE	Connie R., Ha	zel M.	Clifford W. Anderson, etux State of Wis.Dept.Agricult	ure426100	1978	6	9:15 A	м	132	$N_2^1NE_4^1$ Sec.25, T12N, R3E; Pt: $SW_4^1SW_4^1$ Sec.19,
EHMAN, etal	Gerald L.	Mrs.LaVerne_	Trade & Consumer Protection	426643	1978		U. 30 A		_200 133	Tl2N,R4E; $S_{2}^{\frac{1}{2}NE_{4}}$ Sec.25,Tl2N,R3W. A 9/40th int. being a total of 36/40 int. in:
EHMAN,_etal	Hazel		Edward_JMcNamara,_etux_	W.Deed	Sep.	26	10:30	AM	4	Lot 1 Cert. Survey No. 760 rec. Vol. 3.
EHMANN		Robert F.	Michael Korpan, etal	427460 W. Deed	1978 Nov.	2	8:10		134 280	Lot 1 Cert. Surv. 275 Vol. 2 Page 275
	Evelyn J.			427461	1978 Nov.	2			134	•
EHMANN	August F. Eyelyn J.	- ALVELLANDON CALLETTA CONTRACTOR	Household Finance Corp.	Mortgage 428361	Nov.	no numerous	8:30		135	Ez Lots 13 & 12 Blk 1 Litchfield Add. City Baral
LEHMAN	August F.		Wisconsin Finance Corp.	Mortgage	Dec.	7	_11:30	AM	779	E1 Lots 12 & 13 Blk 1 Litchfield Add. City Bars
LEHMAN	Connie R. Gerald L.		Small Business Administration by Admin.	428490 Mortgage	1978 Dec.		_		136 68	$N_{2}^{\frac{1}{2}}NE_{4}^{\frac{1}{2}}$ Sec. 25, T12N, R3E; Pt: $SW_{4}^{\frac{1}{2}}SW_{4}^{\frac{1}{2}}$ Sec. 19, T12N, R4E & $S_{2}^{\frac{1}{2}}NE_{4}^{\frac{1}{2}}$ Sec. 25, T12N, R3W
	ļ	Ruth	A PART OF STATE OF ST	429304	1979				137	Undivided = int. in: NW+NW+ & Pt: SW+NW+ Sec. 1
LEHMAN		Marvin	Leon Lehman, etux	Farm Lease 429816	Jan.					& SEHNEH Sec. 16, TION, R5E, etc.
LEHMAN, Etal	Constance E. Clarence A.		State of Wisconsin Depart. Agri. Trade, etc, etal	Farm.Pres	1979 Feb.	23	8:30 A	M -	138 167	SELNWL, NELSWL, WESWLNEL, WENWLSEL Pt: NELNWLSEL Sec. 9, TLIN, R6E, etc.
	A 10 (A 1 A 10 A 10 A 10 A 10 A 10 A 10			431631	1979				140	
LEHMAN	June	Paul E.	The Baraboo National Bank	R.E.Sec.Ag	1979	т8.	1:10 P		849  146	Lot 24, Blk. 2, Victory Heights Add. City Barabo SWESET; SEESWE; NESSWE; NEESWESWE, Sec. 32, T13N
LEHMAN, etal	Hazel	r r mar at mar no magnification constitution constitution and constitution of the cons	Edward F. McNamara, etux_	W.Deed	Oct.	25	8:30 A	м   8		R5E. Pt. NWTNET, Sec. 5, T12N, R5E, SETSET Sec 9 T11N R6E & SETNET, NETSWIT, WESWITNET
LEHMAN, Etal	Constance E Clarence A		State of Wisconsin Depart- ment of Agri Trade, etc eta	437574 L Farm Pres	1980 Mar	4	8:30 A	м∥а	150 623	SEASEA Sec 9 TIIN ROE & SEANWA, NEASWA, WASWANEA Pt NEANWA Sec 9 TIIN ROE etc.
		<b>7</b>	Commodity Credit Corporati	on 107593	1980			ज ।	ILED	Harvestore on SW4SW4 Sec 13 TION R5E In Honey Creek
LEHMAN		Leon	Sauk County ASCS	Fin ST 437801	Mar 1980	т3	9:20 A	M.	``	SWESNE Sec 13 TION ROE In Honey Creek Lot 1 Cert Surv 983 in Vol 4 Page 983 in
LEHMANN	Alfred	Lolita M	Andrew W DeShazo, etux	W Deed	Mar		2:20	PM 9		Lot 1 Cert Surv 983 in Vol 4 Page 983 in NWLSWL Sec 24-12-7 In Fairfield
LEHMAN, Etal	Constance Clarence		The Federal Land Bank of Saint Paul	437841 Mortgage	1980 Mar	1 1	1:25	PM	151 46	SETNWT; NETSWT;WSWTNET;WSNWTSET; Pt NETNWT Sec Pt NWTNWT; Pt SWTNWT; SETNWT Sec 16 Tlln R6E,etc
and the second s	Connie R., Haz	el M.	State of Wisconsin Depart-	437930	1980				151	NNET Sec 25 Tl2N R3E Pt SW뉴SW뉴 Sec 19 Tl2N R4E
LEHMAN, Etal	Gerald L.		ment of Agri Trade, etc, eta.	1)		25	8:30	M.	185	& $S_{2}^{1}NE_{4}^{1}$ Sec 25, T12N R3W
LEHMAN	Connie R. Gerald L.		Production Credit Assocatiation of Baraboo	438373 Mortgage	1980 Apr.		1:55	PM -	151 894	$NE_{+}^{1}$ Sec 25, Tl2N, R3E and Pt. $SW_{+}^{1}SW_{+}^{1}$ Sec 19, Tl2N, R4E
EHMANN	TOTAL CONTROL OF THE			440476	1980	l ····			155 280	Pt. Lots 8 & 9 Blk 2 Oak Grove Sub. Vil. Pr. du
AL I NO I NO AND	Esther Connie R. H	azel M.	Frances Quade The Federal Land Bank	W. Deed 442601	1980		8:30 A		280 159	NET, Sec. 25, Tl2N, R3E.
LEHMAN	Gerald L.		of Saint Paul	Mortgage	Dec.	8	11:42 A	M	55_	Pt. SW4SW4, Sec. 19, Tl2N, R4E.
				*					problems of	
MACCONTRACTOR OF THE PROPERTY AND ADMINISTRATION OF MACCONTRACTOR AND ADMINISTRATION OF THE PROPERTY ADMINISTRATION OF THE PROPERTY AND ADMINISTRATION OF THE PROPERTY AND ADMINISTRATION OF THE PROPERTY AND ADMINISTRATION OF TH	THE STREET, AND REPORTED TO SERVICE STREET, AND REPORTED TO SERVICE STREET, AND ADDRESS.	A A A A A A A A A A A A A A A A A A A		Table to the second state of the second state		-				
NATIONALLY (FOR ARTHROGOGOGOGOGOGOGOGOGOGOGOGOGOGOGOGOGOGOG	MET C C . TO BE ADMINISTRATION FOR ANY AND AND AND AND AND AND AND AND AND AND									
								-	***************************************	
Anthonism control de la contro	AND MATERIAL AND AND AND AND AND AND AND AND AND AND		1100 000 000 000 000 000 000 000 000 00	A to the first 1 of the control for the				- 1		
						.		-   -		
				The state of the s						
						-				
•						·				
		<u> </u>								
		ļ						'	A00° ad *	
				- magazinasini, magazin paga ping at nar-mana manamaninah disant						
						I			an 1 miles dari sepanjan 19	# AND THE R TO BE A TO A THE FOR THE AND THE AND THE AND THE AND THE ADDRESS OF T



TO LOCATE MANE BY RESERVE TO VEYTARIE IN SPONT OF THIS SECTION

	FAULTLESS RECORD INDEX	CDANITOR								H. C. MILLER CO., MILWAUKEE Y-88364
	SURNAME	GRANTOR  GIVEN NAMES A TO K	GIVEN NAMES L TO Z	GRANTEE	1. NO. OF INSTRUMENT 2. KIND OF INSTRUMENT	MONTH DA	DAY HO	EPTION F DA	DAT	DESCRIPTION OF LANDS
	LICHTE	Carl	Rosemond L.	Gerhart Schuck, etux	349590 W.Deed 354223	1966 Apr. 2'	17 8:	30 AM	329 1 251 336	Part: NE <sup>1</sup> / <sub>4</sub> SE <sup>1</sup> / <sub>4</sub> Sec. 27, TllN, RLE. etc.
	LICHT		Minnie	Duane Manglos, etux	W.Deed	Apr.	_4 _4	₁ <u>:</u> 30 ₽№	м 67	N <sup>1</sup> <sub>2</sub> SE <sup>1</sup> <sub>4</sub> & S <sup>1</sup> <sub>2</sub> SE <sup>1</sup> <sub>4</sub> NE <sup>1</sup> <sub>4</sub> Sec. 28, T12N R7E.
	LICHT ,	Agnes		Marvin H. Licht, etux	360371 _W.Deed	1968 June 2 1 <b>968</b>	26 8	1:30 AI	344 м 298 216	Pt: NE NE Sec. 3-11-5 etc.
	LICHT	Agnes	Walter F.	Vernon W. Licht, etal	360379 Satisf.	1968 June 2 1968	26 2:	50_PM	1 279	Volume 206 of Mortgages on Page 44.
	LICHT, Estate	Albert		Clara Licht	361858 Cert.Term.	Sept.		:10 Pi		Part SW4 SE4 Sec. 8, Tlln, RhE; Vil. Loganville; Part SW4 SE4 Sec. 8, Tlln, RhE
	LICHTE	Emil .	Luella	Carrol F. Kaiser, etux	371067 Land_Cont. 371446	1970 _July_2 1970	21 11		1358	Pt: SE <sup>1</sup> 4 NE <sup>1</sup> 4 33-12-5. NE <sup>1</sup> 4 NE <sup>1</sup> 4 Sec. 33-12-5
	LICHT	Agnes Kay		Merlyne Pieper, etux	WDeed379373	_Aug:	_13_1(	0:05_A	19 265	S <sup>1</sup> <sub>2</sub> SE <sup>1</sup> <sub>4</sub> SE <sup>1</sup> <sub>4</sub> Sec. 28-12-5.
	LICHTE	Donald H.		Farmers & Merchants Bank	379373 Mortgage 3851111	Jan	_7_ _1.	:30 PM		Pt: Assessor's Lot_94, City_of_Reedsburg.
	LICHTE, Etal	Donald H.		Farmers & Merchants Bank	Mortgage	oct.			M 377	Pt: NW14NW14 Sec. 10, Tl2N, R4E.
	LICHT	Daniel W.	Melvin E.,Rit	The Baraboo National Bank	388135 Cons. Mtg.	1973 Apr. 1				
	LICHT		Melvin E.,Rit		**	1973 July :	12 17	1:40 A		Pt: $NE_{ij}^{1}NE_{ij}^{1}$ Sec. 25, TllN, R4E
	LICHTE	Henry E. H.	Mildred M.	Henry E. H. Lichte, etux		1974 Nov. 1	12_8	230 AM		SE4SE4, Sec. 4-12-4, etc.
	LICHT	Hazel Herbert		Michael G. Gruenert	Land Cont.		50 8	:00 AM		ElsEla, Sec. 1-11-3.
	LICHT	Adeline	Willard	Harlan E. Thieding, etal		1.975			387	NEWNEZ; pt. NWWANEZ; SWZNEZ; SEZNEZ; pt. NEZNWZ, all Sec. 30-11-4. Town of Westfield. Pt: SWWSEW Sec. 8, Tlln, R4E Vil. Loganville
	LICHT, Est.by Per. 1			Herman Raedel, etux	W. Deed	June	6 8	:30 A	AM 424	Pt: SWHSEH Sec. 8, TllN, R4E Vil. Loganville Pt: SWHSEH Sec. 8, TllN, R4E, Vil. Loganville
	LICHT, Estate	Clara			402418 Fin. Jdgmt.	1975 Aug. 5	5 2:	2:09 PM	м 389	Pt: SW4SE4 Sec. 8, TllN, R4E Vil. Loganville, etc
	LICHT	Hilda		Walter H. Licht	402910 Affidavit	1975 Sept.		and the same of the same of the	390 M 153	Pt: Lots 6 & 7 Blk 5 Orig. Plat City Reedsburg
	LICHT	Hilda		Anna Riphahn	402911 W. Deed	1975 Sept			∥ _390 AM 154	Pt: Lots 6 & 7 Blk 5 Orig. Plat City Reedsburg
	LICHT	Hilda Emil	Luella		406332 Land Contr.	1976				
	LICHT	parameter of the second	Marion Rita	William E. Schinleber, etu	<u> 407076</u>	1976		:15 PM	102	Pt. NEZNEZ. Sec. 25-11-4.
	LICHT	М	arion Rita C.		414511	1977			114	Pt. NE $\frac{1}{4}$ Sec. 25-11-4.  Pt. NE $\frac{1}{4}$ SE $\frac{1}{4}$ , Sec. 14-11-4 Town Westfield.
			ric IVIN E.	Judy A. Wedekind, etal	Q.C.Deed 417860	May 5		8:07 PM	119	
	LICHTE	Hilda	Posses	Wm. F. Schuette, etux	420367	1978	1	8:30 AN	123	Volume 135 of Mortgages on page 143.  E2NW4 and SW4NE4 Sec. 27, T11N, R4E; & NE4SW4
	LICHTE	Carl Denise R.	Rosemond L.	The Reedsburg Bank Knutson Mortgage and	Mortgage 422149	Jan. 1978			AM 247 125 M 910	Sec. 27, Tlln, R4E & $NW_{\frac{1}{4}}^{\frac{1}{4}}SE_{\frac{1}{4}}^{\frac{1}{4}}$ Sec. 27, Tlln, R4E
	LICHTE	Gary P.		Financial Corporation Baraboo Federal Savings	Mortgage 422851	Apr. 1978	_3 <u>8</u> 3		M 910 127	
	LICHTE		Larry	and Loan Association	Mortgage 424383		1 11	1:50 VI	129	Pt: NWHNEH Sec. 2, Tlln, R6E, City Baraboo
	LICHTE, Est.	Edmund Erwin		Ella L. Halvensleben, etal	424593	1978	28 1	11:50 A	AM 571 129	
	LICHTE, Etal	Ervin Hazel Herbert		William C. Bladl, etal	W. Deed 428997 W. Deed	July 1979		30 AM	136	The same of the sa
	LICHT	Herbert	The second secon	Michael G. Gruenert, etux	W. Deed 429395	Jan 1			M 815	E2SE4 Sec. 1, TllN, R3E  Lot 3 Cert. Surv. 872 in Vol. 4 Cert. Surv. Page 872
	LICHTE, Etal	Donald H.		Stephan D. McFadden, etux	W.Deed 430879	Jan. 30			139	in $NW_{\mu}^{\frac{1}{4}}SW_{\mu}^{\frac{1}{4}}SW_{\mu}^{\frac{1}{4}}Sec.$ 5-13-4 Tn. Winfield Pt: Lot 2, and all of Lot 1, Block 13, Orig.
	LICHTE, Etal	Donald H.	1	A & H of Reedsburg, Inc. General Telephone	L.Contr. 432176	Apr. 1			M 730 141	Plat, City of Reedsburg.
	LICHTE, etal	Carl	Rosemond L.	Company of Wisconsin	Easement 432702	June 1 1979			м 786 142	
	_LICHTE,_Etal	_Donald_H		Arthur_RTaylor	Land Contr	July	3_8:	:30_ _A	AM604	
	LICHTE		Larry E.	Nicholas Luchyn, etux	432742 W.Deed 432854	1979 July 1979	5 . 3	:30 P	142 PM 673 142	Pt:NWLNEL Sec.2, TllN, R6E, City of Baraboo. Lot 2 Cert. Surv. 872 Vol. 4 Page 872 in
	LICHTE, Etal	Donald H.		John L. Sullivan	Land Contr.	July 1	<u> </u>	:30 A	142 AM 854 147	Lot 2 Cert. Surv. 872 Vol. 4 Page 872 in NW\(\frac{1}{4}\)SW\(\frac{1}{4}\)Sec. 5, Tl3N, R4E
_	LICHTE, Etal	Donald H.		Ralph D. Kleeber, etux	W. Deed	979 Nov.	5 1	1:30 Å	AM 229	Lot 1 Pt. Lot 2 Blk 13 Orig. Plat City Reedsburg
· · · · · · · · · · · · · · · · · · ·	LICHT, Est.	Agnes		Norman W. Licht, etal	435580 Abr.Fin.Jdt.	Nov	8 1	<b>11:</b> 45 .		Lot 3 Pt. Lot 4 Blk 3 Lieder's Add. Vil. North  B Freedom & S\(\frac{1}{2}\)NW\(\frac{1}{4}\)NW\(\frac{1}{4}\) Sec. 34-11-5, etc.
	LICHTE	Carl	Rosemond L	David C Lichte		1980 Jan 2	29 1	L: 55 PM	149 M 730	
	LICHTE	Carl	Rosemond L	David C Lichte	437101 Land Contr	1980 Feb :		2:10 P	149 M 832	$NE_{\mu}^{1}NW_{\mu}^{1};SE_{\mu}^{1}NW_{\mu}^{1};SW_{\mu}^{1}NE_{\mu}^{1};&WW_{\mu}^{1}SE_{\mu}^{1}$ Sec 27 Tlln R4E
	LICHTE, Etal	Donald H		Marvin Hills, etux	437228 Satn	1980 Feb 1	11 8	3:30 AM	150 м 78	Reel 140 Image 361
	LICHTE	Carl		General Telephone Company of Wisconsin	437688 Esmt	1980 Mar	10 2	2:25 PM	150 м 789	Pt NELNWL Sec 27 Tlln R4E Tn Westfield
	LICHTS Etal		Melvin E, Rita Vernon W, Mari	General Telephone Company	y 437775 Esmt	1980 Mar ]	14 2	2:50 I	150 PM 906	SELUNEL Sec 35 Tlln R4E Tn Westfield
	LICHT	<u> </u>	Melvin E Vernon W., Marie	an of Wisconsin General Telephone an Company of Wisconsin	437776 Esmt	1980 Mar :	14 2:	50 P	150 2M 907	
	per source or some der about a watereddeer 6 manne derhalder i	Emi.1		General Telephone	437837 Esmt	1980 Mar 1			# 151	Pt NELINWI & WINWINEL Sec 1 TION RIE To Honey Creek
	LICHTE, Etal	Emil Judy A. Daniel A.		Company of Wisconsin Sauk County Housing Auth.	439026	1980			153	
·	LICHTE			24-1-2	Mortgage 439170	1980			PM 57 153 M 261	$NW_{\downarrow\downarrow}^{1}NE_{\downarrow\downarrow}^{1}$ & $NE_{\downarrow\downarrow}^{1}NW_{\downarrow\downarrow}^{1}$ Sec 28-11-5
	LICHTE, etal	Donald H.		Richard L. Oberpriller, etu Jmaes C. Rice, etux	x Land Cont 439411	June   1980	9 8 22 0	130 AM	153	Pt. NEUSWU, Sec. 5, TI3N, R4E.
	LICHTE, Etal	Donald H.		Jmaes C. Rice, etux	440350	1980	23 0:	:30 AM	155	pt. E2SW Sec 5, T13N, R4E, Tn. Winfield  Lot 2 Cert, Survey No. 872 rec. Vol. 4, page 872
	_LICHTE, etal	Donald_H		John L. Sullivan	W.Deed_	Aúg. 1	<u> </u>	A UC:	88	loc. NW uSW u, Sec. 5, Tl3N, R4E.

LOCATE NAME BY REFERENCE TO KEYTABLE IN FRONT OF THIS SECTION ER CO., MILWAUREE Y-86384 GRANTOR DATE OF RECEPTION 1. BOOK DESCRIPTION OF LANDS GRANTEE GIVEN NAMES GIVEN NAMES SURNAME 2. PAGE KIND OF INSTRUMENT HOUR MONTH A TO K Dolores R.  $S_{\frac{1}{4}}$  of  $SW_{\frac{1}{4}}$  of  $SE_{\frac{1}{4}}$  E. of Highway &  $S_{\frac{1}{4}}$  of  $SE_{\frac{1}{4}}$ ;  $SE_{\frac{1}{$ 348250 1966 LIEGEL Florian W. Norman E. Wagner 300 W.Deed 10 8:30 AM Jan. 234 349333 1966 Marion Federal Land Bank LIEGEL John A. 2:20 PM Mortgage 6 356 All Sec. 16, T9N, RLE. Apr. Mary 349875 1966 329 The No SW NW SE Sec. 21, TION, RLE; NE SE Of Walter LIEGEL Harley E. Yanke, etux 4:30 PM 536 Sec.  $\tilde{2}$ 1.  $\tilde{1}$ 10N,  $\tilde{R}$ 1 $\tilde{E}$ ,  $\tilde{E}$ 2 $\tilde{E}$ 3 $\tilde{E}$ 3 $\tilde{E}$ 4 $\tilde{E}$ 5 $\tilde{E}$ 5 $\tilde{E}$ 5 $\tilde{E}$ 5 $\tilde{E}$ 6 $\tilde{E}$ 7 $\tilde{E}$ 7 $\tilde{E}$ 7 $\tilde{E}$ 8 $\tilde{E}$ 7 $\tilde{E}$ 8 $\tilde{E}$ 9 $\tilde{E}$ 7 $\tilde{E}$ 9 $\tilde{E}$ 9 $\tilde{E}$ 9 $\tilde{E}$ 1 $\tilde{E}$ 9 $\tilde{$ W.Deed May 13 349973 235. 1966 Sec. 4;  $NE_{\frac{1}{4}}^{\frac{1}{4}}$  Sec. 5, TlON, RLE, ETC..... LeRoy LIEGEL Etta Farmers & Merchants Bank Mortgage\_ 8:30 AM Мау\_ 131 Ronald 350760 1966 \_330. Rae Marie LIEGEL, By Sp.Gdn. Gary James M. McManamy, etux Gdn's Deed July 669 Lot 1 Block 8, Original Plat, Village of Plain 351174 331 382 1966 Part of Lot 1 part lot 2, Block 21, Original Plat LIEGEL Reedsburg Farmers Company Anton W.Deed 8:30\_ City\_of\_Reedsburg. Aug. Dolores Wisconsin River .352586. 1966 333 Pt: NE<sup>1</sup>4 , Sec. 19, T8N, RhE. Also Pt. Lot 2 T Wane And The Angle of the Angle of LIEGEL 10 4:30 PM Florian\_W. Development Corporation W.Deed\_ Nov. .45**3**. Josephine T. 1967 Feb. 335 353573 Franklin-Plain Corporation 8 9:15 AM LIEGEL Cyril J. L.Cont. 355248 19N, RLE 1967 337 (Being Part NW4 NE4 Sec. 8-9-4;) Ihor A. Galarnyk, etux LIEGEL Herbert J. 13 2:00 W.Deed PM June 386 Part NE Sec. 8, T9N, RLE; Village of Plain 1967 355386 -337... LIEGEL Herb Leo J. Scholl. etux Pt: NE cor SW NE Sec. 19. TON RLE W.Deed June 537 Yvonne M. The Farmers State Bank \_355483. 1967 .241 LIEGEL of Spring Green Mortgage Lot 4, Blk 13, Nachreiner's Add to Village of Plain Norman E. June 3:35 PM \_92 339 215 356591 W.Deed Bernice Alfred 1967 Part MNE 19-10-4, Town of Franklin
244 Pt:NW4 NE4; Pt: SW4 NE4; SE4 NE4 Pt: NE4 SE4 Se11 LIEGEL Walter Bindl, etux 15 8:30 Sept The Federal Land Bank 358429 1968 Dolores Bernadine Pt: NW4 SE4 all Sec.7 Pt: SW4 NW4 Pt NW4 SW4/T8N RLE of Saint Paul Mortgage 3:45 Feb. LIEGEL Florian W. Vernon J. Josephine T. 358857 1968 .342 LIEGEL Cyril J. FRANKLIN-PLAIN CORPORATION W.Deed PM\_321 Pt: NE Sec. 8, T9N RLE Village of Plain. Mar. 3:30\_ .342\_ .358963. 1968 Wo NE 4 NE 4 NE 4 Sec. 23, & SE SE SE Sec. 14-9-LIEGEL Elizabeth Luke A. Harlan Fingerhut, etux Mar Land. Cont 430 All TION, RLE; 1968 343 \_359561 Anna 9;25 AM LIEGEL Sz Swiz Sec. 16; NW Sec. 21; WanEz Sec. 21, George F. George J. Liegel, etux W.Deed May 277 .360202. 1968 246. The Farmers State Bank Mortgage \_\_360270\_ 160 344 LIEGEL June 1968 Pt:NWa NEW Sec. 5. T9N RLE Alois\_G. Louise M. of\_Spring\_Green 13|2:40\_|PM 195 NW SW NE Sec. 19, T9N, RLE; LIEGEL Herbert J. Wilbur J. Mohr W.Deed 19 11:00 AM June 360454 1968 344 Land Contract, Luke A.Liegel & Elizabeth Liegel to LIEGEL, Estate Elizabeth Luke A. Liegel Cert.Term. July. 10:15 AM \_385. Harlan\_Fingerhut\_&\_Rose\_Fingerhut\_Vol.342,page-430. .344 360481 Wa neinea, wa sea n ea, na swa nea, Pt: nwa nea-1968 Sec. 8, TON RLE. Herb 408 Cyril J. Liegel, etux W.Deed 346 719 347 576 362566 1968 ert.of Term. 23 3:45 Land in Village of Plain, See Record.
Lots 33 through 43;45 through 53; 67 through 84,
110 thr. 113; Outlot 2, Westbrook. Oct PM LIEGEL, Estate Catherine Herbert Liegel Josephine T. Cyril J. 363244 1968 Franklin-Plain Corporation LIEGEL 9 8:30 AM W.Deed Dec. 249 363307 1968 The Farmers State Bank of Mortgage 364**5**00 12 10:50 AM 488 Dec. Lot 79 Westbrook, Village of Plain LIEGEL Daniel A. Marlene J Spring\_Green. Marie 1969 251 Farmers State Bank of LIEŒL Michael J. PM Lot 9, Block 8, Vil. of Plain (Sec. 5-9-4) Mortgage 11\_[1:05\_ .36 Spring Green  $\mathtt{Apr}_{ullet}$ 364817 1969 349\_ \*lois Louise W.Deed 596 SEL SWE Sec. 30, TION RIFE Apr Tony Prem, etal 350 421 365441 1969 LIEGEL, Estate Marie L. Cert.Term. 3 11:10 AM Part NE NW Sec. 8, T9, RLE; Raymond E. Liegel June Sandra M. Richard R. 365**752** 1969 252 E 4 rods of S 10 Rods of Lot 6, Block 4, Titus! Farmers & Merchants Bank 23 8:00 AM LIEGEL 207 Add., City of Reedsburg. Mortgage June 365784 1969 252 West 85 feet of Lots 9, 10, 11, 12, Block 23, LIEGEL 228 351 24 Luke Farmers & Citizens Bank 4:20 PM June Mortgage. Turner & Grubb's Add., Vil. of Sauk City. 365820 W.Deed 1969 Mary Anne 9 Part NE NW Sec. 8, T9N, RLE; Vil. of Plain. Carl Volk, etux June 26 LIEGEL Raymond E. | 2:25 PM The Farmers State Bank of 365955 1969 Yvonne M. Lot 4 Blk 13, Nachreiner's Add to Village of Plain 3 3:55 379 Spring Green July Norman E. Mortgage LIEGEL 366183 1969 351 John SENE & NESE Sec. 16, T9N, RLE; LIEGEL Marion Gen. Telephone Co. of Wis. 22 8:30 AM Esmt. July 320 366193 351 330 1969 Bernice Alfred Gen. Telephone Co. of Wis. NW NE Sec. 19, TION, RLE; 22 8:30 AM LIEGEL Esmt. July 1969 351 340 366203 Part NEW & SENW Sec. 5-9-4; Alois Louise Gen. Telephone Co. of Wis. 8:30 AM LIEGEL Esmt. July 366206 Esmt. 1969 Edward G. 351 343 NESW Sec. 18-10-4; Gen. Telephone Co. of Wis. |8:30 AM 22 LIEGEL July 351 360 366223 1969 22 | 8:30 AM BENW, SWNE, NWNE, Sec. 21, TION, RLE; George J. Marcy Gen. Telephone Co. of Wis. July LEŒL Esmt. 367508 W. Deed West 85 feet of Lots 11 and 12, Block 23, Turner 1969 353 **57** 355 Luke Merlin Kinzler, etux LIEGEL 20 9:30 AM Oct. & Grubb's Add., Village of Sauk City. 369495 1970  $SE_4^1$   $SW_4^1$  Sec. 16, T9N, RLE; PartSE4 Sec. 16, T9N, LIEGEL John A. Marion River Bluffs Dev., Inc. 377 RLE, etc. W. Deed April 7 2:15 PM 356 635 370521 W. Deed West 85 feet of Lots 9 &10 Blk. 23, Turner and 1970 11:35 AM Luke Leon H. Liegel 9 LIEGEL June Grubb's Add. Village of Sauk City. General Telephone Company of Wisconsin \_370892\_ Easement 1970 July 357 231 lorian W., Delbres 9 8:30 ΑŊ Pt: NW SE Sec. 7 T8N, RLE, Town of Spring Green, etc LIEGEL Bernadine Vernon W. 258 Pt: Lot 4, Block 7, Titus' Addition to the City 373142 1970 Maria B. Thomas J. n 8:30 AM 629 LIEGEL Farmers & Merchants Bank Mortgage Dec of Reedsburg. Interest in Mtg. Vol. 235, page 68. 373191 1970 Cert.Term. Lot 3 Blk 8 Orig Plat Village of Plain 15 9:40 AM 619 LIEGEL, Estate Walter Dec. Mary E. Liegel 374942 1971 May 1971 Lot 79, Westbrook Village of Plain. Daniel A Marlene J. Mortgage 375932 10:15 AN 489 LIEGEL Bank of Spring Green 362 LIEGEL W. Deed 8:30 AM 544 Herbert J. July Navaseaswa sec. 17, T9N, RLE. Roger R. Ringelstetter 375933 W. Deed 1971 362. LIEGEL 2 8:30 AM 545. Herbert\_J Theodore M. Ringelstetter July\_ Savasea Swa Sec. 17, Ton, RLW. Yvonne M. 1971 .376079. 261 Lot 4, Block 13, Nachreiner's Addition to the LIEGEL Norman E. Bank of Spring Green Mortgage July 9 8:30 AM 643 Village of Plain. 376141 1971 261 Mortgage 376742 707 262 Marlene J. Ralph Soeldner 13\_ 1:55 PM Lot\_79 Westbrook\_Village\_of\_Plain LIEGEL Daniel A. July 1971 LIEGEL Aug. |10 |11:25 Lot 5, Blk. 5, Village of Spring Green. 423 Alois J., Mary Alide Bank of Spring Green Mortgage

		LOCATE NAME BY RE	FERENCE TO KEYTAB	LE IN FRONT OF THIS SECTION.			\** - \*********				N. C. MILLER CO., MILWAUKEE Y-86364
	FAULTLESS RECORD INDEX	GRANTOR			1. NO. OF INSTRUMENT	DATE	OF RE	CEPTION		1. BOOK	
	SURNAME	GIVEN NAMES A TO K	GIVEN NAMES L TO Z	GRANTEE	2. KIND OF INSTRUMENT	MONTH	DAY	HOUR OF	ART DAY	2. PAGE	. DESCRIPTION OF LANDS
	LIEGEL		Luke A.	Sauk City Electric & Water Dept., Vil. Sauk City.	Easement			3: 30 A	M	364 168	Sauk City. W 85! Lots 9 & 10 Blk. 23, Turner & Grubb Add. Vil.
	LIEGEL, Etal	Arlene	Marcella M.	Albert G. Ring, etux.	379528_ Satn.	***************************************		1:20 F	PM	265 321	Volume 120 of "ortgages on pagell.  to Vil. of Sauk City
	LIEGEL		Wilbert N.	Bank of Prairie du Sac	379588 _Mortgage		24	4:00 PI	м.		Lot 1 & S 34.2 ft Lot 2 Blk 11 Turner & Grubbs Add
	LIEGEL		Leon H.	Luke Liegel		T	2 :	11:20	AM_	313	W 85ft of Lots 9 & 10 Block 23, Turner and Grubb's Addition_Village_of_Sauk_City.
	LIEGEL	Florian W. Do Bernadine	Vernon J.	Bank of Spring Green	381025 Mortgage	1972 May	4	3:00 F	PM	266 733	NI SW & SSW NI Sec. 5, NSE NE SW Sec. 6 all T8N, Rhe.
	LIEGEL	Florian W. Do Bernadine.	Lores Vernon_J.	Bank of Spring Green.	_Mortgage	1972 _Mayı_	_4	_3:00 F	M_	266   735_I	Ng Sec. 1, T7N, R3E; SELSSELSW4 Sec. 36, T8N, R3E was Co. Pt: NWANE4; Pt: SW4NE4, Sec. 8, T8N, R4E, etc.
_	LIEGEL		Luke	Eugene F. Dederich, etux	381720 W. Deed	June	5	11:50	AM	97	Tots 9 & 10, Block 23, Turner & Grubb's Addition to Village of Sauk City
	LIEGEL	,	Luke	Allen Asherin, etux	382027 W.Deed 386453	1972 June	19	11:00_	AM_	369 277	Lot 1 Blk 15, Orig Plat, Village of Sauk City
	LIEGEL, Estate by Pe	r. Rep.	. Victor P.	Raymond E. Liegel	Q.C.Deed 389326	Jan. 1973	4	11:05 A	М	_373 -229 -376	One-half int. in Lot 2 & 3, blk. 6, Vil. Plain.
	LIEGEL	John	Marion Norma J.	Lawrence L. Brice, etux	W. Deed 389612	June		10:30 <i>[</i>	AM	376 60 276	Pt. SISEINEI, Sec. 16, T9N, RLE.  Lot 21, First Addition to Luck's Sub., Vil. Prairie
	LIEGEL		William E.  Norma J.	Bank of Prairie du Sac State of Wisconsin Depart-	<u>Mortgage</u>	June	25	_3;10_1	PM_	73	du_Sac_being_Pt:_S2SW2NE2_Sec1-9-6.
	LIEGEL			ment_of_Veterans_Affairs_		1973 June 197	25	3:10_1	PM_	276   75 380	Lot 21, First Add. to Luck's Sub., Vil. Prairie do Sac. Signature Signature Sac. Signature Sac. 21; and Winter Sec. 21
	LIEGEL	George J.	Marcy	George J. Liegel, etux	Q.C. Deed 393809	Feb.		<u>8:</u> 58 <i>1</i>	AM		TION, R4E. Pt: SanEand Sec.8, T9N, R4E and also
	LIEGEL, Estate	,George		Ann M. Liegel General Telephone	Abr.Ord.Sum. 394161	Feb		11:20	AM	482	Pt:Lot 28, Assessor's Plat, Vil. of Plain.  Pt: SWUNW Sec. 36, TION, R5e; and Pt: SEUNE
<u> </u>	LIEGEL, Etal		Luke A. Yvonne M.	Company of Wisconsin	Easement 394612	Mar. 1974	15	8:30	AM		Sec. 35, TiON, R5E, Town Honey Creek
	LIEGEL	<b>#</b> 3 \	* Norman E. Yvonne M.	Bank of Spring Green	Mortgage 394618		10	11:06		2 281	Lot 4 Blk 13, Nachreiner's Add. Vil. Plain.
	LIEGEL		Norman E.	Bank of Spring Green	Mortgage			11:25		7 281	Pt: $NW_{\mu}^{1}SE_{\mu}^{1}$ Sec. 23, TlON, R3E. Pt: $SW_{\mu}^{1}NE_{\mu}^{1}$ Sec. 23, TlON, R3E.
	LIEGEL	Alois J.	Jr. Mary Ali	ce Bank of Spring Green	Mortgage 394867	Apr.		8:30	AM.	60 281	Lot 5, Blk 5, Village of Spring Green.
	_LIEGEL	Kathleen K. Bernice	Reginald G.	Bank of Prairie du Sac	Mortgage 395059	Apr. 1974	23	8:30	AM	176 381	Lot 4 Blk 2 Steidtman's Add. Vil. Sauk City.
	LIEGEL	Alfred Alma M.		Timothy R. Walsh The Federal Land Bank	L.Contract 395093		2	8:30 A	М	, 721 281	$SW_{\overline{\mu}}^{1}NE_{\overline{\mu}}^{1}$ Sec. 24, 10-3 Town Franklin. $S_{\overline{\lambda}}^{2}SE_{\overline{\mu}}^{1}$ , $W_{\overline{\lambda}}^{2}NW_{\overline{\mu}}^{1}SE_{\overline{\mu}}^{1}$ , Sec. 24, TlON, R3E. Pt: $SE_{\overline{\mu}}^{1}NW_{\overline{\mu}}^{1}$
	LIEGEL	Edward G.		of Saint Paul	. Mortgage 395586_		3_2	10:00 A	M	_353_	Rkx NE <sub>4</sub> SE <sub>4</sub> , Pt: NW <sub>4</sub> SE <sub>4</sub> ,Pt:NE <sub>4</sub> SW <sub>4</sub> Sec. 18, TION, R4E.  Lot 44 Westbrook Sub. Vil. Plain. kwkxxk@xkk
	LIEGEL, Estate	Cyril J.	,	Josephine Liegel	Fin.Jdgmt.		28_	4:25	PM		Vendor's Int. L.C. Vol. 335 page 61.
	LIEGEL	Dolores, Bern Florian W.	Vernon J.	Vernon J. Liegel	395891 W. Deed 395892	June 197	11	11:04	AM_	282	Pt: NW <sup>1</sup> <sub>4</sub> SE <sup>1</sup> <sub>4</sub> Sec. 7, T8N, R4E, Vil. Spring Green
	LIEGEL	Bernadine Dolores Bern	Vernon J.	Bank of Spring Green	Mortgage 396576			11:04	и -		Pt: NW SEL Sec. 7, T8N, R4E, Vil. Spring Green.
	LIEGEL	Florian W.		Marjorie Faber	W.Deed 396813	July 197	18	9:05	AM	477 283	Lot 3, Sunrise Sub., Village of Spring Green.
	LIEGEL	Bernadine Dolores	Luke	Farmers & Citizens Bank State of Wisconsin/		July 1974	31	10:20	MA		Pt: SE <sup>1</sup> <sub>4</sub> NE <sup>1</sup> <sub>4</sub> Sec. 35, TlON, R5E, Tn. Honey Creek
	LIEGEL	Dolores Florian Bernadine, De	Vernon	Department of Transportati			11 ]	.8:30 A	М	115	Pt:NE1 & SE1 Sec. 7, T8N, R4E, Town of Spring Green.
	LIEGEL .	Florian W.	Vernon J.	Marianna Ewers	W. Deed	Feb.	ונו	10:35	AM	- 1	Pt: NW4SE4 Sec. 7, T8N, R4E, Vil. SpringGreen
	LIEŒL	Delores, Bern Florian W.	Vernon J.	Marianna Ewers	400150 W.Deed 401837			1:45 I	PM_	387 2614 388	Pt. NW SE, Sec. 7-8-4, Vil. Spring Green, etc. Pt: Lot 5 Blk 24 Plat of Village of Sauk City. Pt: Lots
<u> </u>	LIEGEL		Luke	Oscar J. Breunig, etux		1975 July 1975	1	2:50 P			4 & 5 Blk 24 Orig. Plat Sauk City  Pt: SWUNEU; SEUNEU Sec. 35, TION, R5E; & SWUNWU
	LIEGEL	e na statute, sina araba na araba angan di sa na mananana di Sunaya	Luke A.	Sylvester Breunig, etux	W Deed		7	10:15			Sec. 36, TION, R5E, w/except.
	LIEGEL	A 7 7	Mary	Harley E. Yanke, etux	403272 Satn. 404164	Sept	24	2:10 P	M		Volume 235 of Mortgages on page 68
	LIEGEL	Allene Bernard		Melvin F. Liegel	W. Deed 404165	107	10		ii ii	301	Lot 6 Blk 2 South Park Add. Reedsburg
	LIEGEL		Melvin F. Marcella M.	Bernard Liegel, etux	W. Deed 405218	Nov.	10				Lot 5 Blk 2 South Park Add. City Reedsburg Sauk City
 	LIEGEL	•	Wilbert N.	Bank of Prairie du Sac	R.E.Sec.Ag	Jan. 1976		8:30	AM	646 101	Lot 1 & Pt: Lot 2 Blk. 11 Turner & Grubb's Add. Vil./
	LIEGEL .		Melvin F.	The Reedsburg Bank . (	.R.E.Sec.Ag		2	10:00A	M	766 101	Lot 6 Blk 2 South Park Add. to Reedsburg
	LIEGEL	a and the great statement of the stateme	Melvin F. Yvonne M.	The Reedsburg Bank	Mortgage 406847	Apr. 1976	2	10:00			Pt: Lot 1 Blk 7 Titus Add. Vil. now City Reedsburg
	LIEGEL	b and a suppose of the companion of the	Norman E.	Bank of Spring Green	.R.E.S.Agmt 406888	Apr.	21		M/	356 102	Lot 4 Blk 13 Nachreiner's Add. Vil. Plain
	LIEGEL	Josephine	T.	Franklin-Plain Corporation	[i	Apr. 1976	23	8:30	~ [[	411 102	$W_{2}^{1}NE_{4}^{1}NE_{4}^{1},W_{2}^{1}SE_{4}^{1}NE_{4}^{1},N_{2}^{1}SW_{4}^{1}NE_{4}^{1};Pt:NW_{4}^{1}NE_{4}^{1}Sec. 8-9-4$
	LIEGEL	Alma .	Marion	Walter W. Fritz General Telephone	W. Deed 407867	May 1976		9:30 . A	M.	783 103	Pt: $S_{2}^{1}SE_{4}^{1}NE_{4}^{1}$ Sec. 16, T9N, R4E
	LIEGEL	Edward G. Allene R.		General Telephone Company of Wisconsin	Esmt. 408662	June 1976	5	8:30 A		902 <b>105</b>	Pt: $SE_{4}^{1}$ Frac. $NW_{4}^{1}$ Sec. 18, TlON, $R^{1}$ E  Amendment to General plan of development and declaration
	LIEGEL, Etal	Bernard O.		Robert G. Miesbauer, etal	Amend, etc. 409423	July 1976	14	8:06			of protective covenants Reedsburg Country Club, Inc.
	LIEGEL	Bernard O.		Carl G. Matousek, etu	W.Deed 410268	Aug. 1976	18	· · · · · · · · · · · · · · · · · · ·		242 107	Cer. Surv. 101 Vol. 1 Cert. Surv. Page 101, City Reedsburg
	LIEGEL	Daniel A. Dolores, Ber	Marlene J	Bank of Spring Green	Mortgage 410396	Sep.	28  5	2;03	PM 	107	Lot 79 Westbrook Vil. Plain  Lot 1 Sunrise Sub. Vil. Spring Green in NW15E1
	LIEGEL	,	Vernon_J.	Fred M. Bindl, etux	W. Deed 411530	0ct.	5	8:40 A	1.	675 109	Sec. 7, T8N, R4E $NW_{\underline{1}}^{\underline{1}}NE_{\underline{1}}^{\underline{1}} \text{ and } S_{\underline{2}}^{\underline{1}}NE_{\underline{1}}^{\underline{1}} \text{ and } NE_{\underline{1}}^{\underline{1}}NW_{\underline{1}}^{\underline{1}} \text{ Sec. 5,}$
	LIEGEL	Alois	Louise	Leslie Palmer	Land Conti	Dec.	1 6	9:00		464 109	T9N, R4E w/except.
	LIEGEL .	Judith A. Wi	ldes	Bruce A. Karstetter, etux	W.Deed	Dec.	15	2:10	PM	887	Pt: Lot 5 Blk 13 Mott's First Add. City Reedsburg

- P	LOCATE	NAME	BY	REFERENCE	то	KEYTABLE	IN	FRONT	OF THIS	SECTION

FAULTLESS RECORD INDEX		BY REFERENCE TO KE								
<del>,</del>	RANTOR		CDANTET	1. NO. OF INSTRUMENT	DATE	OF R	ECEPTIO		1. BOOK	DESCRIPTION OF LANDS
SURNAME	GIVEN NAMES A TO K	GIVEN NAMES L TO Z	GRANTEE	2. KIND OF INSTRUMENT	MONTH	DAY	HOUR	PART OF DAY	2. PAGE	DESCRIPTION OF LANDS .
		Lelia F.		413911	1977				113	
LIEGEL	Dolores, Ber	Reinald J.	Farmers & Merchants Bank	R.E.Sec.Agt. 414829	Apr. 1977	끄	8:30	AM	312 114	Lot 1 Blk. 4 Clark's 1st Add. City of Reedsburg.  Lot 2 Sunrise Sub. Vil. Spring Green in NW4SE4
LIEGEL	Florian W.	Vernon J.	Alfred Liegel, etux	W. Deed	May	19	1:50	PM	707	Sec. 7, T8N, R4E
LIEGEL	Florian W.	Vernon J.	Raphael Dischler, etux	414927 W. Deed	1977 May	24	8:30	AM	114 832	Lot 3 Liegel's Woods, Tn. Spring Green being Pt: SE4NE4 Sec. 6, T8N, R4E
Total 17 / 2	- COLUMN SERVICE - F. W. C.			415526	1977				115	Sec-6-8-4) Lot 1 Liegel's Woods Tn. Spring Green(Pt:SEuNEu/
LIEGEL	AMERICAN AMERICAN AND AND AND AND AND AND AND AND AND A	Vernon J.	David J. Macinie	Land Contr 416397	1977			i l	117 236	
LIEGEL	Judith A.	Melvin F.	Melvin F. Liegel, etux	W.Deed 417346	July 197		8;30	AM_	236 118	Pt. lot 1 blk. 7 Titus Add. Vil. now City Reedsburg
LIEGEL	Kathleen K.			W. Deed	Aug.	25	2:10	PM	651	Lot 4 Blk 2 Steidtmann's Add. Vil. Sauk City
LIEGEL		Norma J. William E.	State of Wisconsin Departm ent of Veterans Affairs	- 417636 Mortgage		7	9:25	AM	119 138	Lot 21 First Add. to Luck's Sub. Vil. Prairie du Sac being Pt: S2SW4NE4 Sec. 1-9-6
LIEGEL	Florian W.	Vernon T	Iouis J. Tichenor, etux	418584 W.Deed	1977 Oct.		2 20 210 100 101 1011	1	1 <b>2</b> 0 522	Lot 6 Liegel's Woods Town of Spring Green
per e e e e e e e e e e e e e e e e e e		Vernon J.		419066	1977				121	Lot 5 Liegel's Woods Tn. Spring Green being
LIEGEL	Florian W. Bernice	Vernon J.	Donald J. Layton, etux	Land Contr 420437	Nov.	2	8:30	AM	277	Pt: $SE_{\overline{\mu}}^{1}NE_{\overline{\mu}}^{1}$ Sec. 6, T8N, R4E Pt. NW $\overline{\mu}$ NW $\overline{\mu}$ , Sec. 20; Pt. NW $\overline{\mu}$ NE $\overline{\mu}$ , Sec. 19; NE $\overline{\mu}$ NE $\overline{\mu}$ ,
LIEGEL	Alfred		Edward A. Liegel, etal	Land Cont.		6	3:55	PM	350 123	Sec. 19-10-4. Pt. SETSWT, SWTSET, Sec. 18-10-4 Town No Lot 5 Sunrise Sub. Village of Spring Franklin.
LIEGEL	Dolores Florian W.		Vernon J. Liegel, etux	W.C.Deed	Jan.	17	3:15	PM	581	Green in NW#SE# Sec. 7, TON, R4E
LIEGEL	Bernadine	Vernon J.	Florian W. Liegel, etux	420607 Q.C.Deed	1978 Jan.				123	Lot 6 and $S_{\frac{1}{2}}^{\frac{1}{2}}$ Lot 5 Sunrise Sub. Vil. Spring Green in $NW_{\frac{1}{4}}^{\frac{1}{4}}SE_{\frac{1}{4}}^{\frac{1}{4}}$ Sec. 7, T8N, R4E
	*	Vernon 0.		420981	1978				124	
LIEGEL Est. by Adm	in. Anton C.	. Matterstation do come management particular representation and one of a com-	Monica_Liegel,_etal	Per.Rep.De 420982	ed Feb 1978	•6	_ 8:30	AM (	180 124	Lot 7 City Reedsburg First_Add.
LIEGEL	10 1 × 80 20 MANAGEMENTALISMENTS	Monica	Theresa Liegel	Mortgage	Feb.		8:30	MA	181_	Lot 7 City Reedsburg First Add.
LIEGEL		Luke	George J. Alt, etux	421503 W. Deed	1978 Mar.	3	B <b>:</b> 30	AM		Pt: SE <sup>1</sup> NE <sup>1</sup> Sec. 35, TlON, R5E, Tn. Honey Creek
LIEGEL		Sandra M.	Farmers & Merchants Bank	421850 C.R.E.S.Agt	1978		8:30		125	,
The state of the s	NOTIFICATION OF THE PROPERTY OF THE PROPERTY OF A PARTY ASSOCIATION OF THE PROPERTY OF THE PRO	Sandra M.		421862	1978				125	Pt: Lot 6 Blk 4 Titus Add. City Reedsburg
LIEGEL	Andreadhard and the state of th		Farmers & Merchants Bank	Mortgage 422658	Mar.			5 A	512	Lot 1 Cert. Surv. 692 Lot 4 Blk 13 Nachreiner's Add. Vil. Plain. Pt: NW1
LIEGEL	- 201.0 201.241.141.141.141.141.141.141.141.141.14	Norman E.	Bank of Spring Green	Mortgage	Apr		8:30	MA	823	SE <sup>1</sup> / <sub>4</sub> Sec. 23, TlON, R3E, etc.
LIEGEL	Herbert J.		Elaine Hutter, etal	423 <b>13</b> 9 W. Deed	1978 May	10	1:15	PM		Pt: NW4NE4 Sec. 8, T9N, R4E, Vil. Plain
T TIVE DIT	Florion W	Wommon T		424409 W. Deed	1978 June				129	Lot 5 Liegel's Woods, Tn. Spring Green in Pt: SET NE Sec. 6, T8N, R4E
LIEGEL	Florian W.	Vernon J.	Donald J. Layton, etux The Federal Land	425021	1978					N $\frac{1}{2}$ NW $\frac{1}{4}$ Sec. 4, NE $\frac{1}{4}$ NE $\frac{1}{4}$ Sec. 5, TlON, R4E. SE $\frac{1}{4}$ Sec. 32, Pt. S $\frac{1}{2}$ SW $\frac{1}{4}$ Sec. 33, Tlin, R4E
LIEGEL	Etta	LeRoy Sandra M.	Bank of Saint Paul	Mortgage 425394	July 1978		4:05	, ,	131	5≥, Pt: S2SWT Sec. 33, TIIN, K4E
LIEGEL	on the Administration remodern was a second out of the development of the second out	Richard R.	Richard A. Schara, etux	W.Deed 425766	Aug. 1978	7	11:25	MA	87	Pt. lot 6 Blk. 4 Titus Add. City Reedsburg.
LIEGEL, Etal	Gregory		Village of Plain	W. Deed	Aug.	22	4:20	PM	615	Pt: $NW_{\overline{4}}^{1}NE_{\overline{4}}^{1}$ & $NE_{\overline{4}}^{1}NW_{\overline{4}}^{1}$ Sec. 8-9-4 Vil. Plain
LIEGEL, Etal	Gregory		Consumers Co-operative Oil Company	425767 W. Deed	1978 Aug.	22	4:20	PM	131 616	Pt: NWuNEu & NEuNWu Sec. 8-9-4, Vil. Plain
LIEGEL	Florian W.	Vernon J.		426888 Land Contr.	1978		8:30		133	Lot 4 Liegel's Woods Tn. Spring Green being Pt:SE
				427287	1978		4		134	
LIEGEL, etal	. Notes Management and Challes and Rev. 2. No. 111 Management of the Specialists of the	Marie Brechtl	_George_DOechsle,_etux_	W.Deed 427355	0ct.		10:00	MA	26_ 134	Iand in Vill. Plain - See Record.  Lot 7 Liegel's Woods Town Spring green being
LIEGEL.	Florian W.	Vernon J.	Dieter Arnim Gert Hertel,	etux W.Deed	Oct.	30	8:30	AM.	121	pt. SETNET, Sec. 6-8-4. SEC. 16; NWT Sec. 21 and WNNET Sec. 21,
LIEGEL, Etal	George J.	Marcy	State of Wisconsin Department of Agri.Trade, etc, eta	l Farm.Pres.	1979 Jan.		8:30	$ _{AM_{\perp}} $	43	TION, RAE
	Alfred, Bernic Edward A.	,	State of Wisconsin Department Agri., Trade, etc, etal	430258	1979 Mar.		8:30		138	Pt: $NW_{\overline{1}}^{1}NW_{\overline{1}}^{1}$ Sec. 20, Pt: $NW_{\overline{1}}^{1}NE_{\overline{1}}^{1}$ Sec. 19; $NE_{\overline{1}}^{1}NE_{\overline{1}}^{1}$ Sec. 19, Tion, R4E. $SE_{\overline{1}}^{1}SE_{\overline{1}}^{1}-SW_{\overline{1}}^{1}SE_{\overline{1}}^{1}$ Sec. 18, Tion, R4E
LIEGEL, Etal		F-EQ.1 D. M	Production Credit	430580	1979	·		1	139	
LIEGEL, Etal	David E.		Association of Baraboo etux	Mortgage 430929	Apr. 1979	3	3:50	PM	277 139	Pt: Lot 4 Blk 5 Titus Add. City Reedsburg  Lot 2 Liegel's Woods Town Spring Green,
LIEGEL	Florian	Vernon J.	Achim Werner Gerd Krabel/	W.Deed	Apr.	23	8:30	AM.	. 807	pt. $SE_{\overline{4}}^{1}NE_{\overline{4}}^{1}$ , Sec. 6-8-4.
LIEGEL	Florian W.	Vernon J.	Reed Horton, etux	430969 W.Deed	1979 Apr.	24	8:30	AM	139 860	Lot 4 Liegel's Woods Town Spring Green, pt. SE <sup>1</sup> <sub>1</sub> NE <sup>1</sup> <sub>1</sub> , Sec. 6-8-4.
			-	431145	1979				. 140	Pt. lot 1 Blk. 7 Titus Add. Vill. now City Reedsbur
LIEGEL	Judith A. Dolores Berr	1	Dennis D. Connors, etal The Federal Land	W.Deed 431366	May 1979	1	1:00		140	Pt. NWLNEL; pt. SWLNEL; SELNEL; pt. NELSEL; pt. NWL
LIEGEL	Florian_W	Vernon_J.	Bank_of Saint Paul	Mortgage431409	May_ 1979	.8	4:00	PM_	484 140	SE <sup>1</sup> <sub>4</sub> , Sec. 7, pt. S <sup>1</sup> <sub>2</sub> SW <sup>1</sup> <sub>4</sub> NW <sup>1</sup> <sub>4</sub> , Sec. 8-8-4, etc. Lot 1 Cert. Survey No. 909, rec. Vol. 4, page 909,
LIEGEL_	Florian W.	Vernon J.	Keith W. Peetz, etux	W.Deed_	May_		8:30	AM_	_546	pt. S2SW4NW4, Sec. 5-8-4 Town Spring Green.
LIEGEL	Florian W	Vernon J.	Keith W. Peetz, etux	431410 Land Cont.	1979 May	10	8:30	AM	140 547	Lot 2 Cert. Survey No. 909, rec. Vol. 4, page 909, pt. SSSWINWI, Sec. 5-8-4 Town Spring Green.
			Farmers & Merchants Bank	432460	May 1979 June	22	10.5.5	A3.	142	Pt. lots 2 & 3 Blk. 1 Mott's 1st Add. City Reedsburg
LIEGEL	Judith	_Melvin F		Mortgage 432594	1979				142	
LIEGEL	Josephine T.		William P. Frank, etux	W.Deed 432845	June 1979	28	10:00		142	Lot 44 Westbrook Vill, Plain loc, NWHNE4, Sec. 8-9-1
LIEGEL	en a resourcement y as a reason and a second a second and	Luke A.	Farmers & Citizens Bank	Mortgage	July	11	8:30	AM		Land in Sec. 36, TION, R5E
LIEGEL		Marie Michael J.	Bank of Spring Green	432933 C.R.E.S.Agt.	1979 July	16	8:30	AM	26	Lot 9 Blk 8 Vil. Plain
			·	433286	1979				143 616	Lot 6 Blk 2 South Park Add. Reedsburg
		Melvin F.	Bernard Liegel, etux	W. Deed 435664	July 1979	)			147	
LIEGEL, Est. by Co-P	er.R <sub>e</sub> p. Herber Alma	rt J.	Otto Grauvogl State of Wis. Dept. Ag.,	Per.Rep.Deed 436593	Nov. 1980	13	2:35	PM	439 148	Pt. Lot 28 Assessor's Plat Vil. Plain Pt. SELNWL. pt. NELSWL. pt. NWLSEL. NELSEL. Sec. 18
LIEGEL, etal	Edward George		Trade & Con. Prot., etal	Farm. Pres.	Jan.	7	8:30	MA	925	Pt. SELNWH, pt. NELSWH, pt. NWHSEH, NELSEH, Sec. 18 TION, RAE. SESEH, Sec. 24, TION, RAE etc.
	Deborah A. James L.	e elizador de 10 de 1,0 milesta da 10 milest	State of Wis. Dept. Ag., Trade & Con. Prot., etal	436594 Farm. Pres.	1980 Jan.	7	8:30	AM	148 927	SW ដុំ & NW ជំនាន់ដុំ, Sec. 31, Tl3N, R5E w/excep. Pt. W2NW & NEជាWជ, Sec. 6 Tl2N, R5E.
LIEGEL, Etal	Etta	LeRoy	State of Wisconsin Depart- ment Agri Trade etc etal		1980		8:30		150	Cert Surv 731 Vol 3 Page 731 Sec 24 Tlln R3E & $\frac{E_2^1NW_4^1}{4}$ ; $\frac{W_2^1NE_4^1}{4}$ Sec 5, TlON R4E, etc.
			Commodity Credit Corporati	on 107589	1980				מבר בבר	
LIEGEL	James L	В полите и выполнять и полительной полительной полительной полительной полительной полительной полительной поли	Sauk County ASCS Commodity Credit Corporati	Fin St on 107590	Mar 1980			AM		Storage Bin on $SE_{\mu}^{1}SW_{\mu}^{1}$ Sec 33 TllN R4E w/except
LIEGEL		LeRoy	Sauk County ASCS	Fin St	Mar	13	9:20	AM	FILED-	Storage Bin $SE_{\mu}^{1}SW_{\mu}^{1}$ Sec 33 Tlly $R_{+E}$ w/except
										and the second of the second o

146**-**B DOCATE NAME BY REFERENCE TO KEYTABLE IN FRONT OF THIS SECTION GRANTOR DESCRIPTION OF LANDS GRANTEE . KIND OF INSTRUMEN GIVEN NAMES A TO K GIVEN NAMES L TO Z HOUR 2. PAGE монтн SURNAME 437760 1980 General Telephone Pt SWinWin Sec 19 Tlln R4E In Westfield 891 14 1:15 PM LIEGEL Etta H LeRoy A Mar Company of Wisconsin Esmt State of Wisconsin Depart- 438027 ment of Agri Trade, etc, etal Farm Pres 1980 Mar 151 330 31 8:30  $S_{2}^{1}SW_{L}^{1}$  Sec 16;  $NW_{L}^{1}$  Sec 21 &  $W_{2}^{1}NE_{L}^{1}$  Sec 21, TlON, R4E LIEGEL, Etal George J Marcy 438561 1980 152 General Telephone Pt SW L Nu Sec 19, Tlln, R4E, Th Westfield

Lot 2, Cert. Survey No. 909 rec. Vol. 4, page 909,
pt. SZSW Nu , Sec. 5, T8N, R4E Town Spring Green. Etta H 236 LIEGEL LeRoy A Company of Wisconsin May 1 2:00 PM Esmt 152 675 438815 1980 Vernon J. Keith W. Peetz, etux LIEGEL Florian W. May 8:30 AM W.Deed 19 153 466 1980 439333 Daniel A. Bernadine Delores Florian W. Bank of Spring Green CRES Agt 8:30 AM Lot 79 Westbrook Vil. Plain LIEGEL Marlene J. June 17 General Telephone Co. of Wis. Esmt. 1980 July 17 154 252 8:30 AM Pt.  $NE_{\overline{u}}^{1}SW_{\overline{u}}^{1}$  Sec 6 & Pt.  $NW_{\overline{u}}^{1}NE_{\overline{u}}^{1}$  Sec 7, T8N, R4E LIEGEL, Vernon J. Bernadine Delores Florian W. 439820 General Telephone Co. of Wis. Esmt. 1980 July 154 253 17 8:30 A<sup>M</sup> LIEGEL Vernon J. Pt.  $SW_{\overline{u}}^{1}NE_{\overline{u}}^{1}$  &  $NW_{\overline{u}}^{1}SE_{\overline{u}}^{1}$  Sec 7, T8N, R4E 1980 156 441072 Alois\_J.Jr. 8:30 Lot 5 Blk. 5 Vill. Spring Green. LIEGEL Mary Alice Bank of Spring Green 18 AM 339 Mortgage Sep. 1980 157 276 441601 9:20 AM Pt.  $NE_{4}^{1}SW_{4}^{1}$ , Sec. 24, T10N, R3-4E. Oct. 16 LIEGEL, etal Dean E. Ziegel, etal. Agreement Norman \_\_\_\_\_ . . . . . . . 

DO LOCATE NAME BY REFERENCE TO KEYTABLE IN FRONT OF THIS SECTION.

	FAULTLESS_RECORD_NDEX	GRANTOR			1	1					H. C. MILLER CO., MILWAUKEE Y-88384
	SURNAME	GIVEN NAMES A TO K	GIVEN NAMES L TO Z	GRANTEE -	1. NO. OF INSTRUMENT 2. KIND OF INSTRUMENT	MONTH	DAY	HOUR (	PART F DAY	1. BOOK 2. PAGE	DESCRIPTION OF LANDS
	LINS	0	Otto C.	Robert A. Nachreiner etu	348342 W.Deed 349283	1966 Jan. 1966		8:30,.	AM.	327 . <u>1</u> 2 <u>1</u> 328	Pt: NE Corner of the NE <sup>1</sup> / <sub>4</sub> NW <sup>1</sup> / <sub>4</sub> of Sec. 8, T9N, RLE; Also Pt NE Corner NE <sup>1</sup> / <sub>4</sub> NW <sup>1</sup> / <sub>4</sub> Sec8-9-L
	LINS	Edward A. Imelda		Ralph Kolan, etux	Q.C.Deed	Apr.	5	8:30	AM.	656	Parcel of land located in Sec. 18, T8N, RLE which is Part NE Corner of NW4 NW4.
	LINS	Donald J.	sags damphoropies, was some an associated paragraph, descriptions — any eighter w	Farmers & Merchants Bank		1966 May	27	8:30	AM	235	$SE_{4}^{1}NW_{4}^{1}$ ; $NW_{4}^{1}SE_{4}^{1}$ ; $NE_{4}^{1}SW_{4}^{1}$ Sec. 10; Part NW Corner $NE_{4}^{1}SE_{5}^{1}$ ; $Pt$ : $SE_{4}^{2}SW_{4}^{1}Sec$ . 10; PTNWSW Sec12-All TlO-RIE.
	LINS, Estate	Helen M.	•	Edward A. Lins	**	<b>*</b>		10:30	AM	330 96	Lot 4, Part of Lots 5 & 6, Lot 12, Village of Spring Green.
	LINS	Frank		Cecilia Lins		1966 June 1966	9	8:30	AM		Land in towns of Franklin and Honeycreek.
•.	LINS	Herman H. Anna	Lucille_M	_Lucille_MLins	_W.Deed	Aug.	-15	8:30_	AM	545	Pt:NE NW Sec. 18, T8N RLE, Village of Spring Green.
	LINS	Albert Imelda		Ellwood Maxwell, etux	351886 Satn• 352921	1966 Sept. 1966	22	4:45	PM	118 238	Volume 120of Mortgages on Page 215
	LINS	Donald J.		Farmers & Merchants Bank		Dec. 1967	8	8:30	AM	189	SEANWA; NWASEA; NEASWA Sec. 10; Part NEASEASESE Sec. 10; Part NW Cor. SEASWA Sec. 10; NWSWSec12-10N RAE; Wa NWA Sec. 1 & Ele NEA; She NWA NEA; SWA NEA -Pt;
	_LINS, Etal	Imelda	to the second and another one decision projection of respect to a com-	Gerald Stauffacher, etux	Land Cont . 354766	Mar. 1967	2	11:30	АМ	_335 _410 _336	in Sec. 2 All T9N RLE. Village of Spring Green;
	LINS	· ·	Lucille M.	Alan Luther	W.Deed	May 1967	12	8:30	AM	652	Part NE Corner of NE AND Sec. 18, T8N, RLE;
	LINS	Mrs. Anna		Eugene A. Lins, etux Reedsburg	356381 ₩•Deed 357362	Aug	<u> </u>	_2:20	PM	_339 27 243	SE' Sec. 34, T9N R3E. S' NE NE NE SE' Sec. 14, T9N R3E. Pt: SW' SE' & Pt:
	_LINS	Herman G.	Rose E.	Farmers & Merchants Bank,	Mortgage		6	8 <b>:</b> 30	<u>AM</u>	202 214	SE' SE' & N' SE' Sec. 14; N' NE' & SE' NE' 23-9-3 etc.
	LINS		Raymond L.	Herman G. Lins	Satn.	Feb.		8:30	AM	424	Volume 216 of Mortgages on Page 625.
	LINS, Estate	Cecelia		Frank Lins	358665 Jdgmt_Sum.Se					3l <sub>1</sub> 2 162	Pt: SEA Sec. 9, Tl2N R4E City of Reedsburg, etc.
	LINS	Herman G.		Raymond L. Lins, etux	358863 Mortgage	1968 Mar. <b>1968</b>	11	8:55	AM	244 594 <b>245</b>	Pt: SWA SEA, Pt: SEA SEA, NESSEA Sec. 14; NENEA, SEA NEA Sec. 23; SWA NWA, NWA SWA Sec. 24, TON R3E etc
	LINS		Rose E. Raymond L.	Herman G. Lins	359376 Satn. 36053 9		19	9 <b>:</b> 55	АМ		Volume 216 of Mortgages on Page 625.
-	LINS, Etal	Colleen Anna		Theodore S. Hegley, etux	W.Deed	July	8 1	LO:45	AM	_450	Part SE4 SW4 Sec. 35, T12, R6E;
	LINS	Albert		Elwood Maxwell, etux	360556 W.Deed	1968 Judy		2:10_	PM	1468 1468	Lot 1, No Lot 2, Block 5, of Hill's Addition, Village of Spring Green.
,	LINS		Lucille M.	Pauline Hocking	361283	196 Aug.	16	8:30	AM		Part NE NW Sec. 18, T8N, R4E, Vil. Sp. Green.
-	LINS, Etal	Imelda		Lloyd R. Marklein, etux	362748 W. Deed	1968 Nov.	4	8:30	AM		Part NW Cor. Fraction 4, in Sec. 13-9-6;
	LINS, ETAL	Imelda.		Gerald Stauffacher, etux	364181 W. Deed	1969 Mar 1969	7	3:40	PM		Pt: Wa NWa Sec. 1 SEA NEA Sec. 2, NEA NEA Sec. 2 Sa NWa NEA Sec. 2 Swa NEA Sec. 2, all in T9N RAE.
	LINS	Kathleen J.	Theodore J.	Charles C. Mickelson, etu		Mar.		8:30		99	Ict 2, Lady Bird Sub., in the NE NW Sec. 18, T8N, Rue; Village of Spring Green.
Ç	LINS	Imelda Donald J.	- 1	Leslie E. Pagel, etux.	365014 W. Deed	1969 May	5	3:30	PM		Pt. NW4 SW4 Sec. 12, T10N, R4E Town of Honey Creek
	LINS	Imelda Donald J.		Harold Pagel, etux	365015 W. Deed	May	5	3:30	1 11	39 P	tNW4 SW4 Sec. 12, T10N, RLE, Town of Honey Creek.
	LINS	Imelda Donald J.		The Nature Conservancy	365317 W.Deed	1969 May		8 <b>:</b> 30	MA		Pt: NW SW Sec. 12, TlON RuE Town of Honey Creek
	LINS	Herman H.	kwillo-it.	Lucille M. Lins	366166 Rel. Lien	1969 July 1969	18	10:05	AM		Release of Gift Tax Lien: Part NE   NW   Sec. 18, T8N, RLE; Vil. Spring Green
	LINS	Kathleen J.	Theodore J.	Harold A. Lins, etux	366866	Sept.		8:30	M	_352 _165	Iot 9, Lady Bird Sub., located in NE NW Sec. 18, T8N, RhE; Vil. Spring Green.
AND ADMINISTRATION OF THE PARTY AND ADMINISTRATION OF THE PARTY AND ADMINISTRATION OF THE PARTY AND ADMINISTRATION OF THE PARTY ADMINISTRATION	LINS	Kathleen J.	Theodore J.	Marianne Ewers etux		1969 Oct.	15.	8:30	AWI	353: 20	Lot 8 Lady Bird Sub in the NE NW Sec. 18, T8N RLE, Village of Spring Green.
	LINS	Kathleen J.	Theodore J.	Francis E. Pulvermacher,	367510 W.Deed	1969 Oct.		11:30	AM		Lot 1, Lady Bird Subdivision, located in the NE   M   Sec. 18, T8N, RLE; Vil. of Spring Green.
	LINS, Etal	Loretta M. Cletus L., Parthony	tricia,	Eva M. Schwartz Lins	368242 Q.C.Deed		11	2:05	PM		Land in Sections 35-9-4; 26-9-4; See Record.
_	LINS, By Gdn.	Anthony Jose Carolyn Andrea George Micha	el	Eva M. Schwartz Lins	368244 Gdn's Deed		11	2:05	PM		Land in Sections 35-9-4; 26-9-4; See Record.
	LINS	Anna		Gen. Telephone Co. of Wisc.	Easement	1970 Apr.	22	8:30	AN		Pt: M <sup>1</sup> / <sub>4</sub> M <sup>1</sup> / <sub>4</sub> Sec. 14, T9N, R3E.
	LINS	Colleen R. Eugene A.	/ 00 / NO 00000 NO 000	Gen. Telephone Co.of Wis.	Easement		22	8430	AM	355 571	Pt: No No Sela Sec. 34, T9N, R3E.
	LINS	Herman G.	Mrs. Rose E.	General Telephone_Coof_W	is. Esmt.	1970 Apr.	22	8:30	AI	561	
	LINS	John J. John A.		Gen. Telephone Co. of Wis.	369727 Easement	1970 Apr.	22	8:30	AM	35 <b>5</b> 563	Pt: SE <sup>1</sup> <sub>4</sub> SE <sup>1</sup> <sub>4</sub> Sec. 15; Pt: S <sup>1</sup> <sub>2</sub> SW <sup>1</sup> <sub>4</sub> Sec. 14; Pt: N <sup>1</sup> <sub>2</sub> NW <sup>1</sup> <sub>3</sub> Sec. 23, all T9N, R3E.
	LINS	anyonna i ili dalah da da dankaran ke jaka Admandi da da da da da da da da da da da da da	Rosemary Robert	Gen. Telephone Co. of Wis.	Easement	Apr.	22	8:30	AM	550	Pt: SW SW Sec. 23, T9N, R3E.
	LINS	a in agreement for the best to before the said and the second second second second second second second second	Mrs.Rose H.	General Telephone Company of Wisconsin			26	8:30	AM	356	Pt: NW4 NE4 Sec.2, T9N RLE, town of Troy. Sec. 35; Troy.
	LINS	Eva M.	, an assument of the well-before the state of the same and the same an	General Telephone Company of Wisconsin	.370296 Easement	1970 May 1970	26	_8:30	AM	403	Sec. 35; Troy. Pt:SE4 NW4; Pt: Wa NE4;/SW4 SW4 SE4 26-9-4, town of/
	LINS, Estate	Kathy, Betty Jo	Raymond	Rosa Lins	F. Jdgmt.	June	2	4:10	РМ		Assessor's Lot 34, Village of Plain.
· _ ·	LINS etal Anna,	Gerald, Eugene	Colleen Micha	el A. Frederick Lins	1	1970 July	21	1:55	РМ		NE4 NE4; SE4 NE4 (Pt); NE4 NW4; NW4NE4 Sec. 22, T9NR3E Pt: NW4NW4Sec. 23, T9NR3E.
	LINS	Carol	LeRoy J.	Frederick Lins	Q.C.Deed		21	1:55	PM	357 394	NE NE Pt: SE NE NE NW NW NE all Sec. 22, TON R3E. Pt: NW NW Sec. 23, TON R3E.
. 🛡	LINS	David A.		Frederick Lins	371077 Q.C.Deed		21	1:55	PM	.396	NE NE NE SE NE (Pt) NE NW NE AND NE all Sec.22,
	LINS	_Frances	Roman H.	Frederick_Lins	371078 Q.C.Deed	1970 July	21	1:55	РМ	397	NE NE; Pt:SE NE; NE; NW; NW; NW; A NE; all Sec.22, T9N R3E. Pt: NW; Sec. 23, T9N R3E.
	LINS .	_Hubert	Ve lma	Frederick Lins	.371080 Q.C.Deed		21	1:55-	PM.	35 <b>7</b>	NEA NEA; SEA NEA (Pt); NEA NWA; NWA NEA; all Sec.22 TON ROE. Pt: NWA NWA Sec. 23, TON ROE. NEA; SEA NEA (Pt); NEANWA; NWA NEA; all Sec.22
	LINS	Genevieve (Si	ter Marilyn)	Frederick Lins	371083 Q.C.Deed		21	1:55	₽М	_705	T9N R3E, Pt: Nota NW Sec. 23, T9N R3E.
	LINS	Frederick Imelda		Mrs. Anna Lins	371084 - Mortgage	1970 July	21	1:55:	P <b>M</b>	_642	NEA NEA; Pt: SEANEA; NEANWA; NWA NEA; all Sec.22
	LINS	Donald J.		Anna Hanusa	372865 Q.C.Deed	1970 Nov.	20	8:30_	AM	359 _393	Pt: SE4 SW4 Sec. 10, T10N, RLE.
										ļ	

		era a militare de ambitos en la montales desagonamento esperante esta esta esta esta esta esta esta es		GENERAL	INDEX-	-GR/	AN	TOF	?		
	FAULTLESS RECORD INDEX	LOCATE NAME BY RE	EFERENCE TO KEYTAB	LE IN FRONT OF THIS SECTION.	1						H. C. MILLER CO., MILWAUKEE Y-88384
		GRANTOR GIVEN NAMES A TO K	GIVEN NAMES L TO Z	GRANTEE	1. NO. OF INSTRUMENT 2. KIND OF INSTRUMENT	DATE	OF RE	HOUR	PART F DAY	1. BOOK 2. PAGE	DESCRIPTION OF LANDS
	LINS	Kathleen J.	Theodore J.	John A. Kraemer, etux.	373074 W. Deed	1970 Dec.	7	_8:30	AM	359 53 <b>8</b>	Lot 3 and 4, Lady Bird Sub-division, Village of Spring Green, (Being Pt: NE 1/4 NW Sec. 18-8-4)
	LINS .	Joseph		Eva M. Schwartz Lins	11	1971		10:00		360	SE4 NW4 35-9-4; SE4 SW4 26-9-4; SW2 SW4 SE4 Sec. 26-9-4; NW4 NE4 Sec. 35, T9N R4E w/exceptions, etc.
	LINS	Eva M. Schwar	tz	Vincent A. Garvoille, etal	271.052	17077		11:00	ļ	360	SE'4 NW4 35-9-4; SE'4 SW4 26-9-4; SW2 SW4 SE'4 26-9-4; t:
`	Separation 1 - No. Leave Leave Committee Commi		-	George Michael Lins, etal	374395	1971	27	3.30	AM	361	
		George Thomas		Wisconsin	377169	1971		-	1	364	Harrier and the state of the st
	LINS	Kathleen J.	Theodore J.	Pole Structures, Inc.	W. Deed 378501	1971		8:30		365	Green, being Pt: NE NW4 Sec. 18-8-4.
		Eva M.		Earl Williams	Affidavit379960	1972		8:30		367	Re Hickory Hill Cheese Factory - see record.  (Being Pt: NE <sup>1</sup> NW <sup>1</sup> <sub>4</sub> Sec. 18-8-4)
	LINS	Kathleen J. Colleen R.	Theodore J.	Thomas S. Swinehart, etux	W.Deed 380497	1972	1	8:30	- 1	233 266	Lot 6 Lady Bird Sub Vil. of Spring Green
	LINS	. Eugene A.		Bank of Spring Green .	Mortgage 3810%	1972		4:00	j	_368	NW-SW4, NE-SW4, NW4 Sec. 1, T8N, R3E.
	LINS	Eva		Madge F. Hardyns	W.Deed382453	.May_ 1972	9	8:30	AM	_ 412 268	Pt: Outlot 1 Leeson & Parr's Add to Village of Spring Green.
	LINS	Edith Mae	Melvin J.	Bank of Spring Green	Mortgage 384177	July 1972	6	8:30	AM	392 a 371	11 Sec. 9; Pt: NE SE Sec. 4, all 8-4, w/except.
	LINS	Herman H.	Lucille	Alice M. Larson	Q. C. Deed 386909	Sept 1973	. 20	11:1	0_4	M 242	Pt: NEANWA Sec. 18, T8N, RLE, etc.
	LINS	MrsAnna		Paul_Lins,_etux	Satn. 387389	Jan. 1973	31	_8:30_	AM	251 374	Volume 225 of Mortgages on page 409.
	LINS, Etal	(Omelda) Imelda		_Lawrence_IMarklien,_etu	x W. Deed	Mar.	1	1:20	PN	278	NE Sec. 2, T9N, RE, etc. Lot 5, Lady Bird Subdivision, Village of Spring
	LINS	Kathleen J.	Theodore J.	Orville Stoltz, etux	387668 W. Deed 387717	1973 Mar. 1973	19	8:30	AM	374 483 374	Green being Pt: NE NW Sec. 18-8-4
_	LINS, Estate	Colleen R.	Rosemary	Robert A, Lins Spring Green Rod and	Cert. Term. 388949	Mar.	20	11:115	AM	515	SEA; ELSWA; & SWASWA w/except. Sec. 23, T9N, R3E NEANWA Sec. 1, T8N, R3E. Pt: NEAWA, SEAWA & NEA
	LINS .	Eugene A.		Gun Club, Inc.	W. Deed	May 2	2	3:50	PM	536 578	$SW_{2}^{1}$ Sec. 1, T8N, R3E $SE_{+}^{1}$ Sec. 15, T9N, R3E $SW_{+}^{1}$ Sec. 15, T9N, R3E, $N_{2}^{1}$ Sec. 15, T9N, R3E, $E_{2}^{1}$ Sec. 15, T9N, R3E, etc.
	LINS	John A.	Pauline M	Fred Bindl	Easement 391963	0ct.	18	10:45	·A	472 378	$N_{2}^{\frac{1}{2}}SE_{4}^{\frac{1}{4}}Sec{15}, T9N, R3E, E_{2}^{\frac{1}{2}}SW_{4}^{\frac{1}{4}}Sec{15}, T9N, R3E, etc$
	LINS	Ered Colleen R.		Fred Bindl	Agreemen 392271	1973		10:45	AM	378 474 378	NE <sup>1</sup> <sub>11</sub> NE <sup>1</sup> <sub>12</sub> Sec. 22, T9N, R3E.
	LINS	Eugene A		Gary G. Nachreiner, etux	W. Deed 392489		31	1:45	P	379 379	Pt: NEuswin Sec. 1, T8N, R3E Lot 4 and Ez Lots 5 & 6 Block 12, Village of
	LINS, Est. by Per.R	ep. Edward A		LaVerne L. Notbohm, etux	W. Deed	Nov.	12	8:30	AM	· 67 379	Spring Green.
	LINS	Kathleen J.	Theodore J	. Norbert Paulus, etux		Nov.	14	8:30	AM	96	Lot 7 Lady Bird Sub. Vil. Spring Green.
	LINS	• · · · · · · · · · · · · · · · · · · ·	Rose_H.	Delbert E. Lins, etux.	392897 Land Contr		7				$SW_{\overline{4}}^{1}SE_{\overline{4}}^{1}$ ; $NW_{\overline{4}}^{1}SE_{\overline{4}}^{1}$ ; $NE_{\overline{4}}^{1}SW_{\overline{4}}^{1}$ ; $W/except$ ; $Pt: SW_{\overline{4}}^{1}NE_{\overline{4}}^{1}$ Sec. 35, T9N, $R^{4}E$ , etc.
	LINS	Eva M. Schwar	tz	Vincent A. Garvoille, etal	397587 W.Deed	1974 Sep.	12_	1:25	PM	384 460 385	SEANWA, Sec. 35-9-4; SEASWA, Sec. 26-9-4; SWASWASEA, Sec. 26-9-4; pt. NWANEA, Sec. 35-9-4, etc. In. Bear Creek
_	LINS, Etal	Fred	Reginald	of Wisconsi General Telephone Company	Easement	Nov.	27	8:30	M	672	Pt: SE SE SW LINE SEC. 27 & Pt: SE NE SEC. 27, TION, RBE
	LINS	John J.	Rose M.	John A. Lins, etux	399520 W. Deed	1975 Jan.	24	11:4	0 1	386 М 541	SWLNEL; SELSWL; SEL; SELNWL; NELSWL Sec. 15, T9N, R3E; NNNL Sec. 23, w/except. T9N, R3E, etc. SWLNEL; SELSWL; SELNWL; NELSWL Sec. 15, T9N, R3E
	LINS	John A.	Pauline Mari	e John A. Lins, etux	399521 W. Deed	l Tom I	ווני	77.00	A BA II	E110	MINTELL COO 22 **/OYCON+ MON DOF OHO
	Lins .	Edith Mae	Melvin J.	Bank of Spring Green	400235 Mortgage	1975 Mar.	24	8:30	ΑМ	286 - 456	SINE: EISENWI: & NEISE! Sec. 8: WISWINWI: &Pt:Frac.
	LINS	Edith Mae	Melvin J.	Bank of Spring Green	401671 Cons.R.E. Sec.Agmt.	1975	5		į.	288	6 Sec. 9, Pt: NE4SE
	LINS	Herman H.	Lucille	Robert L. Hottmann	403144 W.Deed	1975	- 1	8:30	ĺ	390	Lots 13 & 14 Blk. 1 Hills Add. Vill. Spring Green.
	All the real of the second process of the second se	Mrs. Anna		Frederick Lins	406122 Satn.	19	976	8:30		7.77	Volume 256of Mortgages on page 642 Vil.Spring Green
	LINS	Henrietta F Harold A.	•	Theodore J. Lins, etux	407345 W. Deed	1976				103 105	Vil.Spring Green Lot 9 Lady Bird Sub. in NEuNWu Sec. 18, T8N, R4E
	LINS	Beatrice		iver Valley Lumber & Tie, In	409807	1976				106	S <sup>1</sup> / <sub>2</sub> SE <sup>1</sup> / <sub>4</sub> Sec. 10, T9N, R3E, Tn. Bear Creek
	LINS	Kathleen J.	Theodore J.	James H. Lins	411361 W.Deed	1976	Ì	8:30		109	Lot 9 Lady Bird Sub. loc. NEWNWW, Sec. 18-8-4, Vill of Spring Green.
	LINS	Carol		Lorraine Gruber, etal	411443 W. Deed	1 1976	5 1	- 1	- 1	109	
	LINS		Lucille M.	Karl G. Stenerson, etux		1977 May	2	.8:30	AN	114	Pt: Assessor's Lot 13 Assessor's Plat Vil. Plain volume 345 on page 300. Pt: NE <sup>1</sup> / <sub>4</sub> NW <sup>1</sup> / <sub>4</sub> Sec. 18, T8N, R4E
	LINS	Diane E. David V.		Baraboo Federal Savings and Loan Association	415088	1977 May				115	Pt: Lots 3 & 4 Block 2 Kelsey's Add. Vil. Prairie du Sac
	LINS	Edith Mae	Melvin J.	Bank of Spring Green	415879 R.E.Sec.Agt.	1977		1		116	S $\frac{1}{2}$ NE $\frac{1}{4}$ ; E $\frac{1}{2}$ SE $\frac{1}{4}$ NW $\frac{1}{4}$ ; NE $\frac{1}{4}$ SE $\frac{1}{4}$ , Sec. 8; W $\frac{1}{2}$ SW $\frac{1}{4}$ NW $\frac{1}{4}$ ; pt. Frac. 6, Sec. 9; pt. NE $\frac{1}{4}$ SE $\frac{1}{4}$ , Sec. 4, all 8-4.
	LINS	Clara W.	a and day dada. U.S.	Norman G. Lins	417340 Mortgage	1977		11:45		118	
	LINS .	James H	P / P in the last of the last	Lawrence D. Robbins, etux	417343	1977 Aug.	- 1	ĺ	l	118	Wasel, Elwi, wint Sec. 26, Tion, R6E  Lot 9 Lady Bird Sub. in Neinwi Sec. 18, T8N, R4E,  Vil. Spring Green
	LINS	Kevin		Commodity Credit Corporati	on 91219	1977 Aug.				תקודק	Grain Dryer, etc. SW4NW4 Sec. 1, T8N, R3E Tn. Spring Green
	LINS	A LLE	Norman G.	Sauk County ASCS Clara W. Lins	417676	1977 Sep.	İ	İ		119	$W_{2}^{1}SE_{4}^{1}$ $E_{2}^{1}NW_{4}^{1}$ & $W_{2}^{1}NE_{4}^{1}$ Sec. 26, Tion, R6E
	LINS	Daniel	Teresa	Bank of Spring Green	418272	1977		1		120	Lot 83 Westbrook Village of Plain.
	The state of the s	Bonnie M. Duane R.	Teresa		421520	Sep. 1978		1		125	SEUSEU Sec. 12. TION. RAE: NEUNEL Sec. 13.
I	LINS	Duane R.	D	Bank of Prairie du Sac		1978		1		127	TION, R4E; W2SW4 Sec. 7, TION, R5E
-			Rose	_Robert_Pulvermacher,_etux	424717	1978	3	8:30		21 <sup>4</sup>	Assessor's lot 34 Vill. Plain.  NE <sub>tt</sub> Pt:/NW <sub>t</sub> Sec. 18, T8N, R4E
	LINS, Est. by Per. R	ep. HermanH.	Lucille M.	Felix Feiner, etux Felix Feiner, etux	Per Rep Deed 424718 Q.C.Deed	July 1978 July	12	1:15	PM	130 83 130 1 85	Pt: $NE_{u}^{1}NW_{u}^{1}$ Sec. 18-8-4
	LINS LINS	Imelda Donald J.		Alvin Fenske, etux	424753 Q.C.Deed					130 129	
-	TIND	חסוומדת חי		NEATH EGHOVE CONY	4.0.Deen	- outa	+2	0.30	- I	זבא	Pt: SE <sup>1</sup> <sub>4</sub> SW <sup>1</sup> <sub>4</sub> Sec. 10, TlON, R4E, Tn. Franklin

130	LOCATE	NAME	ΒY	REFERENCE	то	KEYTABLE	IN	FRONT	OF THIS	SECTION.

	GRANTOR	Civer	GRANTEE	1. NO. OF INSTRUMENT 2. KIND OF INSTRUMENT		T .	ECEPTIO		1. BOOK	DESCRIPTION OF LANDS
SURNAME	GIVEN NAMES A TO K	GIVEN NAMES L TO Z	,	2. KIND OF INSTRUMENT	MONTH	DAY	HOUR	PART OF DAY	2. PAGE	
			Commodity Credit Corporation	n 99144	197	<del>β</del>				
LINS	Eugene		Sauk County ASCS	Fin. St.	Aug	15	9:45	_ AM		Bin, etc. SW4NW4 Sec. 1, T8-9N R3E Spring Green
	Colleen R.			425889	1978		3 . OF	770	131	Lot 1 Cert. Surv. 785 in Vol. 4 Cert. Surv Page
LINS	Eugene A.		Kevin Lins Production Credit	W. Deed 425890	1978	20	1:25	PM	789 131	in $NW_{\mu}^{1}NW_{\mu}^{1}$ Sec. 1, T8N, R3E, Tn. Spring Green Lot 1 Cert. Surv. 785 Vol. 4 Page 785 in $NW_{\mu}^{1}NW_{\mu}^{1}$
LINS	Kevin		Association of Baraboo	Mortgage	Aug.	28	1:25	PM	790	Sec. 1, T8N, R3E, Tn. Spring Green
	Imelda			428623	1978	1.0	1.20	TOL	136 289	Pt: $SE_{4}^{\perp}SW_{4}^{\perp}$ Sec. 10, TlON, R4E, Tn. Franklin.
LINS	Donald J.	w	Donald J. Lins, etal	Affidavit 429701	Dec 1979		1:30	PM	137	Volume 275 of Deeds on page 177
LINS		Theodore J.	Norton W. Walker, etux	Satn.			8:30	AM		Reel 131 Image 406
	Colleen R.		State of Wisconsin Depart.	429815	197	9			138	NW Sec. 1. T8N. R3E: & SEt Sec. 34.
INS, Etal	Eugene A.		Agri. Trade, etc. etal	Farm. Pres	Feb.	23_	8:30	AM	165	T9N, R3E w/except.
ins	Colleen R. Eugene A.		Eugene A. Lins, etux	429866 Q.C.Deed	1979	27	8:30	AM	138 248	$SE_{\frac{1}{4}}^{1}$ Sec. 34, T9N, R3E
TIIO	nagene_v.		nagene ne name e com	431038	1979				140	Pt. lot_31 Assessor's Plat Vill. Plain loc.
Ins	Anna	AND SE APPLICATION AND AND ADDRESS OF THE PROPERTY OF THE	Paul E. Bergman	W.Deed			10:00	AM.	17	$NW_{\mu}^{1}NW_{\mu}^{1}$ , Sec. 8-9-4.
T TMG	77 G '		General Telephone	431466	1979		0.00	TMA	140	ny glamb a ambant a sala o o mana pasa da sala
LINS	Herman G.	Additional and man to a make man and add about all their substitutional additional and an additional additiona	Company of Wisconsin Production Credit	Easement 104386	May 1979		2:00	PM	615 Filed	Pt. $S_{2}^{1}NE_{4}^{1}$ & $NE_{4}^{1}NE_{4}^{1}$ , Sec. 14-9-3 Town Bear Creek
ins	Kevin	Shirley	Association of Baraboo	Fin.St.	May		1:25	PM_		Irrigation system loc. NW4SW4, Sec. 35-9-3.
T 7370	77113 34	36 7		432357	1979		0.20	A34	142 89	Pt. $NE_{\perp}^{1}NE_{\perp}^{1}$ Sec.12, T8N, R3E
LINS	Edith_M	Melvin_J	Robert E. Disch	Mortgage432489	June 1979		8:30	AM	142	rt. hehmeh becers, tone non
LINS	Frank		Gary Lins, etal	W.Deed_	June		8:30	AM	276	Land in City Reedsburg Sec. 9-12-4, See Record.
And a second control of the second control o	Imelda		General Telephone	433753	1979			}	144	
LINS	Donald J	-	Company of Wisconsin	Easement	Aug.		2:00	PM		Pt. SZNETSWT, Sec. 10, TION, R4E, Town Franklin
LINS	Bonnie M. Duane R.		General Telephone Company of Wisconsin	434028 Easement	1979 Aug.		12 <b>:</b> 55	PM	144 836	Tn. Honey Cree Pt. $SW_{\overline{4}}^{\frac{1}{4}}SW_{\overline{4}}^{\frac{1}{4}}$ , Sec. 12 & $NE_{\overline{4}}^{\frac{1}{4}}NW_{\overline{4}}^{\frac{1}{4}}$ , Sec. 13, T1ON, R4
/	Lucite Ite			440835	1980	ĺ		į	155	$1/6$ int. in Lots 9 & 10 & $S_{\frac{1}{2}}$ Lot 11 & Pt. Lot 8
LINS, Est.	Clement		Anne W. Lins	Cert.Det.De	·	_	<u>8:30</u>	MA ¢		Blk 12 Orig. Plat Vil. Spring Green
TNS Fototo	Tidesco and A		Mhoodona T Tina chaling	441347	1980		A.ac		156	An undivided 1/6 int. in: Pt. lots 8 & 11, lots
LINS, Estate	Edward A.	, For and IN after to the anticle of the	Theodore J. Lins, etalAme	nd.Fin.Jdgmt 441523	1980		8:30	am	766 157	9 & 10 Blk. 12 Orig. Plat_Vill. Spring Green Lot 9 & 10, pt. lots 11 & 8, Blk. 12,
LINS	Anne W.	Richard C.	Angeline Lins, etal	Q.C.Deed	Oct.	13	8:30	AM	72	Orig. Plat Vill. Spring Green
	Bonnie M.			441526	1980				157	SETSET, Sec. 12, TlON, R4E; NETNET, Sec. 13, Tl
LINS	Duane R.		Bank of Prairie du Sac	_ Mortgage			10:30	AM.	76	R4E; WZSWT, Sec. 7, TION, R5E, etc.
.INS	Kevin		Commodity Credit Corp. Sauk Co. ASCS Office	109636 Fin.St.	1980 Oct.	23	8:30	AM	Filed	One_Circle_Wet_Hopper_bin, auger, concrete, etc loc. SEHNEUSWU, Sec. 1, TON, RSE Tn. Spring Gre
A STATE OF THE PARTY AND AS ASSESSMENT OF THE PARTY OF TH		T : NO VINIGORIA ARE MARKE HE HIS CONTINUE MORNING MARKET								
	·									
									-	
and the contraction of the contraction of the contract of the	NOV 2 2 NOV 20 NOV NAME NAMES AND ADDRESS AND AND ADDRESS AND AND AND AND AND AND AND AND AND AND	M	The second secon	At the six Annual Share tay ( or Jon				. ,		
COMPANIENTE I DESCRIPTION DE CONTROL DE CONT	PRINTER TO THE PRINTER AND ADDRESS AND ADD				]					
	,									
Microscomonocomos de la castición de partition de la castición	a see of the second second second second second second second second second second second second second second	there are supplied for the supplied response to the supplied t				ļ				
						1.				
and the second s				THE ATTENDAY CONTRACT OF A SAMETHING					.,	
		-						,		
				y were one we as a supplement of the second of	1					
and a secondary constraint worked and in the contract of the c	# 1 - 1 - 2 - 2 - 1 - 1 - 1 - 1 - 1 - 1 -				.		,			
			- 10 0 0 0 0 0 0 0 0 0 0 0 0 0 0 0 0 0 0	A SECOND STATE OF THE SECO	1	1.				
77 Bouldanie and										
MOTORON AND ANALOSS MORROW MORROW MY AS DESIGNATION IN AN ACCORDING MORROW AND A SECURITION AND ASSESSMENT OF THE ASSESSMENT ASSESSM		The second of the second secon			1					
				and the second s	1		, am -			
Mandrenamina conjuntacionamina del composito					1			- MANY MOONE AN		
or a supplementary particular particular for the first of										
The second secon	MI 1977 C. S. S. S. C. S. S. S. S. S. S. S. S. S. S. S. S. S.	2.00 TO 100 2 1 1000 TO 1000 TO 1000 TO 100				1				
**************************************	MIGNA	de e e common de marine au e e e e e e e e e e e e e e e e e e						ļ <b>.</b>	<b> </b> -	
		ł		· · · · · · · · · · · · · · · · · · ·	-					
<u>.</u>										
				, , , , , , , , , , , , , , , , , , ,				-		
MINISTER SEASON IN THE PROPERTY OF THE PARTY	A . A state of other a state of the state of				,					
				en come as area are one one a same constable also animals are						
						1			il	
					. ,,					
			`	- Annual Manual						
					•	1				
untan kembanan situmuhankanan az anandaramanan menahanan menahan menahan ke			<u> </u>			-				
					1				<b>.</b>	
		1			1			1		
		1		ii .	11	Ί.	l	1	II	1
				- COMMUNICATION STATES						
							Ac e- no			



DOCATE NAME BY REFERENCE TO KEYTABLE IN FRONT OF THIS SECTION.

	FAULTLESS RECORD INDEX			**************************************							H. C. MILLER CO., MILWAUREE Y-00384
		GRANTOR			1. NO. OF INSTRUMENT	DATE	OF RE	CEPTION		1. BOOK	
·	SURNAME	GIVEN NAMES A TO K	GIVEN NAMES L TO Z	GRANTEE	2. KIND OF INSTRUMENT	монтн	DAY	HOUR	PART F DAY	2. PAGE	DESCRIPTION OF LANDS
					348253	1966	-			327	Part Sw4 & SE4 SE4 S32 T13N R7E;/Nw4 NE4; E2 Nw4
	LITSCHER, ESTATE	John C.		John H. Litscher etux	Exec.Deed		10	11:20	AM	302	Part SW4 NE4 Section 5 T12N R7E
The application of the second		Joyce L.		,	348254	1966				233	NW4 NE4, Part of E2 NW4 SW4 NE4 all in S5 Tl2N R7E
	LITSCHER	John H.		FEDERAL LAND BANK	Mortgage 348255	Jan 1966	10_	11:20	_AMA 	210 327	SE4 SE4, SW4, all in S32, T.13N R7E. Sha NW4 S14; SW4 S14; Eha SE4; SE4 NE4 S15; NE4 NE4
	LITSCHER, ESTATE	John C.		LeRoy Litscher	Exec.Deed	-Jan	10_	11:20	AM	305	S22; NW4 NW4; Pt. E2 SW4 NW4 S.23; Fr.#3 SE4 NW4 etc
	TIMOGUADA	•	T D-	TODODAL TAND DANK	348256	1966				233	St NW4, SW4 S.14; SE4 NE4, Et SE4, S.15; NE4 NE4-
	LITSCHER	Joan	LeRoy	FEDERAL_LAND_BANK	Mortgage 31.8257	_Jan_ 1966	10- -	11:20	AM	214	S.22; NW4-NW4,-PtE2-SW4-NW4;-F.3-SE4-NW4-etc.
	LITSCHER, ESTATE	John C.		Frances U. Litscher etal	348257 Will,Cert.Pr		10	<u>4:30</u>	PM	308	See Record
	LITSCHER	Frances U.		Albert H. Jahn etux	348463 W. Deed	1966	26	3:45	nπ ∦	327 558	Lot 7 Block 3, White Pine Subdivision being part- of the SE4 NE4 of Sec. 1 TllN R6E.
	TITIOOTER	Frances U.	Marjorie A.	Albert • Baim etux	348780	1966	20	ا ـ د4 ور	11-	328	The South 30 acres of the SET of the NET of
	LITSCHER		Robert_H	C.P.Fox,_etux	W. Deed	Feb.	-24-	1:45	PM	328 177	The South 30 acres of the SE <sup>1</sup> / <sub>4</sub> of the NE <sup>1</sup> / <sub>4</sub> of Sec. 30 TLN of R7E.
	LITSCHER	ş.·	Marjorie A. Robert H.	Philip C. Eschenbach, etux	348814 W.Deed			9:20	M I	_328 20 <b>1</b>	$SW_{4}^{\frac{1}{4}} SE_{4}^{\frac{1}{4}}$ ; and $S_{2}^{\frac{1}{2}} NW_{4}^{\frac{1}{4}} SE_{4}^{\frac{1}{4}}$ of Sec. 30, T12N, R7E.
	T T T T C C L L D D		Marjorie		_349259	1966			1	328	₩호 SW4 NE4 SW4 Sec. 5 T9N R6E; ₩호 NW4 Sec.8 T9N R6E
Margara continuente propositione de Propos y Acosto descripto agrecos un como un timo el materia semina circo e per maior e	LITSCHER	John H. Joyce	Marjorie A.	LeRoy Litscher	Q.C.Deed349798	Apr. 1966	1.	2:00	M	633	NE4 Sec. 7 T9N R6E Pt: NW4 NW4 Sec.29, T12N, R7E.
	LITSCHER			Mildred E. Canepa	W.Deed	Mav_	10	10:15	AM	11/12	2 02 1 1 1 4 1 1 4 1 5 5 5 6 5 7 1 1 1 1 1 1 1 1 1 1 1 1 1 1 1 1 1 1
	LITSCHER	Francis U.		Tules M. Wan Tirebank atom	349801	1966	70	77.00	,	_329	Part NE Corner of NW4 NW4 Sec. 36, Tl2N, R6E,
		Joyce L.		Luke T. Van Lieshout, etux		1966	li	11:30		235	$NW_{4}^{1}NE_{4}^{1}$ : Part $E_{2}^{1}$ $NW_{4}^{1}$ : part $SW_{4}^{1}NE_{4}^{1}$ ; all in Sec. 5.
The second secon	LITSCHER	John H.		Federal Land Bank		June	28	2:15	PM	589	$NW_{4}^{\frac{1}{4}N}E_{4}^{\frac{1}{2}}$ ; Part $E_{2}^{\frac{1}{2}}$ $NW_{4}^{\frac{1}{2}}$ ; part $SW_{4}^{\frac{1}{4}N}E_{4}^{\frac{1}{2}}$ ; all in Sec. 5, T12N, R7E, SE $_{4}^{\frac{1}{2}S}E_{4}^{\frac{1}{2}}$ ; SW $_{4}^{\frac{1}{2}}$ All Sec. 32, T13N, R7E.
	LITSCHER, Estate	Carl (David)	_	General Telephone Company	352447 Easement	1966		_8:30	۱,۷۷	.333	Milk SER Son O TON DEE Town of Desiring in Co-
	-,				353391	1967			1	334	NW4_SE4_Sec2,_T9N_R6E,_Town-of-Prairie-du-Sac
	LITSCHER		Lenard	Sauk_County	Hwy . Conv.	Jan. 1967	24	10:00	_AM		Pt: SW4 NW4 Sec. 29, TlON R5E.
	LITSCHER	Grace		David Litscher	354234 W.Deed	1967 April	_5	9 <b>:</b> 15	AM		NW 4SE 4; SE 2NW 4; SW NE All Sec. 2, T9N, R6E;
	TTOOTIO	Jane		Bank of Prairie du Sac	354235	1967	٠,			239	
	LITSCHER	David			Mortgage 354236	April 1967	_5	9:15	AM	508	NW ase a; se anw a; swane a All Sec. 2, T9N, R6E;
	LITSCHER	Jane David		Grace Litscher	Mortgage_	April	1 1		ш	510	NW 45E 4; SE 4NW 4; SW 4NE 4 All Sec. 2 T9N, R6E;
	LITSCHER		Marjorie A. Robert H.	Mildred E. Canepa	356235 W.Deed	1967		11:40	- 11	3 <u>3</u> 8	Part:
	, DIII OILIII		Marjorie A.	Allueu E. Caropa	36031.6	1068				344	_NW14_NW14_Sec. 29, Tl2N, R7E;
The state of the s	LITSCHER		Robert H.	C.P.Fox, etux	W.Deed 361904	June 1968	25	10:30	M.	261	Pt: SE4 NE4 Sec. 30 Tl2N R7E.
	LITSCHER		Marjorie Robert	Eugene H. Kluender, etux	361904 W.Deed	Sept	20	2:05	P <b>M</b>	261 346 127	Part SW4 SW4 Sec. 20, Tl2N, R7E;
			Marjorie		363609	1969	-	07		348	The body supplies the state of
	LITSCHER		Robert	Donald P. Schroeder Sr.etu	x Land Cont		15	2:40	PM ∏		Pt: NW SW Sec. 20-12-7
	LITSCHER		Marjorie Robert H.	Richard L. Buelow, etux	363878 W.Deed	1969 Feb.	7	.3 <b>:2</b> 0.	. M.C	348	Dea mi out col o 10 mion por
,	DI TO OTHER	Joyce L.		The Federal Land Bank of	364257	1969		الد∪2•دٍ	-M	250_	Pt: Eb Sw4 SE4 Sec. 19, T12N-R7E.  Nw4 NE4; Eb Nw4 except pt S Tn Rd; Pt:Sw4 NE4 5-12-7
	LITSCHER	John_H	Robert	Saint Paul	Mortgage	Mar.	13.	2:10	PM	521-	SE14-SE14; -SW14-all-Sec-32, -T13N-R7E.
	LITSCHER		Marjorie	Gerald Kieffer, etal	364272 W.Deed			2:30			Part SWASWA Sec. 20, T12N, R7E;
			Lovice L.		365299_	1%9				350	SW4 SE4 Sec.9; SE4 SE4 Sec.9; SW4 SW4 Sec.10; W2
	LUETSCHER		Melvin E. Lovice L.	Luetscher Green Acres, Inc.	7. 12200	•		8:30	AM		SE's SW's Sec.10; NW's NW's Sec.15, T9N R5E, etc. S's NE's; Pt:NE's Sec.16; Pt: NW's AE's all Sec. 16,
-	LUETSCHER	-		Luetscher Green Acres, Inc.	365300 W.Deed	1969 May	23	8:30	AM	350 290	TON RSE.
			Lovice L.		365301	1969			-#	350.	
consistence of section and the designation becomes approximately an executable of a	LUETSCHER		Melvin_E Marjorie	Luetscher Green Acres, Inc.	W.Deed365826	May	23	_8:30	AM		Pt: Sec. 16, T9N R5E - see record.
	LITSCHER			Dennis A. Lange, etux	W.Deed	June	27	.8:30	AM	351. 17	Pt:NW4 SW4 Sec.20, Tl2N R7E.
	LITSCHER		Marjorie Hobert H.	Harlan E. Buelow, etux	3661415 W. Deed	1969	_	9 <b>:</b> 55 #	м	351	
	DITO CHIM	The state of the s		#s	368838	1970		י כנייל	111	_574_ 354	Part NE SE Sec. 19, Tl2N, R7E.
	LITSCHER		Marjorie Robert	Gary Steinhorst, etux	L.Cont.	Feb.	16	3:45	PM	469	Part NW4 SE4 Sec. 30, Tl2N, R7E;
	LUETSCHER	Alvin	Miriam	Earl E. Broderick, etux	369232 Satn•	1970 Mar.	16	8:30	ηМ	255 250	Volume 120 of Mortgages on Page 245.
	to design the second se		A TO THE REAL PROPERTY AND THE PROPERTY OF THE		369233	1970				255	
_	LUE TS CHER	Alvin	Miriam Marjorie	Earl E. Broderick, etux	Satn.	Mar.	16	8:30	AM	251	Volume 179 of Mortgages on Page 601.
	LITSCHER		Robert H.	Leonard E. Kluge, etux	371267	1970 Aug.	<u>,                                   </u>	10:05	ΔМ	.357	Pt: NE NW Sec. 30, Tl2N R7E
	The second section of the second section of the second section of the second section s		Marjorie	etux	371817	1970				. 358	
	LITSCHER		Robert_H	Gerhart H. Hammermeister, Production Credit	W.Deed _41862	Sept_ 1971	4_	2:55	PM	_ 311	Pt: NWA SEA & NEA SEA Sec. 19, Tl2N R7E Livestock, Machinery & Equipment, 20 x 70
	LITSCHER	Joyce John		Association of Baraboo	Fin. St.	1971 Apr.	12	2:15	PM	FILED	Harvestore in Sec. 5-32, Twn. 13N, R7E.
			Marjorie A.		374709	1971	į			361	and the same and t
	LITSCHER	Joyce L.	Robert H.	Michael W. A. Hayes The Federal Land Bank	Land Contra 375118	12077		1	1	260	Pt: NE SE Sec. 30, T12N R7E. NWA NEL; Pt: E NWA; Pt: SW NEA, Sec. 5, T12N R7E
	LITSCHER	John H.		of Saint Paul	Mortgage	May	17.	2:20 -	PM	621 364	SEL SEL; SWL; all Sec. 32, TI3N LTE
	LUETSCHER, Estate	Alvin A.			377440	1971	7/	8.30	A 7.4	364	
			Leroy,	-TT TONE - NO ODOLIGE	Final Jdgmt.	1972	•			367	Pt: NW NE Sec. 1, T9N R6E.
	LITSCHER, Etal	David, Jane,	Lenard, Shirley	Grace_Litscher	W.Deed	Mar.	23	10:5	AM	563	NE' Sec. 7, T9N R6E; W NW Sec. 8, T9N R6E etc.
			Leroy, Lenard Shirles	Lerov Litscher	380323 W-Deed	1972		10:50	l <sub>MΔ(</sub>	367 561	Was Swa & NE Swa Sec. 5; E 3/4 Was NW Sec. 8, all T9N. R61
	LATOMINIO BUCL		. ,		381392	1972	1			368	
	LITSCHER	Joan	LeRoy	Harlin A. Fiene, etux	Land Contr.		22	8:30	AM	608	E3/4 W2 of W4 Sec. 8, T9N, R6E.
	LITSCHER	Joyce L. John H. Jr.		The Baraboo National Bank	385584 Mortgage	1972 Nov	17	11:50	АМ	272 10	SW4; SE4 SE4 Sec.32, T13N R7E. E2 NW4 w/except.
THE RESIDENCE OF THE PARTY WHICH PROPERTY IS NOT A THE PARTY PROPERTY OF THE PARTY WHICH IS NOT THE PARTY OF		Ount in Orein	Marjorie		386384 W. Deed			11:25		373 158	and the second s
	LITSCHER		Robert H.	Gary Steinhorst, etux		Dec.	29	11:25	AM	158 .	Pt: NW SE 4 Sec. 30, Tl2N, R7E.
	LITSCHER		Marjorie Robert H.	Gary Steinhorst, etux	387852 W.Deed	1973 Mar.	28	3:45	M	374 588	Pt. NW SE's, Sec. 30, Tl2N, R7E.
	T TMOOTUUD	· _			388616	1973		ĺ		375	Di alarri a compani man mi alarri a
	LITSCHER	Joan F.	Leroy E. Nyla J.	Hazel Irene Paske	W. Deed 390216	May 1973		8:30	M	308_ 3 <b>7</b> 6	Pt: Sawa Sec. 23, Tl2N, R7E. Pt: Naswa Sec. 23-12-7. SWuswi Sec. 27; Nwunwi Sec. 34; NEine Sec. 33; Sase Sec. 28; Neusei Sec. 28; Tlon, R5E, etc.
	LUETSCHER		Wilbur J.	Wilbur J. Luetscher, etu	Q.C. Deed	July {		8:30	AM	736	Sassa Sec. 28; Nease Sec. 28; Tion, R5E, etc.
	T TROCKED	•	Tanar	Richard Walls, etux	390494 W. Deed	1973 Aug.		11:45	ΔМ	377	Pt: SW\(\frac{1}{4}\)SW\(\frac{1}{4}\) Sec.5, T9N, R6E
	LITSCHER		Leroy	Witchard Marry's Cony	n. Deed	vaR.	-		11.11		10. Duitout pecs/2 12/12 1/02

GENERAL INDEX—GRANTOR  (											
		GRANTOR			1. NO. OF INSTRUMENT	DATE	OF REC	CEPTION	:	1. BOOK	
	SURNAME	GIVEN NAMES A TO K	GIVEN NAMES L TO Z	GRANTEE	2. KIND OF INSTRUMENT	MONTH		<del></del>	PART F DAY	2. PAGE	DESCRIPTION OF LANDS
	LITSCHER		Leroy Marjorie	Richard Walls, etux	390497 L.Contract 391850	1973 Aug. 1973	_8_1	L:20_	PM	377 166 378	Pt: SW <sup>1</sup> / <sub>4</sub> SW <sup>1</sup> / <sub>4</sub> Sec.5, T9N, R6E
	LITSCHER		Robert H.  Marjorie	Gary L. Hammermeister, etu The Federal Land Bank of		0ct.	10 4	:05		388	Pt: NW <sup>1</sup> <sub>4</sub> SE <sup>1</sup> <sub>4</sub> & Pt: NE <sup>1</sup> <sub>4</sub> SE <sup>1</sup> <sub>4</sub> Sec. 19-12-7
	LITSCHER		Robert H. Shirley E.	Saint Paul General Telephone	Mortgage 394704	Nov.		2:45	PM	381	Pt: SW <sup>1</sup> <sub>4</sub> NE <sup>1</sup> <sub>4</sub> Sec. 30, Tl2N, R7E TION, R5E.
	_LITSCHER	-	Leonard	Company of Wisconsin	Esmt.	Apr.	16 8			381	Pt: $SE_{\mu}^{1}SW_{\mu}^{1}$ & $SW_{\mu}^{1}SE_{\mu}^{1}$ Sec. 20 &NW $_{\mu}^{1}NE_{\mu}^{1}$ Sec. 29; &Pt: $E_{2}^{1}NE_{\mu}^{1}$ Sec. 29
	LITSCHER		Lorin C.	Earl L. Loyster	394931 Q.C.Deed 396054	Apr.	26   8	8:30	АМ	381 617 383	Pt: $S_{2}^{1}SE_{4}^{1}$ Sec. 6, T9N, R6E, Tn. Prairie du Sac
<u> </u>	LITSCHER,_Estby_	PerRep	Susan_M	Lucille Palan, etal	W. Deed 401563		20	8:30	A	1 119	Lot 4 & 9 w/except. Blk 3 Woodruff's Add. Vil. Sauk City
	LITISCHER , Lancine	Joan	ිLeRoy Marjorie A.	Harlin_AFiene,_etux	W. Deed 405398	June 1976		8:30	_AM		E3/4W 2NW 4 Sec. 8, T9N, R6E
	_LITSCHER		Robert H. Marjorie A	Michael W.A. Hayes, etux		Jan 1976	21	4:25	PM	101	######################################
	LITSCHER	*	Robert H. Marjorie	Gordon R. Glorch, Sr.	Land Contr 408818	1976			PM	138 105	$SW_{\mu}^{1}NE_{\mu}^{1}$ Sec. 30, Tl2N, R7E, w/except, etc.
-	LITSCHER		Robert H. Marjorie A.	Gary L. Hammermeister, et	408820	1976		:35	MA	315	
	_Litscher		Robert H. Marjorie	Gary Steinhorst, etux	W. Deed 408885	July 1976		8:55	j	105	
	LITSCHER	1.5 4	Robert H. Shirley	Richard L. Buelow, etux	Land Contr 408954	1976	\$			105	Pt: ESSWUSEU Sec. 19; T12N, R7E  NEUNEU Sec. 29; NWUNEU Sec. 29; NWUSEU Sec. 20; SWUSEU  Sec. 20; SEUSWU Sec. 20; SWUNWU Sec. 20; T10N, R5E, etc.
	LITSCHER		Lenard	Farmers & Citizens Bank	Mortgage 409470	July 1976	27 ]			5 <u>44</u>	
	LITSCHER	Grace A.		Raymond R. Mueller, etux	W.Deed 411731	Aug. 1976	P	- 1	- 1	327 109	W2SW4, Sec. 6-10-6; W2E2SW4, Sec. 6-10-6.         Gov. Lot 1 Sec. 35, Tl2N, R7E. Pt: Gov. Lot 3 Sec. 34,
	LITSCHER		LeRoy E.	Donald T. Burton, etal	W. Deed. 412290	Dec. 1				110	T12N, R7E
	The state of the s	Debra Lee	Lawrence C.		W. Deed 412429	1977		0:00		110	Lot 13 Blk 4 Turner & Grubb's Add. Vil. Sauk City
	LITSCHER	John H.	M	Brandt's Sign Service	Lease 412445 Land Contr.	1971	7		1	1 791 110 807	
	LITSCHER	- Add Weeken day de Miller (the form of the server of the server of the Add the server	Marjorie A.	Owen L. Hinrichs, etux.	417985	1977				119	
	LITSCHER	- THE THEORY AND A SECOND OF AN ADMINISTRAL OF MAINTENANCE OF	Robert H. Marjorie A.	Gary Steinhorst, etux	W. Deed 421184	Sep. 1978 Feb			PM		Pt: NW <sup>1</sup> <sub>4</sub> SE <sup>1</sup> <sub>4</sub> Sec. 30, T12N, R7E
	LITSCHER		Robert H.	Gordon R. Glorch, Sr.	Land Contr	1978			DM	127	Lot 1 Cert. Surv. 511 Vol. 3 Cert. Surv. Page 511
	LUETSCHER, Est.	7 - 1-	Miriam	Elizabeth A. Luetscher Commodity Credit Corporation		1978				205 FI <b>LE</b> D	Pt: NWHNEH Sec. 1, T9N, R6E
	LITSCHER,	John	Marjorie	Sauk County ASCS	Fin. St. 426933	1 -210		- 1	Ц		IL TO THEILDEN, OF MUNDEN, DECA ITA ITEMA MITE FOR MUNDANN DECA
$-\parallel$	LITSCHER		Robert Marjorie A.	Earl K. Wichern, etal State of Wisconsin Dept.	Land Contr	ii 1978 i			ii ii	433_ _134 596	∥SEtSEt Sec. 30, Tl2N, R7E; Pt: SEt Sec. 30, Tl2N, R7E
	LITSCHER, Etal		Marjorie	rade & Con. Protect.,etc. State of Wisconsin Depart.	Farm Pres. 429813	1979		30		138	Pt: $N_{2}^{1}NW_{4}^{1}$ Sec. 30, Tl2N, R7E & Pt: $E_{2}^{1}SW_{4}^{1}$ Sec. 30, Tl2N, R7E Pt: $NW_{4}^{1}NW_{4}^{1}$ Sec. 5, TllN, R7E; Pt: $W_{2}^{1}W_{2}^{1}SW_{4}^{1}$ Sec. 32,
$\dashv$	LITSCHER, Etal	Joyce L.	Robert	Agri. Trade, etc, etal	Farm. Pres.	1979				139	T12N, R7E, etc. SW $_{\overline{4}}$ ; SE $_{\overline{4}}$ Sec. 32, T13N, R7E. Pt: $E_{\overline{2}}$ NW $_{\overline{4}}$ ; NW $_{\overline{4}}$ NE $_{\overline{4}}$
	LITSCHER	John H.	Marjorie	The Baraboo National Bank St.of Wis.Dept.Agriculture	432721	1979				142	Pt:NWLNWL Sec.5, TllN, R7E; Pt:WWSWL Sec.32, Tl2N,
	LITSCHER, Etal		Robert	Trade & Consumer Prot., eta	1 Farm.Pres.	July 1979			-	145	R7E; Pt: $N_{\bar{\mu}}^{1}$ Sec.31,T12N,R7E; $N_{\bar{2}}^{1}$ NE $\frac{1}{\mu}$ NE $\frac{1}{\mu}$ 6-12-7,etc.
	LUETSCHER	Eileen R.		LeRoy E. Luetscher	Mortgage 434471	1979		1	- #.	145	Pt. Lot 1, Blk. 13, Mott's 1st Add. City Reedsburg
	LUETSCHER		LeRoy E.	Eileen R. Luetscher	Q.C.Deed 434833	1979		- 1	- 1	. 146	Pt. lot 1 Blk. 13 Mott's 1st Add. City Reedsburg.
-	LUETSCHER, Petitione	r Eileen R.		LeRoy Luetscher, Respondent	434914	1979				146	Pt. lot 1 Blk. 13 Mott's 1st Add. City Reedsburg.
	LUETSCHER	Joyce L.	Lovice L.	Luetscher Green Acres, Inc Production Credit Associat of Baraboo	ion 435500 Mortgage	197	9	3:45		241 147	Pt. Assessor's Lot 31 Assessor's Plat Blackhawk  NWLNEL; Pt. EZNWL; Pt. SWLNEL; Sec. 5, Tl2N, R7E  SELSEL; SWL Sec. 32, Tl3N, R7E
	LITSCHER LITSCHER, Etal	John H. Joyce L JohnH		State of Wisconsin Depart ment of Agri Trade, etc, eta	- 436672	1980		3:30	∦		
	LITSCHER, Etal	UVALLIII		ment of Agri Trade, etc, eta State of Wisconsin Depart- ment of Agri Trade, etc, etal	1 1176677	แลกหก	<b>A</b> 1		11	91 149 93	Pt $SW_{\frac{1}{4}}^{\frac{1}{4}}$ ; $SE_{\frac{1}{4}}^{\frac{1}{4}}$ Sec 32 T13N R7E; Pt $NW_{\frac{1}{4}}^{\frac{1}{4}}NE_{\frac{1}{4}}^{\frac{1}{4}}$ W/except; Pt $SW_{\frac{1}{4}}^{\frac{1}{4}}NE_{\frac{1}{4}}^{\frac{1}{4}}$ Sec 5 T12N R7E $S_{\frac{1}{2}}^{\frac{1}{2}}NW_{\frac{1}{4}}^{\frac{1}{4}}$ Sec 14; $E_{\frac{1}{2}}^{\frac{1}{2}}SE_{\frac{1}{4}}^{\frac{1}{4}}$ ; Sec 15; $NE_{\frac{1}{4}}^{\frac{1}{4}}$ NE $\frac{1}{4}$ Sec 22; $NW_{\frac{1}{4}}NW_{\frac{1}{4}}^{\frac{1}{4}}$ ; Pt $E_{\frac{1}{2}}^{\frac{1}{2}}SW_{\frac{1}{4}}^{\frac{1}{4}}NW_{\frac{1}{4}}^{\frac{1}{4}}$ Sec 23-12-7,etc.
	LITSCHER, Etal	Joyce L John H	,	The Federal Land Bank of Saint Paul	436891 Mortgage	Jan 1980 Jan	21	3:30	PM	149	Pt $E_{2}^{1}NW_{4}^{1}$ , $NW_{4}^{1}NE_{4}^{1}$ , Sec 5 Tl2N R7E etc. $SW_{4}^{1}$ , $SE_{4}^{1}SE_{4}^{1}$ Sec 32 Tl3N R7E
	LITSCHER	John H		Adams Marquette Electric Cooperative	437017 Esmt	1980 Jan	28 :	1:00	-		Pt SE <sup>1</sup> <sub>4</sub> SE <sup>1</sup> <sub>4</sub> Sec 32, Tl2N R7E
	- And a same an analysis of the same and the	Felitzila	Martin	School District No 4 Th Honey Creek	437327 W Deed	1980		9:25	-	150 225	
	LUETSCHER			The Federal Land Bank of Saint Paul	437392 Mortgage	1980		1:00		150	Pt SWLSWL Sec 27; SWLSEL; NELSEL; WSSELSEL Sec 28;
	LUETSCHER	agence and account the national entered and accountable to a	Nyla J. Wilbur J.	Frank W. Statz, etux	437607 W.Deed	1980 Mar.		3:30		150	SWUSEU, Sec. 27; NWUNUU, Sec. 34; NEUNEU, Sec. 33; SWUSEU, WESEUSEU, NEUSEU, Sec. 28, TION, R5E w/excep.
	LUETSCHER		Nyla J. Wilbur J.	Frank W. Statz, etux	437608 Land Cont.	1980 Mar.		3:30		150 683	EZSEÜSEÜ. Sec. 28. TION. R5E Town Honey Creek.
	LITSCHER, Etal	Joyce L. John H.		State of Wisconsin Depart- ment Agri Trade, etc, etal	438028 Farm. Pres.	1980 Mar	1 1	3:30	- !!	332	Pt. $SW_{\overline{+}}$ ; $SE_{\overline{+}}SE_{\overline{+}}$ Sec 32, T13N, R/E; Pt. $IW_{\overline{+}}IWE_{\overline{+}}$   & $E_{\overline{-}}^{1}NW_{\overline{+}}^{1}$ & Pt. $SW_{\overline{+}}^{1}NE_{\overline{+}}^{1}$ Sec 5, T12N, R7E
	LITSCHER, Etal		LeRoy	State of Wisconsin Department Agri, Trade, etc, etal	Farm. Pres.		31 8	3:30 A		151 334	S-NW- Sec 14; SW- Sec 14; E-SE- & SE-NE- Sec 15; NE-NE- Sec 22; NW-NW-; Pt: E-SW-NW- Sec 23-12-7, etc.
	LUETSCHER	Irvin M.		Wilbur Luetscher	438632 Pr. Atty	1980 May	6  1:	1:30	AM	152 355	Power of Attorney
	LUETSCHER, By Atty i	Fact Irvin	М.	Margaret Luetscher .	438633 Q.C.Deed	******	6 :	11:30	AM		Lot 7. & pt. Lot 6 blk 15 Orig. Plat Vil. Pr.du Sac
	LUETSCHER		Margaret	Ryland A. Block, etux	439159 W.Deed	1980 June	9 8	3:30	AM	153 246	Lot 7, pt. lots 6 & 14, Blk 15 Orig Plat Vill. Prairie du Sac.  Lot 7 No Lot 6 pt. lot 14 all Block 15
	LUETSCHER		Margaret	Ryland A. Block, etal	439370 Rel.Gift Ta	1980 June	19 8	- 1	- 11	121	Orig. Plat vii. Prairie du Sac
	LITSCHER, Etal		Marjorie Robert H.	State of Wisconsin Depart. Agri. Trade.,etc.etal	439558 Farm.Pres.	1980 _July		3:30. A	AM	153 802	pt. $NW_{\downarrow}^{1}NW_{\downarrow}^{1}$ Sec 5, Tlln, R7E; & pt. $W_{Z}^{1}W_{Z}^{1}SW_{\downarrow}^{1}$ Sec 32, Tl2n, R7E, etc.
	•	· · · · · · · · · · · · · · · · · · ·				11 1			11		

150-A LOCATE NAME BY REFERENCE TO KEYTABLE IN FRONT OF THIS SECTION. GRANTOR NO. OF INSTRUMENT воок DESCRIPTION OF LANDS GRANTEE PART OF DAY GIVEN NAMES A TO K GIVEN NAMES L TO Z KIND OF INSTRUMEN HOUR 2. PAGE SURNAME  $SE_{\overline{4}}^{1}SE_{\overline{4}}^{1}$  Sec 30, Tl2N, R7E;  $NE_{\overline{4}}^{1}SE_{\overline{4}}^{1}$  Sec 30, Tl2N, Marjorie A. 439559 1980 State of Wisconsin Depart R7E w/except., etc.  $NE_{\frac{1}{4}}^{1}NE_{\frac{1}{4}}^{1}$  Sec 29;  $NW_{\frac{1}{4}}^{1}SE_{\frac{1}{4}}^{1}$  Sec 20;  $SW_{\frac{1}{4}}^{1}SE_{\frac{1}{4}}^{1}$  Sec. 20;  $NE_{\frac{1}{4}}^{1}SW_{\frac{1}{4}}^{1}$  Sec 20;  $NE_{\frac{1}{4}}^{1}SW_{\frac{1}{4}}^{1}$  Sec 20;  $NW_{\frac{1}{4}}^{1}SE_{\frac{1}{4}}^{1}$  Sec 20;  $NW_{\frac{1}{4}}^{1}SE_{\frac{1}{4}}^{1}$  Sec 20;  $NE_{\frac{1}{4}}^{1}SW_{\frac{1}{4}}^{1}$  Sec 20;  $NE_{\frac{1}{4}}^{1}SW_{\frac{1}{4}}^{1}$  Sec 20,10,5, etc. Farm.Pres July 1 8:30 AM LITSCHER, Etal Robert H. ment Agri. Trade, etc, etal 805 439789 1980 154 Shirley Lenard July 15 | 2:17 PM Farmers & Citizens Bank LITSCHER Mortgage 199 Grace 439976 Mortgage 1980 July 25 2:30 PM Shirley Farmers & Citizens Bank LITSCHER Grace Lenard 154 625 440084 1980  $NE_{\mu}^{1}NW_{\mu}^{1}SE_{\mu}^{1}; S_{2}^{1}SW_{\mu}^{1}NE_{\mu}^{1} Sec 21, T9N, R5E$ 8:30 AM Land Contr July 31 LUETSCHER, By Atty in Fact Irvin M. LeRoy Luetscher 159 138 442658 .980 Pt.  $SW_{\overline{u}}^{1}NE_{\overline{u}}^{1}$  Sec 16, T9N, R5E, Tn. Troy Sauk County Highway Comm. Hwy Conv. 10 11:00 AM LUETSCHER, Etal Kenneth Dec



LOCATE NAME BY REFERENCE TO KEYTABLE IN FRONT OF THIS SECTION.

FAULTLESS RECORD INDEX

	FAULTLESS RECORD INDEX G SURNAME	RANTOR GIVEN NAMES A TO K	GIVEN NAMES L TO Z	GRANTEE	1. NO. OF INSTRUMENT 2. KIND OF INSTRUMENT	1		RECEPTIO		1. BOOK 2. PAGE	DESCRIPTION OF LANDS
	LUCHT, Etal	H ilda Erwin	-	Terry J. Mihlbauer	352943 W.Deed	1966 Dec.	9	11:00	AM	_334 1102	Part SW4SE4 Sec. 15, T13N, R3E;
	LUCHT		Shirley Reinhold	Sauk County	361396 Hwy.Conv.	<b>1</b> 968	. ` `	10;00	i ii	_345 <u></u> 407	Part SWanWa Sec. 2, Tl3N, R3E;
		Elsie August C.		Sauk County	361398	1968	22	70.00	AM	_345 413	Part NW NE Sec. 3, Tl3N, R3E;
	LUCHT, Estate	John W.	2	Mabel Lucht	369434— Jagmt.Sum.Se 384382	1970 t.Mar.	31	2:45	PM	_355 313 _371	Land in Blk 7 Mott's First Add City of Reedsburg. SEANE & Sec. 3 w/except; EZSE & Sec. 3; NW & SW &
	LUCHT,	*	Shirley A	. Reinhold H. Lucht	W. Deed 385326	1972 Sept 1972		9:35	AM		Sec. 2; Pt: Swanwa Sec. 2, all Tl3N, R3E.
	LUCHT	Frieda		Marvin E. Wallsch, etux. The Wisconsin Society	Land Cont388016	Nov.	.6	Д:00	PM	207	NE NWA, Pt: NWA NEA, Sha NWA & No SWA all Sec. 11-Tion RLE Pt: SWA SWA Sec.11 Tion RLE. Pt: NEA SE 10-10-10-10-10-10-10-10-10-10-10-10-10-1
	LUCHT	Frieda		for Ornithology, Inc.	W. Deed 391595	Apr. 1973	5	11:20	1 1	689 378 208	Pt: NM NE NE NE NE SE NE SE NE SE NE SE NE SE NE SE NE NE SE NE SE NE SE NE SE NE NE NE NE NE NE NE NE NE NE NE NE NE
	LUCHT, Estate	Elsie	Victor M.	Frieda Lucht	Abr.F.Jdgt 394336_	1974		10:5	l ii	301	MS NET Sec. 3. TESM. RSE; and Pt: Es SWT Sec. 3
	LUCHT	_August_C	Sarah J.	Dairyland Power Cooperativ	304337	Mar. 197 Mar.		8:30		381	& being in $SE_{+}^{1}SW_{+}^{1}$ Sec. 3, T13N, R3E. $W_{-}^{1}SE_{+}^{1}$ Sec. 3; Pt; $E_{-}^{1}SW_{+}^{1}$ Sec. 3 T13N, R3E, & $SW_{+}^{1}SW_{+}^{1}$ Sec. 3, $SE_{+}^{1}SE_{+}^{1}$ Sec. 4, T13N, R3E, etc.
	LUCHT			Dairyland Power H. Cooperative	394338 Esmt.	1974 Mar.				38	L Pt: SE NE Sec. 3, and E SE SE Sec. 3, T13N, R3E, & NW SW Sec. 2, & Pt: SW NW Sec. 2, T13N, R3E.
	LUCHT, Estate	Carl Herms		Ruth Shultis Lucht	App1. Frop:	1974 June	3	1:19		382	Volume 255 of Deeds P. 146.
	LUCHT, Est.	August C.		Elsie B. Lucht,	409698 Cert. Term.	1976 Aug.	30	2:15	1 1	663	$W_{2}^{1}NE_{4}^{1}$ Sec. 3, Tl3N, R3E; Pt: $E_{2}^{1}SW_{4}^{1}$ Sec. 3-13-3
	LUCHT		Mabel	Roger A. Friede	411672 W. Deed	1976 Dec.	8	9:30	AM		Land in Mott's First Add. City Reedsburg-see record
	LUCHT	Elsie B.		Leo L. Lucht, etux	434693 W. Deed		28	3:25	РМ	_145 869 _153_	Pt. SEuswu, Sec. 3, Tl3N, R3E.
	LUCHT		Martin E.	State Bank of Cazenovia	439522 Mortgage	1980 June		8:30	АМ		Lot 22 Meister's Sub. Tn. Winfield
A MARKET CHARLES CONTRACT CONT	#				M. W. 1 M. W. 104 M. 1 M. 1 M. 1 M. 1					#	
		· · · · · · · · · · · · · · · · · · ·									
	· · · · · · · · · · · · · · · · · · ·				-				.		
										* ************************************	
								1000 0 00		The state of the s	
										der v de Vere ver bereinberer	
				and the second s						Na se se	
		. W. 484 . J						O Novice Add. 18 A	-	v - m v .vv	
, and the same of									 		
	.,	-									
and the second s										Manufacture code of provide all transports — —	
										- 44	
											-
										,	
				,						,	
		•						•			
		<u> </u>								to consultations	
			, , , , , , , , , , , , , , , , , ,					•		V CONT. STANSAGE	
				·				}		<del></del>	
·											
		,									

GENERAL INDEX-GRANTOR CO. MILWAUKEE Y-88384 GRANTOR DATE OF RECEPTION 1. BOOK NO. OF INSTRUMENT DESCRIPTION OF LANDS GRANTEE GIVEN NAMES GIVEN NAMES 2. PAGE SURNAME . KIND OF INSTRUMENT 1966 348786 328 Lot 29, First Addition to Luck's Subdivision in LUCK Ethel M. Ralph H. Wayne D. Mueller, etux Feb. 1966 the Village of Prairie du Sac W.Deed 24\_ .ц:30 PM 351750 Ex.ofLease 230 SeeVolume 273 of Deeds on Page 303. Sept. 12 8:30 AM Virginia H. Riverview Boat Line LUCKE, Etal P 352002 1966 332 526 Part S NW Sec. 35, T12, R5; Northern Natural Gas Co. Lena 30. .8:**9**0 AM Easement\_ Sept. 352777 1966 333 LUCK, EtaI Glenyce J. LaVerne M. Arthur Schadde, etal 28 Part\_SW4NE4 Sec. 36, Tl2N, R6E; City\_Baraboo Nov. \_10:00\_A1 650 W.Deed 1967 353738. .335. LUCK Florian Lyle C. Luck, etux FL SWL Sec. L TION REF land Cont 254 1967 337 -355327-Ethel M. Ralph H. Vincent E. Statz, etux June 119 10:40 AM LUCK Lot 6 Luck's Sub. Village of Prairie du Sac. -W.Deed-355591 \_465 1967 337. LUCK W.Deed July .967 10 8:30 AM \_728\_ 340 Lot\_19,\_First\_Add\_to\_Luck!s\_Sub\_Vil.\_of\_Prairie\_du\$ac Ralph\_H. Donald A. Wenzel, etux Ethel M. 357146 Q.C.Deed 24 2:15 PM LUCK ~63 Part NW4 SE4 Sec. 2, TllN, R5E; Vil. N. Freedom. Lena Vidlage of North Freedom Oct. .340. .357703 1967 LUCKE Virginia H. Riverview Boat Line .8:30 AM --642-30 Part\_of\_Fraction\_2\_Sec.\_9,\_Tl3N\_R6E, Etc. W.Deed Nov. 341 -357828 1967 LUCK, Etal Phyllis Raymond H. Jahn, etux Stanley's Sub to City of Baraboo W.Deed 358192 1968 341 LUCKE, Etal Virginia H. Wis. Power & Light Co. 12 8:30 AM 421 Easement Jan. Part SW4 SE4 Sec. 4, Tl3N, R6E; 343 189 344 Lot 26, First Addition to Luck's Sub., Vil. of Prairie\_du\_Sac.\_Pt.\_S., Swa NEA, Sec.\_1, T9N, R6E .359483 1968 Ethel Ralph Clayton\_L.\_Seekins,\_etux W.Deed .3:35. PM 360446 Part NE SW Sec. 30, TlON, R6E; Lot 2, Luck's Sub., Vil. of Prairie du Sac, being Part SW Sec. 1, T9N, R6E; LUCK, Etal W.Deed 362160 W.Deed July 3:20 PM Elmer Lydia \_376 346 Calvin Wilhelm 1968 LUCK 323 Ethel M. Ralph H. Claire E. Richardson, etux Oct. 2 |3:30 PM 362838 1968 347 (Being Pt: SW NE Sec. 1, T9N R6E.) W 109 ft Lot 14. Luck's Sub. Vil. of Prairie du Sac W.Deed 8 LUCK Ethel M. Ralph H. 11:10 Helen E. Ulcott Vov. 1969 348 \_363709 Affidavit Lot\_29, First\_Add\_to\_uck's\_Sub.\_Vil.of\_Prairie\_du Sec 24 8:30 AM LUCK Ethel\_M. Ralph\_H. Ralph Luck, etux Jan. \_\_285\_ \_351 \_153 Lot 21 First Add to Luck's Sub in Village of Prairie \_366012 1969 LUCK 9\_ \_9:00 AM Ethel ?alph\_ Gilbert Gasner, etux -W.Deed-July du-Sac-(Being-Pt:-S<sup>1</sup>/<sub>2</sub>-SW<sup>1</sup>/<sub>4</sub>-N=1/<sub>1</sub>-Sec.-1-9-6.-) 366619\_ 1969 \_351. (Pt: SW4 NE4 Sec. 1 T9N R6E. LUCK Ethel Ralph. 118 9:45 AM Patricia P. Deutman W.Deed. \_694 Lot\_5\_Luck!s\_Sub.Village\_of\_Prairie\_du\_Sac. Aug ... 366620 1969 .351. Lot 4 Luck's Sub. Village of Prairie du Sac, being LUCK Ethel Ralph 695 353 Patricia F. Deutman W.Deed 367780 Esmt. 18. 1969° \_9:45 AM Pt:\_SW\\\_NE\\\ Sec.\_\_l,\_T9N\_R6E. LUCK Elmer Iydia Gen. Telephone Co. of Wis 7 |8:30 AM Nov. 300 Part SE SE Sec. 27-10-6; Town Prairie du Sac. 367915 1969 353 Lot 23 First Addition to Luckis Subdivision being LUCK 18 9:20 Ethel M. Ralph H. Nov. AM \_405\_ Gilbert Gasner, etux Deed Part: SW4 NE4 Sec. 1, T9N, R6E. Vil. Prairie du Sac. 1970 370031 .356. (Lot 16, First Add to Luck's Sub. in Vil. Pr. du Sac. Ralph Ethel Earl A. Sprecher, etux Pt:SW4 NE4 Sec. 1, T9N R6E. Lot 11, Luck's Sub. Village of Prairie du Sac, being \_May 1970 11 8:00 | -156 W.Deed 358 11 371431 LUCK W. Deed 1:10 PM Aug. Ethel Ralph Kenneth E. Cors, etux Pt:\_SW4\_NE4\_Sec.\_1,\_T9N,\_R6E 1970 359 372598 Pt:SENT Sec. 33, T12N R5E Arthur E. Luck ert.of erm.Nov. 2 8:00 AM 173 LUCK, Estate Linda A. 375747 1971 362 Arthur E. Ione Learman 22 Pr. of Atty 3:05 PM 378 June 37621/1 W. Deed 53 Charles M. Faber, etux 15 1:10 PM Pt:SEAWA Sec. 33-12-5 Vil. Ableman now Rock Springs LUCK, by Attorney-in-fact Arthur July 1971 364 377182 Lot 4, Luck's Subdivision Village of Prairie du Sac Ethe 1 Ralph Thomas D. Murphy, etux W. Deed 2 4;05 PM 39 being Pt: SWaNE4 Sec. 1, T9N, R6E. LUCK Sept. Lot 25 First Add Luck's Sub Village of Pr.du Sac-37.7572. 1971 .364\_ \_\_357\_ \_\_366 \_\_544 Ethel Sept 23 -8:30 AM LUCK Ralph Deane\_A.\_Yanke,\_\_etux W.Deed (Being\_Pt:\_SW4-NE4-Sec.-1, T9N-R6E.) 379464 W. Deed 1972 ᅫ 10:00 AM Pt: SWaNE Sec. 36, T12N, R6E, City of Baraboo. LaVerne M. Thomas F. James Jan. LUCK, Etal 1972 379671 LUCK, By Attorney in Fact Arthur 732 W. Deed 31 2:40 PM Charles M. Faber, etux Jan. Pt: SEAW Sec. 33, Tl2N, R5E. 380140 W. Deed 367 412 1972 Mar. Lot 24, First Add. to Luck's Sub. Vil. Prairie Bruce M. Koch, etux AM 9 8:30 LUCK Ethel Ralph du Sac being Pt: SW4NE4 Sec. 1, T9N, R6E. 382480... 1972 369 LUCK Walter David R. Alwin Pt: SWANEZ-Sec. 30, T10N R6E
Lot 17 First Add Luck's Sub. Vil Prairie du Sacbeing W.Deed July. \_7\_10:30 AM -58**7**-.383225. 1972 370\_ Ethel Pt: SW4 NE4 Sec.1, T9N R6E James E. Kratzke W.Deed 385622 W.Deed LUCK Ralph\_ 312 372 392 ·PM 10 2:00-Lot 4 of Lubec Meadows, being Pt: SE4NW4 Sec. 1, Larry C. Roelke, etux 21 9:55 AM LUCK, Etal Nov. Ralph H. T9N, R6E, Village of Prairie du Sac. Lot 6 Lubec Meadows Village of Prairie du Sac being \_385793 1972 .372 LUCK, Etal Ralph H. Douglas R. Orr, etux W.Deed Nove Pt: SE NW Sec.1, T9N R6E. 29 1,78 386308 373 122 Lot 5, Lubec Meadows, pt. SE & NWa, Section One, 1972 Dec. 22 4:15 PM LUCK, etal W. Deed Town 9 N, R 6 E, Village of Prairie du Sac, Ralph H. Larry C. Roelke, etux Elmer Ivan 386571 373 1973 Andrew John W walten 319 Land in the Village of Prairie du Sac, See Record LUCK, etal Robert B. Hohneke, etux W. Deed ... Jan. 10 1:05 PM 373 386574 1973 Minor Jan. 10 1:05 PM LUCK, by Gen.Gdn. Gdn. Deed 323 Melvin R. Land in the Village of Prairie du Sac, See Record. Robert B. Hohneke, etux .376 \_389474. 1973 LUCKE, Etal Easement \_19 8:3d AM 159 Pt: Frac. Gov. Lot 1, Sec. 9, T13N, R6E. Virginia H. City of Wisconsin Dells June \_389475\_ 1973 .376 June 19 8:30 AM Pt: Frac. Gov. Lot 1, Sec. 9, T13N, R6E. LUCKE, Etal Easement 164 <u>Virginia H.</u> City of Wisconsin Dells 390012\_ 376 1973 July 16 3:35 PM 566 Lot 9 Lubec Meadows Sub. Vil. Prairie du Sac. LUCK, Etal Ralph\_ Larry C. Roelke, etux W. Deed 390683 1973 377 Lot 7 Lubec Meadows a sub. Vil. Prairie du Sac being Daniel F. Thompson, etux W. Deed Aug. 17 12:45 PM 306 LUCK, Etal Ralph H. Pt: SE + NW + Sec. 1, T9-R6. 390771 1973 377 Pt:  $SW_{\downarrow}^{\perp}NW_{\downarrow}^{\perp}$  Sec. 1, T9N, R6E W. Deed 22 8:30 AM 382 LUCK, Etal\_ Ralph Village of Prairie du Sac Aug. Lot 13 in Lubec Meadows, Vil. Prairie du Sac, being pt. SE NW2, Sec. 1, T9N, R6E.

An undivided 3/4 int. in: Pt: SW SE Sec. 4, 378 17 391308 1973 Sept 17 1978 \_9:35| AM W.Deed LUCK, etal Ralph\_H\_\_ Gregory\_C. Lorenz, etux\_ 392072 378 T13N, R6E, City Wisconsin Dells.

Undivided int. in: Pt: NW L being Pt: Frac.

Lot 1, Sec. 9, T13N, R6E, City Wisconsin Dells, etc.

Undivided int. in: Pt: Frac. Gov. Lot 1, Sec. 9 LUCKE, Etal Virginia H Oct. 1973 Riverview Boat Line W.Deed 392107 W. Deed 571 LUCKE, Etal Virginia H. Riverview Boat Line Oct. 25\_ 8:30 AM

393542

W. Deed

Virginia H.

LUCKE, Etal

Riverview Boat Line

1974

Jan. 28

380

\_8:30 AM

T13N, R6E. NuW Frac. Lot 2, Sec. 9, T13N, R6E

FAULTLESS RECORD IN GRANTOR 1. BOOK DESCRIPTION OF LANDS GIVEN NAMES L TO Z GIVEN NAMES A TO K **GRANTEE** . KIND OF INSTRUMENT MONTH DAY HOUR 2. PAGE 397658  $SE_{\mu}^{1}SW_{\mu}^{1}; SE_{\mu}^{1}SE_{\mu}^{1}; \& SW_{\mu}^{1}SE_{\mu}^{1} Sec. 27, TION, R6E.$ Sept 17 10:15 AM 105 Bank of Prairie du Sac Mortgage LUCK Elmer H. Lydia 398363 1974 Pt:  $SE_{\pm}^{1}SW_{\pm}^{1}$  Sec. 35, Tl2N, R6E, Moore & Drown's W. Deed 31 1:20 Add. City Baraboo Oct. PM Gerald W. Fahney, etux LUCK Rosemary M. 401113 1975 Lot 24 & Pt: Lot 25 Lubec Meadows First Add. Vil. |16 |11:00 AM| Darrell J. McCluskey, etux W. Deed May Prairie du Sac in  $SE_{4}^{1}NW_{4}^{1}$  &  $SW_{4}^{1}NW_{4}^{1}$  Sec. 1, T9N, R6E Ralph H. LUCK, Etal E E E SWL; E NWL Sec.6, 401704 1975 Lll-Fin.Jdgt.June 24 9:30 AM LUCK, Estate Ida TION, R6E, Town of Sumpter. Florian Luck\_ 389 364 Lot 12 Lubec Meadows Vil. Prairie du Sac in  $SE_{\overline{u}}^{1}NW_{\overline{u}}^{1}$ 402205 W.Deed 11:40 Timm G. Fehrman, etux Sec. 1, T9N, R6E Ralph H. LUCK, Etal 389 586 1975 Aug. 402495  $E_2^1SW_4^1$  Sec. 4, TlON, R6E. W. Deed 11 3:25 PM Lyle C. Luck, etux Florian LUCK 389 402530 1975 Aug. 12 3:02 W. Deed LUCK, Etal Ralph H. John Pletzer, etux PM 617 Lot 8 Lubec Meadows 389 698 402665 1975 LUCK Aug. 20 1:00 PM E125814, pt. SE12NW14, Sec. 6-10-6. Florian Lyle C. Luck, etux Land Cont. <u>402666</u> 1975 Aug. 20 1:00 PM LUCK Florian W.Deed 700 E-W4, Sec. 6-10-6, w/exceptions. Daryl L. Luck, etux 402783 1975 Lots 53 & 54 First Add. to Lubec Meadows, Vil. Prairie du Sac in SE NW & SW NW Sec. 1, TON, R6E Lot 17 Lubec Meadow's First Add. being Pt: SE W. Deed 27 11:05 AM LUCK, Etal Ralph H. Larry C. Roelke, etux Aug. 403846 1975 Oct. 24, 8:30 AM Ralph Robert W. Henry, etux W. Deed  $NW_{ii}^{1}$  &  $SW_{ii}^{1}NW_{ii}^{1}$  Sec. 1, T9N, R6E, Vil. Prairie du Sac LUCK, Etal 404766 Lot 51 Lubec Meadows First Add. Vil. Prairie du Sac 1975 391 in  $SE_{\overline{\mu}}^{1}NW_{\overline{\mu}}^{1}$  &  $SW_{\overline{\mu}}^{1}NW_{\overline{\mu}}^{1}$  Sec. 1, T9N, R6E. W. Deed Dec. 15 1:25 669 PM LUCK, Etal Ralph H. Larry C. Roelke, etux Lot 16 Lubec Meadows First Add. Vil. Prairie du Sac being Pt: SE<sup>1</sup>4NW<sup>1</sup>4 & SW<sup>1</sup>4NW<sup>1</sup>4 Sec. 1, T9N, R6E 405292 1976 100 W. Deed ΡM 8 Jan. | 15 | 3:45 Ralph H. Bestle Enterprise Inc. LUCK, Etal Lot 52 Lubec Meadows, First Add. Vil. Prairie du Sac 1976 406007 PΜ W. Deed 2 4:00 in  $SE_{\overline{u}}^{1}NW_{\overline{u}}^{1} * SW_{\overline{u}}^{1}NW_{\overline{u}}^{1} Sec. 1, T9N, R6E$ Larry C. Roelke, etux Mar. Ralph H. LUCK, Etal 406102 1976 Mar. 10 8:30 Lot 50 The First Add. to Lubec Meadows being Pt: Wil W. Deed AM  $SE_{+}^{1}NW_{+}^{1}$  Sec. 1, T9N, R6E Ralph H. Bert B, Marshall LUCK, Etal 406616 1976 102 Lot 15 First Add. to Lubec Meadows being Pt: Waw 2 Apr. 12 1:50 PM 37 SE<sup>1</sup><sub>4</sub>NW<sup>1</sup><sub>4</sub> Sec. 1, T9N, R6e, Vil. Prairie du Sac W. Deed Ralph H. Bestle Enterprises, Inc. LUCK, Etal 102 106703 1976 Eugene Borousk, Sr., etux Apr. 15 8:30 ΑM 155 W. Deed Lot 55 Lubec Meadows First Add. Vil. Prairie du Sac Ralph H. LUCK, Etal 103 946 407900 1976 W. Deed ΡŅ June 9 3:55 Ralph H. Bestle Enterprises, Inc Lot 14 Lubec Meadows Vil. Prairie du Sac LUCK, Etal 408104 104 Lot 47 and Pt. Lot 48 Lubec Meadows First Add. 1976 June 18 9:45 AM Village of Prairie du Sac 280 W. Deed LUCK, Etal Ralph H. Stanley D. McClary, etux 408353 104 1976 June 29 2:51 ~620 Ralph H. W. Deed Lot 27 Lubec Meadows First Add. in Vil. Prairie du Sac Durlin Construction, Inc. LUCK, Etal 409546 1976 106 W. Deed 445 Aug. 23 11:30 AM Ralph H. Robert C. Becker Lot 26 First Add. Lubec Meadows, Vil. Prairie du Sac LUCK, Etal 409547 1976 106 446 W. Deed Aug. 23 | 11:30 AM Lot 42 First Add. Lubec Meadows Vil. Prairie du Sac Eunice C. Becker Ralph H. LUCK, Etal 106 447 409548 1976 Aug. 23 11:30 AM W. Deed Pt: Lot 48 First Add. Lubec Meadows, Vil. Prairie du Sac Ralph H. James R. Becker LUCK, Etal 1976 Aug. 23 11:30 AM 409549 106 448 W. Deed Ralph H. Ethel M. Luck Lot 43 First Add. Lubec Meadows Vil. Prairie du Sac LUCK, Etal 409550 1976 106 Aug. 23 11:30 AM 449 W. Deed Lot 41 First Add. Lubec Meadows Vil. Prairie du Sac Ralph H. Robert R. Luck LUCK, Etal 409551 1976 Ralph H. Thomas R. Luck Aug. 23 11:30 AM LUCK, Etal 450 Pt: Lot 25 First Add. Lubec Meadows Vil. Prairie du Sac W. Deed 410330 1976 107 Durlin Construction, Inc. Sep. 30 Ralph H. W. Deed 4:05 PŅ 585 Lot 28 Lubec Meadows First Add. Vil. Prairie du Sac LUCK, Etal Phyllis A. 411629 1976 614 Pt:  $NE_{4}^{1}SW_{4}^{1}$  Sec. 4, TION, R6E, Tn. Sumpter 110 Pt:  $NE_{4}^{1}SW_{4}^{1}$  Sec. 4, TION, R6E (Lot 1 Cert. Surv. 482 Dec | 6 | 1:25 W. Deed LUCK Lyle C. Daryl L. Luck, etux 412324 1977 Diane C. Mortgage Jan. 10 11:00 AM 633 Bank of Prairie du Sac Vol. 3 Surv. Page 482 LUCK Daryl L. 412888 1977 Feb. 11 11:20  $SE_{L}^{1}SW_{L}^{1}; SE_{L}^{1}SE_{L}^{1}; SW_{L}^{1}SE_{L}^{1} Sec. 27, T10N, R6E$ 477 Melvin Nolden Land Contr Elmer Lydia 413493 1977 Mar. 18 3:30 PM Lot 43 1st Add. Lubec Meadows Village Prairie du Sac. Durlin Construction, Inc. W.Deed 518 LUCK Ethel M. 413595 1977 112 Lot 45 Lubec Meadows First Add. Vil. Prairie du 683 W. Deed Mar. 25 1:20 PM Sec in  $SE_{4}^{1}NW_{4}^{1}$  Sec. 1, T9N, R6E LUCK, Etal Ralph H. Merton Von Wald Lot 32 First Add, Lubec Meadows Vil. Prairie du Sac being Pt: SE NW Sec. 1-9-6 1977 June 7 415292 8:30 AM 451 Lloyd Mattix W. Deed LUCK, Etal Ralph H. 1977 June 7 8:30 AM 415293 W. Deed Lot 40 Lubec Meadows First Add. Vil. Prairie du Sac being Pt: WawasELNWL Sec. 1-9-6 452 Ralph H. Lloyd Mattix LUCK, Etal Pt. lot 25 Lubec Meadowss 1st Add. Vill. Prairie du 416356 1977 117 Thomas R. July 18 2:20 PM LUCK Durlin Construction, Inc. 172 Sac loc. WZWZSETNWT, Sec. 1-9-6. W.Deed 416525 1977 117 Lot 30 Lubec Meadows First Add. Vil. Prairie du Sac Ralph H. July 25 8:30 AM 478 LUCK, Etal Lloyd Mattix W. Deed Lot 36 Lubec Meadows 1st. Add. Vill. Prairie du Sac 118 417106 1977 LUCK, etal Ralph H. Lloyd Mattix W.Deed. Aug. 17 8:30 AM pt. SE¤NW¤, Sec. 1-9-6. Lot 23 First Add. Lubec Meadows Sub. in SEuNWu 417688 1977 119 Sep. 9 8:30 AM Melvin C. Bickford 203 &SW1NW1 Sec. 1, T9N, R6E, Vil. Prairiedu Sac LUCK, Etal Ralph H. W. Deed Lot 37 Lubec Meadows First Add. Vil. Prairie du Sac 418087 119 1977 Sep. 23 8:30 AM W. Deed 785 Ralph H. Lloyd Mattix LUCK, Etal in Pt:  $SE_{\overline{u}}^{1}NW_{\overline{u}}^{1}$  Sec. 1-9-6 418088 Lot 31 Lubec Meadows First Add. Vil. Prairie du 1977 119 Lloyd Mattix Sec. in  $SE_{1}^{1}NW_{2}^{1}$  Sec. 1-9-6 Ralph H. W. Deed LUCK, Etal Sep. Lot 46 Lubec Meadows FirstAdd. Vil. Prairie du Sac in Pt:  $W_2^1W_2^1SE_4^1NW_4^1$  Sec.1-9-6 418240 1977 Howard J. Lenerz and Sons W. Deed Sep. 29 2:45 PM 47 LUCK, Etal Ralph H. 418509 120 1977 427 LUCK, Etal W. Deed Oct. 11 2:30 PM Lot 50 First Add. Lubec Meadows Sec. 1-9-6 Ralph H. Bert B. Marshall 418815 1977 120 Mortgage LUCK Ivan C. Oct. 24 10:30 AM 857 Muriel A. Bank of Prairie du Sac Pt: Lot 9,6, & 8 Blk 2 W.H. Jacobs' Sub. City Baraboo Lot 41 Lubec Meadows First Add. Vil. Prairie 418862 1977 120 LUCK ' Oct. 25 4:00 PM 919 du Sac. being Pt:  $SE_{4}^{1}NW_{4}^{1}$  Sec. 1-9-6 W. Deed Robert R. Albert C. Monheim, etux 121 419442 1977 LUCK Pt: NW SE Sec. 2-11-5 Lena Lois M. Laper W. Deed 815 Nov. 17 9:35 122 549 419932 1977 LUCK Elmer Lydia Harvey Wilhelm, etux Q.C.Deed Dec. 12 1:35 PM Lot 2 Cert. Survey rec. Vol. 3, page 671. 122 550 1977 419933 Lydia Dec. 12 Lot 1 Cert. Survey rec. Vol. 3, page 672. 1:35 PM Elmer Calvin Wilhelm, etux Q.C.Deed LUCK, etal

/_				
	1	5	<u>L</u> _	Δ

FAULTLESS RECORD INDEX	DOCATE NAME I	BY REFERENCE TO K	EYTABLE IN FRONT OF THIS SECTION.							(154-A)
	RANTOR		GRANTEE	1. NO. OF INSTRUMENT	DATE C	OF RE	CEPTION		1. BOOK	DESCRIPTION OF LANDS
SURNAME	GIVEN NAMES A TO K	GIVEN NAMES L TO Z		2. KIND OF INSTRUMENT	MONTH	DAY	HOUR	PART OF DAY	2. PAGE	
LUCK, Etal		Ralph H.	Glen H. Pacholke, etux	419977 W. Deed	1977 Dec.	14 3	3:58	РΜ	122 610	Lot 44 Lubec Meadows FirstAdd. Vil. Prairie du Sac in $SE_{\mu}^{1}NW_{\mu}^{1}$ Sec. 1-9-6
LUCK, Etal		Ralph H.	Glen H. Pacholke, etux	420238 W. Deed	1977		3: 50		123	Lot $44$ Lubec Meadows First Add. Vil. Prairie du Sac in $SE_{\mu}^{1}NW_{\mu}^{1}$ Sec. 1-9-6
:			Riverview Boat Line	420249 Land Cont	1977		8:30		123	Pt: Gov. Lot 4 Sec. 4, Tl3N, R6E, City Wis.Dells
LUCKE, etal	Andrew R.	Virginia H	r	420862	1978				124	Pt: $W_2^1 N E_{\mu}^1$ & Pt: $NW_{\mu}^1 N E_{\mu}^1$ Sec. 20, Tlon, R6E,
LUCK, Etal	Ivan C. Ivan C.		Monroe Nolden, etal	Esmt. 420863	1978				124	Tn. Sumpter, etc.
LUCK, etal	Andrew R. Ivan C.		Gregory A. Nolden	Land Conti	Jan. 1978	31 1	4:28	PM	3 124	Pt: $S_{2}^{1}SW_{1}^{1}SW_{1}^{1};SE_{1}^{1}SE_{1}^{1};Pt:SW_{1}^{1}SE_{1}^{1};Sec. 20-10-6$ Pt: $NE_{1}^{1}SW_{1}^{1},NW_{1}^{1}SE_{1}^{1},NE_{1}^{1}SE_{1}^{1},SE_{1}^{1}NE_{1}^{1}$ & $SW_{1}^{1}NE_{1}^{1}$
LUCK, Etal	Andrew R. Andrew R.		Maurice M. Nolden	Land Contr 420865	Jan. 1978		4:28			Pt: $NE_{\mu}^{1}SW_{\mu}^{1}$ , $NW_{\mu}^{1}SE_{\mu}^{1}$ , $NE_{\mu}^{1}SE_{\mu}^{1}$ , $SE_{\mu}^{1}NE_{\mu}^{1}$ & $SW_{\mu}^{1}NE_{\mu}^{1}$ Sec. 20, Tlon, Roe, Th. Sumpter
LUCK	Ivan C.		Gregory A. Nolden, etal	W. Deed 420908	Jan. 3	31 4	:28	PM.	12 124	Lot 1 Cert. Surv. 688 Vol. 3 Cert. Surv. Page 688
LUCK, Etal	Andrew R.  Ivan C.		Roger W. Lindloff, etux	Land Conti		2 8	8:30	MA		Pt: $NW_{\perp}^{1}SW_{\perp}^{1}$ ; $N_{Z}^{1}SW_{\perp}^{1}SW_{\perp}^{1}$ Sec. 20, Tlon, R6E, Pt: $W_{Z}^{1}NE_{\perp}^{1}NE_{\perp}^{1}$ & Pt: $NW_{\perp}^{1}NE_{\perp}^{1}$ Sec 20, Tlon, R6E,
LUCK, Etal	Andrew R.		Monroe Nolden, etal	Esmt. 421103	Feb. 8	8 8	:30	MA	245 124	Tn. Sumpter, etc. $NW_{\downarrow}NE_{\downarrow}$ Sec. 20, TION, ROE, Pt: $NW_{\downarrow}^{\perp}SE_{\downarrow}^{\perp}$ , $NE_{\downarrow}^{\perp}SE_{\downarrow}^{\perp}$ , $SE_{\downarrow}^{\perp}NE_{\downarrow}^{\perp}$ , $NE_{\downarrow}^{\perp}NE_{\downarrow}^{\perp}$ Sec. 20, TION, R6E & $SW_{\downarrow}^{\perp}SE_{\downarrow}^{\perp}$ Sec. 17, TION, R6E, Tn. Sumpter, etc.
LUCK, Etal	Ivan C. Andrew R.		Walter H. Peterson, etux	W. Deed	Feb.	13	8:36	AM	336	Roe & SW $_{\mu}$ SE $_{\mu}$ Sec. 17, Tlon, Roe, Tn. Sumpter, etc.
LUCKE, Etal		Virginia H.	Bank of Wisconsin Dells	421407 Mortgage	1978 Feb. 2		8:30	_AM		Pt: $SW_{4}^{1}SE_{4}^{1}$ Sec. 4, T13N, R6E, Tn. Delton
LUCK, Etal		Ralph H.	_Lloyd_RMattix	422307 _WDeed	1978 Apr. 1		3:25	PM	126 199	Lot 34 Lubec Meadows First Add. Village of Praidu Sac in Pt: SE LNW Sec. 1-9-6
LUCK, Etal		Ralph H.	Robert G. Cooper	423241 W. Deed	1978 May 1	.6	9:35	AM	127 722	Lot 49 Lubec Meadows First Add. Vil. Prairie du Sac being Pt: SW LNW Sec. 1-9-6
LUCK, Etal	, 2 / 1 / 10 / 10 / 10 / 10 / 10 / 10 / 1	Ralph H.	Lloyd R. Mattix	423398 W. Deed	1978 May 2		2:13		128	Lot 33 Lubec Meadows First Add. Vil. Prairie du
	1.7.9 annue. 7. , ann and linguistance 2. an annue 2. an annue.	Ralph	Campeo	423873 W. Deed	1978 June	3	11:2		128	Pt: $NE_{\mu}^{1}NE_{\mu}^{1}$ Sec. 32, TllN, R7E and Pt: $NW_{\mu}^{1}NW_{\mu}^{1}$
LUCK, Etal				424302 W. Deed	1978				129	Sec. 33, T11N, R7E lot 38 Lubec Meadows First Add. Vil. Prairie du Sec. in SE <sup>1</sup> <sub>4</sub> NW <sup>1</sup> <sub>4</sub> Sec. 1-9-6
LUCK, Etal		Ralph H.	John Ganser	424847	June 2		l		130	
LUCK, etal	A MANUE OF PRINCIPLES AND ADMINISTRATION OF THE PRINCIPLES AND THE PRI	LaVerne M.	John C. Darrow, etal	W.Deed 424986	July 1 1978	- 1	- 1	Ħ	130	Pt. SWHNEH, Sec. 36-12-6 City Baraboo. Lot 78 Lubec Meadows Second Add. in SWHNWH Sec. 1-9-6 Vil. Prairie du Sac
LUCK, Etal		Ralph H.	Walter Kirch	W. Deed 425540	July 1978	-	-		131	Lot 61 Lubec Meadows Second Add. Vil. Prairie du
LUCK,_Etal		Ralph H.	Anthony E. Fransen, etux	W. Deed 425640	Aug.	. [	- 1		296	sac in SW#NW# Sec. 1-9-6
LUCK	Florian		Lyle C. Luck, etux	W. Deed 425821	Aug.	16	4:00	PM	131 440 131	$E_{2}^{1}E_{2}^{1}SW_{4}^{1}$ Sec. 6 & Pt: $SE_{4}^{1}NW_{4}^{1}$ Sec. 6, TlON, R6E Pt: $NE_{4}^{1}NE_{4}^{1}Sec$ . 32, TllN, R7Eand
LUCK, Etal	and they was see for the photographic and the continue to the	Ralph	George D. Mangus, Jr., etux	Land Contr 426022	Aug. 1978	25 8	3:30	M.	701 132	Pt: NWHNWH Sec. 33, Tlln, R7E  Lot 56 Lubec Meadows Second Add. in SWHNWH Sec. 1
LUCK, Etal	the rand is a simulating emocratic tile materials of force distributions when	Ralph H.	Mark A. Pickarts, etux	W. Deed 426065	Sep. 1978	<u>1</u>  1	L:15	PM	32	6 Vil. Prairie du Sac
LUCK, Etal		Ralph H.	Durlin Construction, Inc.	W. Deed	Sep. 1978	5 1	ro:30	AM	156	Lot 39 Lubec Meadows First Add. Vil. Prairie du S in WawasEuNWu Sec. 1-9-6
LUCK		William F.	The Baraboo National Ban	II · · · ·	Sep.	14 4	1:00	PM		Power of Attorney See Record
LUCK, etal		Ralph H.	Renewal Unlimited, Inc.	426503 W.Deed	1978 Sep.	20	2:30	PM	132 _765_	Lot 63 Lubec Meadows 2nd Add. loc. SW14NW1, Sec. 1-9-6 Vill. Prairie du Sac.
LUCK, etal	the same and the s	Ralph H.	First Savings Association of Wisconsin	100339 Fin.St	1978 Sep.	25	8:30	AM	Filed	Equipment, articles, furniture, etc.  Lot 14 DeForest Villa Vill. DeForest.
LUCK,_Estate	Deborah M.		William F. Luck	426589	1978	25	9:15	АМ	132 885	Land in Blk. 19 Peck's Add. City Baraboo - See Re
LUCK,_Etal		· Ralph H.	Harry W.T. Wormet, Jr., etu	Fin.Jdgmt. 427008 W. Deed	1978		3:15		133	Lot 74 Lubec Meadows Second Add. in $SW_{\frac{1}{4}}^{\frac{1}{4}}NW_{\frac{1}{4}}^{\frac{1}{4}}$ Sec. 179N, R6E, Vil. Prairie du Sac
LUCK	Glenyce J.	LaVerne M.	The Baraboo National Bank	427214	1978		3:40		133 878	Pt. NWiNWi. Sec. 36-12-6 City Baraboo.
LUCKE, Etal			Riverview Boat Line	428125 W. Deed	1978 Nov. 2			·	135 374	Undivided \frac{1}{2} int in: Frac. Lot 1 Sec. 9, T13N, R6E, City Wis. Dellls
The second secon		Ralph H.	Mervin D. Horstman, etux	428402 W.Deed	1978		3:35		135	Lot 89 Lubec Meadows 2nd Add. loc. SW#NW#, Sec. 1-9-6 Vill. Prairie du Sac.
LUCK, etal	e consequences and secondarium ray a designative field the designation of the designation			428625	1978	3	- 1		136	$SW_{\overline{L}}^{1}NW_{\overline{L}}^{1}$ ; $NW_{\overline{L}}^{1}SW_{\overline{L}}^{1}$ ; $SE_{\overline{L}}^{1}NW_{\overline{L}}^{1}$ ; $SW_{\overline{L}}^{1}NE_{\overline{L}}^{1}$ Sec. 35, T12N,
Luck	A ANNO ANNO 1 F F St MARKET ST F T THEORY	Lena Phyllis A.	State of Wisconsin Depart-	Land Contr. 428843	Dec. 1979		İ		291 136 598	R5E, etc. $E_{2}^{1}SW_{1}^{1}$ , Sec. 4, TlON, R6E; & $E_{2}^{1}E_{2}^{1}SW_{1}^{1}$ Sec. 6; Pt: $SE_{1}^{1}NW_{1}^{1}$ Sec. 6, TlON, R6E
LUCK, Etal	Diane C.	Lyle C.	ment of Agri. Trade, etal,	429004	1979	"		- 1	136	- 1 market 1
LUCK	Daryl L.	A STATE OF THE STA	Lyle C. Luck, etux	W. Deed 429583	Jan. 1		10:00	- 11	-	Pt: SE <sup>1</sup> <sub>4</sub> NW <sup>1</sup> <sub>4</sub> Sec. 6, TlON, R6E Lot 29 Lubec Meadows First Add. Vil. Prairie du
LUCK, Etal		Ralph	Marvin L. Finseth, etux	W. Deed 429722	1979 Feb. 9	-	-	AM	766 137	Sac in SE <sup>1</sup> <sub>4</sub> NW <sup>1</sup> <sub>4</sub> Sec. 1-9-6 Lot 73 Lubec Meadows Second Add. in SW <sup>1</sup> <sub>4</sub> NW <sup>1</sup> <sub>4</sub>
LUCK, Etal		Ralph H.	Gregg M. Coenen, etux	W. Deed 430430	Feb.  ]	19  8	:30	AM	943	Sec. 1-9-6 Vil. Prairie du Sac Lot 59 Lubec Meadows Second Add. in SW NW Sec.
LUCK, Etal		Ralph H.	John Ganser	W. Deed 430625	1979 Mar. 20 1979	8  1	:50	PM	139 80 139	1-9-6 Vil. Prairie du Sac Lot 60 Lubec Meadows Second Addition in
LUCK, Etal		Ralph H	John Ganser	W. Deed	Apr. 5	5 8	:30	AM	337	SWHNWH Sec. 1-9-6 Vil. Prairie du Sac Lot 72 Lubec Meadows 2nd Add. Vill. Prairie du Sa
LUCK, etal	Ivan C.	Ralph H.	Curtis S. Larson, etal	430744 W.Deed	Apr.	12 1	0:55	AM.	139 516	loc. Swinwi, Sec. 1-9-6 Vill. Prairie du Sac.
LUCK, Etal	Andrew R.		General Telephone Company of Wisconsin	430869 Esmt.	1979 Apr.	18	1:00	PM	139 721	Pt: $N_2^1SW_2^1SW_4^1$ Sec. 20, TlON, R6E, Tn. Summer
LUCK, Etal	Ivan C. Andrew R.		General Telephone Company of Wisconsin	430870 Esmt.	1979 Apr.	18 _	1:00	PM	139 722	Pt: $S_2^1SW_4^1SW_4^1$ Sec. 20, TlON, R6E, Tn. Sumpter
LUCK, etal		Ralph H.	Larry A. Swalheim, etal	431845 W.Deed	1979 May 2				141_ 301	Lot 62 Lubec Meadows 2nd Add. loc. $SW_{\frac{1}{4}}^{\frac{1}{4}}NW_{\frac{1}{4}}^{\frac{1}{4}}$ , Sec. 1-9-6 Vill. Prairie du Sac.
LUCK	Ethel	Ralph	Ralph Luck, etux	432017	1979		8:30		141	Lot 10, pt. lot 9 Luck's Sub. Vill. Prairie_du_Sa
LUCK, Etal		Ralph H.	Roderic Meng, etal	Q.C.Deed 432885 W. Deed	June 1979 July				556 142 902	Lot 83 Lubec Meadows Second Add. in  SW-1NW-1 Sec. 1-9-6 Vil. Prairie du Sac
LUCK, etal	Clentres		Albert M. Stowers, etux	433036	1979				143 182	Pt. lot 2 Blk. 5 Dells Manor Unit #4 Tn. Delton e
	Glenyce	LaVerne		W. Deed433330	July 2				143	Lot 57 Lubec Meadows 2nd Add. loc. $SW_{4}^{1}NW_{4}^{1}$ ,
LUCK, etal		Ralph H.	John Ganser The First National Bank	W.Deed 433601	1979		8:30		144	Sec. 1-9-6, Vill. Prairie du Sac.
LUCK, Etal	L	LaVerne M.	and Trust Company of Bara	noo M:need	Aug. 1	10	2:50	PM	179	Pt. Lot 7 Blk 15 City Baraboo form. Adams

H.C.Miller Company

DOCATE NAME BY REFERENCE TO KEYTABLE IN FRONT OF THIS SECTION. 154-B DATE OF RECEPTION GRANTOR NO. OF INSTRUMENT воок GRANTEE DESCRIPTION OF LANDS GIVEN NAMES L TO Z GIVEN NAMES A TO K . KIND OF INSTRUMEN DAY HOUR 2. PAGE MONTH SURNAME 147 6 435378 Lot 35 Lubec Meadows First Add. Vil. Prairie du Sac EZNWH Sec 11 T9N R6E w/except & Pt SWHNEH Sec 11 T9N R6E & Lot 67 Lubec Meadows Second Add, etc. W. Deed 30 β:30 Ralph H. John Ganser Oct. AM LUCK, Etal 148 436124 1979 Mortgage 2:15 PM .248 Farmers & Citizens Bank Ralph H Dec LUCK, Etal Pt E2SW4 Sec 4 TION R6E and Pt E2E2SW4 Sec 6 State of Wisconsin Department Agri Trade, etc,etal 436469 148 1979 Phyliss Lyle C Farm Pres 28 & Pt  $SE_{4}^{1}NW_{4}^{1}$  Sec 6 T10N R6E 8:30 735 Dec AM LUCK, Etal 150 102 1980 Lot 70 Lubec Meadows Second Addition in SW1NW1 437243 Sec 1 T9N R6E Vil. Prairie du Sac Pt  $E_2^1SW_{\overline{4}}^1$  Sec 4T10N R6E and  $E_2^1SW_{\overline{4}}^1$  Sec 6 T10N R6E W Deed Feb 12 8:30 Ralph H John Ganser AM LUCK, Etal 150 621 Phyllis State of Wisconsin Depart-437573 1980 4 ment Agri Trade etc etal Farm Pres Mar 8:30 AM Lyle C LUCK, Etal 152 370 Lot 67 Lubec Meadows Second Add. in  $SW_{\overline{u}}^{1}NW_{\overline{u}}^{1}$ 438644 1980 8:30 AM Chester M. Andreachi, etux Land Contr. May Ralph H. Sec 1-9-6 Vil. Pr. du Sac LUCK, Etal Lot 76, Lubec Meadows Second Add, loc Vil Prairie du Sac, pt SW 11 Sec 1, T9N, R6E
Lot 75, Lubec Meadows Second Add, loc Vil Prairie du Sac, pt SW 11 Sec 1, T9N, R6E 439136 1980 153 LUCK, Etal Ralph H. Eunice C. Becker W Deed . June \_5\_\_ 12:30 PM 217 439137 1980 153 218 Ethel M. Luck W Deed 5\_\_ LUCK, Etal Ralph H. June 12:30 PM 155 295 440488 198¢ Land in Peck's Add. City Baraboo, 20 11:45 AM William F. Neil M. Peterson, etux Per Rep Deed LUCK, Est. by Per. Rep. Aug. 

	FAULTLESS RECORD INDEX	RANTOR			1)	DATE (	) F PI	ECEPTION	,		H. C. MILLER CO.; MILWAUKEE Y:08757
	SURNAME	GIVEN NAMES A TO K	GIVEN NAMES L TO Z	GRANTEE	1. NO. OF INSTRUMENT 2. KIND OF INSTRUMENT	MONTH	DAY				DESCRIPTION OF LANDS
	LUTHER	Clara Jeanette	Lawrence	The Baraboo National Bank	350742 Mortgage 354986	1966     July   1   1967		Ì	Ĥ.	337	SE <sup>1</sup> / <sub>4</sub> NE <sup>1</sup> / <sub>4</sub> Sec. 12 T11N R6E.
	LUTHER	Alan P.		John Schauf, etux United States of America	W.Deed _355005	May 2		ĺ	·   .	240	Pt: NW Sec. 18, T8N RLE.
	LUTHER : LUTHER, Etal	Carol J. Jeanette Alan	Rudolph J.	Farmers Home Administration  Harold Haslow	n Mortgage 356013 Mortgage	May 1967 Λug•		3:10 1:30 F		1448 241 554	Pt: SE corner SW NW Sec 34, T12N R7E.  Lots 10, 11, 12, Block 14, Original Plat,  Village of Spring Green.
	LUTHER	A.La.II	Lois Jean LeRoy Donald	•	357404 Mortgage	1967		9:50	· 1	243 248	Part NW Sec. 36, T12N, R6E;
	LUTHER	Carol	Rudolph J.	Charles Newby, etux	357588 L.Cont.	1967   Nov.   2		11:30	1	349	Part SW ANE Sec. 13; Tl2N, R6E;
	LUTHER	-	Lois Jean LeRoy Donald	David L. Shields, etux	W.Deed	1968 Feb.	29	2:30	PM	342 253	Part NW 1 NW 2 Sec. 36-12-6;
	LUTHER	Clara	Lawrence	Baraboo National Bank .	359098 Mortgage 360143	1968 Mar. 1	29.	11:35	AH	245 7 344	SE <sup>1</sup> 4 NE <sup>1</sup> 4 Sec. 12, TllN, R6E;
:	LUTHER	Anna Clem Jeanette	11.7 - 2.0 minute (m. 12. 13. minute 12. 12. 12. 12. 12. 12. 12. 12. 12. 12.	Leo Luther, etux The Farmers State Bank of	Agreement 360916	June   1968	``	9:45.	II M.A	246 246	Part NW Sec. 17, T9N, REE; Lot 10; S Lot 11 Blk 14, Orig. Plat-Vil. Spring
		Alan Alma	,	Spring Green	Mortgage 362120	July 2				704 346	Green; Part SW4 Sw4 Sec. 2, T8N, R3E;
estandanamana and established and the second of the second	LUTHER	Anthony	T	Gerald H. Luther, etux Roy Luther, etux	W. Deed 362401	Sept. 1968 Oct.	Ī	3:20	i i	346	Part NW Sw Sec. 4, Tlln, R5E; Town Freedom.  SE NE Sec. 12, Tlln, R6E;
	LUTHER	Clara Donna L. Gerald H.	Lawrence	Baraboo Federal Savings and Loan Association		1968 Oct.	Ì	i	Ĩ.	24 <u>8</u> 587	Pt: NW4 SW4 Sec. 4 TllN R5E Town of Freedom, etc.
AND THE RESIDENCE PROPERTY OF THE PARTY OF T	LUTHER	Donna L. Gerald H.		Baraboo Federal Savings and Loan Association	i	1969 Apr. 2		3:25	.	251 144	Pt: NW4 SW4 Sec. 4, T11N R5E.
	LUTHER	Anna Clem H.		Leo Luther, etux	364885 W.Deed	1969 Apr.			- 1	349 651	Pt: NW   NW   Sec. 17, TON RUE.
	LUTHER, Etal	Jeanette Alan		Farmers State Bank of Spring Green	Mortgage	1969 June		4:00	_ اا	251 737	Part SE 4 NE 4 Sec. 12, T8N, R3E; Town Sp. Green.
	LUTHER	Ferdinand P.	Mary Lou	Baraboo Federal Savings ar Loan Association		1969 July 1969	8	2:20	PM		Lot 2, Blk 3, Hill's Add to City of Baraboo.
	LUTHER	and the same of th	Pauline A.	Prescott G. Hackett, etux.	W.Deed 367243		19	8:40 A	М	35 <b>1</b> 708 352	Lot 3, Blk 20, City of Baraboo, formerly Adams.
.,	LUTHER	Joe Jeanette		Francis D. Mullins, etux The Farmers State Bank	W.Deed 367378	Sept :	29	3:55	PM	536 <b>253</b>	t: Lots 3,4,5% 6 Blk 1 Thomas 2nd Add City-Baraboo
	LUTHER, Etal LUTHER, Etal	Alan Jeanette		of Spring Green	Mortgage368665	1970		1:20		254	Pt; Swa Swa Sec. 2, T8N R3E.
And the second s	LUTHER .	Alan Ferdinand P.	1	Bank of Spring Green Baraboo rederal Savings and Loan Association	Mortgage	1970		1:35 11:00	.	652 254 •692	Pt: SEANE Sec. 12, T8N R3E Town of Spring Green.  Lot 2, Blk 3, Hill's Add City of Barabo.
``````````````````````````````````````		Cheryl L		William Schulze, Jr.,etal	Mortgage 369145 Mortgage 369754	1970 Mar.				255 226	Pt:NW4 NW4 & SW4 NW4 Sec. 20, T13N R5E, Tn. Dellona
Prime and the second second second second second second second second second second second second second second second second second second second second second second second second second second second second second second second second second second second second second second second second second second second second second second second second second second second second second second second second second second second second second second second second second second second second second second second second second second second second second second second second second second second second second second second second second second second second second second second second second second second second second second second second second second second second second second second second second second second second second second second second second second second second second second second second second second second second second second second second second second second second second second second second second second second second second second second second second second second second second second second second second second second second second second second second second second second second second second second second second second second second second second second second second second second second second second second second second second second second second second second second second second second second second second second second second second second second second second second second second second second second second second second second second second second second second second second second second second second second second second second second second second second second second second second second second second second second second second second second second second second second second second second second second second second second second second second second second second second second second second second second second second second second second second second second second second se	LUTHER	Ella John_B.	·	Gen. Telephone Co. of Wis.	Easement	:	22	8:30	AI		Pt: NW4 SE4 Sec. 8, T8N, R4E.
	LUTHER .	Judith Ann Fred Jeanette		Oscar Mayer Credit Union General Telephone Company	370038 Mortgage 370279	1970 May 1 1970	1	8:00	AM	255 700 356	Lot 31 Ritz Corners Sub. Village of West Raraboo.
	LUTHER, Etal	Alan Jeanette		of Wisconsin, General Telephone Company	Easement 370277		26	8:30	AM		Pt:SWaSWa Sec. 2, T8N R3E, town of Spring Green
	LUTHER, Etal	Alan Jeanette		of Wisconsin	Easement 370872	May 1970		8:30		383 256_	Pt: E'z SE'4 SE'4 Sec. 1 T8N R3E, town of Spring Green
	LUTHER	Alan P. Jeanette Alan		Bank of Spring Green State Bank of Lone Rock	Mortgage	July 1970		9:30 11:15		257	Pt: NE NW Sec. 18, T8N, RhE.  Lot 12 and the N of Lot 11, Block 14, Original  Plat, Village of Spring Green.
and the second of the second of the second of the second of the second of the second of the second of the second of the second of the second of the second of the second of the second of the second of the second of the second of the second of the second of the second of the second of the second of the second of the second of the second of the second of the second of the second of the second of the second of the second of the second of the second of the second of the second of the second of the second of the second of the second of the second of the second of the second of the second of the second of the second of the second of the second of the second of the second of the second of the second of the second of the second of the second of the second of the second of the second of the second of the second of the second of the second of the second of the second of the second of the second of the second of the second of the second of the second of the second of the second of the second of the second of the second of the second of the second of the second of the second of the second of the second of the second of the second of the second of the second of the second of the second of the second of the second of the second of the second of the second of the second of the second of the second of the second of the second of the second of the second of the second of the second of the second of the second of the second of the second of the second of the second of the second of the second of the second of the second of the second of the second of the second of the second of the second of the second of the second of the second of the second of the second of the second of the second of the second of the second of the second of the second of the second of the second of the second of the second of the second of the second of the second of the second of the second of the second of the second of the second of the second of the second of the second of the second of the second of the second of the second of the second of the second o	LUTHER, Etal LUTHER	, Alan -	Rosemarie Leo H.	Bank of Spring Green	Mortgage 372785 Mortgage	1970 Nov. 1	İ			258 I	Lots 1 & 2 Blk 7 Post & Hoxies's Add Vil.SpringGreen.
_ · · · · · · .	LUTHER	Carol	Rudolph J.	Charles Newby, etux	373133 W. Deed	1970 Dec.	ro	- 4:05	РМ	359_ 589	Pt: SW4 NE4 Sec. 13, Tl2N, R6E.
	LUTHER	Anna M. Fred P.	,	Harry Luther, etal	11	1970 Dec. 2	24	10:25	AM	359. 717 360	N's Lot 1 Blk 10 lark's Second Add to City Reedsbur Pt: NW SE's Sec. 8, T8N, RLE; Also E's Lot 4, Sec. 3
<del>.</del>	LUTHER	Ella John B. Anna M.		Vernon V. Luther, etal	L. Contrac 374589	t Mar.	25	2:00	РЙ	718 361	T8N, RLE.
	LUTHER	Fred P. Jeanette		Harry Luther, etal	W. Deed 374997	Arr. 1 1971	Ì		I	187 260	Not 1, Block 10, Clark's Second Add. City Reedsbur Lot 12 & No of Lot 11, Block 14, Original Flat,
	LUTHER, Etal	Alan	Lois	Bank of Spring Green	Mortgage _ 376456 _	1971		4:25		. 262	Village of Spring Green.
	LUTHER, Estate	Fred P.	Roy	The Baraboo National Bank Anna M. Luther	Mortgage 376875 Cert. Term	July 2 1971 Aug.	1			363	SE4 NE4 Sec. 12, TllN R6E Certificate of Termination Joint Tenancy-See Record.
	LUTHER	Carol J.	Rudolph J.	Clyde F. Martz, Sr.etux	379413 W.Deed	1972 Jan.	Ì			366	Pt: SW NW Sec. 34, T12N R7E
	LUTHER, Etal	Alan		Eugene F. Rock	L. 380376_ contrac	1972 Mar.	28		- 11	_367_ 616	Pt: SE4SE4 Sec. 1, T8N, R3E.
	LUTHER, Etal	Alan		James E. Blau, etux	381558 W. Deed			11:10	MA		Pt: SE4SE4 Sec. 1, T8N, R3E.
	LUTHER	Ferdinand P.	Mary Lou	The Baraboo National Bank	383026 Mortgage 383196	1972 Aug. 1972	2	10:00	AM	269 105 370	Lot 2 Blk 3, Hill's Add City of Baraboo
	LUTHER, Etal	Alan		,	Land Contra 383651_	t Aug.	10	8:30	AM	309 <b>370</b>	Pt: SE4SE4 Sec. 1, T8N, K3E.
	LUTHER, Etal	Alan	The second second of the second of	Eugene F. Rock	W.Deed 386512	Aug. 1973		11:10	i	. 619 373	Pt: SE4 SE4 Sec.1, T8N R3E
	LUTHER, etal	Alan Cheryl L.	Way.ne D.	Glenda J. Escher Farmers & Merchants Bank	W. Deed 387408 Mortgage	Jan. 1973 Mar.		8:30	17		Pt. Maswa, Sec. 6, T8N, RLE. Pt: Nwawa & Swawa Sec. 20, Tl3N, R5E, Tn. Dellona
	LUTHER, Etal	Alan	negus D4	Peter Kaul, etal	388122 W. Deed	1973	1	8:30		3(5)	Pt: SE SE Sec. 1, T8N, R3E.
,	LUTHER		Wayne D.	Wayne D. Luther, etux	388491 Affidavit	1973				_375	Volume 273 of Mtg.on Page 593, Pt: NW4 NW4 & SW4 NW4 Sec. 20, T13N, R5E, Town of Dellona.
Annual response and the second control of the second control of the second control of the second control of the second control of the second control of the second control of the second control of the second control of the second control of the second control of the second control of the second control of the second control of the second control of the second control of the second control of the second control of the second control of the second control of the second control of the second control of the second control of the second control of the second control of the second control of the second control of the second control of the second control of the second control of the second control of the second control of the second control of the second control of the second control of the second control of the second control of the second control of the second control of the second control of the second control of the second control of the second control of the second control of the second control of the second control of the second control of the second control of the second control of the second control of the second control of the second control of the second control of the second control of the second control of the second control of the second control of the second control of the second control of the second control of the second control of the second control of the second control of the second control of the second control of the second control of the second control of the second control of the second control of the second control of the second control of the second control of the second control of the second control of the second control of the second control of the second control of the second control of the second control of the second control of the second control of the second control of the second control of the second control of the second control of the second control of the second control of the second control of the second control of the second control of the second control of the second control of th	ummingensphageneuver maken, mersahar zummamminerfererte unt defektion i			The second second second second second second second second second second second second second second second second second second second second second second second second second second second second second second second second second second second second second second second second second second second second second second second second second second second second second second second second second second second second second second second second second second second second second second second second second second second second second second second second second second second second second second second second second second second second second second second second second second second second second second second second second second second second second second second second second second second second second second second second second second second second second second second second second second second second second second second second second second second second second second second second second second second second second second second second second second second second second second second second second second second second second second second second second second second second second second second second second second second second second second second second second second second second second second second second second second second second second second second second second second second second second second second second second second second second second second second second second second second second second second second second second second second second second second second second second second second second second second second second second second second second second second second second second second second second second second second second second second second second second second second second second second second second second second second second second second second second second second second second second second second second second second second second second second second secon					Į		

	FAULTLESS_RECORD_INDEX			ABLE IN FRONT OF THIS SECTION.		<del></del>			H. C. MILLER CO., MILWAUKEE - Y-88757	
$\parallel$		RANTOR GIVEN NAMES	GIVEN NAMES L TO Z	GRANTEE	1. NO. OF INSTRUMENT 2. KIND OF INSTRUMENT	<del>                                     </del>	HOUR P	1. BOOK	DESCRIPTION OF LANDS	
4	SURNAME	GIVEN NAMES A TO K	L TO Z				bi			
	LUTHER, Etal.	Alan		Florence A. Jarves	390631 W. Deed	1973 Aug 16	6 8:30 A	м = 377_ м = 286	N2 Frac. 4, Sec. 9, T8N, R4E.	
i	• .				395879_	1974	1 10:15	282		
	LUTHER	Carol Anne B.	Rudolph J	Farmers & Citizens Bank General Telephone Company		1974		383		
	LUTHER	Clem H.		of Wisconsin	Esmt. 396679	June 24	8:30	AM 154 383	Pt: $SE_{+}^{1}SW_{+}^{1}$ Sec. 8, T9N, R4E, Tn. Franklin	<u>-</u>
	LUTHER, Etal	Alan		Merle K. Newton	W. Deed	July 2	11:10	AM 539	Pt: $SW_{+}^{1}SW_{+}^{1}$ Sec. 6, T8N, R4E	
i	LUTHER	Dale L.	Lorene M.	Bank of Prairie du Sac	396897 Mortgage	1974 Aug. 2	2:52	283 218	Lot 32, Plat of Har-Low Acres Sub., loc. NW SE & & SW SE 4, Sec. 31-10-6, Town of Prairie du Sac.	
					396947_	1974		383		,
	LUTHER, Etal	Alan		Thomas_Porter, etux	and Contrac 398022	t Aug. 6	1:30	PM 733 385	Pt: $SW_{\frac{1}{4}}^{1}SW_{\frac{1}{4}}^{1}$ Sec. 6, T8N, R4E	and the control of the control of the control of the control of the control of the control of the control of the control of the control of the control of the control of the control of the control of the control of the control of the control of the control of the control of the control of the control of the control of the control of the control of the control of the control of the control of the control of the control of the control of the control of the control of the control of the control of the control of the control of the control of the control of the control of the control of the control of the control of the control of the control of the control of the control of the control of the control of the control of the control of the control of the control of the control of the control of the control of the control of the control of the control of the control of the control of the control of the control of the control of the control of the control of the control of the control of the control of the control of the control of the control of the control of the control of the control of the control of the control of the control of the control of the control of the control of the control of the control of the control of the control of the control of the control of the control of the control of the control of the control of the control of the control of the control of the control of the control of the control of the control of the control of the control of the control of the control of the control of the control of the control of the control of the control of the control of the control of the control of the control of the control of the control of the control of the control of the control of the control of the control of the control of the control of the control of the control of the control of the control of the control of the control of the control of the control of the control of the control of the control of the control of the control of the control of the control of the control of the control of the control of th
	LUTHER, Estate	John B.	Lois	Marjorie F. Luther	ert.Term.	0ct. 8 1974	10:45	AM : 166	Assessor's Lot 46 Assessors Plat Blackhawk	
_	LU THER		Roy	Terence J. Donlin, etux	W.Deed	Nov. 18	3:45 1		SE4NE4, Sec. 12-11-6.	
	LUTHER	Anna Clemens .		Alois J. Bindl, Jr.	399226 Land Contr	1975 Jan. 3	11:10	386_ AM 281	$SW_{\overline{u}}^{1}SE_{\overline{u}}^{1}$ ; $SE_{\overline{u}}^{1}SW_{\overline{u}}^{1}$ Sec. 8, T9N, R4E	
[]	• •		The same and the same and the same and the same and the same and the same and the same and the same and the same and the same and the same and the same and the same and the same and the same and the same and the same and the same and the same and the same and the same and the same and the same and the same and the same and the same and the same and the same and the same and the same and the same and the same and the same and the same and the same and the same and the same and the same and the same and the same and the same and the same and the same and the same and the same and the same and the same and the same and the same and the same and the same and the same and the same and the same and the same and the same and the same and the same and the same and the same and the same and the same and the same and the same and the same and the same and the same and the same and the same and the same and the same and the same and the same and the same and the same and the same and the same and the same and the same and the same and the same and the same and the same and the same and the same and the same and the same and the same and the same and the same and the same and the same and the same and the same and the same and the same and the same and the same and the same and the same and the same and the same and the same and the same and the same and the same and the same and the same and the same and the same and the same and the same and the same and the same and the same and the same and the same and the same and the same and the same and the same and the same and the same and the same and the same and the same and the same and the same and the same and the same and the same and the same and the same and the same and the same and the same and the same and the same and the same and the same and the same and the same and the same and the same and the same and the same and the same and the same and the same and the same and the same and the same and the same and the same and the same and the same and the same and the s		399555	1975		386	Lot 32 Plat of Har-Low Acres and Lot 31 Plat of	The state of the state of the state of the state of the state of the state of the state of the state of the state of the state of the state of the state of the state of the state of the state of the state of the state of the state of the state of the state of the state of the state of the state of the state of the state of the state of the state of the state of the state of the state of the state of the state of the state of the state of the state of the state of the state of the state of the state of the state of the state of the state of the state of the state of the state of the state of the state of the state of the state of the state of the state of the state of the state of the state of the state of the state of the state of the state of the state of the state of the state of the state of the state of the state of the state of the state of the state of the state of the state of the state of the state of the state of the state of the state of the state of the state of the state of the state of the state of the state of the state of the state of the state of the state of the state of the state of the state of the state of the state of the state of the state of the state of the state of the state of the state of the state of the state of the state of the state of the state of the state of the state of the state of the state of the state of the state of the state of the state of the state of the state of the state of the state of the state of the state of the state of the state of the state of the state of the state of the state of the state of the state of the state of the state of the state of the state of the state of the state of the state of the state of the state of the state of the state of the state of the state of the state of the state of the state of the state of the state of the state of the state of the state of the state of the state of the state of the state of the state of the state of the state of the state of the state of the state of the s
$\dashv$	LUTHER, Etal	Dale L.	Lorene M.	Dale L. Luther, etal	Well Agmt. 399952	Jan. 28	12:30	PM 563	Har-Low Acres in $NW_{\mu}^{1}SE_{\mu}^{1}$ & $SW_{\mu}^{1}SE_{\mu}^{1}$ Sec. 31-10-6	
	LUTHER	Jean D.		John D. Montgomery, etux	W.Deed	Mar. 3	. 8 : 30 A	M 123	NE <sup>1</sup> <sub>4</sub> SE <sup>1</sup> <sub>4</sub> , Sec. 13-12-6.	
	LUTHER, etal	Alan, Jeanet	te ·	Bank of Spring Green .	400148_ Mortgage	1975 Mar. 18	1:45 F		Pt. Swiaswa, Sec. 2-8-3.	
	LUTHER, etal	Alan, Jeanet	te	Bank of Spring Green	400149 Mortgage_	1975 Mar. 18	7 .1.2	286 M406	Lot 10, Sz lot 11, Blk. 14, Orig.Plat, Vil. Sprin	g Green.
	·			Adams-Marquette	400545	1975	1	387		
	LUTHER	Herman A.		Electric Cooperative	Esmt. 401965	Apr. 1 1975	1 11:00	AM 565 389	Pt: $W_{2}^{1}NE_{4}^{1}$ Sec. 13, T12N, R6E	
$\parallel$	LUTHER, Etal	Alan		Thomas Porter, etux	LandContr.	July 9	3:25		Pt: $SW_{\mu}^{1}SW_{\mu}^{1}$ Sec. 6, T8N, R4E	
	LUTHER	Ferdinand P.	Mary Lou	The Baraboo National Bank		1975 July 22	9:12	288 M 390	Lot 2 Blk 3 Hill's Add. City Baraboo	
		·			403163	1975		390	Lot 1 Cert.Survey #263, Vol. 2 Cert.Surv.,p.263,_	
-	LUTHER, Etal	Alan		Alan Luther	403266	Sept. 17	1 1	354 390	located in $NW_{\overline{4}}^{1}SW_{\overline{4}}^{1}$ Sec. 6, T8N, R4E. Lot 2, Certified Survey #263, Vol. 2, page 263, loc. $NW_{\overline{4}}^{1}SW_{\overline{4}}^{1}$ , Sec. 6-8-4.	The second second second second second second second second second second second second second second second second second second second second second second second second second second second second second second second second second second second second second second second second second second second second second second second second second second second second second second second second second second second second second second second second second second second second second second second second second second second second second second second second second second second second second second second second second second second second second second second second second second second second second second second second second second second second second second second second second second second second second second second second second second second second second second second second second second second second second second second second second second second second second second second second second second second second second second second second second second second second second second second second second second second second second second second second second second second second second second second second second second second second second second second second second second second second second second second second second second second second second second second second second second second second second second second second second second second second second second second second second second second second second second second second second second second second second second second second second second second second second second second second second second second second second second second second second second second second second second second second second second second second second second second second second second second second second second second second second second second second second second second second second second second second second second second second second second second secon
	LUTHER, etal	Alan Jeanette		Alan Luther	Land Cont. 403416	Sep. 24	11:10	390 445 289	loc. $\hat{N}W_{\mu}^{1}SW_{\mu}^{1}$ , Sec. 6-8-4.	
	LUTHER	Alan		Bank of Spring Green	Mortgage	Oct. 2	9:05	AM 548	Lot 1 Cert. Surv. 263 in NW#SW# Sec. 6, T8N, R#E	and a summer to the control of the control of the control of the control of the control of the control of the control of the control of the control of the control of the control of the control of the control of the control of the control of the control of the control of the control of the control of the control of the control of the control of the control of the control of the control of the control of the control of the control of the control of the control of the control of the control of the control of the control of the control of the control of the control of the control of the control of the control of the control of the control of the control of the control of the control of the control of the control of the control of the control of the control of the control of the control of the control of the control of the control of the control of the control of the control of the control of the control of the control of the control of the control of the control of the control of the control of the control of the control of the control of the control of the control of the control of the control of the control of the control of the control of the control of the control of the control of the control of the control of the control of the control of the control of the control of the control of the control of the control of the control of the control of the control of the control of the control of the control of the control of the control of the control of the control of the control of the control of the control of the control of the control of the control of the control of the control of the control of the control of the control of the control of the control of the control of the control of the control of the control of the control of the control of the control of the control of the control of the control of the control of the control of the control of the control of the control of the control of the control of the control of the control of the control of the control of the control of the control of the control of the c
	LUTHER, Etal	Alan		Clem H. Luther, etux	403629 W. Deed	1975 Oct. 1	10:00	390 AM 671	Lot 5 Block 1 Prairie View Acres Town of Spring  Green in SEuseu Sec. 1, T8N, R3E	
	·		Curlus C		404622	1975		391		
-	LUTHER	Gerald J.	Sylvia G.	Kenneth J. Pauley, etc	405192	1976	110:30	11	Lot 69 Catbird Add. to Lake Redstone Sub., etc.	
	LUTHER	John B.		Paul H. Luther	PowerAtty.	Jan. 8	1:50		Power of Attorney, See Record.	
	LUTHER	Ella John B. by A	tty. in Fact	Vernon V. Luther, etal	405193 W.Deed	1976 Jan. 8	1:50	392 PM 276	Pt. NW4SE4, Sec. 8-8-4; E lot 4, Sec. 3-8-4.	
	LUTHER, etal	Alan		Thomas Porter, etux	_408018 Land Cont.	1976 June 15		104_	Pt. Swl <sub>4</sub> Swl <sub>4</sub> , Sec. 6-8-4.	·
	•				408019	1976	1 1	104		
	LUTHER, etal	Alan		Alan Luther State of Wisconsin, Depart	Land Cont.	1976	1 1	104	Pt. Swaswa, pt. Nwaswa, Sec. 6-8-4.  Lot 44 First Add. Hyer's Add. City of Baraboo	
-	LUTHER	Joann P.	Robert C	of Veterans Affairs	Mortgage	June  18	8:30		being Pt: SEtNWt Sec. 36-12-6.	, a case a solution of the 1855 - 1880 - 1880 - 1880 - 1880 - 1880 - 1880 - 1880 - 1880 - 1880 - 1880 - 1880 -
	LUTHER, Etal	Alan		Peter Kaul, etal	409050 Satn.	1976 Aug. 2	8:30	105 AM 681	<b>1</b>	
	•		,		411437	1976	1 1	109	Lot 4 Blk 1 Prairie View Acres in $SE_{4}^{1}SE_{4}^{1}$ Sec. 1,	
	LUTHER, Etal	Alan Donna L.		Town & Country Homes, Inc.	W. Deed 411534	1976	11:22	109	Lots 14, 15, 17 Belterra Heights Sub. in N2NW4	- 100 to communication of the communication of the communication of the communication of the communication of the communication of the communication of the communication of the communication of the communication of the communication of the communication of the communication of the communication of the communication of the communication of the communication of the communication of the communication of the communication of the communication of the communication of the communication of the communication of the communication of the communication of the communication of the communication of the communication of the communication of the communication of the communication of the communication of the communication of the communication of the communication of the communication of the communication of the communication of the communication of the communication of the communication of the communication of the communication of the communication of the communication of the communication of the communication of the communication of the communication of the communication of the communication of the communication of the communication of the communication of the communication of the communication of the communication of the communication of the communication of the communication of the communication of the communication of the communication of the communication of the communication of the communication of the communication of the communication of the communication of the communication of the communication of the communication of the communication of the communication of the communication of the communication of the communication of the communication of the communication of the communication of the communication of the communication of the communication of the communication of the communication of the communication of the communication of the communication of the communication of the communication of the communication of the communication of the communication of the communication of the communication of the communication of the
	LUTHER, Etal	Gerald		Gerald Luther, etal	Well Agmt. 411580	Dec. 1	10:00	AM 469 10	Sec. 36, Tl2N, R5E, Tn. Excelsion	and the second second second second second second second second second second second second second second second second second second second second second second second second second second second second second second second second second second second second second second second second second second second second second second second second second second second second second second second second second second second second second second second second second second second second second second second second second second second second second second second second second second second second second second second second second second second second second second second second second second second second second second second second second second second second second second second second second second second second second second second second second second second second second second second second second second second second second second second second second second second second second second second second second second second second second second second second second second second second second second second second second second second second second second second second second second second second second second second second second second second second second second second second second second second second second second second second second second second second second second second second second second second second second second second second second second second second second second second second second second second second second second second second second second second second second second second second second second second second second second second second second second second second second second second second second second second second second second second second second second second second second second second second second second second second second second second second second second second second second second second second second second second second second second second second second second second s
	LUTHER, Etal	Alan		Thomas Porter, etux	W. Deed	Dec. 2			Pt: SW <sup>1</sup> <sub>4</sub> SW <sup>1</sup> <sub>4</sub> Sec. 6, T8N, R4E	·
	LUTHER	Judie A. Fred A.		Oscar Mayer Credit Union		1976 Dec. 2	10:00	109 AM 520	Lot 31 Ritz Corners Sub. Vil. West Baraboo being Pt: NW4NE4 & SW4NE4 Sec. 34-12-6	
	LUTHER	Judie A. Fred A.		Oscar Mayer Credit Union	411867 Mortæge	1976 Dec. 17		110	Lot 31 Ritz Corners Sub. Vil. West Baraboo being Pt: NW LNE & SW NE Sec. 34-12-6	
	•	Anna			413934	1977		113	Lot 5 Blk. 1 Prairie View Acres Town of Spring	S 1 1 1 S S S S S S S S S S S S S S S S
	LUTHER	Clem H.		Allan Luther, etal	W. Deed . 415377	Apr. 11 1977	1:45	M 339	Green loc. SE4SE4, Sec. 1-8-3.	
	LUTHER	Herman	ļ.,	Herman Luther	Af <b>f</b> idavit	June 9	9:15	AM 573		
$\ \cdot\ $	LUTHER, Est.		Louise	Herman Luther	415378 Appl.Trans.	1977 June   9	9:15	115 AM 574	Vol. 253 Page 187 and Vol. 187 Page 253 Pt: $W_{2}^{1}NE_{4}^{1}$ Sec. 13, Tl2N, R6E	
		**			415379	1977	1	115		
	LUTHER	Herman Jean D.		Fred A. Luther, etux	W. Deed 415558		9:15	AM 575 115 AM 870	Pt: W2NE4 Sec. 13, T12N, R6E	
$\ \cdot\ $	LUTHER	Harold E.	=	The Reedsburg Bank	Mortgage 416241	June 16	10:30	AM 870	$E_{2}^{1}SE_{4}^{1}$ & $W_{2}^{1}SE_{4}^{1}$ Sec. 13 & N3/4NW $_{4}^{1}NE_{4}^{1}$ Sec. 24, T12N, F	6E
	LUTHER, Etal	Alan		James E. Blau, etux	W. Deed	July 1		AM 17	Lot 3 Block 1 Prairie View Acres in Pt: $SE_{+}^{1}SE_{+}^{1}$ Sec. 1-8-3	
	LUTHER, Etal	Alan		Lenice V. Kaul, etal	416296 W Deed	1977 July 15	8:30 A	м 89	Lot 4 Blk. 1 Prairie View Acres in $SE_{\pm}^{1}SE_{\pm}^{1}$ Sec. 1 T8N, R3E, Tn. Spring Green	
			.		416968	1977	i i	118	$\mathbf{B}$	
+	LUTHER, Etal	Alan		Town and Country Homes, In Commodity Credit Corporati		Aug. 11	. 0:30		\alpha	_
	UTHER		LeRoy	Sauk County ASCS	Fin.St. 418845	Sep. 9	10:25 A	M FILED	Bin, etc. $NW_{\frac{1}{4}}^{\frac{1}{4}}NE_{\frac{1}{4}}^{\frac{1}{4}}$ Sec. 31, Tl2N, R7E, Tn. Fairfield	
	UTHER	Carol J.	Rudolph J.	Farmers & Citizens Bank	C.R.E.S.Agt	0ct. 25	8:30 A	м 900	Pt: $NE_{+}^{1}SW_{+}^{1}$ Sec. 35, TllN, R7E, Tn. Merrimac	
	LUTHER	Jean D.		Jean D. Luther	423357 Restr.Cov	1978 May 19	11:25	AM 887	Restrictive Covenants on Bent Tree Sub. in $SE_{\mu}^{1}SE_{\mu}^{1}$ , $SW_{\mu}^{1}SE_{\mu}^{1}$ Sec. 13 & $NW_{\mu}^{1}NE_{\mu}^{1}$ Sec. 24, T12N, R6	\\
	2 220 120 12 2 2 2				423731	1978		128		
	LUTHER	Jean D.	•	Neil Caflisch, etux	W. Deed 423733	1978	2:30	128	Lots 1 & 14 Bent Tree Sub. Tn. Fairfield	
	LUTHER	Jean D.		Harold J. Machtan	W.Deed 423857	June 2 1978	2:30	PM 516	Lots 6,7,12, 24,33 Bent Tree Sub. In Fairfield	
	LUTHER	Jean D.		Richard I. Schoenoff, etux	LandContr	June 7	12:30	PM 758	Lot 34 Bent Tree Sub.	
	LUTHER	Judith Ann Fred	[ ·	Verlyn Dean David, etux	423973_ W.Deed	1978 June 13	2.45	128 M 935	Lot 31 Ritz Corners Sub. Vill. West Baraboo, pt. NW4NE4 & SW4NE4, Sec. 34-12-6.	
	**************************************	Andrive and the second	with disabilities on the state of the state of the state of the state of the state of the state of the state of the state of the state of the state of the state of the state of the state of the state of the state of the state of the state of the state of the state of the state of the state of the state of the state of the state of the state of the state of the state of the state of the state of the state of the state of the state of the state of the state of the state of the state of the state of the state of the state of the state of the state of the state of the state of the state of the state of the state of the state of the state of the state of the state of the state of the state of the state of the state of the state of the state of the state of the state of the state of the state of the state of the state of the state of the state of the state of the state of the state of the state of the state of the state of the state of the state of the state of the state of the state of the state of the state of the state of the state of the state of the state of the state of the state of the state of the state of the state of the state of the state of the state of the state of the state of the state of the state of the state of the state of the state of the state of the state of the state of the state of the state of the state of the state of the state of the state of the state of the state of the state of the state of the state of the state of the state of the state of the state of the state of the state of the state of the state of the state of the state of the state of the state of the state of the state of the state of the state of the state of the state of the state of the state of the state of the state of the state of the state of the state of the state of the state of the state of the state of the state of the state of the state of the state of the state of the state of the state of the state of the state of the state of the state of the state of the state of the state of the state of the state of the state							go anagogapano nya nganganotongana a manada na a sahabada ana ta ana ana ana
							i_			

13	LOCATE	NAME	ΒY	REFERENCE	то	KEYTABLE	IN	FRONT	OF THIS	SECTION.

FAULTLESS RECORD INDEX	GRANTOR			1. NO. OF INSTRUMENT	DATE OF F	RECEPTIO	И	1. BOOK	
SURNAME	GIVEN NAMES A TO K	GIVEN NAMES L TO Z	GRANTEE	2. KIND OF INSTRUMENT	MONTH DAY	HOUR	PART OF DAY	2. PAGE	DESCRIPTION OF LANDS
			Adams-Marquette Electric	424055	1978			129	Pt: $SE_{\mu}^{1}SE_{\mu}^{1}$ , $SW_{\mu}^{1}SE_{\mu}^{1}$ Sec. 13 and $NW_{\mu}^{1}NE_{\mu}^{1}$ Sec. 24
THER	Jean D.		Cooperative	Esmt.	June 16	10:0	AM	113	Tl2N, R6E, Tn. Fairfield
THER	Judith A. Fred A.		The Baraboo National Bank	424181 Mortgage	1978 June 20	3.22		129 303	Pt. W2NE4, Sec. 13-12-6.
THE TOTAL PROPERTY OF THE PROPERTY OF THE PROPERTY OF THE PROPERTY OF THE PROPERTY OF THE PROPERTY OF THE PROPERTY OF THE PROPERTY OF THE PROPERTY OF THE PROPERTY OF THE PROPERTY OF THE PROPERTY OF THE PROPERTY OF THE PROPERTY OF THE PROPERTY OF THE PROPERTY OF THE PROPERTY OF THE PROPERTY OF THE PROPERTY OF THE PROPERTY OF THE PROPERTY OF THE PROPERTY OF THE PROPERTY OF THE PROPERTY OF THE PROPERTY OF THE PROPERTY OF THE PROPERTY OF THE PROPERTY OF THE PROPERTY OF THE PROPERTY OF THE PROPERTY OF THE PROPERTY OF THE PROPERTY OF THE PROPERTY OF THE PROPERTY OF THE PROPERTY OF THE PROPERTY OF THE PROPERTY OF THE PROPERTY OF THE PROPERTY OF THE PROPERTY OF THE PROPERTY OF THE PROPERTY OF THE PROPERTY OF THE PROPERTY OF THE PROPERTY OF THE PROPERTY OF THE PROPERTY OF THE PROPERTY OF THE PROPERTY OF THE PROPERTY OF THE PROPERTY OF THE PROPERTY OF THE PROPERTY OF THE PROPERTY OF THE PROPERTY OF THE PROPERTY OF THE PROPERTY OF THE PROPERTY OF THE PROPERTY OF THE PROPERTY OF THE PROPERTY OF THE PROPERTY OF THE PROPERTY OF THE PROPERTY OF THE PROPERTY OF THE PROPERTY OF THE PROPERTY OF THE PROPERTY OF THE PROPERTY OF THE PROPERTY OF THE PROPERTY OF THE PROPERTY OF THE PROPERTY OF THE PROPERTY OF THE PROPERTY OF THE PROPERTY OF THE PROPERTY OF THE PROPERTY OF THE PROPERTY OF THE PROPERTY OF THE PROPERTY OF THE PROPERTY OF THE PROPERTY OF THE PROPERTY OF THE PROPERTY OF THE PROPERTY OF THE PROPERTY OF THE PROPERTY OF THE PROPERTY OF THE PROPERTY OF THE PROPERTY OF THE PROPERTY OF THE PROPERTY OF THE PROPERTY OF THE PROPERTY OF THE PROPERTY OF THE PROPERTY OF THE PROPERTY OF THE PROPERTY OF THE PROPERTY OF THE PROPERTY OF THE PROPERTY OF THE PROPERTY OF THE PROPERTY OF THE PROPERTY OF THE PROPERTY OF THE PROPERTY OF THE PROPERTY OF THE PROPERTY OF THE PROPERTY OF THE PROPERTY OF THE PROPERTY OF THE PROPERTY OF THE PROPERTY OF THE PROPERTY OF THE PROPERTY OF THE PROPERTY OF THE PROPERTY OF THE PROPERTY OF THE PROPERTY OF THE PROPERTY OF THE PROPERTY OF THE PROPERTY OF THE PROPERTY OF THE PROPERTY OF THE PROPERTY OF THE PROP	rred A.		The Baraboo National Bank	424380	1978			129 566	Lot 21 Bent Tree Sub. in $SE_{\overline{u}}^{\frac{1}{1}}SE_{\overline{u}}^{\frac{1}{1}}$ Sec. 13 and SW Sec. 13 & $NW_{\overline{u}}^{\frac{1}{1}}NE_{\overline{u}}^{\frac{1}{1}}$ Sec. 24, T12N, R6E
HER	Jean D.		David L. Ast, Sr., etux	W. Deed	June 28 1978	11:15	AM		Sec. 13 & NWANEA Sec. 24, T12N, ROE
THER		Rosemarie Leo H.	First Federal Savings and Loan Association of Madiso	427196 Mortgage	0ct. 23	10:15	AM	133 850	Lots 1 & 2 Blk. 7 Post & Hoxie Add. Vill. Sprin
	The second second second second second second second second second second second second second second second second second second second second second second second second second second second second second second second second second second second second second second second second second second second second second second second second second second second second second second second second second second second second second second second second second second second second second second second second second second second second second second second second second second second second second second second second second second second second second second second second second second second second second second second second second second second second second second second second second second second second second second second second second second second second second second second second second second second second second second second second second second second second second second second second second second second second second second second second second second second second second second second second second second second second second second second second second second second second second second second second second second second second second second second second second second second second second second second second second second second second second second second second second second second second second second second second second second second second second second second second second second second second second second second second second second second second second second second second second second second second second second second second second second second second second second second second second second second second second second second second second second second second second second second second second second second second second second second second second second second second second second second second second second second second second second second second second second second secon	deliber on deliber of a minimum resultances make managery		428523	1978			136 119	Lot 2 Bent Tree Sub. in $SE_{\overline{\mu}}^{1}SE_{\overline{\mu}}^{1}$ Sec. 13 & $SW_{\overline{\mu}}^{1}SE$ 13 adn $NW_{\overline{\mu}}^{1}NE_{\overline{\mu}}^{1}$ Sec. 24, Tl2N, R6E
HER	Jean D. Jeanette		Diane R. Wiessinger	W. Deed 428718	1978	12:55		136	
THER, etal	Alan	)	Fred Ruetten, etux	Land Contr. 428800	Dec. 26	8:30	AM		Pt: SW\(\frac{1}{4}\)Sw\(\frac{1}{4}\) Sec. 2, T8N, R3E
HER	Joann P.	Robert C.	Pearson A. Spencer, etux	W.Deed	1978 Dec. 28	3:47	PM	136 543	Lot 44 First Add. Hyer's Add. City Baraboo in SE <del>l</del> NW. Sec. 36-12-6
Appropriate contributarional contributation and contributation and contributation and contributation and contributation and contributation and contributation and contributation and contributation and contributation and contributation and contributation and contributation and contributation and contributation and contributation and contributation and contributation and contributation and contributation and contributation and contributation and contributation and contributation and contributation and contributation and contributation and contributation and contributation and contributation and contributation and contributation and contributation and contributation and contributation and contributation and contributation and contributation and contributation and contributation and contributation and contributation and contributation and contributation and contributation and contributation and contributation and contributation and contributation and contributation and contributation and contributation and contributation and contributation and contributation and contributation and contributation and contributation and contributation and contributation and contributation and contributation and contributation and contributation and contributation and contributation and contributation and contributation and contributation and contributation and contributation and contributation and contributation and contributation and contributation and contributation and contributation and contributation and contributation and contributation and contributation and contributation and contributation and contributation and contributation and contributation and contributation and contributation and contributation and contributation and contributation and contributation and contributation and contributation and contributation and contributation and contributation and contributation and contributation and contributation and contributation and contributation and contributation and contributation and contributation and contributation an	, , , , , , , , , , , , , , , , , , , ,	THE PERSON AS AS ASSESSMENT ASSESSMENT OF THE PART OF THE PART OF THE PART OF THE PART OF THE PART OF THE PART OF THE PART OF THE PART OF THE PART OF THE PART OF THE PART OF THE PART OF THE PART OF THE PART OF THE PART OF THE PART OF THE PART OF THE PART OF THE PART OF THE PART OF THE PART OF THE PART OF THE PART OF THE PART OF THE PART OF THE PART OF THE PART OF THE PART OF THE PART OF THE PART OF THE PART OF THE PART OF THE PART OF THE PART OF THE PART OF THE PART OF THE PART OF THE PART OF THE PART OF THE PART OF THE PART OF THE PART OF THE PART OF THE PART OF THE PART OF THE PART OF THE PART OF THE PART OF THE PART OF THE PART OF THE PART OF THE PART OF THE PART OF THE PART OF THE PART OF THE PART OF THE PART OF THE PART OF THE PART OF THE PART OF THE PART OF THE PART OF THE PART OF THE PART OF THE PART OF THE PART OF THE PART OF THE PART OF THE PART OF THE PART OF THE PART OF THE PART OF THE PART OF THE PART OF THE PART OF THE PART OF THE PART OF THE PART OF THE PART OF THE PART OF THE PART OF THE PART OF THE PART OF THE PART OF THE PART OF THE PART OF THE PART OF THE PART OF THE PART OF THE PART OF THE PART OF THE PART OF THE PART OF THE PART OF THE PART OF THE PART OF THE PART OF THE PART OF THE PART OF THE PART OF THE PART OF THE PART OF THE PART OF THE PART OF THE PART OF THE PART OF THE PART OF THE PART OF THE PART OF THE PART OF THE PART OF THE PART OF THE PART OF THE PART OF THE PART OF THE PART OF THE PART OF THE PART OF THE PART OF THE PART OF THE PART OF THE PART OF THE PART OF THE PART OF THE PART OF THE PART OF THE PART OF THE PART OF THE PART OF THE PART OF THE PART OF THE PART OF THE PART OF THE PART OF THE PART OF THE PART OF THE PART OF THE PART OF THE PART OF THE PART OF THE PART OF THE PART OF THE PART OF THE PART OF THE PART OF THE PART OF THE PART OF THE PART OF THE PART OF THE PART OF THE PART OF THE PART OF THE PART OF THE PART OF THE PART OF THE PART OF THE PART OF THE PART OF THE PART OF THE PART OF THE PART OF THE PART OF THE PART OF THE PART OF THE PART OF THE PART OF THE PART OF		429484	<u> 1</u> 979	1	1 1	137 625	
HER	Cheryl L. Judith A.	Wayne D.	Farmers and Merchants Bank	Mortgage 430334	Feb. 5	8:30	AM	138	Pt: $NW_{\mu}^{1}NW_{\mu}^{1}$ & $SW_{\mu}^{1}NW_{\mu}^{1}$ Sec. 20, Tl3N, R5E, Tn.Del
THER	Fred A.		The Baraboo National Bank	Mortgage	Mar. 23	2:15	PM	914	Pt: $W_{\geq}^{1}NE_{+}^{1}$ Sec. 13, Tl2N, R6E
	Toom D		Randall M. Boyd, etux	431228 W.Deed	1979 May 3	9:30	ΔМ	140 _275	Lot 35 Bent Tree Sub. loc. Town Fairfield.
THER	Jean D. Donna L.		Randall M. Boyd, etux	431486	1979	7.50	Til	140	not 37 bent free Sub. foc. fown Fairfield.
THER	Gerald H.	·	Douglas L. Dyke, etux	W.Deed	May 14	9:45	AM.	650	Pt. $NW_{+}^{1}SW_{+}^{1}$ , Sec. 4-11-5 Town Freedom.
THER, etal	Donna L. Gerald H.		First Federal Savings and Loan Association of Madiso	432554 n Mortgage	1979 June 26	4:25	PM	142 359	Lot 24 Bent Tree Sub. loc. Town Fairfield.
		A THE STATE OF THE STATE OF THE STATE OF THE STATE OF THE STATE OF THE STATE OF THE STATE OF THE STATE OF THE STATE OF THE STATE OF THE STATE OF THE STATE OF THE STATE OF THE STATE OF THE STATE OF THE STATE OF THE STATE OF THE STATE OF THE STATE OF THE STATE OF THE STATE OF THE STATE OF THE STATE OF THE STATE OF THE STATE OF THE STATE OF THE STATE OF THE STATE OF THE STATE OF THE STATE OF THE STATE OF THE STATE OF THE STATE OF THE STATE OF THE STATE OF THE STATE OF THE STATE OF THE STATE OF THE STATE OF THE STATE OF THE STATE OF THE STATE OF THE STATE OF THE STATE OF THE STATE OF THE STATE OF THE STATE OF THE STATE OF THE STATE OF THE STATE OF THE STATE OF THE STATE OF THE STATE OF THE STATE OF THE STATE OF THE STATE OF THE STATE OF THE STATE OF THE STATE OF THE STATE OF THE STATE OF THE STATE OF THE STATE OF THE STATE OF THE STATE OF THE STATE OF THE STATE OF THE STATE OF THE STATE OF THE STATE OF THE STATE OF THE STATE OF THE STATE OF THE STATE OF THE STATE OF THE STATE OF THE STATE OF THE STATE OF THE STATE OF THE STATE OF THE STATE OF THE STATE OF THE STATE OF THE STATE OF THE STATE OF THE STATE OF THE STATE OF THE STATE OF THE STATE OF THE STATE OF THE STATE OF THE STATE OF THE STATE OF THE STATE OF THE STATE OF THE STATE OF THE STATE OF THE STATE OF THE STATE OF THE STATE OF THE STATE OF THE STATE OF THE STATE OF THE STATE OF THE STATE OF THE STATE OF THE STATE OF THE STATE OF THE STATE OF THE STATE OF THE STATE OF THE STATE OF THE STATE OF THE STATE OF THE STATE OF THE STATE OF THE STATE OF THE STATE OF THE STATE OF THE STATE OF THE STATE OF THE STATE OF THE STATE OF THE STATE OF THE STATE OF THE STATE OF THE STATE OF THE STATE OF THE STATE OF THE STATE OF THE STATE OF THE STATE OF THE STATE OF THE STATE OF THE STATE OF THE STATE OF THE STATE OF THE STATE OF THE STATE OF THE STATE OF THE STATE OF THE STATE OF THE STATE OF THE STATE OF THE STATE OF THE STATE OF THE STATE OF THE STATE OF THE STATE OF THE STATE OF THE STATE OF THE STATE OF THE STATE OF THE		432570	1979			142	
UTHER	Ferdinand P	Mary Lou	The Baraboo National Bank Saint Paul	" " " " " " " " " " " " " " " " " " "	. June 27 1979	1:16	PM	381 142	Lot 2 blk. 3 Hill's Add. City Baraboo
UTHER	Gerald H.	AL - 2 TABLE PROP. AL - 50 - 50 - 50 - 50 - 50 - 50 - 50 - 5	The Federal Land Bank of	Mortgage	July 9			768	Lot 1 Cert Surv. 415 Vol. 2 Cert Surv. Page 41
TI TINO		Rosemarie	Wayne T. Jones	432867 W. Deed	1979 July 11	9:30	AM	142 875	Lots 1& 2 Blk 7 Post & Hoxie's Add. Vil. Sprin
THER		Leo H.	HATTE TO OUTED	435067	1979			146	
THER	Jean D.		David L. Ast, Sr., etux	W. Deed	Oct. 15	10:30	φ <sub>.</sub> ΑΜ	497	Lot 21 Bent Tree Sub. in $SE_{\frac{1}{4}}^{1}SE_{\frac{1}{4}}^{1}$ Sec. 13 & $SW_{\frac{1}{4}}^{1}S$ Sec. 13 & $NW_{\frac{1}{4}}^{1}NE_{\frac{1}{4}}^{1}$ Sec. 24, T12N, R6E.
THER	Carol	Rudolph J.	Daniel J. Vosen	435431 L.Contr.	1979 Oct. 31	2.45	Mq	147 81	Tot 11. Plat of Dan-Mar. Th. of Merrimes
	, caror,	_		436202	1979			148 362	Lot 11, Plat of Dan-Mar, Tn. of Merrimac. Lot 14 Pt Lot 15 and 13 w/except Oak Crest Par
CHER	an And and an	Wayne	Clayton N. Stein, etal	W Deed 436621	Dec 10	0:45	AM	302 149	Sub In Reedsburg
HER, etal	Gerald		Ben W. Baker, Jr., etux	Land Cont.	Jan. 7	3:20	PM	26	Lot 1 Blk. 1 Mrs. V.W. Wheeler's Add. City Ba
HER, Estate	Clemens		Anna Luther	436959 Abr.Sum.Set	1980 Jan. 24	2.55	MC	149 613	Vendor's int. in Land Contract Vol.386,p.281,
	Judie		Adams Marquette	437018	1980		1 1	149	
HER	Fred	- common modellines the constitution of the first part of the first part of the first part of the constitution of the constitution of the constitution of the constitution of the constitution of the constitution of the constitution of the constitution of the constitution of the constitution of the constitution of the constitution of the constitution of the constitution of the constitution of the constitution of the constitution of the constitution of the constitution of the constitution of the constitution of the constitution of the constitution of the constitution of the constitution of the constitution of the constitution of the constitution of the constitution of the constitution of the constitution of the constitution of the constitution of the constitution of the constitution of the constitution of the constitution of the constitution of the constitution of the constitution of the constitution of the constitution of the constitution of the constitution of the constitution of the constitution of the constitution of the constitution of the constitution of the constitution of the constitution of the constitution of the constitution of the constitution of the constitution of the constitution of the constitution of the constitution of the constitution of the constitution of the constitution of the constitution of the constitution of the constitution of the constitution of the constitution of the constitution of the constitution of the constitution of the constitution of the constitution of the constitution of the constitution of the constitution of the constitution of the constitution of the constitution of the constitution of the constitution of the constitution of the constitution of the constitution of the constitution of the constitution of the constitution of the constitution of the constitution of the constitution of the constitution of the constitution of the constitution of the constitution of the constitution of the constitution of the constitution of the constitution of the constitution of the constitu	Electric Cooperative	Esmt 437019	Jan 28	1:00	PM.	687 149	Pt $W_2^1 N E_4^1$ Sec 13 Tl2N R6E
HER, Etal	Jean D		Adams Marquette Electric Cooperative	Esmt	Jan 28	1:00	PM	688	Pt SE4 Sec 13 T13N R6E Tn Fairfield, etc.
,		The state of the state of the state of the state of the state of the state of the state of the state of the state of the state of the state of the state of the state of the state of the state of the state of the state of the state of the state of the state of the state of the state of the state of the state of the state of the state of the state of the state of the state of the state of the state of the state of the state of the state of the state of the state of the state of the state of the state of the state of the state of the state of the state of the state of the state of the state of the state of the state of the state of the state of the state of the state of the state of the state of the state of the state of the state of the state of the state of the state of the state of the state of the state of the state of the state of the state of the state of the state of the state of the state of the state of the state of the state of the state of the state of the state of the state of the state of the state of the state of the state of the state of the state of the state of the state of the state of the state of the state of the state of the state of the state of the state of the state of the state of the state of the state of the state of the state of the state of the state of the state of the state of the state of the state of the state of the state of the state of the state of the state of the state of the state of the state of the state of the state of the state of the state of the state of the state of the state of the state of the state of the state of the state of the state of the state of the state of the state of the state of the state of the state of the state of the state of the state of the state of the state of the state of the state of the state of the state of the state of the state of the state of the state of the state of the state of the state of the state of the state of the state of the state of the state of the state of the state of the s		437167	1980			149	Lot 23, Bent Tree Sub, Tn of Fairfield
HER	Jean D	ACCEPTAGE AND ADDRESS OF THE PARTY OF THE PARTY OF THE PARTY OF THE PARTY OF THE PARTY OF THE PARTY OF THE PARTY OF THE PARTY OF THE PARTY OF THE PARTY OF THE PARTY OF THE PARTY OF THE PARTY OF THE PARTY OF THE PARTY OF THE PARTY OF THE PARTY OF THE PARTY OF THE PARTY OF THE PARTY OF THE PARTY OF THE PARTY OF THE PARTY OF THE PARTY OF THE PARTY OF THE PARTY OF THE PARTY OF THE PARTY OF THE PARTY OF THE PARTY OF THE PARTY OF THE PARTY OF THE PARTY OF THE PARTY OF THE PARTY OF THE PARTY OF THE PARTY OF THE PARTY OF THE PARTY OF THE PARTY OF THE PARTY OF THE PARTY OF THE PARTY OF THE PARTY OF THE PARTY OF THE PARTY OF THE PARTY OF THE PARTY OF THE PARTY OF THE PARTY OF THE PARTY OF THE PARTY OF THE PARTY OF THE PARTY OF THE PARTY OF THE PARTY OF THE PARTY OF THE PARTY OF THE PARTY OF THE PARTY OF THE PARTY OF THE PARTY OF THE PARTY OF THE PARTY OF THE PARTY OF THE PARTY OF THE PARTY OF THE PARTY OF THE PARTY OF THE PARTY OF THE PARTY OF THE PARTY OF THE PARTY OF THE PARTY OF THE PARTY OF THE PARTY OF THE PARTY OF THE PARTY OF THE PARTY OF THE PARTY OF THE PARTY OF THE PARTY OF THE PARTY OF THE PARTY OF THE PARTY OF THE PARTY OF THE PARTY OF THE PARTY OF THE PARTY OF THE PARTY OF THE PARTY OF THE PARTY OF THE PARTY OF THE PARTY OF THE PARTY OF THE PARTY OF THE PARTY OF THE PARTY OF THE PARTY OF THE PARTY OF THE PARTY OF THE PARTY OF THE PARTY OF THE PARTY OF THE PARTY OF THE PARTY OF THE PARTY OF THE PARTY OF THE PARTY OF THE PARTY OF THE PARTY OF THE PARTY OF THE PARTY OF THE PARTY OF THE PARTY OF THE PARTY OF THE PARTY OF THE PARTY OF THE PARTY OF THE PARTY OF THE PARTY OF THE PARTY OF THE PARTY OF THE PARTY OF THE PARTY OF THE PARTY OF THE PARTY OF THE PARTY OF THE PARTY OF THE PARTY OF THE PARTY OF THE PARTY OF THE PARTY OF THE PARTY OF THE PARTY OF THE PARTY OF THE PARTY OF THE PARTY OF THE PARTY OF THE PARTY OF THE PARTY OF THE PARTY OF THE PARTY OF THE PARTY OF THE PARTY OF THE PARTY OF THE PARTY OF THE PARTY OF THE PARTY OF THE PARTY OF THE PARTY OF THE PARTY OF THE PARTY OF THE PARTY OF THE PARTY OF THE PA	Michael E Ward, etux	W Deed 439059	Feb 6	11:10		932 153	
HIER	Cheryl L.	Wayne D.	Harvey J. Gruss, etux	Land Contr	June 3	8:30	MA	105	Pt. NWHNWH & SWHNWH Sec 20, T13N, R5E
THER	Jean D. Harold E.		The Reedsburg Bank	439366 Mortgage	1980 June 18	1:15	PM	153 521	$E_{2}^{1}SE_{4}^{1}$ & $W_{2}^{1}SE_{4}^{1}$ Sec 13, Tl2N, R6E; & N3/4N $W_{4}^{1}NE_{4}^{1}$ Sec. 24, Tl2N, R6E w/except.
arrawan ay arawan	nai olu E	1,		439840	1980			154	Additional transfer of the second second second second second second second second second second second second second second second second second second second second second second second second second second second second second second second second second second second second second second second second second second second second second second second second second second second second second second second second second second second second second second second second second second second second second second second second second second second second second second second second second second second second second second second second second second second second second second second second second second second second second second second second second second second second second second second second second second second second second second second second second second second second second second second second second second second second second second second second second second second second second second second second second second second second second second second second second second second second second second second second second second second second second second second second second second second second second second second second second second second second second second second second second second second second second second second second second second second second second second second second second second second second second second second second second second second second second second second second second second second second second second second second second second second second second second second second second second second second second second second second second second second second second second second second second second second second second second second second second second second second second second second second second second second second second second second second second second second second second second second second second second second second second second second second sec
THER, Etal	Alan	a comment of the state of the state of the state of the state of the state of the state of the state of the state of the state of the state of the state of the state of the state of the state of the state of the state of the state of the state of the state of the state of the state of the state of the state of the state of the state of the state of the state of the state of the state of the state of the state of the state of the state of the state of the state of the state of the state of the state of the state of the state of the state of the state of the state of the state of the state of the state of the state of the state of the state of the state of the state of the state of the state of the state of the state of the state of the state of the state of the state of the state of the state of the state of the state of the state of the state of the state of the state of the state of the state of the state of the state of the state of the state of the state of the state of the state of the state of the state of the state of the state of the state of the state of the state of the state of the state of the state of the state of the state of the state of the state of the state of the state of the state of the state of the state of the state of the state of the state of the state of the state of the state of the state of the state of the state of the state of the state of the state of the state of the state of the state of the state of the state of the state of the state of the state of the state of the state of the state of the state of the state of the state of the state of the state of the state of the state of the state of the state of the state of the state of the state of the state of the state of the state of the state of the state of the state of the state of the state of the state of the state of the state of the state of the state of the state of the state of the state of the state of the state of the state of the state of the state of the state of the state of the state of the state of the state of the s	Thomas Porter, etux	W. Deed 439841	July 17	2:10	PM	285 154	Pt. $SW_{\perp}^{1}SW_{\perp}^{1}$ Sec 6, T8N, R4E
THER, Etal	Alan		Thomas Porter, etux	W. Deed	July 17	2:1	o PM	286	Pt. $SW_{\overline{4}}^{1}SW_{\overline{4}}^{1}$ Sec 6, T8N, R4E
THER, Etal	G7-3			440797 W. Deed	1980 Sep. 4	12:5	5 DM	155 768	Lot 1 Blk 1 Mrs. V. Wheeler's Add. City Barabo
The second second second second second second second second second second second second second second second second second second second second second second second second second second second second second second second second second second second second second second second second second second second second second second second second second second second second second second second second second second second second second second second second second second second second second second second second second second second second second second second second second second second second second second second second second second second second second second second second second second second second second second second second second second second second second second second second second second second second second second second second second second second second second second second second second second second second second second second second second second second second second second second second second second second second second second second second second second second second second second second second second second second second second second second second second second second second second second second second second second second second second second second second second second second second second second second second second second second second second second second second second second second second second second second second second second second second second second second second second second second second second second second second second second second second second second second second second second second second second second second second second second second second second second second second second second second second second second second second second second second second second second second second second second second second second second second second second second second second second second second second second second second second second second second second second second second secon	Gerald	20 AND MINE 2 St. At AND AN AND AN A 2 ST. CO. CO. CO. CO. CO. CO. CO. CO. CO. CO	Ben W. Baker, Jr., etux	442130	1980			158	
THER	Joe H.	Raymond M.	Dorothy A. Wiese	W. Deed	Nov. 12	10:4	5 AM	84	Lots 1 & 2/Thomas' Second Add. Baraboo w/exce
			·	A COMMERCIAL PROPERTY AND					<u> </u>
								AMPLYMANOUS I IN MAIN I AMPLYMAN AMP IN	
quandrianced contributors are they still you mentioned y				, , ,		, ,, ,,,	-		
Annual annual annual annual annual annual annual annual annual annual annual annual annual annual annual annual					A CALAMID		u . w w		
				70M 1 7111				, ,	- · · · · · · · · · · · · · · · · · · ·
AND	AND THE RESERVE AND THE PROPERTY AND THE PROPERTY AND THE PROPERTY AND THE PROPERTY AND THE PROPERTY AND THE PROPERTY AND THE PROPERTY AND THE PROPERTY AND THE PROPERTY AND THE PROPERTY AND THE PROPERTY AND THE PROPERTY AND THE PROPERTY AND THE PROPERTY AND THE PROPERTY AND THE PROPERTY AND THE PROPERTY AND THE PROPERTY AND THE PROPERTY AND THE PROPERTY AND THE PROPERTY AND THE PROPERTY AND THE PROPERTY AND THE PROPERTY AND THE PROPERTY AND THE PROPERTY AND THE PROPERTY AND THE PROPERTY AND THE PROPERTY AND THE PROPERTY AND THE PROPERTY AND THE PROPERTY AND THE PROPERTY AND THE PROPERTY AND THE PROPERTY AND THE PROPERTY AND THE PROPERTY AND THE PROPERTY AND THE PROPERTY AND THE PROPERTY AND THE PROPERTY AND THE PROPERTY AND THE PROPERTY AND THE PROPERTY AND THE PROPERTY AND THE PROPERTY AND THE PROPERTY AND THE PROPERTY AND THE PROPERTY AND THE PROPERTY AND THE PROPERTY AND THE PROPERTY AND THE PROPERTY AND THE PROPERTY AND THE PROPERTY AND THE PROPERTY AND THE PROPERTY AND THE PROPERTY AND THE PROPERTY AND THE PROPERTY AND THE PROPERTY AND THE PROPERTY AND THE PROPERTY AND THE PROPERTY AND THE PROPERTY AND THE PROPERTY AND THE PROPERTY AND THE PROPERTY AND THE PROPERTY AND THE PROPERTY AND THE PROPERTY AND THE PROPERTY AND THE PROPERTY AND THE PROPERTY AND THE PROPERTY AND THE PROPERTY AND THE PROPERTY AND THE PROPERTY AND THE PROPERTY AND THE PROPERTY AND THE PROPERTY AND THE PROPERTY AND THE PROPERTY AND THE PROPERTY AND THE PROPERTY AND THE PROPERTY AND THE PROPERTY AND THE PROPERTY AND THE PROPERTY AND THE PROPERTY AND THE PROPERTY AND THE PROPERTY AND THE PROPERTY AND THE PROPERTY AND THE PROPERTY AND THE PROPERTY AND THE PROPERTY AND THE PROPERTY AND THE PROPERTY AND THE PROPERTY AND THE PROPERTY AND THE PROPERTY AND THE PROPERTY AND THE PROPERTY AND THE PROPERTY AND THE PROPERTY AND THE PROPERTY AND THE PROPERTY AND THE PROPERTY AND THE PROPERTY AND THE PROPERTY AND THE PROPERTY AND THE PROPERTY AND THE PROPERTY AND THE PROPERTY AND THE PROPERTY AND THE PROPERTY AND THE PROPERTY AND THE PROPERTY AND THE	1		ACCOMMENSATIONAL PROPERTY SCHOOLS AND THE STOPPING AT			'	M 56 M 1	
M MANON AS NOT REAL PRODUCTION F AND AS AS AS AS AS A S AS AS AS A S AS AS A				W 2 2 30 2 2000 V 2 3010811 ( 1 / 1 / 1 / 1 / 1 / 1 / 1 / 1 / 1 /		- 4 AMPRESALATE AND AND A 10		A 11 /100 ( 1 )	
				A AMERICA CONTACT RES PROVINCIONALS . F. NO. 19 AND AS AMERICA REF. S.				11/1/10/10/10/10/10/10/10/10/10/10/10/10	
				- Maria - Maria - Maria - Maria - Maria - Maria - Maria - Maria - Maria - Maria - Maria - Maria - Maria - Maria				, 4	
TO SECURITION OF SECURITION OF SECURITION SECURITIES SECURITIES SECURITIES SECURITIES SECURITIES SECURITIES SECURITIES SECURITIES SECURITIES SECURITIES SECURITIES SECURITIES SECURITIES SECURITIES SECURITIES SECURITIES SECURITIES SECURITIES SECURITIES SECURITIES SECURITIES SECURITIES SECURITIES SECURITIES SECURITIES SECURITIES SECURITIES SECURITIES SECURITIES SECURITIES SECURITIES SECURITIES SECURITIES SECURITIES SECURITIES SECURITIES SECURITIES SECURITIES SECURITIES SECURITIES SECURITIES SECURITIES SECURITIES SECURITIES SECURITIES SECURITIES SECURITIES SECURITIES SECURITIES SECURITIES SECURITIES SECURITIES SECURITIES SECURITIES SECURITIES SECURITIES SECURITIES SECURITIES SECURITIES SECURITIES SECURITIES SECURITIES SECURITIES SECURITIES SECURITIES SECURITIES SECURITIES SECURITIES SECURITIES SECURITIES SECURITIES SECURITIES SECURITIES SECURITIES SECURITIES SECURITIES SECURITIES SECURITIES SECURITIES SECURITIES SECURITIES SECURITIES SECURITIES SECURITIES SECURITIES SECURITIES SECURITIES SECURITIES SECURITIES SECURITIES SECURITIES SECURITIES SECURITIES SECURITIES SECURITIES SECURITIES SECURITIES SECURITIES SECURITIES SECURITIES SECURITIES SECURITIES SECURITIES SECURITIES SECURITIES SECURITIES SECURITIES SECURITIES SECURITIES SECURITIES SECURITIES SECURITIES SECURITIES SECURITIES SECURITIES SECURITIES SECURITIES SECURITIES SECURITIES SECURITIES SECURITIES SECURITIES SECURITIES SECURITIES SECURITIES SECURITIES SECURITIES SECURITIES SECURITIES SECURITIES SECURITIES SECURITIES SECURITIES SECURITIES SECURITIES SECURITIES SECURITIES SECURITIES SECURITIES SECURITIES SECURITIES SECURITIES SECURITIES SECURITIES SECURITIES SECURITIES SECURITIES SECURITIES SECURITIES SECURITIES SECURITIES SECURITIES SECURITIES SECURITIES SECURITIES SECURITIES SECURITIES SECURITIES SECURITIES SECURITIES SECURITIES SECURITIES SECURITIES SECURITIES SECURITIES SECURITIES SECURITIES SECURITIES SECURITIES SECURITIES SECURITIES SECURITIES SECURITIES SECURITIES SECURITIES SECURITIES SECURITIES SECURITIES SECURITIES SECURITIES SECURITIES SECURITIES SE									
				and the space of the state of the state of the state of the state of the state of the state of the state of the state of the state of the state of the state of the state of the state of the state of the state of the state of the state of the state of the state of the state of the state of the state of the state of the state of the state of the state of the state of the state of the state of the state of the state of the state of the state of the state of the state of the state of the state of the state of the state of the state of the state of the state of the state of the state of the state of the state of the state of the state of the state of the state of the state of the state of the state of the state of the state of the state of the state of the state of the state of the state of the state of the state of the state of the state of the state of the state of the state of the state of the state of the state of the state of the state of the state of the state of the state of the state of the state of the state of the state of the state of the state of the state of the state of the state of the state of the state of the state of the state of the state of the state of the state of the state of the state of the state of the state of the state of the state of the state of the state of the state of the state of the state of the state of the state of the state of the state of the state of the state of the state of the state of the state of the state of the state of the state of the state of the state of the state of the state of the state of the state of the state of the state of the state of the state of the state of the state of the state of the state of the state of the state of the state of the state of the state of the state of the state of the state of the state of the state of the state of the state of the state of the state of the state of the state of the state of the state of the state of the state of the state of the state of the state of the state of the state of the state of the state of the state of t					
							-		
	I								
			n i					,4	
	16 a.				] !				
						L. D. ANDROLLING CONCENSIONS			
								AMERICANA CAMADA ANTARA CA	
			-			ACCEPTATION OF THE STATE OF THE STATE OF THE STATE OF THE STATE OF THE STATE OF THE STATE OF THE STATE OF THE STATE OF THE STATE OF THE STATE OF THE STATE OF THE STATE OF THE STATE OF THE STATE OF THE STATE OF THE STATE OF THE STATE OF THE STATE OF THE STATE OF THE STATE OF THE STATE OF THE STATE OF THE STATE OF THE STATE OF THE STATE OF THE STATE OF THE STATE OF THE STATE OF THE STATE OF THE STATE OF THE STATE OF THE STATE OF THE STATE OF THE STATE OF THE STATE OF THE STATE OF THE STATE OF THE STATE OF THE STATE OF THE STATE OF THE STATE OF THE STATE OF THE STATE OF THE STATE OF THE STATE OF THE STATE OF THE STATE OF THE STATE OF THE STATE OF THE STATE OF THE STATE OF THE STATE OF THE STATE OF THE STATE OF THE STATE OF THE STATE OF THE STATE OF THE STATE OF THE STATE OF THE STATE OF THE STATE OF THE STATE OF THE STATE OF THE STATE OF THE STATE OF THE STATE OF THE STATE OF THE STATE OF THE STATE OF THE STATE OF THE STATE OF THE STATE OF THE STATE OF THE STATE OF THE STATE OF THE STATE OF THE STATE OF THE STATE OF THE STATE OF THE STATE OF THE STATE OF THE STATE OF THE STATE OF THE STATE OF THE STATE OF THE STATE OF THE STATE OF THE STATE OF THE STATE OF THE STATE OF THE STATE OF THE STATE OF THE STATE OF THE STATE OF THE STATE OF THE STATE OF THE STATE OF THE STATE OF THE STATE OF THE STATE OF THE STATE OF THE STATE OF THE STATE OF THE STATE OF THE STATE OF THE STATE OF THE STATE OF THE STATE OF THE STATE OF THE STATE OF THE STATE OF THE STATE OF THE STATE OF THE STATE OF THE STATE OF THE STATE OF THE STATE OF THE STATE OF THE STATE OF THE STATE OF THE STATE OF THE STATE OF THE STATE OF THE STATE OF THE STATE OF THE STATE OF THE STATE OF THE STATE OF THE STATE OF THE STATE OF THE STATE OF THE STATE OF THE STATE OF THE STATE OF THE STATE OF THE STATE OF THE STATE OF THE STATE OF THE STATE OF THE STATE OF THE STATE OF THE STATE OF THE STATE OF THE STATE OF THE STATE OF THE STATE OF THE STATE OF THE STATE OF THE STATE OF THE STATE OF THE STATE OF THE STATE OF THE STATE OF THE STATE OF THE STATE OF THE STATE OF THE			
						ACCEPTANT OF STREET, STREET, STREET, STREET, STREET, STREET, STREET, STREET, STREET, STREET, STREET, STREET, STREET, STREET, STREET, STREET, STREET, STREET, STREET, STREET, STREET, STREET, STREET, STREET, STREET, STREET, STREET, STREET, STREET, STREET, STREET, STREET, STREET, STREET, STREET, STREET, STREET, STREET, STREET, STREET, STREET, STREET, STREET, STREET, STREET, STREET, STREET, STREET, STREET, STREET, STREET, STREET, STREET, STREET, STREET, STREET, STREET, STREET, STREET, STREET, STREET, STREET, STREET, STREET, STREET, STREET, STREET, STREET, STREET, STREET, STREET, STREET, STREET, STREET, STREET, STREET, STREET, STREET, STREET, STREET, STREET, STREET, STREET, STREET, STREET, STREET, STREET, STREET, STREET, STREET, STREET, STREET, STREET, STREET, STREET, STREET, STREET, STREET, STREET, STREET, STREET, STREET, STREET, STREET, STREET, STREET, STREET, STREET, STREET, STREET, STREET, STREET, STREET, STREET, STREET, STREET, STREET, STREET, STREET, STREET, STREET, STREET, STREET, STREET, STREET, STREET, STREET, STREET, STREET, STREET, STREET, STREET, STREET, STREET, STREET, STREET, STREET, STREET, STREET, STREET, STREET, STREET, STREET, STREET, STREET, STREET, STREET, STREET, STREET, STREET, STREET, STREET, STREET, STREET, STREET, STREET, STREET, STREET, STREET, STREET, STREET, STREET, STREET, STREET, STREET, STREET, STREET, STREET, STREET, STREET, STREET, STREET, STREET, STREET, STREET, STREET, STREET, STREET, STREET, STREET, STREET, STREET, STREET, STREET, STREET, STREET, STREET, STREET, STREET, STREET, STREET, STREET, STREET, STREET, STREET, STREET, STREET, STREET, STREET, STREET, STREET, STREET, STREET, STREET, STREET, STREET, STREET, STREET, STREET, STREET, STREET, STREET, STREET, STREET, STREET, STREET, STREET, STREET, STREET, STREET, STREET, STREET, STREET, STREET, STREET, STREET, STREET, STREET, STREET, STREET, STREET, STREET, STREET, STREET, STREET, STREET, STREET, STREET, STREET, STREET, STREET, STREET, STREET, STREET, STREET, STREET, STREET, STREET, STREET, STREET, STREET, STREET, STREET, STREET, S			
				a constitutività dell'estatività i la se constituti i la se constituti i la se constituti i la se constituti i					

DO LOCATE NAME BY REFERENCE TO KEYTABLE IN FRONT OF THIS SECTION.

	FAULTLESS RECORD INDEX	GRANTOR		CDANTEE	1. NO. OF INSTRUMENT	DATE	OF RE	CEPTION	1. BOOK	DESCRIPTION OF LANDS
	SURNAME	GIVEN NAMES A TO K	GIVEN NAMES L TO Z	GRANTEE	2. KIND OF INSTRUMENT	монтн 1966	DAY	HOUR OF D	2. PAGE	
	LAKE DELTON DEVELOP	MENT CO., INC		Gerald L. Piekarski, etux	348825 Satn. 348826	Mar 1966	1.	.8:30 A1		Volume 225_of_Mortgages_on_Page_511
	11 11 11	11 11		Gerald Piekarski, etux	Satn. 349621	Mar 1966		8:30 AI	674	Volume 229 of Mortgages on Page 51 Agreement Releasing Covenants.
	th 19 ~ 11	11 111	and a second and described and described and described and described and described and described and described and described and described and described and described and described and described and described and described and described and described and described and described and described and described and described and described and described and described and described and described and described and described and described and described and described and described and described and described and described and described and described and described and described and described and described and described and described and described and described and described and described and described and described and described and described and described and described and described and described and described and described and described and described and described and described and described and described and described and described and described and described and described and described and described and described and described and described and described and described and described and described and described and described and described and described and described and described and described and described and described and described and described and described and described and described and described and described and described and described and described and described and described and described and described and described and described and described and described and described and described and described and described and described and described and described and described and described and described and described and described and described and described and described and described and described and described and described and described and described and described and described and described and described and described and described and described and described and described and described and described and described and described and described and described and described and described and described and described and	Erma B. Kelly, Etal Elijah H. Topping, etal	_Agmt.	Apr. 1966	28.	.3:00.PI	329.	See Record Part: N2 SE4 Sec. 21-13-6.
	n n n	11		Mid America Securities Inc	350054 Ordetition Q.C.Deed	May 1966 June	1 1	10:30_A 8:30 AM	M709_ 330	Part: $N_{\overline{2}}^{\frac{1}{2}}$ Sec. 21-13-6.  Part $NE_{\overline{4}}^{\frac{1}{4}}$ Sec. 9, T13N, R6E, Town of Delton.
	11 11 11	10 0		Mid America Securities Inc	350114	1966			330	Part Lot 27, Plat of Lawer Dells Village in the NE4SE4_Sec. 9, T13N, R6E; Also Lot 26, Lower Dells
	n n n	19 I		Kenneth G. Wheeler, etux	• W.Deed 351089 W.Deed	June 1966		8:30 AM 8:30 A	331	Lots 1-2-3-4-5-6-7-8-9-13-14-15-16-17-18-& 19, Block 2, Third Add. to Hiawatha at the Dells L.Delte
	th th tt	11. 1	ar namaturah sa untaka dah salah salah salah salah salah salah salah salah salah salah salah salah salah salah	Kenneth W. Hanson, etal	351664 W.Deed	1966		8:30 AM	332	Lot 21, Lower Dells Village Subdivision, Lake  Delton, in NE4SE4 Sec. 9, T13N, R6E, Town Delton.
	19 19 19	th th		Ernest M. Wagner, etux	351792	1966		8:30 AM	_332	Lots 15 & 16 Lower Dells Village Subdivision
	11 11 11	11 11		Thomas J. Murray, etux	352291 Q.C.Deed	1966 Oct.	19	3:1,5 P	333 1137	Pt: Lot 28, Hiawatha Subdiv. at the Dells.
	tr tr tr	11	· .	_Uphoff's_Club_Rotunda,Inc		1967 -Feb	27_	1:30 P	335_ 1362_	Pt: SE4 SW4 Sec. 16, T13N R6E Village Lake Deltor.
	tt 11 11	It It		Harold B. Stowell, etux	354075 W.Deed 354360		21	2:00 P	4 <u>618</u>	SESW Sec. 16-13-6; for. Town Delton Now Vil.D.Delt
	nı n	11 1		Garland Whipp, etux	W.Deed 355370			9:00 A	336 M 191 337	the Bells, Town of Delton,
	11 11 11	<b>11</b> 11		Francis I. Fischer, etux	W.Deed 35853 W.Deed	June 1968		9:45 A	513	Pt: NW4 SE4 Sec. 21, T13N R6E  Lat 196, Hiawatha Subdivision, Lake Delton, Sauk Co., according to recorded plat.
_	11' 11 11'	11 11:		Edith Bromeland	359804	1968		8:30 AI	343	Outlots 3, 4, 5, Lake Delton Subdivision, Unit #4,
		11 11		Village of Lake Delton	Q.C.Deed 361805	1968	ii	1:15 P	346	Pt. Lot 27, NE SE Sec. 9, Tl3N, R6E, also Lot_
	п п п	11 11		Mid-America_Securities_Corp	W.Deed 361897	Sept.	13.12		3),6	26, 9-13-6, Lower Dells Village  Els Lot #18, Lower Dells Village Sub. Lake Delton in
	11 11 11 11- th 1t	tt 11	THE SECRET AND ADDRESS OF THE SECRET AND ADDRESS OF THE SECRET AND ADDRESS OF THE SECRET AND ADDRESS OF THE SECRET AND ADDRESS OF THE SECRET AND ADDRESS OF THE SECRET AND ADDRESS OF THE SECRET AND ADDRESS OF THE SECRET AND ADDRESS OF THE SECRET AND ADDRESS OF THE SECRET AND ADDRESS OF THE SECRET AND ADDRESS OF THE SECRET AND ADDRESS OF THE SECRET AND ADDRESS OF THE SECRET AND ADDRESS OF THE SECRET AND ADDRESS OF THE SECRET AND ADDRESS OF THE SECRET AND ADDRESS OF THE SECRET AND ADDRESS OF THE SECRET AND ADDRESS OF THE SECRET AND ADDRESS OF THE SECRET AND ADDRESS OF THE SECRET AND ADDRESS OF THE SECRET AND ADDRESS OF THE SECRET AND ADDRESS OF THE SECRET AND ADDRESS OF THE SECRET AND ADDRESS OF THE SECRET AND ADDRESS OF THE SECRET AND ADDRESS OF THE SECRET AND ADDRESS OF THE SECRET AND ADDRESS OF THE SECRET AND ADDRESS OF THE SECRET AND ADDRESS OF THE SECRET AND ADDRESS OF THE SECRET AND ADDRESS OF THE SECRET AND ADDRESS OF THE SECRET AND ADDRESS OF THE SECRET AND ADDRESS OF THE SECRET AND ADDRESS OF THE SECRET AND ADDRESS OF THE SECRET AND ADDRESS OF THE SECRET AND ADDRESS OF THE SECRET AND ADDRESS OF THE SECRET AND ADDRESS OF THE SECRET AND ADDRESS OF THE SECRET AND ADDRESS OF THE SECRET AND ADDRESS OF THE SECRET AND ADDRESS OF THE SECRET AND ADDRESS OF THE SECRET AND ADDRESS OF THE SECRET AND ADDRESS OF THE SECRET AND ADDRESS OF THE SECRET AND ADDRESS OF THE SECRET AND ADDRESS OF THE SECRET AND ADDRESS OF THE SECRET AND ADDRESS OF THE SECRET AND ADDRESS OF THE SECRET AND ADDRESS OF THE SECRET AND ADDRESS OF THE SECRET AND ADDRESS OF THE SECRET AND ADDRESS OF THE SECRET ADDRESS OF THE SECRET ADDRESS OF THE SECRET ADDRESS OF THE SECRET ADDRESS OF THE SECRET ADDRESS OF THE SECRET ADDRESS OF THE SECRET ADDRESS OF THE SECRET ADDRESS OF THE SECRET ADDRESS OF THE SECRET ADDRESS OF THE SECRET ADDRESS OF THE SECRET ADDRESS OF THE SECRET ADDRESS OF THE SECRET ADDRESS OF THE SECRET ADDRESS OF THE SECRET ADDRESS OF THE SECRET ADDRESS OF THE SECRET ADDRESS OF THE SECRET ADDRESS OF THE SECRET ADDRESS OF THE SECRET ADDRESS O	William_N. Hansen, etux	W.Deed 362157 W.Deed	1968 Oct.	2 2	8:30_AM 2:30 P	123 346 319	
	ii ii ii		- William Co. And provinces in the control of the control of the control of the control of the control of the control of the control of the control of the control of the control of the control of the control of the control of the control of the control of the control of the control of the control of the control of the control of the control of the control of the control of the control of the control of the control of the control of the control of the control of the control of the control of the control of the control of the control of the control of the control of the control of the control of the control of the control of the control of the control of the control of the control of the control of the control of the control of the control of the control of the control of the control of the control of the control of the control of the control of the control of the control of the control of the control of the control of the control of the control of the control of the control of the control of the control of the control of the control of the control of the control of the control of the control of the control of the control of the control of the control of the control of the control of the control of the control of the control of the control of the control of the control of the control of the control of the control of the control of the control of the control of the control of the control of the control of the control of the control of the control of the control of the control of the control of the control of the control of the control of the control of the control of the control of the control of the control of the control of the control of the control of the control of the control of the control of the control of the control of the control of the control of the control of the control of the control of the control of the control of the control of the control of the control of the control of the control of the control of the control of the control of the control of the control of the control of the control of the c	Mid-America Securities Con	362195	1968 Oct.	1 1	2:20 PI	346	Pt: NE SE Sec. 9, T13N R6E Town of Delton.
	tt tt ft	11 11		Roehm Ceramic Tile & Mosaid	362720 W.Deed	1968 Nov.	1	11:50 AI	347 1138	Lots 9,10,11 & 12, inc. warehouse, Lower Dells
	tt tt	tt tt		Village of Lake Delton	364439 W.Deed	1969 Mar.	27_1	L1:45 AI	- 349 1 279	Pt:NW: SE4 & SW: NE Sec. 21, T13N R6E, and in Outlot 1 Lake Delton UnitNo.4 all Vil. of Lake Deltor
	11 . 11 11	tt · tt		Consolidated Boat Company	364561_ Land Contrac <b>365401</b>	1969 t_Apr		_3:00 PI	349 1 391 350	Pt: SE4 SE4 Sec. 21, & NE4 NE4 Sec. 28, T13N R6E
	tt tt n	tt- ttr	And registerations in space all and corp. As a command of these three spaces are a space of the space of the space of the space of the space of the space of the space of the space of the space of the space of the space of the space of the space of the space of the space of the space of the space of the space of the space of the space of the space of the space of the space of the space of the space of the space of the space of the space of the space of the space of the space of the space of the space of the space of the space of the space of the space of the space of the space of the space of the space of the space of the space of the space of the space of the space of the space of the space of the space of the space of the space of the space of the space of the space of the space of the space of the space of the space of the space of the space of the space of the space of the space of the space of the space of the space of the space of the space of the space of the space of the space of the space of the space of the space of the space of the space of the space of the space of the space of the space of the space of the space of the space of the space of the space of the space of the space of the space of the space of the space of the space of the space of the space of the space of the space of the space of the space of the space of the space of the space of the space of the space of the space of the space of the space of the space of the space of the space of the space of the space of the space of the space of the space of the space of the space of the space of the space of the space of the space of the space of the space of the space of the space of the space of the space of the space of the space of the space of the space of the space of the space of the space of the space of the space of the space of the space of the space of the space of the space of the space of the space of the space of the space of the space of the space of the space of the space of the space of the space of the space of the space of the	Emil Lukes, etux	W.Deed	1969 May 1969	29_1	LO:50 A1	376	Lots 36, 37, Unit No. 2, Lake Delton Subdivision.
	11 11 11	11 11		Duck Trails, Inc.	W.Deed 367606	Aug. 1969	6	8:30 AN	351 593 351	Pt: Gov.Frac.Lot 3 Sec. 15,T13N R6E,
	11 11 11	tt 11		William N. Hansen, etux		Oct. 1970	28	.8:30.AI	359	Lot 17_Lower_Dells_Village_Sub.
	11 11 11 11 13 13 13 13 13 13 13 13 13 1	jr tt		Glennister 'an Zile, etux	W.Deed370554	Apr. 1970	1 1	3:30 -F	М340 35	Pt: NE% SW%Sec. 21, T13N_R6E Village of Lake Deltor
	_LAKE_DELTON_DEVELOP			Village_of_Lake_Delton	WDeed	1970		.8:30. AM	II	1 Pt: NW4 SE4 Sec. 21, T13N, R6E, Village of Lake / Pt: NW4 SE4 Sec. 21, 13N R6E Village of Lake Deltor
	LAKE DELTON DEVELOPM LAKE DELTON DEVELOPM		usuvassas irin miniminin tinas tilli tillikkinna vass, vassas ole asuvas samminas viitelin yn e	Shanks! Restaurants, Inc. Resorts Unlimited, Inc.	W.Deed 3731,72 Q.C.Deed	1971		_9:50 Al	360	See Volume 172 of Deeds Page All, for restrictions.
	LAKE DELTON DEVELOPME			Kenneth W. Hanson, etal	374161	1971		2:45 Pi	360	1980 )
	LAKE DELTON DEVELOPME	' '	***************************************	Wilbert Quade	W.Deed 377174 Q.C. Deed	197	1	1:35 PI	364	Pt: SE SW Sec. 16, Tl3N, R6E, Village of Lake Deltor
·	IAKE DELTON DEVELOPI				377588 Q.C. Deed	1971 Sept.		3:45 P	364 1 379	Pt: NW4NW4 Sec. 22, Tl3N, R6E, Village of Lake Del
	LAKE DELTON DEVELOP	ENT COMPANY	AND APPEALS FROM MALE IN THE SAME SAME SAME SAME SAME SAME SAME SAM	Duck Trails, Inc.	378215 Satn.			3:10 P	264 1 45	Volume 252 of Mortgages on page 690.
	IAKE DELTON DEVELOP	ENT COMPANY		John W. McBoyle, etux	381712 Q.C.Deed		5	11:50 A	94 94	See Warranty Deed in Vol. 172 of Deeds Page 414.
	LAKE DELTON DEVELOP	ENT COMPANY		Florence Brenson	384803 W. Deed 390168	1972 Oct.	16	4:00 P	4 626 376	Pt:_NWaSE Sec. 21, T13N, R6E, Village of Lake Delto Easement Lot 14 Unit No. 2. Lake Delton Sub. in
	LAKE DELTON DEVELOPM	ENT COMPANY	and the second extension of the grade and the second second of	Lake_Delton Development Co		_Jul3	24	10:05 A	М. 697.	$SE_{4}^{1}SW_{4}^{1}$ & $SW_{4}^{1}SE_{4}^{1}$ Sec. 15, T13N, R6E
	LAKE DELTON DEVELOPM	- ^	where we have the substitution as a substitution as the substitution and the substitution are substitutions as the substitution as the substitution as the substitution as the substitution as the substitution as the substitution as the substitution as the substitution as the substitution as the substitution as the substitution as the substitution as the substitution as the substitution as the substitution as the substitution as the substitution as the substitution as the substitution as the substitution as the substitution as the substitution as the substitution as the substitution as the substitution as the substitution as the substitution as the substitution as the substitution as the substitution as the substitution as the substitution as the substitution as the substitution as the substitution as the substitution as the substitution as the substitution as the substitution as the substitution as the substitution as the substitution as the substitution as the substitution as the substitution as the substitution as the substitution as the substitution as the substitution as the substitution as the substitution as the substitution as the substitution as the substitution as the substitution as the substitution as the substitution as the substitution as the substitution as the substitution as the substitution as the substitution as the substitution as the substitution as the substitution as the substitution as the substitution as the substitution as the substitution as the substitution as the substitution as the substitution as the substitution as the substitution as the substitution as the substitution as the substitution as the substitution as the substitution as the substitution as the substitution as the substitution as the substitution as the substitution as the substitution as the substitution as the substitution as the substitution as the substitution as the substitution as the substitution as the substitution as the substitution as the substitution as the substitution as the substitution as the substituti	Dean V. Kelly, etux	<b>W.Deed</b> 400596	17772	ו וי	1:45 PI	11 30	( 1)
	LAKE DELTON DEVELOPM	17 May Ann Louis and Service of August Service of Service of Service of Service of Service of Service of Service of Service of Service of Service of Service of Service of Service of Service of Service of Service of Service of Service of Service of Service of Service of Service of Service of Service of Service of Service of Service of Service of Service of Service of Service of Service of Service of Service of Service of Service of Service of Service of Service of Service of Service of Service of Service of Service of Service of Service of Service of Service of Service of Service of Service of Service of Service of Service of Service of Service of Service of Service of Service of Service of Service of Service of Service of Service of Service of Service of Service of Service of Service of Service of Service of Service of Service of Service of Service of Service of Service of Service of Service of Service of Service of Service of Service of Service of Service of Service of Service of Service of Service of Service of Service of Service of Service of Service of Service of Service of Service of Service of Service of Service of Service of Service of Service of Service of Service of Service of Service of Service of Service of Service of Service of Service of Service of Service of Service of Service of Service of Service of Service of Service of Service of Service of Service of Service of Service of Service of Service of Service of Service of Service of Service of Service of Service of Service of Service of Service of Service of Service of Service of Service of Service of Service of Service of Service of Service of Service of Service of Service of Service of Service of Service of Service of Service of Service of Service of Service of Service of Service of Service of Service of Service of Service of Service of Service of Service of Service of Service of Service of Service of Service of Service of Service of Service of Service of Service of Service of Service of Service of Service of Service of Service of Service of Servi	tal	Nied Enterprises, Ltd.	Q.C.Deed 400918	197	\$ i	2:31	388	Pt: Gov. Lot 2 Sec. 15, T13N, R6E, Tn. Delton.
	LAKE DELTON DEVELOP			Frank David Lombardo, eta	411225	1976			10	Vil. Lake Delton  Vil. Lake Delton  Physical Sec. 21 & MELNEL Sec. 28 TION PARK
AMERICAN COMMISSION CONTRACTOR OF AMERICAN CONTRACTOR OF AMERICAN CONTRACTOR CONTRACTOR CONTRACTOR CONTRACTOR CONTRACTOR CONTRACTOR CONTRACTOR CONTRACTOR CONTRACTOR CONTRACTOR CONTRACTOR CONTRACTOR CONTRACTOR CONTRACTOR CONTRACTOR CONTRACTOR CONTRACTOR CONTRACTOR CONTRACTOR CONTRACTOR CONTRACTOR CONTRACTOR CONTRACTOR CONTRACTOR CONTRACTOR CONTRACTOR CONTRACTOR CONTRACTOR CONTRACTOR CONTRACTOR CONTRACTOR CONTRACTOR CONTRACTOR CONTRACTOR CONTRACTOR CONTRACTOR CONTRACTOR CONTRACTOR CONTRACTOR CONTRACTOR CONTRACTOR CONTRACTOR CONTRACTOR CONTRACTOR CONTRACTOR CONTRACTOR CONTRACTOR CONTRACTOR CONTRACTOR CONTRACTOR CONTRACTOR CONTRACTOR CONTRACTOR CONTRACTOR CONTRACTOR CONTRACTOR CONTRACTOR CONTRACTOR CONTRACTOR CONTRACTOR CONTRACTOR CONTRACTOR CONTRACTOR CONTRACTOR CONTRACTOR CONTRACTOR CONTRACTOR CONTRACTOR CONTRACTOR CONTRACTOR CONTRACTOR CONTRACTOR CONTRACTOR CONTRACTOR CONTRACTOR CONTRACTOR CONTRACTOR CONTRACTOR CONTRACTOR CONTRACTOR CONTRACTOR CONTRACTOR CONTRACTOR CONTRACTOR CONTRACTOR CONTRACTOR CONTRACTOR CONTRACTOR CONTRACTOR CONTRACTOR CONTRACTOR CONTRACTOR CONTRACTOR CONTRACTOR CONTRACTOR CONTRACTOR CONTRACTOR CONTRACTOR CONTRACTOR CONTRACTOR CONTRACTOR CONTRACTOR CONTRACTOR CONTRACTOR CONTRACTOR CONTRACTOR CONTRACTOR CONTRACTOR CONTRACTOR CONTRACTOR CONTRACTOR CONTRACTOR CONTRACTOR CONTRACTOR CONTRACTOR CONTRACTOR CONTRACTOR CONTRACTOR CONTRACTOR CONTRACTOR CONTRACTOR CONTRACTOR CONTRACTOR CONTRACTOR CONTRACTOR CONTRACTOR CONTRACTOR CONTRACTOR CONTRACTOR CONTRACTOR CONTRACTOR CONTRACTOR CONTRACTOR CONTRACTOR CONTRACTOR CONTRACTOR CONTRACTOR CONTRACTOR CONTRACTOR CONTRACTOR CONTRACTOR CONTRACTOR CONTRACTOR CONTRACTOR CONTRACTOR CONTRACTOR CONTRACTOR CONTRACTOR CONTRACTOR CONTRACTOR CONTRACTOR CONTRACTOR CONTRACTOR CONTRACTOR CONTRACTOR CONTRACTOR CONTRACTOR CONTRACTOR CONTRACTOR CONTRACTOR CONTRACTOR CONTRACTOR CONTRACTOR CONTRACTOR CONTRACTOR CONTRACTOR CONTRACTOR CONTRACTOR CONTRACTOR CONTRACTOR CONTRACTOR CONTRACTOR CONTRACTOR CONTRACTOR CONTRACTOR CONTRACTOR CONTRACTOR CONTRACTOR CONTRACTOR CONTRACTOR	LAKE DELTON DEVELOP	d dominant ramato		Consolidated Boat Company Lake Delton	427742	1978	3	2:28	134	11
	LAKE DELTON DEVELOP			Development Company Francis I. Fischer	Resolution 427743 W.Deed		13	11:40 11:40 A	AM 681 M 684	
	LAKE DELITON DEVELOP			Marie B. Davis, etal	428993 Satn.	1979 Jan	9	2:30 PM	136 810	Volume 192 of Mortgages on page 27.
	LAKE DELITON DEVELOP			The Village of Lake Delto	430745	1979		11:55 A	139	Pt: SE <sup>1</sup> / <sub>4</sub> SW <sup>1</sup> / <sub>4</sub> Sec.16-13-6.
	LAKE DELTON DEVELOPM			Chalet Associates	432023 W.Deed	1979 June	5	_8:30 A	141 [563	Pt. $SE_{u}^{1}NW_{u}^{1}$ , Sec. 21-13-6 Vill. Lake Delton.
	LAKE DELTON DEVELOPM	ENT_COMPANY		Ralph M. Hines Family Trus	434632 t Q.C.Deed	1979 Sep.		2:27_PM	145 796	Pt. $SW_{4}^{1}NW_{4}^{\frac{1}{4}}$ ; Pt. $NE_{4}^{1}SW_{4}^{\frac{1}{4}}$ & Gov't lot 2; Pt. $NW_{4}^{1}SW_{4}^{\frac{1}{4}}$ , Sec. 15, T13N, R6E. Pt. $SW_{4}^{1}SE_{4}^{\frac{1}{4}}$ , Sec. 16-13-6 etc.
	A STATE OF THE STATE OF THE STATE OF THE STATE OF THE STATE OF THE STATE OF THE STATE OF THE STATE OF THE STATE OF THE STATE OF THE STATE OF THE STATE OF THE STATE OF THE STATE OF THE STATE OF THE STATE OF THE STATE OF THE STATE OF THE STATE OF THE STATE OF THE STATE OF THE STATE OF THE STATE OF THE STATE OF THE STATE OF THE STATE OF THE STATE OF THE STATE OF THE STATE OF THE STATE OF THE STATE OF THE STATE OF THE STATE OF THE STATE OF THE STATE OF THE STATE OF THE STATE OF THE STATE OF THE STATE OF THE STATE OF THE STATE OF THE STATE OF THE STATE OF THE STATE OF THE STATE OF THE STATE OF THE STATE OF THE STATE OF THE STATE OF THE STATE OF THE STATE OF THE STATE OF THE STATE OF THE STATE OF THE STATE OF THE STATE OF THE STATE OF THE STATE OF THE STATE OF THE STATE OF THE STATE OF THE STATE OF THE STATE OF THE STATE OF THE STATE OF THE STATE OF THE STATE OF THE STATE OF THE STATE OF THE STATE OF THE STATE OF THE STATE OF THE STATE OF THE STATE OF THE STATE OF THE STATE OF THE STATE OF THE STATE OF THE STATE OF THE STATE OF THE STATE OF THE STATE OF THE STATE OF THE STATE OF THE STATE OF THE STATE OF THE STATE OF THE STATE OF THE STATE OF THE STATE OF THE STATE OF THE STATE OF THE STATE OF THE STATE OF THE STATE OF THE STATE OF THE STATE OF THE STATE OF THE STATE OF THE STATE OF THE STATE OF THE STATE OF THE STATE OF THE STATE OF THE STATE OF THE STATE OF THE STATE OF THE STATE OF THE STATE OF THE STATE OF THE STATE OF THE STATE OF THE STATE OF THE STATE OF THE STATE OF THE STATE OF THE STATE OF THE STATE OF THE STATE OF THE STATE OF THE STATE OF THE STATE OF THE STATE OF THE STATE OF THE STATE OF THE STATE OF THE STATE OF THE STATE OF THE STATE OF THE STATE OF THE STATE OF THE STATE OF THE STATE OF THE STATE OF THE STATE OF THE STATE OF THE STATE OF THE STATE OF THE STATE OF THE STATE OF THE STATE OF THE STATE OF THE STATE OF THE STATE OF THE STATE OF THE STATE OF THE STATE OF THE STATE OF THE STATE OF THE STATE OF THE STATE OF THE STATE OF THE STATE OF THE STA			,		J	1	1		11 47

1 5 M

	FAULTLESS REC	ORD INDEX			RONT OF THIS SECTION.		<del></del>					H. C. WILLER CO., WILWAURRE Y-86984
			GRANTOR		CDANTET	1. NO. OF INSTRUMENT	DATE	E OF R	ECEPTION	$oldsymbol{\perp}$	1. BOOK	DESCRIPTION OF LANDS
	SURN	IAME	GIVEN NAMES A TO K	GIVEN NAMES L TO Z	GRANTEE	2. KIND OF INSTRUMENT	MONTH	DAY	HOUR OF	DA	2. PAGE	DESCRIPTION OF LANDS
						348313	1966			1	327	Lot 18 in Goldfinch Add to Lake Redstone
go annount a minimizari. Antonio antonio antonio antonio antonio antonio	LAKE RE	DSTONE_DEV	ELOPMENT CORP.		Stephen J. Phillips-etux	W.Deed. 348314	Jan. 1966	1.14	3 <b>#</b> 001	- ME	379 32 <b>7</b>	Subdivision.  Lot 13 Bobwhite Add. to Lake Redstone
	tt .	lt .	it 11		Frank M. Zweig, etux	W.Deed ·	Jan.		3:00 1	# ~	380	Subdivision.
	11:11	11	19 19		etux Richard H. Stevenson	348315 W.Deed.	1966	1 1	3:00		327 381	Lot 43 in Goldfinch Add. to Lake Redstone Subdivision.
	Commission on an approximate retrieve approximate to the second		1) 1)		Robert E. Finley	348316	1966		.   '	` ∥_	327	Lot 53 in Canary Add. to Lake Redstone
	11	14		-7	Robert E. Fiftey	W.Deed · 348317	Jan 1966	14	3:00 I	PM _	_382 327	Subdivision. ETC.  Lot 51, Canary Add. to Lake Redstone Subdivision.
	11	19	TR . IF		Sigmund J. Grinko etux	W.Deed ·	Jan.	14	3:00 1	PM '	383	(Subject to an easement)
	n·	n ·	11 11		Ted Symon, etux	348318	1966		3:00_1		_327  _38h	Lot 8 in Goldfinch Add. to Lake Redstone Subdivision.
			11 11 11		John H. Conway, etux	3),837.9	1966	1 1	i	- 11	327	Lots 72 & 73 in Eagle Add. to Lake Redstone Sub.
	<u>"</u>	it .	11			W.Deed: 348320	Jan. 1966	1-14	3:00	PMI:	327	Also Part: Lot 21, etc. Lot 3, in Bluebird Add. to Lake Redstone
	th .	tt .	n . n	,	Max M. Sosnowski, etux	W.Deed . 348321			3:00 I	PM	·386	Subdivision.
,	n .	11:	te , te		Frederick L. Eggert, etu	W.Deed.	Jan.	14	3:00		327 387	Lot 93 in Goldfinch Add. to Lake Redstone Subdivision.
	it	11	t Ik	and the second second second second second second second second second second second second second second second second second second second second second second second second second second second second second second second second second second second second second second second second second second second second second second second second second second second second second second second second second second second second second second second second second second second second second second second second second second second second second second second second second second second second second second second second second second second second second second second second second second second second second second second second second second second second second second second second second second second second second second second second second second second second second second second second second second second second second second second second second second second second second second second second second second second second second second second second second second second second second second second second second second second second second second second second second second second second second second second second second second second second second second second second second second second second second second second second second second second second second second second second second second second second second second second second second second second second second second second second second second second second second second second second second second second second second second second second second second second second second second second second second second second second second second second second second second second second second second second second second second second second second second second second second second second second second second second second second second second second second second second second second second second second second second second second second second second s	Duane R. Webber, etux	348367	1966	20	8:30	ΔM	327	Lot 60, in Original Sub., according to Preliminary Plat of Sub. heretofore filed for Approval, etc
	•		-			L.Cont. 348416	1966				327	Lots 27 & 28 in Oriole Addition to Lake Redstone
	1t		. 11		John H. Peterson	W.Deed.			_3:00 P	M	509	Subdivision. (Subject to easements)
	11 .	11	n , n		Henry W. Moll etux	348571 LCont:	1966 _Feb•	1_7_1	.3:30.P	м  -	_327 _65 <b>3</b> 	Lot 40 Eagle subdivision according to PreliminaryPlat_of_subdivin_town_of_LaValle,_County_of_Sauk_
	Th:	19	n · It		Meta Vimpeny	348607 W.Deed	1966		1:30 P	1	327 692	Lot 43 Oriole Add. to Lake Redstone Sub.
						348608	1966				327	
	. n	**	IR II	***************************************	Robert G. Prisching, etux		Feb.	10	1:30 P	M	693 327	Lot 20 Goldfinch Add. to Lake Redstone Sub.
,	11	11	19 11		Robert E. Machovec, etux	348609 W.Deed	Feb.	10	1:30 P	М	327 694 327	Lot 47 Eagle Add. to Lake Redstone Sub.
	13	11	11 11		Ingebret Egeland, etux	348610 W.Deed	1966 Feb.	10	1:30 P	M-		Lot 10 Raven Add. to Lake Redstone Sub.
	11	th	19 19		Lenore G. Riggs	348611	1966				327	
		•				_W.Deed _348612	Feb. 1966		_1:30_P	M   _	_696 _327	_Lot_55_Eagle_Addto_Lake_Redstone_Sub
	<b>"</b>		11 11		Ronald Dyson, etux	W.Deed.	Feb.	10	1:30 P	M	697_	Lot 35 in Cardinal Add. to Lake Redstone Sub.
	n.	tt	12 12		Ivan H. Theige	3 <u>1</u> 86 <b>13</b>	1966 Feb.	10	1;30 P	м	_327 698	Lot 70 Cardinal Add. to Lake Redstone Sub., ETC.
	lt .	12	th th		Joseph M. Grolimund, etux	348614 W.Deed	1966		1:30 P		327 700	Pt: $SW_{4}^{1}NW_{4}^{1}$ , $NW_{4}^{1}$ $SW_{4}^{1}$ , Sec. 24, T13N, R3E, LaValle.
^	•					348615	1966				700 327 701	
	lt .	11	19 13		Roman Ziemek, etux	W.Deed 348616	Feb.		1:30 P	M   -	701 327	Lot 11 Bobwhite Add. to Lake Redstone Sub.
	11	tt .	tk		Walter H. Frieder Sretu	x W.Deed	Feb.	10	1:30 P	м	702	Lot 14 Bluebird Add. to Lake Redstone Sub.
	19	tt .	19 11		Robert DeBeir, etux	348692 W.Deed	1966 Feb.		1:00 P	<b>ч</b>	328 6և	Lot 9, Goldfinch Add, Lake Redstone Sub.
	III ,	th	19 15		Robert C. DeBeir, etux	348693	1966				328	
					1.00010 04 2020214 0002	W.Deed 348792	1966		1:00 PA		65 328	Lot 13, Oriole Add. to Lake Redstone Sub.  Part of the SW4 NW4, Sec. 24, SE4-NE4 Sec. 23,
	11	11	11 11		Mitchell M. Tuttle, etux	W. Deed	Feb	25	9:25 A	и	_187	TI3N, R3E, Town of LaValle, Sauk Co. Wis. etc.
	ta .	19	n th		P. R. Schweke	348899 W.Deed	1966 Mar.	7	.8:30 AI	M ∦	328 305	Lot 9, Raven Addition to Lake Redstone
	11	tt	p h		R. G. Schweke	348900	1966			1	_328	
	11	11				<b>W.Deed</b> 348907	Mar. 1966	1 1	8:30 A1		<b>306</b>	Lot 8, Raven Addition to Lake Redstone  Lot 78 in Eagle Addition to Lake Redstone Sub.
		II	11 11		Rose E. Mancuso	W.Deed 349002	Mar.		1:05 P	M 🏻	311	according to the Plat thereof, etc.  Lot 7, Bobwhite Addition to Lake Redstone
,	, t)	th.	12 13		James G. Woodier, etux	W.Deed	1966 Mar.	15	10:00	AM	_328 _122	Subdivision.
	19	11:	19 19		Cecil E. White, etux	349331	1966	1 1			328	Lot 70, Eagle Addition to Lake Redstone Subdivision Part: Lot 21, Eagle Add to Lake Redstone.
					·	W.Deed 349452	Apr. 1966				707 329	
	<b>tt</b>	19 1	ļh .	· · · · · · · · · · · · · · · · · · ·	Gerald S. Hanold, etux	W.Deed	Apr.	18	.8:30 A	11	107	Part: NE <sup>1</sup> / <sub>4</sub> NW <sup>1</sup> / <sub>4</sub> Sec. 12, T13N, R3E, Town LaValle.
	19	11 12	It		Co. Reedsburg Lumber & Supply	349484 W.Deed		20	8:30 A	M	329 152	Lot 7, in Cardinal Addition to Lake Redstone,
	11	11 11	. 11	۲,'	Robert M. Davis, etux	34957.7	1966			-	329	Lot 17, in Raven Addition to Lake Redstone,
		11 11	n n	A SECTION OF THE PROPERTY OF THE PROPERTY OF THE PROPERTY OF THE PROPERTY OF THE PROPERTY OF THE PROPERTY OF THE PROPERTY OF THE PROPERTY OF THE PROPERTY OF THE PROPERTY OF THE PROPERTY OF THE PROPERTY OF THE PROPERTY OF THE PROPERTY OF THE PROPERTY OF THE PROPERTY OF THE PROPERTY OF THE PROPERTY OF THE PROPERTY OF THE PROPERTY OF THE PROPERTY OF THE PROPERTY OF THE PROPERTY OF THE PROPERTY OF THE PROPERTY OF THE PROPERTY OF THE PROPERTY OF THE PROPERTY OF THE PROPERTY OF THE PROPERTY OF THE PROPERTY OF THE PROPERTY OF THE PROPERTY OF THE PROPERTY OF THE PROPERTY OF THE PROPERTY OF THE PROPERTY OF THE PROPERTY OF THE PROPERTY OF THE PROPERTY OF THE PROPERTY OF THE PROPERTY OF THE PROPERTY OF THE PROPERTY OF THE PROPERTY OF THE PROPERTY OF THE PROPERTY OF THE PROPERTY OF THE PROPERTY OF THE PROPERTY OF THE PROPERTY OF THE PROPERTY OF THE PROPERTY OF THE PROPERTY OF THE PROPERTY OF THE PROPERTY OF THE PROPERTY OF THE PROPERTY OF THE PROPERTY OF THE PROPERTY OF THE PROPERTY OF THE PROPERTY OF THE PROPERTY OF THE PROPERTY OF THE PROPERTY OF THE PROPERTY OF THE PROPERTY OF THE PROPERTY OF THE PROPERTY OF THE PROPERTY OF THE PROPERTY OF THE PROPERTY OF THE PROPERTY OF THE PROPERTY OF THE PROPERTY OF THE PROPERTY OF THE PROPERTY OF THE PROPERTY OF THE PROPERTY OF THE PROPERTY OF THE PROPERTY OF THE PROPERTY OF THE PROPERTY OF THE PROPERTY OF THE PROPERTY OF THE PROPERTY OF THE PROPERTY OF THE PROPERTY OF THE PROPERTY OF THE PROPERTY OF THE PROPERTY OF THE PROPERTY OF THE PROPERTY OF THE PROPERTY OF THE PROPERTY OF THE PROPERTY OF THE PROPERTY OF THE PROPERTY OF THE PROPERTY OF THE PROPERTY OF THE PROPERTY OF THE PROPERTY OF THE PROPERTY OF THE PROPERTY OF THE PROPERTY OF THE PROPERTY OF THE PROPERTY OF THE PROPERTY OF THE PROPERTY OF THE PROPERTY OF THE PROPERTY OF THE PROPERTY OF THE PROPERTY OF THE PROPERTY OF THE PROPERTY OF THE PROPERTY OF THE PROPERTY OF THE PROPERTY OF THE PROPERTY OF THE PROPERTY OF THE PROPERTY OF THE PROPERTY OF THE PROPERTY OF THE PROPERTY OF THE PROPERTY OF THE PROPERTY OF THE PROPERTY OF T	Reedsburg Supply Company	W.Deed 349591	Apr. 1966	1	2:00 F		234 329	according to the plat thereof.  Lots 32, 33, 34, & 42, Original Sub-Division, Lake
				The second second second second second second second second second second second second second second second second second second second second second second second second second second second second second second second second second second second second second second second second second second second second second second second second second second second second second second second second second second second second second second second second second second second second second second second second second second second second second second second second second second second second second second second second second second second second second second second second second second second second second second second second second second second second second second second second second second second second second second second second second second second second second second second second second second second second second second second second second second second second second second second second second second second second second second second second second second second second second second second second second second second second second second second second second second second second second second second second second second second second second second second second second second second second second second second second second second second second second second second second second second second second second second second second second second second second second second second second second second second second second second second second second second second second second second second second second second second second second second second second second second second second second second second second second second second second second second second second second second second second second second second second second second second second second second second second second second second second second second second second second second second second second second second second second second second secon	Reedsburg Lumber & Supply	W.Deed 349592	Apr. 1966		8:30 A	M	253 329	Redstone Dev. CorpAlso Lot 19 Oriole Sub. Lake Re Lot 23 in Oriole Addition to Lake Redstone.
	1)	11 11	11:		Co.	W.Deed	Apr.	27	8:30 A	- 11		
	. 11	,, ,,	tt		Robert Zietlow, etux	349638 W.Deed	1966		8:30_AI	<sub>4</sub> ∦-	329 302	Lot 53 in Original Addition to Lake Redstone
	• · · · · · · · · · · · · · · · · · · ·	And a company of the company of the company of the company of the company of the company of the company of the company of the company of the company of the company of the company of the company of the company of the company of the company of the company of the company of the company of the company of the company of the company of the company of the company of the company of the company of the company of the company of the company of the company of the company of the company of the company of the company of the company of the company of the company of the company of the company of the company of the company of the company of the company of the company of the company of the company of the company of the company of the company of the company of the company of the company of the company of the company of the company of the company of the company of the company of the company of the company of the company of the company of the company of the company of the company of the company of the company of the company of the company of the company of the company of the company of the company of the company of the company of the company of the company of the company of the company of the company of the company of the company of the company of the company of the company of the company of the company of the company of the company of the company of the company of the company of the company of the company of the company of the company of the company of the company of the company of the company of the company of the company of the company of the company of the company of the company of the company of the company of the company of the company of the company of the company of the company of the company of the company of the company of the company of the company of the company of the company of the company of the company of the company of the company of the company of the company of the company of the company of the company of the company of the company of the company of the company of the company of the company of the company of the	, anaestrakoren - 4 dek aktor aktorik dan iski suranganan i	tine employmentation of the later to the section and a section and		349920	1966				.329	Pt: SE4 NW4 NE4 NW4 Sec. 12, Tl3N, R3E.
			<u> </u>		Allie Pezall, etux	W.Deed 350035 W.Deed	May 1966	18.	8:30_AM	1.   :	584 <b>329</b>	Lot 44 Canary Add to Lake Redstone Subdivision.
	11		#	dan manakan mengahan kepada pada dan selah di pencapat mengahan pada pada pada pada pada pada pada pa	Nellie Douglas		May 1966		1:30 P	M.	692 329	
	ti .	th t	11		Russell W. Douglas, etux	350036 W.Deed		26	1:30 P	M.	693	Lots 36, 45, 54, 55, Canary Add. Lake Redstone; Lots 33 & 34, Magpie Add. to Lake Redstone.
The state of the state of the state of the state of the state of the state of the state of the state of the state of the state of the state of the state of the state of the state of the state of the state of the state of the state of the state of the state of the state of the state of the state of the state of the state of the state of the state of the state of the state of the state of the state of the state of the state of the state of the state of the state of the state of the state of the state of the state of the state of the state of the state of the state of the state of the state of the state of the state of the state of the state of the state of the state of the state of the state of the state of the state of the state of the state of the state of the state of the state of the state of the state of the state of the state of the state of the state of the state of the state of the state of the state of the state of the state of the state of the state of the state of the state of the state of the state of the state of the state of the state of the state of the state of the state of the state of the state of the state of the state of the state of the state of the state of the state of the state of the state of the state of the state of the state of the state of the state of the state of the state of the state of the state of the state of the state of the state of the state of the state of the state of the state of the state of the state of the state of the state of the state of the state of the state of the state of the state of the state of the state of the state of the state of the state of the state of the state of the state of the state of the state of the state of the state of the state of the state of the state of the state of the state of the state of the state of the state of the state of the state of the state of the state of the state of the state of the state of the state of the state of the state of the state of the state of the state of the state of the state of the state of the state of the s	**************************************			PRINTED THE PROPERTY OF SELECT (AND ASSESSMENT ASSESSMENT ASSESSMENT ASSESSMENT ASSESSMENT ASSESSMENT ASSESSMENT ASSESSMENT ASSESSMENT ASSESSMENT ASSESSMENT ASSESSMENT ASSESSMENT ASSESSMENT ASSESSMENT ASSESSMENT ASSESSMENT ASSESSMENT ASSESSMENT ASSESSMENT ASSESSMENT ASSESSMENT ASSESSMENT ASSESSMENT ASSESSMENT ASSESSMENT ASSESSMENT ASSESSMENT ASSESSMENT ASSESSMENT ASSESSMENT ASSESSMENT ASSESSMENT ASSESSMENT ASSESSMENT ASSESSMENT ASSESSMENT ASSESSMENT ASSESSMENT ASSESSMENT ASSESSMENT ASSESSMENT ASSESSMENT ASSESSMENT ASSESSMENT ASSESSMENT ASSESSMENT ASSESSMENT ASSESSMENT ASSESSMENT ASSESSMENT ASSESSMENT ASSESSMENT ASSESSMENT ASSESSMENT ASSESSMENT ASSESSMENT ASSESSMENT ASSESSMENT ASSESSMENT ASSESSMENT ASSESSMENT ASSESSMENT ASSESSMENT ASSESSMENT ASSESSMENT ASSESSMENT ASSESSMENT ASSESSMENT ASSESSMENT ASSESSMENT ASSESSMENT ASSESSMENT ASSESSMENT ASSESSMENT ASSESSMENT ASSESSMENT ASSESSMENT ASSESSMENT ASSESSMENT ASSESSMENT ASSESSMENT ASSESSMENT ASSESSMENT ASSESSMENT ASSESSMENT ASSESSMENT ASSESSMENT ASSESSMENT ASSESSMENT ASSESSMENT ASSESSMENT ASSESSMENT ASSESSMENT ASSESSMENT ASSESSMENT ASSESSMENT ASSESSMENT ASSESSMENT ASSESSMENT ASSESSMENT ASSESSMENT ASSESSMENT ASSESSMENT ASSESSMENT ASSESSMENT ASSESSMENT ASSESSMENT ASSESSMENT ASSESSMENT ASSESSMENT ASSESSMENT ASSESSMENT ASSESSMENT ASSESSMENT ASSESSMENT ASSESSMENT ASSESSMENT ASSESSMENT ASSESSMENT ASSESSMENT ASSESSMENT ASSESSMENT ASSESSMENT ASSESSMENT ASSESSMENT ASSESSMENT ASSESSMENT ASSESSMENT ASSESSMENT ASSESSMENT ASSESSMENT ASSESSMENT ASSESSMENT ASSESSMENT ASSESSMENT ASSESSMENT ASSESSMENT ASSESSMENT ASSESSMENT ASSESSMENT ASSESSMENT ASSESSMENT ASSESSMENT ASSESSMENT ASSESSMENT ASSESSMENT ASSESSMENT ASSESSMENT ASSESSMENT ASSESSMENT ASSESSMENT ASSESSMENT ASSESSMENT ASSESSMENT ASSESSMENT ASSESSMENT ASSESSMENT ASSESSMENT ASSESSMENT ASSESSMENT ASSESSMENT ASSESSMENT ASSESSMENT ASSESSMENT ASSESSMENT ASSESSMENT ASSESSMENT ASSESSMENT ASSESSMENT ASSESSMENT ASSESSMENT ASSESSMENT ASSESSMENT ASSESSMENT ASSESSMENT ASSESSMENT ASSESSMENT ASSESSMENT ASSESSMENT ASSESSMENT ASSESSMENT ASSESSME	Tokoghama Dama?	350091	1966 Mars				330	
	••	. 11	11		Lakeshore Development Corp	_350092	1966		8:30 A	- #	330	Volume 322 of Deeds on page 548.
	11	11			Lakeshore Development Corp		May 1966		.8:30 A	М	3	Volume 322.of Deeds on page 559.
	11				Nellie Douglas	Q.C.Deed	May	31	10:50 A	M.	330 . 12	Pt: SE NW Sec.23, T13N, R3E, Town of La Valle.
		11 11	,,		Lakeshore Develorment Com	350093	1966	1 1			235	E <sup>1</sup> 2 SE <sup>1</sup> 4, Sec. 2, T13, R3É.
	11		<u> </u>		Lakeshore Development Corp	350 <b>1</b> 32			.8:30.A		257 330	
	•••	., 11			William Meyer	W.Deed 350198	June 1966		2:45 PM	1	_47 330	Lot 10, Lake Redstone Sub. (Original).
	tt	19 19	11		Paul G. Wegner, etux	W. Deed	June	6	4:35 P	M.	125	Lot 4, Bluebird Addition to Lake Redstone.
	1t	17 19	, tt		Lawrence R. Pratt, etux	350310 W.Deed	1966 June	14	9:30 A	M-	330 276	Lot 18, Cardinal Add to Lake Redstone Sub.
	n ·	19 11	11.			350369	1966	1			330	Lots 8, 9, and 10 in Cardinal Addition to Lake
					Robert E. Machovec, etux	W.Deed	o une	1-1	1:15	-M	324	Redstone_Subdivision.
							.i	. !		- "		

		LOCATE NAME BY RE	FERENCE TO KEYTAB	LE IN FRONT OF THIS SECTION.		GNANTON			
	FAULTLESS RECORD INDEX	GRANTOR			1. NO. OF INSTRUMENT	DATE OF RECEPTION	1. BOOK	H. C. MILLER CO., MILWAUKEE Y-88384	
	SURNAME	GIVEN NAMES A TO K	GIVEN NAMES L TO Z	GRANTEE	2. KIND OF INSTRUMENT	MONTH DAY HOUR OF D.	2. PAGE	DESCRIPTION OF LANDS	•
	LAKE REDSTONE DEVE	тормали сорр		Richard S. Williams etux	350370 W.Deed.	1966 June 17 1:15 .Pi	330 325	Lot 11_Cardinal_Add_to_Lake_Redstone_Sub	
	TARE REDSTONE DEVE	te - te		Harold W. Krey, etux	350371 W.Deed	1966   June 17   1:15   Pl	330	Lot 54, Lake Redstone Sub., (Original)	
<b> </b>	it it	n · n	· · · · · · · · · · · · · · · · · · ·	Frank A. Wilcox, etux	350372	1966	330		
	ii ti	11 . 11	· va ren 🕭 umanaman anna armanaman renaman an ar	Arthur C. Erickson, etux	W.Deed	June 17 1:15 PM	330	Lot 35 Lake Redstone Sub. (Original)	
		11 ,11		Duane R. Webber, etux	W.Deed . 350374	June 17 1:15 PM 1966	330	Lots 5 & 6, Cardinal Add. to Lake Redstone Sub.	
	· · · · · · · · · · · · · · · · · · ·	th , th			350375	June 17 1:15 P	330	Lot 60 Lke Redstone Sub. (original) Sub. Original.	
<del>  -  </del>	Th th	th th		Shelden M. Wengel, etux Henry W. Moll, etux	W.Deed350376	June 17 1:15 PM		Lot 9, In Bluebird and 58 & 59 In Lake Redstone	
	11 11	11 11			W.Deed _350377	June 17 1:15 PI	330	Lot 40, Eagle Add. to Lake Redstone Sub.	<b>)</b> –
	th in			Sara A. Sparks	W.Deed . 350378	June 17 1:15 PM 1966	330	Lot 4, Cardinal Add. to Lake Redstone Sub.	
	11 11	111		Phillip E. Gallagher, etu	350379	June 17 1:15 PM	330	Lot 3, Cardinal Add. to Lake Redstone Sub.	-
	11 11	n .		Gerhard Hansen, etux	350380	June 17 1:15 PM	330	Lot 39, Eagle Add. to Lake Redstone Sub.	
	1k 1k	11 11	•	Gilbert H. Burmester etux	W.Deed. 350381	June 17 1:15 PM	335 3390	Lot 41, Lake Redstone Sub. (original)	
	19 19	1k 18		Thomas D. Healy, etux	W.Deed 350382	June 17 1:15 PM	336	Lot 2, Cardinal Add. to Lake Redstone Sub.	
	18 , 18	11: 11:		Raymond L. Wagner, etux		June 17 1:15 PM	337	Lot 6, Eagle Add. to Lake Redstone Sub.	
<b>!</b>   -	th th	10		Wendell Henke, etux .		June 17 1:15 PM	338	Lot 7, Bluebird Add. to Lake Redstone Sub.	
	1P • 101	11 p 11 .		Stephen J. Kapitan, etux	W.Deed	June 17 1:15 PM	339	Lots 20, 21 & 22 Oriole Add. to Lake Redstone Sub	——————————————————————————————————————
	19 • 11	11 11 .		Cletis G. Williams, etal	350394 _Land_Cont. _350)81	June_20 1: 20 PM	3/13	Lot 28, Cardinal Subdiv. Prelim. Plat Town of LaValle.	<del></del>
<u>-  </u>	19 th	19 11		Raymond H. LeShane etal	L.Cont	June 24 3:15 PM	4 422	Lot 12, Goldfinch Subdivision, Town of LaValle	
	th th	11	Acceptable to the second second second second second second second second second second second second second second second second second second second second second second second second second second second second second second second second second second second second second second second second second second second second second second second second second second second second second second second second second second second second second second second second second second second second second second second second second second second second second second second second second second second second second second second second second second second second second second second second second second second second second second second second second second second second second second second second second second second second second second second second second second second second second second second second second second second second second second second second second second second second second second second second second second second second second second second second second second second second second second second second second second second second second second second second second second second second second second second second second second second second second second second second second second second second second second second second second second second second second second second second second second second second second second second second second second second second second second second second second second second second second second second second second second second second second second second second second second second second second second second second second second second second second second second second second second second second second second second second second second second second second second second second second second second second second second second second second second second second second second second second second second second second second second second second second secon	August A. Suemnicht, etux		July 1 8:30 AM		Lot 8, Eagle_Addition_to_Lake_Redstone.	
	. 11 . 11	11 ,11	, managantings and uses associate substitution for the confidential distributions of the confidential distributions and the confidential distributions are confidential distributions.	Rueben W. Heidrich, etux	W.Deed ·	July 7 8:15 R	M · 579	Lot 32, Kingfisher Addition to Lake Redstone.	
<u> </u>	11 11	11 , 11		Eldon C. Knodle, etux	350685 W.Deed.	1966 July 8 1:00 PM		Lot 21 Goldfinch Addition to Lake Redstone Sub.	
	n . n	11 . 11		Kenneth_JBrenner,_etux_	350686 W.Deed:	1966 July 8 1:00 PM		Lots 56 & 57 in Lake Redstone Sub. (Original)	
	n n	11 . 11		James T. Pawlisch, etux	350687 W.Deed	1966 _July_8_1:00 PM		Lot_39_in_Lake_Redstone_Sub(original)	
	11 . 11	11 . 11		Otto V. Pawlisch, etux	350688 W.Deed_:	1966 July 8 1:00 PM	_330 1_594	Lot_38_in_Lake_Redstone_Sub. (original)	
	H' 'H	11 ,11		Paul E. Pawlisch, etux	350689 W.Deed :	1966   July 8 1:00 Pi	330 595	Lot_37_in_bake_Redstone_Sub. (original)	,
	11 11	11 11		Carl O. Pawlisch, single	350690 W.Deed	1966 July 8 1:00 PM	330 4596	Lot 36 in Lake Redstone Sub. (original)	
	11 11	11 11		Ira D. White, etux	350691 W.Deed	1966 July 8 1:00 PM	330	Lot 13 in Cardinal Add. to Lake Redstone Sub.	
	11 11	11 . 11	and a second second second second second second second second second second second second second second second second second second second second second second second second second second second second second second second second second second second second second second second second second second second second second second second second second second second second second second second second second second second second second second second second second second second second second second second second second second second second second second second second second second second second second second second second second second second second second second second second second second second second second second second second second second second second second second second second second second second second second second second second second second second second second second second second second second second second second second second second second second second second second second second second second second second second second second second second second second second second second second second second second second second second second second second second second second second second second second second second second second second second second second second second second second second second second second second second second second second second second second second second second second second second second second second second second second second second second second second second second second second second second second second second second second second second second second second second second second second second second second second second second second second second second second second second second second second second second second second second second second second second second second second second second second second second second second second second second second second second second second second second second second second second second second second second second second second sec	Bernard H. Fearing, etux	350692 W.Deed	1966 July 8 1:00 PM	330	Lot 31 in Lake Redstone Sub. (Original).	
	n n	11 11		Morris_CHansen,_etux	350693 _W.Deed	1966 July 8 1:00 PM	330	Lots 26,29,30 Oriole Add to Lake Redstone Sub./	
	11 11	11 11		Frank Femali, etux-	35069½ W•Deed	1966 July 8 1:00 PA	330	Sub.to _Lots_43 & 44 in Lake_Redstone_Sub.(original)Easement	
	11 , 11	11 11	on the American of the text of the second of the second of the second of the second of the second of the second of the second of the second of the second of the second of the second of the second of the second of the second of the second of the second of the second of the second of the second of the second of the second of the second of the second of the second of the second of the second of the second of the second of the second of the second of the second of the second of the second of the second of the second of the second of the second of the second of the second of the second of the second of the second of the second of the second of the second of the second of the second of the second of the second of the second of the second of the second of the second of the second of the second of the second of the second of the second of the second of the second of the second of the second of the second of the second of the second of the second of the second of the second of the second of the second of the second of the second of the second of the second of the second of the second of the second of the second of the second of the second of the second of the second of the second of the second of the second of the second of the second of the second of the second of the second of the second of the second of the second of the second of the second of the second of the second of the second of the second of the second of the second of the second of the second of the second of the second of the second of the second of the second of the second of the second of the second of the second of the second of the second of the second of the second of the second of the second of the second of the second of the second of the second of the second of the second of the second of the second of the second of the second of the second of the second of the second of the second of the second of the second of the second of the second of the second of the second of the second of the second of the second of the second of the second of the second of		_ 350695	1966	. 330		
	. " "			Robert Roloff, etux	W.Deed	1966	330	Lot 17 in Lake Redstone Sub. (original) Sub. to easement.	
	, u u	n n	ries - abbie e lauvigabien ann e, papables eath Amerika statiste e e	Richard L. Roloff, etux	W.Deed 350697	July 8 1:00 PM	330	Lots 18 & 19 in Lake Redstone Sub. (orig.) Sub. to easement	<b>J</b>
				Bernard R. Roloff, etux	W.Deed 350698	July 8 1:00 PM	330	Lot_16_in_LakeRedstone_Sub(Original)_Sub.to_easement.	
/	n n			Richard Scharf, etux	W.Deed 350699	_July81:00 PM	_330	Lot 14 in Eagle Add. to Lake Redstone Sub. subject to easement.	
	<u>"</u> "	11 tr	•	Donald Erdman, etux	W.Deed			Lot 12 Eagle Add. to Lake Redstone Sub. subject to easement.  Lot 13 in Eagle Add. to Lake Redstone Sub. subject to easement.	
	11 11	11 11		Roger E. Christianson, etux	350775	1966	330_		
	th th		THE PERSON OF THE PERSON OF THE PERSON OF THE PERSON OF THE PERSON OF THE PERSON OF THE PERSON OF THE PERSON OF THE PERSON OF THE PERSON OF THE PERSON OF THE PERSON OF THE PERSON OF THE PERSON OF THE PERSON OF THE PERSON OF THE PERSON OF THE PERSON OF THE PERSON OF THE PERSON OF THE PERSON OF THE PERSON OF THE PERSON OF THE PERSON OF THE PERSON OF THE PERSON OF THE PERSON OF THE PERSON OF THE PERSON OF THE PERSON OF THE PERSON OF THE PERSON OF THE PERSON OF THE PERSON OF THE PERSON OF THE PERSON OF THE PERSON OF THE PERSON OF THE PERSON OF THE PERSON OF THE PERSON OF THE PERSON OF THE PERSON OF THE PERSON OF THE PERSON OF THE PERSON OF THE PERSON OF THE PERSON OF THE PERSON OF THE PERSON OF THE PERSON OF THE PERSON OF THE PERSON OF THE PERSON OF THE PERSON OF THE PERSON OF THE PERSON OF THE PERSON OF THE PERSON OF THE PERSON OF THE PERSON OF THE PERSON OF THE PERSON OF THE PERSON OF THE PERSON OF THE PERSON OF THE PERSON OF THE PERSON OF THE PERSON OF THE PERSON OF THE PERSON OF THE PERSON OF THE PERSON OF THE PERSON OF THE PERSON OF THE PERSON OF THE PERSON OF THE PERSON OF THE PERSON OF THE PERSON OF THE PERSON OF THE PERSON OF THE PERSON OF THE PERSON OF THE PERSON OF THE PERSON OF THE PERSON OF THE PERSON OF THE PERSON OF THE PERSON OF THE PERSON OF THE PERSON OF THE PERSON OF THE PERSON OF THE PERSON OF THE PERSON OF THE PERSON OF THE PERSON OF THE PERSON OF THE PERSON OF THE PERSON OF THE PERSON OF THE PERSON OF THE PERSON OF THE PERSON OF THE PERSON OF THE PERSON OF THE PERSON OF THE PERSON OF THE PERSON OF THE PERSON OF THE PERSON OF THE PERSON OF THE PERSON OF THE PERSON OF THE PERSON OF THE PERSON OF THE PERSON OF THE PERSON OF THE PERSON OF THE PERSON OF THE PERSON OF THE PERSON OF THE PERSON OF THE PERSON OF THE PERSON OF THE PERSON OF THE PERSON OF THE PERSON OF THE PERSON OF THE PERSON OF THE PERSON OF THE PERSON OF THE PERSON OF THE PERSON OF THE PERSON OF THE PERSON OF THE PERSON OF THE PERSON OF THE PERSON OF THE PERSON OF THE PERSON OF THE PERSON OF THE PERSON OF THE PERSON OF THE PERSON OF TH	Carl H. Behnke, etux	350776	July 13 1:00 PM	330	Lot 13 in Kingfisher Addition to Lake Redstone.	
	19 11·	11 11		Harold C. Yost, etux	W.Deed 350777	July   13   1:00   PM	330	Lot 15, in Raven Addition to Lake Redstone	
	11 11	19		Donald H. Evensen, etux	W.Deed · 350778	July 13 1:00 PM	330	Lot 61 Canary Addition to Lake Redstone.	
	II tr	11	e destructive de la seconda comp. La sur de la comp de comp de destructive de la comp de la comp de la comp de la comp de la comp de la comp de la comp de la comp de la comp de la comp de la comp de la comp de la comp de la comp de la comp de la comp de la comp de la comp de la comp de la comp de la comp de la comp de la comp de la comp de la comp de la comp de la comp de la comp de la comp de la comp de la comp de la comp de la comp de la comp de la comp de la comp de la comp de la comp de la comp de la comp de la comp de la comp de la comp de la comp de la comp de la comp de la comp de la comp de la comp de la comp de la comp de la comp de la comp de la comp de la comp de la comp de la comp de la comp de la comp de la comp de la comp de la comp de la comp de la comp de la comp de la comp de la comp de la comp de la comp de la comp de la comp de la comp de la comp de la comp de la comp de la comp de la comp de la comp de la comp de la comp de la comp de la comp de la comp de la comp de la comp de la comp de la comp de la comp de la comp de la comp de la comp de la comp de la comp de la comp de la comp de la comp de la comp de la comp de la comp de la comp de la comp de la comp de la comp de la comp de la comp de la comp de la comp de la comp de la comp de la comp de la comp de la comp de la comp de la comp de la comp de la comp de la comp de la comp de la comp de la comp de la comp de la comp de la comp de la comp de la comp de la comp de la comp de la comp de la comp de la comp de la comp de la comp de la comp de la comp de la comp de la comp de la comp de la comp de la comp de la comp de la comp de la comp de la comp de la comp de la comp de la comp de la comp de la comp de la comp de la comp de la comp de la comp de la comp de la comp de la comp de la comp de la comp de la comp de la comp de la comp de la comp de la comp de la comp de la comp de la comp de la comp de la comp de la comp de la comp de la comp de la comp de la comp de la comp de la comp de la comp de la comp de la comp de la comp de la comp de	Harold W. Eads, etux	W.Deed. 350863	July 13 1:00 PM	686_ 331	Lot 10, Kingfisher Addition to Lake Redstone.	
	п // п	11 11		Donald C. Nygren, etux	W.Deed 350895	July 20 1:45 PM		Lot 10, Bluebird Addition to Lake Redstone.	
	11 11	11 11		Charles A. Minne, etux	. W.Deed	July 22 9:45 AM	59_ 331	Lot 41, Bluebird Addition to Lake Redstone Subdivision.	
	II II	11 11		Richard R. Siggeman, etux	W.Deed350897	July 22 _9:45 AM		Lot-48,-Cardinal Addition-to-Lake-Redstone-Subdivision.	
	tt 11	, 11 11	y - man againt hannannannannannan ann againgeala - man a s ann galaidh i dh' a	Ivan Theige	W•Deed 350898	July 22 9:45 AM	61331	Lot 62 in Cardinal Addition to Lake Redstone Subdivision Lot 71, Cardinal Add. to Lake Redstone Subdivision	
	н п	tt tt	* (	Gerhard Theige	W.Deed. 350899	July 22 9:45 AM	62_	Also 1/25 interest in Lots 26, 27, & Outlot B in Gardinal Add. etc.	Name of the Party of the Party of the Party of the Party of the Party of the Party of the Party of the Party of the Party of the Party of the Party of the Party of the Party of the Party of the Party of the Party of the Party of the Party of the Party of the Party of the Party of the Party of the Party of the Party of the Party of the Party of the Party of the Party of the Party of the Party of the Party of the Party of the Party of the Party of the Party of the Party of the Party of the Party of the Party of the Party of the Party of the Party of the Party of the Party of the Party of the Party of the Party of the Party of the Party of the Party of the Party of the Party of the Party of the Party of the Party of the Party of the Party of the Party of the Party of the Party of the Party of the Party of the Party of the Party of the Party of the Party of the Party of the Party of the Party of the Party of the Party of the Party of the Party of the Party of the Party of the Party of the Party of the Party of the Party of the Party of the Party of the Party of the Party of the Party of the Party of the Party of the Party of the Party of the Party of the Party of the Party of the Party of the Party of the Party of the Party of the Party of the Party of the Party of the Party of the Party of the Party of the Party of the Party of the Party of the Party of the Party of the Party of the Party of the Party of the Party of the Party of the Party of the Party of the Party of the Party of the Party of the Party of the Party of the Party of the Party of the Party of the Party of the Party of the Party of the Party of the Party of the Party of the Party of the Party of the Party of the Party of the Party of the Party of the Party of the Party of the Party of the Party of the Party of the Party of the Party of the Party of the Party of the Party of the Party of the Party of the Party of the Party of the Party of the Party of the Party of the Party of the Party of the Party of the Party of the Party of the Party of the Party
-	11 . 11	11 11		Murray H. Rogers, etux	W.Deed.	July 22 9:45 A	i	Lots 38 & 39 in Goldfinch 4dd to Lake Redstone Sudivision.	
	п п	11 11	and the last of the contract of the contract of the contract of the contract of the contract of the contract of the contract of the contract of the contract of the contract of the contract of the contract of the contract of the contract of the contract of the contract of the contract of the contract of the contract of the contract of the contract of the contract of the contract of the contract of the contract of the contract of the contract of the contract of the contract of the contract of the contract of the contract of the contract of the contract of the contract of the contract of the contract of the contract of the contract of the contract of the contract of the contract of the contract of the contract of the contract of the contract of the contract of the contract of the contract of the contract of the contract of the contract of the contract of the contract of the contract of the contract of the contract of the contract of the contract of the contract of the contract of the contract of the contract of the contract of the contract of the contract of the contract of the contract of the contract of the contract of the contract of the contract of the contract of the contract of the contract of the contract of the contract of the contract of the contract of the contract of the contract of the contract of the contract of the contract of the contract of the contract of the contract of the contract of the contract of the contract of the contract of the contract of the contract of the contract of the contract of the contract of the contract of the contract of the contract of the contract of the contract of the contract of the contract of the contract of the contract of the contract of the contract of the contract of the contract of the contract of the contract of the contract of the contract of the contract of the contract of the contract of the contract of the contract of the contract of the contract of the contract of the contract of the contract of the contract of the contract of the contract of the contract o	Nikola <sup>J</sup> . Kuzmicki, etux	350900 — W.Deed 350901	1966 July 22 9:45 AM 1966	331 165_ 331	Lot 8 in Kingfisher Addition to Lake Redstone Subdivision.	
-	H H ′	11 11		John J. Fecko	W.Deed	July 22 9:45 A		Lot_20_in_Raven_Addition_to_Lake_Redstone_Subdivision.	
					l	1 ! ! !	1	<u> </u>	

	-FAULTLESS RECORD INDEX							· · · · · · · · · · · · · · · · · · ·		HE GE MILLER COO MILWAUKEE -Y-88757
	G	RANTOR		CDANTEE	1. NO. OF INSTRUMENT	DATE O	F RECEPTI	ON	1. BOOK	DESCRIPTION OF LANDS
	SURNAME	GIVEN NAMES A TO K	GIVEN NAMES L TO Z	GRANTEE	2. KIND OF INSTRUMENT	MONTH D	HOUR	PART OF DAY	2. PAGE	DESCRIPTION OF LANDS
					350962	1966	-	1	. 331	Lot 73 in Cardinal Add. to Lake Redstone Subdivision
,	LAKE REDSTONE DEVELO	PMENT CORP.		Gerhard Theige .	W.Deed .	July 2	27 1:1	O PM	114	1/25 Int. In Lots 26 & 27 & Outlot B in Cardinal Add
	11 11 11	11		Gerhard Theige	350963 W.Deed	1966 July 2	27 1:1	O DM	_331 115	Lot 72 in Cardinal Add. to Lake Redstone Subdiv. 1/25 Int. in Lots 26 & 27 & Outlot B in Cardinal Add. etc.
	, .			dernaru merge	350964	1966	2/ 1.1		_331	the in bots 20 a 27 a ductor b in dardinal add. ede.
	• •	11	<u>.</u>	Ronald E. Murtaugh, etux	W.Deed		27 1:1	O PM	117	Lot 6 Bluebird Add. Lake Redstone Subdiv.
	11 11 11	11		Burton E. Erenz, etux	350965 W.Deed	1966 July 2	27 1:1	O PM	331 118	Lot 29 in Cardinal Add. to Lake Redstone Subdiv.
	11 11 11	11	•	-	350966	1966			331	
·		·		Edward A. Booz, etux:	W.Deed . 350967	July 2	27 1:1	O PM	331	Lot 36 in Cardinal Add. to Lake Redstone Subdiv.
graphic and section of the first of the first of the first of the first of the first of the first of the first of the first of the first of the first of the first of the first of the first of the first of the first of the first of the first of the first of the first of the first of the first of the first of the first of the first of the first of the first of the first of the first of the first of the first of the first of the first of the first of the first of the first of the first of the first of the first of the first of the first of the first of the first of the first of the first of the first of the first of the first of the first of the first of the first of the first of the first of the first of the first of the first of the first of the first of the first of the first of the first of the first of the first of the first of the first of the first of the first of the first of the first of the first of the first of the first of the first of the first of the first of the first of the first of the first of the first of the first of the first of the first of the first of the first of the first of the first of the first of the first of the first of the first of the first of the first of the first of the first of the first of the first of the first of the first of the first of the first of the first of the first of the first of the first of the first of the first of the first of the first of the first of the first of the first of the first of the first of the first of the first of the first of the first of the first of the first of the first of the first of the first of the first of the first of the first of the first of the first of the first of the first of the first of the first of the first of the first of the first of the first of the first of the first of the first of the first of the first of the first of the first of the first of the first of the first of the first of the first of the first of the first of the first of the first of the first of the first of the first of the first of the first of the firs	11 11 11	. "		William Z Langreder, etux	W.Deed .	July 2	27 1:1	O PM	120	Lot 44 in Cardinal Add. to Lake Redstone Subdiv.
	11 11 11	"		Keith M. Sutcliffe, etux	350968 W.Deed	1966 July 2	27 1:1	O PM	331 121	Lot 48 in Goldfinch Add. to Lake Redstone Subdiv.
					350969	1966			331_	
managana na a na mata anta a tanàna ao amin'ny faritr'i Ara-de-	11 11 11	•		Jerry Dvorak, etux	W.Deed 350970	July 2	27  1:1	OI PM	122 331	Lot 46 in Kingfisher Add. to Lake Redstone Subdiv
. And the second control of the collection of the collection of the collection of the collection of the collection of the collection of the collection of the collection of the collection of the collection of the collection of the collection of the collection of the collection of the collection of the collection of the collection of the collection of the collection of the collection of the collection of the collection of the collection of the collection of the collection of the collection of the collection of the collection of the collection of the collection of the collection of the collection of the collection of the collection of the collection of the collection of the collection of the collection of the collection of the collection of the collection of the collection of the collection of the collection of the collection of the collection of the collection of the collection of the collection of the collection of the collection of the collection of the collection of the collection of the collection of the collection of the collection of the collection of the collection of the collection of the collection of the collection of the collection of the collection of the collection of the collection of the collection of the collection of the collection of the collection of the collection of the collection of the collection of the collection of the collection of the collection of the collection of the collection of the collection of the collection of the collection of the collection of the collection of the collection of the collection of the collection of the collection of the collection of the collection of the collection of the collection of the collection of the collection of the collection of the collection of the collection of the collection of the collection of the collection of the collection of the collection of the collection of the collection of the collection of the collection of the collection of the collection of the collection of the collection of the collection of the collection of the collection of th	11 11 11	11	remaindence sometimen of the state and artists are the state and the state of the state of the state of the state of the state of the state of the state of the state of the state of the state of the state of the state of the state of the state of the state of the state of the state of the state of the state of the state of the state of the state of the state of the state of the state of the state of the state of the state of the state of the state of the state of the state of the state of the state of the state of the state of the state of the state of the state of the state of the state of the state of the state of the state of the state of the state of the state of the state of the state of the state of the state of the state of the state of the state of the state of the state of the state of the state of the state of the state of the state of the state of the state of the state of the state of the state of the state of the state of the state of the state of the state of the state of the state of the state of the state of the state of the state of the state of the state of the state of the state of the state of the state of the state of the state of the state of the state of the state of the state of the state of the state of the state of the state of the state of the state of the state of the state of the state of the state of the state of the state of the state of the state of the state of the state of the state of the state of the state of the state of the state of the state of the state of the state of the state of the state of the state of the state of the state of the state of the state of the state of the state of the state of the state of the state of the state of the state of the state of the state of the state of the state of the state of the state of the state of the state of the state of the state of the state of the state of the state of the state of the state of the state of the state of the state of the state of the state of the state of the state of the state of the state of the state of the s	Leroy C. Evans, etux ·	W.Deed	July 2	27 1:1	O PM	:123	Lot 41 in Mourning Dove Add. to Lake Redstone Sub
	11 .11 .11	11.		Albert H. Kahlenberg.etux	350971 W.Deed	1966    July   2	27 1:10	MGO	331	Lot 58 in Mourning Dove Add. to Lake Redstone Sub. 1/16 Int. in Outlot 2 in Mourning Dove Add.
		•		Albert II. Namiemoerg, edux	350972	1966			331	
and the same and products ( ) in the same and the same and the same and the same and the same and the same and the same and the same and the same and the same and the same and the same and the same and the same and the same and the same and the same and the same and the same and the same and the same and the same and the same and the same and the same and the same and the same and the same and the same and the same and the same and the same and the same and the same and the same and the same and the same and the same and the same and the same and the same and the same and the same and the same and the same and the same and the same and the same and the same and the same and the same and the same and the same and the same and the same and the same and the same and the same and the same and the same and the same and the same and the same and the same and the same and the same and the same and the same and the same and the same and the same and the same and the same and the same and the same and the same and the same and the same and the same and the same and the same and the same and the same and the same and the same and the same and the same and the same and the same and the same and the same and the same and the same and the same and the same and the same and the same and the same and the same and the same and the same and the same and the same and the same and the same and the same and the same and the same and the same and the same and the same and the same and the same and the same and the same and the same and the same and the same and the same and the same and the same and the same and the same and the same and the same and the same and the same and the same and the same and the same and the same and the same and the same and the same and the same and the same and the same and the same and the same and the same and the same and the same and the same and the same and the same and the same and the same and the same and the same and the same and the same and the same and the same and the same and the same an	11 11	<u></u>		Robert A. Bayna, etux.	W.Deed	July 27	7   1:1	O PM		Lot 44 in Oriole Add. to Lake Redstone Subdivision.
	.11 .11 11	th.		Edward J. Michaelis, etux		11	4   11:0	MA O		Lot 11, Kingfisher Sub., to Lake Redstone
	10 - 10 10	1k		George H . Samuel etux	351257 L.Cont.	1966 Aug. 10			33 <u>1</u> :454	Lot 43 in Chickadee Add. to Lake Redstone Sub.
	* ************************************				351467	1966			331	A parcel of Land (206_Certified) located in the
	tt tt tt	11		R. Creighton Buck, etux	W.Deed	Aug. 23	2:30	PM	701	$SW_{4}^{\frac{1}{4}}NW_{4}^{\frac{1}{4}}$ , $NW_{4}^{\frac{1}{4}}SW_{4}^{\frac{1}{4}}$ , Sec. 24, Tl3N, R3E, Town LaValle.
	n n	18		Iwan Theige	351468 W.Deed	1966 Aug. 23	3 2:30	p <sub>M</sub>	331. 702	Lot 30, Original Add. to Lake Redstone Subdivision
					351469	1966			331	·
	10 to 10 to 10 to 10	tt		Dale A. Seiberling, etux	W.Deed	Aug. 23	2:30	PM	703	Lot 65 in Lake Redstone Subdivision (original)
	th the the the the the the the the the t	n'.		Birger F. Forsberg, etux	351470 W.Deed	Aug. 2			.704	Lot 4 in Bobwhite Addition to Lake Redstone Sub.
	11 11 19	th.		Harold W. Eads, etux	351471 W.Deed	1966 Aug. 2			331	Lot 22 in Bunting Addition to Lake Redstone Sub.
e en la companya de la companya de la companya de la companya de la companya de la companya de la companya de la companya de la companya de la companya de la companya de la companya de la companya de la companya de la companya de la companya de la companya de la companya de la companya de la companya de la companya de la companya de la companya de la companya de la companya de la companya de la companya de la companya de la companya de la companya de la companya de la companya de la companya de la companya de la companya de la companya de la companya de la companya de la companya de la companya de la companya de la companya de la companya de la companya de la companya de la companya de la companya de la companya de la companya de la companya de la companya de la companya de la companya de la companya de la companya de la companya de la companya de la companya de la companya de la companya de la companya de la companya de la companya de la companya de la companya de la companya de la companya de la companya de la companya de la companya de la companya de la companya de la companya de la companya de la companya de la companya de la companya de la companya de la companya de la companya de la companya de la companya de la companya de la companya de la companya de la companya de la companya de la companya de la companya de la companya de la companya de la companya de la companya de la companya de la companya de la companya de la companya de la companya de la companya de la companya de la companya de la companya de la companya de la companya de la companya de la companya de la companya de la companya de la companya de la companya de la companya de la companya de la companya de la companya de la companya de la companya de la companya de la companya de la companya de la companya de la companya de la companya de la companya de la companya de la companya de la companya de la companya de la companya de la companya de la companya de la companya de la companya de la companya de la companya de la companya de la companya de l					351472	1966	ں <b>و:</b> در	PM	705 331	ETC
	•			William Kuever Jr., etux	W.Deed .	Aug. 2	23 2:30	PM	-707	Lot 26 in Bunting Addition to Lake Redstone Sub.
	19 19 19	. 19		Paul A. Lamarca, etux	351473 W.Deed	1966 Aug. 2	3 2:30	PM	331 709	Lot 44 in Bunting Addition to Lake Redstone Sub., 1/66th int. in Outlot "B". Eagle Add. L. Redstone ET
	12 14 19	11			351474	1966			331	
				Edwin W. Gieseke, etux	W.Deed 351475	Aug. 23	3 2:30	1 1	711 331	Lot 21, Cardinal Addition to Lake Redstone Sub.
, , , , , , , , , , , , , , , , , , , ,	19 19 19	11 ·		Francis Adelman, etux.	W. Deed .	Aug.  23	3 2:30	PM	'712	Lot 4, Eagle Addition to Lake Redstone
	11: 11: 11:	. 10		Charles A. Miller, etum	351476 W.Deed	1966 Aug. 23	3 2:30	PM	_33 <b>1</b>	Lot 56 in Eagle Addition to Lake Redstone Sub., ETC.
	II the sp	11	-		351477	1966			_331	
, <b>8</b> 4		• • • • • • • • • • • • • • • • • • •		Elizabeth Dunn	W.Deed	Aug.  23    1966	3 2:30	PM ·	715	Lot 74 Eagle Addition to Lake Redstone Sub., ETC.
• •	11 11 11	. 11		Ivan Theige .	W.Deed ·	Aug. 2	23 2:30	PM 1	717	Lot 51, Eagle Addition to Lake Redstone Sub.,
	tt 11 12	n		Murray H. Rogers, etux	351479 W.Deed	1966 Aug. 2	2:30	PM	331 718	Lot 40 in Goldfinch Add. to Lake Redstone Sub.
	11 12 12	11			351480	1966			331	
0 9 % ·		. • "		William H. Knights, etux	W.Deed :	Aug. 23	2:30	PM 1	719	Lot 81 in Goldfinch Add. to Lake Redstone Sub.
	n n	11:		Donald R. Nay	351481 W.Deed	Aug. 23	2:30	PM	720	Lot 14 in Hummingbird Add. to Lake Redstone Sub.
	n n, p	tt.		Gordon D. Emery	3511,82 W.Deed	1966 Aug. 2	3 2:30	PM.	331 721	Lot 16 in Hummingbird Add. to Lake Redstone Sub.
	19 19 tt			Henry J. Dutkiewicz, etux	351483	1966			331	
• •		<u> </u>			W.Deed .	Aug.   2   1966	23 2:3	UI PM		Lot 3 in Kingfisher Add. to Lake Redstone Sub. ETC
	n n	,n		James Y. Lawrence, etux	351484 W.Deed	Aug. 2	3   2:3	O PM	1	Lot 5 in Kingfisher Add. to Lake Redstone Sub. ETC
	11 11 11	t <del>t</del>		Oreste J. Agnini, etux	351485 W.Deed	1966 Aug. 23	3 - 2:30	PM	331_ 726	Lot 26, Kingfisher Add. to Lake Redstone Sub.
·		<u>,                                     </u>	-	· -	3511,86	1966	İ		331	
·	11 11 11	, 11		Donald F. Marklein, etux	W.Deed 351487	Aug. 23	3 2:30	₽M·	727	Lot 28 in Kingfisher Add. to Lake Redstone Sub.
	n n n	in .		Peter Van Dae Jr. etux	W.Deed	Aug. 23	3 2:30	PM.	729	Lot 29 in Kingfisher Add. to Lake Redstone Sub.
	11 11 11	11		Joseph M. Davis, etux	351488 W.Deed	1966 Aug. 2	23 2:30	PM	331 731	Lot 55 in Kingfisher Add. to Lake Redstone Sub.
					351489	T966			1	
·	19 19 19			Marion E. Cooper, etux	W.Deed	Aug.	23 2:30	PM	732 732	Lot 11 in Mockingbird Add. to Lake Redstone Sub.
	tr tr tr	tt .		Francis J. Raymond, etux	351490 W.Deed	Aug. 2	23 2:30	PM	331 733	Lot 50 in Mourning Dove Addition to Lake Redstone
· · · · · · · · · · · · · · · · · · ·	11 11 11	,n		Paul H. Meyer, etux	351491 W.Deed	1966	2:30	1 1	331	Lot 54 in Mourning Dove Add. to Lake Redstone Sub
• • • • • • • • • • • • • • • • • • • •	•				351492	1966			331	ETC
	tt 19 15	<b>11</b>		William A. Sharp, etux	W.Deed	Aug. 23	3 2:30	PM	735	Lot 55 in Mourning Dove Add. to Lake Redstone Sub.
•	n n n	. 11		Nellie Douglas .	351518:	1966 Aug. 2	24 11:0	O AM	_332	Lot 1/1 Canary Add to Lake Redstone Sub.
		•			351519	1966			332	
	*** *** *** ***	. 11_		Russell W. Douglas, etux	Q.C.Deed 351520	1 330 1	24 11:0		332	Easement S of Lot 24 Magpie Add. SE NW Sec. 23-13-3 Lots 79 & 80 in Eagle Add to Lake Redstone Sub,
	п, п п	. "		Everett W. Nelson, etux	W.Deed ·	Aug. 1966	24 1:00	PM	,23	etc.
•	11 11 11	11		,	351597	.∥1966	30 1:00		_332	Lot 6 in Chickadee Add to Lake Redstone Sub.
d 2.12 out out to 2.11 the out to 4.4			The second second second second second second second second second second second second second second second second second second second second second second second second second second second second second second second second second second second second second second second second second second second second second second second second second second second second second second second second second second second second second second second second second second second second second second second second second second second second second second second second second second second second second second second second second second second second second second second second second second second second second second second second second second second second second second second second second second second second second second second second second second second second second second second second second second second second second second second second second second second second second second second second second second second second second second second second second second second second second second second second second second second second second second second second second second second second second second second second second second second second second second second second second second second second second second second second second second second second second second second second second second second second second second second second second second second second second second second second second second second second second second second second second second second second second second second second second second second second second second second second second second second second second second second second second second second second second second second second second second second second second second second second second second second second second second second second second second second second second second second second second second second second second second second second second second second secon	Donald E. Smith, etux.	₩•Deed · 351598	1966		1	_ 332	
	11 11 11	11		Donald E. Smith, etux.	W.Deed 351599		30 1:00	. PM_	92	Lot 7 in Chickadee Add to Lake Redstone Sub.
	11 11 11	, 11		Donald E. Smith, etux.	W.Deed .	-# '	30 1:00	PM	. 93 . 93	Lot 8 in Chickadee Add to Lake Redstone Sub.
	11 11 11	, n			351600	1966	30 3.00	М	332 94	Lot 29 in Chickadee Add to Lake Redstone Sub.
y sary sang again mader Admired Material Control of Section 2 sector bids - 1 control and these services - 1	11 11 11 11 11 11 11 11 11 11 11 11 11			Donald E. Smith, etux.	W.Deed	1966	30 1:00		332_	
The state of the state of the state of the state of the state of the state of the state of the state of the state of the state of the state of the state of the state of the state of the state of the state of the state of the state of the state of the state of the state of the state of the state of the state of the state of the state of the state of the state of the state of the state of the state of the state of the state of the state of the state of the state of the state of the state of the state of the state of the state of the state of the state of the state of the state of the state of the state of the state of the state of the state of the state of the state of the state of the state of the state of the state of the state of the state of the state of the state of the state of the state of the state of the state of the state of the state of the state of the state of the state of the state of the state of the state of the state of the state of the state of the state of the state of the state of the state of the state of the state of the state of the state of the state of the state of the state of the state of the state of the state of the state of the state of the state of the state of the state of the state of the state of the state of the state of the state of the state of the state of the state of the state of the state of the state of the state of the state of the state of the state of the state of the state of the state of the state of the state of the state of the state of the state of the state of the state of the state of the state of the state of the state of the state of the state of the state of the state of the state of the state of the state of the state of the state of the state of the state of the state of the state of the state of the state of the state of the state of the state of the state of the state of the state of the state of the state of the state of the state of the state of the state of the state of the state of the state of the s	11	. !!		Donald_ESmith,_etux	W.Deed	Aug. 3	0. 1:00	) PM	95	Lot 30 in Chickadee Add to Lake Redstone Sub.
		•			<u> </u>	11		1	!	1.

160-B DO LOCATE NAME BY REFERENCE TO KEYTABLE IN FRONT OF THIS SECTION GRANTOR NO. OF INSTRUMEN BOOK GRANTEE DESCRIPTION OF LANDS GIVEN NAMES A TO K KIND OF INSTRUMEN MONTH HOUR 2. PAGE 332 351651 LAKE REDSTONE DEVELOPMENT CORPORATION Robert D. Bateman, etux W.Deed Sept. 1000 PM 134 Lot 59 in Canary Addition to Lake Redstone Sub. 332 135 351652 1966 l 1:00 PM Lot 57 in Mourning Dov Add. to Lake Redstone Sub. Joseph Padour, etux Sept. W.Deed 1966 332 351653 Charles J. Stevens Jr. et x W.Deed 351654 136 T:00 Lot 11 in Oriole Addition to Lake Redstone Sub. Sept. 1 332 137 Charles J. Brabec etux PM W.Deed 1:00 Lot 12 in Raven Addition to Lake Redstone Sub. Sept. 351673 196\$ Mark H. Kerschensteiner 8:00 W.Deed Sept Lot 60 in Falcon Add. to Lake Redstone Sub., Etc .332 155 351674 1966 Edmund J. Zielinski, etux 6 8:00 AM W.Deed Lot 23 in Bunting Add. to Lake Redstone, Etc... Sept. 351675 332 157 1966 J. Robert Newgard, etux 8:00 MA W.Deed Lot 5, in Chickadee Add. to Lake Redstone Sub. Sept. 1966 351676 Anthony J. Pauley, etux 6 8:00 AM Lot 4, in Mourning Dove Add. to Lake Redstone Sub Sept. W.Deed 1966 332 351687 Glen C. White, etux 6 9:45 AM Sept. 174 W.Deed Lot 4 in Bunting Add. to Lake Redstone Sub., ETC 351688 1966 Dennis L. Standley, etux 176 W.Deed 9:45 Lot 57, Canary Add. to Lake Redstone Sub. Sept. 332 177 351689 1966 9:45 AM Rauland B. Stevens, etux 6 Lot 16 in Eagle Add. to Lake Redstone Sub. W.Deed Sept. 1966 351690 9:45 AM W.Deed 6 Ernest F. Weigel 178 Lot 49, Falcon Add. to Lake Redstone Sub., ETC. Sept. 351691 1966 Glen W. Atkinson, etux 179 W. Deed 6 9:45 AM Lots 30 & 31, Eagle Add. to Lake Redstone Sub. Sept. 351805 1966 332 Sept 15 1:00 PM 279 W.Deed Robert J. Blakeslee, etux Lot 1 Cardinal Add to Lake Redstone Sub 351806 1966 332 1:00 PM Robert J. Blakeslee, etux W.Deed Lot 18. Oriole Add to Lake Redstone Sul Sept .351804 1966 W.Deed 351848 278 332 1:00 PM Sept 15. Lot 5, Eagle Add to Lake Redstone Sub. Cefford G. Riberich, etux 323 332 James W. LaMora Jr. etux 9:45 AM 20 W. Deed Sept. Lot 49 Bunting Add. to Lake Redstone Sub. ETC... 351849 1966 9:45 AM 20 Carl H. Behnke, etux W.Deed Sept. 325 Lot 40 in Chickadee Add. to Lake Redstone Sub. 332 326 1966 351850 Lot 44 in Chickadee Add. to Lake Redstone Sub. 20 | 9:45 AM Louis N. Zink W.Deed 332 351851 1966 Richard F. Grott, etux 327 Wullet Decd20 Lot 71 in Goldfinch Add. to Lake Redstone Sub. 351871 21 8:30 AM Reedsburg Gas & Electric 359 Lot 17 in Oriole Addition to Lake Redstone. Sept. W.Deed**1**966 332 351949 Jack C. Westman, etux. 28 W.Deed 10:15 AM Lot 4 in Kingfisher Add. to Lake Redstone Sub. ETC. Sept. 332 351950 1966 Forrest F. Hinds, etux 28 10:15 W.Deed Sept Lot 5 in Bluebird Add. to Lake Redstone Sub. 351951 1966 455 10:15 AM Gordon L. Nelson, etux W.Deed Sept. | 28 Lot 39 in Bluebird Add. to Lake Redstone Sub. ETC. 332 457 351952 1966 Robert K. Schultz, etux Lot 47 in Chickadee Add. to Lake Redstone Sub. ETC.. 28 W.Deed 10:15 Sept. 351953 1966 William G. Baron, etux Sept. | 28 | 10:15 | AM | W.Deed Lot 58 in Chickadee Add. to Lake Redstone Sub. 351954 332 459 1966 10:15 AM 28 Lowell C. Sims, etux W.Deed Lot 84 in Goldfinch Add. to Lake Redstone Sub. ETC 351955 332 1966 Robert John Pekarske etux W.Deed 28 10:15 AM 461 Lot 5 in Owl Addition to Lake Redstone Sub., Etc. 351967 471 Sept 28 2:45 PM L.Cont. Lot 9 Owl Addition to Lake Redstone Sub., Etc... Robert B. Weber, etux. 1966 351982 332 tt Frederick L. Eggert, etux Sept.29 11:19 W.Deed 500 in Goldfinch Add. to Lake Redstone Sub ETC 332 351983 Richard V. Endres, etux Sept. | 29 11:15 AM 501Lot 47 in Falon Add. to Lake Redstone Sub. ETC. W.Deed 352019 332 Part of 206 Certified in SWaNWa, NWaSWa, Sec. 24, R. Creighton Buck, etux Sept. 30 9:50 AM W.Deed 352056 56<u>lı</u> 332 113N, R3E, Town of LaValle, ... 1966 Victor J. Schulze, etux Lot 18 in Bunting Add. to Lake Redstone Sub., Etd ... 597 Oct. 4 10:20 AM W.Deed 332 599 352057 1966 Victor J. Schulze, etux Oct. 4 10:20 AM Lot 19 in Bunting Add. to Lake Redstone Sub., ETC ... W.Deed 332 601 352058 1966 Jack K. Raasch, etux Oct. 4 10:20 AM W.Deed Lotk38.Mockingbird Add. to Lake Redstone Sub. 1966 352072 624 332 651 Richard R. Larsen, etux W.Deed Oct. 4 14:55 PM Lot 8 Bluebird Add to Lake Redstone Sub. 352094 1966 Oct. 2:55 PM Stephen Skopek, etux . Lot 34 in Chickadee Add. to Lake Redstone Sub. W.Deed 332 352095 W.Deed 1966 Ewald H. Werth, etux . 0ct. 6 2:55 PM 652 Lot 22 in Falcon Add. to Lake Redstone Sub., ETC. 352103 **196**6 332 Robert J. McGilligan, etww.Deed 10:30 AM Oct. 665 Lot 3 in Eagle Add to Lake Redstone Sub. 352181 W. Deed 333 17 1966 11-Russell F. Deason, etux 2:15 PM Lot 38 in Chickadee Add. to Lake Redstone Sub., ET 352182 1966 333 Oct. 13 | 2:15 PM W. Deed 18 333 Lot 37 in Falcon Add. to Lake Redstone Sub., ETC. Don Geraci, etux 352183. 1966 W. Deed 352184\_ 2:15 PM . 19 John H. Boyce, etux Oct. 13 Lot 33 in Goldfinch Add. to Lake Redstone Sub., ETC. 1966 333.. W. Deed 2:15 PM Lot 63 in Goldfinch Add. to Lake Redstone Sub., ETC. Oct. 13 21 Eugene P. DeBaets, etux. 352185\_ 1966 333\_ W. Deed 352186\_ | 2:15 | PM Lot 64 in Goldfinch Add. to Lake Redstone Sub., ETC. Leo S. Fitzgerald, etux. Oct. 13 1966 Oct. 13 2:15 PM Helen A. Fitzgerald W. Deed Lot 65 in Goldfinch Add. to Lake Redstone Sub., ETC. .333 .26 352187 1966 2:15 PM Lot 70 in Goldfinch Add. to Lake Redstone Sub., ETC. John H. Boyce, etux ... W. Deed Oct. 13 333 352188\_ 1966 Oct. 13 2:15 PM Richard D. Dambeck, etux W. Deed. 28... Lot 7 in Hummingbird Add. to Lake Redstone Sub., ETC.

GRANTOR NO. OF INSTRUMENT 1. BOOK DESCRIPTION OF LANDS **GRANTEE** KIND OF INSTRUMEN HOUR 2. PAGE SURNAME 1966 .333 352189 LAKE REDSTONE DEVELOPMENT CORPORATION Edwin Swanson, etux W. Deed 0ct. 2:15 PM Lot 22 in Kingfisher Add. to Lake Redstone Sub., 13 352190 Charles E. Schiltz, etux W. Deed 13 2:15 PM . 30 Lot 39 in Mourning Dove Add. to Lake Redstone Sub Oct. 352255 1966 -333 Lot 75 Eagle Add to Lake Redstone Sub. etc. 18 100 Levi C. Nygaard W.Deed Oct. 1:00 333 1966 352256 18 1:00 PM 101 Allen J. Hable, etux Oct. Lot 21 Falcon Add to Lake Redstone Sub. etc. W.Deed 352257 1966 .333 Christian L. Jensen, etw W.Deed Lot 80 in Goldfinch Add to Take Redston Oct. 352258 1966 333 W.Deed 1:00 PM 104 Joseph G. Turner, etux. Lot 13 in Hummingbird Add to Lake Redstone Sub. Oct. 1966 .333 352271 8:30 AM Land Cont 125 Lot 53 in Kingfisher add to Lake Redstone Sub. Thomas J. Goralski, etux Oct. .352358. 1966 \_333. Lot\_9 in Chickadee Add to Lake Redstone Sub Marvin O. Rutz, etux \_1:00|PM| .222 W.Deed. Oct. .352359. 1966 \_333 W.Deed 1:00 PM 224 Jesse. M. Scholl, ...etux... Oct. Lot 74 in Cardinal Add to Lake Redstone Sub., etc .352360. 1966 \_333. Jesse M. Scholl, etux Lot 75 in Cardinal Add to Lake Redstone Sub. W.Deed 0ct225 352361 1966 \_333 1:00 PM Lot 14 Goldfinch Add to Lake Redstone Sub. Casmer Dolata, etux W.Deed Oct. 226 352362 1966 \_333. Lot. 42 Goldfinch Add to Lake Redstone Sub. 1:00|PM \_227 Walter R. Brunken, etux W.Deed Oct. .352363. 1966 \_333. Daniel J. Michalak Lot\_50\_Goldfinch\_Add\_to\_Lake\_Redstone\_Sub.,\_etc. W.Deed. Oct. .l:00|PM| . 228. .352364. 1966 .333 W.Deed 352516 Marie K. Boros Lot 40. Mourning Dove Add to Lake Redstone Sub. 1:00 PM .229 Oct. 1966 333. Thomas J. Goralski, etux 1:00 PM Lot 53 In Kingfisher Add. to Lake Redstone Sub. SEANE Sec. 15, Part NW Sec. 14; T13N, R3E;  $Nov_{ullet}$ W.Deed 1966 352533 Lakeshore Development Cor 9:30 AM <sup>-</sup>577 Part NW4NW4 Sec. 7; Part SW4NW4 Sec. 7 Tl3N R4E;  $\bullet$ vo $V_{\bullet}$ Volume 322 of Deeds on Page 548. 1966 333 Lakeshore Development Cor 394 SEANWA SWANEA Sec. 7, T13, RLE; s.L.Cont. AM Nov. 9:30 352573 333 432 1966 AM 11:10 Lot 31 Bluebird Add. to Lake Redstone Sub. Robert C. Goodwin, etux √ov. W.Deed 352574 **1**966 333 Max A. Dittberner, etux 11:10 AM W.Deed IO Lot 19 in Goldfinch Add. to Lake Redstone Sub. Nov. 352575 W.Deed 1966 Frank A. Dick Jr. etux 10 |11:10| AM|  $\mathtt{Nov}_{ullet}$ Lot 4 in Hummingbird Add. to Lake Redstone Sub. 1966 352576 Raymond J. Ziller, W.Deed 352622 435 No**v.** 1966 10 |11:10 AM Lot 10 Hummingbird Add. to Lake Redstone Shb. Keith M. Sutcliffe, etux 15 10:15 AM 481 Lot 18 in Mockingbird Add. to Lake Redstone Sub. W. Deed  $Nov_{ullet}$ 352736 1966 \_333 627 Einar Barnes, etux 23 10:00 AM Lot 17 Hummingbird Add. to Lake Redstone Sub. W.Deed Nov. 352911 334 1966 7 10:30 AM Don Geraci, etux W.Deed Lot 38 Fallcon Add. to Lake Redstone Sub.,  $\mathbb{E}^{\mathbb{T}}_{\mathbf{c}_{\bullet,\bullet}}$ Dec. 334 76 334 . 77 352912 1966 7 10:30 AM Raymond B. Jaminski, etux W.Deed Dec. Lot 49 Mockingbird Add. to Lake Redstone Sub. 352913 11966 W.Deed Bernhart A. Bolz Sr. etux 10:30 AM Lot 60 Mourning Dove Add. to Lake Redstone Sub ETC. Dec. 352914 1966 Ħ James J. Tydrich, etux 7 10:30 AM 78 W.Deed Lot 7 Raven Add. to Lake Redstone Sub. Dec. 352976 -334 134 1966 Lot 35 in Bunting Add. to Lake Redstone Sub. ETC. Stanley R. Mroczkowski, 13 10:40 AM W.Deed Dec. 353143 1966 334 Donald H. Erdmann, etux 29 1:00 PM 280 W.Deed Dec. Lot 1? In Eagle Add. to Lake Redstone Sub., ETC.. 353200 1967 Roland M. Hamlin, etux W.Deed MA 9:30 Jan. Lot 16 in Bluebird Add. to Lake Redstone Sub. 353307 967 Lots 13 &-14 in Canary Add to Lake Redstone Sub-Marcy Laboratories, Inc. W.Deed 16 9:15 AM 399 Jan. according to plat 353309 1967 16 401 Lot 16 in Raven Add to Lake Redstone Sub. 9:15 AM Edward L. Fahlberg, etux W.De**ed**⋅ Jan. 353310 1967 334. Edward J. Lees 9:15 AM 16 .402 Lot 12 in Bobwhite Add to Lake Redstone Sub. W.Deed. Jan. 353311 1967 334 Kenneth H. Hoover, etux W.Deed 16 9:15 AM .. 403 Lot 42 in Eagle Add to Lake Redstone Sub. etc. Jan. .35336**3**. 1967 334 Lot 27 Kingfisher Add to Lake Redstone Sub-Norman G. Dietz W.Deed 471 Jan A parcel of land (209 Certified) in SW4 NW4 NW4 SW4 Sec. 24, T13N R3E Town of La Valle 353362. 1967 .334 11 W.Deed Frank A. Habith, etux 20 10:00 AM 469 335 Jan. \_353533 1967 6 11:25 AM Lot 62 in Canary Add to Lake Redstone Sub. Harold M. Opitz, etal W.Deed 14 Feb. .353534. 1967 335 George C. Deighton, etal 6 11:25 AM 15 Lot 35 in Canary Add to Lake Redstone Sub. W.Deed Feb. 335 .353535. 1967 John M. Gavin, etal W.Deed Feb. 6 11:25 AM 16 Lot 58 in Canary Add to Lake Redstone Sub. 335. .353536. 1967 17 Lot 62 in Lake Redstone Sub. (Orig) according to plat James F. Gavin, etux W.Deed Feb 335 353537. 1967 18 **335** Lot 12 in Cardinal Add to Lake Redstone Sub. W.Deed 6 11:25 AM John M. Gavin, etux Feb. **353538**.. 1967 Bernard W. Dee, etux W.Deed 353539 W.Deed 19 335 20 Feb. 1967 6 11:25 AM Lot 14 in Cardinal Add. to Lake Redstone Sub. 11 6 11:25 AM Lot 13 in Goldfinch Add., to Lake Redstone Sub. Harold J. Gavin, etux Feb. \_353583. .967 John G. Putta, etux Lot 4 in Certified Survey No. 32 W.Deed 353584 Feb. 8 | 1:15 PM - .7.7... \_335\_ \_\_78 1967 Herbert C. Zeck, etux W.Deed Feb. Lot 18 in Chickadee Add to Lake Redstone Sub. .353585. 1967 ..335.. 8 1:15 PM \_80\_\_ Paul G. Derlis, etux\_ Lot 33 in Chickadee Add to Lake Redstone Sub. W.Deed Feb. 1967 335. \_353586\_ John H. Gerber, etux \_8\_1:15 PM W.Deed Feb. \_82\_ Lot\_35\_in\_Chickadee\_Add\_to\_Lake\_Redstone\_Sub...

160-C

מ-160

	FAULTLESS-RECORD INDEX			<b>,</b>						T	H. GCMILLER CO.; MILWAUKEE-Y-88757
	G	GIVEN NAMES A TO K	GIVEN NAMES L TO Z	GRANTEE	I. NO. OF INSTRUMENT 2. KIND OF INSTRUMENT	<del>  </del>	OF R	ECEPTIC HOUR	PART OF DAY	1. BOOK 2. PAGE	DESCRIPTION OF LANDS
	LAKE REDSTONE DEVEL	OPMENT CORP.		Alfreds Rozentals, etux	353587 W.Deed . 353588	1967 Feb. 1967	8.	1:15	PM		Lot 22 in Eagle Add to Lake Redstone Sub.
	11 11 11	· II		Robert A. Schroeder Jr.etu	x W.Deed .	Feb.	8	1:15	PM		Lot 5 in Falcon Add to Lake Redstone Sub., etc.
	п н п	H		Robert A. Schroeder Jr.etu	x W.Deed .	1967 Feb.	8	1:15	PM	335	Lot 6 in Falcon Add to Lake Redstone Sub., etc.
	in in the			Raymond H. LeShane, etux	353590 W•Deed	1967 Feb.	8	1:15	PM	335 . 87	Lot 12 in Goldfinch Add to Lake Redstone Sub.
	11 11 11	tr		Robert A. Schroeder Jr.etu	_353591	1967 Feb		1:15		335	Lot 47 in Kingfisher Add to Lake Redstone Sub.
	11 11 11	11		Robert A. Schroeder Jr.etu	.353592	1967 Feb.		1:15		335	
-		<b>I</b>			353593	1967			1	335	Lot 37 in Mockingbird Add to Lake Redstone Sub.  Lot 36 in Oriole Add to Lake Redstone Sub.
	" "	<b>!'</b>		Steve Jankowski, etal	W.Deed 353594	Feb. 1967		1:15	1 1	335	
				Steve Jankowski, etal	W.Deed 353595	Feb. 1967		1:15		335	Lot_37 in Oriole Add to Lake Redstone Sub.
	11 11 11	11	and the manual of the second of the second of the second of the second of the second of the second of the second of the second of the second of the second of the second of the second of the second of the second of the second of the second of the second of the second of the second of the second of the second of the second of the second of the second of the second of the second of the second of the second of the second of the second of the second of the second of the second of the second of the second of the second of the second of the second of the second of the second of the second of the second of the second of the second of the second of the second of the second of the second of the second of the second of the second of the second of the second of the second of the second of the second of the second of the second of the second of the second of the second of the second of the second of the second of the second of the second of the second of the second of the second of the second of the second of the second of the second of the second of the second of the second of the second of the second of the second of the second of the second of the second of the second of the second of the second of the second of the second of the second of the second of the second of the second of the second of the second of the second of the second of the second of the second of the second of the second of the second of the second of the second of the second of the second of the second of the second of the second of the second of the second of the second of the second of the second of the second of the second of the second of the second of the second of the second of the second of the second of the second of the second of the second of the second of the second of the second of the second of the second of the second of the second of the second of the second of the second of the second of the second of the second of the second of the second of the second of the second of the second of the second of the second of the second of the second o	John J. Ganta, etux	W.Deed 353596	Feb. 1967		1:15		335	Lot 38 in Oriole Add to Lake Redstone Sub.
	11 11 11	f1		John J. Ganta, etux	W.Deed _353713	Feb. 1967	8	1:15	PM	335	Lot 39 in Oriole Add to Lake Redstone Sub.  Lot 3 in Certified Survey #32 to Lake Redstone —
	11 11 11			Joseph A. Kupczak, etux	W.Deed	Feb. 1967	<b>1</b> 6.	11:25	AM	222	according to the plat
	<u> </u>			Kenneth H. Hoover, etux _	W.Deed	Feb.	16	11:25	AM		Lot 43 in Eagle Add to Lake Redstone Sub. etc.
				Kenneth H. Hoover, etux	.W.Deed	1967 Feb.	16	11:25	AM		Lot 44 in Eagle Add to Lake Redstone Sub. etc.
	tt tt 11	11	han hi a wat imma and and	Kenneth H. Hoover, etum		1967 Feb	16	11:25	AM	_335 227	Lot 45 in Eagle Add to Lake Redstone Sub. etc.
	, 11 II II	, , , , , ,	,	Kenneth H. Hoover, etux	. 353717	1967 Feb				_335	Lot 16 in Eagle Add to Lake Redstone Sub. etc.
		11	•	David R. Rabata, etux	353718	1967				_335	
					353719					.335	Lot 52 in Eagle Add to Lake Redstone Sub, etc.
	34 II			John C. Davis, etux	_W•Deed .•	1967				335	Lot 14 in Kingfisher Add to Lake Redstone Sub.
	11 . 11			William F. Brown	. W•Deed ·		16	11:25	AM	.23 <b>3</b> .335	Lot 48 in Kingfisher Add to Lake Redstone Sub.
-	11 11 11 11 , • • · · · · · · · · · · · · · · · · ·			James E. Roach, etux	W.Deed ·	Feb. 1967	6	11:25	AM	234	Lot 69 in Orig Add to Lake Redstone Sub.
	, 11 11 11	. 11		Marvin P. Jochum, etux	W.Deed · 353728		16	17:25	AM	235	Lot 14 in Raven Add to Lake Redstone Sub.
	11: 11 11 - • · · · · · · · · · · · · · · · · · ·	11*	,	Marguerite Conlin	W.Deed.	Feb. 1967	17	8:30	AM		Part SE4NE4 Sec. 23, T13N, R3E; Town of LaWalle
	ili tk ti	. 11		Robert W. Fisher, etux	353734 W.Deed 353755	Feb.		9:00	AM	335 249 335	Lot 46 In Canary Add. to Lake Redstone Sub.
	He Hr Hr	<b>18</b> r		James C. Schneider, etal	W.Deed	Feb.	20	10:45	AM		Lot 37 in Kingfisher Add. to Lake Redstone Sub.
<sup>(1)</sup>	H: H: H:	1A		Bernard W. Dee, etal	353997 W.Deed .	1967 Mar.	15	8:40	AM	525	Lot 65 in Canary Add., to Lake Redstone Sub.
	**X*X*X*X*X*X*X*X*X	*X*X*X*X*X*X	7	Haparangengkangeng Haparangengkangengkangengkangengkangengkangengkangengkangengkangengkangengkangengkangengkangengkangengkangengkangengkangengkangengkangengkangengkangengkangengkangengkangengkangengkangengkangengkangengkangengkangengkangengkangengkangengkangengkangengkangengkangengkangengkangengkangengkangengkangengkangengkangengkangengkangengkangengkangengkangengkangengkangengkangengkangengkangengkangengkangengkangengkangengkangengkangengkangengkangengkangengkangengkangengkangengkangengkangengkangengkangengkangengkangengkangengkangengkangengkangengkangengkangengkangengkangengkangengkangengkangengkangengkangengkangengkangengkangengkangengkangengkangengkangengkangengkangengkangengkangengkangengkangengkangengkangengkangengkangengkangengkangengkangengkangengkangengkangengkangengkangengkangengkangengkangengkangengkangengkangengkangengkangengkangengkangengkangengkangengkangengkangengkangengkangengkangengkangengkangengkangengkangengkangengkangengkangengkangengkangengkangengkangengkangengkangengkangengkangengkangengkangengkangengkangengkangengkangengkangengkangengkangengkangengkangengkangengkangengkangengkangengkangengkangengkangengkangengkangengkangengkangengkangengkangengkangengkangengkangengkangengkangengkangengkangengkangengkangengkangengkangengkangengkangengkangengkangengkangengkangengkangengkangengkangengkangengkangengkangengkangengkangengkangengkangengkangengkangengkangengkangengkangengkangengkangengkangengkangengkangengkangengkangengkangengkangengkangengkangengkangengkangengkangengkangengkangengkangengkangengkangengkangengkangengkangengkangengkangengkangengkangengkangengkangengkangengkangengkangengkangengkangengkangengkangengkangengkangengkangengkangengkangengkangengkangengkangengkangengkangengkangengkangengkangengkangengkangengkangengkangengkangengkangengkangengkangengkangengkangengkangengkangengkangengkangengkangengkangengkangengkangengkangengkangengkangengkangengkangengkangengkangengkangengkangengkangengkangengkangkangkangkangkangkangkangkangkangka	XWXDXeXI*	11867* XMXPX*	<b>2(</b> 3±X;	<b>2</b> *00x	*RM	X*& <del>Y</del> &*X*	*X* <del>X</del> & <b>X</b> *
	LAKE REDSTONE DEVELO	PMENT CORP.		Harry D. Baker, etux .	354107 W.Deed	Mar.	24	10:00	AM	335 665	Lot 2, Hummingbird Add., to Lake Redstone Sub.
		tt .		Harold A. Ripley, etux	_354369 W.Deed	1967 Apr.	13	· 3 <b>:</b> 45	PM	336_ 201	Lot 50 in Bunting Add to Lake Redstone Sub. etc.
	, 11 , 11 11	, 11		Harold A. Ripley, etux	354370 W.Deed	1967		3:45		. 336	Lot 51 in Bunting Add to Lake Redstone Sub. etc.
	ii ii ii	11		Harold A. Ripley, etux	_354371	1967				336	A 200 CO CO CO CO CO CO CO CO CO CO CO CO CO
,	· · · · · · · · · · · · · · · · · · ·	•.		• •	W.Deed	1067	1	3:45	1 1	336	Lot 52 in Bunting Add to Lake Redstone Sub. etc.
	11 11 12	. 11		Harold A. Ripley, etux	W.Deed. 354416	Apr. 1967	13	3:45	PM	207 336	Lot 53 in Bunting Add to Lake Redstone Sub. etc.
	15 15 15 15 15 15 15 15 15 15 15 15 15 1	10-7		Leonard R. Sexton, etux	~	April 1967		*	1 1	336	Lot 72 in Goldfinch Add. to Lake Redstone Sub., etc.
-				Harvey W. Aures	W.Deedi - 354640	<b>April</b> 1967	17	1:00	PM	2 <b>56</b> 336	Lot 23 in Magpie Add. to Lake Redstone Sub., etc.
				Louis H. Nye, Jr. etal.	W.Deed. 354694	May 1967	3	8:20	AM		Lot 12 in Oriole Add to Lake Redstone Sub.
	th the the t			Sauk County	W. Deed 354712	May 1967	9	. 8 : 00		566 336	Part NW NE Sec. 12, Tl3N, R3E; Town of LaValle
	n n	11		Tadeusz Koziol, etux	W.Deed 354713			9:50	AM	336 608 336	Lot 1 Canary 'Add. to Lake Redstone Sub.
	11 11	H (		Harley E. Osborn, etux	W.Deed	May 1967		9:50	AM_	609 336	Lot 56 in Cardinal Add. to Lake Redstone Sub. et
	ttr 'tt	t ti		Anton J. Petrusaitis, et	11 # D C C C C	May	jo	9:50	AM	610	Lot 49 in Goldfinch Add. to Lake Redstone sub etc
	n n	tt 11 .		Robert R. Stenstrom	354715 W. Deed	1967 May		9:50	AM	336 611	Lot 63 in Mourning Dove Add. to Lake Redstone Sup.
	n n	n n		etux Robert A. Schroeder Jr.	354823 W.Deed	1967 May	16	9:45	AM	336 701	Lot 41, Mockingbird Add. to Lake Redstone Sub., Etc
	11 11	ti ii		Lawrence E. Thon	354850 W.Deed	1967		2:30		336	Lots 74 & 75 in Cathird Add to Lake Redstone Subjetce
	11 11	)† 11		Robert R. Centner, etal	354851 W. Deed	1967 May		2:30		336	Lot 19 in Eagle Add to Lake Redstone Sub.
	11 11	н н		Howard Keith Jr. etux.	354852 W.Deed	1967 May		2:30		336	Lot 35 in Falcon Add to Lake Redstone Sub, etc.
	n. n	, n	<u> </u>	Stella U . Pousha	354853	1967				336	A SECTION OF THE PROPERTY OF THE PROPERTY OF THE PROPERTY OF THE PROPERTY OF THE PROPERTY OF THE PROPERTY OF THE PROPERTY OF THE PROPERTY OF THE PROPERTY OF THE PROPERTY OF THE PROPERTY OF THE PROPERTY OF THE PROPERTY OF THE PROPERTY OF THE PROPERTY OF THE PROPERTY OF THE PROPERTY OF THE PROPERTY OF THE PROPERTY OF THE PROPERTY OF THE PROPERTY OF THE PROPERTY OF THE PROPERTY OF THE PROPERTY OF THE PROPERTY OF THE PROPERTY OF THE PROPERTY OF THE PROPERTY OF THE PROPERTY OF THE PROPERTY OF THE PROPERTY OF THE PROPERTY OF THE PROPERTY OF THE PROPERTY OF THE PROPERTY OF THE PROPERTY OF THE PROPERTY OF THE PROPERTY OF THE PROPERTY OF THE PROPERTY OF THE PROPERTY OF THE PROPERTY OF THE PROPERTY OF THE PROPERTY OF THE PROPERTY OF THE PROPERTY OF THE PROPERTY OF THE PROPERTY OF THE PROPERTY OF THE PROPERTY OF THE PROPERTY OF THE PROPERTY OF THE PROPERTY OF THE PROPERTY OF THE PROPERTY OF THE PROPERTY OF THE PROPERTY OF THE PROPERTY OF THE PROPERTY OF THE PROPERTY OF THE PROPERTY OF THE PROPERTY OF THE PROPERTY OF THE PROPERTY OF THE PROPERTY OF THE PROPERTY OF THE PROPERTY OF THE PROPERTY OF THE PROPERTY OF THE PROPERTY OF THE PROPERTY OF THE PROPERTY OF THE PROPERTY OF THE PROPERTY OF THE PROPERTY OF THE PROPERTY OF THE PROPERTY OF THE PROPERTY OF THE PROPERTY OF THE PROPERTY OF THE PROPERTY OF THE PROPERTY OF THE PROPERTY OF THE PROPERTY OF THE PROPERTY OF THE PROPERTY OF THE PROPERTY OF THE PROPERTY OF THE PROPERTY OF THE PROPERTY OF THE PROPERTY OF THE PROPERTY OF THE PROPERTY OF THE PROPERTY OF THE PROPERTY OF THE PROPERTY OF THE PROPERTY OF THE PROPERTY OF THE PROPERTY OF THE PROPERTY OF THE PROPERTY OF THE PROPERTY OF THE PROPERTY OF THE PROPERTY OF THE PROPERTY OF THE PROPERTY OF THE PROPERTY OF THE PROPERTY OF THE PROPERTY OF THE PROPERTY OF THE PROPERTY OF THE PROPERTY OF THE PROPERTY OF THE PROPERTY OF THE PROPERTY OF THE PROPERTY OF THE PROPERTY OF THE PROPERTY OF THE PROPERTY OF THE PROPERTY OF THE PROPERTY OF THE PROPERTY OF THE PROPERTY OF THE PROPERTY OF THE PROPERTY OF THE PROPERTY OF THE PROPERTY OF T
	11 11	t tt		Russell W. Douglas, etux	W.Deed 354932 Q.C.Deed	May 1967 May		2:30	1	337	Lot 24 in Mourning Dove Add to Lake Redstone Sub. etc. Part SE NW Sec. 23, Tl3N, R3E; An esmt. 20 ft. in width on lot 24, Magpie Add. to Lake Redstone Sub.
٠,	tt: If II	11		John E. Anderson, etux	354933 W. Deed	1967		10:00		337	Lot 34 in Kingfisher Add to Lake Redstone Sub.
	11 11 11	11		Herman A. Fester, etux	354935	1967				337	
		n n		Robert J. Hurst, etux	W.Deed 355047	May 1967		10:0		337	Lot 30 in Mourning Dove Add to Lake Redstone Sub ETC
					W.Deed	May	ا_ر_	10:30	1 A.M	180	Lot 7, Eagle Add. to Lake Redstone Sub.

The second second second second second second second second second second second second second second second second second second second second second second second second second second second second second second second second second second second second second second second second second second second second second second second second second second second second second second second second second second second second second second second second second second second second second second second second second second second second second second second second second second second second second second second second second second second second second second second second second second second second second second second second second second second second second second second second second second second second second second second second second second second second second second second second second second second second second second second second second second second second second second second second second second second second second second second second second second second second second second second second second second second second second second second second second second second second second second second second second second second second second second second second second second second second second second second second second second second second second second second second second second second second second second second second second second second second second second second second second second second second second second second second second second second second second second second second second second second second second second second second second second second second second second second second second second second second second second second second second second second second second second second second second second second second second second second second second second second second second second second second second second second second second second second second second second second secon	FAULTLESS RECORD INDEX	4 4 4 7 1 1 7 14 14 14 14 14 14 14 14 14 14 14 14 14							II		H. C. MILLER CO., MILWAUKEE Y-88757
	SURNAME ,	RANTOR  GIVEN NAMES A TO K	GIVEN NAMES L TO Z	GRANTEE	1. NO. OF INSTRUMENT 2. KIND OF INSTRUMENT	MONTH	OF R	HOUR 0	PART OF DAY	1. BOOK 2. PAGE	DESCRIPTION OF LANDS
	LAKE REDSTONE DEVELO	OPMENT CORP.		Bruce E. Derylo, etux	355048 W.Deed 355168	1967 May 1967	31	10:30	AM	337_ _181 337	Lot 35, Kagle Add. to Lake Redstone Sub.
	LAKE REDSTONE D EVE	LOPMENT CORP.		Gary Korth, etux		June 1967	8	10:50	AM	302 337	Lot 32 in Eagle Add to Lake Redstone Sub.
	LAKE REDSTONE DEVELO	PMENT CORP.	,	Neal M. Bidwill	W.Deed 355170	June 1967	8	10:20	AM	303 337	Lot 23 in Bluebird Add to Lake Redstone Sub.
	LAKE REDSTONE DEVELO	PMENT CORP.		Neal M. Bidwill	W.Deed	June 1967	8.	10:20	АМ	'3ဝႃ႗	Lot 6 in Jay Add to Lake Redstone Sub.
	LAKE. REDSTONE DEVELO	OPMENT CORP.		Edward G. Mitchell, etux	355341 L. Cont.	June 19 <b>5</b> 7	20	8:30 A	M	- 337 - <u>175</u> - 337	Lot 10, Swallow Add. to Lake Redstone Sub., etc
	LAKEREDSTONE DEVELO	PMENT CORP.		James Y. Lawrence, etux	W.Deed 355349	June 1967		9:30	AM	480 337	Lot 5, Kingfisher Add. to Lake Redstone Sub., etc.
	LAKE REDSTONE DEVEL	PMENT CORP.		Arthur W. Gatesman, etux	W.Deed 355350		20	9:30	M	482 337	Lot 10 Bob-0-Link Add. to Lake Redstone Sub., etc
·	LAKE REDSTONE DEVEL	PMENT_CORP.		Harold R. Bradow, etux	W.Deed 355383	June 1967	I I	9:30 A	M	484 337	Lot 2 Jay Add. to Lake Redstone Sub., etc
and and an area of the second of the second of the second of the second of the second of the second of the second of the second of the second of the second of the second of the second of the second of the second of the second of the second of the second of the second of the second of the second of the second of the second of the second of the second of the second of the second of the second of the second of the second of the second of the second of the second of the second of the second of the second of the second of the second of the second of the second of the second of the second of the second of the second of the second of the second of the second of the second of the second of the second of the second of the second of the second of the second of the second of the second of the second of the second of the second of the second of the second of the second of the second of the second of the second of the second of the second of the second of the second of the second of the second of the second of the second of the second of the second of the second of the second of the second of the second of the second of the second of the second of the second of the second of the second of the second of the second of the second of the second of the second of the second of the second of the second of the second of the second of the second of the second of the second of the second of the second of the second of the second of the second of the second of the second of the second of the second of the second of the second of the second of the second of the second of the second of the second of the second of the second of the second of the second of the second of the second of the second of the second of the second of the second of the second of the second of the second of the second of the second of the second of the second of the second of the second of the second of the second of the second of the second of the second of the second of the second of the second of the second of the second of the second of the second of the second	LAKE REDSTONE DEVELO	PMENT CORP.	A SECTION AND THE SECTION IS COMPANIED BY A SECTION AND ASSESSMENT OF A SECTION ASSESSMENT OF A SECTION ASSESSMENT OF A SECTION ASSESSMENT OF A SECTION ASSESSMENT OF A SECTION ASSESSMENT OF A SECTION ASSESSMENT OF A SECTION ASSESSMENT OF A SECTION ASSESSMENT OF A SECTION ASSESSMENT OF A SECTION ASSESSMENT OF A SECTION ASSESSMENT OF A SECTION ASSESSMENT OF A SECTION ASSESSMENT OF A SECTION ASSESSMENT OF A SECTION ASSESSMENT OF A SECTION ASSESSMENT OF A SECTION ASSESSMENT OF A SECTION ASSESSMENT OF A SECTION ASSESSMENT OF A SECTION ASSESSMENT OF A SECTION ASSESSMENT OF A SECTION ASSESSMENT OF A SECTION ASSESSMENT OF A SECTION ASSESSMENT OF A SECTION ASSESSMENT OF A SECTION ASSESSMENT OF A SECTION ASSESSMENT OF A SECTION ASSESSMENT OF A SECTION ASSESSMENT OF A SECTION ASSESSMENT OF A SECTION ASSESSMENT OF A SECTION ASSESSMENT OF A SECTION ASSESSMENT OF A SECTION ASSESSMENT OF A SECTION ASSESSMENT OF A SECTION ASSESSMENT OF A SECTION ASSESSMENT OF A SECTION ASSESSMENT OF A SECTION ASSESSMENT OF A SECTION ASSESSMENT OF A SECTION ASSESSMENT OF A SECTION ASSESSMENT OF A SECTION ASSESSMENT OF A SECTION ASSESSMENT OF A SECTION ASSESSMENT OF A SECTION ASSESSMENT OF A SECTION ASSESSMENT OF A SECTION ASSESSMENT OF A SECTION ASSESSMENT OF A SECTION ASSESSMENT OF A SECTION ASSESSMENT OF A SECTION ASSESSMENT OF A SECTION ASSESSMENT OF A SECTION ASSESSMENT OF A SECTION ASSESSMENT OF A SECTION ASSESSMENT OF A SECTION ASSESSMENT OF A SECTION ASSESSMENT OF A SECTION ASSESSMENT OF A SECTION ASSESSMENT OF A SECTION ASSESSMENT OF A SECTION ASSESSMENT OF A SECTION ASSESSMENT OF A SECTION ASSESSMENT OF A SECTION ASSESSMENT OF A SECTION ASSESSMENT OF A SECTION ASSESSMENT OF A SECTION ASSESSMENT OF A SECTION ASSESSMENT OF A SECTION ASSESSMENT ASSESSMENT ASSESSMENT OF A SECTION ASSESSMENT ASSESSMENT ASSESSMENT ASSESSMENT ASSESSMENT ASSESSMENT ASSESSMENT ASSESSMENT ASSESSMENT ASSESSMENT ASSESSMENT ASSESSMENT ASSESSMENT ASSESSMENT ASSESSMENT ASSESSMENT ASSESSMENT ASSESSMENT ASSESSMENT ASSESSMENT ASSESSMENT ASSESSMENT ASSESSMENT ASSESSMENT	Lake_Redstone_DevCorpC		,		11:00	AM		Land_reserved_for_easements_at_Lake_Redstone.
	LAKE REDSTONE DEVELO	PMENT CORP.		John C. Mulhall, etux	W.Deed 355485		.29	10:45	AM	607 337	Lot 56 in Chickadee Add to Lake Redstone Sub.
CHARLES A COMMITTEE OF THE STATE OF THE STATE OF THE STATE OF THE STATE OF THE STATE OF THE STATE OF THE STATE OF THE STATE OF THE STATE OF THE STATE OF THE STATE OF THE STATE OF THE STATE OF THE STATE OF THE STATE OF THE STATE OF THE STATE OF THE STATE OF THE STATE OF THE STATE OF THE STATE OF THE STATE OF THE STATE OF THE STATE OF THE STATE OF THE STATE OF THE STATE OF THE STATE OF THE STATE OF THE STATE OF THE STATE OF THE STATE OF THE STATE OF THE STATE OF THE STATE OF THE STATE OF THE STATE OF THE STATE OF THE STATE OF THE STATE OF THE STATE OF THE STATE OF THE STATE OF THE STATE OF THE STATE OF THE STATE OF THE STATE OF THE STATE OF THE STATE OF THE STATE OF THE STATE OF THE STATE OF THE STATE OF THE STATE OF THE STATE OF THE STATE OF THE STATE OF THE STATE OF THE STATE OF THE STATE OF THE STATE OF THE STATE OF THE STATE OF THE STATE OF THE STATE OF THE STATE OF THE STATE OF THE STATE OF THE STATE OF THE STATE OF THE STATE OF THE STATE OF THE STATE OF THE STATE OF THE STATE OF THE STATE OF THE STATE OF THE STATE OF THE STATE OF THE STATE OF THE STATE OF THE STATE OF THE STATE OF THE STATE OF THE STATE OF THE STATE OF THE STATE OF THE STATE OF THE STATE OF THE STATE OF THE STATE OF THE STATE OF THE STATE OF THE STATE OF THE STATE OF THE STATE OF THE STATE OF THE STATE OF THE STATE OF THE STATE OF THE STATE OF THE STATE OF THE STATE OF THE STATE OF THE STATE OF THE STATE OF THE STATE OF THE STATE OF THE STATE OF THE STATE OF THE STATE OF THE STATE OF THE STATE OF THE STATE OF THE STATE OF THE STATE OF THE STATE OF THE STATE OF THE STATE OF THE STATE OF THE STATE OF THE STATE OF THE STATE OF THE STATE OF THE STATE OF THE STATE OF THE STATE OF THE STATE OF THE STATE OF THE STATE OF THE STATE OF THE STATE OF THE STATE OF THE STATE OF THE STATE OF THE STATE OF THE STATE OF THE STATE OF THE STATE OF THE STATE OF THE STATE OF THE STATE OF THE STATE OF THE STATE OF THE STATE OF THE STATE OF THE STATE OF THE STATE OF THE STATE OF THE STATE OF THE STATE OF THE STATE OF THE STATE OF THE STATE OF THE STATE OF THE STAT	LAKE REDSTONE DEVELO	PMENT CORP.		Ronald K. Goldenstern	W.Deed 355486		30	9 <b>:</b> 50 A	M.	626 337	Lot 15, Canary Add. to Lake Redstone Sub.
*	LAKE REDSTONE DEVELO			Jack Gates Holby, etux	W.Deed 355497	June 1967	30	10:30	AM		Outlot 1, Mourning Dove Add to Lake Redstone Sub.
AND THE RESIDENCE OF THE PROPERTY OF THE PROPERTY OF THE PROPERTY OF THE PROPERTY OF THE PROPERTY OF THE PROPERTY OF THE PROPERTY OF THE PROPERTY OF THE PROPERTY OF THE PROPERTY OF THE PROPERTY OF THE PROPERTY OF THE PROPERTY OF THE PROPERTY OF THE PROPERTY OF THE PROPERTY OF THE PROPERTY OF THE PROPERTY OF THE PROPERTY OF THE PROPERTY OF THE PROPERTY OF THE PROPERTY OF THE PROPERTY OF THE PROPERTY OF THE PROPERTY OF THE PROPERTY OF THE PROPERTY OF THE PROPERTY OF THE PROPERTY OF THE PROPERTY OF THE PROPERTY OF THE PROPERTY OF THE PROPERTY OF THE PROPERTY OF THE PROPERTY OF THE PROPERTY OF THE PROPERTY OF THE PROPERTY OF THE PROPERTY OF THE PROPERTY OF THE PROPERTY OF THE PROPERTY OF THE PROPERTY OF THE PROPERTY OF THE PROPERTY OF THE PROPERTY OF THE PROPERTY OF THE PROPERTY OF THE PROPERTY OF THE PROPERTY OF THE PROPERTY OF THE PROPERTY OF THE PROPERTY OF THE PROPERTY OF THE PROPERTY OF THE PROPERTY OF THE PROPERTY OF THE PROPERTY OF THE PROPERTY OF THE PROPERTY OF THE PROPERTY OF THE PROPERTY OF THE PROPERTY OF THE PROPERTY OF THE PROPERTY OF THE PROPERTY OF THE PROPERTY OF THE PROPERTY OF THE PROPERTY OF THE PROPERTY OF THE PROPERTY OF THE PROPERTY OF THE PROPERTY OF THE PROPERTY OF THE PROPERTY OF THE PROPERTY OF THE PROPERTY OF THE PROPERTY OF THE PROPERTY OF THE PROPERTY OF THE PROPERTY OF THE PROPERTY OF THE PROPERTY OF THE PROPERTY OF THE PROPERTY OF THE PROPERTY OF THE PROPERTY OF THE PROPERTY OF THE PROPERTY OF THE PROPERTY OF THE PROPERTY OF THE PROPERTY OF THE PROPERTY OF THE PROPERTY OF THE PROPERTY OF THE PROPERTY OF THE PROPERTY OF THE PROPERTY OF THE PROPERTY OF THE PROPERTY OF THE PROPERTY OF THE PROPERTY OF THE PROPERTY OF THE PROPERTY OF THE PROPERTY OF THE PROPERTY OF THE PROPERTY OF THE PROPERTY OF THE PROPERTY OF THE PROPERTY OF THE PROPERTY OF THE PROPERTY OF THE PROPERTY OF THE PROPERTY OF THE PROPERTY OF THE PROPERTY OF THE PROPERTY OF THE PROPERTY OF THE PROPERTY OF THE PROPERTY OF THE PROPERTY OF THE PROPERTY OF THE PROPERTY OF THE PROPERTY OF THE PROPERTY OF THE PROPERTY OF THE PROPE	LAKE REDSTONE DEVELO	PMENT CORP.	The state of the state of the state of the state of the state of the state of the state of the state of the state of the state of the state of the state of the state of the state of the state of the state of the state of the state of the state of the state of the state of the state of the state of the state of the state of the state of the state of the state of the state of the state of the state of the state of the state of the state of the state of the state of the state of the state of the state of the state of the state of the state of the state of the state of the state of the state of the state of the state of the state of the state of the state of the state of the state of the state of the state of the state of the state of the state of the state of the state of the state of the state of the state of the state of the state of the state of the state of the state of the state of the state of the state of the state of the state of the state of the state of the state of the state of the state of the state of the state of the state of the state of the state of the state of the state of the state of the state of the state of the state of the state of the state of the state of the state of the state of the state of the state of the state of the state of the state of the state of the state of the state of the state of the state of the state of the state of the state of the state of the state of the state of the state of the state of the state of the state of the state of the state of the state of the state of the state of the state of the state of the state of the state of the state of the state of the state of the state of the state of the state of the state of the state of the state of the state of the state of the state of the state of the state of the state of the state of the state of the state of the state of the state of the state of the state of the state of the state of the state of the state of the state of the state of the state of the state of the state of the state of the state of the state of the s	Norbert P. Ebbers, Etal	L.Cont. 355556	July 1967	i	8:30 A	ij	638 337	Lot 10, Bunting Add. to Lake Redstone Sub., etc
	LAKE REDSTONE DEVELO	PMENT CORP.		Frank W. Finn, etux	W.Deed 355557	July 1967	1	1:15	· i	701 337	Lot 35 in Swallow Add to Lake Redstone Sub. etc. Town of La Valle
	LAKE REDSTONE DEVELO	PMENT CORP.		Lawrence E. Berberich, et				1:15		337	Pt: SW4 NW4 Sec. 24, SE4 NE4 NE4 SE4 Sec. 23, T13N, R3
. • • • •	LAKE REDSTONE DEVELO	PMENT CORP.		Barbara Phinney, etal.	W.Deed	July 1967	i i	1:15	II	337	Lot 6 Canary Add to Lake Redstone Sub.
~	LAKE REDITONE DEVILO	PMENT CORP.		Jerome E. Starr, etux	W.Deed 355560	July 1967	6	1:15	PM	337	Lot 36 Cathird Add to Lake Redstone Sub., etc.
	LAKE REDSTONE DEVELO	PMENT CORP.		Maurice McGrew, etux	W.Deed 355561	July 1967		1:15	PM	706 337	Lot 16 in Falcon Add to Lake "edstone Sub. etc.
	LAKE REDSTONE DEVELO	PMENT CORP.		Allan D. Manson, etux	W.Deed 355562	July 1967	6	1:15	∘м∥	707 337	Lot 44 In Kingfisher Add to Lake Redstone Sub.
	LAKE REDSTONE DEVELO			Albert D. Stockland, etux			6	1:15	РМ	708	Lot 15 in Woodpecker Add to Lake Redstone Sub. etc.
·	LAKE REDSTONE DEVELO	PMENT CORP.	•	Robert M. Piorek, etux	W.Deed 355630		10	8:15	am    	724 338	Lot 42 in Mourning Dove Add to Lake Redstone Sub.etc
	LAKE REDSTONE DEVELO			Louren L. Lewis, etux	W.Deed 355658	July 1967		1:00			Lot 5 in Wren Add to Lake Redstone Sub. etc.
	LAKE REDSTONE DEVELO	•		Marvin O. Rutz, etux	355659	1967		10:00	ii	338	Lot 9, Chickadee Add. to Lake Redstone Shb., etc.
				Tibor A. Varhelyi	355660 i	1967	·	10:00	ij	83 338	Lot 2, Meadowlark, Add. to Lake Redstone Sub. etc.
	LAKE REDSTONE DEVELO			Roy H. Nachreiner, etux	355661	1967		10:00		338	Lot 38, Mourning Dove Add. to Lake Redstone sub etc
	LAKE REDSTONE DEVELO	· · · · · ·		Robert L. McWilliams, etux	355662	1967		10:15		86 338	Part SWaNW Sec. 12, T13N, R3E, Town of LaValle; Unddivided 1/9 Interest in Out Lot C in Goddfinch
	LAKE REDSTONE DEVELO			Robert L. McWilliams, etux	355699	1967		10:15	Ĭ.	87 338	Add. to Lake Redstone Sub.
	LAKE REDSTONE DEVELO			Bernard . Marecki, etux	W•Deed 355701	1967	]	10:15		116	Lot 37 in Cardinal Add to Lake Redstone Sub.
.	LAKE REDSTONE DEVELO	i		John H. Jerschefske, etux James J. Cotter, etux	W.Deed 355702	1967		10:15		338	Lot 39 in Kingfisher Add to Lake Redstone Sub. etc Lots 11.12.13 in Pheasant Add to Lake Redstone Suc/
				Gerald S. Hanold, etux	W.Deed 355703 W.Deed	1967		10:15 10:15		338	Lot 3 Warbler Add to Lake Redstone Sub.
	LAKE REDSTONE DEVELOP				355731	1967		1:00		338	Lot 8 Bob-0-Link Add to Lake Redstone Sub. etc.
	LAKE REDSTONE DEVELOP		·	Pernard J. Marecki, etux  Donald J. Kalas, etux	355732	1967				338	and the contract of the contract of the contract of the contract of the contract of the contract of the contract of the contract of the contract of the contract of the contract of the contract of the contract of the contract of the contract of the contract of the contract of the contract of the contract of the contract of the contract of the contract of the contract of the contract of the contract of the contract of the contract of the contract of the contract of the contract of the contract of the contract of the contract of the contract of the contract of the contract of the contract of the contract of the contract of the contract of the contract of the contract of the contract of the contract of the contract of the contract of the contract of the contract of the contract of the contract of the contract of the contract of the contract of the contract of the contract of the contract of the contract of the contract of the contract of the contract of the contract of the contract of the contract of the contract of the contract of the contract of the contract of the contract of the contract of the contract of the contract of the contract of the contract of the contract of the contract of the contract of the contract of the contract of the contract of the contract of the contract of the contract of the contract of the contract of the contract of the contract of the contract of the contract of the contract of the contract of the contract of the contract of the contract of the contract of the contract of the contract of the contract of the contract of the contract of the contract of the contract of the contract of the contract of the contract of the contract of the contract of the contract of the contract of the contract of the contract of the contract of the contract of the contract of the contract of the contract of the contract of the contract of the contract of the contract of the contract of the contract of the contract of the contract of the contract of the contract of the contract of the contract of the contra
il	LAKE REDSTONE DEVELOP	•		George Bogacz, etux	W.Deed 355733 W.Deed	1967		1:00	- 1	.338	Lot 49 in Canary Add to Lake Redstone Sub.
	LAKE REDSTONE DEVELOP			Rudolph C. Winiarski, etux	355734	1967	1 1	1:00 F		338	Lot 48 in Cathird Add to Lake Redstone Sub. etc.
	LAKE REDSTONE DEVELOP			John J. Bacik, Jr.	355735 W.Deed	1967		1:00		338	Lots 1 & 2 Heron Add to Lake Redstone Sub. etc.
ii ii	LAKE REDSTONE DEVELOP			Donald A. Towers, etux.	355736 V.Deed	1967		1:00		338	Lot 65 Mourning Dove Add to Lake Redstone Sub.
· · · · · · · · · · · · · · · · · · ·	LAKE REDSTONE DEVELOP			Michael Leban, etux	355737 W.Deed	1967		1:00	I	338	Lot 1 Pheasant Add. to Lake Redstone Sub. etc.
	LAKE REDSTONE DEVELO				355823 Land Cont.	1967	1. 1	11:35	l)	338	Lot 70 Wren Add to Lake Redstone Sub, etc.
	LAKE REDSTONE DEVELOP			Beryl R. Bodoh, etux	_355824 Land Cont.	1967		11:35		338	Lot 72 in Wren Add to Lake Redstone Sub. etc.
	LAKE REDSTONE DEVELOR			John J. Morris, etux	355829	1967 July 2		4:10		338 241	Lot 10 Chickadee Add to Lake Redstone Sub.
	LAKE REDSTONE DEVELOR	, .		John J. Morris, etux	355830 W.Deed	1967 July		4:10		338	Lot 11 Chickade e Add to Lake Redstone Sub.
	LAKE REDSTONE DEVELO			Ray J. Dennis etux	_355831 _W.Deed	1967		4:10		338	Lot 12 Chickadee Add to Lake Redstone Sub.
	LAKE REDSTONE DEVELOR	, , , , , , , , , , , , , , , , , , , ,		Edward O. Tomasek	355832 W.Deed	1967	i I	4:10	l	243 338 245	ot 17 in Chickadee Add to Lake Redstone Sub.
	AKE REDSTONE DEVELOR		Ì	Charles D. Westinicky, etux	355833 V.Deed	.,1967 July		1:10 F	ı	_338 _216	Lot 7 Goldfinch Add to Lake Redstone Sub.
	LAKE REDSTONE DEVELOR			Gottfried F. Wirtz Jr. etux	355834 W.Deed	1967 July		l:10 1		338 _247	Lot 12 Heron Add to Lake Redstone Sub.etc.
	LAKE REDSTONE DEVELOP			Gertrude Lochirco, etvir	355835 W.Deed	[ 1967		4:10	ı	<u> 338</u>	Lot 23 in Jay add to Lake Redstone Sub.
	and the second of the second of the second of the second of the second of the second of the second of the second of the second of the second of the second of the second of the second of the second of the second of the second of the second of the second of the second of the second of the second of the second of the second of the second of the second of the second of the second of the second of the second of the second of the second of the second of the second of the second of the second of the second of the second of the second of the second of the second of the second of the second of the second of the second of the second of the second of the second of the second of the second of the second of the second of the second of the second of the second of the second of the second of the second of the second of the second of the second of the second of the second of the second of the second of the second of the second of the second of the second of the second of the second of the second of the second of the second of the second of the second of the second of the second of the second of the second of the second of the second of the second of the second of the second of the second of the second of the second of the second of the second of the second of the second of the second of the second of the second of the second of the second of the second of the second of the second of the second of the second of the second of the second of the second of the second of the second of the second of the second of the second of the second of the second of the second of the second of the second of the second of the second of the second of the second of the second of the second of the second of the second of the second of the second of the second of the second of the second of the second of the second of the second of the second of the second of the second of the second of the second of the second of the second of the second of the second of the second of the second of the second of the second of the second of the second of the second o				The state of the state of the state of the state of the state of the state of the state of the state of the state of the state of the state of the state of the state of the state of the state of the state of the state of the state of the state of the state of the state of the state of the state of the state of the state of the state of the state of the state of the state of the state of the state of the state of the state of the state of the state of the state of the state of the state of the state of the state of the state of the state of the state of the state of the state of the state of the state of the state of the state of the state of the state of the state of the state of the state of the state of the state of the state of the state of the state of the state of the state of the state of the state of the state of the state of the state of the state of the state of the state of the state of the state of the state of the state of the state of the state of the state of the state of the state of the state of the state of the state of the state of the state of the state of the state of the state of the state of the state of the state of the state of the state of the state of the state of the state of the state of the state of the state of the state of the state of the state of the state of the state of the state of the state of the state of the state of the state of the state of the state of the state of the state of the state of the state of the state of the state of the state of the state of the state of the state of the state of the state of the state of the state of the state of the state of the state of the state of the state of the state of the state of the state of the state of the state of the state of the state of the state of the state of the state of the state of the state of the state of the state of the state of the state of the state of the state of the state of the state of the state of the state of the state of the state of the state of the state of the state of the state of the state of the s						

160-F

	FAULTLESS RECORD INDEX					#					Hr Gr MILLER CO. MILWAUKEE-Y-88757	
	G SURNAME	GIVEN NAMES A TO K	GIVEN NAMES L TO Z	GRANTEE	1. NO. OF INSTRUMENT 2. KIND OF INSTRUMENT	+	1 1	ECEPTIO HOUR	PART DF DAY	1. BOOK 2. PAGE	DESCRIPTION OF LANDS	•
_	LAKE REDSTONE DEVELO	OPMENT CORP.		Joseph Holubek, etux	355836 W.Deed,		24	h:10	PM		Lot 25 in Jay Add to Lake Redstone Sub.	
	LAKE REDSTONE DEVELO	PMENT CORP.		Roland G. Bermea, etux	355837 W.Deed		211	4:10	PM		Lot 6 in Robin Add to Lake Redstone Sub.	
	LAKE REDSTONE DEVELO	OPMENT CORP.		John J. Scheirich, etux	355838 W.Deed	1967 July	24	4 <b>:1</b> 0	PM	338 254	Lot 17 in Wren A'd to Lake Redstone Sub. etc.	
	LAKE REDSTONE DEVELO			Herman A. Radtke, etux	3558ЦЦ W.Deed	1967 July		9:30	AM	254 <b>338</b> <b>258</b>	Lot 4, Killdeer Add. to Lake Redstone Sub.	
	LAKE REDSTONE DEVELO			Gustav D. Held, etux	355845 W.Deed	1967		9:30	1 1	338	Lot 12, Killdeer Add. to Lake Redstone Sub.	
	LAKE REDSTONE DEVEL	OPMENT CORP		Frank Accomando, etux	356102 W•Deed	1967		1:00		338	Lot 3 Runting Add to Lake Redstone Sub. etc.	
	LAKE REDSTONE DEVELO			Gordon . Turner	356103 W.Deed	1967		1:00		338	Lot 24 in Cardinal Add to Lake Redstone Sub.	
•	LAKE REDSTONE DEVELO	, ,		Frank 5. Jalowiecki, etux	356104	1967		1:00	1 1	494 _338 _495	Lot 49 in Cathird Add to Lake Redstone Sub. etc.	
					356105 W.Deed	1967		1:00		338	Lots 66 & 67 in Goldfinch Add to Lake Redstone Sub.e	ite.
	LAKE REDSTONE DEVELO	Ì		Earl_Garrett,_etux	356106	1967		1:00		338 498	Lot 16 in Heron Add to Lake Redstone Sub. etc.	
	LAKE REDSTONE DEVELO			Roderick R. Walters, etux	W.Deed 356107	1967				338_		
	LAKE REDSTONE DEVELO			Ludwig Jordan, etux	W.Deed	Aug. 1967		1:00		. 500 338	Lot 24 in Meron Add to Lake Redstone Sub. etc.	A AND ACCOUNTS TO MAKE A WAY A A TAKE MAY COLD - ACCORDING
	· LAKE REDSTONE DEVELO	OPMENT_CORP.		Raymond A. McArthur, etux	W.Deed356109	Λug. 1967		1.00		338_	Lot 41 in Kingfisher Add to Lake Redstone Sub.	
	LAKE REDSTONE DEVEL	OPMENT_CORP.	A S C C C C C C C C C C C C C C C C C C	Rudolph F. Ohl, etux	W.Deed:	Aug 1967	1.14	1:00_	PM	503 338	Lot 42 in Kingfisher Add to Lake Redstone Sub.	and the second of the second of the second of the second of the second of the second of the second of the second of the second of the second of the second of the second of the second of the second of the second of the second of the second of the second of the second of the second of the second of the second of the second of the second of the second of the second of the second of the second of the second of the second of the second of the second of the second of the second of the second of the second of the second of the second of the second of the second of the second of the second of the second of the second of the second of the second of the second of the second of the second of the second of the second of the second of the second of the second of the second of the second of the second of the second of the second of the second of the second of the second of the second of the second of the second of the second of the second of the second of the second of the second of the second of the second of the second of the second of the second of the second of the second of the second of the second of the second of the second of the second of the second of the second of the second of the second of the second of the second of the second of the second of the second of the second of the second of the second of the second of the second of the second of the second of the second of the second of the second of the second of the second of the second of the second of the second of the second of the second of the second of the second of the second of the second of the second of the second of the second of the second of the second of the second of the second of the second of the second of the second of the second of the second of the second of the second of the second of the second of the second of the second of the second of the second of the second of the second of the second of the second of the second of the second of the second of the second of the second of the second of the second of the second of the second of the second o
	LAKE REDSTONE DEVELO	OPMENT_CORP.		Lillian J. Schweitzer	W.Deed		14	1:00_	PM	504 <b>338</b>	Lot 70 in Wren Add to Lake Redstone Sub. etc.	
_	LAKE REDSTONE DEVELO	PMENT CORP.		Robert L. Zirk, etal	L.Cont. 356140	Aug. 1967		2:40	PM	510 338	Lot 43, Falcon Add. to Lake Redstone Sub. etc	
	LAKE REDSTONE DEVELO	PMENT CORP.	· · · · · · · · · · · · · · · · · · ·	Charles R. Geboy, etux	W.Deed	Aug. 1967	16	8:50	AM	550	Lots 15 & 16 Pheasant Add. to Lake Redstone Sub etc	<b>5</b> , • • •
	LAKE REDSTONE DEVELO	OPMENT CORP.	a a to rave v ramout.	Herbert Turek, etux	11	Aug.	22	10 <b>:</b> 2 <b>0</b>	AM		Lot 33 in Kingfisher Add to Lake Redstone Sub.	
	LAKE REDSTONE DEVELO	OPMENT CORP.		John H. Richards, etux	356229 _W.Deed	Aug.	22	10:20	AM		Lot 14 Grouse Add to Lake Redstone Sub. etc.	
	LAKE REDSTONE DEVELO	PMENT CORP.		Marlyn O. Kempf, etux	356266 Land Cont.	1967 Aug.	23.	9:55	AM	681	Lots 32, 33, 34, 35, 36, 37, 38, 47, 48, 49, 50, 60, 61 & NW Lot 31 & Pt: Lot 40, Wren Add etc.	go and a community of the second of the second of the second of the second of the second of the second of the second of the second of the second of the second of the second of the second of the second of the second of the second of the second of the second of the second of the second of the second of the second of the second of the second of the second of the second of the second of the second of the second of the second of the second of the second of the second of the second of the second of the second of the second of the second of the second of the second of the second of the second of the second of the second of the second of the second of the second of the second of the second of the second of the second of the second of the second of the second of the second of the second of the second of the second of the second of the second of the second of the second of the second of the second of the second of the second of the second of the second of the second of the second of the second of the second of the second of the second of the second of the second of the second of the second of the second of the second of the second of the second of the second of the second of the second of the second of the second of the second of the second of the second of the second of the second of the second of the second of the second of the second of the second of the second of the second of the second of the second of the second of the second of the second of the second of the second of the second of the second of the second of the second of the second of the second of the second of the second of the second of the second of the second of the second of the second of the second of the second of the second of the second of the second of the second of the second of the second of the second of the second of the second of the second of the second of the second of the second of the second of the second of the second of the second of the second of the second of the second of the second of the second of the second of the second of the seco
	LAKE REDSTONE DEVELO	OPMENT CORP.		Gerald Hundrieser, etux	356304 W.Deed		28	9 <b>:</b> 25	AM		Lot 8 in Quail Add to Lake Redstone Sub. etc.	
	LAKE REDSTONE DEVELO	OPMENT CORP.		Lillian J. Schweitzer	_356332	1967 Aug. 1967	29	10:00	AM	338 7归	Lot 70 in Wren Add to Lake Redstone Sub. etc.	
	LAKE REDSTONE DEVELO			Verna Stout	356340 W.Deed	1967	29	1:00	PM	338 753	Add to Lake redstone Town of LaValle Pt: NE SW Sec. 12 Tl3N R3E & Pt:Lot 1 Mockingbird/	
	- LAKE REDSTONE DEVEL			Erwin P. Rufener, etux	356450 W.Deed	1967 Sept	1	11:50		339	Lot 20 in Chickadee Add to Lake Redstone Sub.	· · · · · · · · · · · · · · · · · · ·
-	. LAKE REDSTONE DEVELO			Delmar E. Masters, etux	356451 W.Deed	1967 Sept	1 1	11:50		339	Lot 54 Chickadee Add to Lake Redstone Sub.	
				,	356452	1967 Sept		11:50		339	Lot 5 Killdeer Add to Lake Redstone Sub.	
	LAKE REDSTONE DEVELO			Henry R. Ralston, etux	W.Deed ·	1967				339		
	LAKE REDSTONE DEVELO	OPMENT CORP		Robert D. Gray, etux	W.Deed ·	Sept 1967	1	11:50	AM	102 339	Lot 2 Pheasant Add to Lake redstone Sub. etc.	
-	LAKE REDSTONE DEVELO	PMENT CORP.	• -	Carl Hultgreen, etux	₩.Deed. 356455	Sept 1967	1 1	11:50	AM	10h 339	Lot 74 in Wren Add to Lake Redstone Sub. eta.	
	LAKE REDSTONE DEVELO		1 1 1 - 1 - 1 - 1 - 1 - 1 - 1 - 1 -	Glen W. Jackson, etux		Sept 1967	. 6	11:50	l li	339	Lot 19 in Tanager Add to Lake Redstone Sub.	
	LAKE REDSTONE DEVELO	,	~ '	Sheldon Cohen, etux	W.Deed	1967		9:55	1 1	339		and the second second second second second second second second second second second second second second second second second second second second second second second second second second second second second second second second second second second second second second second second second second second second second second second second second second second second second second second second second second second second second second second second second second second second second second second second second second second second second second second second second second second second second second second second second second second second second second second second second second second second second second second second second second second second second second second second second second second second second second second second second second second second second second second second second second second second second second second second second second second second second second second second second second second second second second second second second second second second second second second second second second second second second second second second second second second second second second second second second second second second second second second second second second second second second second second second second second second second second second second second second second second second second second second second second second second second second second second second second second second second second second second second second second second second second second second second second second second second second second second second second second second second second second second second second second second second second second second second second second second second second second second second second second second second second second second second second second second second second second second second second second second second second second second second second second second s
-	LAKE REDSTONE DEVELO	OPMENT CORP.		Joseph G. Turner, etux	W.Deed 356657	Sept. 1967		9:55	AM	<u>169</u> -339	Lot 11, Tanager Add. to Lake Redstone Sub.	
	LAKE REDSTONE DEVELO	PMENT CORP.	.,	Raymond Glug, etux	Land Con t. 356754		20	8 <b>÷</b> 30	AM		Lot 13 Warbler Add to Lake Redstone Sub. etc.	7 S NORMA - 144 D.A.F. SNOW
	LAKE REDSTONE DEVELO	PMENT CORP.		Delmar E. Masters, etal	W.Deed356755	Sept 1967		1:00	PM		Lot 54 in Chickadee Add to Lake Redstone Sub.	
	IAKE REDSTONE DEVELO	PMENT CORP.		Earl L. Garrett, etux-	W.Deed 356756		26	1:00	PM		Lots 66 & 67 Goldfinch Add to Lake Redstone Sub. etc	• ** ** *** *** *** *** *** *** *** ***
	LAKE REDSTONE DEVELO	PMENT. CORP		Thomas J. Meronek, etux	W.Deed	, ,	26	1:00	PM		Lot 31 Mourning Dove Add to Lake Redstone Sub. etc.	
	LAKE REDSTONE DEVELO	PMENT CORP.		Henry E. LaFrancis, etux	W.Deed	Sept	26	1:00	РМ	395	Lot 17 in Tanager Add to Lake Redstone Sub.	
<b> </b>	LAKE REDSTONE DEVELO	PMENT CORP.		James B. Kurtzweil, etux	356758 W.Deed	Sept	26	1:00	РМ		Lot 31 Swallow Add to Lake Redstone Sub. etc.	
	LAKE REDSTONE DEVELO	OPMENT CORP.		Anthony Sanfilip, etux	356844 W.Deed	1967 Oct.	3	9:55	AM		Lot 77 Catbird Add to Lake Redstone Sub. etc.	
	LAKĘ REDSTONE DEVELO	PMENT CORP.		Eugene H. Ekwall	356846 Land Cont.	1967 Oct. <b>196</b>		10 <b>:</b> 30	AM	339 47 <b>7</b> 339	Lot 30 in Goldfinch Add to Lake Redstone Sub. etc.	
	LAKE REDSTONE DEVELO	PMENT CORP.		Delmar E. Masters, etal	357008 W.Deed	Oct.	16	8:15	1 1	616	Lot 54, Chickadee Add. to Lake Redstone Sub.	
	LAKE REDSTONE DEVELO	PMENT CORP.		Paul M. George, etux	357009 W.Deed	1967 Oct.		8 <b>:15</b> _	AM		Lot 32, Catbird Add. to Lake Redstone Sub., etc.	
	LAKE REDSTONE DEVELO	OPMENT CORP.		Norman E. Freise, etux	357010 W.Deed	1967 Oct.	16	8:15	RM	339 619	Lot 35, Mourning Dove Add. to Lake Redstone Sub. et	ic
*	LAKE REDSTONE DEVELO	PMENT CORP.		William F. Brechlin, etux	357011	1967 Oct.			1 1	339	Lots 37 & 38, Eagle Add. to Lake Redstone Sub.	
	LAKE REDSTONE DEVELO	PMENT CORP.		Robert J. Braun, etal	_357012 W.Deed .	1967 Oct.	16	8:15	AM	339 622	Lot 16, Tanager Add. to Lake Redstone Sub.	
	LAKE REDSTONE DEVELO	PMENT CORP		Robert B. Johnson, etux	357067 Land .Cont	1967		11:45		339	Lot 3 in Martin Add to Lake Redstone Sub., etc.	
	LAKE REDSTONE DEVELO			Bernard T. O'Brien	357195 W.Deed	1967	1 1	8:45		340	Lot 5, Jay Addition to Lake Redstone Sub.	
	LAKE REDSTONE DEVELO	PMENT CORP.		Douglas C. Neilsson, etal	357196	1967 Oct.		8:45	1 1	340	Lot 54 in Bunting Add. to Lake Redstone Sub., etc	
	LAKE REDSTONE DEVELOR			Stanley V. Straza, etux	357197 W.Deed	1967 Oct.				340	Lot 17, Killdeer Add. to Lake Redstone sub., etc.	
**	TEDSTORE DEVELOR										100 1, 1111001 1100	

	FAULTLESS RECORD INDEX				I			CCCTION	1	H. G. MILLER CO., MILWAUKEE Y-88757
	SURNAME	GIVEN NAMES A TO K	GIVEN NAMES L TO Z	GRANTEE	1. NO. OF INSTRUMENT 2. KIND OF INSTRUMENT	MONTH		HOUR PAR	1. BOOF	II DESCRIPTION OF LANDS
	LAKE REDSTONE DEVELO	PMENT CORP.		Walter Weissbach, etum	357215 L.Cont. 357220	1967 0ct. 1967	27	8:30 A	340 176	
The state of the state of the state of the state of the state of the state of the state of the state of the state of the state of the state of the state of the state of the state of the state of the state of the state of the state of the state of the state of the state of the state of the state of the state of the state of the state of the state of the state of the state of the state of the state of the state of the state of the state of the state of the state of the state of the state of the state of the state of the state of the state of the state of the state of the state of the state of the state of the state of the state of the state of the state of the state of the state of the state of the state of the state of the state of the state of the state of the state of the state of the state of the state of the state of the state of the state of the state of the state of the state of the state of the state of the state of the state of the state of the state of the state of the state of the state of the state of the state of the state of the state of the state of the state of the state of the state of the state of the state of the state of the state of the state of the state of the state of the state of the state of the state of the state of the state of the state of the state of the state of the state of the state of the state of the state of the state of the state of the state of the state of the state of the state of the state of the state of the state of the state of the state of the state of the state of the state of the state of the state of the state of the state of the state of the state of the state of the state of the state of the state of the state of the state of the state of the state of the state of the state of the state of the state of the state of the state of the state of the state of the state of the state of the state of the state of the state of the state of the state of the state of the state of the state of the state of the state of the s	LAKE REDSTONE DEVELO	PMENT CORP.		Allie J. Pezall, etux	W.Deed	0ct. 1967	27	8:45 A	180 340	a the man and the contract of the contract of the contract of the contract of the contract of the contract of the contract of the contract of the contract of the contract of the contract of the contract of the contract of the contract of the contract of the contract of the contract of the contract of the contract of the contract of the contract of the contract of the contract of the contract of the contract of the contract of the contract of the contract of the contract of the contract of the contract of the contract of the contract of the contract of the contract of the contract of the contract of the contract of the contract of the contract of the contract of the contract of the contract of the contract of the contract of the contract of the contract of the contract of the contract of the contract of the contract of the contract of the contract of the contract of the contract of the contract of the contract of the contract of the contract of the contract of the contract of the contract of the contract of the contract of the contract of the contract of the contract of the contract of the contract of the contract of the contract of the contract of the contract of the contract of the contract of the contract of the contract of the contract of the contract of the contract of the contract of the contract of the contract of the contract of the contract of the contract of the contract of the contract of the contract of the contract of the contract of the contract of the contract of the contract of the contract of the contract of the contract of the contract of the contract of the contract of the contract of the contract of the contract of the contract of the contract of the contract of the contract of the contract of the contract of the contract of the contract of the contract of the contract of the contract of the contract of the contract of the contract of the contract of the contract of the contract of the contract of the contract of the contract of the contract of the contract of the contract of the contract of
	LAKE REDSTONE DEVELO	PMENT CORP.		Joyce Traber	357221 W.Deed	0ct. 1967	22	8:45 AM	181	Lot 7, Killdeer Add. to Lake Redstone Sub.
	LAKE REDSTONE DEVELO	PMENT CORP.		George H. Samuel, etux	357225 W.Deed	Oct.	30	8:20 A	18	The same playing a recommendation of the contract of the contract of the contract of the contract of the contract of the contract of the contract of the contract of the contract of the contract of the contract of the contract of the contract of the contract of the contract of the contract of the contract of the contract of the contract of the contract of the contract of the contract of the contract of the contract of the contract of the contract of the contract of the contract of the contract of the contract of the contract of the contract of the contract of the contract of the contract of the contract of the contract of the contract of the contract of the contract of the contract of the contract of the contract of the contract of the contract of the contract of the contract of the contract of the contract of the contract of the contract of the contract of the contract of the contract of the contract of the contract of the contract of the contract of the contract of the contract of the contract of the contract of the contract of the contract of the contract of the contract of the contract of the contract of the contract of the contract of the contract of the contract of the contract of the contract of the contract of the contract of the contract of the contract of the contract of the contract of the contract of the contract of the contract of the contract of the contract of the contract of the contract of the contract of the contract of the contract of the contract of the contract of the contract of the contract of the contract of the contract of the contract of the contract of the contract of the contract of the contract of the contract of the contract of the contract of the contract of the contract of the contract of the contract of the contract of the contract of the contract of the contract of the contract of the contract of the contract of the contract of the contract of the contract of the contract of the contract of the contract of the contract of the contract of the contract of the contract of the contr
• • •	LAKE REDSTONE DEVELO	PMENT CORP.		Joseph P. Zeno, etux	357349 W. Deed	1967 Nov.	3 8	8:30 AM	3140 302 340	Lot 15, Bobwhite Add. to Lake Redstone Sub.
	LAKE REDSTONE DEVELO	PMENT CORP.		Prentice A. Hurt, etux	357350 W.Deed	Nov.	3 8	8:30 AM	303	Lot 26, Magpie Add. to Lake Redstone Sub., etc
	LAKE REDSTONE DEVELO	PMENT CORP.		Peter F. Pones	357351 W.Deed	1967 Nov.	3 8	8:30 A	11 -	Lot 18, Robin Add. to Lake Redstone Sub. etc
	LAKE REDSTONE DEVELO	MENT CORP.	The monthly a sold Village's had date on Jean-ton while at	Rose M. Musachio	357387 W.Deed		7_1	.O:00 AM		Lot 50 Eagle Add to Lake Redstone Sub. Etc.
announcement of the second section of the second section of the second	LAKE REDSTONE DEVELO	PMENT_CORP.		Norbert P. Ebbers, etal	_357499 Land_Cont. _357581	1967 Nov 1967	-16 8	8:30 AM	-340 -467 -316	Lot-8-in-Killdeer Add. to Lake Redstone Sub.
	LAKE REDSTONE DEVELO	PMENT CORP.		Barbara Phinney	W.Deed 357837	Nov. 3	21	9:45 AM		Lot 11, Canary Add. to Lake Redstone Sub.
periodosis in an inclinazione de abbate in erica in anti-periodosis encentrales en from a r	LAKE REDSTONE DEVELO	PMENT CORP.	as decreased to be and a second of the second order.	Adolph C. Kaechele, etux	W.Deed 357970		12 5	9.:45. A	11	Lot 20 Kingfisher Add to Lake Redstone Sub.
meteoria de la companya de la companya de la companya de la companya de la companya de la companya de la companya de la companya de la companya de la companya de la companya de la companya de la companya de la companya de la companya de la companya de la companya de la companya de la companya de la companya de la companya de la companya de la companya de la companya de la companya de la companya de la companya de la companya de la companya de la companya de la companya de la companya de la companya de la companya de la companya de la companya de la companya de la companya de la companya de la companya del la companya de la companya de la companya de la companya de la companya de la companya de la companya de la companya de la companya de la companya de la companya de la companya de la companya de la companya de la companya de la companya de la companya de la companya de la companya de la companya de la companya de la companya de la companya de la companya de la companya de la companya de la companya de la companya de la companya de la companya de la companya de la companya de la companya de la companya de la companya de la companya de la companya de la companya de la companya de la companya de la companya de la companya de la companya de la companya de la companya de la companya de la companya de la companya de la companya de la companya de la companya de la companya de la companya de la companya de la companya de la companya de la companya de la companya de la companya de la companya de la companya de la companya de la companya de la companya de la companya de la companya de la companya de la companya de la companya de la companya de la companya de la companya de la companya de la companya de la companya de la companya de la companya de la companya de la companya de la companya de la companya de la companya de la companya de la companya de la companya de la companya de la companya de la companya de la companya de la companya de la companya de la companya de la companya de la companya de la companya de la compa	LAKE REDSTONE DEVELOP	MENT CORP.	MANAGER E SAT MANAGER PROMPT TOMBOR MET ENGINEEN HOUSE STATE COMMITTEE STATE COMMITTEE STATE COMMITTEE STATE COMMITTEE STATE COMMITTEE STATE COMMITTEE STATE COMMITTEE STATE COMMITTEE STATE COMMITTEE STATE COMMITTEE STATE COMMITTEE STATE COMMITTEE STATE COMMITTEE STATE COMMITTEE STATE COMMITTEE STATE COMMITTEE STATE COMMITTEE STATE COMMITTEE STATE COMMITTEE STATE COMMITTEE STATE COMMITTEE STATE COMMITTEE STATE COMMITTEE STATE COMMITTEE STATE COMMITTEE STATE COMMITTEE STATE COMMITTEE STATE COMMITTEE STATE COMMITTEE STATE COMMITTEE STATE COMMITTEE STATE COMMITTEE STATE COMMITTEE STATE COMMITTEE STATE COMMITTEE STATE COMMITTEE STATE COMMITTEE STATE COMMITTEE STATE COMMITTEE STATE COMMITTEE STATE COMMITTEE STATE COMMITTEE STATE COMMITTEE STATE COMMITTEE STATE COMMITTEE STATE COMMITTEE STATE COMMITTEE STATE COMMITTEE STATE COMMITTEE STATE COMMITTEE STATE COMMITTEE STATE COMMITTEE STATE COMMITTEE STATE COMMITTEE STATE COMMITTEE STATE COMMITTEE STATE COMMITTEE STATE COMMITTEE STATE COMMITTEE STATE COMMITTEE STATE COMMITTEE STATE COMMITTEE STATE COMMITTEE STATE COMMITTEE STATE COMMITTEE STATE COMMITTEE STATE COMMITTEE STATE COMMITTEE STATE COMMITTEE STATE COMMITTEE STATE COMMITTEE STATE COMMITTEE STATE COMMITTEE STATE COMMITTEE STATE COMMITTEE STATE COMMITTEE STATE COMMITTEE STATE COMMITTEE STATE COMMITTEE STATE COMMITTEE STATE COMMITTEE STATE COMMITTEE STATE COMMITTEE STATE COMMITTEE STATE COMMITTEE STATE COMMITTEE STATE COMMITTEE STATE COMMITTEE STATE COMMITTEE STATE COMMITTEE STATE COMMITTEE STATE COMMITTEE STATE COMMITTEE STATE COMMITTEE STATE COMMITTEE STATE COMMITTEE STATE COMMITTEE STATE COMMITTEE STATE COMMITTEE STATE COMMITTEE STATE COMMITTEE STATE COMMITTEE STATE COMMITTEE STATE COMMITTEE STATE COMMITTEE STATE COMMITTEE STATE COMMITTEE STATE COMMITTEE STATE COMMITTEE STATE COMMITTEE STATE COMMITTEE STATE COMMITTEE STATE COMMITTEE STATE COMMITTEE STATE COMMITTEE STATE COMMITTEE STATE COMMITTEE STATE COMMITTEE STATE COMMITTEE STATE COMMITTEE STATE COMMITTEE STATE COMMITTEE STATE COMMITTEE STATE COMMITTEE STATE C	Raymond Pearson, etal			22	8:30 A	207	Lot 71, Lake Redstone Original Sub.
Control (Control Control Control Control Control Control Control Control Control Control Control Control Control Control Control Control Control Control Control Control Control Control Control Control Control Control Control Control Control Control Control Control Control Control Control Control Control Control Control Control Control Control Control Control Control Control Control Control Control Control Control Control Control Control Control Control Control Control Control Control Control Control Control Control Control Control Control Control Control Control Control Control Control Control Control Control Control Control Control Control Control Control Control Control Control Control Control Control Control Control Control Control Control Control Control Control Control Control Control Control Control Control Control Control Control Control Control Control Control Control Control Control Control Control Control Control Control Control Control Control Control Control Control Control Control Control Control Control Control Control Control Control Control Control Control Control Control Control Control Control Control Control Control Control Control Control Control Control Control Control Control Control Control Control Control Control Control Control Control Control Control Control Control Control Control Control Control Control Control Control Control Control Control Control Control Control Control Control Control Control Control Control Control Control Control Control Control Control Control Control Control Control Control Control Control Control Control Control Control Control Control Control Control Control Control Control Control Control Control Control Control Control Control Control Control Control Control Control Control Control Control Control Control Control Control Control Control Control Control Control Control Control Control Control Control Control Control Control Control Control Control Control Control Control Control Control Control Control Control Control Control Control Control Control Contr	LAKE REDSTONE DEVELOP	MENT CORP.	Waterm Part and 187 for manufactural relationship 18 for 8 more.	Stephen C. Rajnic, etux			22_8	:30_AM	31471  208  3147	Lot 63, Catbird Add. to Lake Redstone Sub., ETC
	LAKE REDSTONE DEVELOP	MENT CORP.		Elmer G. Buhrke, etux	W.Deed	Dec.	22	8:30 AM	210	
<u> </u>	LAKE REDSTONE DEVELOP	MENT CORP.		James E. Harms, etux	358231 W.Deed	1968 Jan. 1 1968	16	10:15AM	11	Lot 25 Cardinal Add to Lake Redstone Sub.
· Commission of the commission of the commission of the commission of the commission of the commission of the commission of the commission of the commission of the commission of the commission of the commission of the commission of the commission of the commission of the commission of the commission of the commission of the commission of the commission of the commission of the commission of the commission of the commission of the commission of the commission of the commission of the commission of the commission of the commission of the commission of the commission of the commission of the commission of the commission of the commission of the commission of the commission of the commission of the commission of the commission of the commission of the commission of the commission of the commission of the commission of the commission of the commission of the commission of the commission of the commission of the commission of the commission of the commission of the commission of the commission of the commission of the commission of the commission of the commission of the commission of the commission of the commission of the commission of the commission of the commission of the commission of the commission of the commission of the commission of the commission of the commission of the commission of the commission of the commission of the commission of the commission of the commission of the commission of the commission of the commission of the commission of the commission of the commission of the commission of the commission of the commission of the commission of the commission of the commission of the commission of the commission of the commission of the commission of the commission of the commission of the commission of the commission of the commission of the commission of the commission of the commission of the commission of the commission of the commission of the commission of the commission of the commission of the commission of the commission of the commission of the commission of the commission of the commission	LAKE REDSTONE DEVELOP	MENT CORP.		Elizabeth A. Bauer	358232 .W.Deed	Jan. 1	16	10:15AM	341 467	Lot 32 in Chickadee Add to Lake Redstone Sub. etc.
The Market of the fine again, the date of the particular day has a fine and address a larger of the second of the contract of the contract of the contract of the contract of the contract of the contract of the contract of the contract of the contract of the contract of the contract of the contract of the contract of the contract of the contract of the contract of the contract of the contract of the contract of the contract of the contract of the contract of the contract of the contract of the contract of the contract of the contract of the contract of the contract of the contract of the contract of the contract of the contract of the contract of the contract of the contract of the contract of the contract of the contract of the contract of the contract of the contract of the contract of the contract of the contract of the contract of the contract of the contract of the contract of the contract of the contract of the contract of the contract of the contract of the contract of the contract of the contract of the contract of the contract of the contract of the contract of the contract of the contract of the contract of the contract of the contract of the contract of the contract of the contract of the contract of the contract of the contract of the contract of the contract of the contract of the contract of the contract of the contract of the contract of the contract of the contract of the contract of the contract of the contract of the contract of the contract of the contract of the contract of the contract of the contract of the contract of the contract of the contract of the contract of the contract of the contract of the contract of the contract of the contract of the contract of the contract of the contract of the contract of the contract of the contract of the contract of the contract of the contract of the contract of the contract of the contract of the contract of the contract of the contract of the contract of the contract of the contract of the contract of the contract of the contract of the contract of	AKE REDSTONE DEVELOP	MENT, CORP.	office a stage of additional to the stage of the stage of the stage of the stage of the stage of the stage of the stage of the stage of the stage of the stage of the stage of the stage of the stage of the stage of the stage of the stage of the stage of the stage of the stage of the stage of the stage of the stage of the stage of the stage of the stage of the stage of the stage of the stage of the stage of the stage of the stage of the stage of the stage of the stage of the stage of the stage of the stage of the stage of the stage of the stage of the stage of the stage of the stage of the stage of the stage of the stage of the stage of the stage of the stage of the stage of the stage of the stage of the stage of the stage of the stage of the stage of the stage of the stage of the stage of the stage of the stage of the stage of the stage of the stage of the stage of the stage of the stage of the stage of the stage of the stage of the stage of the stage of the stage of the stage of the stage of the stage of the stage of the stage of the stage of the stage of the stage of the stage of the stage of the stage of the stage of the stage of the stage of the stage of the stage of the stage of the stage of the stage of the stage of the stage of the stage of the stage of the stage of the stage of the stage of the stage of the stage of the stage of the stage of the stage of the stage of the stage of the stage of the stage of the stage of the stage of the stage of the stage of the stage of the stage of the stage of the stage of the stage of the stage of the stage of the stage of the stage of the stage of the stage of the stage of the stage of the stage of the stage of the stage of the stage of the stage of the stage of the stage of the stage of the stage of the stage of the stage of the stage of the stage of the stage of the stage of the stage of the stage of the stage of the stage of the stage of the stage of the stage of the stage of the stage of the stage of the stage of the stage of the stage of the stage of the stage of	Edward S. Francis, etux	358233 W.Deed		16	10:15AM	44 - 4 -	Lot 20 Heron Add to Lake Redstone Sub. etc.
The state of the data and another the statement of the state of the state of the state of the state of the state of the state of the state of the state of the state of the state of the state of the state of the state of the state of the state of the state of the state of the state of the state of the state of the state of the state of the state of the state of the state of the state of the state of the state of the state of the state of the state of the state of the state of the state of the state of the state of the state of the state of the state of the state of the state of the state of the state of the state of the state of the state of the state of the state of the state of the state of the state of the state of the state of the state of the state of the state of the state of the state of the state of the state of the state of the state of the state of the state of the state of the state of the state of the state of the state of the state of the state of the state of the state of the state of the state of the state of the state of the state of the state of the state of the state of the state of the state of the state of the state of the state of the state of the state of the state of the state of the state of the state of the state of the state of the state of the state of the state of the state of the state of the state of the state of the state of the state of the state of the state of the state of the state of the state of the state of the state of the state of the state of the state of the state of the state of the state of the state of the state of the state of the state of the state of the state of the state of the state of the state of the state of the state of the state of the state of the state of the state of the state of the state of the state of the state of the state of the state of the state of the state of the state of the state of the state of the state of the state of the state of the state of the state of the state of the state of the state of the state of the state of the state of the st	AKE REDSTONE DEVELOP	MENT CORP.		Tomas E. Markvaldas, etux	W•Deed 358288		16	10:15AM	1470 1470	Lot 19 Mockingbird Add to Lake Redstone Sub.
The second second second second second second second second second second second second second second second second second second second second second second second second second second second second second second second second second second second second second second second second second second second second second second second second second second second second second second second second second second second second second second second second second second second second second second second second second second second second second second second second second second second second second second second second second second second second second second second second second second second second second second second second second second second second second second second second second second second second second second second second second second second second second second second second second second second second second second second second second second second second second second second second second second second second second second second second second second second second second second second second second second second second second second second second second second second second second second second second second second second second second second second second second second second second second second second second second second second second second second second second second second second second second second second second second second second second second second second second second second second second second second second second second second second second second second second second second second second second second second second second second second second second second second second second second second second second second second second second second second second second second second second second second second second second second second second second second second second second second second second second second second second second second second second second second second second secon	LAKE REDSTONE DEVELO	PMENT CORP.		Robert C. Baker, etux	W•Deed 358385	Jan. 1968	22	1:00 PM	515 341	Lot 2, Robin Add. to Lake Redstone Sub.
	LAKE REDSTONE DEVELO	PMENT CORP.		Frank J. Loucka etux	W.Deed 358386		31 ]	11:05 AI		Lot 2 Bobwhite Add to Lake Redstone Sub.
A STATE OF THE STATE OF THE STATE OF THE STATE OF THE STATE OF THE STATE OF THE STATE OF THE STATE OF THE STATE OF THE STATE OF THE STATE OF THE STATE OF THE STATE OF THE STATE OF THE STATE OF THE STATE OF THE STATE OF THE STATE OF THE STATE OF THE STATE OF THE STATE OF THE STATE OF THE STATE OF THE STATE OF THE STATE OF THE STATE OF THE STATE OF THE STATE OF THE STATE OF THE STATE OF THE STATE OF THE STATE OF THE STATE OF THE STATE OF THE STATE OF THE STATE OF THE STATE OF THE STATE OF THE STATE OF THE STATE OF THE STATE OF THE STATE OF THE STATE OF THE STATE OF THE STATE OF THE STATE OF THE STATE OF THE STATE OF THE STATE OF THE STATE OF THE STATE OF THE STATE OF THE STATE OF THE STATE OF THE STATE OF THE STATE OF THE STATE OF THE STATE OF THE STATE OF THE STATE OF THE STATE OF THE STATE OF THE STATE OF THE STATE OF THE STATE OF THE STATE OF THE STATE OF THE STATE OF THE STATE OF THE STATE OF THE STATE OF THE STATE OF THE STATE OF THE STATE OF THE STATE OF THE STATE OF THE STATE OF THE STATE OF THE STATE OF THE STATE OF THE STATE OF THE STATE OF THE STATE OF THE STATE OF THE STATE OF THE STATE OF THE STATE OF THE STATE OF THE STATE OF THE STATE OF THE STATE OF THE STATE OF THE STATE OF THE STATE OF THE STATE OF THE STATE OF THE STATE OF THE STATE OF THE STATE OF THE STATE OF THE STATE OF THE STATE OF THE STATE OF THE STATE OF THE STATE OF THE STATE OF THE STATE OF THE STATE OF THE STATE OF THE STATE OF THE STATE OF THE STATE OF THE STATE OF THE STATE OF THE STATE OF THE STATE OF THE STATE OF THE STATE OF THE STATE OF THE STATE OF THE STATE OF THE STATE OF THE STATE OF THE STATE OF THE STATE OF THE STATE OF THE STATE OF THE STATE OF THE STATE OF THE STATE OF THE STATE OF THE STATE OF THE STATE OF THE STATE OF THE STATE OF THE STATE OF THE STATE OF THE STATE OF THE STATE OF THE STATE OF THE STATE OF THE STATE OF THE STATE OF THE STATE OF THE STATE OF THE STATE OF THE STATE OF THE STATE OF THE STATE OF THE STATE OF THE STATE OF THE STATE OF THE STATE OF THE STA	LAKE REDSTONE DEVELO	PMENT CORP.	., ., ,, , , , , , , , , , , , , , , ,	Harold C. Elliott, etux	W.Deed 358387	Jan. 3	31 ]	11 <b>:</b> 05 AI		Lots 31,32, & 33 Bunting Add to Lake Redstone Subjet
	LAKE REDSTONE DEVELO	PMENT, CORP.		Joseph L. Chada, etux.	W.Deed 358388	_,	31 1	1:05 AM		Lot 11 Loon Add to Lake Redstone Sub. etc.  Lots-20, 21, 4 22 in Magpie Add to Lake Redstone
	LAKE REDSTONE DEVELO	PMENT_CORP.	· • - "	Elgin E. Granstrom, etux	W.Deed358389		31 17	1:05 AM		Sub. etc.
THE SALE HOUSE IN SEC. A SAME SEC. OF SEC. OF SEC. OF SEC. OF SEC. OF SEC. OF SEC. OF SEC. OF SEC. OF SEC. OF SEC. OF SEC. OF SEC. OF SEC. OF SEC. OF SEC. OF SEC. OF SEC. OF SEC. OF SEC. OF SEC. OF SEC. OF SEC. OF SEC. OF SEC. OF SEC. OF SEC. OF SEC. OF SEC. OF SEC. OF SEC. OF SEC. OF SEC. OF SEC. OF SEC. OF SEC. OF SEC. OF SEC. OF SEC. OF SEC. OF SEC. OF SEC. OF SEC. OF SEC. OF SEC. OF SEC. OF SEC. OF SEC. OF SEC. OF SEC. OF SEC. OF SEC. OF SEC. OF SEC. OF SEC. OF SEC. OF SEC. OF SEC. OF SEC. OF SEC. OF SEC. OF SEC. OF SEC. OF SEC. OF SEC. OF SEC. OF SEC. OF SEC. OF SEC. OF SEC. OF SEC. OF SEC. OF SEC. OF SEC. OF SEC. OF SEC. OF SEC. OF SEC. OF SEC. OF SEC. OF SEC. OF SEC. OF SEC. OF SEC. OF SEC. OF SEC. OF SEC. OF SEC. OF SEC. OF SEC. OF SEC. OF SEC. OF SEC. OF SEC. OF SEC. OF SEC. OF SEC. OF SEC. OF SEC. OF SEC. OF SEC. OF SEC. OF SEC. OF SEC. OF SEC. OF SEC. OF SEC. OF SEC. OF SEC. OF SEC. OF SEC. OF SEC. OF SEC. OF SEC. OF SEC. OF SEC. OF SEC. OF SEC. OF SEC. OF SEC. OF SEC. OF SEC. OF SEC. OF SEC. OF SEC. OF SEC. OF SEC. OF SEC. OF SEC. OF SEC. OF SEC. OF SEC. OF SEC. OF SEC. OF SEC. OF SEC. OF SEC. OF SEC. OF SEC. OF SEC. OF SEC. OF SEC. OF SEC. OF SEC. OF SEC. OF SEC. OF SEC. OF SEC. OF SEC. OF SEC. OF SEC. OF SEC. OF SEC. OF SEC. OF SEC. OF SEC. OF SEC. OF SEC. OF SEC. OF SEC. OF SEC. OF SEC. OF SEC. OF SEC. OF SEC. OF SEC. OF SEC. OF SEC. OF SEC. OF SEC. OF SEC. OF SEC. OF SEC. OF SEC. OF SEC. OF SEC. OF SEC. OF SEC. OF SEC. OF SEC. OF SEC. OF SEC. OF SEC. OF SEC. OF SEC. OF SEC. OF SEC. OF SEC. OF SEC. OF SEC. OF SEC. OF SEC. OF SEC. OF SEC. OF SEC. OF SEC. OF SEC. OF SEC. OF SEC. OF SEC. OF SEC. OF SEC. OF SEC. OF SEC. OF SEC. OF SEC. OF SEC. OF SEC. OF SEC. OF SEC. OF SEC. OF SEC. OF SEC. OF SEC. OF SEC. OF SEC. OF SEC. OF SEC. OF SEC. OF SEC. OF SEC. OF SEC. OF SEC. OF SEC. OF SEC. OF SEC. OF SEC. OF SEC. OF SEC. OF SEC. OF SEC. OF SEC. OF SEC. OF SEC. OF SEC. OF SEC. OF SEC. OF SEC. OF SEC. OF SEC. OF SEC. OF SEC. OF SEC. OF SEC. OF SEC. OF SEC. OF SEC. OF SEC. OF SEC. OF SEC. OF SEC. OF SEC. OF	LAKE REDSTONE DEVELO	PMENT CORP.		Prentice A. Hurt, etux	W.Deed		31 13	1:05 AM		Lots 24 & 25 Magpie Add to Lake Redstone Sub. etc.
	LAKE REDSTONE DEVELO	PMENT CORP.		Joseph H. Sammon Jr. etux	W.Deed 358391		311	11:05 AI		Lot 16 Quail Add to Lake Redstone Sub. etc.
The committee of the second of the second of the second of the second of the second of the second of the second of the second of the second of the second of the second of the second of the second of the second of the second of the second of the second of the second of the second of the second of the second of the second of the second of the second of the second of the second of the second of the second of the second of the second of the second of the second of the second of the second of the second of the second of the second of the second of the second of the second of the second of the second of the second of the second of the second of the second of the second of the second of the second of the second of the second of the second of the second of the second of the second of the second of the second of the second of the second of the second of the second of the second of the second of the second of the second of the second of the second of the second of the second of the second of the second of the second of the second of the second of the second of the second of the second of the second of the second of the second of the second of the second of the second of the second of the second of the second of the second of the second of the second of the second of the second of the second of the second of the second of the second of the second of the second of the second of the second of the second of the second of the second of the second of the second of the second of the second of the second of the second of the second of the second of the second of the second of the second of the second of the second of the second of the second of the second of the second of the second of the second of the second of the second of the second of the second of the second of the second of the second of the second of the second of the second of the second of the second of the second of the second of the second of the second of the second of the second of the second of the second of the second of the second of the second of the second of	LAKE REDSTONE DEVELO	PMENT CORP.		Anthony Leitner, etux	W•Deed 358392	,	31   1	11:05 AI		Lot 6h in Wren Add to Lake Redstone Sub. etc.
THE PROPERTY OF THE CONTRACT AND AND ADMINISTRATION OF THE CONTRACT OF THE CONTRACT OF THE CONTRACT OF THE CONTRACT OF THE CONTRACT OF THE CONTRACT OF THE CONTRACT OF THE CONTRACT OF THE CONTRACT OF THE CONTRACT OF THE CONTRACT OF THE CONTRACT OF THE CONTRACT OF THE CONTRACT OF THE CONTRACT OF THE CONTRACT OF THE CONTRACT OF THE CONTRACT OF THE CONTRACT OF THE CONTRACT OF THE CONTRACT OF THE CONTRACT OF THE CONTRACT OF THE CONTRACT OF THE CONTRACT OF THE CONTRACT OF THE CONTRACT OF THE CONTRACT OF THE CONTRACT OF THE CONTRACT OF THE CONTRACT OF THE CONTRACT OF THE CONTRACT OF THE CONTRACT OF THE CONTRACT OF THE CONTRACT OF THE CONTRACT OF THE CONTRACT OF THE CONTRACT OF THE CONTRACT OF THE CONTRACT OF THE CONTRACT OF THE CONTRACT OF THE CONTRACT OF THE CONTRACT OF THE CONTRACT OF THE CONTRACT OF THE CONTRACT OF THE CONTRACT OF THE CONTRACT OF THE CONTRACT OF THE CONTRACT OF THE CONTRACT OF THE CONTRACT OF THE CONTRACT OF THE CONTRACT OF THE CONTRACT OF THE CONTRACT OF THE CONTRACT OF THE CONTRACT OF THE CONTRACT OF THE CONTRACT OF THE CONTRACT OF THE CONTRACT OF THE CONTRACT OF THE CONTRACT OF THE CONTRACT OF THE CONTRACT OF THE CONTRACT OF THE CONTRACT OF THE CONTRACT OF THE CONTRACT OF THE CONTRACT OF THE CONTRACT OF THE CONTRACT OF THE CONTRACT OF THE CONTRACT OF THE CONTRACT OF THE CONTRACT OF THE CONTRACT OF THE CONTRACT OF THE CONTRACT OF THE CONTRACT OF THE CONTRACT OF THE CONTRACT OF THE CONTRACT OF THE CONTRACT OF THE CONTRACT OF THE CONTRACT OF THE CONTRACT OF THE CONTRACT OF THE CONTRACT OF THE CONTRACT OF THE CONTRACT OF THE CONTRACT OF THE CONTRACT OF THE CONTRACT OF THE CONTRACT OF THE CONTRACT OF THE CONTRACT OF THE CONTRACT OF THE CONTRACT OF THE CONTRACT OF THE CONTRACT OF THE CONTRACT OF THE CONTRACT OF THE CONTRACT OF THE CONTRACT OF THE CONTRACT OF THE CONTRACT OF THE CONTRACT OF THE CONTRACT OF THE CONTRACT OF THE CONTRACT OF THE CONTRACT OF THE CONTRACT OF THE CONTRACT OF THE CONTRACT OF THE CONTRACT OF THE CONTRACT OF THE CONTRACT OF THE CONTRACT OF THE CONTRACT OF THE CONTRACT OF THE CON	LAKE REDSTONE DEVELO	1	er er geste dendere by e e de de designe de e	John H. Nanninga, Jr. etux	W.Deed 358537	Jan. 3	31. ]	11:05 AI	1 629 1 342	
	LAKE REDSTONE DEVELO		A HA PERSONAL MENTAL AND A SECOND STATE OF THE	Peter P. Nile, etux	W.Deed 358538	Feb. 1968	,	LO:115 AM	342	The second second second second second second second second second second second second second second second second second second second second second second second second second second second second second second second second second second second second second second second second second second second second second second second second second second second second second second second second second second second second second second second second second second second second second second second second second second second second second second second second second second second second second second second second second second second second second second second second second second second second second second second second second second second second second second second second second second second second second second second second second second second second second second second second second second second second second second second second second second second second second second second second second second second second second second second second second second second second second second second second second second second second second second second second second second second second second second second second second second second second second second second second second second second second second second second second second second second second second second second second second second second second second second second second second second second second second second second second second second second second second second second second second second second second second second second second second second second second second second second second second second second second second second second second second second second second second second second second second second second second second second second second second second second second second second second second second second second second second second second second second second second second second second second second second second second secon
and the second second second second second second second second second second second second second second second second second second second second second second second second second second second second second second second second second second second second second second second second second second second second second second second second second second second second second second second second second second second second second second second second second second second second second second second second second second second second second second second second second second second second second second second second second second second second second second second second second second second second second second second second second second second second second second second second second second second second second second second second second second second second second second second second second second second second second second second second second second second second second second second second second second second second second second second second second second second second second second second second second second second second second second second second second second second second second second second second second second second second second second second second second second second second second second second second second second second second second second second second second second second second second second second second second second second second second second second second second second second second second second second second second second second second second second second second second second second second second second second second second second second second second second second second second second second second second second second second second second second second second second second second second second second second second second second second second second second second second second second second second second second second second second second second second second second s	LAKE REDSTONE DEVELOR			James L. Norwood, etux	W.Deed 358539	1968	- 1	LO:45 AT	342	THE RESIDENCE OF THE PARTY OF THE PARTY OF THE PARTY OF THE PARTY OF THE PARTY OF THE PARTY OF THE PARTY OF THE PARTY OF THE PARTY OF THE PARTY OF THE PARTY OF THE PARTY OF THE PARTY OF THE PARTY OF THE PARTY OF THE PARTY OF THE PARTY OF THE PARTY OF THE PARTY OF THE PARTY OF THE PARTY OF THE PARTY OF THE PARTY OF THE PARTY OF THE PARTY OF THE PARTY OF THE PARTY OF THE PARTY OF THE PARTY OF THE PARTY OF THE PARTY OF THE PARTY OF THE PARTY OF THE PARTY OF THE PARTY OF THE PARTY OF THE PARTY OF THE PARTY OF THE PARTY OF THE PARTY OF THE PARTY OF THE PARTY OF THE PARTY OF THE PARTY OF THE PARTY OF THE PARTY OF THE PARTY OF THE PARTY OF THE PARTY OF THE PARTY OF THE PARTY OF THE PARTY OF THE PARTY OF THE PARTY OF THE PARTY OF THE PARTY OF THE PARTY OF THE PARTY OF THE PARTY OF THE PARTY OF THE PARTY OF THE PARTY OF THE PARTY OF THE PARTY OF THE PARTY OF THE PARTY OF THE PARTY OF THE PARTY OF THE PARTY OF THE PARTY OF THE PARTY OF THE PARTY OF THE PARTY OF THE PARTY OF THE PARTY OF THE PARTY OF THE PARTY OF THE PARTY OF THE PARTY OF THE PARTY OF THE PARTY OF THE PARTY OF THE PARTY OF THE PARTY OF THE PARTY OF THE PARTY OF THE PARTY OF THE PARTY OF THE PARTY OF THE PARTY OF THE PARTY OF THE PARTY OF THE PARTY OF THE PARTY OF THE PARTY OF THE PARTY OF THE PARTY OF THE PARTY OF THE PARTY OF THE PARTY OF THE PARTY OF THE PARTY OF THE PARTY OF THE PARTY OF THE PARTY OF THE PARTY OF THE PARTY OF THE PARTY OF THE PARTY OF THE PARTY OF THE PARTY OF THE PARTY OF THE PARTY OF THE PARTY OF THE PARTY OF THE PARTY OF THE PARTY OF THE PARTY OF THE PARTY OF THE PARTY OF THE PARTY OF THE PARTY OF THE PARTY OF THE PARTY OF THE PARTY OF THE PARTY OF THE PARTY OF THE PARTY OF THE PARTY OF THE PARTY OF THE PARTY OF THE PARTY OF THE PARTY OF THE PARTY OF THE PARTY OF THE PARTY OF THE PARTY OF THE PARTY OF THE PARTY OF THE PARTY OF THE PARTY OF THE PARTY OF THE PARTY OF THE PARTY OF THE PARTY OF THE PARTY OF THE PARTY OF THE PARTY OF THE PARTY OF THE PARTY OF THE PARTY OF THE PARTY OF THE PARTY OF THE PARTY OF THE PARTY OF THE PARTY OF T
	LAKE REDSTONE DEVELOR			Robert E. Zimmerman, etux  John G. Medema, etux	W.Deed 358540	1968		LO:45 A1	_342	
	LAKE REDSTONE DEVELO			Eugene H. Ekwall	W.Deed 358541	1968		LO:45 AN	342	
				Richard F. Adamick, etux	W.Deed 358542	1968	İ	LO:45 AI	342	
A STATE OF THE STATE OF THE STATE OF THE STATE OF THE STATE OF THE STATE OF THE STATE OF THE STATE OF THE STATE OF THE STATE OF THE STATE OF THE STATE OF THE STATE OF THE STATE OF THE STATE OF THE STATE OF THE STATE OF THE STATE OF THE STATE OF THE STATE OF THE STATE OF THE STATE OF THE STATE OF THE STATE OF THE STATE OF THE STATE OF THE STATE OF THE STATE OF THE STATE OF THE STATE OF THE STATE OF THE STATE OF THE STATE OF THE STATE OF THE STATE OF THE STATE OF THE STATE OF THE STATE OF THE STATE OF THE STATE OF THE STATE OF THE STATE OF THE STATE OF THE STATE OF THE STATE OF THE STATE OF THE STATE OF THE STATE OF THE STATE OF THE STATE OF THE STATE OF THE STATE OF THE STATE OF THE STATE OF THE STATE OF THE STATE OF THE STATE OF THE STATE OF THE STATE OF THE STATE OF THE STATE OF THE STATE OF THE STATE OF THE STATE OF THE STATE OF THE STATE OF THE STATE OF THE STATE OF THE STATE OF THE STATE OF THE STATE OF THE STATE OF THE STATE OF THE STATE OF THE STATE OF THE STATE OF THE STATE OF THE STATE OF THE STATE OF THE STATE OF THE STATE OF THE STATE OF THE STATE OF THE STATE OF THE STATE OF THE STATE OF THE STATE OF THE STATE OF THE STATE OF THE STATE OF THE STATE OF THE STATE OF THE STATE OF THE STATE OF THE STATE OF THE STATE OF THE STATE OF THE STATE OF THE STATE OF THE STATE OF THE STATE OF THE STATE OF THE STATE OF THE STATE OF THE STATE OF THE STATE OF THE STATE OF THE STATE OF THE STATE OF THE STATE OF THE STATE OF THE STATE OF THE STATE OF THE STATE OF THE STATE OF THE STATE OF THE STATE OF THE STATE OF THE STATE OF THE STATE OF THE STATE OF THE STATE OF THE STATE OF THE STATE OF THE STATE OF THE STATE OF THE STATE OF THE STATE OF THE STATE OF THE STATE OF THE STATE OF THE STATE OF THE STATE OF THE STATE OF THE STATE OF THE STATE OF THE STATE OF THE STATE OF THE STATE OF THE STATE OF THE STATE OF THE STATE OF THE STATE OF THE STATE OF THE STATE OF THE STATE OF THE STATE OF THE STATE OF THE STATE OF THE STATE OF THE STATE OF THE STATE OF THE STATE OF THE STA	LAKE REDSTONE DEVELOR			Andrew Santeralli	W.Deed 358543	1968		LO:45 A1	342	
1 1/ 10 T T T T T T T T T T T T T T T T T T	LAKE REDSTONE DEVELOR			Howard G. Davidson, etux	W.Deed 358544	1968		LO:45 AI	342	
					W.Deed 358557	1968		10:45 AI	342	
	LAKE REDSTONE DEVELO LAKE REDSTONE DEVELO			Robert W. Arndt  John S. Landschulz, etux	W.Deed 358586	1968		8:30 AM	342	
, and an extension of the contract of the contract of the contract of the contract of the contract of the contract of the contract of the contract of the contract of the contract of the contract of the contract of the contract of the contract of the contract of the contract of the contract of the contract of the contract of the contract of the contract of the contract of the contract of the contract of the contract of the contract of the contract of the contract of the contract of the contract of the contract of the contract of the contract of the contract of the contract of the contract of the contract of the contract of the contract of the contract of the contract of the contract of the contract of the contract of the contract of the contract of the contract of the contract of the contract of the contract of the contract of the contract of the contract of the contract of the contract of the contract of the contract of the contract of the contract of the contract of the contract of the contract of the contract of the contract of the contract of the contract of the contract of the contract of the contract of the contract of the contract of the contract of the contract of the contract of the contract of the contract of the contract of the contract of the contract of the contract of the contract of the contract of the contract of the contract of the contract of the contract of the contract of the contract of the contract of the contract of the contract of the contract of the contract of the contract of the contract of the contract of the contract of the contract of the contract of the contract of the contract of the contract of the contract of the contract of the contract of the contract of the contract of the contract of the contract of the contract of the contract of the contract of the contract of the contract of the contract of the contract of the contract of the contract of the contract of the contract of the contract of the contract of the contract of the contract of the contract of the contract of the cont	** ***	.,			358587	1968	- 1	.:00 PM	342	
and the second second second second second second second second second second second second second second second second second second second second second second second second second second second second second second second second second second second second second second second second second second second second second second second second second second second second second second second second second second second second second second second second second second second second second second second second second second second second second second second second second second second second second second second second second second second second second second second second second second second second second second second second second second second second second second second second second second second second second second second second second second second second second second second second second second second second second second second second second second second second second second second second second second second second second second second second second second second second second second second second second second second second second second second second second second second second second second second second second second second second second second second second second second second second second second second second second second second second second second second second second second second second second second second second second second second second second second second second second second second second second second second second second second second second second second second second second second second second second second second second second second second second second second second second second second second second second second second second second second second second second second second second second second second second second second second second second second second second second second second second second second second second second second second second second second second s	LAKE REDSTONE DEVELO	,		Jane C. Biewenga Beatrice L. Davis	358588	1968	.	1:00 PM	342	
	LAKE REDSTONE DEVELO			Edward H. Nielsen	358589	1968		1:00 PM	1 342	
	LAKE REDSTONE DEVELO			Chester H. Hoelke, etux	W.Deed 358590 W.Deed	1968		1:00 PM 1:00 PM	342	Lot 17, Bluebird Add. to Lake Redstone Sub.  Lot 80, Catbird Add. to Lake Redstone Sub., etc
	LAKE REDSTONE DEVELO			William W. Townsend, etux	358591	1968	Ī	1:00 PM	342	MARIA DE AMERICANISTA DE LA COMPANSA DE LA CAMBRICA DE LA CAMBRICA DE LA CAMBRICA DE LA CAMBRICA DE LA CAMBRICA DE LA CAMBRICA DE LA CAMBRICA DE LA CAMBRICA DE LA CAMBRICA DE LA CAMBRICA DE LA CAMBRICA DE LA CAMBRICA DE LA CAMBRICA DE LA CAMBRICA DE LA CAMBRICA DE LA CAMBRICA DE LA CAMBRICA DE LA CAMBRICA DE LA CAMBRICA DE LA CAMBRICA DE LA CAMBRICA DE LA CAMBRICA DE LA CAMBRICA DE LA CAMBRICA DE LA CAMBRICA DE LA CAMBRICA DE LA CAMBRICA DE LA CAMBRICA DE LA CAMBRICA DE LA CAMBRICA DE LA CAMBRICA DE LA CAMBRICA DE LA CAMBRICA DE LA CAMBRICA DE LA CAMBRICA DE LA CAMBRICA DE LA CAMBRICA DE LA CAMBRICA DE LA CAMBRICA DE LA CAMBRICA DEL CAMBRICA DE LA CAMBRICA DE LA CAMBRICA DE LA CAMBRICA DE LA CAMBRICA DE LA CAMBRICA DE LA CAMBRICA DE LA CAMBRICA DE LA CAMBRICA DE LA CAMBRICA DE LA CAMBRICA DE LA CAMBRICA DE LA CAMBRICA DEL CAMBRICA DE LA CAMBRICA DE LA CAMBRICA DE LA CAMBRICA DE LA CAMBRICA DE LA CAMBRICA DE LA CAMBRICA DE LA CAMBRICA DE LA CAMBRICA DE LA CAMBRICA DE LA CAMBRICA DE LA CAMBRICA DE LA CAMBRICA DE LA CAMBRICA DE LA CAMBRICA DE LA CAMBRICA DE LA CAMBRICA DE LA CAMBRICA DE LA CAMBRICA DE LA CAMBRICA DE LA CAMBRICA DE LA CAMBRICA DE LA CAMBRICA DE LA CAMBRICA DE LA CAMBRICA DE LA CAMBRICA DE LA CAMBRICA DE LA CAMBRICA DE LA CAMBRICA DE LA CAMBRICA DE LA CAMBRICA DE LA CAMBRICA DE LA CAMBRICA DE LA CAMBRICA DE LA CAMBRICA DE LA CAMBRICA DE LA CAMBRICA DE LA CAMBRICA DE LA CAMBRICA DE LA CAMBRICA DE LA CAMBRICA DE LA CAMBRICA DE LA CAMBRICA DE LA CAMBRICA DE LA CAMBRICA DE LA CAMBRICA DEL CAMBRICA DEL CAMBRICA DEL CAMBRICA DEL CAMBRICA DEL CAMBRICA DEL CAMBRICA DEL CAMBRICA DEL CAMBRICA DEL CAMBRICA DEL CAMBRICA DEL CAMBRICA DEL CAMBRICA DEL CAMBRICA DEL CAMBRICA DEL CAMBRICA DEL CAMBRICA DEL CAMBRICA DEL CAMBRICA DEL CAMBRICA DEL CAMBRICA DEL CAMBRICA DEL CAMBRICA DEL CAMBRICA DEL CAMBRICA DEL CAMBRICA DEL CAMBRICA DEL CAMBRICA DEL CAMBRICA DEL CAMBRICA DEL CAMBRICA DEL CAMBRICA DEL CAMBRICA DEL CAMBRICA DEL CAMBRICA DEL CAMBRICA DEL CAMBRICA DEL CAMBRICA DEL CAMBRICA DEL CAMBRICA DEL CAMBRICA DEL CAMB
	LAKE REDSTONE DEVELO			Bradford F. Lescher, etux	358592	1968 Feb. 1	İ		342	
	LAKE REDSTONE DEVELO			Harry R. Tomaras, etux	W.Deed 358593 W.Deed	1968	13	1:00 PM 1:00 PM	342 110	- 0 T - 4 O   O - 7 3 O 2 15 A 3 3 A - T - 3 → D → 3 · · + · · · · · O − 1 · · · · · + 1
And the second section of the second section of the second section of the section of the section of the section of the section of the section of the section of the section of the section of the section of the section of the section of the section of the section of the section of the section of the section of the section of the section of the section of the section of the section of the section of the section of the section of the section of the section of the section of the section of the section of the section of the section of the section of the section of the section of the section of the section of the section of the section of the section of the section of the section of the section of the section of the section of the section of the section of the section of the section of the section of the section of the section of the section of the section of the section of the section of the section of the section of the section of the section of the section of the section of the section of the section of the section of the section of the section of the section of the section of the section of the section of the section of the section of the section of the section of the section of the section of the section of the section of the section of the section of the section of the section of the section of the section of the section of the section of the section of the section of the section of the section of the section of the section of the section of the section of the section of the section of the section of the section of the section of the section of the section of the section of the section of the section of the section of the section of the section of the section of the section of the section of the section of the section of the section of the section of the section of the section of the section of the section of the section of the section of the section of the section of the section of the section of the section of the section of the section of the section of the section of the section of the section of the section	LAKE REDSTONE DEVELO			Wilfred R. Moser, etux	358594 W.Deed	1968		1:00 PM	342	The state of the state of the state of the state of the state of the state of the state of the state of the state of the state of the state of the state of the state of the state of the state of the state of the state of the state of the state of the state of the state of the state of the state of the state of the state of the state of the state of the state of the state of the state of the state of the state of the state of the state of the state of the state of the state of the state of the state of the state of the state of the state of the state of the state of the state of the state of the state of the state of the state of the state of the state of the state of the state of the state of the state of the state of the state of the state of the state of the state of the state of the state of the state of the state of the state of the state of the state of the state of the state of the state of the state of the state of the state of the state of the state of the state of the state of the state of the state of the state of the state of the state of the state of the state of the state of the state of the state of the state of the state of the state of the state of the state of the state of the state of the state of the state of the state of the state of the state of the state of the state of the state of the state of the state of the state of the state of the state of the state of the state of the state of the state of the state of the state of the state of the state of the state of the state of the state of the state of the state of the state of the state of the state of the state of the state of the state of the state of the state of the state of the state of the state of the state of the state of the state of the state of the state of the state of the state of the state of the state of the state of the state of the state of the state of the state of the state of the state of the state of the state of the state of the state of the state of the state of the state of the state of the state of the state of the s
	LAKE REDSTONE DEVELO			James Y. Lawrence, etux	358595	1968		:00 PM	342	THE RESIDENCE AND THE PROPERTY OF A SAME AND ADDRESS OF A SAME AND ADDRESS OF A SAME AND ADDRESS OF A SAME AND ADDRESS OF A SAME AND ADDRESS OF A SAME AND ADDRESS OF A SAME AND ADDRESS OF A SAME AND ADDRESS OF A SAME AND ADDRESS OF A SAME AND ADDRESS OF A SAME AND ADDRESS OF A SAME AND ADDRESS OF A SAME AND ADDRESS OF A SAME AND ADDRESS OF A SAME AND ADDRESS OF A SAME AND ADDRESS OF A SAME AND ADDRESS OF A SAME AND ADDRESS OF A SAME AND ADDRESS OF A SAME AND ADDRESS OF A SAME AND ADDRESS OF A SAME AND ADDRESS OF A SAME AND ADDRESS OF A SAME AND ADDRESS OF A SAME AND ADDRESS OF A SAME AND ADDRESS OF A SAME AND ADDRESS OF A SAME AND ADDRESS OF A SAME AND ADDRESS OF A SAME AND ADDRESS OF A SAME AND ADDRESS OF A SAME AND ADDRESS OF A SAME AND ADDRESS OF A SAME AND ADDRESS OF A SAME AND ADDRESS OF A SAME AND ADDRESS OF A SAME AND ADDRESS OF A SAME AND ADDRESS OF A SAME AND ADDRESS OF A SAME AND ADDRESS OF A SAME AND ADDRESS OF A SAME AND ADDRESS OF A SAME AND ADDRESS OF A SAME AND ADDRESS OF A SAME AND ADDRESS OF A SAME AND ADDRESS OF A SAME AND ADDRESS OF A SAME AND ADDRESS OF A SAME AND ADDRESS OF A SAME AND ADDRESS OF A SAME AND ADDRESS OF A SAME AND ADDRESS OF A SAME AND ADDRESS OF A SAME AND ADDRESS OF A SAME AND ADDRESS OF A SAME AND ADDRESS OF A SAME AND ADDRESS OF A SAME AND ADDRESS OF A SAME AND ADDRESS OF A SAME AND ADDRESS OF A SAME AND ADDRESS OF A SAME AND ADDRESS OF A SAME AND ADDRESS OF A SAME AND ADDRESS OF A SAME AND ADDRESS OF A SAME AND ADDRESS OF A SAME AND ADDRESS OF A SAME AND ADDRESS OF A SAME AND ADDRESS OF A SAME AND ADDRESS OF A SAME AND ADDRESS OF A SAME AND ADDRESS OF A SAME AND ADDRESS OF A SAME AND ADDRESS OF A SAME AND ADDRESS OF A SAME AND ADDRESS OF A SAME AND ADDRESS OF A SAME AND ADDRESS OF A SAME AND ADDRESS OF A SAME AND ADDRESS OF A SAME AND ADDRESS OF A SAME AND ADDRESS OF A SAME AND ADDRESS OF A SAME ADDRESS OF A SAME ADDRESS OF A SAME ADDRESS OF A SAME ADDRESS OF A SAME ADDRESS OF A SAME ADDRESS OF A SAME ADDRESS OF A SAME ADDRESS OF A SAME ADDRESS OF A SAME ADDRESS OF A SAME
	LAKE REDSTONE DEVELO			John Manning, etux	358596	1968		1:00 PM	342	
		-1				-				

( 160-H

	FAULTLESS-RECORD-INDEX G	RANTOR GIVEN NAMES A TO K	GIVEN NAMES L TO Z	GRANTEE	1. NO. OF INSTRUMENT 2. KIND OF INSTRUMENT	<del>  </del>	1	ECEPTIO Hour	N PART DF DAY	1. BOOK 2. PAGE	DESCRIPTION OF LANDS
	LAKE REDSTONE DEVELO			John M. Schwarz, etal.	358597 W.Deed,	1968 Feb.	13	1:00	РМ		Lot 35, Oriole Add. to Lake Redstone Sub. etc
	LAKE REDSTONE DEVELO	PMENT CORP.		Edwin J. Gross, etux .	358598 W.Deed	1968 Feb.	13	1:00	PM	342 · 118	Lot H, Quail Add. to Lake Redstone Sub., etc
	LAKE REDSTONE DEVELO	PMENT CORP.	, .	Keith Q. Kellicutt, etux	358599 W.Deed.	1968 Feb.	13	1:00	PM	342 120	Lot 14, Swallow Add. to Lake Redstone Sub. etc
	LAKE REDSTONE DEVELO	PMENT CORP.	ļ	Richard J. Weber	358600 W.Deed		13	1:00	PM		Lot 17, Swallow Add. to Lake Redstone Sub., etc.
	LAKE REDSTONE DEVELO	PMENT CORP.		Anthony J. Loftus	358601 W.Deed:	1968 Feb.		1:00	PM	. 342 . 122	Lot 11, Woodpecker Add. to Lake Redstone Sub., etc
	LAKE REDSTONE DEVELO	PMENT CORP.		Ralph A. Wiese	358691 W.Deed	1968 Feb.		1 <b>:</b> 15	PM	.342 .194	Lot 49 Cardinal Add to Lake Redstone Sub.
	LAKE REDSTONE DEVELO	PMENT CORP.		Richard 🖰. Garrett .	358692 W.Deed	1968 Feb <b>1968</b>	23	1:15	PM	_342	Lot 19 Robin Add to Lake Redstone Sub. etc.
	LAKE REDSTONE DEVELO	PMENT CORP.	The Mark of the first content on antender of the column	Daniel E. Cornelius, etux		Mar.	12	9:25		342 341	Lot 33, Oriole Add. to Lake Redstone Sub., etc
	LAKE REDSTONE : DEVEL	OPMENT CORP.	, , , , , , , , , , , , , , , , , , ,	James R. Willett, etux	358914 _W.Deed		13.	.3:10	PM	_3l <sub>1</sub> 2 372	Lots 15 & 16 Catbird Add to Lake Redstone Sub.etc.
	LAKE REDSTONE DEVELO	PMENT CORP.		Richard A. Jarzemsky, etux				3:10	РМ		Lot 13 Quail Add to Lake RedstoneSub. etc.
	LAKE REDSTONE DEVELO	PMENT CORP.		David E. Friske, etux	359161 W.Deed	1968 Apr.	2	1:00	PM		Lot 45, Lake Redstone (Original) Subdivision
	LAKE REDSTONE DEVELO	PMENT CORP.		Raymond F. Forst, etux	359162 W.Deed	1968 Apr.		1:00	PM		Lot 45, Bluebird Add. to Lake Redstone Sub., etc.
	LAKE REDSTONE DEVELO	PMENT CORP.		John Massel, etux	359258 W.Deed	1968 Apr.		9:00	AM	342 679	Lot 3, Woodpecker Add. to Lake Redstone Sub., etc
	LAKE REDSTONE DEVELO			H. Nelson Halverson, etux	359367	1968 Apr		_		343 71	Lot 37, Goldfinch Add., Lake Redstone Sub., etc
***	LAKE REDSTONE DEVELO	***************************************		Walter Olson, etux	359453 W.Deed	1968 Apr.		11:50	li	343 162	Lot 5, Canary Add. to Lake Redstone Sub.
	LAKE REDSTONE DEVELO	PMENT CORP.		Leonard A. Rempert, etux	359454 W.Deed	1968				343	Lot 31, Canary Add. to Lake Redstone Sub.
	LAKE REDSTONE DEVELO	W-4-1-1-1-1-1-1-1-1-1-1-1-1-1-1-1-1-1-1-		Gerald C. Cutsforth, etux	359455	Apr. 1968			1 1		
	LAKE REDSTONE DEVELO			etux Robert A. Schroeder, Jr.,	359456	Apr. 1968		11:50		343	Lot 9, Hummingbird Add. to Lake Redstone Sub.  Lot 40, Mockingbird Add. to Lake Redstone Sub.
* -	LAKE REDSTONE DEVELOR			Frank J. DeMuth	359457	1968				343	
	LAKE REDSTONE DEVELO	* * · * ***		Lyle E. Kamlah, etux	W.Deed. 359725 W.Deed			11:50 9:50			Lot 14, Robin Add. to Lake Redstone Sub., etc  Lot 23, Mockingbird Add., to Lake Redstone Sub.
	LAKE REDSTONE DEVELO	PMENT CORP	·	Lawrence M. Steiner, etux	359726	1968			191	343	Lot 9. Warbler Add. to Lake Redstone Sub.
	LAKE REDSTONE DEVELO			Patricia Ann Smith	359800	1968		9:50		343	
9	LAKE REDSTONE DEVELO				W. Deed 359801 W. Deed	May 1968		10:50		343	Part SWANWA NWASWA Sec. 24, Tl3N, R3E; Town LaValle
	LAKE REDSTONE DEVELO			Jerome P. Maciejewski Louis L. Eichorst, etux	359802 W.Deed	1968	Ì Ì	10:50	] [	343	Lot 73, Goldfinch Add. to Lake Redstone Sub., etc  Lot 10, Thrush Add. to Lake Redstone Sub., etc
	LAKE REDSTONE DEVELO	* * ** / - *		Irene R. Steiner	359803	1968	1			343	
					W.Deed 359858	1968		10:50		343	Lot 10, Warbler Add. to Lake Redstone Sub.
	LAKE REDSTONE DEVELO			Roman E. Osmanski, etux	W.Deed. 359898	∥1968		1:00	1 1	343	Lot 28, Bluebird Add to Lake-Redstone Sub.
	LAKE REDSTONE DEVELO			John W. Becker, etux	W.Deed359930	T1	1 1	9:55			Lot 59, Cathird Add. to Lake Redstone Sub., etc
	LAKE REDSTONE DEVELO		Lan	Annette R. Martis	W.Deed 359931	1968		9:20		343	Lot 76 in Catbird Add. to Lake Redstone Sub., etc
	LAKE REDSTONE DEVELO	•	,	William E. Streicher .	W.Deed 360000	1968		9:20		343	Lot 59, Chickadee Add. to Lake Redstone Sub.
	LAKE REDSTONE DEVELOR			Bernard J. Pruyn, etux.	W.Deed 360002	June 1968.	3	<u> հ։10</u>	PM	666 343	Lot 19 Kingfisher Add to Lake Redstone Sub-
-,	LAKE REDSTONE DEVELOR	MENT GORP.		Louis L. Eichorst, etux	W.Deed 360004	June . 1968	3 .	4:10	PM	668 343	Lot 10 Thrush Add to Lake Redstone Sub., etc.
	LAKE REDSTONE DEVELO	PMENT CORP.		Robert W. Roberts, etux	Land Cont. 360014	June 1968	4.	8:30	AM	670 343	Lot 1, Whippoorwill Add to Lake Redstone Sub. etc.
	LAKE REDSTONE DEVELO		t all the sector	Harriet P. Partee	W.Deed 360015	June 1968	.4	9:35	RM·	682 343	Lot 15 Bluebird Add to Lake Redstone Sub.
	LAKE REDSTONE DEVELO	PMENT CORP.		Thomas D. Selecter, etux	W.Deed. 360016	June 1968	4	9:35	AM.	.68 <b>3</b> 	Lot 50 in Kingfisher Add to Lake Redstone Sub.
$\  \cdot \ $	LAKE REDSTONE DEVELO	MENT CORP		Stewart P. Smith, etux	W.Deed- 360017	June 1968	4	9:35	AM		Lot 26 Mourning Dove Add to Lake Redstone Sub.
	LAKE REDSTONE DEVELO	PMENT CORP		Ruben Brunner, etal	W.Deed 360036	June 1968	4	9:35	AM		Lot 9 Thrush Add to Lake Redstone Sub. etc.
	LAKE REDSTONE DEVELO	MENT CORP.		Bonald F. Reiss	W.Deed. 360037	June 1968	4	3 <b>:</b> 55.	PM	702 343	Lot 10, Eagle Add. to Lake Redstone Sub., etc
	LAKE REDSTONE DEVELO	MENT CORP.		Donald F. Reiss, etux .	W.Deed	June 1968	4.			·704 344	Lot 11, Eagle Add. to Lake Redstone Sub., etc
	LAKE REDSTONE DEVELO	-		Sauk County	Deed . 360203			LO:30	AM	85 3111	Part NWSW, SWSW, SESW, Sec. 24; NWNW Sec. 25; SESE Sec. 23, T13N, R3E; etc
	LAKE REDSTONE DEVELO	PMENT CORP.	\$ 4.31	Berwyn Hundertmark	L.Cont. 360266			8:30	AM	. 137 344	Lot 17, Catbird Add. to Lake Redstone Sub., etc.
	LAKE REDSTONE DEVELO	MENT CORP.		Prentice A. Hurt, etux	W.Deed	June 1968	19	9:00	AM		Lot 14 Bob-O-Link Add to Lake Redstone Sub. etc.
.	LAKE REDSTONE DEVELO	MENT CORP.		Daisy K. Whitfield	W.Deed .	June 1968	19	9:00	AM	193	Lot 22 in Chickadee Add to Lake Redstone Sub.
	LAKE REDSTONE DEVELOP		The time the second distribution of the	Glen W. Atkinson, etux	W.Deed: 360382	June 1	24	11:0	_ AM		Iot 1, Certified Survey #47; (Part)
	LAKE REDSTONE DEVELO	PMENT CORP.		Frank A. Paul, etux	L.Cont		27	8:30	А́М	314 308 344	Lot 6, Grouse Add. to Lake Redstone Sub., etc
	LAKE REDSTONE DEVELOP			Eugene W. Burkart; etux.	W.Deed 360587	July 1968	2	8:30	AM	384	Lot 11 Magpie Add to Lake Redstone Sub. etc.
	LAKE REDSTONE DEVELO	, • • • • • • • • • • • • • • • • • • •		James E. Bradley, etux	W.Deed 360588	July 1968	9	11:45	AM	3144 1499 3144	Lot 20, Mockingbird Add. to Lake Redstone Sub.
	LAKE REDSTONE DEVELOP	MENT CORP.		Dorothy C. Carlson		July		L1:45	AM	500	Lot 81, Catbird Add. to Lake Redstone Sub., etc
· !!			Ţ <u>.</u>	<u> </u>		!!	1 !		<u>, 11</u>		II

	FAULTLESS_RECORD_INDEXG	RANTOR			1. NO. OF INSTRUMENT	DATE	OF RE	ECEPTION	4	1. BOOK	DESCRIPTION OF LANDS
	SURNAME	GIVEN NAMES A TO K	GIVEN NAMES L TO Z	GRANTEE	2. KIND OF INSTRUMENT		DAY	HOUR	PART OF DAY	2. PAGE	DESCRIPTION OF LANDS
	LAKE REDSTONE DEVELO	PMENT CORP.		Dorothy C. Carlson	360589 W.Deed		9	11:45	AM		Lot 39, Bunting Add. to Lake Redstone Sub., etc
· , , , , , , , , , , , , , , , , , , ,	LAKE REDSTONE DEVELO	PMENT CORP.		Dorothy C. Carlson	360590 W.Deed	1968 July 1968	9	11:45	AM	_344 504 344	Lot 40, Bunting Add. to Lake Redstone Sub., etc
Annual Annual Annual Annual Annual Annual Annual Annual Annual Annual Annual Annual Annual Annual Annual Annua	LAKE REDSTONE DEVELO	PMENT CORP.	-	Gilbert A. Benoist, etux	360591 W.Deed	July	9	11:45	AM	506	Lot 12, Magpie Add. to Lake Redstone Sub., etc
	LAKE REDSTONE DEVELO	PMENT CORP.	7	Diame Yoch	360592 W.Deed	1968 July	9	11;45	AM	3444 507	Lot 7, Magpie Add. to Lake Redstone Sub., etc
	LAKE REDSTONE DEVELO	PMENT CORP.		Dennis R. Salemi, etux	360593		9	11:45	AM	507 3111 508	Lot 3, Magpie Add. to Lake Redstone Sub., etc
	LAKE REDSTONE DEVELO	PMENT CORP.		Ruth L. Towslee	360594 W.Deed		9	11:45	AM	3hh	Lots 46, 47, 48, Bunting Add. to Lake Redstone Sub
	LAKE REDSTONE DEVELO	PMENT CORP.		Northern Trust Company	360596		9	11:45	AM		Volume 246 of Mortgages on Page 414.  Lots 46, 47, 48, Butning Add. to Lake Redstone Sub-
	LAKE REDSTONE DEVELO	PMENT CORP.		Robert A. Henry, etux	360597 W. Deed		9	11:45	AM		Lot 9, Canary Addition to Lake Redstone Sub.
	LAKE REDSTONE DEVELO	PMENT CORP.		Rodger R. Parker, etux	360598 	1968 July 1968	9	11:45	AM	3144 512	Lot 6, Magpie Add. to Lake Redstone Sub., etc
_	LAKE REDSTONE DEVELO	PMENT CORP.	······································	Stanley M. Munsell, etum	360600 W.Deed	July	9	11:45	AM		Lot 55, Mockingbird Add. to Lake Redstone Sub. etc. Volume 246 of Mortgages on Page 420.
	LAKE_REDSTONE_DEVELO	PMENT CORP.		Northern Trust Company	360602 Asgmt.Mtg. 360603		.9	11:45	AM	_246 423 _344	Lot 55, Mockingbird Add. to Lake Redstone Sub.
	LAKE REDSTONE DEVELO	PMENT CORP.		Clarence N. Daly, etux	W.Deed_	1968 July 1968	9_	11:45	AM		Lot 16, Killdeer Add. to Lake Redstone Sub., etc.
	LAKE REDSTONE DEVELO	PMENT CORP.		Northern Trust Company	360605 Asgmt.Mtg. 360606	July 1968	9	11:45	ΑM		Lot 16, Killdeer Add. to Lake Redstone Sub.
	LAKE REDSTONE DEVELO	PMENT CORP.		Thomas P. Glynn, etux	W.Deed 360617		9	11:45	AM	517 344	Lot 3, Killdeer Add. to Lake Redstone Sub., etc
	LAKE REDSTONE DEVELO	PMENT CORP.		Donald J. Rossi	W.Deed	July 1968	10	10:00	AM	531	Lot 31, Mockingbird Add to Lake Redstone Sub. etc.
	LAKE REDSTONE DEVELO	PMENT CORP.		The Northern Trust Company		July	10	10:00	AM		Assign. Vol. 246 of Mtgs. on page 440 Lot 31 Mockingbird Add to Lake Redstone Sub.
	LAKE REDSTONE DEVELO	PMENT_CORP		George G. Ference, etux		1968 July 1968	10	10:00	AM	344 532 246	Pt: SW SE' Sec. 12, T13N R3E Town of La Valle, etc.
	LAKE REDSTONE DEVELO	PMENT CORP.		The Northern Trust Company		July 1968	10	10:00	AM		Assign. Vol 246 of Mtgs. on page 443. Pt: SW4 SE4 Sec. 12, T13N R3E, Town of La Valle, etc. Lot 15, Penguin Add. to Lake Redstone Sub.
	LAKE REDSTONE DEVELOP	MENT CORP.		Northern Trust Company	360670 360670	July :	12	9:50	AM	483 246	Volume 246 of Mortgages on Page 481. Lot 37, Robin Add. to Lake Redstone Sub.
	LAKE REDSTONE DEVELO	PMENT CORP.		Northern Trust Company	Asgmt. Mtg.	July 1968	12	9 <b>:</b> 50	AM	486 246	Volume 246 of Mortgages on Page 484  Lot 11, Wren Add. to Lake Redstone Sub.
The same and an analysis and the same and the same and the same and the same and the same and the same and the same and the same and the same and the same and the same and the same and the same and the same and the same and the same and the same and the same and the same and the same and the same and the same and the same and the same and the same and the same and the same and the same and the same and the same and the same and the same and the same and the same and the same and the same and the same and the same and the same and the same and the same and the same and the same and the same and the same and the same and the same and the same and the same and the same and the same and the same and the same and the same and the same and the same and the same and the same and the same and the same and the same and the same and the same and the same and the same and the same and the same and the same and the same and the same and the same and the same and the same and the same and the same and the same and the same and the same and the same and the same and the same and the same and the same and the same and the same and the same and the same and the same and the same and the same and the same and the same and the same and the same and the same and the same and the same and the same and the same and the same and the same and the same and the same and the same and the same and the same and the same and the same and the same and the same and the same and the same and the same and the same and the same and the same and the same and the same and the same and the same and the same and the same and the same and the same and the same and the same and the same and the same and the same and the same and the same and the same and the same and the same and the same and the same and the same and the same and the same and the same and the same and the same and the same and the same and the same and the same and the same and the same and the same and the same and the same and the same and the same and the same and the same and th	DAKE REDSTONE DEVELO	PMENT CORP.		Northern Trust Company	Asgmt. Mtg.		12	9:50	MA	493 344	Volume 246 of Mortgages on Page 490
t the contract of the contract of the contract of the contract of the contract of the contract of the contract of the contract of the contract of the contract of the contract of the contract of the contract of the contract of the contract of the contract of the contract of the contract of the contract of the contract of the contract of the contract of the contract of the contract of the contract of the contract of the contract of the contract of the contract of the contract of the contract of the contract of the contract of the contract of the contract of the contract of the contract of the contract of the contract of the contract of the contract of the contract of the contract of the contract of the contract of the contract of the contract of the contract of the contract of the contract of the contract of the contract of the contract of the contract of the contract of the contract of the contract of the contract of the contract of the contract of the contract of the contract of the contract of the contract of the contract of the contract of the contract of the contract of the contract of the contract of the contract of the contract of the contract of the contract of the contract of the contract of the contract of the contract of the contract of the contract of the contract of the contract of the contract of the contract of the contract of the contract of the contract of the contract of the contract of the contract of the contract of the contract of the contract of the contract of the contract of the contract of the contract of the contract of the contract of the contract of the contract of the contract of the contract of the contract of the contract of the contract of the contract of the contract of the contract of the contract of the contract of the contract of the contract of the contract of the contract of the contract of the contract of the contract of the contract of the contract of the contract of the contract of the contract of the contract of the contract of the contract of the contract of the contract	LAKE REDSTONE DEVELO	PMENT CORP.		Ronald R. Wulf, etux	.W.Deed 360668	July 1	12	9:50	AM	56 <b>8</b>	Lot 15, Penguin Add. to Lake Redstone Sub., etc
	LAKE REDSTONE DEVELO	PMENT CORP.		Lawrence J. Coughlin, etux	W.Deed 360671	July 1 1968	12	9:50	ДΜ	5 <b>68</b>	Lot 37, Robin Add. to Lake Redstone Sub., etc
	LAKE REDSTONE DEVELO	PMENT CORP.		Dennis E. Wonase,	W.Deed 360673		12	9 <b>:50</b>	AM	570 344	Lot 29, Catbird Add. to Lake Redstone Sub., etc
	LAKE REDSTONE DEVELO			Robert A. Stegman, etux	W.Deed 360687	July :	12	9:50	AM	57 <b>2.</b>	Lot 11, Wren Add. to Lake Redstone Sub., etc
	LAKE REDSTONE DEVELO	PMENT CORP.		Harry F. Skoglund, etux	W.Deed 360720	July 1968	15		AM	583 344	Lot 8, Robin Add. to Lake Redstone Sub., etc
	LAKE REDSTONE DEVELO	PMENT CORP.		Wilbert Treptow, etux	W.Deed 360721		16	9:55	AM	_606 _344	Outlot 1, Certified Survey Number 54.
	LAKE REDSTONE DEVELO			Walter Weissbach, etux	W.Deed 360722	July 1968	- 1	9:55		607 344	Lot 11, Jay Add. to Lake Redstone Sub.
	IAKE REDSTONE DEVELO	i .		John J. Berger, etux	W.Deed 360723 W.Deed	1968	İ	9:55	İ	608 344	Lot 37, Canary Add. to Lake Redstone Sub., etc
	LAKE REDSTONE DEVELO			Joseph G. Sanchez, etux	360724	1968		9:55		6 <b>10</b>	Lot 64, Cardinal Add. to Lake Redstone Sub., etc.
	LAKE REDSTONE DEVELO	· [		Donald W. Hart, etur	W.Deed 360725	1968		9:55		344 344	Lot 14, Chickadee Add. to Lake Redstone Sub.
	LAKE REDSTONE DEVELO	· 1		Eunice B. Berninger	W.Deed 360726			9:55		6 <b>12</b> 344	Lot 9, Martin Add. to Lake Redstone Sub., etc
	LAKE REDSTONE DEVELO			Robert L. Anderson, etux	W. Deed 360775	1968	1	9:55		614 657	Lot 5, Warbler Add. to Lake Redstone Sub.
	LAKE REDSTONE DEVEL	OLIEMI, CORÁ?		Warren G. Schwartz, etux	W.Deed: 360827	1968	· ·	9:00		344	Lot 3, Thrush Add. to Lake Redstone Sub. etc
	LAKE REDSTONE DEVELOP			Alfred J. Zaccagnini Jr.etu	360829	July 1968				702 344_	Lots 37 & 38 Bunting Add to Lake Redstone Sub. etc.
i	LAKE REDSTONE DEVELOP			Anton E. Beringer, etux	360830	July 1968				344	Lot 13 Hummingbird Add to Lake Redstone Sub. etc.
	LAKE REDSTONE DEVELOP			Norman O. Hanna, etux	360832	July , 1968		ĺ		705 344	Lot 14 Penguin Add to Lake Redstone Sub. etc.
	LAKE REDSTONE DEVELOP			James <sup>J</sup> . Clark, etux	360834	July . 1 <i>9</i> 68	- 1	- 1		707 344	Lot 2 Certified Survey Number 48, etc.
	LAKE REDSTONE DEVELOP		*-	Edward A. Lurgio, etux	360836	July 1968	ĺ		PM	246	Lot 15 in Grouse Add to Lake Redstone Sub. etc. Volume 246 of Mortgages on page 610
	AKE REDSTONE DEVELOP			The Northern Trust Company	360837	1968				613 344	Lot 15 in Grouse Add to Lake Redstone Sub. etc.
	LAKE REDSTONE DEVELO			Jack V. Signorelli, etux	W.Deed 360839	July 1968	1	- 1		711 246	Lots 1 & 2 Magpie Add to Lake Redstone Sub. etc. Volume 246 of Mortgages on page 614
	LAKE REDSTONE DEVELOP			The Northern Trust Company	360840	July 1968		1:30		616 344-	Lots 1 & 2 Magpie Add to Lake Redstone Sub. ête.
.	AKE REDSTONE DEVELOP	i		Gerald S. Scott, etux	W.Deed 360842	July 1%8		I	.	_712_ _246	Lot 29 Mockingbird Add to Lake Redstone Sub.e/c. Volume_246_of_Mortgages_on_page_617
	AKE REDSTONE DEVELOP			The Northern Trust Company	360843	July 1968			- 1	_344_	Lot 29 in Mockingbird Add to Lake Redstone Sub.
	AKE REDSTONE DEVELOP			John P. Plume, etux	W.Deed .	July 1968				246	Lot 50 in Mockingbird Add to Lake Redstone Sub. etc. Volume 246 of Mortgages on page 621
	AKE REDSTONE DEVELOP	,		The Northern Trust Company	Assign.Mtg. 360846 W.Deed	July 1968	- 1		1	624 344 716_	Lot 50 Mockingbird. Add to Lake Redstone Sub.  Lot 11 in Robin Add. to Lake Redstone Sub. etc.
	ETHI MISSIONE DEVELOT			John_C. Smith,_etux	in•heeα	_o_u_y	ا درے	_نِر •ِ⊥	r ti	1.10	TOO II III OO III MAA TOO DAKE MEASTONE SUD 6 600

DATE OF RECEPTION GRANTOR воок NO. OF INSTRUMENT DESCRIPTION OF LANDS **GRANTEE** GIVEN NAMES A TO K KIND OF INSTRUMEN HOUR 2. PAGE 3608148 Volume 246 of Mortgages on page 625 Assign.Mtg. LAKE REDSTONE DEVELOPMENT CORP. The Northern Trust Company 23 1:30 627 Lot 11 Robin Add to Lake Redstone Sub. July 360849 1968 344 W.Deed PM Lot 12 in Robin Add to Lake Redstone Sub. etc. LAKE REDSTONE DEVELOPMENT CORP. Wayne R. Pubanz, etux July 23 1:30 717 360851 1968 246 Volume 246 of Mortgages on page 628 LAKE REDSTONE DEVELOPMENT CORP. The Northern Trust Company Assign . Mtg. 23 1:30 631 Lot 12 in Robin Add to Lake Redstone Sub. July 344 360854 1968 lake redstone development corp. 23 4:10 722 Lot 27 in Swallow Add to Lake Redstone Sub. etc. Theodore J. Christiansen W.Deed July Volume 246 of Mortgages on page 632 246 360856 1968 LAKE REDSTONE DEVELOPMENT CORP. Lot 27 in Swallow Add to Lake Redstone Sub-The Northern Trust Company Assign Mtg July 63L 360857 344 1968 LAKE REDSTONE DEVELOPMENT CORP. W.Deed Charles G. Boldt, etux... 23 4:10 PM .723 Lot. 6. Tanager. Add to Lake. Redstone Sub., etc. July 246 Volume 246 of Mortgages on page 635 360859 1968 LAKE REDSTONE DEVELOPMENT CORP. Lot 6 Tanager Add to Lake Redstone Sub. 23 4:10 PM 638 The Northern Trust Company Assign.Mtg. July 360860 1968 344 Lot 7 Woodpecker Add to Lake Redstone Sub. etc. LAKE REDSTONE DEVELOPMENT CORP. W.Deed 360862 23 4:10 PM 724 J.Rudolph Gehrmann, et al-July 1968 246 Volume 246 of Mortgages on page 639. Lot 7 Woodpecker Add to Lake Redstone Sub. LAKE REDSTONE DEVELOPMENT CORP. The Northern Trust Company 23 | 4:10 PM 642 344 Assign Mtg July 360863 1968 James V. Vlazney, etux Lot 12 in Wren Add to Lake Redstone Sub. etc. LAKE REDSTONE DEVELOPMENT CORP W.Deed Volume 246 of Mortgages on page 643 360865 1968 246 Lot 12 in Wren Add to Lake Redstone Sub LAKE REDSTONE DEVELOPMENT CORP. Assign.Mtg 23 4;10 PM 646 The Northern Trust Company July 344 360866 1968 Lot 2 Certified Survey Number 47 728 LAKE REDSTONE DEVELOPMENT CORP. Bernard J. Marecki, etux W.Deed July 23. 14:10 PM 360868 246 Volume 246 of Mortgages on page 647 1968 650 Lot 2 Certified Survey Number 47 ssign.Mtg LAKE REDSTONE DEVELOPMENT CORP The Northern Trust Company July 23 4:10 344 360869 1968 Lot 5 Certified Survey No. 49, etc. 729 William C. Haynes, etux July 23 PM LAKE REDSTONE DEVELOPMENT CORP. W.Deed 4:10 Volume 246 of Mortgages on page 651 360871 1968 246 654 Lot 5 Certified Survey No. 49 The Northern Trust Company 23 4:10 LAKE REDSTONE DEVELOPMENT CORP. ssign.Mtg July 360892 1968 LAKE REDSTONE DEVELOPMENT CORP. Robert B. Rucinski, etux July 1968 Lot 11 Meadowlark Add. to Lake Redstone Sub., etc 24 1:10 PM W.Deed 10 246 Volume 246 of Mortgages on Page 676.
Lot 11 Meadowlar 17dd. to Lake Redstone Sub. 360894 LAKE REDSTONE DEVELOPMENT CORP. Northern Trust Company July 1968 24 | 1:10 PM 679 sgmt. Mtg. 360895 345 LAKE REDSTONE DEVELOPMENT CORP. Blainers. Knowles, etux 24 1:10 PM Is Deed July 12 246 Lot 36, Mockingbird Add. to Lake Redstone Sub., et 360897 1968 Volume 216 of Mortgages on Page 680. Lot 36, Mockingbird Add. to Lake Redstone Sab. LAKE RÉDSTONE DEVELOPMENT CORP. Northern Trust Company July 24 1:10 PM 683 Asgmt.Mtg 360898 1968 345 Ferdinand A. Wuchterl, et x W. Deed LAKE REDSTONE DEVELOPMENT CORP. 24 1:10 Lot 7, Robin Add. to Lake Redstone Sub., etc.. July 360900. 1968 LAKE REDSTONE DEVELOPMENT CORP. 15 246 689 345 85 Edward G. Bowman, etux 24 1:10 PM ₩.Dded July Lot 2, Certified Survey Number 54. Volume 246 of Mortgages on Page 686. Lot 2, Certified Survey Number 54. 360902 Asgmt.Mtg. 1968 LAKE REDSTONE DEVELOPMENT CORP. Northern Trust Company 24 1:10 PM July 1968 360996 LAKE REDSTONE DEVELOPMENT CORP. Elmer G. Buhrke, etux Lot 12, Grouse Add. to Lake Redstone Sub., etc.. W.Deed July 30 3:00 PM 345 87 360997 1968 Ronald L. Patterson, etux LAKE REDSTONE DEVELOPMENT CORP. PM W.Deed 30 3:00 Lot 4, Woodpecker Add. to Lake Redstone Sub., etc July 360998 345 1968 LAKE REDSTONE DEVELOPMENT CORP. Arthur C. Blomgren, etux Lot 63, Wren Add. to Lake Redstone Sub., etc., W.Deed 30 3:00 July Volume 247 of Mortgages on Page 35. Lot 63, Wren Add. to Lake Redstone Sub., 3611000 1968 LAKE REDSTONE DEVELOPMENT CORP. Northern Trust Company PM 30 3:60 sgmt.Mtg. July 361001 1968 345 Stanley M. Fitzgerald, etux W. Deed LAKE REDSTONE DEVELOPMENT CORP. Lot 25, Lake Redstone Sub. Original, etc.. July 30 13:00 PM 1968 361002 LAKE REDSTQNE DEVELOPMENT CORP. Lot 35, Bluebird Add. to Lake Redstone Sub. George M. Stabler, etux July 30 3:00 PM W.Deed Lot 35, Bluebird Add. to Lake Redstone Sub. 361004 1968 Volume 247 of Mortgages on Page 39. . 41 LAKE REDSTONE DEVELOPMENT CORP. Northern Trust Company [3:00 PM .sgmt .Mtg . July 361005 LAKE REDSTONE DEVELOPMENT CORP. Richard Benesh, etux W.Deed Lot 5, Bobwhite Add. to Lake Redstone Sub. 361006 LAKE REDSTONE DEVELOPMENT CORP. Gerald L. Hescott, etal 30 3:00 W.Deed ÞΜ July Lot 25, Canary Add. to Lake Redstone Sub. 361007 LAKE REDSTONE DEVELOPMENT CORP. W.Deed Stanley T. Ptaszek, etux 30 3:00 PM July Lot 9, Grouse Add. to Lake Redstone Sub. 361008 1968 LAKE REDSTONE DEVELOPMENT CORP. Lot 11, Grouse Add. to Lake Redstone Sub., etc... Volume 247 of Mortgages on Page 42. Arthur R. Wozniak, etux July W. deed 30 3:00 PM 361010 1968 LAKE REDSTONE DEVELOPMENT CORP. July sgmt.Mtg. 30 3:00 Lot 11, Grouse Add. to Lake Redstone Sub. Northern Trust Company 345 99 1968 361011 LAKE REDSTONE DEVELOPMENT CORP. Alan G. Meyerhoff, etux July 30 | 3:00 PM Lot 16, Grouse Add. to Lake Redstone Sub., etc.. W. Deed 247 49 345 1968 Volume 247 of Mortgages on Page 46. 361013 LAKE REDSTONE DEVELOPMENT CORP. July 1968 Northern Trust Company Lot 16, Grouse Add. to Lake Redstone Sub. Asgmt.Mtg 30 3:00 PM 361014 W.Deed LAKE REDSTONE DEVELOPMENT CORP. 101 Joseph C. Balicik, Jr. 3:00 Mot 26, Mockingbird Add. to Lake Redstone Sub. July 361015 345 102 1968 LAKE REDSTONE DEVELOPMENT CORP. Lot 27, Mockingbird Add. to Lake Redstone Sub. Joseph C. Balicik, Jr. W.Deed July 30 3:00 PM 361016 1968 345 DAKE REDSTONE DEVELOPMENT CORP. Par-T-Pop Enterprises, In July 1968 W.Deed 30 3:00 Lot 23, Mourning Dove Add. to Lake Redstone Sub. 103 345 105 361017 LAKE REDSTONE DEVELOPMENT CORP. Judith Ann Schomberg W.Deed 30 3:00 July Lot 1, Swallow Add. to Lake Redstone Sub., etc.. 1968 July 1968 Volume 247 of Mortgages on Page 50. Lot 1, Swallow Add. to Lake Redstone Sub. 361019 Asgmt.Mtg. LAKE REDSTONE DEVELOPMENT CORP. Northern Trust Company 30 3:00 PM 345 106 361020 Lot 12, Whippoorwill Mdd. to Lake Redstone Sub. LAKE REDSTONE DEVELOPMENT CORP. Thomas L. Goulden, eturi W.Deed July 30 3:00 PM 345 107 361021 1968 LAKE REDSTONE DEVELOPMENT CORP. Rocco Pesola, etux W. Deed July 30 3:00 PM Lot 53, Wren Add. to Lake Redstone Sub., etc.. 1968 247 Volume 247 of Mortgages on Page 53. 361023 LAKE REDSTONE DEVELOPMENT CORP. Northern Trust Company July 1968 56 345 sgmt •Mtg • 30 3:00 PM Lot 53, Wren Add. to Lake Redstone Sub., 361024 LAKE REDSTONE DEVELOPMENT CORP. Lot 54, Wren Add. to Lake Redstone Sub., etc.. Volume 247 of Mortgages on Page 57. Orin O. Halverson, etux 109 W.Deed July 247 361026 1968 1968 sgmt.Mtg. 361027 W.Deed 3:00 PM Lot 54, Wren Add. to Lake Redstone Sub. LAKE REDSTONE DEVELOPMENT CORP. Northern Trust Company LAKE REDSTONE DEVELOPMENT CORP. 30 3:00 Frank J. Brainerd, etux July PM Lot 2, Certified Survey Number 32. 111

160-J

	FAULTLESS REGORD INDEX	RANTOR			1. NO. OF INSTRUMENT	DATE O	F RECEF	PTION	1. BOOK	H. C. MILLER CO., MILWAUKEE Y-86757
	SURNAME	GIVEN NAMES A TO K	GIVEN NAMES L TO Z	GRANTEE	2. KIND OF INSTRUMENT		ау ног	JR PART OF DAY	2. PAGE	DESCRIPTION OF LANDS
to prime the law and an area and area to the same and area to the same and area to the same and area to the same and area to the same and area to the same and area to the same and area to the same and area to the same and area to the same and area to the same and area to the same and area to the same and area to the same and area to the same and area to the same and area to the same and area to the same and area to the same and area to the same and area to the same and area to the same and area to the same and area to the same and area to the same and area to the same and area to the same and area to the same and area to the same and area to the same and area to the same and area to the same and area to the same and area to the same and area to the same and area to the same and area to the same and area to the same and area to the same and area to the same and area to the same and area to the same and area to the same and area to the same and area to the same and area to the same and area to the same and area to the same and area to the same and area to the same and area to the same and area to the same and area to the same and area to the same and area to the same and area to the same and area to the same and area to the same and area to the same and area to the same and area to the same and area to the same and area to the same and area to the same and area to the same and area to the same and area to the same and area to the same and area to the same and area to the same and area to the same and area to the same and area to the same and area to the same and area to the same and area to the same and area to the same and area to the same and area to the same and area to the same and area to the same area.	IAKE REDSTONE DEVELO	PMENT CORP.		John A. Bloom, etux	361028	1968 July 1968	30 3:0	00 PM	_345 112 345	Lot 3, Certified Survey Number 44.
	LAKE REDSTONE DEVELO	PMENT CORP.		Harvey G. McWilliams, etu	361088 * W.Deed 361330		2   11 :	55 AM	166	Lot 27, Robin Add. to Lake Redstone Sub., etc
	LAKE REDSTONE DEVELO	PMENT CORP.	···	Kevin J. Carey, etux	W.Deed	1 1	0 1:	00 PM	1	Lot 20 Lake Redstone Sub. (Orig), etc.
	LAKE REDSTONE DEVELO	MENT CORP.		Dr. Betty J. Hagle	361331 W.Deed	Aug. 20	1:	00 PM	1	Lot 28 in Lake "edstone Sub. (Orig) etc.
	LAKE REDSTONE DEVELOR	MENT CORP.		Kenneth L. Bassett, etux	361332— W.Deed 361333—	1968 Aug. 2 1968	0 1:	00 PM	345 345	Lot 5 Bob-o-Link Add to Lake Redstone Sub. etc.
	LAKE REDSTONE DEVELO	MENT CORP.		Donald G. Jensen, etux	W.Deed 361335	Aug. 2	0 1:	00 PM		Lots 61 & 62 Goldfinch Add to Lake Redstone Sub. etc.
	LAKE REDSTONE DEVELOR	MENT CORP.		The Northern Trust Company	Assign.Mtg 361336	Aug. 2	0 1:	00 PM	*******	Lots 61 & 62 Goldfinch Add to Lake Redstone Sub.
	LAKE REDSTONE DEVELO		· · · · · · · · · · · · · · · · · · ·	Ronald L.Lewis, etux	W.Deed	Aug. 2	0 1:	00 PM	341 _345_	Lot 2 Grouse Add to Lake Redstone Sub. etc.
	LAKE REDSTONE DEVELOR		aller over taken for at a fine translation on the over the translation of the translation of the translation of the translation of the translation of the translation of the translation of the translation of the translation of the translation of the translation of the translation of the translation of the translation of the translation of the translation of the translation of the translation of the translation of the translation of the translation of the translation of the translation of the translation of the translation of the translation of the translation of the translation of the translation of the translation of the translation of the translation of the translation of the translation of the translation of the translation of the translation of the translation of the translation of the translation of the translation of the translation of the translation of the translation of the translation of the translation of the translation of the translation of the translation of the translation of the translation of the translation of the translation of the translation of the translation of the translation of the translation of the translation of the translation of the translation of the translation of the translation of the translation of the translation of the translation of the translation of the translation of the translation of the translation of the translation of the translation of the translation of the translation of the translation of the translation of the translation of the translation of the translation of the translation of the translation of the translation of the translation of the translation of the translation of the translation of the translation of the translation of the translation of the translation of the translation of the translation of the translation of the translation of the translation of the translation of the translation of the translation of the translation of the translation of the translation of the translation of the translation of the translation of the translation of the translation	Albert J. Pocian, etux		Aug. 2	0.1:	00 PM	343 345	Lot_11 Killdeer Add to Lake Redstone Sub.
	LAKE REDSTONE DEVELOR			William J. Novak, etux		1968		00 PM	247	Lot 23 Kingfisher Add to Lake dedstom Sub., etc. Volume-247-of-Mortgages-on-page-314
	LAKE REDSTONE DEVELOR		enteredado y la francisca constante de la companya de la companya de la companya de la companya de la companya	The Northern Trust Company	361341	1968	- 1	00 PM	345	Lot 23 Kingfisher Add to Lake "edstone Sub.
	LAKE_REDSTONE_DEVELOR		the region of the second section of the section of the section of the section of the section of the section of the section of the section of the section of the section of the section of the section of the section of the section of the section of the section of the section of the section of the section of the section of the section of the section of the section of the section of the section of the section of the section of the section of the section of the section of the section of the section of the section of the section of the section of the section of the section of the section of the section of the section of the section of the section of the section of the section of the section of the section of the section of the section of the section of the section of the section of the section of the section of the section of the section of the section of the section of the section of the section of the section of the section of the section of the section of the section of the section of the section of the section of the section of the section of the section of the section of the section of the section of the section of the section of the section of the section of the section of the section of the section of the section of the section of the section of the section of the section of the section of the section of the section of the section of the section of the section of the section of the section of the section of the section of the section of the section of the section of the section of the section of the section of the section of the section of the section of the section of the section of the section of the section of the section of the section of the section of the section of the section of the section of the section of the section of the section of the section of the section of the section of the section of the section of the section of the section of the section of the section of the section of the section of the section of the section of the section of the section of the section of the section of the section of	Jacqueline J. Reis	W. Deed361342	1968	-		346 345	Lot 11 Martin 4dd to Lake Medstone Sub. etc.
	LAKE REDSTONE DEVELOR		CALLEST OF THE STREET OF THE STREET OF THE STREET OF THE STREET OF THE STREET OF THE STREET OF THE STREET OF THE STREET OF THE STREET OF THE STREET OF THE STREET OF THE STREET OF THE STREET OF THE STREET OF THE STREET OF THE STREET OF THE STREET OF THE STREET OF THE STREET OF THE STREET OF THE STREET OF THE STREET OF THE STREET OF THE STREET OF THE STREET OF THE STREET OF THE STREET OF THE STREET OF THE STREET OF THE STREET OF THE STREET OF THE STREET OF THE STREET OF THE STREET OF THE STREET OF THE STREET OF THE STREET OF THE STREET OF THE STREET OF THE STREET OF THE STREET OF THE STREET OF THE STREET OF THE STREET OF THE STREET OF THE STREET OF THE STREET OF THE STREET OF THE STREET OF THE STREET OF THE STREET OF THE STREET OF THE STREET OF THE STREET OF THE STREET OF THE STREET OF THE STREET OF THE STREET OF THE STREET OF THE STREET OF THE STREET OF THE STREET OF THE STREET OF THE STREET OF THE STREET OF THE STREET OF THE STREET OF THE STREET OF THE STREET OF THE STREET OF THE STREET OF THE STREET OF THE STREET OF THE STREET OF THE STREET OF THE STREET OF THE STREET OF THE STREET OF THE STREET OF THE STREET OF THE STREET OF THE STREET OF THE STREET OF THE STREET OF THE STREET OF THE STREET OF THE STREET OF THE STREET OF THE STREET OF THE STREET OF THE STREET OF THE STREET OF THE STREET OF THE STREET OF THE STREET OF THE STREET OF THE STREET OF THE STREET OF THE STREET OF THE STREET OF THE STREET OF THE STREET OF THE STREET OF THE STREET OF THE STREET OF THE STREET OF THE STREET OF THE STREET OF THE STREET OF THE STREET OF THE STREET OF THE STREET OF THE STREET OF THE STREET OF THE STREET OF THE STREET OF THE STREET OF THE STREET OF THE STREET OF THE STREET OF THE STREET OF THE STREET OF THE STREET OF THE STREET OF THE STREET OF THE STREET OF THE STREET OF THE STREET OF THE STREET OF THE STREET OF THE STREET OF THE STREET OF THE STREET OF THE STREET OF THE STREET OF THE STREET OF THE STREET OF THE STREET OF THE STREET OF THE STREET OF THE STREET OF THE STREET OF THE STREET OF THE STREET OF THE STREET OF THE S	Thomas F. Montgomery, etux	361343	Aug. 2		1 .	348 345 350	Lot 3 Meadowlark Add to Lake Tedstone Sub. etc.
	LAKE REDSTONE DEVELOR LAKE REDSTONE DEVELOR			Roy L. Fiorelli, etux	361.3 <u>1</u> 5	Aug. 2			247_	Lot 9 Meadowlark Add to Lake Redstone Sub. etc
	LAKE REDSTONE DEVELOR			The Northern Trust Company Roy L. Fiorelli, etux	361346	1968			3l <sub>4</sub> 5352	Lot 9 Meadowlark Add to Lake Redstone Sub.  Lot 12 Meadowlark Add to Lake Redstone Sub., etc.
The second second second second second second second second second second second second second second second second second second second second second second second second second second second second second second second second second second second second second second second second second second second second second second second second second second second second second second second second second second second second second second second second second second second second second second second second second second second second second second second second second second second second second second second second second second second second second second second second second second second second second second second second second second second second second second second second second second second second second second second second second second second second second second second second second second second second second second second second second second second second second second second second second second second second second second second second second second second second second second second second second second second second second second second second second second second second second second second second second second second second second second second second second second second second second second second second second second second second second second second second second second second second second second second second second second second second second second second second second second second second second second second second second second second second second second second second second second second second second second second second second second second second second second second second second second second second second second second second second second second second second second second second second second second second second second second second second second second second second second second second second second second second second second second second second second second secon	LAKE REDSTONE DEVELOR			The Northern Trust Company	W.Deed 361348	1968		00 PM 00 PM	247	Volume 247 of Mortgages on page 322  Lot 12 Meadowlark Add to Lake Redstone Sub.
	LAKE REDSTONE DEVELOR			Lawrence Werle, etux	361349 W.Deed	Aug. 1968 Aug. 2			345	Lot 17 Mourning Dove Add to Lake Medstone Sub. etc.
	LAKE REDSTONE DEVELOR	·		Karl H. Magnussen	361350 W. Deed	1968 Aug. 2	ŀ	ŀ	345	Lot 6 Penguin Add to Lake Redstone Sub. etc.
	LAKE REDSTONE DEVELOR		, , , , , , , , , , , , , , , , ,	The Northern Trust Company	361352	1968		00 PM	1	Volume 247 of Mortgages on page 326  Lot 6 Penguin Add to Lake Redstone Sub.
	LAKE REDSTONE DEVELOR			Louis D. Prete, etux	361353 W.Deed	1968 Aug. 2			345 358	Lot 29 Robin Add to Lake Redstone Sub. etc.
	LAKE REDSTONE DEVELOR	MENT CORP.		The Northern Trust Company	361355	1968 Aug. 2		- 1	2l <sub>1</sub> 7	Volume 247 of Mortgages on page 330  Lot 29 in "obin Add to Lake "edstone Sub.
and the second second second second second second second second second second second second second second second second second second second second second second second second second second second second second second second second second second second second second second second second second second second second second second second second second second second second second second second second second second second second second second second second second second second second second second second second second second second second second second second second second second second second second second second second second second second second second second second second second second second second second second second second second second second second second second second second second second second second second second second second second second second second second second second second second second second second second second second second second second second second second second second second second second second second second second second second second second second second second second second second second second second second second second second second second second second second second second second second second second second second second second second second second second second second second second second second second second second second second second second second second second second second second second second second second second second second second second second second second second second second second second second second second second second second second second second second second second second second second second second second second second second second second second second second second second second second second second second second second second second second second second second second second second second second second second second second second second second second second second second second second second second second second second second second second second second s	LAKE REDSTONE DEVELOR	MENT CORP.		Donald <sup>T</sup> . St.Hilaire, etux	361356 W.Deed	1968 Aug. 2		ŀ	345 360	Lot 4 Whippoorwill Add to Lake Redstone Sub.
	LAKE REDSTONE DEVELOP	MENT CORP		The Northern Trust Company	Assign.Mtg.	1968 Aug. 2 1968	- 1	l l	247 336	Volume 247 of Gortgages on page 334
	LAKE REDSTONE DEVELOP	MENT CORP.		J.Fred Thompson, etux	361359	Aug. 2	0 1:	00 PM	361_	Lot 11 Whippoorwill Add to Lake Redstone Sub.
	LAKE REDSTONE DEVELOP	MENT CORP.		The Northern <sup>T</sup> rust <sup>C</sup> ompany	361361 Assign.Mtg.	1968 Aug. 20 1968	0 1:0	00 PM	339	Volume 247 of Mortgages on page 337  Lot 11 Whippoorwill Add to Lake Tedstone Sub.
	LAKE REDSTONE DEVELOP	MENT CORP.		Clare B. Sampley, etux	361362 W.Deed	Aug. 2	0 1:0	00 PM	362	Lot 5 Woodpecker Add to Lake redstone Sub. etc.
	LAKE REDSTONE DEVELOP	MENT CORP.		Joseph F. Patti, etux	361364 W.Deed 361366	Aug. 20	0 1:0	00 PM	364	Pt: SW4 SW4 Sec. 1, T13N R3E, Town-of LaValle Lot 3 Certified Survey No. 54.  Volume 247 of Mortgages on page 343
	LAKE REDSTONE DEVELOP	MENT CORP.		The Northern Trust Company			0   1:0	00. PM	346 345	Lot 3 Certified Survey No. 54.
	LAKE REDSTONE DEVELOP		•	Jannette E. Fowell, etal	W.Deed 361392	Aug. 1968	20 1:0	DO PM	366 345	Lot 2 Certified Survey No. 55.
	LAKE REDSTONE DEVELO		•	Sauk County	Hwy Conv.	Aug. 2	22 10:	MA 00	39 <b>5</b> - 345	Part SWSW NWSW Sec. 1; Part NESE Sec. 2; T13N R3E;
	LAKE REDSTONE DEVELO		•	Stephen L. Eifrid, etux			22 1:3	BO PM	426	Lots 7 & 8 Canary Add to Lake Redstone Sub.
	LAKE REDSTONE DEVELO		-	The Northern Trust Company		Aug • 2		BO PM	361 _345	Lots 7 & 8 Canary Add to Lake Redstone Sub.
	LAKE REDSTONE DEVELO		· · · ·	Stephen L. Mate, etux	361408	1968		30 PM	247	Lot 28 Chickadee Add to Lake Redstone Sub. Volume 247 of Mortgages on page 362
	LAKE REDSTONE DEVELO		· · · · · · · · · · · · · · · · · · ·	The Northern Trust Company	361705	1968		- 1	_345	Lot 28 Chickadee Add to Lake Redstone Sub.
ga	LAKE REDSTONE DEVELO		-	Josef K. Wallner, etux	361411	Aug. 2	1		247	Lot 12 Tanager Add to Lake Redstone Sub. Volume 247 of Mortgages on page 365
	LAKE REDSTONE DEVELO  LAKE REDSTONE DEVELO			The Northern Trust Company	_ 361412	1968		-	_345	Lot 12 Tanager Add to Lake Redstone Sub.
and a consequence of a first of the second of the second of the second of the second of the second of the second of the second of the second of the second of the second of the second of the second of the second of the second of the second of the second of the second of the second of the second of the second of the second of the second of the second of the second of the second of the second of the second of the second of the second of the second of the second of the second of the second of the second of the second of the second of the second of the second of the second of the second of the second of the second of the second of the second of the second of the second of the second of the second of the second of the second of the second of the second of the second of the second of the second of the second of the second of the second of the second of the second of the second of the second of the second of the second of the second of the second of the second of the second of the second of the second of the second of the second of the second of the second of the second of the second of the second of the second of the second of the second of the second of the second of the second of the second of the second of the second of the second of the second of the second of the second of the second of the second of the second of the second of the second of the second of the second of the second of the second of the second of the second of the second of the second of the second of the second of the second of the second of the second of the second of the second of the second of the second of the second of the second of the second of the second of the second of the second of the second of the second of the second of the second of the second of the second of the second of the second of the second of the second of the second of the second of the second of the second of the second of the second of the second of the second of the second of the second of the second of the second of the second of the second of the second of the second o			•	Paul G. Brink, etux	W.Deed	1968		BO PM	_247	Lot 11 Woodpecker Add to Lake Redstone Sub. etc. Volume 247 of Mortgages on page 368
	LAKE REDSTONE DEVELO			The Northern Trust Company Rudolph H.Kopecky, etux	Assign.Mtg. 361449 W.Deed	Aug. 2	•	O PM	345	Lot 11 Woodpecker Add to Lake RedstoneSub.  Also Pt: SE4 SW4 Sec. 24, T13N R3E, Town of LaValle  Lot 1 Lake Redstone Sub. (Original)
	LAKE REDSTONE DEVELO			The Northern Trust Company	361/151	1968		O PM	_247	Volume 247 of Mortgages on page 410 Lot 1 Lake "edstone Sub. (Original) SE4 SW4 24-13-3.
	LAKE REDSTONE DEVELO	. , .	•	Lawrence W. Baker, etux	361452 W.Deed	1968 Aug: 2		OO PM	345	Lots 16 & 17 Bunting Add to Lake Redstone Sub. etc.
	LAKE REDSTONE DEVELO			Donald A. Madsen, etux	361453	1968 Aug. 26		00 PM	345	Lot 34 Bunting Add to Lake-Redstone Sub. etc.
•	LAKE REDSTONE DEVELO	PMENT CORP.		The Northern Trust Company	361455 Assign.Mtg.	1968 Aug. 2		00 PM	_247 418	Volume_247_of_Mortgages_on_page_415
	LAKE REDSTONE DEVELO		•	Patricia J. Weidl	361456 W.Deed	1968 Aug. 2		00 PM	_345 _1i50	Lot 13 Chickadee Add to Lake Redstone Sub. etc.
	LAKE_REDSTONE_DEVELO	PMENT_CORP.		The Northern Trust Company	361458 Assign.Mtg.	1968 Aug 2 1968	26 .1:	00 PM	2147	Volume 247_of Mortgages_on_page_419
	LAKE_REDSTONE_DEVELOR	MENT_CORP.		Darrell_JKiley,_etux	361459 W.Deed	1968 Aug. 2				Lot 5, Grouse Add to Lake Redstone Sub.
	_									

(160-L

-	FAULTLESS-RECORD-INDEX										H. G. MILLER CO., MILWAYKEE Y-00757
		RANTOR GIVEN NAMES A TO K	GIVEN NAMES L TO Z	GRANTEE	1. NO. OF INSTRUMENT 2. KIND OF INSTRUMENT	H	1 1	ECEPTIO1	PART OF DAY	1. BOOK 2. PAGE	DESCRIPTION OF LANDS
	LAKE REDSTONE DEVELO	PMENT CORP.		Peter J. Postlewaite, etal		1968 Aug. 1968		1:00	PM		Lot 7, Grouse Add to Lake Redstone Sub. etc. Volume 247 of Mortgages on page 422
	LAKE REDSTONE DEVELO			The Northern Trust Company		Aug. 1968	1 1			425 345	Lot 7 Grouse Add to Lake Redstone Sub.
	LAKE REDSTONE DEVELO	V		Helen M. Lesiak		Aug. 1968		1:00		345	Lot 9 Killdeer Add to Lake Tedstone Sub.
	LAKE REDSTONE DEVELO			John Felcan, Jr. etux	W. Deed 361465	1968		2:50		345	Lot 9, Swallow Add to Lake redstone Sub. etc.
	LAKE REDSTONE DEVELO		-	JoAnne Valenti William A. Bowers, etux	W.Deed 361466 W.Deed	1968		2:50 2:50		345	Lot 9 Certified Survey No. 36, etc.  Lot 12 Woodpecker Add to LakeRedstone Sub. etc.
	LAKE REDSTONE DEVELO			The Northern Trust Company	3611468	1968		1		247 429	Volume 247 of Mortgages on page 426  Lot 12 Moodpecker Add to Lake Tedstone Sub.
	LAKE REDSTONE DEVELO			William F. Clark, etal	361513 W.Deed	1968		9:15		345 505	Lot 52 Catbird Add to Lake Redstone Sub. etc.
	LAKE REDSTONE_DEVELO	PMENT_CORP		William f. Clark, etal	361514 W.Deed			9:15			Lot 53 Catbird Add to Lake Redstone Sub. etc.
	LAKE REDSTONE DEVELO	PMENT CORP.		Maurice Stock etux	-361515 W.Deed		29	9:15	AM		Lot 10 Meadowlark Add to Lake Redstone Sub. etc.
	LAKE REDSTONE DEVELO	PMENT CORP.		The Northern Trust Company	361517 Assign.Mtg. 361518	1968 Aug. 1968	29	9:15	AM	247 514 345	Volume 247 of Mortgages on page 511.  Lot 10 Meadowlark Add to Lake Redstone Sub.
	LAKE REDSTONE DEVELO	PMENT CORP.		Ronald L. Woolsey, etux	W.Deed	Aug. 1968		.9:15	AM		Lot 30 Mockingbird Add to Lake Redstone Sub.  Volume 247 of Mortgages on page 515
	LAKE REDSTONE DEVELO	PMENT CORP.	a comparative decision to the control to the	The Northern Trust Company			29.	_9 <b>:1</b> 5	AM		Lot-30 Mockingbird Add to Lake Redstone Sub.
	LAKE REDSTONE DEVELO			Stanley T. Ptaszek, etux	W.Deed 361522	Aug. 1968		9:15	[]	512 345	Lots 56 & 57 Mockingbird Add to Lake Redstone Sub. etc.
	LAKE REDSTONE DEVELO			Paul W. Guetschow, etux	W.Deed 361523	1968		9:15		345	Lot 27 in Mourning Dove Add to Lake Redstone Sub. etc.
~	LAKE REDSTONE DEVELO			Bruce C. Larrabee, etux	W.Deed 361525	11968	1 1	9:15		247	Lot 10 Woodpecker Add to Lake Medstone Sub. etc. Volume 247 of Mortgages on page 518
	LAKE REDSTONE DEVELO			The Northern Trust Company	361.526	111968	1 1	9:15		3),5	Lot 10 Woodpecker Add to Lake Medstone Sub.
	LAKE REDSTONE DEVELO			James J. Heine, etux  The Northern Trust Company	W.Deed 361528	Aug. 1968	29	9:15	AM	518 247 525	Lot 43 Wren Addition to Lake Redstone Sub. etc.  Volume 247 of Mortgages on page 522  Lot 43 in Wren Add to Lake Redstone Sub. etc.
	LAKE REDSTONE DEVELO			James J. Heine, etux	1	1968 Aug.	29			345	SE' NE Sec. 15. T13N R3E. Town of LaValle
	LAKE REDSTONE DEVELO			Alberta Rasmussen	361530	1968				345	Lot 8 Certified Survey No. 36 according to survey, etc.
	LAKE REDSTONE DEVELO	PMENT CORP.		John J. Kannin, etux	W. Deed 361531 W. Deed 361533	Aug. 1968 Aug. 1968		9:15		523	Lot 2 Certified Survey No. 44
	LAKE REDSTONE DEVELO	PMENT CORP.		The Northern <sup>T</sup> rust Company	Assign Mtg.	Aug.		9:15	AM	247 528	Volume 247 of Mortgages on page 526  Lot 2 Certified Survey No. 44.
	LAKE REDSTONE DEVELO	PMENT CORP		William G. Lynk, etux	361534 W.Deed	1968 Aug.	1 1	9:15	ΑM		Lot 4 Certified Survey No. 45.
	LAKE REDSTONE DEVELO	PMENT CORP.		The Northern Trust Company	Assign Mtg.	1968 Aug. 1968	29	9:15	AM		Volume 247 of Mortgages on page 529.  Lot 4, Certified Survey No. 45.
٠, ١	LAKE REDSTONE DEVELO	MENT CORP.		Anna S. Sokol	.W.Deed	Aug. 1968	29	9:15	AM	. 1	Lot 3 Certified Survey No. 46.
	LAKE REDSTONE DEVELO	MENT CORP.		The Northern Trust Company	Assign.Mtg. 361540	Aug.	29	9:15	AM	247 534 345	Volume 247 of Mortgages on page 532 Lot 3 Certified Survey No. 46.
	LAKE REDSTONE DEVELOR	MENT CORP.		Raymond J. Zak, etux	W.Deed	Aug. 1968	1 1	9:15		. 526 2և7	Lot 1 Certified Survey No. 54.  Volume 247 of Mortgages on page 535.
	LAKE REDSTONE DEVELO			The Northern Trust Company	Assign.Mtg. 361543			9:15	AM	537 345	Lot 1 Certified Survey No. 54.  Lot 1 Certified Survey No. 55. Pt: SNZ SNZ, NNZ SNZ  Sec. 1 & Pt: SEZ SEZ Sec 2 T13N R3E. Town of LaValle.
	LAKE REDSTONE DEVELOR			Florence Quigley Anthony Cerceo, etux	W.Deed 361600 .W.Deed	Aug. 1968 Sept.	29			31.5	Sec. 1 & Pt: SEA SEA Sec 2 T13N R3E. Town of LaValle.  Lot 36 in Bunting Add. to Lake Redstone sub. etc
	LAKE REDSTONE MEVELOR			Robert S. Ferry, etux	361601	1968 Sept.		8:30		345 587	Lot 22 in Cardinal Add. to Lake Redstone sub.
	LAKE REDSTONE DEVELOR	MENT CORP.		Boleslaw C.Slawek, etux	W.DEED 361602 W.Deed	1968 Sept.		8:30	AM	345 588	Lot 15 in Chickadee Add. to Lake Redstone Sub.etc.
	LAKE REDSTONE DEVELOR	PMENT CORP.		Rodger R. Parker, etux	361604	1968 Sept. 1968	ľĺ	8:30	AM	345 589	Lots 8,9,10 in Magpie Add. to Lake Redstone Sub.etd.
	LAKE REDSTONE DEVELOR	MENT CORP.		William R. Rice, etal	W.Deed	Sept.	4	8:30	AM		Lot 3 in Robin Add. to Lake Redstone Sub.etc.
.	LAKE REDSTONE DEVELOR	MENT CORP.		The Northern Trust Co.	361608 Assign.Mtg.		4.	8 <b>:</b> 30 <i>I</i>	М	247_ 583	Volume 247 of Mortgages on page 581  Lot 3 in Robin Add.to Lake Redstone sub.
	LAKE REDSTONE DEVELOR	MENT CORP.		Ronald B. Kazel; setux.	361609 Wsileedtg. 361611		4	8 <b>:</b> 30 <i>l</i>		345 591 247	Lot 8 in Swallow Add. to Lake Redstone sub. etc. Volume 247 of Fortgages page 584
.	LAKE REDSTONE DEVELOP	ENT CORP.		The Northern Trust Co.	Assign.Mtg 361612	Sept   1968	77 1	8:30 <i>I</i>	i ii	586 345	Lot 8 in Swallow Add. to Lake Redstone Sub.etc.
	LAKE REDSTONE DEVELOR			Joseph J. Mangiaracina, et	ux W.DEED	Sept	4	8:30			Lot 8 in Thrush Add. to Lake Redstone Sub. etc.  Volume 247 of Mortgages on page 587  Lot 8 in Thrush Add. to Lake Redstone Sub. etc.
$\left  - \right $	LAKE REDSTONE DEVELOR			The Northern Trust o.	AssignmMtg	Sept 1968 Sept.				345	
	LAKE REDSTONE DEVELOR			Harry Richard Bach, Jr.	W. Deed	Sept. 1968 Sept.	1 1	8:30 <i>I</i> 8:30		375	Lot 39 in Wren Add to Lake Redstone Sub. etc.
	LAKE REDSTONE DEVELOR LAKE REDSTONE DEVELOR			Harry Richard Bach, Jr.  Harry Richard Bach, Jr.	267677	112000				596 34 <b>5</b> 598	Lot 40 in Wren Add. to Lake Redstone Sub. etc.  Lot 46 in Wren Add. to Lake Redstone Sub. etc.
	LAKE REDSTONE DEVELOR			Robert J. Blakeslee, etux	361635 W.Deed	Sept. 1968 Sep.	:5	10:50	АМ	ַ אויק וַ	Lot 18, Oriole Add to Lake Redstone Sub., etc
	LAKE REDSTONE DEVELO	MENT CORP.		Thomas F. Price, etux	361642	1968 Sept	1 1	3:30		345 620	
	LAKE RÉDSTONE DEVELOF	MENT CORP.		The Northern Trust Company	361644—Assign.Mtg	1968 Sept	5	3:30		247 613	Lots 27 & 30 Catbird Add to Lake Redstone Sub. — Volume 247 of Mortgages on page 609
	LAKE REDSTONE DEVELOP	MENT CORP.		Richard W. Edwards, etux	361645 W.Deed	1968 Sept	1	3:30		31,5	Lot 53 in Chickadee Add to Lake Redstone Sub.
		<u> </u>	J			<u> </u>					

	FAULTLESS RECORD INDEX	RANTOR				DATE	OF RE	CEPTION	N		Ha Ga MILLER GO A MILWAUKEE - Y-88757	
	SURNAME	GIVEN NAMES A TO K	GIVEN NAMES L TO Z	GRANTEE	1. NO. OF INSTRUMENT 2. KIND OF INSTRUMENT	MONTH	DAŸ		PART OF DAY	1. BOOK 2. PAGE	DESCRIPTION OF LANDS	
	LAKE REDSTONE DEVELOR	MENT CORP.		The Northern Trust Company	ll :		5 3	3:30	РМ	247 616	Volume 247 of Mortgages on page 614 Lot 53 in Chickadee Add to Lake Redstone Sub.	
	LAKE REDSTONE DEVELO	MENT CORP.		Norman L. Hoffman, etux	361648 — W.Deed 361650——	1968 Sept 1968	5 3	3:30	М	-345 623 -345	Lot 24 in Kingfisher Add to Lake Redstone Sub.	 
	LAKE REDSTONE DEVELO	MENT CORP.	-	Edward J. Crist, etux	W. Deed 361652	Sept 1968	53:	30 PI	1	625 247	Lot 12 Martin Add to Lake Redstone Sub.etc Lot 12 Martin Add to Lake Redstone Sub.	.
	LAKE REDSTONE DEVELO			The Northern Trust Company		Sept 1968		3:30		623 345	Volume 247 of Mortgages on page 620	;
	LAKE REDSTONE DEVELOR			Thomas W. Chudik, etux	-W.Deed -361655	Sept 1968		3:30		627 247	Lot 7, Meadowlark Add to Lake Redstone Sub. etc. Volume 247 of Mortgages on page 624.	<del></del>
	LAKE REDSTONE DEVELOR			The Northern Trust Company	361656	1968		3:30 F		627 -345	Lot 7 Meadowlark Add to Lake Redstone Sub.	
	LAKE REDSTONE DEVELO		•	Harry Richard Bach	W.Deed 361658	1968	- 1	3:30	1	629 _345	Lot 32 Mockingbird Add to Lake Redstone Sub. etc.	- { 
	LAKE REDSTONE DEVELO			Eugene Pocs, etux	W.Deed361659	1968		3:30		_345	Lot.10 Penguin Add to Lake Redstone Sub. etc.	
	LAKE REDSTONE DEVELO			Eugene Pocs, etux The Northern Trust Company	W.Deed 361661	Sept 1968 Sept	- 1	i	1	_247	Lot 11, Penguin Add to Lake Redstone Sub. etc.  Volume 247 of Mortgages on page 631.  Lots 10 & 11 Penguin Add to Lake Redstone Sub.	
	LAKE REDSTONE DEVELOR			Edward M. Janus, etux	361662 W.Deed	1968 Sept_		3:30		_345	Lot 8 Tanager Add to Lake Redstone Sub.	
	LAKE_REDSTONE DEVELOR		The second second second second second second second second second second second second second second second second second second second second second second second second second second second second second second second second second second second second second second second second second second second second second second second second second second second second second second second second second second second second second second second second second second second second second second second second second second second second second second second second second second second second second second second second second second second second second second second second second second second second second second second second second second second second second second second second second second second second second second second second second second second second second second second second second second second second second second second second second second second second second second second second second second second second second second second second second second second second second second second second second second second second second second second second second second second second second second second second second second second second second second second second second second second second second second second second second second second second second second second second second second second second second second second second second second second second second second second second second second second second second second second second second second second second second second second second second second second second second second second second second second second second second second second second second second second second second second second second second second second second second second second second second second second second second second second second second second second second second second second second second second second second second second second second second second second secon	The Northern Trust Company	361664	1968		3:30	1	247 637	Volume 247_of_Mortgages_on_page_635 Lot 8 Tanager_Add to Take Redstone Sub.	
	LAKE_REDSTONE DEVELOR			Floyd E. Boyer, etux	361665 W.Deed	1968 Sept		3:30		345 636	Lot 13 Whippoorwill Add to Lake Redstone Sub.	
A CONTRACTOR OF THE PARTY OF THE PARTY OF THE PARTY OF THE PARTY OF THE PARTY OF THE PARTY OF THE PARTY OF THE PARTY OF THE PARTY OF THE PARTY OF THE PARTY OF THE PARTY OF THE PARTY OF THE PARTY OF THE PARTY OF THE PARTY OF THE PARTY OF THE PARTY OF THE PARTY OF THE PARTY OF THE PARTY OF THE PARTY OF THE PARTY OF THE PARTY OF THE PARTY OF THE PARTY OF THE PARTY OF THE PARTY OF THE PARTY OF THE PARTY OF THE PARTY OF THE PARTY OF THE PARTY OF THE PARTY OF THE PARTY OF THE PARTY OF THE PARTY OF THE PARTY OF THE PARTY OF THE PARTY OF THE PARTY OF THE PARTY OF THE PARTY OF THE PARTY OF THE PARTY OF THE PARTY OF THE PARTY OF THE PARTY OF THE PARTY OF THE PARTY OF THE PARTY OF THE PARTY OF THE PARTY OF THE PARTY OF THE PARTY OF THE PARTY OF THE PARTY OF THE PARTY OF THE PARTY OF THE PARTY OF THE PARTY OF THE PARTY OF THE PARTY OF THE PARTY OF THE PARTY OF THE PARTY OF THE PARTY OF THE PARTY OF THE PARTY OF THE PARTY OF THE PARTY OF THE PARTY OF THE PARTY OF THE PARTY OF THE PARTY OF THE PARTY OF THE PARTY OF THE PARTY OF THE PARTY OF THE PARTY OF THE PARTY OF THE PARTY OF THE PARTY OF THE PARTY OF THE PARTY OF THE PARTY OF THE PARTY OF THE PARTY OF THE PARTY OF THE PARTY OF THE PARTY OF THE PARTY OF THE PARTY OF THE PARTY OF THE PARTY OF THE PARTY OF THE PARTY OF THE PARTY OF THE PARTY OF THE PARTY OF THE PARTY OF THE PARTY OF THE PARTY OF THE PARTY OF THE PARTY OF THE PARTY OF THE PARTY OF THE PARTY OF THE PARTY OF THE PARTY OF THE PARTY OF THE PARTY OF THE PARTY OF THE PARTY OF THE PARTY OF THE PARTY OF THE PARTY OF THE PARTY OF THE PARTY OF THE PARTY OF THE PARTY OF THE PARTY OF THE PARTY OF THE PARTY OF THE PARTY OF THE PARTY OF THE PARTY OF THE PARTY OF THE PARTY OF THE PARTY OF THE PARTY OF THE PARTY OF THE PARTY OF THE PARTY OF THE PARTY OF THE PARTY OF THE PARTY OF THE PARTY OF THE PARTY OF THE PARTY OF THE PARTY OF THE PARTY OF THE PARTY OF THE PARTY OF THE PARTY OF THE PARTY OF THE PARTY OF THE PARTY OF THE PARTY OF THE PARTY OF THE PARTY OF THE PARTY OF THE PARTY OF THE PARTY OF THE PARTY OF THE PARTY OF TH	LAKE REDSTONE DEVELO			The Northern Trust Company	261667	1068				247	Lot_13_Whippoorwill_Add_to_Lake_Redstone_SubVolume 247 of Mortgages on page 638	
	LAKE REDSTONE DEVELO			EuniceB. Berninger	361721 W. Deed	Sept 1968 Sept.					Lot 9, Martin Add. to Lake Redstone Sub., etc	,
	IAKE REDSTONE DEVELO	PMENT CORP.		Jacqueline J. Reis	361722 W.Deed	1968 Sept.	10	2:30	PM	345 706	Lot 11, Martin Add. to Lake Redstone Sub., etc	
	LAKE REDSTONE DEVELO	PMENT CORP.		Augustine J. Bona, etux	361723 W.Deed	1968 Sept.	. 10	2:3	o P	345 1 708	Lot 1, Martin Add. to Lake Redstone Sub., etc	
	LAKE REDSTONE DEVELO	PMENT CORP.	and the contract of the contract of	Northern Trust Company	AsgmteMtg.	1968 Sept.	10 2	2:30	РМ	247 671 <b>345</b>	Lot 1, Martin Add. to Lake Redstone Sub., etc Volume 247 of Mortgages on Page 658	
The state of the state of the state of the state of the state of the state of the state of the state of the state of the state of the state of the state of the state of the state of the state of the state of the state of the state of the state of the state of the state of the state of the state of the state of the state of the state of the state of the state of the state of the state of the state of the state of the state of the state of the state of the state of the state of the state of the state of the state of the state of the state of the state of the state of the state of the state of the state of the state of the state of the state of the state of the state of the state of the state of the state of the state of the state of the state of the state of the state of the state of the state of the state of the state of the state of the state of the state of the state of the state of the state of the state of the state of the state of the state of the state of the state of the state of the state of the state of the state of the state of the state of the state of the state of the state of the state of the state of the state of the state of the state of the state of the state of the state of the state of the state of the state of the state of the state of the state of the state of the state of the state of the state of the state of the state of the state of the state of the state of the state of the state of the state of the state of the state of the state of the state of the state of the state of the state of the state of the state of the state of the state of the state of the state of the state of the state of the state of the state of the state of the state of the state of the state of the state of the state of the state of the state of the state of the state of the state of the state of the state of the state of the state of the state of the state of the state of the state of the state of the state of the state of the state of the state of the state of the state of the state of the state of the state of the s	LAKE REDSTONE DEVELO	PMENT CORP.		Robert B. Johnson, etux	361726 W.Deed	1968 Sept.	10	2:30	PM	710	Lot 3, Martin Add. to Lake Redstone Sub. ste	
	LAKE REDSTONE DEVELO	PMENT CORP.	· ·	James E. Woods	361727 W.Deed 361729	1968 Sept.	10 2	2:30	PM	345 712 247	Lot 10, Martin Add. to Lake Redstone Sub., etc	<del></del>
	LAKE REDSTONE DEVELO			NORTHERN TRUST COMPANY	Asgmt.Mtg. 361730	Sept. 1968	10	2:30	PM	675	Volume 247 of Mortgages on Page 672	
	LAKE REDSTONE DEVELO	PMENT CORP.		Norbert A. Janusz, etux			10	2:30	PM	_345 714 _345	Mot 16, Oriole Add. to Lake Redstone Sub.,	
:	LAKE REDSTONE DEVELO	PMENT CORP.	· · · · · · · ·	Walter S. Zalesny, Jr.etw			11	3:40	PM		Lot 21 Mockingbird Add to Lake Redstone Sub.  Volume 247 of Mortgages on page 691	
	LAKE REDSTONE DEVELO	MENT CORP.		The Northern Trust Company			.11	_3 <b>:</b> 40	PM		Lot. 21 Mockingbird Add to Lake Redstone Sub.	
	LAKE REDSTONE DEVELO			Robert A. Kulkowski, etal	W.Deed 361.760	Sept 1968	11	3:40	РМ		Lots 22,23, & 24 Wren Add to Lake Redstone Sub.etc Volume 247 of Mortgages on page 694.	<u> </u>
	LAKE REDSTONE DEVELO			The Northern Trust Company	Assign.Mtg.	Sept 1968		3:40	PM	346	Lots 22,23, & 24 Wren Add to Lake Redstone Sub.etc	
	LAKE REDSTONE DEVELO	. , , , , , , , , , , , , , , , , , , ,		Anton E. Beringer, etux	W. Deed 361837	Sept. 1968	- 1	11:35		346	Lot 10 in Whippoorwill Add. to Lake Redstone Subd.	
· · ·	LAKE REDSTONE DEVELOR			Ross Montalbano, etux	W.Deed 361839	Sept	"			64 346  _65	Lot 14 in Falcon Add to Lake Redstone Sub. etc.  Lots 15 & 16 Magpie Add to Lake Redstone Sub. etc.	· · · `
	LAKE REDSTONE DEVELOP			Floyd G. Parker, etux  The Northern Trust Company	W.Deed 361841	Sept 1968 Sept	- 1			248	Volume 248 of Mortgages on page 45  Lots 15 & 16 Magpie Add to Lake Redstone Sub.	
	LAKE REDSTONE DEVELOR			Roman R. Sarwas, etux	361873	1968 Sept				- 346 - 98	Lot 16 Mockingbird Add to Lake Redstone Sub.	
	LAKE REDSTONE DEVELOR			James J. Heine, etux	361982 W.Deed	1968 Sept				346	Pt: SE <sup>1</sup> 4 NE <sup>1</sup> 5 Sec. 15, T13N R3E, Town of La Valle	
<u></u>	LAKE REDSTONE DEVELOR			The Northern Trust Company	267.081	1968 Sept.			·	_248	Volume 248 of Mortgages on page 144 tLot 43 Wren Add to Lake Redstone Sub.	
	LAKE REDSTONE DEVELOR	MENT CORP		Gordon L. Nelson, etux	362004	1968		1:55 H		- 346   209 .	Lot 38 Bluebird Add to Lake Redstone Sub.	
	LAKE REDSTONE DEVELO			Charles E. Enstrom, etux		Sept 968 Sept				_346	Lot 28 Cathird Add to Lake Redstone Sub. etc.	
	LAKE REDSTONE DEVELOR	MENT CORP.		The Northern Trust Company	Assign. Mtg.	1968 Sept	25 4	ı:55 ₽	М	248 <u> </u>	Volume 248 of Mortgages on page 159  Lot 28 Cathird Add to Lake Redstone Sub.	
	LAKE REDSTONE DEVELOR	MENT CORP		Vincent Drzewiecki, etux	362008 W.Deed	1968 Sept		- 1	ll	346 212	Lot 31 in Eagle Add to Lake Redstone Sub.	
	LAKE REDSTONE DEVELO	PMENT CORP.		Louis L. Laske, etal	W.Deed	1968 Sept	25 4	ı:55 F	M.		ot 12 Heron Add to Lake Redstone Sub. etc.	
and the same of the same of the same of the same of the same of the same of the same of the same of the same of the same of the same of the same of the same of the same of the same of the same of the same of the same of the same of the same of the same of the same of the same of the same of the same of the same of the same of the same of the same of the same of the same of the same of the same of the same of the same of the same of the same of the same of the same of the same of the same of the same of the same of the same of the same of the same of the same of the same of the same of the same of the same of the same of the same of the same of the same of the same of the same of the same of the same of the same of the same of the same of the same of the same of the same of the same of the same of the same of the same of the same of the same of the same of the same of the same of the same of the same of the same of the same of the same of the same of the same of the same of the same of the same of the same of the same of the same of the same of the same of the same of the same of the same of the same of the same of the same of the same of the same of the same of the same of the same of the same of the same of the same of the same of the same of the same of the same of the same of the same of the same of the same of the same of the same of the same of the same of the same of the same of the same of the same of the same of the same of the same of the same of the same of the same of the same of the same of the same of the same of the same of the same of the same of the same of the same of the same of the same of the same of the same of the same of the same of the same of the same of the same of the same of the same of the same of the same of the same of the same of the same of the same of the same of the same of the same of the same of the same of the same of the same of the same of the same of the same of the same of the same of the same of the same of the same of the same of the same of the same of the same of th	LAKE REDSTONE DEVELO	MENT CORP		The Northern <sup>T</sup> rust <b>Co</b> mpany	Assign.Mtg.		25 L	ı:55	PM	166	Volume 248 of Mortgages on page 163 ot 12 in Heron Add to Lake Redstone Sub.	
	LAKE REDSTONE DEVELOR	MENT CORP.		James F. Barnes, etal	W.Deed	1968 Sept	25 li	ı:55	PM	215	Lot 4 Jay Add to Lake Redstone Sub.	<u> </u>
	LAKE REDSTONE DEVELOR	MENT CORP.	,	The Northern Trust Company	Assign.Mtg.	1968 Sept 1968	25	1:55 F	М	21,8 169 346	Volume 248 of Mortgages on page 167 Lot 1 in Jay Add to Lake Redstone Sub.	
	LAKE REDSTONE DEVELO	MENT CORP.		Homer F. Stair etux .	W.Deed	Sept 1968	25	:155	РМ		Lot 14 in Jay Add to Lake Redstone Sub.	
	LAKE REDSTONE DEVELO	MENT CORP.		Russell S. Wilson, etux	W.Deed 362017	Sept	25.	4:55	РM	2173l <sub>1</sub> 6	Lot 6 in Loon Add to Lake Redstone Sub. etc.	 
	LAKE REDSTONE DEVELOR	MENT CORP.		Harold T. Hahn	W.Deed	Sept. 1968	25.	4:55	РМ	218	Lot 13 Martin Add to Lake Redstone Sub.	<u></u>
	LAKE REDSTONE DEVELOR	MENT CORP.		Lawrence A. Winer, etux	W.Deed 362020	Sept 1968				220	ot 23 Meadowlark Add to Lake Redstone Sub. etc. Volume 248 of Mortgages on page 170	-
	LAKE_REDSTONE_DEVELO			The Northern Trust Company	Assi gn. Mtg. 362021	Sept_ 1968	.25.	4:55	F M	173 346	Lot 23 in Meadowlark Add to Lake Redstone Sub.	
	LAKE REDSTONE DEVELOR	PMENT CORP.		Arnold_Sorensen,_etux	W.Deed	Sept	25	4:55_	PM	_222	Lot 14 Robin Add to Lake Redstone Sub. etc.	

DO LOCATE NAME BY REFERENCE TO KEYTABLE IN FRONT OF THIS SECTION.

_	FAULTLESS RECORD INDEX										H. C. MILLED CO. MILWAUKE V. 90757
		RANTOR GIVEN NAMES A TO K	GIVEN NAMES L TO Z	GRANTEE	1. NO. OF INSTRUMENT 2. KIND OF INSTRUMENT	DATE	OF R	ECEPTIO HOUR	N PART OF DAY	1. BOOK 2. PAGE	DESCRIPTION OF LANDS
	LAKE REDSTONE DEVELOP		2.10.2.	The Northern Trust Company		1968 Sept.	2 <sup>r</sup>	),,	РM	248 177	Volume 248 of Mortgages on page 174  Lot 14 Robin Add to Lake Medstone Sub. etc.
	LAKE REDSTONE DEVELOP			Lexy E. Bjorklund, etux	.362024	1968 Sept.	1		i l	346	Lot 28 Robin Add to Lake Redstone Sub. etc.
	LAKE REDSTONE DEVELOP			The Northern Trust Company	.362026	1968			1	248	Volume 248 of Portgages on page 178  Lot 28 Robin Add to Lake Redstone Sub.
	LAKE REDSTONE DEVELOP				_362027	1968			1 1	346	
	LAKE REDSTONE DEVELOP		•	John P. Nowakowski, etux The Northern Trust Company	362029	Sept. 1968		4:55 1:55	1	248 183	Lot 28 in Tanager Add to Lake Redstone Sub. etc. Volume 248 of Portgages on page 181 Lot 28 in Tanager Add to Lake Redstone Sub.
					362030	1968				346	
	LAKE REDSTONE DEVELOP			Richard D. Bagus, etux	362032	Sept 1968				_ 248	Lot 11 Warbler Add to Lake Redstone Sub. etc.  Volume 248 of Mortgages on page 184
	LAKE REDSTONE DEVELOR			The Northern Trust Company Calvin S. Robinson, etux	Assign .Mtg. 362033	Sept 1968	<b>2</b> 5	4:55	PM	186 .346	Lot 11 Warbler Add to Lake Redstone Sub.  Lot 6 Whippoorwill Add to Lake Redstone Sub.
•	LAKE REDSTONE DEVELOR			Quality Metal Finishing	362035	Sept 1968				_346	
	LAKE REDSTONE DEVELOP			Co., Inc.	362036	Sept_ 1968			1	346	Lot 9 Whippoorwill Add to Lake Redstone Sub.
	LAKE REDSTONE DEVELOP			Timothy C. Clark, etux	362038	Sept. 1968			1	248	Volume 248 of Mortgages on page 187
	LAKE REDSTONE DEVELOP			The Northern Trust Company	_362039	1968	i 1		1	346	Lots 13,14,15 & 16 Wren Add to Lake Redstone Sub.
	LAKE REDSTONE DEVELOP			Robert Votava, etux	<u> </u> _362040	Sept_ 1968			1 1	346	Lot 71 Wren Add to Lake Redstone Sub., etc.
	LAKE REDSTONE DEVELOP			George H. Warmuth	362041	Sept				346	Lot 1 Certified Survey #34, etc.
i	LAKE REDSTONE DEVELOR			Leonard Robert Icenogle, etc The Northern Trust Company		Sept 1968					Lot 2 Certified Survey No. 34, etc. Volume 248 of Mortgages on page 191
_	LAKE REDSTONE DEVELOP	MENT CORP:				Sept 1968	25	4:55 F	M	194 346	Lot 2 Certified Survey No. 34, etc.
	LAKE REDSTONE DEVELOP	MENT CORP.		Dona ld G. Jensen, etux	362016	Sept 1968			1 1	248	Lot 1 Certified Survey No. 44, etc.  Volume 248 of Mortgages on page 196
	LAKE REDSTONE DEVELOP	MENT. CORP.		The Northern Trust Company	Assign.Mtg.	Sept _ 1968	25	4:55	PM		Lot 1 Certified Survey No. 44. Volume 248 of Mortgages on page 282
	LAKE REDSTONE DEVELOR	MENT CORP.		The Northern Trust Company		0ct. 1968	1	10:20	AM		Lot 15 Tanager Add to Lake Redstone Sub.
	LAKE REDSTONE DEVELOP	MENT CORP.		Phillip R. Willis, etux	W.Deed	0ct. 1968	1.	10:20	AM		Lot 43 Kingfisher Add to Lake Redstone Sub.
_	LAKE REDSTONE DEVELOR	MENT CORP		Richard A. Gant, etux			٦.	10:20	AM		Lot 69 in Wren Add to Lake Redstone Sub. etc.
	LAKE REDSTONE DEVELOP	MENT CORP.		Edward G. Bohr, etux	W.Deed	0 <b>ct.</b> 1968		2:40	PM		Lot 15 in Tanager Add to Lake Redstone Sub.
	LAKE REDSTONE DEVELOP		, , .,	William A. Kater, etux	W.Deed	0ct. 1968		3:45	PM		Lot 38 in Cardinal Add to Lake Redstone Sub. etc.
	LAKE REDSTONE DEVELOR			Valter J. Erker, etal	W.Deed	0 <sub>ct</sub> .	2	3:45	PM		Lots 6,7 & 10 Catbird Add to Lake Redstone Sub. etc.  Volume 248 of Mortgages on page 297
	LAKE REDSTONE DEVELOR	, .		The Northern Trust Company	Assign.Mtg.		2	3:45	PM		Lots 6,7, & 10 Catbird Add to Lake Redstone Sub.
	LAKE REDSTONE DEVELO			Charles J. Stevens, Jr. eta	1 W.Deed	0ct. 1968	2	3:45	PM	328 346	Lot 5h Cathird Add to Lake Redstone Sub. etc.
•	LAKE REDSTONE DEVELOR	MENT CORP.		Charles J.Stevens, Jr. etal	M.Deed.	0 <sub>ct</sub> .	2	3:45	PM		Lot 55 Catbird Add to LakeRedstone Sub. etc.
	LAKE REDSTONE DEVELOR	MENT CORP.		Charles J.Stevens, Jr. etal		0ct. 1968	. 2	3:45	PΜ		Lot 56 Cathird Add to Lake Redstone Sub. etc.
-	LAKE REDSTONE DEVELOP	MENT CORP.		The Northern Trust Company	Assign. Mtg. 362172		2	3:45	ΡM		Volume 248 of Mortgages on page 301. Lots 54,55, & 56 Catbird Add to Lake Redstone Sub.etc.
	LAKE REDSTONE DEVELO	MENT CORP.		Ronald L. Lewis, et al	W.Deed 362173		2	3:45	PM		Lot 2 Grouse Add to Lake Redstone Sub. etc.
, ·	LAKE REDSTONE DEVELO	MENT CORP.		George E. Papadopoulos, etux	W.Deed	0ct.		3:45			Lot & Grouse Add to Lake Redstone Sub. etc.  Volume 248 of Mortgages on page 306
	LAKE REDSTONE DEVELO	MENT CORP.	t we state of the state of the state of the state of the state of the state of the state of the state of the state of the state of the state of the state of the state of the state of the state of the state of the state of the state of the state of the state of the state of the state of the state of the state of the state of the state of the state of the state of the state of the state of the state of the state of the state of the state of the state of the state of the state of the state of the state of the state of the state of the state of the state of the state of the state of the state of the state of the state of the state of the state of the state of the state of the state of the state of the state of the state of the state of the state of the state of the state of the state of the state of the state of the state of the state of the state of the state of the state of the state of the state of the state of the state of the state of the state of the state of the state of the state of the state of the state of the state of the state of the state of the state of the state of the state of the state of the state of the state of the state of the state of the state of the state of the state of the state of the state of the state of the state of the state of the state of the state of the state of the state of the state of the state of the state of the state of the state of the state of the state of the state of the state of the state of the state of the state of the state of the state of the state of the state of the state of the state of the state of the state of the state of the state of the state of the state of the state of the state of the state of the state of the state of the state of the state of the state of the state of the state of the state of the state of the state of the state of the state of the state of the state of the state of the state of the state of the state of the state of the state of the state of the state of the state of the state of the state of the state of the state of the state of the	The Northern Trust_Company			2	3:45	PM		Lot 4 Grouse 'dd to Lake Redstone Sub.
٠.	LAKE REDSTONE DEVELO	MENT CORP.	. ,	Richard L.LeFever, etux		Oct.	2	3:45	PM	340	Lots 26,27,28,29, & 30 Meadowlark Add to Lake Redstone Sub.etc.
17.5	LAKE REDSTONE DEVELO	MENT CORP.		The Northern Trust Company	Assign .Mtg .	1%8 Oct. 1%8		3:45	PM	248 313 346	Volume 208 of Mortgages on page 310  Lots 26,27,28,29,830 Meadowlark Add to Lake Redstone Sub.
	LAKE REDSTONE DEVELO	MENT_CORP.		George Obradovich, etux	362179 W.Deed 362180	0ct. 1968	2.	3:45	PM		Lot 16 Robin Add to Lake Redstone Sub. etc.
	LAKE REDSTONE DEVELO	MENT CORP.		Harold J. Werner, etux	W.Deed	0ct 1968	2	3:4	PN	3140	Lot 14 Whippoorwill Add to Lake Redstone Sub.
	LAKE REDSTONE DEVELO	PMENT CORP.	,	Alvin Dennis, etux	362181 W.Deed	Oct.		3:45	PM	345	Lot 6 Woodpecker Add toLake Redstone Sub. etc.
]	LAKE REDSTONE DEVELO	MENT CORP.		The Northern Trust Company	362183 Assign.Mtg.	1968 Oct.	. 2	3:45	РМ		Volume 248 of Mortgages on page 314  Lot 6 Woodpecker Add to Lake Redstone Sub.
ļ	LAKE REDSTONE DEVELO	PMENT CORP.		James B. Kurtzweil, etux	362184 W.Deed	1968 Oct.	2	3:45	М	346 347	Lots 12 & L3 Certified Survey #37, etc.
	LAKE REDSTONE DEVELO	PMENT CORP.		Edmund S. Tunison, etux	362191 W.Deed	1 1	_	10:40	AM	346 356	Lot 3 Lake Redstone Sub. (Orig), plus Pt: SE SW4, Sec. 24, T13N R3E, Town of LaValle.
	LAKE REDSTONE DEVELOP	MENT CORP.		The Northern Trust Company		1968 Oct.	-3	10:40	AM	248	Volume 248 of Mortgages on page 319  Lot 3 Lake Redstone Sub. Orig & Pt: SE SW 24-13-3
	LAKE REDSTONE DEVELO	PMENT CORP.		David E. Lutz, etal	362221 S W.Deed	1968 Oct.	4	8:45	AM	321 346 377	Lot 42, Catbird Add. to Lake Redstone Sub., etc.
	LAKE REDSTONE DE <b>V</b> ELO	PMENT CORP.		Northern Trust Company	362223 Asgmt.Mtg.	1968 Oct.		8:45	АМ		Lot 43 & 42, Catbird Add. to Lake Redstone Sub. Volume 248 of Mortgages on Page 358.
	LAKE REDSTONE DEVELOR	PMENT_CORP.		Victor R. Schulz, etal	.362280 W.Deed	1968 Oct.		10:00	AM		Lot 16 Penguin Add to Lake Redstone Sub. etc.
	LAKE REDSTONE DEVELO	MENT CORP.		The Northern Trust Company		1968 Oct.	9	10:00	AM		Volume 248 of Mortgages on page 394  Lot 16 Penguin Add to Lake Redstone Sub.
	LAKE REDSTONE DEVELOP	MENT CORP.	·	Norbert J. Boyan, etux	W.Deed	1968 Oct.		9:00	АМ		Lot 6 Warbler Add to Lake Redstone Sub.
	LAKE REDSTONE DEVELOP	MENT CORP.		William H. Kring, etux	362327 W.Deed	1968 0ct.		9:00	AM		Lot 50 Bluebird Add to Lake Redstone Sub. etc.
	LAKE REDSTONE DEVELOF	MENT CORP.		Walter C. Kohlhoff, etux		1968 Oct.	11	9:00	ΑM	_346 _485	Lots 22,23,24, & 25 Catbird Add to Lake Redstone Sub. etc.
	,										

160-N

	FAULTLESS-RECORD-INDEX	RANTOR			1	DATE	OF RE	CEPTION	Ι.	. воок	H. G. MILLER CO., MILWAUKEE - Y-89757
	SURNAME	GIVEN NAMES A TO K	GIVEN NAMES L TO Z	GRANTEE	1. NO. OF INSTRUMENT 2. KIND OF INSTRUMENT	MONTH	DAY	HOUR PA	RT 2	2. PAGE	DESCRIPTION OF LANDS
	LAKE REDSTONE DEVELOP	MENT CORP.		The Northern Trust Company	362330 Assign.Mtg. 362331—	1968 Oct. 1968	11 9	00 AM	1	248  438 346	Volume_248_of_Mortgages_on_page_435Lots_22,23,24, & 25 Catbird Add to Lake Redstone Sub.
	LAKE REDSTONE DEVELOP	MENT CORP.		Gerald L. Werrbach, etux	W.Deed		11 þ	00 A1	M    1		Lot 2 Falcon Add to Lake Redstone Sub. etc.
,	LAKE REDSTONE DEVELOP	MENT CORP.		Ernest Truman brown, etux	W.Deed 362334		11 9	00 AM	1	488	Lot 8 Grouse Add to Lake Redstone Sub. etc. Volume 248 of Mortgages on page 439
	LAKE. REDSTONE DEVELOF	MENT CORP.	<del>.</del>	The Northern Trust Company	Assign.Mtg.	Oct.	11 9	00 A1	м 📗 1	442	Lot 8 Grouse Add to Lake Redstone Sub.
	LAKE REDSTONE DEVELOR	MENT CORP.		Frank J. Jareczek, etux	362335 W.Deed		11	9:00 A1	<u>м 📗</u>	346 1,90	Lot 2 Gull Add to Lake Redstone Sub.
Appropriate training to the Control of the Control of the Control of the Control of the Control of the Control of the Control of the Control of the Control of the Control of the Control of the Control of the Control of the Control of the Control of the Control of the Control of the Control of the Control of the Control of the Control of the Control of the Control of the Control of the Control of the Control of the Control of the Control of the Control of the Control of the Control of the Control of the Control of the Control of the Control of the Control of the Control of the Control of the Control of the Control of the Control of the Control of the Control of the Control of the Control of the Control of the Control of the Control of the Control of the Control of the Control of the Control of the Control of the Control of the Control of the Control of the Control of the Control of the Control of the Control of the Control of the Control of the Control of the Control of the Control of the Control of the Control of the Control of the Control of the Control of the Control of the Control of the Control of the Control of the Control of the Control of the Control of the Control of the Control of the Control of the Control of the Control of the Control of the Control of the Control of the Control of the Control of the Control of the Control of the Control of the Control of the Control of the Control of the Control of the Control of the Control of the Control of the Control of the Control of the Control of the Control of the Control of the Control of the Control of the Control of the Control of the Control of the Control of the Control of the Control of the Control of the Control of the Control of the Control of the Control of the Control of the Control of the Control of the Control of the Control of the Control of the Control of the Control of the Control of the Control of the Control of the Control of the Control of the Control of the Control of the Control of the Control of the Control of the Control of the Control	LAKE REDSTONE DEVELOP	MENT CORP.		The Northern Trust Company		1968 Oct.	11	9:00 A1	M    . 1	445	Volume 248 of Mortgages on page 443  Lot 2 Gull Add to Lake Redstone Sub.
	LAKE REDSTONE DEVELOP	MENT CORP.		Frank J. Demuth	362338 .W.Deed		11	9:00 A	м    . 1	346  491	Lot 3 Gull Add to Lake Redstone Sub. Volume 248 of Mortgages on page 446
	LAKE REDSTONE DEVELOP	MENT CORP.	was amount of the second	The Northern Trust Company	362340 Assign.Mtg.	1968 Oct.	11	9:00 AI	M   1	448 !	Volume 248 of Mortgages on page 446  Lot 3 Gull Add to Lake Redstone Sub.
	LAKE REDSTONE DEVELOP	MENT CORP.		John E. Hetlinger, etux	W.Deed		11	9:00 A	М∥		Lot 4 Gull Add to Lake Redstone Sub.
	LAKE REDSTONE DEVELOF	MENT CORP.		The Northern Trust Company			11	9:00 A	мШ	451	Volume_248_of_Mortgages_on_page_449 Lot 4 Gull Add to Lake Redstone Sub.
	LAKE REDSTONE DEVELOR	MENT CORP.		John M. Fanning, etux	362344 W.Deed	1968 Oct.	11.	9:00 A		346 493	Lot 5, Gull Add to Lake Redstone Sub.
	LAKE, REDSTONE DEVELOR	MENT CORP		The Northern Trust Company	362346 Assign.Mtg.	1968 Oct.	11	9:00 A		248 454	Lot 5, Gull Add to Lake "edstone Sub.  Volume 248 of Mortgages on page 452
	LAKE_REDSTONE_DEVELOR	MENT CORP.		Gottfried F. Wirtz, Jr. et	362347 x W.Deed	1968		9:00 A	_	346	Lot 7 Gull Add to Lake Redstone Sub.
	LAKE REDSTONE DEVELOR			The_Northern_Trust_Company	362349	1968	- 1	9:00 Al		248	Lot 7 Gull Add to Lake Redstone Sub.  Volume 248 of Mortgages on page 455
	LAKE REDSTONE DEVELOR			William R. McDonough, etal	362350	1968		9:00 AI		346	Pt: SW4 SW4, SE4 SW4, Sec.1, T13N R3E, Town of LaValle. Outlot 1 Gull Add to Lake Redstone Sub.
	LAKE REDSTONE DEVELOR			The Northern Trust Company	_362352	1968		2:00 AM		248 461	Volume 248 of Mortgages on page 458  Pt: SW4 SW4 SE4 SW4 Sec.1-13-3 Tn.LaValle, etc.
	LAKE REDSTONE DEVELOR			William H. Zrelak, etux	362353 W•Deed	1968	ĺ	2:00 A		3461	Pt: SW4 SW4 Sec. 1 Tl3N R3E, & NW4 NW4 & NE4 NW4 Sec. 12, Tl3N R3E, Town of LaValle.
	LAKE REDSTONE DEVELOR			The Northern Trust Company	362355	1968	- 1	2:00 A		248	Volume 248 of Mortgages on page 462 Pt: SW4 SW4 Sec.1 T13N R3E, & NW4 NW4 & NE4 NW412-13-3
	LAKE REDSTONE DEVELOR			Donald J. McGraw, etux	362356 W.Deed	1968	٠	9:00 AI		346	Lot 15 Martin Add to Lake Redstone Sub. etc.
	LAKE REDSTONE DEVELOR	ĺ	***	The Northern Trust Company	362358	1968 Oct.	İ	9:00 AI		248 468	Volume 248 of Mortgages on page 465  Lot 15 Martin Add to Lake Redstone Sub.
	LAKE REDSTONE DEVELOP	,		Ronald F. Becker, etux	362359 W.Deed	1968		9:00 A		346	Lots 44, 45, 46, & 47 in Mockingbird Add to Lake Redstone Sub. etc.
	LAKE REDSTONE DEVELOR	•	:	The Northern Trust Company	362361	1968		2:00 A	_	248 472	Lots 44,45, 46, & 47 in Mockingbird Adde to Lake Red- Volume 248 of Mortgages on page 469
I	LAKE REDSTONE DEVELOR			Gerald S. Scott, etux	362362 . W.Deed	1968	- 1	9:00 AI	_	346 503	Lots 51 & 52 in Mockingbird Add to Lake Redstone Sub.
	LAKE REDSTONE DEVELOR			The Northern Trust Company	362364	1968		9:00 A	_	248	Lots 51 & 52 Mockingbird Add to Lake Redstone Sub.  Volume 248 of Mortgages on page 473
	LAKE REDSTONE DEVELOR			Glenn E. Coppens, etux	362365 W.Deed	1968	- 1	9:00 AI		346	Lot 6 Swallow Add to Lake Redstone Sub, etc.
	LAKE REDSTONE DEVELOR			The Northern Trust Company	362367	1968 Oct.		9: 00 A		248	Lot 6 Swallow Add to Lake "edstone Sub.  Volume 248 of Mortgages on page 476
	LAKE REDSTONE DEVELOR			John D. Montzingo, etak	_362368 _W.Deed	1968 Oct.		9:00 A		346	Lot 26 Tanager Add to Lake Redstone Sub. etc.
	LAKE REDSTONE DEVELOR			The Northern Trust Company	_362370	1968	- 1	9:00 A	_	248 181	Volume 248 of Mortgages on page 479  Lot 26 in Tanager Add to Lake Redstone Sub.
	LAKE REDSTONE DEVELOR			James M. Ryan, etal	362371 W.Deed	1968	İ	9:00 A		346	Lot 5 Certified Survey No. 45
.	LAKE REDSTONE DEVELOR			The Northern Trust Company	362373	1968	- 1	9:00 A		248  181	Lot-5 Certified Survey No. 45.  Volume 248 of Mortgages on page 482
	LAKE REDSTONE DEVELOP			Gregory P. Patin, etux	362464 L.Cont.	1968 Oct.	17	3:00 PM	. 31 "	346 600	Lot 22, Pheasant Mdd. to Lake Redstone Sub., etc.
	LAKE REDSTONE DEVELOR	MENT CORP.		William E. Bergfeld, etux	362641 W.Deed	1968 Oct. B	0 8:	 115 AM	-   -	_34 <b>7</b>	Lot 27 Lake Redstone Sub. (Orig), etc.
	LAKE REDSTONE DEVELOR			Jeanette M. Ruxton	362642 W.Deed	1968	- 1	3:45 AI		-347_ 78	Lot 50 Lake Redstone (Orig) Sub. etc.
	LAKE REDSTONE DEVELOR			Erwin H. Behrens, etux	_362643 W.Deed	1968	- 1	3:45 AM		.347 79	Lot 42 Bluebird Add to Lake Redstone Sub. etc.
	LAKE REDSTONE DEVELOR			The Northern Trust Company	36 2645	1968		8:45 AI	_2	248_	Assigns Vol. 248 of Mortgages on page 679  Lot 12 Bluebird Add to Lake Medstone Sub.
	LAKE REDSTONE DEVELOR			Julius Siewert, etux	362646 W.Deed	1%8		8:45 A1	1	347	Lots 47 & 48 Bluebird Add to Lake Redstone Sub. etc.
	LAKE REDSTONE DEVELO		-	The Northern Trust Company	362648	1968		8:45 AI	:	248	Assigns Vol. 248 of Mortgages on page 682
	LAKE REDSTONE DEVELOR			Walter L. Grajek, etal	362649 W.Deed	1968		8:45 A		347	ot 16 Bob-O-Link Add to Lake Redstone Sub. etc.
	LAKE REDSTONE DEVELOR	,		Raymond M. Krask, etux.	362650 W.Deed	1968 Oct.		8:45 A	_;	347	Lot 51 Catbird Add to Lake Redstone Sub. etc.
The second second second second second second second second second second second second second second second second second second second second second second second second second second second second second second second second second second second second second second second second second second second second second second second second second second second second second second second second second second second second second second second second second second second second second second second second second second second second second second second second second second second second second second second second second second second second second second second second second second second second second second second second second second second second second second second second second second second second second second second second second second second second second second second second second second second second second second second second second second second second second second second second second second second second second second second second second second second second second second second second second second second second second second second second second second second second second second second second second second second second second second second second second second second second second second second second second second second second second second second second second second second second second second second second second second second second second second second second second second second second second second second second second second second second second second second second second second second second second second second second second second second second second second second second second second second second second second second second second second second second second second second second second second second second second second second second second second second second second second second second second second second second second second second second second second second secon	LAKE REDSTONE DEVELOR	,		Harold A. Mipley, etux	362651 W.Deed	1968 Oct.		8:15 A	_;	34 <b>7</b> 86	Lot 61 Chickadee Add to Lake Redstone Sub.
	LAKE REDSTONE DEVELOR			Roger L. Pfluger, etux	362652 W•Deed:	1968		8:45 AI		347 87	Lot 9 Gull Add to Lake Redstone Sub.
	LAKE REDSTONE DEVELOR			The Northern Trust Company	362654	1968		8:45 A1	2	248	Assigns Volume 21,8 of Mortgages on page 685————————————————————————————————————
	LAKE REDSTONE DEVELOR			Alexander C. Kocielski;etu	_362655	1968		8:45 A	-	347 88	Lot 16 Meadowlark Add to Lake Redstone Sub etc.
	LAKE_REDSTONEEVELOR LAKE_REDSTONE-DEVELOR			Pert_Y. Vaillancourt, etux	_362656	1968		8:45 A	_;	347—— - 90——	Lots 53 & 54 Mockingbird Add to Lake Redstone Sub.etc
	LAKE REDSTONE DEVELOR			The Northern Trust Company	362658	1968		8:45 AN	_2	248	Assigns Vol. 248 of Mortgages on page 688  Lots 53 & 54 Mcckingbird Add to Lake Redstone Sub.
	LAKE REDSTONE DEVELOP		•	Henry P. Olsen, etux	362659 W.Deed	1968 Oct.		8: 45 AI	M	347 92	Lots 3,4, & 5 Penguin Add to Lake Redstone Sub.etc.
	LAKE REDSTONE DEVELOR		are consistent to the control of the control of the control of the control of the control of the control of the control of the control of the control of the control of the control of the control of the control of the control of the control of the control of the control of the control of the control of the control of the control of the control of the control of the control of the control of the control of the control of the control of the control of the control of the control of the control of the control of the control of the control of the control of the control of the control of the control of the control of the control of the control of the control of the control of the control of the control of the control of the control of the control of the control of the control of the control of the control of the control of the control of the control of the control of the control of the control of the control of the control of the control of the control of the control of the control of the control of the control of the control of the control of the control of the control of the control of the control of the control of the control of the control of the control of the control of the control of the control of the control of the control of the control of the control of the control of the control of the control of the control of the control of the control of the control of the control of the control of the control of the control of the control of the control of the control of the control of the control of the control of the control of the control of the control of the control of the control of the control of the control of the control of the control of the control of the control of the control of the control of the control of the control of the control of the control of the control of the control of the control of the control of the control of the control of the control of the control of the control of the control of the control of the control of the control of the control of the control of the control of the control of the	The Northern Trust Company	362661	1968	·	8:45 A		248	Assigns Vol. 248 of Mortgages on page 692  Lots 3,4, & 5 Penguin Add to Lake Redstone Sub.
	۱۳۰۱ که از ۱۳۰۱ که دور در ۱۳۰۱ کا و بدر می مراههای به بیسته و در ۱۳۰۰ میست	in the manner of the second							Ì		

GENERAL INDEX-GRANTOR 160-P DE LOCATE NAME BY REFERENCE TO KEYTABLE IN FRONT OF THIS SECTION. GRANTOR DATE OF RECEPTION BOOK NO. OF INSTRUMENT GRANTEE DESCRIPTION OF LANDS GIVEN NAMES KIND OF INSTRUMENT GIVEN NAMES A TO K MONTH HOUR 2. PAGE 362662 1968 347 8:45 AM Lots 7,8, & 9, Penguin Add to Lake Redstone Sub.etc. Richard ". Yager, etux. W.Deed Oct. 30 94 LAKE REDSTONE DEVELOPMENT CORP. 362664 1968 347 LAKE REDSTONE DEVELOPMENT CORP. 8:45 Lot 12 Penguin Add to Lake Redstone Sub. etc. W.Deed . Oct. 30 AM 96 William L. Albert, etux 362665 1968 347 LAKE REDSTONE DEVELOPMENT CORP. Lot 13 Penguin Add to Lake Redstone Sub. etc. Edward P. Schwarz, etux W.Deed . Oct. 30 8:45 AM 98 Assigns Volume 248 of Mortgages on page 698 Lots 12 & 13 Penguin Add to Lake Redstone Sub. 248 362667 1968 8:45 LAKE REDSTONE DEVELOPMENT CORP. The Northern Trust Company Assign.Mtg Oct. 30 AM 701 362668 1968 347 Lot 13 Tanager Add to Lake Redstone Sub W.Deed Oct Norbert Gliedt 1968 248 Assigns Volume 248 of Mortgages on page 702 362670 The Northern Trust Company Assign.Mtg LAKE REDSTONE DEVELOPMENT CORP. 8:45 Lot 13 Tanager Add to Lake Redstone Sub. Oct. 30 AM .704 1968 347. 362671 W.Deed  $0_{ct}$ . 30 8:45 AΜ 101 Lots 6 & 7 Thrush Add to Lake Redstone Sub. etc. Bert Y. Vaillancourt, etux LAKE REDSTONE DEVELOPMENT CORP. 248 Assigns Volume 248 of Mortgages on page 705 .362673. 1968 30 8:45 Lots 6 & 7 Thrush Add to Lake Redstone Sub. 707 The Northern Trust Company Assign.Mtg. .Oct. 347 362674 1968 Lots 51 & 52 Wren Add to Lake Redstone Sub. etc. Assigns Volume 248 of Mortgages on page 708 Willibald Wedam, etux 30. 8:45 AM 103 LAKE REDSTONE DEVELOPMENT CORP. W.Deed Oct. 1968 248... .362676. Lots 51 & 52 Wren Add to Lake Redstone Sub. The Northern Trust Compar Assign M 362677 1968 347 Gerald P. Smith, etux. W.Deed 30 8:45 105 Lot 3. Certified Survey. # 34, etc. LAKE REDSTONE DEVELORMENT CORP. Oct. 1968 362678 347... 30 8:45 Louis Sagal Oct. 107 Lot.4 Certified Survey, #.34 & Lot 5 Cert.Survey, .W.Deed LA KE. REDSTONE DEVELOPMENT. CORP. Assigns Volume 248 of Mortgages on page 712 1968 248\_ \_362680 Lot 4 Cert. Survey#34 & Lot 5 Cert. Survey 35. The Northern Trust Company 30 8:45 AM Assign.Mtg Oct. .715. LAKE REDSTONE DEVELOFMENT CORP. 347 362681 1968 109 8:45 Lots 6 & 7 Cert.Survey #35, etc. LAKE REDSTONE DEVELORMENT CORP. .W.Deed Oct. 30. AM Julius Siewert, etux ... 1%8 248 Assigns Volume 248 of Mortgages on page 716 362683 Lots 6 & 7 Cert. Survey # 37. The Northern Trust Company Oct. 719 Assign Mtg AKE REDSTONE DEVELORMENT CORP 347 362684 1968 Robert W. McKeithen Jr. etux W.Deed Oct. 30 8:45 AM 111 Lot 10 Certified Survey # 36 & Lot 11 Cert. Survey #37, etc LAKE REDSTONE DEVELORMENT CORP. Assigns Volume 248 of Mortgages on page 720. 362686 1968 248 The Northern Trust Company Lot 10 Cert. Survey. #36 & Lot 11 Cert.Survey #37 Assign .Mtg 30 8:45 AM .721 Oct. LAKE REDSTONE DEVELOPMENT CORP. 1968 347 362687 0ct. 30. 8:45 AM 113 Lot 1 Certified Survey # 48, etc. LAKE REDSTONE DEVELORMENT CORP. William H. Grenell, etux. W.Deed Assigns Vol. 248 of "ortgages on page 722. 362689 1968 248 The Northern Trust Company 30 8:45 .725 Lot 1 Certified Survey # 48. AM Assign.Mtg Oct. LAKE REDSTONE DEVELOPMENT CORP. 362690 1968 347 Lot 12 Cert. Survey #50 & Lot 14 Cert. Survey #51et Willibald Wedam, etux W.Deed LAKE REDSTONE DEVELOHMENT CORP Assigns Volume 248 of Mortgages on page 726 1968 248 362692 The Northern Trust Company Lot 12 Cert.Survey #50 & Lot 14 Cert.Survey # 51. Assign Mtg 0ct. 1968 30 8:45 AM 729 LAKE REDSTONE DEVELORMENT CORP. 347. 362693 LAKE REDSTONE DEVELORMENT CORP. Edward J. Golden, et ux. Oct. 30 8:45 AM 117 Lot 13 Cert.Survey No. 51, etc. W.Deed Assigns Volume 248 of Mortgages on page 730 362695 1968 248 8:45 AM Lot 13 Certified Survey #51. The Northern Trust Company Assign . Mtg. 733 LAKE REDSTONE DEVELORMENT CORP. Oct. 30 347. Town of LaValle 362696 1968 Pt: Wand Sec.24; SE NE, NE, NE, SE, Sec.23 T13N R3 LAKE REDSTONE DEVELOPMENT CORP. .8:45 119 Dr. Junji Hasegawa, etux W.Deed Oct. .30 MA 347. 1968 362697 Elmer Swanson Jr. etux Lot 55 Lake Redstone Sub. (Original) T.T.Deed 120 1968 347 362763 411:00 Lot 8 Oriole Add to Lake Redstone Sub AKE REDSTONE DEVELOPMENT CORP. Elmer Swanson, Jr. etal Nov. 170 .W.Deed 362764 1968 347 Elmer Swanson, Jr. etal Lot 9 Oriole Add to Lake Redstone Sub AKE REDSTONE DEVELOPMENT CORP, W.Deed. 41:00 PM 171 Nov. 1968 347 218 362809 Patricia H. Ranachowicz, et LAKE REDSTONE DEVELOPMENT CORP. .W.Deed 7 11:45 AM Lot 1 Gull Add to Lake Redstone Sub. Nov. 249 78 347 Volume 249 of Mortgages on page 76 362811 1968 The Northern Trust Company Nov. Lot 1 Gull Add to Lake Redstone Sub. 11:45 AM ssign .Mtg. 362812 1968 W.Deed 219 LAKE REDSTONE DEVELOPMENT CORP. Lot 10 Kingfisher Add to Lake Redstone Sub Nov. 362813. 1968 Diane Yoch 220 Lot 24 Meadowlark And to Lake Redstone Sub. etc. LAKE REDSTONE DEVELOPMENT CORP. Nov. 7 111:45 W.Deed . 362814... 1968 Lawrence h. Hadigan, Jr. LAKE REDSTONE DEVELOTMENT CORP. W.D eed 7 11:45 AM 222 Lot 25 Meadowlark Add to Lake Redstone Sub. etc. Nov. 362815 347 1968 11:45 AM Lot 1 Raven Add to Lake Redstone Sub. 224 LAKE REDSTONE DEVELOPMENT CORP. Charles B. Mueller etux W.Deed Nov. 347 225 362816 1968 11:45 AM Andrew Santeralli, etux LAKE REDSTONE DEVELOPMENT CORP. Lots 1 & 2 Thrush A.d to Lake Redstone Jub. etc. W.Deed -Nov. Volume 249 of Mortgages on page 79 362818 1968 249 LAKE REDSTONE DEVELOPMENT CORP The Northern Trust Company 362819 1968 347. LAKE REDSTONE DEVELOPMENT CORP. .7 11:45 AM 227 Lots 44& 45 Wren Add to Lake Redstone Sub., etc. Jamer R. Jolly W.Deed. Nov. 347 362820 1968 7 111:45 AM LAKE REDSTONE DEVELOTMENT CORP. Robert K. Nelson, etux W.Deed Nov. 229 Lots 10 & 11 Certified Survey #50, etc. 362821 1968 347. 231 347 321 Lot 23 Chickadee Add to Lake Redstone Sub. etc. LAKE REDSTONE DEVELOPMENT CORP. 11:45 AM Theodore Dowgun, etux W.Deed . Nov. 1968 362942 Lots 29, 30, Canary Add to Lake Redstone Sub. 8:00 AM LAKE REDSTONE DEVELOPMENT CORP. George O. Larsson, etux W.Deed. Nov. 18 2119 192 Volume 249 of Mortgages on Page 190. Lots 29, 30, Canary Add. to Lake Redstone Sub. 362944 Asgmt.Mtg. 1968 18 8:00 AM LAKE REDSTONE DEVELOPMENT CORP. Northern Trust Company Nov. 362945 W. Deed 347 322 1968 Nov. LAKE REDSTONE DEVELOPMENT CORP. 18 8:00 AM Richard D. Leehndorf, etux Lots 61, 62, Goldfinch Add. to Lake Redstone Sub. etc.. Volume 249 of Mortgages on Page 193. Lots 61, 62, Goldfinch Add to Lake Redstone Sub. 249 196 362947 1968 IA KE REDSTONE DEVELOPMENT CORP. Northern Trust Company Asgmt.Mtg. 362948 W.Deed Nov. 1968 MA 00:8 18 347 324 18 LAKE REDSTONE DEVELOPMENT CORP. Leonard A. Peplin, etux MA 00:8 Lot 2, Killdeer Add. to Lake Redstone Sub. Nov. 249 362950 1968 Volume 249 of Mortgages on Page 197. 199 347 LAKE REDSTONE DEVELOPMENT CORP. Northern Trust Company Nov. 1968 18 8:00 AM Asgmt.Mtg. Lot 2, Killdeer Add. to Lake Redstone Sub. 362951 W. Deed LAKE REDSTONE DEVELOPMENT CORP. 18 | 8:00 AM 325 Lots 13, 14, Magpie Add. to Lake Redstone Sub., etc.. Harold L. Crabtree, etux Nov. 249 202

362953

Asgmt.Mtg.

Northern Trust Company

William Robert Brown, etux W.Deed

LAKE REDSTONE DEVELOPMENT CORP.

LAKE REDSTONE DEVELOPMENT CORP.

1968

Noy 1968

Nov.

18

8:00

AM

18 8:00

311721 326

Volume 249 of Mortgages on Page 200.

Lots 13, 14, Magpie Add. to Lake Redstone Sub.

Lot 4, Owl Add. to Lake Redstone Sub., etc..

LARE RELEGIONS ENTELOPMENT COURS.  LAND RELEGIONS ENTELOPMENT COURS.  LAND RELEGIONS ENTELOPMENT COURS.  LAND RELEGIONS ENTELOPMENT COURS.  LAND RELEGIONS ENTELOPMENT COURS.  REACHER THANK CONFIGURE AND ADDRESS AND ADDRESS AND ADDRESS AND ADDRESS AND ADDRESS AND ADDRESS AND ADDRESS AND ADDRESS AND ADDRESS AND ADDRESS AND ADDRESS AND ADDRESS AND ADDRESS AND ADDRESS AND ADDRESS AND ADDRESS AND ADDRESS AND ADDRESS AND ADDRESS AND ADDRESS AND ADDRESS AND ADDRESS AND ADDRESS AND ADDRESS AND ADDRESS AND ADDRESS AND ADDRESS AND ADDRESS AND ADDRESS AND ADDRESS AND ADDRESS AND ADDRESS AND ADDRESS AND ADDRESS AND ADDRESS AND ADDRESS AND ADDRESS AND ADDRESS AND ADDRESS AND ADDRESS AND ADDRESS AND ADDRESS AND ADDRESS AND ADDRESS AND ADDRESS AND ADDRESS AND ADDRESS AND ADDRESS AND ADDRESS AND ADDRESS AND ADDRESS AND ADDRESS AND ADDRESS AND ADDRESS AND ADDRESS AND ADDRESS AND ADDRESS AND ADDRESS AND ADDRESS AND ADDRESS AND ADDRESS AND ADDRESS AND ADDRESS AND ADDRESS AND ADDRESS AND ADDRESS AND ADDRESS AND ADDRESS AND ADDRESS AND ADDRESS AND ADDRESS AND ADDRESS AND ADDRESS AND ADDRESS AND ADDRESS AND ADDRESS AND ADDRESS AND ADDRESS AND ADDRESS AND ADDRESS AND ADDRESS AND ADDRESS AND ADDRESS AND ADDRESS AND ADDRESS AND ADDRESS AND ADDRESS AND ADDRESS AND ADDRESS AND ADDRESS AND ADDRESS AND ADDRESS AND ADDRESS AND ADDRESS AND ADDRESS AND ADDRESS AND ADDRESS AND ADDRESS AND ADDRESS AND ADDRESS AND ADDRESS AND ADDRESS AND ADDRESS AND ADDRESS AND ADDRESS AND ADDRESS AND ADDRESS AND ADDRESS AND ADDRESS AND ADDRESS AND ADDRESS AND ADDRESS AND ADDRESS AND ADDRESS AND ADDRESS AND ADDRESS AND ADDRESS AND ADDRESS AND ADDRESS AND ADDRESS AND ADDRESS AND ADDRESS AND ADDRESS AND ADDRESS AND ADDRESS AND ADDRESS AND ADDRESS AND ADDRESS AND ADDRESS AND ADDRESS AND ADDRESS AND ADDRESS AND ADDRESS AND ADDRESS AND ADDRESS AND ADDRESS AND ADDRESS AND ADDRESS AND ADDRESS AND ADDRESS AND ADDRESS AND ADDRESS AND ADDRESS AND ADDRESS AND ADDRESS AND ADDRESS AND ADDRESS AND ADDRESS AND ADDRESS AND ADDRESS AND ADDRESS AND ADDRESS AND ADDRESS AND ADDRESS		FAULTLESS REGORD INDEX	RANTOR		GRANTEE	1. NO. OF INSTRUMENT	DATE	OF R	ECEPTION		1. BOOK	DESCRIPTION OF LANDS
LASS RESPONDE RECOLLEGISTS. CORNELLY SERVED SERVED RECOVERY PROCESSION FROM THE ACT RESPONDED RECOVERY CORN. SERVED RECOVERY CORN. SERVED RECOVERY CORN. SERVED RECOVERY CORN. SERVED RECOVERY CORN. SERVED RECOVERY CORN. SERVED RECOVERY CORN. SERVED RECOVERY CORN. SERVED RECOVERY CORN. SERVED RECOVERY CORN. SERVED RECOVERY CORN. SERVED RECOVERY CORN. SERVED RECOVERY CORN. SERVED RECOVERY CORN. SERVED RECOVERY CORN. SERVED RECOVERY CORN. SERVED RECOVERY CORN. SERVED RECOVERY CORN. SERVED RECOVERY CORN. SERVED RECOVERY CORN. SERVED RECOVERY CORN. SERVED RECOVERY CORN. SERVED RECOVERY CORN. SERVED RECOVERY CORN. SERVED RECOVERY CORN. SERVED RECOVERY CORN. SERVED RECOVERY CORN. SERVED RECOVERY CORN. SERVED RECOVERY CORN. SERVED RECOVERY CORN. SERVED RECOVERY CORN. SERVED RECOVERY CORN. SERVED RECOVERY CORN. SERVED RECOVERY CORN. SERVED RECOVERY CORN. SERVED RECOVERY CORN. SERVED RECOVERY CORN. SERVED RECOVERY CORN. SERVED RECOVERY CORN. SERVED RECOVERY CORN. SERVED RECOVERY CORN. SERVED RECOVERY CORN. SERVED RECOVERY CORN. SERVED RECOVERY CORN. SERVED RECOVERY CORN. SERVED RECOVERY CORN. SERVED RECOVERY CORN. SERVED RECOVERY CORN. SERVED RECOVERY CORN. SERVED RECOVERY CORN. SERVED RECOVERY CORN. SERVED RECOVERY CORN. SERVED RECOVERY CORN. SERVED RECOVERY CORN. SERVED RECOVERY CORN. SERVED RECOVERY CORN. SERVED RECOVERY CORN. SERVED RECOVERY CORN. SERVED RECOVERY CORN. SERVED RECOVERY CORN. SERVED RECOVERY CORN. SERVED RECOVERY CORN. SERVED RECOVERY CORN. SERVED RECOVERY CORN. SERVED RECOVERY CORN. SERVED RECOVERY CORN. SERVED RECOVERY CORN. SERVED RECOVERY CORN. SERVED RECOVERY CORN. SERVED RECOVERY CORN. SERVED RECOVERY CORN. SERVED RECOVERY CORN. SERVED RECOVERY CORN. SERVED RECOVERY CORN. SERVED RECOVERY CORN. SERVED RECOVERY CORN. SERVED RECOVERY CORN. SERVED RECOVERY CORN. SERVED RECOVERY CORN. SERVED RECOVERY CORN. SERVED RECOVERY CORN. SERVED RECOVERY CORN. SERVED RECOVERY CORN. SERVED RECOVERY CORN. SERVED RECOVERY CORN. SERVED RECOVERY CORN. SERVED RECOVERY CORN. SERVED RECOVERY CORN. SERVED RECOVERY CORN. S		SURNAME	GIVEN NAMES A TO K	GIVEN NAMES L TO Z	ONANTEL	2. KIND OF INSTRUMENT	MONTH	DAY	HOUR	F DAY	2. PAGE	
Mark National Statuments Company   Market Pour Statument Pour Statument Pour Statument Pour Statument Pour Statument Pour Statument Pour Statument Pour Statument Pour Statument Pour Statument Pour Statument Pour Statument Pour Statument Pour Statument Pour Statument Pour Statument Pour Statument Pour Statument Pour Statument Pour Statument Pour Statument Pour Statument Pour Statument Pour Statument Pour Statument Pour Statument Pour Statument Pour Statument Pour Statument Pour Statument Pour Statument Pour Statument Pour Statument Pour Statument Pour Statument Pour Statument Pour Statument Pour Statument Pour Statument Pour Statument Pour Statument Pour Statument Pour Statument Pour Statument Pour Statument Pour Statument Pour Statument Pour Statument Pour Statument Pour Statument Pour Statument Pour Statument Pour Statument Pour Statument Pour Statument Pour Statument Pour Statument Pour Statument Pour Statument Pour Statument Pour Statument Pour Statument Pour Statument Pour Statument Pour Statument Pour Statument Pour Statument Pour Statument Pour Statument Pour Statument Pour Statument Pour Statument Pour Statument Pour Statument Pour Statument Pour Statument Pour Statument Pour Statument Pour Statument Pour Statument Pour Statument Pour Statument Pour Statument Pour Statument Pour Statument Pour Statument Pour Statument Pour Statument Pour Statument Pour Statument Pour Statument Pour Statument Pour Statument Pour Statument Pour Statument Pour Statument Pour Statument Pour Statument Pour Statument Pour Statument Pour Statument Pour Statument Pour Statument Pour Statument Pour Statument Pour Statument Pour Statument Pour Statument Pour Statument Pour Statument Pour Statument Pour Statument Pour Statument Pour Statument Pour Statument Pour Statument Pour Statument Pour Statument Pour Statument Pour Statument Pour Statument Pour Statument Pour Statument Pour Statument Pour Statument Pour Statument Pour Statument Pour Statument Pour Statument Pour Statument Pour Statument Pour Statument Pour Statument Pour St		LAKE REDSTONE DEVEL	PMENT CORPORA	TION	Leo J. St. Germain, etux	362955 W.Deed			8:00		327	Lots 4 & 5, Thrush Add. to Lake Redstone Sub., etc
LANS REPRESENTE ROYAL PROPERTY COURS.   Shortheart Franch Congregate.   More   More   More   More   More   More   More   More   More   More   More   More   More   More   More   More   More   More   More   More   More   More   More   More   More   More   More   More   More   More   More   More   More   More   More   More   More   More   More   More   More   More   More   More   More   More   More   More   More   More   More   More   More   More   More   More   More   More   More   More   More   More   More   More   More   More   More   More   More   More   More   More   More   More   More   More   More   More   More   More   More   More   More   More   More   More   More   More   More   More   More   More   More   More   More   More   More   More   More   More   More   More   More   More   More   More   More   More   More   More   More   More   More   More   More   More   More   More   More   More   More   More   More   More   More   More   More   More   More   More   More   More   More   More   More   More   More   More   More   More   More   More   More   More   More   More   More   More   More   More   More   More   More   More   More   More   More   More   More   More   More   More   More   More   More   More   More   More   More   More   More   More   More   More   More   More   More   More   More   More   More   More   More   More   More   More   More   More   More   More   More   More   More   More   More   More   More   More   More   More   More   More   More   More   More   More   More   More   More   More   More   More   More   More   More   More   More   More   More   More   More   More   More   More   More   More   More   More   More   More   More   More   More   More   More   More   More   More   More   More   More   More   More   More   More   More   More   More   More   More   More   More   More   More   More   More   More   More   More   More   More   More   More   More   More   More   More   More   More   More   More   More   More   More   More   More   More   More   More   More   More   More		LAKE REDSTONE DEVELO	PMENT CORP.		Northern Trust Company		Nov.		8:00	ΑМ	249 205	
LES RIBETURE DUPLEMPROF CORP.    Abel   A. Persons, attaches   A. Persons, attaches   A. Persons, attaches   A. Persons, attaches   A. Persons, attaches   A. Persons, attaches   A. Persons, attaches   A. Persons, attaches   A. Persons, attaches   A. Persons, attaches   A. Persons, attaches   A. Persons, attaches   A. Persons, attaches   A. Persons, attaches   A. Persons, attaches   A. Persons, attaches   A. Persons, attaches   A. Persons, attaches   A. Persons, attaches   A. Persons, attaches   A. Persons, attaches   A. Persons, attaches   A. Persons, attaches   A. Persons, attaches   A. Persons, attaches   A. Persons, attaches   A. Persons, attaches   A. Persons, attaches   A. Persons, attaches   A. Persons, attaches   A. Persons, attaches   A. Persons, attaches   A. Persons, attaches   A. Persons, attaches   A. Persons, attaches   A. Persons, attaches   A. Persons, attaches   A. Persons, attaches   A. Persons, attaches   A. Persons, attaches   A. Persons, attaches   A. Persons, attaches   A. Persons, attaches   A. Persons, attaches   A. Persons, attaches   A. Persons, attaches   A. Persons, attaches   A. Persons, attaches   A. Persons, attaches   A. Persons, attaches   A. Persons, attaches   A. Persons, attaches   A. Persons, attaches   A. Persons, attaches   A. Persons, attaches   A. Persons, attaches   A. Persons, attaches   A. Persons, attaches   A. Persons, attaches   A. Persons, attaches   A. Persons, attaches   A. Persons, attaches   A. Persons, attaches   A. Persons, attaches   A. Persons, attaches   A. Persons, attaches   A. Persons, attaches   A. Persons, attaches   A. Persons, attaches   A. Persons, attaches   A. Persons, attaches   A. Persons, attaches   A. Persons, attaches   A. Persons, attaches   A. Persons, attaches   A. Persons, attaches   A. Persons, attaches   A. Persons, attaches   A. Persons, attaches   A. Persons, attaches   A. Persons, attaches   A. Persons, attaches   A. Persons, attaches   A. Persons, attaches   A. Persons, attaches   A. Persons, attaches   A. Persons, attaches   A. Pe		LAKE REDSTONE DEVELO	PMENT CORP.		Rudolph L. Von Ahnen, etu				8:00	AM		Lot 5, Whippoorwill Add. to Lake Redstone Sub.
LACE RESIDENCE INTERPRETATIONS:   Lock C. Perver, stem   1995   10   100   10   10   10   10   10		LAKE REDSTONE DEVELO	PMENT CORP.		Northern Trust Company.					l	249	Volume 249 of Mortgages on Page 206.
LAIS REMENDED BUTHLOWERF CORP.  LAIS REMENDED BUTHLOWERF CORP.  LAIS REMENDED BUTHLOWERF CORP.  LAIS REMENDED BUTHLOWERF CORP.  Donald F, Marklein, etux  LAIS REMENDED BUTHLOWERF CORP.  Donald F, Marklein, etux  LAIS REMENDED BUTHLOWERF CORP.  Donald F, Marklein, etux  LAIS REMENDED BUTHLOWERF CORP.  Donald F, Marklein, etux  LAIS REMENDED BUTHLOWERF CORP.  Donald F, Marklein, etux  LAIS REMENDED BUTHLOWERF CORP.  Donald F, Marklein, etux  LAIS REMENDED BUTHLOWERF CORP.  Donald F, Marklein, etux  LAIS REMENDED BUTHLOWERF CORP.  Donald F, Marklein, etux  LAIS REMENDED BUTHLOWERF CORP.  Donald F, Marklein, etux  LAIS REMENDED BUTHLOWERF CORP.  Donald F, Marklein, etux  LAIS REMENDED BUTHLOWERF CORP.  Donald F, Marklein, etux  LAIS REMENDED BUTHLOWERF CORP.  Donald F, Marklein, etux  LAIS REMENDED BUTHLOWERF CORP.  Donald F, Marklein, etux  LAIS REMENDED BUTHLOWERF CORP.  Donald F, Marklein, etux  LAIS REMENDED BUTHLOWERF CORP.  Donald F, Marklein, etux  LAIS REMENDED BUTHLOWERF CORP.  Donald F, Marklein, etux  LAIS REMENDED BUTHLOWERF CORP.  Donald F, Marklein, etux  LAIS REMENDED BUTHLOWERF CORP.  Donald F, Marklein, etux  LAIS REMENDED BUTHLOWERF CORP.  Donald F, Marklein, etux  LAIS REMENDED BUTHLOWERF CORP.  Donald F, Marklein, etux  LAIS REMENDED BUTHLOWERF CORP.  Donald F, Marklein, etux  LAIS REMENDED BUTHLOWERF CORP.  Donald F, Marklein, etux  LAIS REMENDED BUTHLOWERF CORP.  Donald F, Marklein, etux  LAIS REMENDED BUTHLOWERF CORP.  Donald F, Marklein, etux  LAIS REMENDED BUTHLOWERF CORP.  Donald F, Marklein, etux  LAIS REMENDED BUTHLOWERF CORP.  Donald F, Marklein, etux  LAIS REMENDED BUTHLOWERF CORP.  Donald F, Marklein, etux  LAIS REMENDED BUTHLOWERF CORP.  Donald F, Marklein, etux  LAIS REMENDED BUTHLOWERF CORP.  Donald F, Marklein, etux  LAIS REMENDED BUTHLOWERF CORP.  Donald F, Marklein, etux  LAIS REMENDED BUTHLOWERF CORP.  Donald F, Marklein, etux  LAIS REMENDED BUTHLOWERF CORP.  Donald F, Marklein, etux  LAIS REMENDED BUTHLOWERF CORP.  Donald F, Marklein, etux  LAIS REMENDED BUTHLOWERF CORP.  Dona		LAKE REDSTONE DEVELO	PMENT CORP.	,	Jack C. Ferver, etux	362961	1968 Nov.			- 1	347	
LAKE RESPOND ENVILOPMENT CORP.  LAKE PROSTED FUTURED CORP.  Don Orman, where, relat 1.000		LAKE REDSTONE DEVELO	PMENT CORP.		Stevan Iungerich, etux		Nov.	18	8:00	AM	331	Lot 8, Cert. Survey, No. 49; ETC
LASE RESPONDE REVILAPENT CORP.  Don Great, atom. 1		LAKE REDSTONE DEVELO	PMENT CORP.		Northern Trust Company	Asgmt.Mtg.	Nov.	18	8:00	AM		Volume 249 of Mortgages on Page 209.  Lot 8 Cert. Survey 49; Lot 9 Cert. Survey No. 50;
AND RECEIVED REVISION CORP.   Jonesch M. Trext, ctax   1,000 M   1,000 M   1,000 M   1,000 M   1,000 M   1,000 M   1,000 M   1,000 M   1,000 M   1,000 M   1,000 M   1,000 M   1,000 M   1,000 M   1,000 M   1,000 M   1,000 M   1,000 M   1,000 M   1,000 M   1,000 M   1,000 M   1,000 M   1,000 M   1,000 M   1,000 M   1,000 M   1,000 M   1,000 M   1,000 M   1,000 M   1,000 M   1,000 M   1,000 M   1,000 M   1,000 M   1,000 M   1,000 M   1,000 M   1,000 M   1,000 M   1,000 M   1,000 M   1,000 M   1,000 M   1,000 M   1,000 M   1,000 M   1,000 M   1,000 M   1,000 M   1,000 M   1,000 M   1,000 M   1,000 M   1,000 M   1,000 M   1,000 M   1,000 M   1,000 M   1,000 M   1,000 M   1,000 M   1,000 M   1,000 M   1,000 M   1,000 M   1,000 M   1,000 M   1,000 M   1,000 M   1,000 M   1,000 M   1,000 M   1,000 M   1,000 M   1,000 M   1,000 M   1,000 M   1,000 M   1,000 M   1,000 M   1,000 M   1,000 M   1,000 M   1,000 M   1,000 M   1,000 M   1,000 M   1,000 M   1,000 M   1,000 M   1,000 M   1,000 M   1,000 M   1,000 M   1,000 M   1,000 M   1,000 M   1,000 M   1,000 M   1,000 M   1,000 M   1,000 M   1,000 M   1,000 M   1,000 M   1,000 M   1,000 M   1,000 M   1,000 M   1,000 M   1,000 M   1,000 M   1,000 M   1,000 M   1,000 M   1,000 M   1,000 M   1,000 M   1,000 M   1,000 M   1,000 M   1,000 M   1,000 M   1,000 M   1,000 M   1,000 M   1,000 M   1,000 M   1,000 M   1,000 M   1,000 M   1,000 M   1,000 M   1,000 M   1,000 M   1,000 M   1,000 M   1,000 M   1,000 M   1,000 M   1,000 M   1,000 M   1,000 M   1,000 M   1,000 M   1,000 M   1,000 M   1,000 M   1,000 M   1,000 M   1,000 M   1,000 M   1,000 M   1,000 M   1,000 M   1,000 M   1,000 M   1,000 M   1,000 M   1,000 M   1,000 M   1,000 M   1,000 M   1,000 M   1,000 M   1,000 M   1,000 M   1,000 M   1,000 M   1,000 M   1,000 M   1,000 M   1,000 M   1,000 M   1,000 M   1,000 M   1,000 M   1,000 M   1,000 M   1,000 M   1,000 M   1,000 M   1,000 M   1,000 M   1,000 M   1,000 M   1,000 M   1,000 M   1,000 M   1,000 M   1,000 M   1,000 M   1,000 M   1,000 M   1,000 M   1,000 M   1,000 M	· · · · · · · · · · · · · · · · · · ·	LAKE REDSTONE DEVELO	PMENT CORP.	physican and a first section of the section of the section of the section of the section of the section of the section of the section of the section of the section of the section of the section of the section of the section of the section of the section of the section of the section of the section of the section of the section of the section of the section of the section of the section of the section of the section of the section of the section of the section of the section of the section of the section of the section of the section of the section of the section of the section of the section of the section of the section of the section of the section of the section of the section of the section of the section of the section of the section of the section of the section of the section of the section of the section of the section of the section of the section of the section of the section of the section of the section of the section of the section of the section of the section of the section of the section of the section of the section of the section of the section of the section of the section of the section of the section of the section of the section of the section of the section of the section of the section of the section of the section of the section of the section of the section of the section of the section of the section of the section of the section of the section of the section of the section of the section of the section of the section of the section of the section of the section of the section of the section of the section of the section of the section of the section of the section of the section of the section of the section of the section of the section of the section of the section of the section of the section of the section of the section of the section of the section of the section of the section of the section of the section of the section of the section of the section of the section of the section of the section of the section of the section of the section of the section of the section of the	Hermann Weber, etal	- W.Deed -	Nov.	22_	9:00	AM		Lot 14, Martin Add to Lake Redstone-Sub. etc.
LASE REDUTIONS DEVILOPENT CORP.  LAND REDUTIONS DEVILOPENT CORP.  LAND REDUTIONS DEVILOPENT CORP.  Donald F, Marklein, etw.  LAND REDUTIONS DEVILOPENT CORP.  Donald F, Marklein, etw.  LAND REDUTIONS DEVILOPENT CORP.  Donald F, Marklein, etw.  LAND REDUTIONS DEVILOPENT CORP.  Donald F, Marklein, etw.  LAND REDUTIONS DEVILOPENT CORP.  Donald F, Marklein, etw.  LAND REDUTIONS DEVILOPENT CORP.  Donald F, Marklein, etw.  LAND REDUTIONS DEVILOPENT CORP.  Donald F, Marklein, etw.  LAND REDUTIONS DEVILOPENT CORP.  Donald F, Marklein, etw.  LAND REDUTIONS DEVILOPENT CORP.  Donald F, Marklein, etw.  LAND REDUTIONS DEVILOPENT CORP.  Donald F, Marklein, etw.  LAND REDUTIONS DEVILOPENT CORP.  Donald F, Marklein, etw.  LAND REDUTIONS DEVILOPENT CORP.  Donald F, Marklein, etw.  LAND REDUTIONS DEVILOPENT CORP.  Donald F, Marklein, etw.  LAND REDUTIONS DEVILOPENT CORP.  Donald F, Marklein, etw.  LAND REDUTIONS DEVILOPENT CORP.  Donald F, Marklein, etw.  LAND REDUTIONS DEVILOPENT CORP.  Donald F, Marklein, etw.  LAND REDUTIONS DEVILOPENT CORP.  Donald F, Marklein, etw.  LAND REDUTIONS DEVILOPENT CORP.  Donald F, Marklein, etw.  LAND REDUTIONS DEVILOPENT CORP.  Donald F, Marklein, etw.  LAND REDUTIONS DEVILOPENT CORP.  Donald F, Marklein, etw.  LAND REDUTIONS DEVILOPENT CORP.  Donald F, Marklein, etw.  LAND REDUTIONS DEVILOPENT CORP.  Donald F, Marklein, etw.  LAND REDUTIONS DEVILOPENT CORP.  Donald F, Marklein, etw.  LAND REDUTIONS DEVILOPENT CORP.  Donald F, Marklein, etw.  LAND REDUTIONS DEVILOPENT CORP.  Donald F, Marklein, etw.  LAND REDUTIONS DEVILOPENT CORP.  Donald F, Marklein, etw.  LAND REDUTIONS DEVILOPENT CORP.  Donald F, Marklein, etw.  LAND REDUTIONS DEVILOPENT CORP.  Donald F, Marklein, etw.  LAND REDUTIONS DEVILOPENT CORP.  Donald F, Marklein, etw.  LAND REDUTION DEVILOPENT CORP.  Donald F, Marklein, etw.  LAND REDUTION DEVILOPENT CORP.  Donald F, Marklein, etw.  LAND REDUTION DEVILOPENT CORP.  Donald F, Marklein, etw.  LAND REDUTION DEVILOPENT CORP.  Donald F, Marklein, etw.  LAND REDUTION DEVILOPENT CORP.  Donal		LAKE REDSTONE DEVELO	PMENT CORP.	, m. no produgosky proposodnim mi na po dokora se u sami konom	Don Geraci, etux	_W.Deed	Nov.	22.	9:00_	AM .		Lot 40 Falcon Add to Lake Redstone Sub. etc.
Lies Redsform Environment Corp.   The forthern. Trust Congram   Angle   100   100   100   100   100   100   100   100   100   100   100   100   100   100   100   100   100   100   100   100   100   100   100   100   100   100   100   100   100   100   100   100   100   100   100   100   100   100   100   100   100   100   100   100   100   100   100   100   100   100   100   100   100   100   100   100   100   100   100   100   100   100   100   100   100   100   100   100   100   100   100   100   100   100   100   100   100   100   100   100   100   100   100   100   100   100   100   100   100   100   100   100   100   100   100   100   100   100   100   100   100   100   100   100   100   100   100   100   100   100   100   100   100   100   100   100   100   100   100   100   100   100   100   100   100   100   100   100   100   100   100   100   100   100   100   100   100   100   100   100   100   100   100   100   100   100   100   100   100   100   100   100   100   100   100   100   100   100   100   100   100   100   100   100   100   100   100   100   100   100   100   100   100   100   100   100   100   100   100   100   100   100   100   100   100   100   100   100   100   100   100   100   100   100   100   100   100   100   100   100   100   100   100   100   100   100   100   100   100   100   100   100   100   100   100   100   100   100   100   100   100   100   100   100   100   100   100   100   100   100   100   100   100   100   100   100   100   100   100   100   100   100   100   100   100   100   100   100   100   100   100   100   100   100   100   100   100   100   100   100   100   100   100   100   100   100   100   100   100   100   100   100   100   100   100   100   100   100   100   100   100   100   100   100   100   100   100   100   100   100   100   100   100   100   100   100   100   100   100   100   100   100   100   100   100   100   100   100   100   100   100   100   100   100   100   100   100   100   100   100   100   100   100   100   100   100   100   100   100		LAKE REDSTONE DEVELO	PMENT CORP.	:	Joseph M. Trout, etux	W.Deed	Nov.	22	9:00			Lots 27 & 28 Magpie Add to Lake Redstone Sub. etc.
LAKE REISTONE DEVELOPMENT CORP.  Donald P. Harklein, etw. M. Development Corp.  LAKE REISTONE DEVELOPMENT CORP.  Donald P. Marklein, etw. M. Development Corp.  LAKE REISTONE DEVELOPMENT CORP.  Donald P. Marklein, etw. M. Development Corp.  LAKE REISTONE DEVELOPMENT CORP.  Donald P. Marklein, etw. M. Development Corp.  LAKE REISTONE DEVELOPMENT CORP.  Donald P. Marklein, etw. M. Development Corp.  LAKE REISTONE DEVELOPMENT CORP.  Donald P. Marklein, etw. M. Development Corp.  LAKE REISTONE DEVELOPMENT CORP.  Donald P. Marklein, etw. M. Development Corp.  Donald P. Marklein, etw. M. Development Corp.  LAKE REISTONE DEVELOPMENT CORP.  Donald P. Marklein, etw. M. Development Corp.  Donald P. Marklein, etw. M. Development Corp.  Donald P. Marklein, etw. M. Development Corp.  Donald P. Marklein, etw. M. Development Corp.  Donald P. Marklein, etw. M. Development Corp.  Donald P. Marklein, etw. M. Development Corp.  LAKE REISTONE DEVELOPMENT CORP.  Donald P. Marklein, etw. M. Development Corp.  Donald P. Marklein, etw. M. Development Corp.  Donald P. Marklein, etw. M. Development Corp.  Donald P. Marklein, etw. M. Development Corp.  LAKE REISTONE DEVELOPMENT CORP.  Donald P. Marklein, etw. M. Development Corp.  Donald P. Marklein, etw. M. Development Corp.  Donald P. Marklein, etw. M. Development Corp.  Donald P. Marklein, etw. M. Development Corp.  LAKE REISTONE DEVELOPMENT CORP.  Donald P. Marklein, etw. M. Development Corp.  Donald P. Marklein, etw. M. Development Corp.  Donald P. Marklein, etw. M. Development Corp.  LAKE REISTONE DEVELOPMENT CORP.  Donald P. Marklein, etw. M. Development Corp.  Donald P. Marklein, etw. M. Development Corp.  LAKE REISTONE DEVELOPMENT CORP.  Donald P. Marklein, etw. M. M. Development Corp.  Donald P. Marklein, etw. M. Development Corp.  Arthur L. Gerg, etw. M. Development Corp.  LAKE REISTONE DEVELOPMENT CORP.  LAKE REISTONE DEVELOPMENT CORP.  LAKE REISTONE DEVELOPMENT CORP.  LAKE REISTONE DEVELOPMENT CORP.  LAKE REISTONE DEVELOPMENT CORP.  LAKE REISTONE DEVELOPMENT CORP.  LAKE REIST	adherbidinense, selam is lauring opphysiologica values administrativa as served di historie de la La manere et la	LAKE REDSTONE DEVELO	PMENT CORP.	m, s, include a hill me subsequence hold of a supplemental mass of the supplemental mass of the supplemental mass of the supplemental mass of the supplemental mass of the supplemental mass of the supplemental mass of the supplemental mass of the supplemental mass of the supplemental mass of the supplemental mass of the supplemental mass of the supplemental mass of the supplemental mass of the supplemental mass of the supplemental mass of the supplemental mass of the supplemental mass of the supplemental mass of the supplemental mass of the supplemental mass of the supplemental mass of the supplemental mass of the supplemental mass of the supplemental mass of the supplemental mass of the supplemental mass of the supplemental mass of the supplemental mass of the supplemental mass of the supplemental mass of the supplemental mass of the supplemental mass of the supplemental mass of the supplemental mass of the supplemental mass of the supplemental mass of the supplemental mass of the supplemental mass of the supplemental mass of the supplemental mass of the supplemental mass of the supplemental mass of the supplemental mass of the supplemental mass of the supplemental mass of the supplemental mass of the supplemental mass of the supplemental mass of the supplemental mass of the supplemental mass of the supplemental mass of the supplemental mass of the supplemental mass of the supplemental mass of the supplemental mass of the supplemental mass of the supplemental mass of the supplemental mass of the supplemental mass of the supplemental mass of the supplemental mass of the supplemental mass of the supplemental mass of the supplemental mass of the supplemental mass of the supplemental mass of the supplemental mass of the supplemental mass of the supplemental mass of the supplemental mass of the supplemental mass of the supplemental mass of the supplemental mass of the supplemental mass of the supplemental mass of the supplemental mass of the supplemental mass of the supplemental mass of the supplemental mass of the	The Northern Trust Company	Assign Mtg	Nov.		9 <u>:</u> 00		305	
LARR REDSTONE DEVELOPENT CORP.  Donald F, Marklein, etw. W. Hoed LARG REDSTONE DEVELOPENT CORP.  Donald F, Marklein, etw. W. Doed LARG REDSTONE DEVELOPENT CORP.  Donald F, Marklein, etw. W. Doed LARG REDSTONE DEVELOPENT CORP.  Donald F, Marklein, etw. W. Doed LARG REDSTONE DEVELOPENT CORP.  Donald F, Marklein, etw. W. Doed LARG REDSTONE DEVELOPENT CORP.  Donald F, Marklein, etw. W. Doed LARG REDSTONE DEVELOPENT CORP.  Donald F, Marklein, etw. W. Doed LARG REDSTONE DEVELOPENT CORP.  Donald F, Marklein, etw. W. Doed LARG REDSTONE DEVELOPENT CORP.  Donald F, Marklein, etw. W. Doed LARG REDSTONE DEVELOPENT CORP.  Donald F, Marklein, etw. W. Doed LARG REDSTONE DEVELOPENT CORP.  Donald F, Marklein, etw. W. Doed LARG REDSTONE DEVELOPENT CORP.  Donald F, Marklein, etw. W. Doed LARG REDSTONE DEVELOPENT CORP.  Donald F, Marklein, etw. W. Doed LARG REDSTONE DEVELOPENT CORP.  Donald F, Marklein, etw. W. Doed LARG REDSTONE DEVELOPENT CORP.  Donald F, Marklein, etw. W. Doed LARG REDSTONE DEVELOPENT CORP.  Donald F, Marklein, etw. W. Doed LARG REDSTONE DEVELOPENT CORP.  Donald F, Marklein, etw. W. Doed LARG REDSTONE DEVELOPENT CORP.  Donald F, Marklein, etw. W. Doed LARG REDSTONE DEVELOPENT CORP.  Donald F, Marklein, etw. W. Doed LARG REDSTONE DEVELOPENT CORP.  Donald F, Marklein, etw. W. Doed LARG REDSTONE DEVELOPENT CORP.  Donald F, Marklein, etw. W. Doed LARG REDSTONE DEVELOPENT CORP.  Arthur L. Gorg, etw. M. Doed LARG REDSTONE DEVELOPENT CORP.  Althur N. Schielke, etw. W. Doed LARG REDSTONE DEVELOPENT CORP.  Mortan G, Diete LARG REDSTONE DEVELOPENT CORP.  LARG REDSTONE DEVELOPENT CORP.  LARG REDSTONE DEVELOPENT CORP.  LARG REDSTONE DEVELOPENT CORP.  Mortan G, Diete LARG REDSTONE DEVELOPENT CORP.  LARG REDSTONE DEVELOPENT CORP.  LARG REDSTONE DEVELOPENT CORP.  Mortan G, Diete LARG REDSTONE DEVELOPENT CORP.  LARG REDSTONE DEVELOPENT CORP.  LARG REDSTONE DEVELOPENT CORP.  LARG REDSTONE DEVELOPENT CORP.  LARG REDSTONE DEVELOPENT CORP.  LARG REDSTONE DEVELOPENT CORP.  LARG REDSTONE DEVELOPENT CORP.  LARG REDSTONE DEVELOPENT CO		LAKE REDSTONE DEVELO	PMENT CORP.	THE R. P. LEWIS CO., LANSING, MICH. LANSING, LANSING, LANSING, LANSING, LANSING, LANSING, LANSING, LANSING, LANSING, LANSING, LANSING, LANSING, LANSING, LANSING, LANSING, LANSING, LANSING, LANSING, LANSING, LANSING, LANSING, LANSING, LANSING, LANSING, LANSING, LANSING, LANSING, LANSING, LANSING, LANSING, LANSING, LANSING, LANSING, LANSING, LANSING, LANSING, LANSING, LANSING, LANSING, LANSING, LANSING, LANSING, LANSING, LANSING, LANSING, LANSING, LANSING, LANSING, LANSING, LANSING, LANSING, LANSING, LANSING, LANSING, LANSING, LANSING, LANSING, LANSING, LANSING, LANSING, LANSING, LANSING, LANSING, LANSING, LANSING, LANSING, LANSING, LANSING, LANSING, LANSING, LANSING, LANSING, LANSING, LANSING, LANSING, LANSING, LANSING, LANSING, LANSING, LANSING, LANSING, LANSING, LANSING, LANSING, LANSING, LANSING, LANSING, LANSING, LANSING, LANSING, LANSING, LANSING, LANSING, LANSING, LANSING, LANSING, LANSING, LANSING, LANSING, LANSING, LANSING, LANSING, LANSING, LANSING, LANSING, LANSING, LANSING, LANSING, LANSING, LANSING, LANSING, LANSING, LANSING, LANSING, LANSING, LANSING, LANSING, LANSING, LANSING, LANSING, LANSING, LANSING, LANSING, LANSING, LANSING, LANSING, LANSING, LANSING, LANSING, LANSING, LANSING, LANSING, LANSING, LANSING, LANSING, LANSING, LANSING, LANSING, LANSING, LANSING, LANSING, LANSING, LANSING, LANSING, LANSING, LANSING, LANSING, LANSING, LANSING, LANSING, LANSING, LANSING, LANSING, LANSING, LANSING, LANSING, LANSING, LANSING, LANSING, LANSING, LANSING, LANSING, LANSING, LANSING, LANSING, LANSING, LANSING, LANSING, LANSING, LANSING, LANSING, LANSING, LANSING, LANSING, LANSING, LANSING, LANSING, LANSING, LANSING, LANSING, LANSING, LANSING, LANSING, LANSING, LANSING, LANSING, LANSING, LANSING, LANSING, LANSING, LANSING, LANSING, LANSING, LANSING, LANSING, LANSING, LANSING, LANSING, LANSING, LANSING, LANSING, LANSING, LANSING, LANSING, LANSING, LANSING, LANSING, LANSING, LANSING, LANSING, LANSING, LANSING, LANSING, LANSING, LANSING, LANSING, LANSING, LANSING, LANSING, LANSING, LANSING, LANSING, LANSING, LAN	Donald F. Marklein, etux	W.Deed	Dec.	2	8:00	M		Lot 1, Chickadee Add. to Lake Redstone Sub., etc.
LAME REDSTONE DEVELOPMENT CORP.  Donald P. Marklein, etw. M. Dec. 2 8100 M 513 Lot 6 & 8, Gull Add. to Lake Redstone Sub., etc. W. Dec. 2 8100 M 514 Lot 3, Heren Add. to Lake Redstone Sub., etc. W. Dec. 2 8100 M 514 Lot 13, Heren Add. to Lake Redstone Sub., etc. W. Dec. 2 8100 M 514 Lot 13, Heren Add. to Lake Redstone Sub., etc. W. Dec. 2 8100 M 514 Lot 13, Heren Add. to Lake Redstone Sub., etc. W. Dec. 2 8100 M 514 Lot 13, Heren Add. to Lake Redstone Sub., etc. W. Dec. 2 8100 M 514 Lot 13, Herendinghird Sdd to Lake Redstone Sub. Sdd. W. Sub. 2 8100 M 514 Lot 13, Herendinghird Sdd to Lake Redstone Sub. Sdd. W. Sub. 2 8100 M 514 Lot 10, Killdeer Add. to Lake Redstone Sub. Sdd. W. Sub. 2 8100 M 514 Lot 10, Killdeer Add. to Lake Redstone Sub. Sdd. W. Sub. 2 8100 M 514 Lot 10, Killdeer Add. to Lake Redstone Sub. Sdd. W. Sub. 2 8100 M 514 Lot 10, Killdeer Add. to Lake Redstone Sub. Sdd. W. Sub. 2 8100 M 514 Lot 10, Killdeer Add. to Lake Redstone Sub. Sdd. W. Sub. 2 8100 M 514 Lot 10, Killdeer Add. to Lake Redstone Sub. Sdd. W. Sub. 2 8100 M 514 Lot 10, Killdeer Add. to Lake Redstone Sub. Sdd. W. Sub. 2 8100 M 514 Lot 10, Killdeer Add. to Lake Redstone Sub. Sdd. W. Sdd. W. Sdd. W. Sdd. W. Sdd. W. Sdd. W. Sdd. W. Sdd. W. Sdd. W. Sdd. W. Sdd. W. Sdd. W. Sdd. W. Sdd. W. Sdd. W. Sdd. W. Sdd. W. Sdd. W. Sdd. W. Sdd. W. Sdd. W. Sdd. W. Sdd. W. Sdd. W. Sdd. W. Sdd. W. Sdd. W. Sdd. W. Sdd. W. Sdd. W. Sdd. W. Sdd. W. Sdd. W. Sdd. W. Sdd. W. Sdd. W. Sdd. W. Sdd. W. Sdd. W. Sdd. W. Sdd. W. Sdd. W. Sdd. W. Sdd. W. Sdd. W. Sdd. W. Sdd. W. Sdd. W. Sdd. W. Sdd. W. Sdd. W. Sdd. W. Sdd. W. Sdd. W. Sdd. W. Sdd. W. Sdd. W. Sdd. W. Sdd. W. Sdd. W. Sdd. W. Sdd. W. Sdd. W. Sdd. W. Sdd. W. Sdd. W. Sdd. W. Sdd. W. Sdd. W. Sdd. W. Sdd. W. Sdd. W. Sdd. W. Sdd. W. Sdd. W. Sdd. W. Sdd. W. Sdd. W. Sdd. W. Sdd. W. Sdd. W. Sdd. W. Sdd. W. Sdd. W. Sdd. W. Sdd. W. Sdd. W. Sdd. W. Sdd. W. Sdd. W. Sdd. W. Sdd. W. Sdd. W. Sdd. W. Sdd. W. Sdd. W. Sdd. W. Sdd. W. Sdd. W. Sdd. W. Sdd. W. Sdd. W. Sdd. W. Sdd. W. Sdd. W. Sdd. W. Sdd. W. Sdd. W. Sdd. W. Sdd.	MOTORION TO THE STATE OF A CONTRACT OF SALE AND A MOTOR STATE OF SALE AS A SALE AND A SALE AND A SALE AND A SALE AND A SALE AND A SALE AND A SALE AND A SALE AND A SALE AND A SALE AND A SALE AND A SALE AND A SALE AND A SALE AND A SALE AND A SALE AND A SALE AND A SALE AND A SALE AND A SALE AND A SALE AND A SALE AND A SALE AND A SALE AND A SALE AND A SALE AND A SALE AND A SALE AND A SALE AND A SALE AND A SALE AND A SALE AND A SALE AND A SALE AND A SALE AND A SALE AND A SALE AND A SALE AND A SALE AND A SALE AND A SALE AND A SALE AND A SALE AND A SALE AND A SALE AND A SALE AND A SALE AND A SALE AND A SALE AND A SALE AND A SALE AND A SALE AND A SALE AND A SALE AND A SALE AND A SALE AND A SALE AND A SALE AND A SALE AND A SALE AND A SALE AND A SALE AND A SALE AND A SALE AND A SALE AND A SALE AND A SALE AND A SALE AND A SALE AND A SALE AND A SALE AND A SALE AND A SALE AND A SALE AND A SALE AND A SALE AND A SALE AND A SALE AND A SALE AND A SALE AND A SALE AND A SALE AND A SALE AND A SALE AND A SALE AND A SALE AND A SALE AND A SALE AND A SALE AND A SALE AND A SALE AND A SALE AND A SALE AND A SALE AND A SALE AND A SALE AND A SALE AND A SALE AND A SALE AND A SALE AND A SALE AND A SALE AND A SALE AND A SALE AND A SALE AND A SALE AND A SALE AND A SALE AND A SALE AND A SALE AND A SALE AND A SALE AND A SALE AND A SALE AND A SALE AND A SALE AND A SALE AND A SALE AND A SALE AND A SALE AND A SALE AND A SALE AND A SALE AND A SALE AND A SALE AND A SALE AND A SALE AND A SALE AND A SALE AND A SALE AND A SALE AND A SALE AND A SALE AND A SALE AND A SALE AND A SALE AND A SALE AND A SALE AND A SALE AND A SALE AND A SALE AND A SALE AND A SALE AND A SALE AND A SALE AND A SALE AND A SALE AND A SALE AND A SALE AND A SALE AND A SALE AND A SALE AND A SALE AND A SALE AND A SALE AND A SALE AND A SALE AND A SALE AND A SALE AND A SALE AND A SALE AND A SALE AND A SALE AND A SALE AND A SALE AND A SALE AND A SALE AND A SALE AND A SALE AND A SALE AND A SALE AND A SALE AND A SALE AND A SALE AND A SALE AND A SALE AND A SALE AND A SALE AND A SALE AND A SA	LAKE REDSTONE DEVELO	PMENT CORP.	y destruct - subsulations socialistic - de major sin salad min e and non-	Donald F. Marklein, etux	W.Deed			8:00	M	347 _ <b>51</b> \$	Lot 1, Grouse Add. to Lake Redstone Sub., etc
LAKE REDSTONE DEVELOPMENT CORP.  Donald F. Marklein, etux  LAKE REDSTONE DEVELOPMENT CORP.  Donald F. Marklein, etux  LAKE REDSTONE DEVELOPMENT CORP.  Donald F. Marklein, etux  LAKE REDSTONE DEVELOPMENT CORP.  Donald F. Marklein, etux  LAKE REDSTONE DEVELOPMENT CORP.  Donald F. Marklein, etux  LAKE REDSTONE DEVELOPMENT CORP.  Donald F. Marklein, etux  LAKE REDSTONE DEVELOPMENT CORP.  Donald F. Marklein, etux  LAKE REDSTONE DEVELOPMENT CORP.  Donald F. Marklein, etux  LAKE REDSTONE DEVELOPMENT CORP.  Donald F. Marklein, etux  LAKE REDSTONE DEVELOPMENT CORP.  Donald F. Marklein, etux  LAKE REDSTONE DEVELOPMENT CORP.  Donald F. Marklein, etux  Joed  Joed  Joed  Joed  Joed  Joed  Joed  Joed  Joed  Joed  Joed  Joed  Joed  Joed  Joed  Joed  Joed  Joed  Joed  Joed  Joed  Joed  Joed  Joed  Joed  Joed  Joed  Joed  Joed  Joed  Joed  Joed  Joed  Joed  Joed  Joed  Joed  Joed  Joed  Joed  Joed  Joed  Joed  Joed  Joed  Joed  Joed  Joed  Joed  Joed  Joed  Joed  Joed  Joed  Joed  Joed  Joed  Joed  Joed  Joed  Joed  Joed  Joed  Joed  Joed  Joed  Joed  Joed  Joed  Joed  Joed  Joed  Joed  Joed  Joed  Joed  Joed  Joed  Joed  Joed  Joed  Joed  Joed  Joed  Joed  Joed  Joed  Joed  Joed  Joed  Joed  Joed  Joed  Joed  Joed  Joed  Joed  Joed  Joed  Joed  Joed  Joed  Joed  Joed  Joed  Joed  Joed  Joed  Joed  Joed  Joed  Joed  Joed  Joed  Joed  Joed  Joed  Joed  Joed  Joed  Joed  Joed  Joed  Joed  Joed  Joed  Joed  Joed  Joed  Joed  Joed  Joed  Joed  Joed  Joed  Joed  Joed  Joed  Joed  Joed  Joed  Joed  Joed  Joed  Joed  Joed  Joed  Joed  Joed  Joed  Joed  Joed  Joed  Joed  Joed  Joed  Joed  Joed  Joed  Joed  Joed  Joed  Joed  Joed  Joed  Joed  Joed  Joed  Joed  Joed  Joed  Joed  Joed  Joed  Joed  Joed  Joed  Joed  Joed  Joed  Joed  Joed  Joed  Joed  Joed  Joed  Joed  Joed  Joed  Joed  Joed  Joed  Joed  Joed  Joed  Joed  Joed  Joed  Joed  Joed  Joed  Joed  Joed  Joed  Joed  Joed  Joed  Joed  Joed  Joed  Joed  Joed  Joed  Joed  Joed  Joed  Joed  Joed  Joed  Joed  Joed  Joed  Joed  Joed  Joed  Joed  Joed  Joed  Joed  Joed  Joed  Joed  Joed	mer	LAKE REDSTONE DEVELO	PMENT CORP.		Donald F. Marklein, etux	W.Deed	Dec.		8:00	M.	347 5 <del>1</del> 3	Lots 6 & 8, Gull Add. to Lake Redstone Sub.
LAKE REISTONE DEVELOPMENT CORP.  Donald F. Marklein, etux  M. Deed  ASSIGN M. Deed  LAKE REISTONE DEVELOPMENT CORP.  Donald F. Marklein, etux  M. Deed  ASSIGN M. Deed  ASSIGN M. Deed  ASSIGN M. Deed  ASSIGN M. Deed  B. SCO AM SII  Lot 10, Killdeer Add. to Lake Redstone Sub.  LAKE REISTONE DEVELOPMENT CORP.  Donald F. Marklein, etux  M. Deed  ASSIGN M. Deed  ASSIGN M. Deed  ASSIGN M. Deed  ASSIGN M. Deed  ASSIGN M. Deed  ASSIGN M. Deed  ASSIGN M. Deed  ASSIGN M. Deed  ASSIGN M. Deed  ASSIGN M. Deed  ASSIGN M. Deed  ASSIGN M. Deed  ASSIGN M. Deed  ASSIGN M. Deed  ASSIGN M. Deed  ASSIGN M. Deed  ASSIGN M. Deed  ASSIGN M. Deed  ASSIGN M. Deed  ASSIGN M. Deed  ASSIGN M. Deed  ASSIGN M. Deed  ASSIGN M. Deed  ASSIGN M. Deed  ASSIGN M. Deed  ASSIGN M. Deed  ASSIGN M. Deed  ASSIGN M. Deed  ASSIGN M. Deed  ASSIGN M. Deed  ASSIGN M. Deed  ASSIGN M. Deed  ASSIGN M. Deed  ASSIGN M. Deed  ASSIGN M. Deed  ASSIGN M. Deed  ASSIGN M. Deed  ASSIGN M. Deed  ASSIGN M. Deed  ASSIGN M. Deed  ASSIGN M. Deed  ASSIGN M. Deed  ASSIGN M. Deed  ASSIGN M. Deed  ASSIGN M. Deed  ASSIGN M. Deed  ASSIGN M. Deed  ASSIGN M. Deed  ASSIGN M. Deed  ASSIGN M. Deed  ASSIGN M. Deed  ASSIGN M. Deed  ASSIGN M. Deed  ASSIGN M. Deed  ASSIGN M. Deed  ASSIGN M. Deed  ASSIGN M. Deed  ASSIGN M. Deed  ASSIGN M. Deed  ASSIGN M. Deed  ASSIGN M. Deed  ASSIGN M. Deed  ASSIGN M. Deed  ASSIGN M. Deed  ASSIGN M. Deed  ASSIGN M. Deed  ASSIGN M. Deed  ASSIGN M. Deed  ASSIGN M. Deed  ASSIGN M. Deed  ASSIGN M. Deed  ASSIGN M. Deed  ASSIGN M. Deed  ASSIGN M. Deed  ASSIGN M. Deed  ASSIGN M. Deed  ASSIGN M. Deed  ASSIGN M. Deed  ASSIGN M. Deed  ASSIGN M. Deed  ASSIGN M. Deed  ASSIGN M. Deed  ASSIGN M. Deed  ASSIGN M. Deed  ASSIGN M. Deed  ASSIGN M. Deed  ASSIGN M. Deed  ASSIGN M. Deed  ASSIGN M. Deed  ASSIGN M. Deed  ASSIGN M. Deed  ASSIGN M. Deed  ASSIGN M. Deed  ASSIGN M. Deed  ASSIGN M. Deed  ASSIGN M. Deed  ASSIGN M. Deed  ASSIGN M. Deed  ASSIGN M. Deed  ASSIGN M. Deed  ASSIGN M. Deed  ASSIGN M. Deed  ASSIGN M. Deed  ASSIGN M. Deed  ASSIGN M. Deed  ASSIGN M. Deed  ASSIGN		LAKE REDSTONE DEVELO	PMENT CORP.		Donald F. Marklein, etux	W.Deed	Dec.	2	8:00	M	514	Lot 3, Heron Add. to Lake Redstone Sub., etc
LAKE REDSTONE DEVELOPMENT CORP.  Donald F, Marklein, etux  M. Deed 363169  LAKE REDSTONE DEVELOPMENT CORP.  Donald F, Marklein, etux  M. Deed 363170  LAKE REDSTONE DEVELOPMENT CORP.  Donald F, Marklein, etux  M. Deed 363170  LAKE REDSTONE DEVELOPMENT CORP.  Donald F, Marklein, etux  M. Deed 363171  LAKE REDSTONE DEVELOPMENT CORP.  Donald F, Marklein, etux  M. Deed 363171  LAKE REDSTONE DEVELOPMENT CORP.  Donald F, Marklein, etux  M. Deed 363171  LAKE REDSTONE DEVELOPMENT CORP.  Donald F, Marklein, etux  M. Deed 363171  LAKE REDSTONE DEVELOPMENT CORP.  Donald F, Marklein, etux  M. Deed 363171  LAKE REDSTONE DEVELOPMENT CORP.  Donald F, Marklein, etux  M. Deed 363171  LAKE REDSTONE DEVELOPMENT CORP.  Donald F, Marklein, etux  M. Deed 363171  LAKE REDSTONE DEVELOPMENT CORP.  Donald F, Marklein, etux  M. Deed 363171  LAKE REDSTONE DEVELOPMENT CORP.  Donald F, Marklein, etux  M. Deed 363171  LAKE REDSTONE DEVELOPMENT CORP.  Donald F, Marklein, etux  M. Deed 363171  LAKE REDSTONE DEVELOPMENT CORP.  Donald F, Marklein, etux  M. Deed 363171  LAKE REDSTONE DEVELOPMENT CORP.  Donald F, Marklein, etux  M. Deed 363171  LAKE REDSTONE DEVELOPMENT CORP.  Donald F, Marklein, etux  M. Deed 363172  John W. Becker, etux  M. Deed 363172  John W. Becker, etux  M. Deed 363173  John W. Becker, etux  M. Deed 363173  John W. Becker, etux  M. Deed 363373  John W. Becker, etux  M. Deed 363373  John W. Becker, etux  M. Deed 363373  John W. Becker, etux  M. Deed 363373  John W. Becker, etux  M. Deed 363373  John W. Till  Late T. Schielle, etux  M. Deed 36367  John W. Becker, etux  M. Deed 36367  John W. Becker, etux  M. Deed 36367  John W. Becker, etux  M. Deed 363687  John W. Becker, etux  M. Deed 363687  John W. Becker, etux  M. Deed 36376  John W. Becker, etux  M. Deed 36376  John W. Becker, etux  M. Deed 36376  John W. Till  Late T. Schielle, etux  M. Deed 36376  John W. Till  Late T. Schielle, etux  M. Deed 363687  John W. Till  Late T. Schielle, etux  M. Deed 36376  John W. Till  Late T. Schielle, etux  M. Deed 36376  John W. Till  L	THE SECTION OF THE PROPERTY OF THE PROPERTY OF THE PROPERTY OF THE PROPERTY OF THE PROPERTY OF THE PROPERTY OF THE PROPERTY OF THE PROPERTY OF THE PROPERTY OF THE PROPERTY OF THE PROPERTY OF THE PROPERTY OF THE PROPERTY OF THE PROPERTY OF THE PROPERTY OF THE PROPERTY OF THE PROPERTY OF THE PROPERTY OF THE PROPERTY OF THE PROPERTY OF THE PROPERTY OF THE PROPERTY OF THE PROPERTY OF THE PROPERTY OF THE PROPERTY OF THE PROPERTY OF THE PROPERTY OF THE PROPERTY OF THE PROPERTY OF THE PROPERTY OF THE PROPERTY OF THE PROPERTY OF THE PROPERTY OF THE PROPERTY OF THE PROPERTY OF THE PROPERTY OF THE PROPERTY OF THE PROPERTY OF THE PROPERTY OF THE PROPERTY OF THE PROPERTY OF THE PROPERTY OF THE PROPERTY OF THE PROPERTY OF THE PROPERTY OF THE PROPERTY OF THE PROPERTY OF THE PROPERTY OF THE PROPERTY OF THE PROPERTY OF THE PROPERTY OF THE PROPERTY OF THE PROPERTY OF THE PROPERTY OF THE PROPERTY OF THE PROPERTY OF THE PROPERTY OF THE PROPERTY OF THE PROPERTY OF THE PROPERTY OF THE PROPERTY OF THE PROPERTY OF THE PROPERTY OF THE PROPERTY OF THE PROPERTY OF THE PROPERTY OF THE PROPERTY OF THE PROPERTY OF THE PROPERTY OF THE PROPERTY OF THE PROPERTY OF THE PROPERTY OF THE PROPERTY OF THE PROPERTY OF THE PROPERTY OF THE PROPERTY OF THE PROPERTY OF THE PROPERTY OF THE PROPERTY OF THE PROPERTY OF THE PROPERTY OF THE PROPERTY OF THE PROPERTY OF THE PROPERTY OF THE PROPERTY OF THE PROPERTY OF THE PROPERTY OF THE PROPERTY OF THE PROPERTY OF THE PROPERTY OF THE PROPERTY OF THE PROPERTY OF THE PROPERTY OF THE PROPERTY OF THE PROPERTY OF THE PROPERTY OF THE PROPERTY OF THE PROPERTY OF THE PROPERTY OF THE PROPERTY OF THE PROPERTY OF THE PROPERTY OF THE PROPERTY OF THE PROPERTY OF THE PROPERTY OF THE PROPERTY OF THE PROPERTY OF THE PROPERTY OF THE PROPERTY OF THE PROPERTY OF THE PROPERTY OF THE PROPERTY OF THE PROPERTY OF THE PROPERTY OF THE PROPERTY OF THE PROPERTY OF THE PROPERTY OF THE PROPERTY OF THE PROPERTY OF THE PROPERTY OF THE PROPERTY OF THE PROPERTY OF THE PROPERTY OF THE PROPERTY OF THE PROPERTY OF THE PROPERTY OF THE PROPERTY OF	LAKE REDSTONE DEVELO	PMENT CORP.		Donald F. Marklein, etux	W.Deed	Dec.	2	8:00	АМ		Lot 13, Hummingbird Add to Lake Redstone Sub. etc
LAKE RESTONE DEWELOPERT CORP.  Donald F. Marklein, etux  M. Deed  LAKE REDSTONE DEWELOPERT CORP.  LAKE REDSTONE DEWELOPERT CORP.  LAKE REDSTONE DEWELOPERT CORP.  LAKE REDSTONE DEWELOPERT CORP.  LAKE REDSTONE DEWELOPERT CORP.  LAKE REDSTONE DEWELOPERT CORP.  LAKE REDSTONE DEWELOPERT CORP.  LAKE REDSTONE DEWELOPERT CORP.  LAKE REDSTONE DEWELOPERT CORP.  LAKE REDSTONE DEWELOPERT CORP.  LAKE REDSTONE DEWELOPERT CORP.  LAKE REDSTONE DEWELOPERT CORP.  LAKE REDSTONE DEWELOPERT CORP.  LAKE REDSTONE DEWELOPERT CORP.  LAKE REDSTONE DEWELOPERT CORP.  LAKE REDSTONE DEWELOPERT CORP.  LAKE REDSTONE DEWELOPERT CORP.  LAKE REDSTONE DEWELOPERT CORP.  LAKE REDSTONE DEWELOPERT CORP.  LAKE REDSTONE DEWELOPERT CORP.  LAKE REDSTONE DEWELOPERT CORP.  LAKE REDSTONE DEWELOPERT CORP.  LAKE REDSTONE DEWELOPERT CORP.  LAKE REDSTONE DEWELOPERT CORP.  LAKE REDSTONE DEWELOPERT CORP.  LAKE REDSTONE DEWELOPERT CORP.  LAKE REDSTONE DEWELOPERT CORP.  LAKE REDSTONE DEWELOPERT CORP.  LAKE REDSTONE DEWELOPERT CORP.  LAKE REDSTONE DEWELOPERT CORP.  LAKE REDSTONE DEWELOPERT CORP.  LAKE REDSTONE DEWELOPERT CORP.  LAKE REDSTONE DEWELOPERT CORP.  LAKE REDSTONE DEWELOPERT CORP.  LAKE REDSTONE DEWELOPERT CORP.  LAKE REDSTONE DEWELOPERT CORP.  LAKE REDSTONE DEWELOPERT CORP.  LAKE REDSTONE DEWELOPERT CORP.  LAKE REDSTONE DEWELOPERT CORP.  LAKE REDSTONE DEWELOPERT CORP.  LAKE REDSTONE DEWELOPERT CORP.  LAKE REDSTONE DEWELOPERT CORP.  LAKE REDSTONE DEWELOPERT CORP.  LAKE REDSTONE DEWELOPERT CORP.  LAKE REDSTONE DEWELOPERT CORP.  LAKE REDSTONE DEWELOPERT CORP.  LAKE REDSTONE DEWELOPERT CORP.  LAKE REDSTONE DEWELOPERT CORP.  LAKE REDSTONE DEWELOPERT CORP.  LAKE REDSTONE DEWELOPERT CORP.  LAKE REDSTONE DEWELOPERT CORP.  LAKE REDSTONE DEWELOPERT CORP.  LAKE REDSTONE DEWELOPERT CORP.  LAKE REDSTONE DEWELOPERT CORP.  LAKE REDSTONE DEWELOPERT CORP.  LAKE REDSTONE DEWELOPERT CORP.  LAKE REDSTONE DEWELOPERT CORP.  LAKE REDSTONE DEWELOPERT CORP.  LAKE REDSTONE DEWELOPERT CORP.  LAKE REDSTONE DEWELOPERT CORP.  LAKE REDSTONE DEWELOPERT CORP.  LAKE REDSTONE DEWELOPERT COR	annone kroude in summander, same skrope skrope skriveter e e telek best t. t. t.	LAKE REDSTONE DEVELO	PMENT CORP.	was producted a contract of the second of the second of	Donald F. Marklein, etux	W.Deed	Dec	2	8:00	M	*	Iot 10, Killdeer Add. to Lake Redstone Sub.
LAKE REDSTONE DEVELOPMENT CORP.  LAKE REDSTONE DEVELOPMENT CORP.  LAKE REDSTONE DEVELOPMENT CORP.  LAKE REDSTONE DEVELOPMENT CORP.  LAKE REDSTONE DEVELOPMENT CORP.  LAKE REDSTONE DEVELOPMENT CORP.  LAKE REDSTONE DEVELOPMENT CORP.  LAKE REDSTONE DEVELOPMENT CORP.  LAKE REDSTONE DEVELOPMENT CORP.  LAKE REDSTONE DEVELOPMENT CORP.  LAKE REDSTONE DEVELOPMENT CORP.  LAKE REDSTONE DEVELOPMENT CORP.  LAKE REDSTONE DEVELOPMENT CORP.  LAKE REDSTONE DEVELOPMENT CORP.  LAKE REDSTONE DEVELOPMENT CORP.  LAKE REDSTONE DEVELOPMENT CORP.  LAKE REDSTONE DEVELOPMENT CORP.  LAKE REDSTONE DEVELOPMENT CORP.  LAKE REDSTONE DEVELOPMENT CORP.  LAKE REDSTONE DEVELOPMENT CORP.  LAKE REDSTONE DEVELOPMENT CORP.  LAKE REDSTONE DEVELOPMENT CORP.  LAKE REDSTONE DEVELOPMENT CORP.  LAKE REDSTONE DEVELOPMENT CORP.  LAKE REDSTONE DEVELOPMENT CORP.  LAKE REDSTONE DEVELOPMENT CORP.  LAKE REDSTONE DEVELOPMENT CORP.  LAKE REDSTONE DEVELOPMENT CORP.  LAKE REDSTONE DEVELOPMENT CORP.  LAKE REDSTONE DEVELOPMENT CORP.  LAKE REDSTONE DEVELOPMENT CORP.  LAKE REDSTONE DEVELOPMENT CORP.  LAKE REDSTONE DEVELOPMENT CORP.  LAKE REDSTONE DEVELOPMENT CORP.  LAKE REDSTONE DEVELOPMENT CORP.  LAKE REDSTONE DEVELOPMENT CORP.  LAKE REDSTONE DEVELOPMENT CORP.  LAKE REDSTONE DEVELOPMENT CORP.  LAKE REDSTONE DEVELOPMENT CORP.  LAKE REDSTONE DEVELOPMENT CORP.  LAKE REDSTONE DEVELOPMENT CORP.  LAKE REDSTONE DEVELOPMENT CORP.  LAKE REDSTONE DEVELOPMENT CORP.  LAKE REDSTONE DEVELOPMENT CORP.  LAKE REDSTONE DEVELOPMENT CORP.  LAKE REDSTONE DEVELOPMENT CORP.  LAKE REDSTONE DEVELOPMENT CORP.  LAKE REDSTONE DEVELOPMENT CORP.  LAKE REDSTONE DEVELOPMENT CORP.  LAKE REDSTONE DEVELOPMENT CORP.  LAKE REDSTONE DEVELOPMENT CORP.  LAKE REDSTONE DEVELOPMENT CORP.  LAKE REDSTONE DEVELOPMENT CORP.  LAKE REDSTONE DEVELOPMENT CORP.  LAKE REDSTONE DEVELOPMENT CORP.  LAKE REDSTONE DEVELOPMENT CORP.  LAKE REDSTONE DEVELOPMENT CORP.  LAKE REDSTONE DEVELOPMENT CORP.  LAKE REDSTONE DEVELOPMENT CORP.  LAKE REDSTONE DEVELOPMENT CORP.  LAKE REDSTONE DEVELOPMENT CORP.  LAKE REDSTONE DEVELOPMENT CORP.	Mark the course of the course of the course of the course of the course of the course of the course of the course of the course of the course of the course of the course of the course of the course of the course of the course of the course of the course of the course of the course of the course of the course of the course of the course of the course of the course of the course of the course of the course of the course of the course of the course of the course of the course of the course of the course of the course of the course of the course of the course of the course of the course of the course of the course of the course of the course of the course of the course of the course of the course of the course of the course of the course of the course of the course of the course of the course of the course of the course of the course of the course of the course of the course of the course of the course of the course of the course of the course of the course of the course of the course of the course of the course of the course of the course of the course of the course of the course of the course of the course of the course of the course of the course of the course of the course of the course of the course of the course of the course of the course of the course of the course of the course of the course of the course of the course of the course of the course of the course of the course of the course of the course of the course of the course of the course of the course of the course of the course of the course of the course of the course of the course of the course of the course of the course of the course of the course of the course of the course of the course of the course of the course of the course of the course of the course of the course of the course of the course of the course of the course of the course of the course of the course of the course of the course of the course of the course of the course of the course of the course of the course of the course of the course of the course of the course of the course	LAKE REDSTONE DEVELO	PMENT CORP.	APPER 104	Donald F. Marklein, etux	W.Deed	Dec.	2	8:00	M	518	Lot 34, Mourning Dove Add to Lake Redstone Sub. e
LAKE REDSTONE DEVELOPMENT CORP.  Donald F. Marklein, etux M. Deed Dec. 2 8:00 AM 521 Lot 27, Tanager Add. to Lake Redstone Sub., etc. 36:172	······································	LAKE REDSTONE DEVELO	PMENT, CORP.		Donald F. Marklein, etux	W.Deed	Dec.		8:00	м	520	Lots 10 & 14, Tanager Add. to Lake Redstone Sub.
LAKE REDSTONE DEVELOPMENT CORP.  LAKE REDSTONE DEVELOPMENT CORP.  LAKE REDSTONE DEVELOPMENT CORP.  LAKE REDSTONE DEVELOPMENT CORP.  LAKE REDSTONE DEVELOPMENT CORP.  LAKE REDSTONE DEVELOPMENT CORP.  LAKE REDSTONE DEVELOPMENT CORP.  LAKE REDSTONE DEVELOPMENT CORP.  LAKE REDSTONE DEVELOPMENT CORP.  LAKE REDSTONE DEVELOPMENT CORP.  LAKE REDSTONE DEVELOPMENT CORP.  LAKE REDSTONE DEVELOPMENT CORP.  LAKE REDSTONE DEVELOPMENT CORP.  LAKE REDSTONE DEVELOPMENT CORP.  LAKE REDSTONE DEVELOPMENT CORP.  LAKE REDSTONE DEVELOPMENT CORP.  LAKE REDSTONE DEVELOPMENT CORP.  LAKE REDSTONE DEVELOPMENT CORP.  LAKE REDSTONE DEVELOPMENT CORP.  LAKE REDSTONE DEVELOPMENT CORP.  LAKE REDSTONE DEVELOPMENT CORP.  LAKE REDSTONE DEVELOPMENT CORP.  LAKE REDSTONE DEVELOPMENT CORP.  LAKE REDSTONE DEVELOPMENT CORP.  LAKE REDSTONE DEVELOPMENT CORP.  LAKE REDSTONE DEVELOPMENT CORP.  LAKE REDSTONE DEVELOPMENT CORP.  LAKE REDSTONE DEVELOPMENT CORP.  LAKE REDSTONE DEVELOPMENT CORP.  LAKE REDSTONE DEVELOPMENT CORP.  LAKE REDSTONE DEVELOPMENT CORP.  LAKE REDSTONE DEVELOPMENT CORP.  LAKE REDSTONE DEVELOPMENT CORP.  LAKE REDSTONE DEVELOPMENT CORP.  RICHARD ROMAN AS A SAME AND AS A SAME AND AS A SAME AND AS A SAME AND AS A SAME AND AS A SAME AND AS A SAME AND AS A SAME AND AS A SAME AND AS A SAME AND AS A SAME AND AS A SAME AND AS A SAME AND AS A SAME AND AS A SAME AND AS A SAME AND AS A SAME AND AS A SAME AND AS A SAME AND AS A SAME AND AS A SAME AND AS A SAME AND AS A SAME AND AS A SAME AND AS A SAME AND AS A SAME AND AS A SAME AND AS A SAME AND AS A SAME AND AS A SAME AND AS A SAME AND AS A SAME AND AS A SAME AND AS A SAME AND AS A SAME AND AS A SAME AND AS A SAME AND AS A SAME AND AS A SAME AND AS A SAME AND AS A SAME AND AS A SAME AND AS A SAME AND AS A SAME AND AS A SAME AND AS A SAME AND AS A SAME AND AS A SAME AND AS A SAME AND AS A SAME AND AS A SAME AND AS A SAME AND AS A SAME AND AS A SAME AND AS A SAME AND AS A SAME AND AS A SAME AND AS A SAME AND AS A SAME AND AS A SAME AND AS A SAME AND AS A SAME AND AS A SAME AND AS A SAME AND AS A SAME AND		LAKE REDSTONE DEVELO	PMENT CORP.		Donald F. Marklein, etux	W.Deed	Dec.		8:00	M.	521	Lot 27, Tanager Add. to Lake Redstone Sub., etc
LAKE REDSTONE DEVELOPMENT CORP.  LAKE REDSTONE DEVELOPMENT CORP.  LAKE REDSTONE DEVELOPMENT CORP.  LAKE REDSTONE DEVELOPMENT CORP.  LAKE REDSTONE DEVELOPMENT CORP.  LAKE REDSTONE DEVELOPMENT CORP.  LAKE REDSTONE DEVELOPMENT CORP.  LAKE REDSTONE DEVELOPMENT CORP.  LAKE REDSTONE DEVELOPMENT CORP.  LAKE REDSTONE DEVELOPMENT CORP.  LAKE REDSTONE DEVELOPMENT CORP.  LAKE REDSTONE DEVELOPMENT CORP.  LAKE REDSTONE DEVELOPMENT CORP.  LAKE REDSTONE DEVELOPMENT CORP.  LAKE REDSTONE DEVELOPMENT CORP.  LAKE REDSTONE DEVELOPMENT CORP.  LAKE REDSTONE DEVELOPMENT CORP.  LAKE REDSTONE DEVELOPMENT CORP.  LAKE REDSTONE DEVELOPMENT CORP.  LAKE REDSTONE DEVELOPMENT CORP.  LAKE REDSTONE DEVELOPMENT CORP.  LAKE REDSTONE DEVELOPMENT CORP.  LAKE REDSTONE DEVELOPMENT CORP.  LAKE REDSTONE DEVELOPMENT CORP.  LAKE REDSTONE DEVELOPMENT CORP.  LAKE REDSTONE DEVELOPMENT CORP.  LAKE REDSTONE DEVELOPMENT CORP.  LAKE REDSTONE DEVELOPMENT CORP.  RICHARD R. GREENWOOD, et al. (2) 9,500 AM 718 0ct 7, Kingfisher Add, to Lake Redstone Sub., etc. 363687 1969 1969 1969 1969 1969 1969 1969 196	e de la companya de la companya de la companya de la companya de la companya de la companya de la companya de la companya de la companya de la companya de la companya de la companya de la companya de la companya de la companya de la companya de la companya de la companya de la companya de la companya de la companya de la companya de la companya de la companya de la companya de la companya de la companya de la companya de la companya de la companya de la companya de la companya de la companya de la companya de la companya de la companya de la companya de la companya de la companya de la companya de la companya della companya della companya de la companya della companya della companya della companya della companya della companya della companya della companya della companya della companya della companya della companya della companya della companya della companya della companya della companya della companya della companya della companya della companya della companya della companya della companya della companya della companya della companya della companya della companya della companya della companya della companya della companya della companya della companya della companya della companya della companya della companya della companya della companya della companya della companya della companya della companya della companya della companya della companya della companya della companya della companya della companya della companya della companya della companya della companya della companya della companya della companya della companya della companya della companya della companya della companya della companya della companya della companya della companya della companya della companya della companya della companya della companya della companya della companya della companya della companya della companya della companya della companya della companya della companya della companya della companya della companya della companya della companya della companya della companya della companya della companya della companya della companya dell	LAKE REDSTONE DEVELO	PMENT CORP.		Donald F. Marklein, etux	W.Deed	Dec.	2	8:00	AM	522	Lots 7 & 8, Whippoorwill Add to L. Redstone Sub.
LAKE REDSTONE DEVELOPMENT CORP. LAKE REDSTONE DEVELOPMENT CORP. LAKE REDSTONE DEVELOPMENT CORP. LAKE REDSTONE DEVELOPMENT CORP. LAKE REDSTONE DEVELOPMENT CORP. LAKE REDSTONE DEVELOPMENT CORP. LAKE REDSTONE DEVELOPMENT CORP. LAKE REDSTONE DEVELOPMENT CORP. LAKE REDSTONE DEVELOPMENT CORP. LAKE REDSTONE DEVELOPMENT CORP. LAKE REDSTONE DEVELOPMENT CORP. LAKE REDSTONE DEVELOPMENT CORP. LAKE REDSTONE DEVELOPMENT CORP. LAKE REDSTONE DEVELOPMENT CORP. LAKE REDSTONE DEVELOPMENT CORP. LAKE REDSTONE DEVELOPMENT CORP. LAKE REDSTONE DEVELOPMENT CORP. LAKE REDSTONE DEVELOPMENT CORP. LAKE REDSTONE DEVELOPMENT CORP. LAKE REDSTONE DEVELOPMENT CORP. LAKE REDSTONE DEVELOPMENT CORP. LAKE REDSTONE DEVELOPMENT CORP. LAKE REDSTONE DEVELOPMENT CORP. LAKE REDSTONE DEVELOPMENT CORP. LAKE REDSTONE DEVELOPMENT CORP. LAKE REDSTONE DEVELOPMENT CORP. LAKE REDSTONE DEVELOPMENT CORP. LAKE REDSTONE DEVELOPMENT CORP. LAKE REDSTONE DEVELOPMENT CORP. LAKE REDSTONE DEVELOPMENT CORP. LAKE REDSTONE DEVELOPMENT CORP. LAKE REDSTONE DEVELOPMENT CORP. LAKE REDSTONE DEVELOPMENT CORP. LAKE REDSTONE DEVELOPMENT CORP. LAKE REDSTONE DEVELOPMENT CORP. LAKE REDSTONE DEVELOPMENT CORP. LAKE REDSTONE DEVELOPMENT CORP. LAKE REDSTONE DEVELOPMENT CORP. LAKE REDSTONE DEVELOPMENT CORP. LAKE REDSTONE DEVELOPMENT CORP. LAKE REDSTONE DEVELOPMENT CORP. LAKE REDSTONE DEVELOPMENT CORP. LAKE REDSTONE DEVELOPMENT CORP. LAKE REDSTONE DEVELOPMENT CORP. LAKE REDSTONE DEVELOPMENT CORP. LAKE REDSTONE DEVELOPMENT CORP. LAKE REDSTONE DEVELOPMENT CORP. LAKE REDSTONE DEVELOPMENT CORP. LAKE REDSTONE DEVELOPMENT CORP. LAKE REDSTONE DEVELOPMENT CORP. LAKE REDSTONE DEVELOPMENT CORP. LAKE REDSTONE DEVELOPMENT CORP. LAKE REDSTONE DEVELOPMENT CORP. RICHARDS MADE AND ADDRESS OF A MILE ADDRESS OF A MILE ADDRESS OF A MILE ADDRESS OF A MILE ADDRESS OF A MILE ADDRESS OF A MILE ADDRESS OF A MILE ADDRESS OF A MILE ADDRESS OF A MILE ADDRESS OF A MILE ADDRESS OF A MILE ADDRESS OF A MILE ADDRESS OF A MILE ADDRESS OF A MILE ADDRESS OF A MILE ADDRESS OF A MILE ADDRESS OF A MILE ADDRESS OF A MILE ADDRESS		LAKE REDSTONE DEVELO	PMENT CORP.		Donald F. Marklein, etux		Dec.	2.	8:00	м		Lots 6 & 7, Cert. Survey No. 49; Etc
LAKE REDSTONE DEVELOPMENT CORP.  LAKE REDSTONE DEVELOPMENT CORP.  LAKE REDSTONE DEVELOPMENT CORP.  LAKE REDSTONE DEVELOPMENT CORP.  LAKE REDSTONE DEVELOPMENT CORP.  LAKE REDSTONE DEVELOPMENT CORP.  LAKE REDSTONE DEVELOPMENT CORP.  LAKE REDSTONE DEVELOPMENT CORP.  LAKE REDSTONE DEVELOPMENT CORP.  LAKE REDSTONE DEVELOPMENT CORP.  LAKE REDSTONE DEVELOPMENT CORP.  LAKE REDSTONE DEVELOPMENT CORP.  LAKE REDSTONE DEVELOPMENT CORP.  LAKE REDSTONE DEVELOPMENT CORP.  LAKE REDSTONE DEVELOPMENT CORP.  LAKE REDSTONE DEVELOPMENT CORP.  LAKE REDSTONE DEVELOPMENT CORP.  LAKE REDSTONE DEVELOPMENT CORP.  LAKE REDSTONE DEVELOPMENT CORP.  LAKE REDSTONE DEVELOPMENT CORP.  LAKE REDSTONE DEVELOPMENT CORP.  LAKE REDSTONE DEVELOPMENT CORP.  LAKE REDSTONE DEVELOPMENT CORP.  LAKE REDSTONE DEVELOPMENT CORP.  LAKE REDSTONE DEVELOPMENT CORP.  RICHARD R. Greenwood, et al. (A. C. C. C. C. C. C. C. C. C. C. C. C. C.		LAKE REDSTONE DEVELO	PMENT CORP.		Arthur L. Gerg, etux	W . Deed	Dec.	19	9:30	м		Lot 7, Bob-O-Link Add to Lake Redstone Sub., etc.
LAKE REDSTONE DEVELOPMENT CORP.  Herbert J. Aigner, etux  M.Deed  363376  196  LAKE REDSTONE DEVELOPMENT CORP.  Herbert J. Aigner, etux  M.Deed  363687  W.Deed  363687  W.Deed  363687  W.Deed  363687  W.Deed  363687  W.Deed  363688  LAKE REDSTONE DEVELOPMENT CORP.  LAKE REDSTONE DEVELOPMENT CORP.  Albert E. Sampson, etux  W.Deed  363689  LAKE REDSTONE DEVELOPMENT CORP.  Albert E. Sampson, etux  W.Deed  363690  Jan. 22  9:50 AM  263  Lot 27, Kingfisher Add, Lake Redstone Sub., etc  348  Lot 63, Catbird Add. to Lake Redstone Sub., etc  348  Lot 63, Catbird Add. to Lake Redstone Sub., etc  348  Lot 63, Catbird Add. to Lake Redstone Sub., etc  348  Lot 63, Catbird Add. to Lake Redstone Sub., etc  348  Lot 63, Catbird Add. to Lake Redstone Sub., etc  348  Lot 63, Catbird Add. to Lake Redstone Sub., etc  348  Lot 64, Catbird Add. to Lake Redstone Sub., etc  348  Lot 65, Catbird Add. to Lake Redstone Sub., etc  348  Lot 66, Catbird Add. to Lake Redstone Sub., etc  348  Lot 66, Catbird Add. to Lake Redstone Sub., etc  348  Lot 67, Catbird Add. to Lake Redstone Sub., etc  348  Lot 66, Catbird Add. to Lake Redstone Sub., etc  348  Lot 67, Catbird Add. to Lake Redstone Sub., etc  348  Lot 67, Catbird Add. to Lake Redstone Sub., etc  348  Lot 68, Catbird Add. to Lake Redstone Sub., etc  348  Lot 69, Eagle Add. to Lake Redstone Sub., etc  348  Lot 69, Eagle Add. to Lake Redstone Sub., etc  348  Lot 69, Catbird Add. to Lake Redstone Sub., etc  348  Lot 67, Catbird Add. to Lake Redstone Sub., etc  348  Lot 67, Catbird Add. to Lake Redstone Sub., etc  348  Lot 67, Catbird Add. to Lake Redstone Sub., etc  348  Lot 67, Catbird Add. to Lake Redstone Sub., etc  348  Lot 68, Catbird Add. to Lake Redstone Sub., etc  348  Lot 69, Eagle Add. to Lake Redstone Sub., etc  348  Lot 69, Eagle Add. to Lake Redstone Sub., etc  348  Lot 69, Eagle Add. to Lake Redstone Sub., etc  348  Lot 69, Eagle Add. to Lake Redstone Sub., etc  348  Lot 69, Eagle Add. to Lake Redstone Sub., etc  448  Lot 69, Eagle Add. to Lake Redstone Sub., etc  448  Lot 6	The same of managers, which is a great warrant of the same and the same and the same and the same and the same and the same and the same and the same and the same and the same and the same and the same and the same and the same and the same and the same and the same and the same and the same and the same and the same and the same and the same and the same and the same and the same and the same and the same and the same and the same and the same and the same and the same and the same and the same and the same and the same and the same and the same and the same and the same and the same and the same and the same and the same and the same and the same and the same and the same and the same and the same and the same and the same and the same and the same and the same and the same and the same and the same and the same and the same and the same and the same and the same and the same and the same and the same and the same and the same and the same and the same and the same and the same and the same and the same and the same and the same and the same and the same and the same and the same and the same and the same and the same and the same and the same and the same and the same and the same and the same and the same and the same and the same and the same and the same and the same and the same and the same and the same and the same and the same and the same and the same and the same and the same and the same and the same and the same and the same and the same and the same and the same and the same and the same and the same and the same and the same and the same and the same and the same and the same and the same and the same and the same and the same and the same and the same and the same and the same and the same and the same and the same and the same and the same and the same and the same and the same and the same and the same and the same and the same and the same and the same and the same and the same and the same and the same and the same and the same and the same and the same and the same and the same and the sam	LAKE REDSTONE DEVELO	PMENT CORP.		John W. Becker, etux	W.Deed	Dec.	19	9:30	M.	719	Lot 59, Catbird Add. to Lake Redstone Sub., etc
LAKE REDSTONE DEVELOPMENT CORP.  LAKE REDSTONE DEVELOPMENT CORP.  LAKE REDSTONE DEVELOPMENT CORP.  LAKE REDSTONE DEVELOPMENT CORP.  LAKE REDSTONE DEVELOPMENT CORP.  LAKE REDSTONE DEVELOPMENT CORP.  LAKE REDSTONE DEVELOPMENT CORP.  LAKE REDSTONE DEVELOPMENT CORP.  LAKE REDSTONE DEVELOPMENT CORP.  LAKE REDSTONE DEVELOPMENT CORP.  LAKE REDSTONE DEVELOPMENT CORP.  LAKE REDSTONE DEVELOPMENT CORP.  LAKE REDSTONE DEVELOPMENT CORP.  LAKE REDSTONE DEVELOPMENT CORP.  LAKE REDSTONE DEVELOPMENT CORP.  LAKE REDSTONE DEVELOPMENT CORP.  LAKE REDSTONE DEVELOPMENT CORP.  LAKE REDSTONE DEVELOPMENT CORP.  LAKE REDSTONE DEVELOPMENT CORP.  LAKE REDSTONE DEVELOPMENT CORP.  LAKE REDSTONE DEVELOPMENT CORP.  LAKE REDSTONE DEVELOPMENT CORP.  LAKE REDSTONE DEVELOPMENT CORP.  LAKE REDSTONE DEVELOPMENT CORP.  LAKE REDSTONE DEVELOPMENT CORP.  LAKE REDSTONE DEVELOPMENT CORP.  LAKE REDSTONE DEVELOPMENT CORP.  LAKE REDSTONE DEVELOPMENT CORP.  LAKE REDSTONE DEVELOPMENT CORP.  LAKE REDSTONE DEVELOPMENT CORP.  LAKE REDSTONE DEVELOPMENT CORP.  LAKE REDSTONE DEVELOPMENT CORP.  LAKE REDSTONE DEVELOPMENT CORP.  LAKE REDSTONE DEVELOPMENT CORP.  Richard Koch, etux  W.Deed Jan. 22 9:50 AM 265 Jan. 22 9:50 AM 265 Lot 62 & 63, Eagle Add. to Lake Redstone Sub. 265 Lot 36, Falcon Add. to Lake Redstone Sub. 265 Lot 36, Falcon Add. to Lake Redstone Sub. 265 Lot 36, Falcon Add. to Lake Redstone Sub. 265 Lot 36, Falcon Add. to Lake Redstone Sub. 275 LOT 363755 1969 31,8  Lot 65, Catbird Add, Lake Redstone Sub., etc. 34,8 34,8 34,8 34,8 34,8 34,8 34,8 34,8		LAKE REDSTONE DEVELO	PMENT CORP.		Walter W. Schielke, etux	W.Deed	Dec.	19	9:30	M.	721	Lot 29, Tanager Add. to Lake Redstone Sub.
LAKE REDSTONE DEVELOPMENT CORP.  LAKE REDSTONE DEVELOPMENT CORP.  Albert E. Sampson, etux  Albert E. Sampson, etux  Albert E. Sampson, etux  Albert E. Sampson, etux  Albert E. Sampson, etux  Albert E. Sampson, etux  Albert E. Sampson, etux  Albert E. Sampson, etux  Albert E. Sampson, etux  Albert E. Sampson, etux  Albert E. Sampson, etux  Albert E. Sampson, etux  Albert E. Sampson, etux  Albert E. Sampson, etux  Albert E. Sampson, etux  Albert E. Sampson, etux  Albert E. Sampson, etux  Albert E. Sampson, etux  Albert E. Sampson, etux  Albert E. Sampson, etux  Albert E. Sampson, etux  Albert E. Sampson, etux  Albert E. Sampson, etux  Albert E. Sampson, etux  Albert E. Sampson, etux  Albert E. Sampson, etux  Albert E. Sampson, etux  Albert E. Sampson, etux  Albert E. Sampson, etux  Albert E. Sampson, etux  Albert E. Sampson, etux  Albert E. Sampson, etux  Albert E. Sampson, etux  Albert E. Sampson, etux  Albert E. Sampson, etux  Albert E. Sampson, etux  Albert E. Sampson, etux  Albert E. Sampson, etux  Albert E. Sampson, etux  Albert E. Sampson, etux  Albert E. Sampson, etux  Albert E. Sampson, etux  Albert E. Sampson, etux  Albert E. Sampson, etux  Albert E. Sampson, etux  Albert E. Sampson, etux  Albert E. Sampson, etux  Albert E. Sampson, etux  Albert E. Sampson, etux  Albert E. Sampson, etux  Albert E. Sampson, etux  Albert E. Sampson, etux  Albert E. Sampson, etux  Albert E. Sampson, etux  Albert E. Sampson, etux  Albert E. Sampson, etux  Albert E. Sampson, etux  Albert E. Sampson, etux  Albert E. Sampson, etux  Albert E. Sampson, etux  Albert E. Sampson, etux  Albert E. Sampson, etux  Albert E. Sampson, etux  Albert E. Sampson, etux  Albert E. Sampson, etux  Albert E. Sampson, etux  Albert E. Sampson, etux  Albert E. Sampson, etux  Albert E. Sampson, etux  Albert E. Sampson, etux  Albert E. Sampson, etux  Albert E. Sampson, etux  Albert E. Sampson, etux  Albert E. Sampson, etux  Albert E. Sampson, etux  Albert E. Sampson, etux  Albert E. Sampson, etux  Albert E. Sampson, etux  Albert E. Sampson, etux  Alber	1	LAKE REDSTONE DEVELO	PMENT CORP.	Aggrega of the State College of the state	Herbert J. Aigner, etux	.W.Deed	Dec.	19	11:15	М	723	Lot 65, Catbird Add. to Lake Redstone Sub., etc.
LAKE REDSTONE DEVELOPMENT CORP.  LAKE REDSTONE DEVELOPMENT CORP.  LAKE REDSTONE DEVELOPMENT CORP.  LAKE REDSTONE DEVELOPMENT CORP.  LAKE REDSTONE DEVELOPMENT CORP.  LAKE REDSTONE DEVELOPMENT CORP.  LAKE REDSTONE DEVELOPMENT CORP.  LAKE REDSTONE DEVELOPMENT CORP.  LAKE REDSTONE DEVELOPMENT CORP.  LAKE REDSTONE DEVELOPMENT CORP.  LAKE REDSTONE DEVELOPMENT CORP.  LAKE REDSTONE DEVELOPMENT CORP.  LAKE REDSTONE DEVELOPMENT CORP.  LAKE REDSTONE DEVELOPMENT CORP.  LAKE REDSTONE DEVELOPMENT CORP.  LAKE REDSTONE DEVELOPMENT CORP.  LAKE REDSTONE DEVELOPMENT CORP.  LAKE REDSTONE DEVELOPMENT CORP.  LAKE REDSTONE DEVELOPMENT CORP.  Richard Koch, etux  W.Deed  Jan. 22  9:50 AM  261  Lot 63, Catbird Add. to Lake Redstone Sub., etc.  363691  Jan. 22  9:50 AM  265  Lots 62 & 63, Eagle Add. to Lake Redstone Sub., etc.  363692  Jan. 22  9:50 AM  265  Lots 62 & 63, Eagle Add. to Lake Redstone Sub., etc.  363691  Jan. 22  9:50 AM  265  Lots 62 & 63, Eagle Add. to Lake Redstone Sub., etc.  363691  Jan. 22  9:50 AM  265  Lots 62 & 63, Eagle Add. to Lake Redstone Sub., etc.  363691  Jan. 22  9:50 AM  265  Lots 62 & 63, Eagle Add. to Lake Redstone Sub., etc.  363691  Jan. 22  9:50 AM  265  Lots 62 & 63, Eagle Add. to Lake Redstone Sub., etc.  363691  Jan. 22  9:50 AM  265  Lots 62 & 63, Eagle Add. to Lake Redstone Sub., etc.  363691  Jan. 22  9:50 AM  318  Lot 26 Lot 36, Falcon Add. to Lake Redstone Sub., etc.  363755  Lots 62 & 63, Eagle Add. to Lake Redstone Sub., etc.  363691  Jan. 22  9:50 AM  265  Lot 36, Falcon Add. to Lake Redstone Sub.  Yolume 250 of Mortgages on Page 17.  363755  Jan. 29  9:50 AM  27  28  Lot 46  Lot 69, Eagle Add. to Lake Redstone Sub., etc.  363692  Lot 36, Falcon Add. to Lake Redstone Sub.  38  29:50 AM  29:50 AM  265  Lot 66  Lot 67  Lot 67  Lot 67  Lot 69, Eagle Add. to Lake Redstone Sub.  28  Lot 68  Lot 18  Lot 18  Lot 18  Lot 18  Lot 18  Lot 18  Lot 18  Lot 18  Lot 18  Lot 18  Lot 18  Lot 18  Lot 18  Lot 18  Lot 18  Lot 18  Lot 18  Lot 18  Lot 18  Lot 18  Lot 18  Lot 18  Lot 18  Lot 18  Lot 18  Lot 18		LAKE REDSTONE DEVELO	PMENT CORP.	and the state of the state of the state of the state of the state of the state of the state of the state of the state of the state of the state of the state of the state of the state of the state of the state of the state of the state of the state of the state of the state of the state of the state of the state of the state of the state of the state of the state of the state of the state of the state of the state of the state of the state of the state of the state of the state of the state of the state of the state of the state of the state of the state of the state of the state of the state of the state of the state of the state of the state of the state of the state of the state of the state of the state of the state of the state of the state of the state of the state of the state of the state of the state of the state of the state of the state of the state of the state of the state of the state of the state of the state of the state of the state of the state of the state of the state of the state of the state of the state of the state of the state of the state of the state of the state of the state of the state of the state of the state of the state of the state of the state of the state of the state of the state of the state of the state of the state of the state of the state of the state of the state of the state of the state of the state of the state of the state of the state of the state of the state of the state of the state of the state of the state of the state of the state of the state of the state of the state of the state of the state of the state of the state of the state of the state of the state of the state of the state of the state of the state of the state of the state of the state of the state of the state of the state of the state of the state of the state of the state of the state of the state of the state of the state of the state of the state of the state of the state of the state of the state of the state of the state of the state of the state of the state of the state of the state of t	Norman G. Dietz	363687 ₩.Deed	Jan.	22	9:50	AM		Lot 27, Kingfisher Add, Lake Redstone Sub., etc
LAKE REDSTONE DEVELOPMENT CORP.  LAKE REDSTONE DEVELOPMENT CORP.  LAKE REDSTONE DEVELOPMENT CORP.  LAKE REDSTONE DEVELOPMENT CORP.  LAKE REDSTONE DEVELOPMENT CORP.  LAKE REDSTONE DEVELOPMENT CORP.  LAKE REDSTONE DEVELOPMENT CORP.  LAKE REDSTONE DEVELOPMENT CORP.  LAKE REDSTONE DEVELOPMENT CORP.  LAKE REDSTONE DEVELOPMENT CORP.  LAKE REDSTONE DEVELOPMENT CORP.  LAKE REDSTONE DEVELOPMENT CORP.  LAKE REDSTONE DEVELOPMENT CORP.  LAKE REDSTONE DEVELOPMENT CORP.  LAKE REDSTONE DEVELOPMENT CORP.  LAKE REDSTONE DEVELOPMENT CORP.  Richard Koch, etux  W.Deed Jan. 22 9:50 AM 265  Jan. 22 9:50 AM 265  Jan. 22 9:50 AM 266  Lot 36, Falcon Add. to Lake Redstone Sub., etc  363692  Jan. 22 9:50 AM 266  Lot 36, Falcon Add. to Lake Redstone Sub., etc  363694  Jan. 22 9:50 AM 266  Lot 36, Falcon Add. to Lake Redstone Sub.  Volume 250 of Mortgages on Page 17.  363755  Jan. 22 9:50 AM 337  Lot 26 Chickadee Add to Lake Redstone Sub.  363756  Jan. 22 9:50 AM 337  Lot 26 Chickadee Add to Lake Redstone Sub.		A SECURITY OF THE PROPERTY OF THE PROPERTY OF THE PROPERTY OF THE PROPERTY OF THE PROPERTY OF THE PROPERTY OF THE PROPERTY OF THE PROPERTY OF THE PROPERTY OF THE PROPERTY OF THE PROPERTY OF THE PROPERTY OF THE PROPERTY OF THE PROPERTY OF THE PROPERTY OF THE PROPERTY OF THE PROPERTY OF THE PROPERTY OF THE PROPERTY OF THE PROPERTY OF THE PROPERTY OF THE PROPERTY OF THE PROPERTY OF THE PROPERTY OF THE PROPERTY OF THE PROPERTY OF THE PROPERTY OF THE PROPERTY OF THE PROPERTY OF THE PROPERTY OF THE PROPERTY OF THE PROPERTY OF THE PROPERTY OF THE PROPERTY OF THE PROPERTY OF THE PROPERTY OF THE PROPERTY OF THE PROPERTY OF THE PROPERTY OF THE PROPERTY OF THE PROPERTY OF THE PROPERTY OF THE PROPERTY OF THE PROPERTY OF THE PROPERTY OF THE PROPERTY OF THE PROPERTY OF THE PROPERTY OF THE PROPERTY OF THE PROPERTY OF THE PROPERTY OF THE PROPERTY OF THE PROPERTY OF THE PROPERTY OF THE PROPERTY OF THE PROPERTY OF THE PROPERTY OF THE PROPERTY OF THE PROPERTY OF THE PROPERTY OF THE PROPERTY OF THE PROPERTY OF THE PROPERTY OF THE PROPERTY OF THE PROPERTY OF THE PROPERTY OF THE PROPERTY OF THE PROPERTY OF THE PROPERTY OF THE PROPERTY OF THE PROPERTY OF THE PROPERTY OF THE PROPERTY OF THE PROPERTY OF THE PROPERTY OF THE PROPERTY OF THE PROPERTY OF THE PROPERTY OF THE PROPERTY OF THE PROPERTY OF THE PROPERTY OF THE PROPERTY OF THE PROPERTY OF THE PROPERTY OF THE PROPERTY OF THE PROPERTY OF THE PROPERTY OF THE PROPERTY OF THE PROPERTY OF THE PROPERTY OF THE PROPERTY OF THE PROPERTY OF THE PROPERTY OF THE PROPERTY OF THE PROPERTY OF THE PROPERTY OF THE PROPERTY OF THE PROPERTY OF THE PROPERTY OF THE PROPERTY OF THE PROPERTY OF THE PROPERTY OF THE PROPERTY OF THE PROPERTY OF THE PROPERTY OF THE PROPERTY OF THE PROPERTY OF THE PROPERTY OF THE PROPERTY OF THE PROPERTY OF THE PROPERTY OF THE PROPERTY OF THE PROPERTY OF THE PROPERTY OF THE PROPERTY OF THE PROPERTY OF THE PROPERTY OF THE PROPERTY OF THE PROPERTY OF THE PROPERTY OF THE PROPERTY OF THE PROPERTY OF THE PROPERTY OF THE PROPERTY OF THE PROPERTY OF THE PROPERTY OF THE PROPERTY OF			and the second of the surface and and the second of the surface and the second of the second of the second of the second of the second of the second of the second of the second of the second of the second of the second of the second of the second of the second of the second of the second of the second of the second of the second of the second of the second of the second of the second of the second of the second of the second of the second of the second of the second of the second of the second of the second of the second of the second of the second of the second of the second of the second of the second of the second of the second of the second of the second of the second of the second of the second of the second of the second of the second of the second of the second of the second of the second of the second of the second of the second of the second of the second of the second of the second of the second of the second of the second of the second of the second of the second of the second of the second of the second of the second of the second of the second of the second of the second of the second of the second of the second of the second of the second of the second of the second of the second of the second of the second of the second of the second of the second of the second of the second of the second of the second of the second of the second of the second of the second of the second of the second of the second of the second of the second of the second of the second of the second of the second of the second of the second of the second of the second of the second of the second of the second of the second of the second of the second of the second of the second of the second of the second of the second of the second of the second of the second of the second of the second of the second of the second of the second of the second of the second of the second of the second of the second of the second of the second of the second of the second of the second of the second of the second of the second of the second of the	<b>10</b>	Jan.	22	2:50	AM -	261	Lot 63, Catbird Add. to Lake Redstone Sub., etc
LAKE REDSTONE DEVELOPMENT CORP.  LAKE REDSTONE DEVELOPMENT CORP.  LAKE REDSTONE DEVELOPMENT CORP.  LAKE REDSTONE DEVELOPMENT CORP.  LAKE REDSTONE DEVELOPMENT CORP.  LAKE REDSTONE DEVELOPMENT CORP.  LAKE REDSTONE DEVELOPMENT CORP.  LAKE REDSTONE DEVELOPMENT CORP.  LAKE REDSTONE DEVELOPMENT CORP.  LAKE REDSTONE DEVELOPMENT CORP.  LAKE REDSTONE DEVELOPMENT CORP.  LAKE REDSTONE DEVELOPMENT CORP.  LAKE REDSTONE DEVELOPMENT CORP.  Richard Koch, etux  Jane 8 Soukup  W.Deed  Jan. 22 9:50 AM 265  Jan. 22 9:50 AM 266  Lot 36, Falcon Add. to Lake Redstone Sub., etc.  363691  Jan. 22 9:50 AM 266  Lot 36, Falcon Add. to Lake Redstone Sub.  Northern Trust Company  Northern Trust Company  Asserting  Northern Trust Company  Northern Trust Company  Northern Trust Company  Northern Trust Company  Northern Trust Company  Northern Trust Company  Northern Trust Company  Northern Trust Company  Northern Trust Company  Northern Trust Company  Northern Trust Company  Northern Trust Company  Northern Trust Company  Northern Trust Company  Northern Trust Company  Northern Trust Company  Northern Trust Company  Northern Trust Company  Northern Trust Company  Northern Trust Company  Northern Trust Company  Northern Trust Company  Northern Trust Company  Northern Trust Company  Northern Trust Company  Northern Trust Company  Northern Trust Company  Northern Trust Company  Northern Trust Company  Northern Trust Company  Northern Trust Company  Northern Trust Company  Northern Trust Company  Northern Trust Company  Northern Trust Company  Northern Trust Company  Northern Trust Company  Northern Trust Company  Northern Trust Company  Northern Trust Company  Northern Trust Company  Northern Trust Company  Northern Trust Company  Northern Trust Company  Northern Trust Company  Northern Trust Company  Northern Trust Company  Northern Trust Company  Northern Trust Company  Northern Trust Company  Northern Trust Company  Northern Trust Company  Northern Trust Company  Northern Trust Company  Northern Trust Company  Northern Trust Company  Northern	. •• · · · · · · · · · · · · · · · · · ·	LAKE REDSTONE DEVELO	PMENT CORP.		Albert E. Sampson, etux	W.Deed	Jan.	1	9:50	MA		Lot 18, Pheasant Add. to Lake Redstone Sub. etc
IAKE REDSTONE DEVELOPMENT CORP.  LAKE REDSTONE DEVELOPMENT CORP.  LAKE REDSTONE DEVELOPMENT CORP.  LAKE REDSTONE DEVELOPMENT CORP.  Richard R. Greenwood, etal w. Deed Jan. 22 9:50 AM 265 Lot 36, Falcon Add. to Lake Redstone Sub., etc. 363692 Jan. 22 9:50 AM 266 Lot 36, Falcon Add. to Lake Redstone Sub., etc. 363694 Jan. 22 9:50 AM 20 Volume 250 of Mortgages on Page 17.  LAKE REDSTONE DEVELOPMENT CORP.  Richard R. Greenwood, etal w. Deed Jan. 22 9:50 AM 266 Lot 36, Falcon Add. to Lake Redstone Sub., etc. 363694 Jan. 22 9:50 AM 20 Volume 250 of Mortgages on Page 17.  Richard R. Greenwood, etal w. Deed Jan. 22 9:50 AM 266 Lot 36, Falcon Add. to Lake Redstone Sub., etc. 363755 Jan. 22 9:50 AM 337 Lot 26 Chickadee Add to Lake Redstone Sub. 348  Richard Koch, etux w. Deed Jan. 29 9:50 AM 337 Lot 26 Chickadee Add to Lake Redstone Sub. 348  Richard R. Greenwood, etal w. Deed Jan. 22 9:50 AM 266 Lot 36, Falcon Add. to Lake Redstone Sub. 348  Lot 26 Chickadee Add to Lake Redstone Sub. 348  Richard Koch, etux 363692 Jan. 29 9:50 AM 337 Lot 26 Chickadee Add to Lake Redstone Sub. 348		LAKE REDSTONE DEVELO	PMENT CORP.		James B. Soukup		Jan.	22	9:50	AM		Lot 69, Eagle Add. to Lake Redstone Sub., etc
LAKE REDSTONE DEVELOPMENT CORP.  LAKE REDSTONE DEVELOPMENT CORP.  LAKE REDSTONE DEVELOPMENT CORP.  LAKE REDSTONE DEVELOPMENT CORP.  LAKE REDSTONE DEVELOPMENT CORP.  Richard Koch, etux  W.Deed Jan. 22 9:50 AM 266 Lot 36, Falcon Add. to Lake Redstone Sub.  Asgmt. Mtg. Jan. 22 9:50 AM 20 Volume 250 of Mortgages on Page 17.  W.Deed Jan. 22 9:50 AM 363755 Lot 26 Chickadee Add to Lake Redstone Sub.  W.Deed Jan. 22 9:50 AM 337 Lot 26 Chickadee Add to Lake Redstone Sub.  363755 1969 9:50 AM 337 Lot 26 Chickadee Add to Lake Redstone Sub.  363756 1969 348				·		W.Deed	Jan. 1969	i i		ii	348	Lots 62 & 63, Eagle Add. to Lake Redstone Sub., e
IAKE REDSTONE DEVELOPMENT CORP.  Northern Trust Company Asgmt. Mtg. Jan. 22 9:50 AM 20 Volume 250 of Mortgages on Page 17.  363755 1969 IAKE REDSTONE DEVELOPMENT CORP.  Richard Koch, etux 363756 1969 9:50 AM 337 Lot 26 Chickadee Add to Lake Redstone Sub.  363756 1969 348		• • •			Phillip Jr Martini	W.Deed			9:50	AM		Lot 36, Falcon Add. to Lake Redstone Sub., etc
IAKE REDSTONE DEVELOPMENT CORP.  Richard Koch, etux  W.Deed Jan. 29 9:50 AM 337 Lot 26 Chickadee Add to Lake Redstone Sub.  363756 1969 348	·	LAKE REDSTONE DEVELO	PMENT CORP.		Northern Trust Company	Asgmt. Mtg.			9:50	AM		II
		LAKE REDSTONE DEVELO	PMENT CORP.		Richard Koch, etux	·W.Deed	Jan.	29	9:50	AM		Lot 26 Chickadee Add to Lake Redstone Sub.
		LAKE REDSTONE DEVELO	PMENT CORP.		Vincent Drzewiecki, etux	- W.Deed	Jan.	29	9:50	AM		Lot 30 Eagle Add to Lake Redstone Sub.
LAKE REDSTONE DEVELOPMENT CORP.   Gerald T. Andreoli, etux   W.Deed   Jan. 29   9:50 AM   339   Lot 13 Falcon Add to Lake Redstone Sub. etc.	,	LAKE REDSTONE DEVELO	PMENT CORP.		Gerald T. Andreoli, etux	∵W.Deed.	Jan.	29	9:50	MA	. 339	Lot 13 Falcon Add to Lake Redstone Sub. etc.
LAKE REDSTONE DEVELOPMENT CORP.  Eugene Sevin, etux    363758		LAKE REDSTONE DEVELO	PMENT CORP.		Eugene Sevin, etux	W.Deed	Jan.	29	9:50	AM .	340	Lot 52 Falcon Add to Lake Redstone Sub. etc.
Gerald T. Andreoli, etux   W.Deed   Jan. 29 9:50 AM   341   Lot 48 Mockingbird Add to Lake dedstone Sub. etc		LAKE REDSTONE DEVELO	PMENT CORP.		Gerald T. Andreoli, etux.	W.Deed	Jan.	29	9:50	AM	341	Lot 48 Mockingbird Add to Lake Redstone Sub. etc.
David B. Knutzen, etux   W.Deed   Jan. 29 9:50 AM 343   Lots 1 & 2 Oriole Add to Lake Redstone Sub.		.LAKE REDSTONE DEVELO	PMENT CORP.	. , ,	David B. Knutzen, etux	W.Deed	Jan.		9:50	AM		Lots 1 & 2 Oriole Add to Lake Redstone Sub.  Town of LaVal
LAKE REDSTONE DEVELOPMENT CORP.  Robert E. Trotter, etux  W.Deed Jan. 29 9:50 AM 3hh Parcel #202 Certified located NW 2h-13-3/		LAKE REDSTONE DEVELO	PMENT CORP.		Robert E. Trotter, etux	W.Deed	Jan.		9:50	м	344	Parcel #202 Certified located SW NW 21-13-3/
LAKE REDSTONE DEVELOPMENT CORP.   Carter H. Hoffman   W.Deed   Feb. 4 9:05 AM 399   Pt:SELNW4 NE4 SWASec. 12, T13N R3E, Town of Lav.		LAKE REDSTONE DEVELO	FMENT CORP		Carter H. Hoffman	W.Deed	Feb.		9:05	AM	399	Pt:SENW4 NE4 SwaSec. 12, T13N R3E, Town of LaValle Lot 16 Penguin Add to Lake Redstone Sub.
LAKE REDSTONE DEVELOPMENT CORP.  The Northern Trust Company Assign. Mtg. Feb. 4 9:05 AM 86 Volume 250 of Mortgages on page 84.  363814 1969 250 Lot 16 Penguin Add to Lake Medstone Sub.  363838 1969 348		LAKE REDSTONE DEVELO	PMENT CORP.		The Northern Trust Company	Assign. Ttg	Feb.	1 1	9:05	AM		Volume 250 of Mortgages on page 84.
		LAKE REDSTONE DEVELO	PMENT_CORP		Muriel L. Rizzo	W.Deed	Feb.		10:00	AM		Lot 38 Kingfisher Add to Lake Redstone Sub. Etc.
LAKE REDSTONE DEVELOPMENT CORP. Ernest A. Rodrigue, etux W.Deed Feb. 5 10:00AM 425 Lot 51 Kingfisher Add to Lake Redstone Sub.		_LAKE_REDSTONE_DEVELO	PMENT_CORP.		Ernest A. Rodrigue, etux_	W.Deed	Feb.	5	_10:0¢	AM	425 348	Lot 51 Kingfisher Add to Lake Redstone Sub.
		LAKE REDSTONE DEVELO	PMENT CORP.		Herbert H. Brooks, etux	W.Deed	Feb.		10:00	AM		Lot 18 Meadowlark Add to Lake Redstone Sub. etc.
LAKE REDSTONE DEVELOPMENT CORP. Richard I. Jensen, etux W. Deed Feb. 5 10:00AM 428 Lot 29 Mourning Dove Add to Lake Redstone Sub. e		İ		difference on the discrete will be the relative black and difference in the discrete section of the discrete section of the discrete section of the discrete section of the discrete section of the discrete section of the discrete section of the discrete section of the discrete section of the discrete section of the discrete section of the discrete section of the discrete section of the discrete section of the discrete section of the discrete section of the discrete section of the discrete section of the discrete section of the discrete section of the discrete section of the discrete section of the discrete section of the discrete section of the discrete section of the discrete section of the discrete section of the discrete section of the discrete section of the discrete section of the discrete section of the discrete section of the discrete section of the discrete section of the discrete section of the discrete section of the discrete section of the discrete section of the discrete section of the discrete section of the discrete section of the discrete section of the discrete section of the discrete section of the discrete section of the discrete section of the discrete section of the discrete section of the discrete section of the discrete section of the discrete section of the discrete section of the discrete section of the discrete section of the discrete section of the discrete section of the discrete section of the discrete section of the discrete section of the discrete section of the discrete section of the discrete section of the discrete section of the discrete section of the discrete section of the discrete section of the discrete section of the discrete section of the discrete section of the discrete section of the discrete section of the discrete section of the discrete section of the discrete section of the discrete section of the discrete section of the discrete section of the discrete section of the discrete section of the discrete section of the discrete section of the discrete section of the di				_5.			_428_	Lot 29 Mourning Dove Add to Lake Redstone Sub. etc.
1		LAKE REDSTONE DEVELO	PMENT CORP.	Antique à frience au début de la compansation de la compansation de la compansation de la compansation de la compansation de la compansation de la compansation de la compansation de la compansation de la compansation de la compansation de la compansation de la compansation de la compansation de la compansation de la compansation de la compansation de la compansation de la compansation de la compansation de la compansation de la compansation de la compansation de la compansation de la compansation de la compansation de la compansation de la compansation de la compansation de la compansation de la compansation de la compansation de la compansation de la compansation de la compansation de la compansation de la compansation de la compansation de la compansation de la compansation de la compansation de la compansation de la compansation de la compansation de la compansation de la compansation de la compansation de la compansation de la compansation de la compansation de la compansation de la compansation de la compansation de la compansation de la compansation de la compansation de la compansation de la compansation de la compansation de la compansation de la compansation de la compansation de la compansation de la compansation de la compansation de la compansation de la compansation de la compansation de la compansation de la compansation de la compansation de la compansation de la compansation de la compansation de la compansation de la compansation de la compansation de la compansation de la compansation de la compansation de la compansation de la compansation de la compansation de la compansation de la compansation de la compansation de la compansation de la compansation de la compansation de la compansation de la compansation de la compansation de la compansation de la compansation de la compansation de la compansation de la compansation de la compansation de la compansation de la compansation de la compansation de la compansation de la compansation de la compansation de la compansation de la compansation de la	James J. Cotter, etux	W.Deed	-Feb	5	10:00	AM T	_43ŏ_	Lot 10 Pheasant Add to Lake Redstone Sub. etc.

GENERAL INDEX-GRANTOR 160-R TO LOCATE NAME BY REFERENCE TO KEYTABLE IN FRONT OF THIS SECTION GRANTOR BOOK NO. OF INSTRUMENT DESCRIPTION OF LANDS GRANTEE KIND OF INSTRUMEN GIVEN NAMES A TO K 2. PAGE 348 363843 1969 LAKE REDSTONE DEVELOPMENT. CORP. 10:00 AM 431 Lot 5 Tanager Add to Lake Redstone Sub. etc. Harry L. Edens, Jr. etux W. Deed. 363844 1969 348 433 5 10:00 Lots 56 & 57 Wren Add to Lake Redstone Sub. etc. AM LAKE REDSTONE DEVELOPMENT. CORP. W.Deed Feb. Lawrence E. Thon parcel of lard (218) certified) located in SW4\_ 363845 1969 435 348 492 NW Sec. 24 & the SE NE Sec. 23. TI3N R3E Town of LaValle. etc. LAKE REDSTONE DEVELOPMENT CORP. W.Deed. 10:00 AM Beatrice J. Spooner Feb. 1969 363921 W.Deed 13 3:05 LAKE REDSTONE DEVELOPMENT CORP. Kenneth Hartje, etux Feb. Lots 1 & 2, Goldfinch Add. to Lake Redstone Sub. 1969 363922 493 Kenneth Hartje, etux W.Deed 13 | 3:05 | PM Lot 5, Goldfinch Add. to Lake Redstone Sub. LAKE REDSTONE DEVELOPMENT CORP. Feb. 363955 1969 517 Lot 2 Canary Add to Lake Redstone Sub. 17 LAKE REDSTONE DEVELOPMENT CORP. Madden Associates, Inc. W.Deed .9:30 AM Feb. 363994 348 12969 8:00 AM 546 Lot 18 Woodpecker. Add to Lake Redstone Sub. etc. Edward A. Dudek, etux . 20 W.Deed AKE REDSTONE DEVELOPMENT CORP. Feb. 348 .363995 12969 Glen C. White, etux 20 .8:00 AM 548 Lots 5,6, & 7 Bunting Add to Lake Redstone Sub.et LAKE REDSTONE DEVELOPMENT CORP. W.Deed. eb. 348 363996 1969 Lot 54 Cardinal Add to Lake Redstone Sub. etc. W.Deed 550 LAKE REDSTONE DEVELOPMENT CORP. Kenneth H. Hoover, etux. Feb. 20 8:00 348 363997 1969 W.Deed Lots 29.30. & 31 Falcon Add to Lake Redstone Sub.e LAKE REDSTONE DEVELOPMENT CORP James D. Reid. etux 348 363998 1969 552 348 LAKE REDSTONE DEVELOPMENT CORP. Lot 22 Goldfinch Add to Lake Redstone Sub. etc. Robert S. Ferry, etux W.Deed 20 8:00 AM Febullet.363999 1969 Thomas . Wallner, etux Lot 21 Heron Add to Lake Redstone Sub. etc LAKE REDSTONE DEVELOPMENT CORP W.Deed 20. .8:00 AM 554  ${\mathbb F}{
m eb}$  . 348 364000 1969 556 LAKE REDSTONE DEVELOPMENT CORP. 20. 8:00 AM: Lot 5 Hummingbird Add to Lake Redstone Sub. W.Deed George P. Jordan, etux. Feb. 348 364001 1969 557 LAKE . REDSTONE DEVELOPMENT CORP. Lots 17,18 & 19 Magpie Add to Take Redstone Sub.et W.Deed 20 8:00 AM Veronica P. Jurcazak 🗀 Teb. 348 364002 1969 558 LAKE REDSTONE DEVELOPMENT CORP Richard A. Spahn, etux. Lot 3 Mockingbird Add to Lake Redstone Sub. etc. W. Deed Feb 348 364003 1969 Lot 3 Whippoorwill Add to Lake Redstone Sub. etc. LAKE REDSTONE DEVELOPMENT CORP. 560 Robert K. Nelson, etux. 20 8:00 AM V.Deed. Feb. 348 364004 1969 Lot 1 Cert.Survey Number 46. LAKE.REDSTONE DEVELOPMENT CORP. Nordahl H.Lerum, etux . ™.Deed · 20 8:00 AM 561 Feb. 348 364152 1969 Pt/ Wia Mia Sec. 7 Tl3N RLE Sauk County. LAKE REDSTONE DEVELOPMENT CORP. Sauk County " wy Convey. 5 9:50 AM 364248 L.Cont. | 13 |10:50 AM| LAKE REDSTONE DEVELOPMENT CORP. Gerald Bellart, etux Mar. 73A Lot 13, Kingfisher Add., to Lake Redstone Sub. 1969 349 175 364345 Edward J. Golden, etux LAKE REDSTONE DEVELOPMENT CORP. W.Deed 21 8:45 AM Mar. Lot 25, Kingfisher Add. to Lake Redstone Sub., etc 364663 1969 LAKE REDSTONE DEVELOPMENT CORP. Leonard P. Schaefer, etux W.Deed 16 8:45 AM Lot 21, Bunting Add to Lake Redstone Sub., etc. Apr. 364664 1969 486 8:45 AM LAKE REDSTONE DEVELOPMENT CORP. Clydia A. Stephens 16 Lot 76, Cardinal Add. to Lake Redstone Sub., etc. Apr. W.Deed 364815 1969 Lot 8 Hummingbird Add to Lake Redstone Sub. etc. 9:55 AM LAKE REDSTONE DEVELOPMENT CORP. Helen Sfickas W.Deed Apr. 1969 24 364950 Samuel G. Goldman, etux LAKE REDSTONE DEVELOPMENT CORP. 8:30 AM 2 L.Cont. Lot 55, Falcon Add. to Lake Redstone Sub., etc.. 1969 364951 717 Lot 56, Falcon Add. to Lake Redstone Sub., etc. Samuel G. Goldman, etux L.Cont. May 2 **3:**30 ΛM LAKE REDSTONE DEVELOPMENT CORP. 365076 350 1969 LAKE REDSTONE DEVELOPMENT CORP. Richard A. Lewis, etux. 12 8:00. AM 81 Land Cont. May. Lot 25 in Robin Add to Lake Redstone Sub. etc. 365077 1969 350 Land Cont. 8:00 AM Richard A. Lewis, etux: 12. LAKE REDSTONE DEVELOPMENT CORP. May . 84 Lot 17 Robin Add to Lake Redstone Sub. etc. 1969 365078... 350 Lot 15 Mourning Dove Add to Lake Redstone Sub., et Lots 18, 19, 20, 21, Wren Addition to Lake Redstone Subdivision., etc..... Land Cont. 365208 W. Deed May 1969 8 00 AM Richard A. Lewis, etux: 12 LAKE REDSTONE DEVELOPMENT CORP. Bert Y. Vaillancourt, etux MA 01:8 LAKE REDSTONE DEVELOPMENT CORP. May 19 251 504 Volume 251 of Mortgages on Page 500. Lots 18,19,20,21,41,42, Wren Add-Lake Redstone 365210 8:10 AM Northern Trust Company LAKE REDSTONE DEVELOPMENT CORP. May 19 sgmt.Mtg. 350 365335 1969 Part NW4 SE4 Sec. 2, Tl3N, R3E; Lots 37, 38, Bunting Add. to La LAKE REDSTONE DEVELOPMENT CORP. 1:35 PM Herman Radtke, etux 26 317 W.Deed May Asgmt. Mtg. May LAKE REDSTONE DEVELOPMENT CORP. 26 4:20 PM Northern Trust Company. 610 Volume 246 of Mortgages on Page 602. Lot 29, Catbird Add. to Lake Redstone Sub. Volume 246 of Mortgages on Page 487. Lot 32, Mockingbird Add. to Lake Redstone Sub. Volume 247 of Mortgages on Page 628. 365337 1969 251 LAKE REDSTONE DEVELOPMENT CORP. 4:20 PM Northern Trust Company May 26 sgmt. Mtg. 611 365338 Asgmt. Mtg. 1969 26 4:20 PM LAKE REDSTONE DEVELOPMENT CORP. May Northern Trust Company. Lots 7,8,9, Penguin Add to Lake Redstone Sub. 365339 1969 Volume 248 of Mortgages on Page 695. Northern Trust Company 26 LAKE REDSTONE DEVELOPMENT CORP. sgmt. Mtg. 4:20 PM May 1969 251 614 Lot 2. Cert. Survey # 48. 365340 LAKE REDSTONE DEVELOPMENT CORP. Northern Trust Company 4:20 PM 26 Volume 246 of Mortgages on Page 607. sgmt. Mtg. May 350 635 365727 1969 LAKE REDSTONE DEVELOPMENT CORP. Lot 17, Bob-O-Link Add to Lake Redstone Sub., etc. W.Deed June 20 9:00 AM Lloyd L. Yates, etuzk 350 636 1969 365728 LAKE REDSTONE DEVELOPMENT CORP. Raymond P. Parchem 20 9:00 AM Lot 27, Canary Add to Lake Redstone Sub. W.Deed 365748 June 350 658 1969 LAKE REDSTONE DEVELOPMENT CORP. Cicero W. Liebeck, etux Lot 45, Cardinal Add. to Lake Redstone Sub., etc. W.Deed 8:00 AM June 23 350 660 365749 1969 LAKE REDSTONE DEVELOPMENT CORP. Arland G. Sanderson MA 00:8 Lot 33, Eagle Sub., W.Deed June |23 365750 W.Deed 350 661 1969 Richard F. Grott, etux LAKE REDSTONE DEVELOPMENT CORP. Lot 8, Loon Add. to Lake Redstone Sub., etc.. June 23 8:00 AM 365797 1969 350 LAKE REDSTONE DEVELOPMENT CORP. 706 Lot 54 Falcon Add to Lake Redstone Sub. etc. Bruno Yaeger, etux W.Deed June 25 11: 25 AM 365798. 1969 350 Frank J. Zartler, etal. 25 11:25 AM 708 Lot 4 Goldfinch Add to Lake Redstone Sub. LAKE REDSTONE DEVELOPMENT CORP. W.Deed June 365799 350 1969 709 Lot 3 Grouse Add to Lake Redstone Sub. etc. Linda H. Vierck 25 11:25 AM W.Deed June LAKE REDSTONE DEVELOPMENT CORP. 350 365800 1969 25 11:25 AM 711 Lot 143 Mourning Dove Add to Lake Redstone Sub.etc W.Deed LAKE REDSTONE DEVELOPMENT CORP. Roger F. Feilen, etux 1969 351 365984: Patrick R. Carmody LAKE REDSTONE DEVELOPMENT CORP. 11:00 AM 122 Lot 20, Bob-O-Link Add. to Lake Redstone Sub., etc.. W.Deed July

351

Lot 55, Bunting Add. to Lake Redstone Sub., etc.

11:00 AM 124

365985

W.Deed

Birger N. Neilsson, etux

LAKE REDSTONE DEVELOPMENT CORP.

1969

7

July

	FAULTLESS RECORD INDEX	E NAME BY REFEREN	ICE TO RETTABLE IN	FRONT OF THIS SECTION.						H_ C- MILLER CO MILWAUKSE_Y-88757	_
	G	RANTOR		GRANTEE	1. NO. OF INSTRUMENT	DATE O	F RECE		1. BOOK	DESCRIPTION OF LANDS	
· •	SURNAME	GIVEN NAMES A TO K	GIVEN NAMES L TO Z		2. KIND OF INSTRUMENT	монтн п	AY HO	OUR PART	2. PAGE		
	LAKE REDSTONE DEVEI	DAMENT CODD		Edward P. Lichner, Jr.	365986	1969			351		_
	THAM INDICATE DRAFT	DITEM TOOK!		Hawara 1. Hiomory or	W.Deed 365987	1969	ı	L:OO AN	351	Lot 30, Cardinal Add. to Lake Redstone Sub., etc.	
	LAKE REDSTONE DEVEL	DPMENT CORP.		George L. Hines, etal	W.Deed 365988	July   1969	נבן 7	L:00 A	127 351	Lot 11, Raven Add. to Lake Redstone Sub.	
,	LAKE REDSTONE DEVEL	OPMENT CORP.		Robert C. Subers, etux	W.Deed	July	ננ   7	L:00 AM	128	Lot 34, Swallow Add. to Lake Redstone Sub., etc	
•	LAKE REDSTONE DEVEI	OPMENT CORP.		William Addington, Jr. et	366046 w. W.Deed	1969 July 1	0 1:	05 PM	351 177	Lot 77, Cardinal Add. to Lake Redstone Sub., etc.	,
a speciment of the second of the second of the second of the second of the second of the second of the second of the second of the second of the second of the second of the second of the second of the second of the second of the second of the second of the second of the second of the second of the second of the second of the second of the second of the second of the second of the second of the second of the second of the second of the second of the second of the second of the second of the second of the second of the second of the second of the second of the second of the second of the second of the second of the second of the second of the second of the second of the second of the second of the second of the second of the second of the second of the second of the second of the second of the second of the second of the second of the second of the second of the second of the second of the second of the second of the second of the second of the second of the second of the second of the second of the second of the second of the second of the second of the second of the second of the second of the second of the second of the second of the second of the second of the second of the second of the second of the second of the second of the second of the second of the second of the second of the second of the second of the second of the second of the second of the second of the second of the second of the second of the second of the second of the second of the second of the second of the second of the second of the second of the second of the second of the second of the second of the second of the second of the second of the second of the second of the second of the second of the second of the second of the second of the second of the second of the second of the second of the second of the second of the second of the second of the second of the second of the second of the second of the second of the second of the second of the second of the second of the second of the second of the second of the second of the second of t	LAKE REDSTONE DEVEI	DPMENT CORP.		Alfred J. Laube	366047	1969 July 1	0 7,	OS PM	_351 178	Lot 53, Eagle Add. to Lake Redstone Sub., etc.	
					366318	1969			351		
AL CHARLES AND THE STREET OF THE PARTY OF THE PARTY OF THE PARTY OF THE PARTY OF THE PARTY OF THE PARTY OF THE PARTY OF THE PARTY OF THE PARTY OF THE PARTY OF THE PARTY OF THE PARTY OF THE PARTY OF THE PARTY OF THE PARTY OF THE PARTY OF THE PARTY OF THE PARTY OF THE PARTY OF THE PARTY OF THE PARTY OF THE PARTY OF THE PARTY OF THE PARTY OF THE PARTY OF THE PARTY OF THE PARTY OF THE PARTY OF THE PARTY OF THE PARTY OF THE PARTY OF THE PARTY OF THE PARTY OF THE PARTY OF THE PARTY OF THE PARTY OF THE PARTY OF THE PARTY OF THE PARTY OF THE PARTY OF THE PARTY OF THE PARTY OF THE PARTY OF THE PARTY OF THE PARTY OF THE PARTY OF THE PARTY OF THE PARTY OF THE PARTY OF THE PARTY OF THE PARTY OF THE PARTY OF THE PARTY OF THE PARTY OF THE PARTY OF THE PARTY OF THE PARTY OF THE PARTY OF THE PARTY OF THE PARTY OF THE PARTY OF THE PARTY OF THE PARTY OF THE PARTY OF THE PARTY OF THE PARTY OF THE PARTY OF THE PARTY OF THE PARTY OF THE PARTY OF THE PARTY OF THE PARTY OF THE PARTY OF THE PARTY OF THE PARTY OF THE PARTY OF THE PARTY OF THE PARTY OF THE PARTY OF THE PARTY OF THE PARTY OF THE PARTY OF THE PARTY OF THE PARTY OF THE PARTY OF THE PARTY OF THE PARTY OF THE PARTY OF THE PARTY OF THE PARTY OF THE PARTY OF THE PARTY OF THE PARTY OF THE PARTY OF THE PARTY OF THE PARTY OF THE PARTY OF THE PARTY OF THE PARTY OF THE PARTY OF THE PARTY OF THE PARTY OF THE PARTY OF THE PARTY OF THE PARTY OF THE PARTY OF THE PARTY OF THE PARTY OF THE PARTY OF THE PARTY OF THE PARTY OF THE PARTY OF THE PARTY OF THE PARTY OF THE PARTY OF THE PARTY OF THE PARTY OF THE PARTY OF THE PARTY OF THE PARTY OF THE PARTY OF THE PARTY OF THE PARTY OF THE PARTY OF THE PARTY OF THE PARTY OF THE PARTY OF THE PARTY OF THE PARTY OF THE PARTY OF THE PARTY OF THE PARTY OF THE PARTY OF THE PARTY OF THE PARTY OF THE PARTY OF THE PARTY OF THE PARTY OF THE PARTY OF THE PARTY OF THE PARTY OF THE PARTY OF THE PARTY OF THE PARTY OF THE PARTY OF THE PARTY OF THE PARTY OF THE PARTY OF THE PARTY OF THE PARTY OF THE PARTY OF THE PARTY OF THE PARTY OF THE PARTY OF THE PARTY OF TH	LAKE REDSTONE DEVE	OPMENT CORP.		Lawrence C. Thomas, etux	W.Deed 366324	July 2 1969	5   10	MADISC	450. 351	Lot 25, Goldfinch, Add to Lake Redstone Sub.	
work in the case of the case of the case of the case of the case of the case of the case of the case of the case of the case of the case of the case of the case of the case of the case of the case of the case of the case of the case of the case of the case of the case of the case of the case of the case of the case of the case of the case of the case of the case of the case of the case of the case of the case of the case of the case of the case of the case of the case of the case of the case of the case of the case of the case of the case of the case of the case of the case of the case of the case of the case of the case of the case of the case of the case of the case of the case of the case of the case of the case of the case of the case of the case of the case of the case of the case of the case of the case of the case of the case of the case of the case of the case of the case of the case of the case of the case of the case of the case of the case of the case of the case of the case of the case of the case of the case of the case of the case of the case of the case of the case of the case of the case of the case of the case of the case of the case of the case of the case of the case of the case of the case of the case of the case of the case of the case of the case of the case of the case of the case of the case of the case of the case of the case of the case of the case of the case of the case of the case of the case of the case of the case of the case of the case of the case of the case of the case of the case of the case of the case of the case of the case of the case of the case of the case of the case of the case of the case of the case of the case of the case of the case of the case of the case of the case of the case of the case of the case of the case of the case of the case of the case of the case of the case of the case of the case of the case of the case of the case of the case of the case of the case of the case of the case of the case of the case of the case of the case of the case of the case o	LAKE REDSTONE DEVEL	PMENT CORP.		Edward J. Golden, etux	WDeed		8 9	:00 AM		Lot 25 Kingfisher Add to Lake Redstone Sub., etc.	
The second colors of the second colors of the second colors of the second colors of the second colors of the second colors of the second colors of the second colors of the second colors of the second colors of the second colors of the second colors of the second colors of the second colors of the second colors of the second colors of the second colors of the second colors of the second colors of the second colors of the second colors of the second colors of the second colors of the second colors of the second colors of the second colors of the second colors of the second colors of the second colors of the second colors of the second colors of the second colors of the second colors of the second colors of the second colors of the second colors of the second colors of the second colors of the second colors of the second colors of the second colors of the second colors of the second colors of the second colors of the second colors of the second colors of the second colors of the second colors of the second colors of the second colors of the second colors of the second colors of the second colors of the second colors of the second colors of the second colors of the second colors of the second colors of the second colors of the second colors of the second colors of the second colors of the second colors of the second colors of the second colors of the second colors of the second colors of the second colors of the second colors of the second colors of the second colors of the second colors of the second colors of the second colors of the second colors of the second colors of the second colors of the second colors of the second colors of the second colors of the second colors of the second colors of the second colors of the second colors of the second colors of the second colors of the second colors of the second colors of the second colors of the second colors of the second colors of the second colors of the second colors of the second colors of the second colors of the second colors of the second colors of the secon	LAKE REDSTONE DEVELO	PMENT CORP.		Charles G. Lentz	Land Cont.		2910:	:05 AM	187	Lot 11 Orig Sub. Town of La Valle.	
	LAKE REDSTONE DEVEL	PMENT CORP.		Russell H. Kane, etux	366421 W. Deed	Aug 1 1969		• 55 AM	556 556	Lot 6 Lake Redstone Subdivision, etc.	
The state of the state of the state of the state of the state of the state of the state of the state of the state of the state of the state of the state of the state of the state of the state of the state of the state of the state of the state of the state of the state of the state of the state of the state of the state of the state of the state of the state of the state of the state of the state of the state of the state of the state of the state of the state of the state of the state of the state of the state of the state of the state of the state of the state of the state of the state of the state of the state of the state of the state of the state of the state of the state of the state of the state of the state of the state of the state of the state of the state of the state of the state of the state of the state of the state of the state of the state of the state of the state of the state of the state of the state of the state of the state of the state of the state of the state of the state of the state of the state of the state of the state of the state of the state of the state of the state of the state of the state of the state of the state of the state of the state of the state of the state of the state of the state of the state of the state of the state of the state of the state of the state of the state of the state of the state of the state of the state of the state of the state of the state of the state of the state of the state of the state of the state of the state of the state of the state of the state of the state of the state of the state of the state of the state of the state of the state of the state of the state of the state of the state of the state of the state of the state of the state of the state of the state of the state of the state of the state of the state of the state of the state of the state of the state of the state of the state of the state of the state of the state of the state of the state of the state of the state of the state of the state of the state of the state of the s	LAKE REDSTONE DEVEL			Charles G. Lentz	366422 W. Deed	1969 Aug 1		1:55 Al		Lotall Lake Redstone Subdivision, etc.	
					366628	1969		L:05 P	351	Lot 31 Oriole Addition to Lake Redstone, etc.	
Top to contribute the property of parameters of the second contribute to the second contribute to the second contribute to the second contribute to the second contribute to the second contribute to the second contribute to the second contribute to the second contribute to the second contribute to the second contribute to the second contribute to the second contribute to the second contribute to the second contribute to the second contribute to the second contribute to the second contribute to the second contribute to the second contribute to the second contribute to the second contribute to the second contribute to the second contribute to the second contribute to the second contribute to the second contribute to the second contribute to the second contribute to the second contribute to the second contribute to the second contribute to the second contribute to the second contribute to the second contribute to the second contribute to the second contribute to the second contribute to the second contribute to the second contribute to the second contribute to the second contribute to the second contribute to the second contribute to the second contribute to the second contribute to the second contribute to the second contribute to the second contribute to the second contribute to the second contribute to the second contribute to the second contribute to the second contribute to the second contribute to the second contribute to the second contribute to the second contribute to the second contribute to the second contribute to the second contribute to the second contribute to the second contribute to the second contribute to the second contribute to the second contribute to the second contribute to the second contribute to the second contribute to the second contribute to the second contribute to the second contribute to the second contribute to the second contribute to the second contribute to the second contribute to the second contribute to the second contribute to the second contribute to the second contribute t	LAKE REDSTONE DEVEL			Raymond J. Fallico, etux	W.Deed 366690	1969			352	The state of the state of the state of the state of the state of the state of the state of the state of the state of the state of the state of the state of the state of the state of the state of the state of the state of the state of the state of the state of the state of the state of the state of the state of the state of the state of the state of the state of the state of the state of the state of the state of the state of the state of the state of the state of the state of the state of the state of the state of the state of the state of the state of the state of the state of the state of the state of the state of the state of the state of the state of the state of the state of the state of the state of the state of the state of the state of the state of the state of the state of the state of the state of the state of the state of the state of the state of the state of the state of the state of the state of the state of the state of the state of the state of the state of the state of the state of the state of the state of the state of the state of the state of the state of the state of the state of the state of the state of the state of the state of the state of the state of the state of the state of the state of the state of the state of the state of the state of the state of the state of the state of the state of the state of the state of the state of the state of the state of the state of the state of the state of the state of the state of the state of the state of the state of the state of the state of the state of the state of the state of the state of the state of the state of the state of the state of the state of the state of the state of the state of the state of the state of the state of the state of the state of the state of the state of the state of the state of the state of the state of the state of the state of the state of the state of the state of the state of the state of the state of the state of the state of the state of the state of the state of the state of the state of the state of the s	B.ota
The second second second second second second second second second second second second second second second second second second second second second second second second second second second second second second second second second second second second second second second second second second second second second second second second second second second second second second second second second second second second second second second second second second second second second second second second second second second second second second second second second second second second second second second second second second second second second second second second second second second second second second second second second second second second second second second second second second second second second second second second second second second second second second second second second second second second second second second second second second second second second second second second second second second second second second second second second second second second second second second second second second second second second second second second second second second second second second second second second second second second second second second second second second second second second second second second second second second second second second second second second second second second second second second second second second second second second second second second second second second second second second second second second second second second second second second second second second second second second second second second second second second second second second second second second second second second second second second second second second second second second second second second second second second second second second second second second second second second second second second second second second second second second second second second second second second secon	LAKE REDSTONE DEVEL	OPMENT CORP.		Xelpho O. Traxler, etux		1969		50 AM	352	Lot 64 in Eagle Addition to Lake Redstone, Sub., etc	•
THE WATER STATE OF THE PARTY OF THE PARTY OF THE PARTY OF THE PARTY OF THE PARTY OF THE PARTY OF THE PARTY OF THE PARTY OF THE PARTY OF THE PARTY OF THE PARTY OF THE PARTY OF THE PARTY OF THE PARTY OF THE PARTY OF THE PARTY OF THE PARTY OF THE PARTY OF THE PARTY OF THE PARTY OF THE PARTY OF THE PARTY OF THE PARTY OF THE PARTY OF THE PARTY OF THE PARTY OF THE PARTY OF THE PARTY OF THE PARTY OF THE PARTY OF THE PARTY OF THE PARTY OF THE PARTY OF THE PARTY OF THE PARTY OF THE PARTY OF THE PARTY OF THE PARTY OF THE PARTY OF THE PARTY OF THE PARTY OF THE PARTY OF THE PARTY OF THE PARTY OF THE PARTY OF THE PARTY OF THE PARTY OF THE PARTY OF THE PARTY OF THE PARTY OF THE PARTY OF THE PARTY OF THE PARTY OF THE PARTY OF THE PARTY OF THE PARTY OF THE PARTY OF THE PARTY OF THE PARTY OF THE PARTY OF THE PARTY OF THE PARTY OF THE PARTY OF THE PARTY OF THE PARTY OF THE PARTY OF THE PARTY OF THE PARTY OF THE PARTY OF THE PARTY OF THE PARTY OF THE PARTY OF THE PARTY OF THE PARTY OF THE PARTY OF THE PARTY OF THE PARTY OF THE PARTY OF THE PARTY OF THE PARTY OF THE PARTY OF THE PARTY OF THE PARTY OF THE PARTY OF THE PARTY OF THE PARTY OF THE PARTY OF THE PARTY OF THE PARTY OF THE PARTY OF THE PARTY OF THE PARTY OF THE PARTY OF THE PARTY OF THE PARTY OF THE PARTY OF THE PARTY OF THE PARTY OF THE PARTY OF THE PARTY OF THE PARTY OF THE PARTY OF THE PARTY OF THE PARTY OF THE PARTY OF THE PARTY OF THE PARTY OF THE PARTY OF THE PARTY OF THE PARTY OF THE PARTY OF THE PARTY OF THE PARTY OF THE PARTY OF THE PARTY OF THE PARTY OF THE PARTY OF THE PARTY OF THE PARTY OF THE PARTY OF THE PARTY OF THE PARTY OF THE PARTY OF THE PARTY OF THE PARTY OF THE PARTY OF THE PARTY OF THE PARTY OF THE PARTY OF THE PARTY OF THE PARTY OF THE PARTY OF THE PARTY OF THE PARTY OF THE PARTY OF THE PARTY OF THE PARTY OF THE PARTY OF THE PARTY OF THE PARTY OF THE PARTY OF THE PARTY OF THE PARTY OF THE PARTY OF THE PARTY OF THE PARTY OF THE PARTY OF THE PARTY OF THE PARTY OF THE PARTY OF THE PARTY OF THE PARTY OF THE PARTY OF THE PARTY OF THE PARTY OF THE PARTY OF	LAKE REDSTONE DEVE	OPMENT CORP.		Robert C. Witte, etux	W. Deed 366706	Aug. 1969	22 8:	50 AM	18 352	Lot 4 Swallow Addition to Lake Redstone, Sub., etc	. 100 100 100 1
	LAKE REDSTONE DEVELO	PMENT CORP.		James E. Linklater, etux	W.Deed	Aug. 2	5_10	MADO	22	Lot 94, Goldfinch Add to Lake Redstone Sub., etc.	-
	LAKE REDSTONE DEVELO	PMENT CORP.		Richard Yack, etux	366707 W.Deed		25 10	MAQO:C	352 23	Lot 76 Wren Add to Lake Redstone Sub., etc.	
	LAKE REDSTONE DEVELO	PMENT CORP.		Donn B. Baylor, etal	366871 W.Deed	1969 Sept.	5 9:	50 AM	352 171	Lot 43, Canary Add., to Lake Redstone Sub.	
	LAKE REDSTONE DEVELO	PMENT CORP.		Thomas R. Schreuder, etux	366872	1969 Sept.	1	:50 AM	352	Lot 5, Martin Add. to Lake Redstone Sub., etc	
THE PROPERTY ASSESSMENT ASSESSMENT ASSESSMENT ASSESSMENT ASSESSMENT ASSESSMENT ASSESSMENT ASSESSMENT ASSESSMENT ASSESSMENT ASSESSMENT ASSESSMENT ASSESSMENT ASSESSMENT ASSESSMENT ASSESSMENT ASSESSMENT ASSESSMENT ASSESSMENT ASSESSMENT ASSESSMENT ASSESSMENT ASSESSMENT ASSESSMENT ASSESSMENT ASSESSMENT ASSESSMENT ASSESSMENT ASSESSMENT ASSESSMENT ASSESSMENT ASSESSMENT ASSESSMENT ASSESSMENT ASSESSMENT ASSESSMENT ASSESSMENT ASSESSMENT ASSESSMENT ASSESSMENT ASSESSMENT ASSESSMENT ASSESSMENT ASSESSMENT ASSESSMENT ASSESSMENT ASSESSMENT ASSESSMENT ASSESSMENT ASSESSMENT ASSESSMENT ASSESSMENT ASSESSMENT ASSESSMENT ASSESSMENT ASSESSMENT ASSESSMENT ASSESSMENT ASSESSMENT ASSESSMENT ASSESSMENT ASSESSMENT ASSESSMENT ASSESSMENT ASSESSMENT ASSESSMENT ASSESSMENT ASSESSMENT ASSESSMENT ASSESSMENT ASSESSMENT ASSESSMENT ASSESSMENT ASSESSMENT ASSESSMENT ASSESSMENT ASSESSMENT ASSESSMENT ASSESSMENT ASSESSMENT ASSESSMENT ASSESSMENT ASSESSMENT ASSESSMENT ASSESSMENT ASSESSMENT ASSESSMENT ASSESSMENT ASSESSMENT ASSESSMENT ASSESSMENT ASSESSMENT ASSESSMENT ASSESSMENT ASSESSMENT ASSESSMENT ASSESSMENT ASSESSMENT ASSESSMENT ASSESSMENT ASSESSMENT ASSESSMENT ASSESSMENT ASSESSMENT ASSESSMENT ASSESSMENT ASSESSMENT ASSESSMENT ASSESSMENT ASSESSMENT ASSESSMENT ASSESSMENT ASSESSMENT ASSESSMENT ASSESSMENT ASSESSMENT ASSESSMENT ASSESSMENT ASSESSMENT ASSESSMENT ASSESSMENT ASSESSMENT ASSESSMENT ASSESSMENT ASSESSMENT ASSESSMENT ASSESSMENT ASSESSMENT ASSESSMENT ASSESSMENT ASSESSMENT ASSESSMENT ASSESSMENT ASSESSMENT ASSESSMENT ASSESSMENT ASSESSMENT ASSESSMENT ASSESSMENT ASSESSMENT ASSESSMENT ASSESSMENT ASSESSMENT ASSESSMENT ASSESSMENT ASSESSMENT ASSESSMENT ASSESSMENT ASSESSMENT ASSESSMENT ASSESSMENT ASSESSMENT ASSESSMENT ASSESSMENT ASSESSMENT ASSESSMENT ASSESSMENT ASSESSMENT ASSESSMENT ASSESSMENT ASSESSMENT ASSESSMENT ASSESSMENT ASSESSMENT ASSESSMENT ASSESSMENT ASSESSMENT ASSESSMENT ASSESSMENT ASSESSMENT ASSESSMENT ASSESSMENT ASSESSMENT ASSESSMENT ASSESSMENT ASSESSMENT ASSESSMENT ASSESSMENT ASSESSMENT ASSESSMENT ASSESSMENT ASSESSMENT ASSESSMENT ASSESSMENT ASSESSMEN	TAVE DEDEMOND DEFECT OF	Mmim GODD	[		367021	1969			352		
A COMMINIST THE PROPERTY OF THE PARTY OF THE PARTY OF THE PARTY OF THE PARTY OF THE PARTY OF THE PARTY OF THE PARTY OF THE PARTY OF THE PARTY OF THE PARTY OF THE PARTY OF THE PARTY OF THE PARTY OF THE PARTY OF THE PARTY OF THE PARTY OF THE PARTY OF THE PARTY OF THE PARTY OF THE PARTY OF THE PARTY OF THE PARTY OF THE PARTY OF THE PARTY OF THE PARTY OF THE PARTY OF THE PARTY OF THE PARTY OF THE PARTY OF THE PARTY OF THE PARTY OF THE PARTY OF THE PARTY OF THE PARTY OF THE PARTY OF THE PARTY OF THE PARTY OF THE PARTY OF THE PARTY OF THE PARTY OF THE PARTY OF THE PARTY OF THE PARTY OF THE PARTY OF THE PARTY OF THE PARTY OF THE PARTY OF THE PARTY OF THE PARTY OF THE PARTY OF THE PARTY OF THE PARTY OF THE PARTY OF THE PARTY OF THE PARTY OF THE PARTY OF THE PARTY OF THE PARTY OF THE PARTY OF THE PARTY OF THE PARTY OF THE PARTY OF THE PARTY OF THE PARTY OF THE PARTY OF THE PARTY OF THE PARTY OF THE PARTY OF THE PARTY OF THE PARTY OF THE PARTY OF THE PARTY OF THE PARTY OF THE PARTY OF THE PARTY OF THE PARTY OF THE PARTY OF THE PARTY OF THE PARTY OF THE PARTY OF THE PARTY OF THE PARTY OF THE PARTY OF THE PARTY OF THE PARTY OF THE PARTY OF THE PARTY OF THE PARTY OF THE PARTY OF THE PARTY OF THE PARTY OF THE PARTY OF THE PARTY OF THE PARTY OF THE PARTY OF THE PARTY OF THE PARTY OF THE PARTY OF THE PARTY OF THE PARTY OF THE PARTY OF THE PARTY OF THE PARTY OF THE PARTY OF THE PARTY OF THE PARTY OF THE PARTY OF THE PARTY OF THE PARTY OF THE PARTY OF THE PARTY OF THE PARTY OF THE PARTY OF THE PARTY OF THE PARTY OF THE PARTY OF THE PARTY OF THE PARTY OF THE PARTY OF THE PARTY OF THE PARTY OF THE PARTY OF THE PARTY OF THE PARTY OF THE PARTY OF THE PARTY OF THE PARTY OF THE PARTY OF THE PARTY OF THE PARTY OF THE PARTY OF THE PARTY OF THE PARTY OF THE PARTY OF THE PARTY OF THE PARTY OF THE PARTY OF THE PARTY OF THE PARTY OF THE PARTY OF THE PARTY OF THE PARTY OF THE PARTY OF THE PARTY OF THE PARTY OF THE PARTY OF THE PARTY OF THE PARTY OF THE PARTY OF THE PARTY OF THE PARTY OF THE PARTY OF THE PARTY OF THE PARTY OF THE PARTY OF THE	LAKE REDSTONE DEVELO			James D. Urbanowitz, etal	367022	Sept 1 1969			352	Lot 22 Bluebird Add to Lake Redstone Sub.	
A CONTROL OF THE STREET OF THE STREET OF THE STREET OF THE STREET OF THE STREET OF THE STREET OF THE STREET OF THE STREET OF THE STREET OF THE STREET OF THE STREET OF THE STREET OF THE STREET OF THE STREET OF THE STREET OF THE STREET OF THE STREET OF THE STREET OF THE STREET OF THE STREET OF THE STREET OF THE STREET OF THE STREET OF THE STREET OF THE STREET OF THE STREET OF THE STREET OF THE STREET OF THE STREET OF THE STREET OF THE STREET OF THE STREET OF THE STREET OF THE STREET OF THE STREET OF THE STREET OF THE STREET OF THE STREET OF THE STREET OF THE STREET OF THE STREET OF THE STREET OF THE STREET OF THE STREET OF THE STREET OF THE STREET OF THE STREET OF THE STREET OF THE STREET OF THE STREET OF THE STREET OF THE STREET OF THE STREET OF THE STREET OF THE STREET OF THE STREET OF THE STREET OF THE STREET OF THE STREET OF THE STREET OF THE STREET OF THE STREET OF THE STREET OF THE STREET OF THE STREET OF THE STREET OF THE STREET OF THE STREET OF THE STREET OF THE STREET OF THE STREET OF THE STREET OF THE STREET OF THE STREET OF THE STREET OF THE STREET OF THE STREET OF THE STREET OF THE STREET OF THE STREET OF THE STREET OF THE STREET OF THE STREET OF THE STREET OF THE STREET OF THE STREET OF THE STREET OF THE STREET OF THE STREET OF THE STREET OF THE STREET OF THE STREET OF THE STREET OF THE STREET OF THE STREET OF THE STREET OF THE STREET OF THE STREET OF THE STREET OF THE STREET OF THE STREET OF THE STREET OF THE STREET OF THE STREET OF THE STREET OF THE STREET OF THE STREET OF THE STREET OF THE STREET OF THE STREET OF THE STREET OF THE STREET OF THE STREET OF THE STREET OF THE STREET OF THE STREET OF THE STREET OF THE STREET OF THE STREET OF THE STREET OF THE STREET OF THE STREET OF THE STREET OF THE STREET OF THE STREET OF THE STREET OF THE STREET OF THE STREET OF THE STREET OF THE STREET OF THE STREET OF THE STREET OF THE STREET OF THE STREET OF THE STREET OF THE STREET OF THE STREET OF THE STREET OF THE STREET OF THE STREET OF THE STREET OF THE STREET OF THE STREET OF THE STREET OF THE STREET OF THE	LAKE REDSTONE DEVELOR			Manfred Schuck, etal	W.Deed 367107	1969		1:10 AI	352	Lot 43 Cardinal Add to Lake Redstone Sub. etc.	
	LAKE REDSTONE DEVELOR	MENT CORP.		Carol A. Lippert	W•Deed 367334	Sept. 1969	23 9	:05 AM	389 352	Lot 51, Bluebird Add. to Lake Redstone Sub., etc.	—
A STATE OF THE STATE OF THE STATE OF THE STATE OF THE STATE OF THE STATE OF THE STATE OF THE STATE OF THE STATE OF THE STATE OF THE STATE OF THE STATE OF THE STATE OF THE STATE OF THE STATE OF THE STATE OF THE STATE OF THE STATE OF THE STATE OF THE STATE OF THE STATE OF THE STATE OF THE STATE OF THE STATE OF THE STATE OF THE STATE OF THE STATE OF THE STATE OF THE STATE OF THE STATE OF THE STATE OF THE STATE OF THE STATE OF THE STATE OF THE STATE OF THE STATE OF THE STATE OF THE STATE OF THE STATE OF THE STATE OF THE STATE OF THE STATE OF THE STATE OF THE STATE OF THE STATE OF THE STATE OF THE STATE OF THE STATE OF THE STATE OF THE STATE OF THE STATE OF THE STATE OF THE STATE OF THE STATE OF THE STATE OF THE STATE OF THE STATE OF THE STATE OF THE STATE OF THE STATE OF THE STATE OF THE STATE OF THE STATE OF THE STATE OF THE STATE OF THE STATE OF THE STATE OF THE STATE OF THE STATE OF THE STATE OF THE STATE OF THE STATE OF THE STATE OF THE STATE OF THE STATE OF THE STATE OF THE STATE OF THE STATE OF THE STATE OF THE STATE OF THE STATE OF THE STATE OF THE STATE OF THE STATE OF THE STATE OF THE STATE OF THE STATE OF THE STATE OF THE STATE OF THE STATE OF THE STATE OF THE STATE OF THE STATE OF THE STATE OF THE STATE OF THE STATE OF THE STATE OF THE STATE OF THE STATE OF THE STATE OF THE STATE OF THE STATE OF THE STATE OF THE STATE OF THE STATE OF THE STATE OF THE STATE OF THE STATE OF THE STATE OF THE STATE OF THE STATE OF THE STATE OF THE STATE OF THE STATE OF THE STATE OF THE STATE OF THE STATE OF THE STATE OF THE STATE OF THE STATE OF THE STATE OF THE STATE OF THE STATE OF THE STATE OF THE STATE OF THE STATE OF THE STATE OF THE STATE OF THE STATE OF THE STATE OF THE STATE OF THE STATE OF THE STATE OF THE STATE OF THE STATE OF THE STATE OF THE STATE OF THE STATE OF THE STATE OF THE STATE OF THE STATE OF THE STATE OF THE STATE OF THE STATE OF THE STATE OF THE STATE OF THE STATE OF THE STATE OF THE STATE OF THE STATE OF THE STATE OF THE STATE OF THE STATE OF THE STATE OF THE STATE OF THE STATE OF THE STATE OF THE STA	LAKE REDSTONE DEVELOR	MENT CORP.		Frank N. Boston, etux	W.Deed 367335	0ct. 1969	3 4:	:10 PI		Lot 43 Bunting Add to Lake Redstone Sub. etc.	
	LAKE REDSTONE DEVELOR	MENT CORP.		Emil <sup>J</sup> . Carsello, etal	W.Deed 367438		3 4:	:10 PM	613 352	Lot 39 Falcon Add to Lake Redstone Sub. etc.	
e e suo gran y gran e suo suo suo suo suo suo suo suo suo suo	LAKE REDSTONE DEVELOR	MENT CORP.		Kurt H. Neuroth, etux	W.Deed	0ct. 1	4 10	:50 AM	708	Lot 69 Goldfinch Add to Lake Redstone Sub. etc.	
	LAKE REDSTONE DEVELOR	MENT CORP.		Herman L. Tholen, etux		Oct. 1	4 10	:50 AM		Lot 48 Goldfinch Add to Lake Redstone Sub.	
	LAKE REDSTONE DEVELOR	MENT CORP.		Dennis L. Chance, etal	W.Deed	1969 Nov. 3	3	:140 PM		Lot 18 Bob-O-Link Add to Lake Redstone Sub. etc.	
	LAKE REDSTONE DEVELOR	MENT CORP.		William R. Loucado, etux		1969 Nov. 3	3	:40 PM	353 212	Lot 45 Chickadee Add to Lake Redstone Sub. etc.	-
	LAKE REDSTONE DEVELO	PMENT CORP.		Donald F. Marklein, etux	367905 _W.Deed	1969 Nov.	17 1	:20 PM	353` 397	Lot 30 Kingfisher Add to Lake Redstone Sub.	
	LAKE REDSTONE DEVELO	PMENT CORP.		John P.Mudloff, etal	368325	1969	· I	:20 PM	II354		
and the second second second second second second second second second second second second second second second second second second second second second second second second second second second second second second second second second second second second second second second second second second second second second second second second second second second second second second second second second second second second second second second second second second second second second second second second second second second second second second second second second second second second second second second second second second second second second second second second second second second second second second second second second second second second second second second second second second second second second second second second second second second second second second second second second second second second second second second second second second second second second second second second second second second second second second second second second second second second second second second second second second second second second second second second second second second second second second second second second second second second second second second second second second second second second second second second second second second second second second second second second second second second second second second second second second second second second second second second second second second second second second second second second second second second second second second second second second second second second second second second second second second second second second second second second second second second second second second second second second second second second second second second second second second second second second second second second second second second second second second second second second second second second second second second second second second s	LAKE REDSTONE DEVELO	1		Marlyn O. Kempf, etux	W.Deed 368562 W.Deed	1970 Jan. 1	- 1		51 354 257	Lot 12 Lake Redstone (Orig) Sub, etc.  Lots: 32,33,34,35,36,37,38,47,48,49,50,60,61, ME Lot 31 Pt Lot 40, Wren Add to Lake Redstone-Etc	
	LAKE REDSTONE DEVELO			Kenneth J. Girard, etal	368563	1970	i		354	Lot 24, Eagle Add to Lake Redstone Sub.	•
·					W.Deed 368564	Jan. 1			354		_
	LAKE REDSTONE DEVELO			Charles A. Blackburn, eta	₩•Deed 368565	Jan. 1 1970	5   10	):40 Al	260 354 261	Lot 63, Lake Redstone Sub. (Original)	
	LAKE REDSTONE DEVELO	PMENT CORP.	·	Hope C. Little	W.Deed: 368833	Jan. 1	5   10	D:40 AI	261 354	Lot 3, Bobwhite Add. to Lake Redstone Sub.	
	LAKE REDSTONE DEVELO	PMENT CORP.		Beryl R. Bodoh, etux	W.Deed 368834	Feb. 1	6 2:0	00 рм	465	Lot 72 Wren Add to Lake Redstone Sub., etc.	
	LAKE REDSTONE DEVELO	PMENT CORP.	~··	Edward A. Stachorek, etal	W.Deed	Feb. 1			ii	Lot 7 Oriole Add to Lake Redstone Sub.	
	LAKE REDSTONE DEVELO	PMENT CORP.		Gerald H. Wilcox	368835 W.Deed	1970 Feb. 1	6 2:	00 PM	14 1	Lot 15 Oriole Add to Lake Redstone Sub.	
· ·	LAKE REDSTONE DEVEL	PPMENT CORP.		David J. Bailey, etux	368916— W.Deed	1970 Feb.	20 1:	35 PM		Lot 5, Robin Add to Lake Redstone Sub. etc.  Lot 9, Loon Add to Lake Redstone Sub., etc.	
•	LAKE REDSTONE DEVELO	PMENT CORP.		Elmer F. Utter, etux	368917 W.Deed	1970 Feb.	20 1:	35 PM	354- 543	Lot 15, Robin Add to Lake Aedstone Sub. etc.	
	LAKE REDSTONE DEVELO	PMENT CORP.		Joseph S. Vicari, etux	368918 W.Deed	1970	1	35 PM	354	Lot 63 Cardinal Add to Lake Ledstone Sub. etc.	- ==
	LAKE REDSTONE DEVELOR	,		John S. Whitlock, etux	369118 W.Deed	1970		15 PM	355	Lot 18, Raven Add to Lake Redstone Sub.	.*
The second second second second second second second second second second second second second second second second second second second second second second second second second second second second second second second second second second second second second second second second second second second second second second second second second second second second second second second second second second second second second second second second second second second second second second second second second second second second second second second second second second second second second second second second second second second second second second second second second second second second second second second second second second second second second second second second second second second second second second second second second second second second second second second second second second second second second second second second second second second second second second second second second second second second second second second second second second second second second second second second second second second second second second second second second second second second second second second second second second second second second second second second second second second second second second second second second second second second second second second second second second second second second second second second second second second second second second second second second second second second second second second second second second second second second second second second second second second second second second second second second second second second second second second second second second second second second second second second second second second second second second second second second second second second second second second second second second second second second second second second second second second second second second second second second second second secon	LAKE REDSTONE DEVELO			etal Harold E. Carlson, Jr.,	369294 W.Deed	1970 Mar. 20		į	355	Lot 52, Canary Add. to Lake Redstone Sub., etc.	• •
	LAKE REDSTONE DEVELOR	MENT CODD		Louren L. Lewis, etux	369507 W.Deed	1970		30 PM	355	Lots 4 & 6 Wren Add to Lake Redstone Sub., etc.	
				ŕ	369508	1970	1 .		355	and the second of the second of the second of the second of the second of the second of the second of the second of the second of the second of the second of the second of the second of the second of the second of the second of the second of the second of the second of the second of the second of the second of the second of the second of the second of the second of the second of the second of the second of the second of the second of the second of the second of the second of the second of the second of the second of the second of the second of the second of the second of the second of the second of the second of the second of the second of the second of the second of the second of the second of the second of the second of the second of the second of the second of the second of the second of the second of the second of the second of the second of the second of the second of the second of the second of the second of the second of the second of the second of the second of the second of the second of the second of the second of the second of the second of the second of the second of the second of the second of the second of the second of the second of the second of the second of the second of the second of the second of the second of the second of the second of the second of the second of the second of the second of the second of the second of the second of the second of the second of the second of the second of the second of the second of the second of the second of the second of the second of the second of the second of the second of the second of the second of the second of the second of the second of the second of the second of the second of the second of the second of the second of the second of the second of the second of the second of the second of the second of the second of the second of the second of the second of the second of the second of the second of the second of the second of the second of the second of the second of the second of the second of the second of the second of the second of the second o	
	LAKE REDSTONE DEVELOR LAKE REDSTONE DEVELOR			Robert J. Schroeder, etux George G. Zank, etux	W.Deed 369827	1970	- 1	30 PM	355	Lot 21 Mourning Dove Add to Lake Redstone Sub.	
	and the second of the second of the second of the second of the second of the second of the second of the second of the second of the second of the second of the second of the second of the second of the second of the second of the second of the second of the second of the second of the second of the second of the second of the second of the second of the second of the second of the second of the second of the second of the second of the second of the second of the second of the second of the second of the second of the second of the second of the second of the second of the second of the second of the second of the second of the second of the second of the second of the second of the second of the second of the second of the second of the second of the second of the second of the second of the second of the second of the second of the second of the second of the second of the second of the second of the second of the second of the second of the second of the second of the second of the second of the second of the second of the second of the second of the second of the second of the second of the second of the second of the second of the second of the second of the second of the second of the second of the second of the second of the second of the second of the second of the second of the second of the second of the second of the second of the second of the second of the second of the second of the second of the second of the second of the second of the second of the second of the second of the second of the second of the second of the second of the second of the second of the second of the second of the second of the second of the second of the second of the second of the second of the second of the second of the second of the second of the second of the second of the second of the second of the second of the second of the second of the second of the second of the second of the second of the second of the second of the second of the second of the second o		e ta tra page ing a dangen a tenden ti man a saturpa man s	Roosevelt R. Butera, etux	W.Deed 369838 W. Deed	Apr. 2 1970 Apr. 27		:15 PM	355	Lot 9, Tanager Add. to Lake Redstone Sub. Lot 25 Swallow Addition to Lake Redstone; Part Out	
and a summarization of the first term of the sum of the sum of the sum of the sum of the sum of the sum of the sum of the sum of the sum of the sum of the sum of the sum of the sum of the sum of the sum of the sum of the sum of the sum of the sum of the sum of the sum of the sum of the sum of the sum of the sum of the sum of the sum of the sum of the sum of the sum of the sum of the sum of the sum of the sum of the sum of the sum of the sum of the sum of the sum of the sum of the sum of the sum of the sum of the sum of the sum of the sum of the sum of the sum of the sum of the sum of the sum of the sum of the sum of the sum of the sum of the sum of the sum of the sum of the sum of the sum of the sum of the sum of the sum of the sum of the sum of the sum of the sum of the sum of the sum of the sum of the sum of the sum of the sum of the sum of the sum of the sum of the sum of the sum of the sum of the sum of the sum of the sum of the sum of the sum of the sum of the sum of the sum of the sum of the sum of the sum of the sum of the sum of the sum of the sum of the sum of the sum of the sum of the sum of the sum of the sum of the sum of the sum of the sum of the sum of the sum of the sum of the sum of the sum of the sum of the sum of the sum of the sum of the sum of the sum of the sum of the sum of the sum of the sum of the sum of the sum of the sum of the sum of the sum of the sum of the sum of the sum of the sum of the sum of the sum of the sum of the sum of the sum of the sum of the sum of the sum of the sum of the sum of the sum of the sum of the sum of the sum of the sum of the sum of the sum of the sum of the sum of the sum of the sum of the sum of the sum of the sum of the sum of the sum of the sum of the sum of the sum of the sum of the sum of the sum of the sum of the sum of the sum of the sum of the sum of the sum of the sum of the sum of the sum of the sum of the sum of the sum of the sum of the sum of the sum of the sum of the sum of the sum of the sum of the sum of the sum of the sum of the sum of the	LAKE REDSTONE DEVELO		a contract of the second second second second second second second second second second second second second second second second second second second second second second second second second second second second second second second second second second second second second second second second second second second second second second second second second second second second second second second second second second second second second second second second second second second second second second second second second second second second second second second second second second second second second second second second second second second second second second second second second second second second second second second second second second second second second second second second second second second second second second second second second second second second second second second second second second second second second second second second second second second second second second second second second second second second second second second second second second second second second second second second second second second second second second second second second second second second second second second second second second second second second second second second second second second second second second second second second second second second second second second second second second second second second second second second second second second second second second second second second second second second second second second second second second second second second second second second second second second second second second second second second second second second second second second second second second second second second second second second second second second second second second second second second second second second second second second second second second second second second second second second second second second second second second second second second secon		369885	1970			356_	Lot 1 Swallow Addition.	
	LAKE REDSTONE DEVELOR		•	Robert J. Baker, etux	W.Deed 370137	1970		15 PM	356	Lot 23 Cardinal Add to Lake Redstone Sub.	
<u>, , , , , , , , , , , , , , , , , , , </u>	LAKE REDSTONE DEVELO			Ronald_JRosenmeyer,_etal	W. Deedl 370138	May 18	1		356	Lot 39 Cardiml Addition to Lake Redstone Sub. etc.	~ }
	LAKE REDSTONE DEVELO	PMENT CORP.		dward J. Girkantas, etal	W.Deed	May_1	8   1:	15_PM	253	Lot 64 Canary Add to Lake Redstone Sub. etc.	ا ز ۲
	I		1		<u>ii</u>					31	

					11				· · · · · · · · · · · · · · · · · · ·	H- C- MILLER CO MILWAUKEE -Y-88757
SURNAME	GRANTOR  GIVEN NAMES A TO K	GIVEN NAMES L TO Z	GRANTEE	1. NO. OF INSTRUMENT 2. KIND OF INSTRUMENT	DATE	OF R	ECEPTIO Hour	N PART OF DAY	1. BOOK 2. PAGE	DESCRIPTION OF LANDS
LAKE REDSTONE DE			Edward A.Zima, etux	370139 W.Deed	1970 May	18	1:15	PI	356 255	Lot 55 Wren Add to Lake "edstone Sub. etc.
LAKE REDSTONE DE	Ì		Donald R. Hogan	_370140	1970 May	1 1	1:15	. :	356	Lot 24 Lake Redstone (Original) Sub. etc.
LAKE REDSTONE DE			etux Richard G. Hunting House/	370141 W.Deed	1970	i I	1:15		356	Lot 59, Mourning Dove Add to Lake Redstone Sub. etc.
LAKE REDSTONE DI			of Wisconsin Inc Branigar Lake Properties		1970 Jun		4:00		356	Assignment of Options: See Record.
LAKE REDSTONE D	•		Louis W. Kozeluh, etal	370499 W. Deed	1970 June	1 1	1:15	1	356	,
LAKE REDSTONE D		***	George A. Roberts, etal	370500 W. Deed	197 June	6	1:15		. 356	Lot 46 Lake Redstone (Original)Sub., etc.
LAKE REDSTONE D			Alan M. White, etux	370501 W. Deed	1970 June	1 1	1:15		. 356	Lot 13 Bunting Addition Lake Redstone Sub., etc.
LAKE REDSTONE DE			Frank Jalowiecki, Sr. etux	370717	1970		1:20.	1	357 .	Lot 50 Catbird Addition toLake Redstone Sub. etc.
LAKE REDSTONE DE		The second of the second of the second of the second of the second of the second of the second of the second of the second of the second of the second of the second of the second of the second of the second of the second of the second of the second of the second of the second of the second of the second of the second of the second of the second of the second of the second of the second of the second of the second of the second of the second of the second of the second of the second of the second of the second of the second of the second of the second of the second of the second of the second of the second of the second of the second of the second of the second of the second of the second of the second of the second of the second of the second of the second of the second of the second of the second of the second of the second of the second of the second of the second of the second of the second of the second of the second of the second of the second of the second of the second of the second of the second of the second of the second of the second of the second of the second of the second of the second of the second of the second of the second of the second of the second of the second of the second of the second of the second of the second of the second of the second of the second of the second of the second of the second of the second of the second of the second of the second of the second of the second of the second of the second of the second of the second of the second of the second of the second of the second of the second of the second of the second of the second of the second of the second of the second of the second of the second of the second of the second of the second of the second of the second of the second of the second of the second of the second of the second of the second of the second of the second of the second of the second of the second of the second of the second of the second of the second of the second of the second of the second of the second of the second of the second of the second of th	Joseph M. Davis, etux	370718 W.Deed	1970 June		1:20		357	Lot 54 Kingfisher Add to Lake Redstone Sub.
LAKE REDSTONE DE		estancia (il fine segni se cultivata dell'estato del arcade). E	Oreste J. Agnini, etux	_370877 W_Deed	1970 July	<b>†</b>	11:1:0		357	Lot 26 Kingfisher Add to Lake Redstone Sub. etc.
LAKE REDSTONE D			Bruce B. Bloomquist, etal	370896 W. Deed	1970 July		1:15		357 235	Lot 61 Lake Redstone Sub.(Original)
. LAKE REDSTONE DE			Robert L Kronberg, etux	370897 W. Deed	1970 July		1:15		357	Lot 3 Quail Addition to Lake Redstone Sub., etc.
LAKE REDSTONE DE			Joseph H. Sammon, Jr, etux	370898 W. Deed	197	þ l	1:15		357	Lots 38 & 39 Catbid Add. to Lake Redstone Sub., etc.
		the last distance will be supplied to the control of	Leo A. Schulte	370899 W. Deed	1970 July		1:15		357	Lot 6 Quail Addition to Lake Redstone Sub., etc.
LAKE REDSTONE DE			Frank J. Beaty	371226	1970		1:30			Lot 4 Pheasant Add to Lake Redstone Sub. etc.
LAKE REDSTONE DI				7. Deed 371227	1970				357	The second second second second second second second second second second second second second second second second second second second second second second second second second second second second second second second second second second second second second second second second second second second second second second second second second second second second second second second second second second second second second second second second second second second second second second second second second second second second second second second second second second second second second second second second second second second second second second second second second second second second second second second second second second second second second second second second second second second second second second second second second second second second second second second second second second second second second second second second second second second second second second second second second second second second second second second second second second second second second second second second second second second second second second second second second second second second second second second second second second second second second second second second second second second second second second second second second second second second second second second second second second second second second second second second second second second second second second second second second second second second second second second second second second second second second second second second second second second second second second second second second second second second second second second second second second second second second second second second second second second second second second second second second second second second second second second second second second second second second second second second second second second second second second second second second second second secon
LAKE REDSTONE DI			Eugene Finch, etux	W.Deed - 371228	July 1970		1:30		357	Lot 41 Oriole Add to Lake Redstone Sub. etc.
	EVELOPMENT CORP		Hamilton L. Grant, etal	W.Deed 371229	1970	1 1	1:30		357	Lots 46 & 47 Cardinal Add to Lake Redstone Sub.etc
LAKE REDSTONE DI	j		Regina A. Kroener, etal	W.Deed371230	1970	1 1	1:30		357	Lot 24 Robin Add to Lake Redstone Sub. etc.
LAKE REDSTONE DI			Albert C. Kurbyun, etal	W.Deed 371231 W.Deed			1:30 1:30		-	Lot 40 Oriole Add to Lake Redstone Sub. etc.
LAKE REDSTONE DI			Richard P. Millenbah, etal	371232	1970	i 1			357	Lot 12 Bluebird Add to Lake Redstone Sub.
LAKE REDSTONE DI			LaVern E. Natschke, etux	W.Deed. 371233	1970		1:30			Lot 28 Mockingbird Add to Lake Redstone Sub. etc.
LAKE REDSTONE DE		^	Ruth Ina Stabelfeldt	W.Deed. 371234	July 1970		1:30		357	Lot 17 Kingfisher Add to Lake Redstone Sub.
LAKE REDSTONE DE			John A. Woods, etal	W.Deed 371253	July 1970		1:30		357.	Lot 14 Lake Redstone (Original) Sub., etc.
LAKE REDSTONE DE			Bonnie L. King	W.Deed. 371254	Aug. 1970				357	Lot 5 Falcon Add to Lake Redstone Sub. etc.
LAKE REDSTONE DE			Robert M.Lawrence, etal.	W.Deed 371255	Aug. 1970				357	Lot 6 Falcon Add to Lake Redstone Sub. etc.
LAKE REDSTONE DE			Robert M. Lawrence, etux	W.Deed. 371357	1970	1	և:10		357	Lot 4 Falcon Add to Take Redstone Sub. etc. Pt: SW4 NW4, NW4 SW4, Sec. 24; SE4 NE4, NE4 SE4,
	EVELOPMENT CORP.		Edward Aubrey, etux	W. Deed 371358	Aug. 1970	İ l	1:20		357	Sec. 23, Tl3N, R3E, Town of LaValle, etc
LAKE REDSTONE D			Craig F. Beaty	W. Deed 371359	1970		1:20	1	357	tot 3 Pheasant Addition to Lake Redstone Sub., etc.
LAKE REDSTONE D			Raymond A. Brodeski, etux	371360	1970		1:20		357	tot 24 Jay Addition to Lake Redstone Sub., etc.
LAKE REDSTONE D			Richard A. Lake, etux ·	W. Deed 371361	1970		1:20			tot 2 Catbird Addition to Lake Redstone Sub., etc.
LAKE REDSTONE D	EVELOPMENT CORP.		Allan N. Raymond, etuk	W. Deed 371362	Aug. 197		1:20	PM.	357	Lot 52 Mourning Dove Addition to Lake Redstone Sub., etc.
LAKE REDSTONE DE	ELOPMENT_CORP.		Clifford J. Stock, etux	W. Deed 371363 W. Deed			1:20		357	Lot 7 Kingfisher Addition to Lake Redstone Sub., etc.
LAKE REDSTONE DE	ELOPMENT CORP.		John J. Snyder	W. Deed 371364	1970	i - I	1:20		357	Lot 15 Mockingbird Addition to Lake Redstme Sub., etc.
LAKE REDSTONE DE			Harry JVernetti, cetal	W. Deed 371428	Aug. 1970	10			358	Lot 15 Kingfisher Addition to Lake Redstone Sub., etc.
LAKE REDSTQNE DE			James J. Dwyer, etux	W. Deed 371541	Aug. 1970	l k			358	Lot 20 Jay Addition to Lake Redstone Sub.
•	EVELOPMENT CORP.		De Witt C. Beebe	W. Deed 371542	Aug 1970	. 20	1:1	1	358	Lot 8 Warbler Addition to Lake Redstone Sub.
	EVELOPMENT CORP.		Victor M. Braum, etux	W. Deed 371543	1970		1:15		9 <u>1</u> 358	Lot 8 Bobwhite Addition to Lake Redstone Sub.
LAKE REDSTONE D			Joseph M. Davis, etux	W. Deed 371544	Aug. 197	20	1:15	PM	92 358	Lot 1 Hummingbird Addition to Lake Redstone Sub.
LAKE REDSTONE D	•		Kathleen A. Gillig	W. Deed	Aug. 1970		1:15		93	Lot 26 Falcon Addition to Lake Redstone Sub., etc.
LAKE REDSTONE D			Ronald A. Hanschman, eta	371546	1970 Aug. 197	0			358 94 : 358	Lot 63 Canary Addition to Lake Redstone Sub. etc.
IA KE REDSTONE D			Lane L. Lam, etal	W. Deed 371547	Aug. 1970	20		<b>i</b> i	96 358 97	Lot 20 Cardinal Addition to Lake Redstone Sub.
LAKE REDSTONE D			Roy H. Singer, etux	W. Deed 371548 W. Deed	1970	, 1	1:15	ĺ	9 <b>7</b> 358	
LAKE REDSTONE D	EVEIOPMENT CORP.		Robert E. Spiller etux	371549	Aug.   1970	20	1:15		358	
LAKE REDSTONE D			Paul R. Steurbaut, etux	W. Deed. 371550	1970		1:15		358	Lot 18 Eagle Addition to Lake Redstone Sub.
LAKE REDSTONE D			Ervin H. Thierfelder, Jr	371551	1970				100 358	
IAKE REDSTONE D			James F. Vosicky, etux	W. Deed. 371552	1970	)	1:15	] ,	101 358	
LAKE REDSTONE DI	VELOPMENT CORP.		William S. Wagher, etux	W. Deed	Aug	20	),1:15	Y PM	103	Lot 10 Mockingbird Addition to Lake Redstone Sub. etc.

	FAULTLESS RECORD INDEX	RANTOR		GRANTEE	1. NO. OF INSTRUMENT	DATE	OF R	ECEPTION	N	1. BOOK	DESCRIPTION OF LANDS
	SURNAME	GIVEN NAMES A TO K	GIVEN NAMES L TO Z	GRANTEE	2. KIND OF INSTRUMENT	MONTH	DAY	HOUR	PART OF DAY	2. PAGE	DESCRIPTION OF EARDS
	LAKE REDSTONE DEVEL	PPMENT CORP.		Robert L. Webster, etux	371553 W. Deed 371560	1970 Aug. 1970	20	1:15	PM	358_ 105	Lot 9 Mockingbird Addition to Lake Redstone Sub
	LAKE REDSTONE DEVELO	PMENT CORP.		Robert L. Webster, etux	W. Deed _371561	Aug. 1970	20	3:05	PM	112 358	Lot 1 Bunting Addition to Lake Redstone Sub., etc.
	LAKE-REDSTONE DEVEL	OPMENT CORP.	- -	Robert L. Webster, etux	W. Deed	Aug. 1970	20,	3:05	PM	114 358	Lot 6 Kingfisher Addition to Lake Redstone Sub., etc
	LAKE REDSTONE DEVELOP	MENT CORP.		Robert L. Webster, etux	W. Deed		0	3:05	PM	116 .358	Lot 79 Goldfinch Addition to Lake Redstone Sub., etc.
	LAKE REDSTONE DEVELOP	MENT CORP.		Harry Tzucanow, etux	W.Deed	Sept 1970	3	1:20	PM	281	Lot 34 Bluebird Add to Lake Redstone Sub.
	LAKE REDSTONE DEVELOP	MENT CORP.	The second of the second of the second of the second of the second of the second of the second of the second of the second of the second of the second of the second of the second of the second of the second of the second of the second of the second of the second of the second of the second of the second of the second of the second of the second of the second of the second of the second of the second of the second of the second of the second of the second of the second of the second of the second of the second of the second of the second of the second of the second of the second of the second of the second of the second of the second of the second of the second of the second of the second of the second of the second of the second of the second of the second of the second of the second of the second of the second of the second of the second of the second of the second of the second of the second of the second of the second of the second of the second of the second of the second of the second of the second of the second of the second of the second of the second of the second of the second of the second of the second of the second of the second of the second of the second of the second of the second of the second of the second of the second of the second of the second of the second of the second of the second of the second of the second of the second of the second of the second of the second of the second of the second of the second of the second of the second of the second of the second of the second of the second of the second of the second of the second of the second of the second of the second of the second of the second of the second of the second of the second of the second of the second of the second of the second of the second of the second of the second of the second of the second of the second of the second of the second of the second of the second of the second of the second of the second of the second of the second of the second of the second of the second of the second of the second of the second of th	Donald L. Scantling, etux	W.Deed	Sept. 1970	3	1:20	PM	358 282 358	Lot 9 Pheasant Add to Lake Redstone Sub., etc.
	LAKE REDSTONE DEVELOP	MENT CORP.		Ralph N. Naples, etux	W.Deed 371807		.3	1:20	PM		Lot 21 Chickadee Add to Lake "edstone Sub. etc.
The second second second second second second second second second second second second second second second second second second second second second second second second second second second second second second second second second second second second second second second second second second second second second second second second second second second second second second second second second second second second second second second second second second second second second second second second second second second second second second second second second second second second second second second second second second second second second second second second second second second second second second second second second second second second second second second second second second second second second second second second second second second second second second second second second second second second second second second second second second second second second second second second second second second second second second second second second second second second second second second second second second second second second second second second second second second second second second second second second second second second second second second second second second second second second second second second second second second second second second second second second second second second second second second second second second second second second second second second second second second second second second second second second second second second second second second second second second second second second second second second second second second second second second second second second second second second second second second second second second second second second second second second second second second second second second second second second second second second second second second second second second secon	LAKE REDSTONE DEVELO	PMENT_CORP	. AND THE REAL PROPERTY OF A PROPERTY OF A PROPERTY OF A PROPERTY OF A PROPERTY OF A PROPERTY OF A PROPERTY OF A PROPERTY OF A PROPERTY OF A PROPERTY OF A PROPERTY OF A PROPERTY OF A PROPERTY OF A PROPERTY OF A PROPERTY OF A PROPERTY OF A PROPERTY OF A PROPERTY OF A PROPERTY OF A PROPERTY OF A PROPERTY OF A PROPERTY OF A PROPERTY OF A PROPERTY OF A PROPERTY OF A PROPERTY OF A PROPERTY OF A PROPERTY OF A PROPERTY OF A PROPERTY OF A PROPERTY OF A PROPERTY OF A PROPERTY OF A PROPERTY OF A PROPERTY OF A PROPERTY OF A PROPERTY OF A PROPERTY OF A PROPERTY OF A PROPERTY OF A PROPERTY OF A PROPERTY OF A PROPERTY OF A PROPERTY OF A PROPERTY OF A PROPERTY OF A PROPERTY OF A PROPERTY OF A PROPERTY OF A PROPERTY OF A PROPERTY OF A PROPERTY OF A PROPERTY OF A PROPERTY OF A PROPERTY OF A PROPERTY OF A PROPERTY OF A PROPERTY OF A PROPERTY OF A PROPERTY OF A PROPERTY OF A PROPERTY OF A PROPERTY OF A PROPERTY OF A PROPERTY OF A PROPERTY OF A PROPERTY OF A PROPERTY OF A PROPERTY OF A PROPERTY OF A PROPERTY OF A PROPERTY OF A PROPERTY OF A PROPERTY OF A PROPERTY OF A PROPERTY OF A PROPERTY OF A PROPERTY OF A PROPERTY OF A PROPERTY OF A PROPERTY OF A PROPERTY OF A PROPERTY OF A PROPERTY OF A PROPERTY OF A PROPERTY OF A PROPERTY OF A PROPERTY OF A PROPERTY OF A PROPERTY OF A PROPERTY OF A PROPERTY OF A PROPERTY OF A PROPERTY OF A PROPERTY OF A PROPERTY OF A PROPERTY OF A PROPERTY OF A PROPERTY OF A PROPERTY OF A PROPERTY OF A PROPERTY OF A PROPERTY OF A PROPERTY OF A PROPERTY OF A PROPERTY OF A PROPERTY OF A PROPERTY OF A PROPERTY OF A PROPERTY OF A PROPERTY OF A PROPERTY OF A PROPERTY OF A PROPERTY OF A PROPERTY OF A PROPERTY OF A PROPERTY OF A PROPERTY OF A PROPERTY OF A PROPERTY OF A PROPERTY OF A PROPERTY OF A PROPERTY OF A PROPERTY OF A PROPERTY OF A PROPERTY OF A PROPERTY OF A PROPERTY OF A PROPERTY OF A PROPERTY OF A PROPERTY OF A PROPERTY OF A PROPERTY OF A PROPERTY OF A PROPERTY OF A PROPERTY OF A PROPERTY OF A PROPERTY OF A PROPERTY OF A PROPERTY OF A PROPERTY OF A PROPERTY OF A PROPERTY OF A PROPERTY OF A PROPERTY OF A P	Victor M. Opitz, etux	W.Deed	Sept 1970	4	.1:30	PM	303 358	Lot 25 Falcon Add to Lake Redstone Sub. etc.
	LAKE REDSTONE_DEVELO	MENT CORP.		Oswald_MHagen,_etux	W.Deed 371954	Sept. 1970	9	_1:10	PM	35 <u>1</u> 358	Lot 26 Robin Add to Lake Redstone Sub. etc.
	LAKE REDSTONE DEVELO	MENT CORP.		Russell E. Hale, etal	W.Deed 371955	Sept. 1970	16	1:20	PM	<u>412</u> 358	Lot 19 Cardinal Add to Lake Redstone Sub.
	LAKE_REDSTONE DEVELOR	MENT_CORP.	of whose decisions and the second section is the second section of the second section in the second section is the second section of the second section section section section section section section section section section section section section section section section section section section section section section section section section section section section section section section section section section section section section section section section section section section section section section section section section section section section section section section section section section section section section section section section section section section section section section section section section section section section section section section section section section section section section section section section section section section section section section section section section section section section section section section section section section section section section section section section section section section section section section section section section section section section section section section section section section section section section section section section section section section section section section section section section section section section section section section section section section section section section section section section section section section section section section section section section section section section section section section section section section section section section section section section section section section section section section section section section section section section section section section section section section section section section section section section section section section section section section section section section section section section section section section section section section section section section section section section section section section section section sectio	Theodore A. Willis, etux	W.Deed 371956	Sept. 1970	16	_1:20	PM		Lot 25 Bunting Add to Lake Redstone Sub. etc.
AND THE RESIDENCE OF THE PARTY OF THE PARTY OF THE PARTY OF THE PARTY OF THE PARTY OF THE PARTY OF THE PARTY OF THE PARTY OF THE PARTY OF THE PARTY OF THE PARTY OF THE PARTY OF THE PARTY OF THE PARTY OF THE PARTY OF THE PARTY OF THE PARTY OF THE PARTY OF THE PARTY OF THE PARTY OF THE PARTY OF THE PARTY OF THE PARTY OF THE PARTY OF THE PARTY OF THE PARTY OF THE PARTY OF THE PARTY OF THE PARTY OF THE PARTY OF THE PARTY OF THE PARTY OF THE PARTY OF THE PARTY OF THE PARTY OF THE PARTY OF THE PARTY OF THE PARTY OF THE PARTY OF THE PARTY OF THE PARTY OF THE PARTY OF THE PARTY OF THE PARTY OF THE PARTY OF THE PARTY OF THE PARTY OF THE PARTY OF THE PARTY OF THE PARTY OF THE PARTY OF THE PARTY OF THE PARTY OF THE PARTY OF THE PARTY OF THE PARTY OF THE PARTY OF THE PARTY OF THE PARTY OF THE PARTY OF THE PARTY OF THE PARTY OF THE PARTY OF THE PARTY OF THE PARTY OF THE PARTY OF THE PARTY OF THE PARTY OF THE PARTY OF THE PARTY OF THE PARTY OF THE PARTY OF THE PARTY OF THE PARTY OF THE PARTY OF THE PARTY OF THE PARTY OF THE PARTY OF THE PARTY OF THE PARTY OF THE PARTY OF THE PARTY OF THE PARTY OF THE PARTY OF THE PARTY OF THE PARTY OF THE PARTY OF THE PARTY OF THE PARTY OF THE PARTY OF THE PARTY OF THE PARTY OF THE PARTY OF THE PARTY OF THE PARTY OF THE PARTY OF THE PARTY OF THE PARTY OF THE PARTY OF THE PARTY OF THE PARTY OF THE PARTY OF THE PARTY OF THE PARTY OF THE PARTY OF THE PARTY OF THE PARTY OF THE PARTY OF THE PARTY OF THE PARTY OF THE PARTY OF THE PARTY OF THE PARTY OF THE PARTY OF THE PARTY OF THE PARTY OF THE PARTY OF THE PARTY OF THE PARTY OF THE PARTY OF THE PARTY OF THE PARTY OF THE PARTY OF THE PARTY OF THE PARTY OF THE PARTY OF THE PARTY OF THE PARTY OF THE PARTY OF THE PARTY OF THE PARTY OF THE PARTY OF THE PARTY OF THE PARTY OF THE PARTY OF THE PARTY OF THE PARTY OF THE PARTY OF THE PARTY OF THE PARTY OF THE PARTY OF THE PARTY OF THE PARTY OF THE PARTY OF THE PARTY OF THE PARTY OF THE PARTY OF THE PARTY OF THE PARTY OF THE PARTY OF THE PARTY OF THE PARTY OF THE PARTY OF THE PARTY OF THE PARTY OF THE PARTY	LAKE REDSTONE DEVELO	MENT CORP.		Robert E. Lawler, etal	W.Deed	Sept. 1970	16	1:20	PM		Lot 39 Canary Add to Lake Redstone Sub. etc.
	LAKE REDSTONE DEVELOR	MENT CORP.		William "Citti, etal	W.Deed 371980		17.	_2:25	PM	. 426 358	Lot_15_Goldfinch_Add_to_Lake_Redstone_Sub.
	LAKE REDSTONE DEVELOR			Roy E. Enger, etal	W.Deed 371981	Sept 1970		2:25		427 358_	Lot 45 Goldfinch Add to Lake Redstone Sub.
	LAKE REDSTONE DIVELO			Edward D. Skehan, etal	W.Deed 371982	Sept. 1970		2:25		1 <u>428</u> 358_	Lot 34 Eagle Add to Lake Redstone Sub.
	LAKE REDSTONE DEVELOR			Patricia R. Steliga	W.Deed 371983	Sept. 1970		2:25		_358	Lot 16 Goldfinch Add to Lake Redstone Sub.
	LAKE REDSTONE DEVELO	MENT CORP.	A T V TOTAL BANK BANK V T V F T	Joseph J. Taylor, etal	371984	Sept. 1970				358.	Lot 17 Goldfinch Add to Lake Redstone Sub.
	LAKE REDSTONE DEVELO			Mario L. Vadala, etal	W.Deed 371985	1970	1	2:25		1 <sub>1</sub> 31 358_	Lot 13 Raven Add to Lake Redstone Sub.
	LAKE REDSTONE DEVELO			Robert O. Walker, etal	W.Deed 371986	1970		2:25		432 _358_	Lot 42 Oriole Add to Lake Medstone Sub. etc.
	LAKE REDSTONE DEVELOR			John O. Weibler, etal	<i>N</i> .Deed 371987	1970		2:25		<u>434</u> 358	Lot 22 Robin Add to Lake Redstone Sub. etc.
	LAKE REDSTONE DEVELO			Cletis Williams, etal	W.Deed 372143	1970		2:25	1	436 358	Lot 28 Cardinal Add to Lake Aedstone Sub.
,	LAKE REDSTONE DEVELO		.·	William E. Kuschman, etal James Gavin	372144 W. Deed	Sept.		1:45	i ii	358	Lot 1 Bobwhite Addition to Lake Redstone Sub.
			,		372115_	197d		1		358	Lot 68 Canary Addition to Lake Redstone Sub.
	LAKE REDSTONE DEVELO			Gilbert R. Mantych, etal etux	. <sub></sub> 372308	Sept.				561 358	Lot 42 Canary Addition to Lake Redstone Sub.
	LAKE REDSTONE DEVELO			Vincent A. Pietkauskis/	W. Deed 372362	0ct. 1970		11:00		<u>703</u> . 359	Lot 35 Kingfisher Addition to Lake Redstone Sub.  Lot 25 Oriole Addition to Lake Redstone Sub., etc.
	LAKE REDSTONE DEVELO  LAKE REDSTONE DEVELO			Lawrence E. Jungbluth, et	M. Deed 372503 W. Deed	0ct. 1970		1:15		359	Lot 56 in Mourning Dove Addition to Lake RedstoneSub.
·	LAKE REDSTONE DEVELO			Danek Investment Co.  Edward L. Machen, etux	372504_ W. Deed	0ct 1970 0ct		1:05		359	undivided 1/16 int. Out Iot 2 Mourning Dove Add. Lot 23 Swallow Add. to Lake Redstone Sub., undivided 1/54 int. in Swallow Add. to Lake Redstone Sub.
و د د د ه ه همود د د د همود د د د د د د د د د د د د د د د د د د	LAKE REDSTONE DEVELO			Ella Marofske, etal	372505 W. Deed	1970 Oct	l	1:05		359	Lot 6 Bobwhite Add. to Lake Redstone Sub.
	LAKE REDSTONE DEVELO	' "		Duane L. Parker, etal	372506 W. Deed	1970 Oct		1:05			Lot 26 Lake Redstone(Original)Sub., undivided 1/11 int. in Out Lot A Lake Redstone(Original) Sub.
	LAKE REDSTONE DEVELO		· · · · · · · · · · · · · · · · · · ·	Donald M. Solecki, etux	372507 W.Deed	1970 Oct	26			359_ 106	Lot 48 in Lake Redstone(Original) Subdivision
	LAKE REDSTONE DEVELO		. ,	Oleg Szymber, etal	372508 W. Deed	1970 Oct.	26	• 1		359_	Lot 31 in Cardinal Add. to Lake Redstone Sub., etc.
•	LAKE REDSTONE DEVELOR			Harold Roben, etal	372650 W. Deed	1970 Nov.	4	110:1	D AM	359 208	Lot 14 Bobwhite Addition to Lake Redstone Sub.
	LAKE REDSTONE DEVEL			Arthur I. Mangelsdorf, et	372737	1970 Nov.		4:10	PM	359	Lot 41 Canary Addition to Lake Redstone Sub.,
	LAKE REDSTONE DEVELOP	MENT CORP.		Zdzislaw Kolasa, etal	372787 W.Deed	1970 Nov.	12	10:10	AM	359 312	Lot 19 Raven Addition to Lake Redstone Sub.
	LAKE REDSTONE DEVELO	PMENT CORP.		John G. Schutz, etux	372792 W. Deed	1970 Nov.	12	1:15	PM		Lot 4 Chickadee Addition to Lake Redstone Sub., etc.
	LAKE REDSTONE DEVEL	OPMENT CORP.		Charles F. Ryter, etux	372795 W. Deed		12	2:40	PM		Lot 41 Catbird Addition to Lake Redstone Sub., etc.
July 1 1 1 1 1 1 1 1 1 1 1 1 1 1 1 1 1 1 1	LAKE REDSTONE DE VELO	PMENT CORP.		Kenneth ". Kampen, etal	372849	1970 Nov.	18	4:30	PM	359 383	Lot 29 Eagle Add to Lake Redstone Sub.
	LAKE REDSTONE DEVELO	PMENT CORP.	a page	Richard L. LeFever, etux				1:10	PM	390	Lot 1 Robin Addition to Lake Redstone Sub., etc.
	IAKE REDSTONE DEVELO	PMENT CORP.	,	Raymond E. Johnson, etux			19	1:10	PM		Lot 51 Falcon Addition to Lake Redstone Sub., etc.
	LAKE REDSTONE DEVELOR	MENT CORP.		Rudolph <sup>h</sup> uusisto	372872 W.Deed	1970 Nov.		1:05	PM	359 329	Lot 34 Oriole Add to Lake Redstone Sub., etc.
	LAKE REDSTONE DEVELOP	MENT CORP.		Ernest Pulido, Jr., etal	372873 W.Deed			1:05	PM		Lot #70 Lake Redstone (Orig) Sub.
·	LAKE REDSTONE DEVELOP	MENT CORP.	10 Barrier 10 (all 1000 - 2 to 1000 and 1000 and 1000 and 1000 and 1000 and 1000 and 1000 and 1000 and 1000 and 1000 and 1000 and 1000 and 1000 and 1000 and 1000 and 1000 and 1000 and 1000 and 1000 and 1000 and 1000 and 1000 and 1000 and 1000 and 1000 and 1000 and 1000 and 1000 and 1000 and 1000 and 1000 and 1000 and 1000 and 1000 and 1000 and 1000 and 1000 and 1000 and 1000 and 1000 and 1000 and 1000 and 1000 and 1000 and 1000 and 1000 and 1000 and 1000 and 1000 and 1000 and 1000 and 1000 and 1000 and 1000 and 1000 and 1000 and 1000 and 1000 and 1000 and 1000 and 1000 and 1000 and 1000 and 1000 and 1000 and 1000 and 1000 and 1000 and 1000 and 1000 and 1000 and 1000 and 1000 and 1000 and 1000 and 1000 and 1000 and 1000 and 1000 and 1000 and 1000 and 1000 and 1000 and 1000 and 1000 and 1000 and 1000 and 1000 and 1000 and 1000 and 1000 and 1000 and 1000 and 1000 and 1000 and 1000 and 1000 and 1000 and 1000 and 1000 and 1000 and 1000 and 1000 and 1000 and 1000 and 1000 and 1000 and 1000 and 1000 and 1000 and 1000 and 1000 and 1000 and 1000 and 1000 and 1000 and 1000 and 1000 and 1000 and 1000 and 1000 and 1000 and 1000 and 1000 and 1000 and 1000 and 1000 and 1000 and 1000 and 1000 and 1000 and 1000 and 1000 and 1000 and 1000 and 1000 and 1000 and 1000 and 1000 and 1000 and 1000 and 1000 and 1000 and 1000 and 1000 and 1000 and 1000 and 1000 and 1000 and 1000 and 1000 and 1000 and 1000 and 1000 and 1000 and 1000 and 1000 and 1000 and 1000 and 1000 and 1000 and 1000 and 1000 and 1000 and 1000 and 1000 and 1000 and 1000 and 1000 and 1000 and 1000 and 1000 and 1000 and 1000 and 1000 and 1000 and 1000 and 1000 and 1000 and 1000 and 1000 and 1000 and 1000 and 1000 and 1000 and 1000 and 1000 and 1000 and 1000 and 1000 and 1000 and 1000 and 1000 and 1000 and 1000 and 1000 and 1000 and 1000 and 1000 and 1000 and 1000 and 1000 and 1000 and 1000 and 1000 and 1000 and 1000 and 1000 and 1000 and 1000 and 1000 and 1000 and 1000 and 1000 and 1000 and 1000 and 1000 and 1000 and 1000 and 1000 and 1000 and 1000 and 1000 and 1000 and	Dorothy A. Rehak	372874 W.Deed			1:05	PM		Lot 26 Eagle Add to Lake Redstone Sub.
	LAKE REDSTONE DEVELOP	MENT CORP.	an sekala sekselikaka i sekalajuri kis kekala da patrio di s	James B.Renny, etal	372875 W.Deed		20	1:05	PM		Lot_3 Raven Add to Lake Redstone Sub.
	LAKE REDSTONE DEVELO	MENT CORP.		Burton E. Paley, etal	373031 W.Deed	1970 Dec.	2	1:20	PM	359 517	Lot 41 Goldfinch Add to Lake Redstone Sub. Parcel 216 Lake Redstone Certified.
	_LAKE_REDSTONE_DEVELO	PMENT_CORP.		Mitchell M. Tuttle, etal	W.Deed	1970 Dec	11	2:25	PM	597	Pt: SW4 NW4 Sec. 24, SE4 NE4 Sec.23, T13NR3ETn.Laval
	LAKE REDSTONE DEVELO	PMENT CORP.		Emmaneul A. Fokakis, etal	373172 W.Deed	1970 Dec.	개-	.3:10.	PM.	359` 606	Lot 41 in Eagle Add. to Lake Redstone Sub.

	FAULTLESS RECORD INDEX				n	<del></del>					H. C. MILLER CO., MILWAUKEE, Y-88757
	G	RANTOR  GIVEN NAMES A TO K	GIVEN NAMES L TO Z	GRANTEE	1. NO. OF INSTRUMENT 2. KIND OF INSTRUMENT	H	1	HOUR (			DESCRIPTION OF LANDS
	LAKE REDSTONE DEVELO	PMENT CORP.		Earl F. Henkels, etal	373173 W.Deed		14	3:10	PM	359 607	Lot 28 in Eagle Add. to Lake Redstone Sub.
	LAKE REDSTONE DEVELO	PMENT CORP.		Rupert E. Mapes, Jr., etal	373174 W.Deed .	1970 Dec.	14	3:10	PM	. 608	Lot 34 in Canary Add. to Lake Redstone Sub.
	LAKE REDSTONE DEVELO	PMENT CORP.		Earl O. Mikkelson, etal	373175 W.Deed .	1970 Dec.	14	3:10	ı	359 609	Lot 24 in Canary. Add. to Lake Redstone Sub.
	LAKE REDSTONE DEVELO	PMENT CORP.		Edward W. Peterson, etal	373176 W.Deed	1970 Dec.	14	3:10	PM		Pt:Sw4 Nw4, Sec. 24, Tl3N, R3E, Town of LaValle.
	LAKE REDSTONE DEVELO	PMENT CORP.		John W. Studham, etal	373177 W.Deed		14	3:10	PM		Lot 6 in Raven Add. to Lake Redstone Sub.
	LAKE REDSTONE DEVELO	PMENT CORP.		Russell A. Kurth, etal	373178 W.Deed	1970 Dec.		3:10	PM		Lot 72 in Lake Redstone (Original) Subdivision.
	LAKE REDSTONE DEVELO	PMENT CORP.	,	Tom W. Kline	_373274 W. Deed	1970 Dec.	23	1:45	РМ	359 _693	Lot 19 Bluebird Addition to Lake Redstone Sub.
	LAKE REDSTONE DEVELO	PMENT CORP.		Eugene G. Lange, etal	373275 W. Deed			1:45	_PI	359 _694	Lot 4 Raven Addition to Lake Redstone Sub.
	LAKE REDSTONE DEVELO	PMENT_CORP.		Henry S. Lejman, etux	373353 		30	1:30	PM		Lot 29 Magpie Add to Lake Redstone Sub. etc.
	LAKE REDSTONE DEVELO	PMENT CORP.		Albert Sponzilli, etux.	373354 W.Deed	11	30	1:30	PM		Lot 30 Magpie Add to Lake Redstone Sub. etc.
	LAKE REDSTONE DEVELO	PMENT CORP		William P. Sever, etal	373441 W.Deed	1971 Jan.	.6	1:50	PΜ		Lot 32 Cardinal Add Lake Redstone Sub., etc.
	LAKE REDSTONE DEVELO	PMENT_CORP •		Robert A. Webster, etux	373442 W.Deed	1971 Jan.		1:50	PM		ot 4 Loon Add to Lake Redstone Sub. etc.
	LAKE REDSTONE DEVELO	PMENT_CORP		Robert A. Webster, etux	373443 W.Deed	1971 Jan.	.6	1:50	PM		Lot 5 Loon Add to Lake Redstone Sub. etc.
	LAKE REDSTONE DEVELO	PMENT CORP.		F. Jean Cramer	373483 W. Deed	1971 Jan.	1 1	1:15	PM		Lot 5 Raven Addition to Lake Redstone Sub.
	LAKE REDSTONE DEVELO	PMENT CORP.		Roger L. Schluter, etal	373484 W. Deed	1971 Jan.	11	1:15	PN	. 113	
	LAKE REDSTONE DEVELOP	MENT. CORP.		John A. Woods, etux	373485 W. Deed	1971 Jan.	111	1:15	PM	360 115	Lot 52 Cardinal Addition Lake Redstone Sub. etc.
	LAKE REDSTONE DEVELO	PMENT CORP.		Milton A. Sebastian, etux		1971 Jan.	13	11:15	ΑM		Lot 30 & Pt: Lot 31 Wren Addition Lake Redstone Sub., etc.
	LAKE REDSTONE DEVELO	PMENT CORP.		Joe Gotzion, etal	374040 W.Deed		1.	11:25	ΑM	360 546	Lot 33 Cardinal Addition to Lake "edstone Sub., etc.
	LAKE REDSTONE DEVELO	PMENT CORP.		Grace L. McCardle	374103 W.Deed	1971 Mar.	5	11:15	ΑN	360 584	Lots 81,82, 83 & 84 Eagle Add to Lake Redstone Sub.
	LAKE REDSTONE DEVELO	PMENT CORP.		Richard D. Ruppel, etux	374104 W.Deed	1971 Mar.	5	11:15	AM		Lot 8 Woodpecker Add to Lake Redstone Sub. etc.
	LAKE REDSTONE DEVELO	PMENT CORP.		William C. Williams, etux		1971 Mar.	5	11:15	. AM	-360 587	Lot 15 Falcon Add to Lake Redstone Sub. etc.
	LAKE REDSTONE DEVELO	PMENT CORP.		Duane N. Dickinson, etu	374124 x W.Deed 374139	1971 Mar. 1971	8	11:35	AM	598 :	Lot 22 Lake Redstone (Orig.) Sub. Also Undivided  1/11th Int. in Out Lot A Lake Redstone Sub. (Orig.) etc.  Lot 66 Catbird Add. to Lake Redstone Sub., Also und vided
	LAKE REDSTONE DEVELO	PMENT CORP.		William H. Hensel, etal	W.Deed 374140	Mar. 1971	10	1:30	PM	611	81st interest in Lots,47,48,50,&69 Canary Add.,etc. Lot 15 in Quail Add. to Lake Redstone Sub.,also_urdivided
-	LAKE REDSTONE DEVELO	PMENT CORP.		Gary A. Van Kylen	W.Deed	Mar.	10	1:30	M	613	102nd interest in Lots 11 & 12 Mourning Dove Add. etc.
	LAKE REDSTONE DEVELO	PMENT CORP.	,	John C. Houck, etal .	374170 W.Deed.	1971 Mar.	15	2:45	P.M.	360 _632 360	Lot 20 Eagle Add to Lake Redstone Sub.
	LAKE REDSTONE DEVELO	PMENT CORP.	·	Dr. Betty J. Hagle	-374212 W•Deed	1971 Mar. 1971	17	11:45	AM	653	Lot 29 Lake Redstone (Orig) Sub. etc.  Lot 74 Goldfinch Addition to Lake Redstone Sub.,
	LAKE REDSTONE DEVELO	PMENT CORP.		Richard J. Sewnig, etal	374256 W. Deed 374260		[22]	1:35	PM		Individed 1/15th int.in:Lot 6, Outlot A, etc.
	LAKE REDSTONE DEVELO	PMENT CORP.	•	Norman G. Metz	W. Deed 374261		22	1:35	PM	-	Lot 25 Eagle Addition to Lake Redstone Sub.,
	LAKE REDSTONE DEVELOP	MENT CORP.		Donald W. Stoller; etux	W. Deed 374306			1:35	PM		Lot 17 Kingfisher Addition to Lake Redstone Sub. Lot 68 Catbird Addition to Lake Redstone Sub. Undivided
	LAKE REDSTONE DEVELO	PMENT CORP.		Edgar Vellever .	W. Deed 374330			11:00	AM	. 716 360	Minkxinxxinxxioxkxxhixxhdyxhdyxhdyxhdxxxxxxxxxxxxxxxxxxxx
	LAKE REDSTONE DEVELOP	MENT CORP.		Joseph P. Wergin, etux	Land Cont. 374343			8:30	AM	729	Lot 45 in Mourning Dove Add to Lake Redstone Sub.etc.
	.LAKE REDSTONE DEVELO	PMENT CORP.		Robert D. Weir, etux.	W. Deed 374344			2:05	PM	738 360	Lot 7 Mockingbird Addition to Lake Redstone Bub., etc.
	LAKE REDSTONE DEVELO	PMENT CORP.		Thomas O. Haas, etux	W. Deed. 374413	Mar. 1971	29	2:05	PM	361	Lot 29 & 30 Bunting Addition to Lake Redstone Sub., etc.
	LAKE REDSTONE DEVELO	PMENT CORP.		Jesse Duarte, etal	W. Deed 374625	1971.		3:35	H	361	Lot 10 Bobwhite Addition to Lake Redstone Subdivision.
	LAKE REDSTONE DEVELO	PMENT CORP.		Albert D. Alt, etux	₩•Deed 374632	1971		1:25		361	Lot 53 Cardinal Add to Lake Redstone Sub. etc.
	LAKE REDSTONE DEVELOP			Lynn W. Shoemaker, etal	W.Deed. 374633	Apr. 1971		4:15 F		361.	Lot #52 Lake Redstone (Orig) Sub. etc.
	LAKE REDSTONE DEVELO	PMENT CORP.		Vincent E. King, etux.	W.Deed 374634	Apr. 1971	1 1	կ։15 բ	- 1	361	Lot 11 Quail Add to Lake Redstone Sub. etc.
	LAKE REDSTONE DEVELO			Donald A. Couvia, etux	W.Deed 374699	1971		4:15	1	361	Lot 68 Goldfinch Add to Lake Redstone Sub., etc.
	LAKE REDSTONE DEVELO	-		Kenneth H. Hoover, etux	W. Deed 374700	1971		8:40	п	361	Lot 55 Cardinal Addition to Lake Redstone Sub., etc.
	LAKE REDSTONE DEVELO			Kenneth E. Simonsen, etux	W. Deed.	1971		8:40	- 1	361	Lot 59 Eagle Addition to Lake Redstone Sub., etc.
)."    }	LAKE REDSTONE DEVELOP		-	Joseph A. Fallico	W. Deed 374729 W. Deed	Apr. 1971 Apr.	1 1	1:55 1:55	- 11	361	Lot 77 Eagle Addition to Lake Redstone Sub., etc.
<b>'</b> • •	•				374765	1971				361	arcel 217 Lake Redstone Certified. Pt: Swa NwaSec.
. 1	LAKE REDSTONE DEVELOP			Rolley C. Bateman, etux	W.Deed 374861 W. Deed	Apr. 1971 May	1 1	8:30 . 1:15	l	361	Lot 9 Kingfisher Addition to Lake Redstone Sub.,
, . N	LAKE REDSTONE DEVELO	5 A TAN SIN F F - 3 M		Thomas R. Anderson, etux	374862 W. Deed	1971 May		1:15		361	Lot 31 Kingfisher Addition to Lake Redstone Sub.,
	LAKE REDSTONE DEVELO			Donald D. Haskin, etux	374863 W. Deed	1971 May		1:15		361	Lot 2 Bluebird Addition to Lake Redstone Sub.
	LAKE REDSTONE DEVELO			Thomas S. Juull	374864 W. Deed	<u> </u> 1973	4	1:15		361	Lot 67 Canary Addition to Lake Redstone Sub.
3,1	The state of the state of the state of the state of the state of the state of the state of the state of the state of the state of the state of the state of the state of the state of the state of the state of the state of the state of the state of the state of the state of the state of the state of the state of the state of the state of the state of the state of the state of the state of the state of the state of the state of the state of the state of the state of the state of the state of the state of the state of the state of the state of the state of the state of the state of the state of the state of the state of the state of the state of the state of the state of the state of the state of the state of the state of the state of the state of the state of the state of the state of the state of the state of the state of the state of the state of the state of the state of the state of the state of the state of the state of the state of the state of the state of the state of the state of the state of the state of the state of the state of the state of the state of the state of the state of the state of the state of the state of the state of the state of the state of the state of the state of the state of the state of the state of the state of the state of the state of the state of the state of the state of the state of the state of the state of the state of the state of the state of the state of the state of the state of the state of the state of the state of the state of the state of the state of the state of the state of the state of the state of the state of the state of the state of the state of the state of the state of the state of the state of the state of the state of the state of the state of the state of the state of the state of the state of the state of the state of the state of the state of the state of the state of the state of the state of the state of the state of the state of the state of the state of the state of the state of the state of the state of the state of the state of the state of the s	TAMES TO COMPANY	And Andrew St. No. of State of State of State of State of State of State of State of State of State of State of State of State of State of State of State of State of State of State of State of State of State of State of State of State of State of State of State of State of State of State of State of State of State of State of State of State of State of State of State of State of State of State of State of State of State of State of State of State of State of State of State of State of State of State of State of State of State of State of State of State of State of State of State of State of State of State of State of State of State of State of State of State of State of State of State of State of State of State of State of State of State of State of State of State of State of State of State of State of State of State of State of State of State of State of State of State of State of State of State of State of State of State of State of State of State of State of State of State of State of State of State of State of State of State of State of State of State of State of State of State of State of State of State of State of State of State of State of State of State of State of State of State of State of State of State of State of State of State of State of State of State of State of State of State of State of State of State of State of State of State of State of State of State of State of State of State of State of State of State of State of State of State of State of State of State of State of State of State of State of State of State of State of State of State of State of State of State of State of State of State of State of State of State of State of State of State of State of State of State of State of State of State of State of State of State of State of State of State of State of State of State of State of State of State of State of State of State of State of State of State of State of State of State of State of State of State of State of State of State of State of State of State of State of State of State of	Literated De . VUULL		120		(			

	FAULTLESS RECORD INDEX	RANTOR	1	GRANTEE	1. NO. OF INSTRUMENT 2. KIND OF INSTRUMENT			ECEPTION	1. BOOK 2. PAGE	DESCRIPTION OF LANDS
	SURNAME	GIVEN NAMES A TO K	GIVEN NAMES L TO Z		374865	1971	DAY	HOUR PAR	361	·
📗	LAKE REDSTONE DEVEL	PMENT CORP.		Joseph V. Kotas, etux	W. Deed 374866	May 1971	3	1:15 PM		Lots 65 & 66 Eagle Addition to Lake Redstone Sub., et Lot 40 Bluebird Addition to Lake Redstone Sub. Also
essources where the second of the second of the second of the second of the second of the second of the second of the second of the second of the second of the second of the second of the second of the second of the second of the second of the second of the second of the second of the second of the second of the second of the second of the second of the second of the second of the second of the second of the second of the second of the second of the second of the second of the second of the second of the second of the second of the second of the second of the second of the second of the second of the second of the second of the second of the second of the second of the second of the second of the second of the second of the second of the second of the second of the second of the second of the second of the second of the second of the second of the second of the second of the second of the second of the second of the second of the second of the second of the second of the second of the second of the second of the second of the second of the second of the second of the second of the second of the second of the second of the second of the second of the second of the second of the second of the second of the second of the second of the second of the second of the second of the second of the second of the second of the second of the second of the second of the second of the second of the second of the second of the second of the second of the second of the second of the second of the second of the second of the second of the second of the second of the second of the second of the second of the second of the second of the second of the second of the second of the second of the second of the second of the second of the second of the second of the second of the second of the second of the second of the second of the second of the second of the second of the second of the second of the second of the second of the second of the second of the second of the second of the second of the second of the second of the second of	LAKE REDSTONE DEVEL	OPMENT CORP.		Phillip F. Scallon, etal	W. Deed 374867	May 1971	3	1:15 P	399 361	
	LAKE REDSTONE DEVEL	OPMENT CORP.,		Kenneth F. Snodgrass, etu		May 1971	3	1:15 P	40 <b>1</b>	ot 8 Owl Addition to Lake Redstone Sub., etc.
	LAKE REDSTONE DEVEL	PMENT CORP,		Henry J. Gruthusen, etal	W. Deed 374951	May 1971	6	10:15AM	463	Lot 41 Chickadee Addition to Lkae Redstone Sub., etc
	LAKE REDSTONE DEVEL	OPMENT CORP.		Harold M. Opitz, etux	W. Deed 374952		6	10:15 A	1465 361	Lot 1 Loon Addition to Lake Redstone Sub., etc.
	LAKE REDSTONE DEVEL	PMENT_CORP.		Frank J. York, etux	W. Deed 375039	May 1971	.6	10:15 A	467	Lot 33 Canary Addition to Lake Redstone Sub.,
	LAKE REDSTONE DEVEL	OPMENT CORP,		Nelson B. Johnson, etux	W. Deed 375040	May 1971	11	1:10 P	535 361	Lot 36 ChickadeeAddition to Lake Redstone Sub., etc
	LAKE REDSTONE DEVEL	PMENT CORP.		George H. Nawrot, etux	W. Deed 375157	May 1971	11	1:10 P	537 361	Lot 4 Heron Addition Lake Redstone Sub., etc.
	LAKE REDSTONE DEVEL		Market of the first of the section of the section of the section of	Eugene G. Henke, etux	Land Cont. 375231	May 1971	19	1:15 PM	361	Lot 7 Heron Add Lake Redstone Sub. etc.
	LAKE REDSTONE DEVEL	OPMENT CORP.		Robert M. Wojtas, etux	W.Deed 375563_		211	3:05 PM	695 362	Lot 23 Falcon Add to Lake Redstone Sub. etc.
TO AND ADDRESS OF THE PROPERTY OF THE PROPERTY OF THE PROPERTY OF THE PROPERTY OF THE PROPERTY OF THE PROPERTY OF THE PROPERTY OF THE PROPERTY OF THE PROPERTY OF THE PROPERTY OF THE PROPERTY OF THE PROPERTY OF THE PROPERTY OF THE PROPERTY OF THE PROPERTY OF THE PROPERTY OF THE PROPERTY OF THE PROPERTY OF THE PROPERTY OF THE PROPERTY OF THE PROPERTY OF THE PROPERTY OF THE PROPERTY OF THE PROPERTY OF THE PROPERTY OF THE PROPERTY OF THE PROPERTY OF THE PROPERTY OF THE PROPERTY OF THE PROPERTY OF THE PROPERTY OF THE PROPERTY OF THE PROPERTY OF THE PROPERTY OF THE PROPERTY OF THE PROPERTY OF THE PROPERTY OF THE PROPERTY OF THE PROPERTY OF THE PROPERTY OF THE PROPERTY OF THE PROPERTY OF THE PROPERTY OF THE PROPERTY OF THE PROPERTY OF THE PROPERTY OF THE PROPERTY OF THE PROPERTY OF THE PROPERTY OF THE PROPERTY OF THE PROPERTY OF THE PROPERTY OF THE PROPERTY OF THE PROPERTY OF THE PROPERTY OF THE PROPERTY OF THE PROPERTY OF THE PROPERTY OF THE PROPERTY OF THE PROPERTY OF THE PROPERTY OF THE PROPERTY OF THE PROPERTY OF THE PROPERTY OF THE PROPERTY OF THE PROPERTY OF THE PROPERTY OF THE PROPERTY OF THE PROPERTY OF THE PROPERTY OF THE PROPERTY OF THE PROPERTY OF THE PROPERTY OF THE PROPERTY OF THE PROPERTY OF THE PROPERTY OF THE PROPERTY OF THE PROPERTY OF THE PROPERTY OF THE PROPERTY OF THE PROPERTY OF THE PROPERTY OF THE PROPERTY OF THE PROPERTY OF THE PROPERTY OF THE PROPERTY OF THE PROPERTY OF THE PROPERTY OF THE PROPERTY OF THE PROPERTY OF THE PROPERTY OF THE PROPERTY OF THE PROPERTY OF THE PROPERTY OF THE PROPERTY OF THE PROPERTY OF THE PROPERTY OF THE PROPERTY OF THE PROPERTY OF THE PROPERTY OF THE PROPERTY OF THE PROPERTY OF THE PROPERTY OF THE PROPERTY OF THE PROPERTY OF THE PROPERTY OF THE PROPERTY OF THE PROPERTY OF THE PROPERTY OF THE PROPERTY OF THE PROPERTY OF THE PROPERTY OF THE PROPERTY OF THE PROPERTY OF THE PROPERTY OF THE PROPERTY OF THE PROPERTY OF THE PROPERTY OF THE PROPERTY OF THE PROPERTY OF THE PROPERTY OF THE PROPERTY OF THE PROPERTY OF THE PROPERTY OF THE PROPERTY OF THE PROPERTY OF THE PROPERTY	_ LAKE REDSTONE DEVE	LOPMENT CORP.	Campania Companyone Companyon (Companyon)	Thomas F. Price, etux	W. Deed 375564		9	1:30 PM	219	Lot 26 Catbird Addition Lake Redstone Sub., etc.
	LAKE REDSTONE DEVELO	PMENT CORP.		Virgil L. Elmer, etux	W. Deed 375630	June 1971		1:30 PM	221 362_	Lot 48 Mourning Dove Addition Lake Redstone Sub., etc
	LAKE REDSTONE DEVELOR			John W. Ford, etux	W. Deed	June 1971		.11:20_A	362	Lot 90 Goldfinch Addition to Lake Redstone Sub., etc
. I control and a control of the control of the control of the control of the control of the control of the control of the control of the control of the control of the control of the control of the control of the control of the control of the control of the control of the control of the control of the control of the control of the control of the control of the control of the control of the control of the control of the control of the control of the control of the control of the control of the control of the control of the control of the control of the control of the control of the control of the control of the control of the control of the control of the control of the control of the control of the control of the control of the control of the control of the control of the control of the control of the control of the control of the control of the control of the control of the control of the control of the control of the control of the control of the control of the control of the control of the control of the control of the control of the control of the control of the control of the control of the control of the control of the control of the control of the control of the control of the control of the control of the control of the control of the control of the control of the control of the control of the control of the control of the control of the control of the control of the control of the control of the control of the control of the control of the control of the control of the control of the control of the control of the control of the control of the control of the control of the control of the control of the control of the control of the control of the control of the control of the control of the control of the control of the control of the control of the control of the control of the control of the control of the control of the control of the control of the control of the control of the control of the control of the control of the control of the control of the control of the control of the control of the con	LAKE REDSTONE DEVELOP	17 person in graphic days and a second contract and and		Michael J. Fitzgerald, et	375632	June		11:20AM	362	Lot 28 Canary Addition Lake Redstone Sub.
	LAKE REDSTONE DEVELOR	PMENT CORP.		Harry J. Becher, etal	W. Deed 375633_	1971			<del> </del>	Lot 23 Lake Redstone (Original) Sub., etc.
The state of the state of the state of the state of the state of the state of the state of the state of the state of the state of the state of the state of the state of the state of the state of the state of the state of the state of the state of the state of the state of the state of the state of the state of the state of the state of the state of the state of the state of the state of the state of the state of the state of the state of the state of the state of the state of the state of the state of the state of the state of the state of the state of the state of the state of the state of the state of the state of the state of the state of the state of the state of the state of the state of the state of the state of the state of the state of the state of the state of the state of the state of the state of the state of the state of the state of the state of the state of the state of the state of the state of the state of the state of the state of the state of the state of the state of the state of the state of the state of the state of the state of the state of the state of the state of the state of the state of the state of the state of the state of the state of the state of the state of the state of the state of the state of the state of the state of the state of the state of the state of the state of the state of the state of the state of the state of the state of the state of the state of the state of the state of the state of the state of the state of the state of the state of the state of the state of the state of the state of the state of the state of the state of the state of the state of the state of the state of the state of the state of the state of the state of the state of the state of the state of the state of the state of the state of the state of the state of the state of the state of the state of the state of the state of the state of the state of the state of the state of the state of the state of the state of the state of the state of the state of the state of the state of the state of the s	LAKE REDSTONE DEVELOP			Lyle W. Fish, etux	W. Deed	June	- 1	11:20 A	11	
AND THE RESIDENCE OF THE PROPERTY OF THE PROPERTY OF THE PROPERTY OF THE PROPERTY OF THE PROPERTY OF THE PROPERTY OF THE PROPERTY OF THE PROPERTY OF THE PROPERTY OF THE PROPERTY OF THE PROPERTY OF THE PROPERTY OF THE PROPERTY OF THE PROPERTY OF THE PROPERTY OF THE PROPERTY OF THE PROPERTY OF THE PROPERTY OF THE PROPERTY OF THE PROPERTY OF THE PROPERTY OF THE PROPERTY OF THE PROPERTY OF THE PROPERTY OF THE PROPERTY OF THE PROPERTY OF THE PROPERTY OF THE PROPERTY OF THE PROPERTY OF THE PROPERTY OF THE PROPERTY OF THE PROPERTY OF THE PROPERTY OF THE PROPERTY OF THE PROPERTY OF THE PROPERTY OF THE PROPERTY OF THE PROPERTY OF THE PROPERTY OF THE PROPERTY OF THE PROPERTY OF THE PROPERTY OF THE PROPERTY OF THE PROPERTY OF THE PROPERTY OF THE PROPERTY OF THE PROPERTY OF THE PROPERTY OF THE PROPERTY OF THE PROPERTY OF THE PROPERTY OF THE PROPERTY OF THE PROPERTY OF THE PROPERTY OF THE PROPERTY OF THE PROPERTY OF THE PROPERTY OF THE PROPERTY OF THE PROPERTY OF THE PROPERTY OF THE PROPERTY OF THE PROPERTY OF THE PROPERTY OF THE PROPERTY OF THE PROPERTY OF THE PROPERTY OF THE PROPERTY OF THE PROPERTY OF THE PROPERTY OF THE PROPERTY OF THE PROPERTY OF THE PROPERTY OF THE PROPERTY OF THE PROPERTY OF THE PROPERTY OF THE PROPERTY OF THE PROPERTY OF THE PROPERTY OF THE PROPERTY OF THE PROPERTY OF THE PROPERTY OF THE PROPERTY OF THE PROPERTY OF THE PROPERTY OF THE PROPERTY OF THE PROPERTY OF THE PROPERTY OF THE PROPERTY OF THE PROPERTY OF THE PROPERTY OF THE PROPERTY OF THE PROPERTY OF THE PROPERTY OF THE PROPERTY OF THE PROPERTY OF THE PROPERTY OF THE PROPERTY OF THE PROPERTY OF THE PROPERTY OF THE PROPERTY OF THE PROPERTY OF THE PROPERTY OF THE PROPERTY OF THE PROPERTY OF THE PROPERTY OF THE PROPERTY OF THE PROPERTY OF THE PROPERTY OF THE PROPERTY OF THE PROPERTY OF THE PROPERTY OF THE PROPERTY OF THE PROPERTY OF THE PROPERTY OF THE PROPERTY OF THE PROPERTY OF THE PROPERTY OF THE PROPERTY OF THE PROPERTY OF THE PROPERTY OF THE PROPERTY OF THE PROPERTY OF THE PROPERTY OF THE PROPERTY OF THE PROPERTY OF THE PROPERTY OF THE PROPE	LAKE REDSTONE DEVELOP	MENT CORP.		Donald G. Ennis, etux	375634 W. Deed 375635	June 1971	15	11:20 AM	11	Lot 41 Bunting Addition Lake Redstone Sub., etc.
C. COMMITTER S. S. STANSON, CONTRACTOR S. S.	LAKE REDSTONE DEVELO	PMENT CORP.		Kenneth E. Hoover, etux	375635 W. Deed 375690	June   1971		11:20 A	362	Lot 11 Owl Addition Lake Redstone Sub., etc.  Lot 66 Cardinal Addition to Lake Redstone Sub., an
The same and the same same and the same of the same of the same of the same of the same of the same of the same of the same of the same of the same of the same of the same of the same of the same of the same of the same of the same of the same of the same of the same of the same of the same of the same of the same of the same of the same of the same of the same of the same of the same of the same of the same of the same of the same of the same of the same of the same of the same of the same of the same of the same of the same of the same of the same of the same of the same of the same of the same of the same of the same of the same of the same of the same of the same of the same of the same of the same of the same of the same of the same of the same of the same of the same of the same of the same of the same of the same of the same of the same of the same of the same of the same of the same of the same of the same of the same of the same of the same of the same of the same of the same of the same of the same of the same of the same of the same of the same of the same of the same of the same of the same of the same of the same of the same of the same of the same of the same of the same of the same of the same of the same of the same of the same of the same of the same of the same of the same of the same of the same of the same of the same of the same of the same of the same of the same of the same of the same of the same of the same of the same of the same of the same of the same of the same of the same of the same of the same of the same of the same of the same of the same of the same of the same of the same of the same of the same of the same of the same of the same of the same of the same of the same of the same of the same of the same of the same of the same of the same of the same of the same of the same of the same of the same of the same of the same of the same of the same of the same of the same of the same of the same of the same of the same of the same of the same of the same of the same of the same of	LAKE REDSTONE DEVELO	PMENT CORP.		George H. McAleer, etux	W. Deed 375694_	June 1971	18	11:00 A	362	undivided 1/8th interest in Out Lot C Cardinal Add &
,	LAKE REDSTONE DEVELO		,	Clyde E. Smith, etux	W. Deed 375695	1971		1:30 PM	362	Lot 87 Goldfinch Addition Lake Redstone Sub., etc.
	LAKE REDSTONE DEVELO			Judith L. Doherty	W. Deed 375696	1971		.1:30 PM	36	Lot 60 Canary Addition Lake Redstone Sub., etc.
	LAKE REDSTONE DEVELO			Cefford Riberich, etal	W. Deed 375697	1971		1:30 PM	36	Lots 48 & 49 Eagle Add. Lake Redstone Sub., etc.
	LAKE REDSTONE DEVELO			Steven A. Psaris, etux	W. Deed 375698	June 1	`	1:30 PM	36	Lot 4 Mockingbird Add. Lake Redstone Sub., etc.
The control of the control of the control of the control of the control of the control of the control of the control of the control of the control of the control of the control of the control of the control of the control of the control of the control of the control of the control of the control of the control of the control of the control of the control of the control of the control of the control of the control of the control of the control of the control of the control of the control of the control of the control of the control of the control of the control of the control of the control of the control of the control of the control of the control of the control of the control of the control of the control of the control of the control of the control of the control of the control of the control of the control of the control of the control of the control of the control of the control of the control of the control of the control of the control of the control of the control of the control of the control of the control of the control of the control of the control of the control of the control of the control of the control of the control of the control of the control of the control of the control of the control of the control of the control of the control of the control of the control of the control of the control of the control of the control of the control of the control of the control of the control of the control of the control of the control of the control of the control of the control of the control of the control of the control of the control of the control of the control of the control of the control of the control of the control of the control of the control of the control of the control of the control of the control of the control of the control of the control of the control of the control of the control of the control of the control of the control of the control of the control of the control of the control of the control of the control of the control of the control of the control of the control of the co	· · · · · · · · · · · · · · · · · · ·			Wayne R. Johansen, etux	W. Deed 375917	1971		1:30 PM	362	Lot 32 Goldfinch Add. Lake Redstone Sub., etc. Lot 21 Catbird Addition to Lake Redstone Sub., etc.
	LAKE REDSTONE DEVELO			Joseph M. Barina, Sr., e	376013	July 1971		8:35 AM	362	Total Color Bodgetone Sub
	LAKE REDSTONE DEVELO			W.Duane Dodd, etux	W.Deed376014	July 1971	. 6	1:55 PM	362	Lot 64 Mourning Dove Add to Lake Redstone Sub.
Mary day and y 1 d a man	LAKE REDSTONE DEVELO			Roy Edgerton, etal Robert E. Hansberry, etux	W.Deed 376015-	July 1971	6		362_	Lot 17 Bobwhite Add to Lake Redstone Sub.  Lot 19 Kingfisher Add to Lake Redstone Sub.
	LAKE REDSTONE DEVELOR			Walter J. Zimbrich, etux	W.Deed 376016 W.Deed	July 1971 July		1:55 PM	362	Lot 19 kinglisher Add to Lake Redstone Sub.etc.
	_LAKE_REDSTONE DEVELO			Wesley A. Wilson, etux	376099 W. Deed	1971	و	2:35 PM	.362	Lot 36 Kingfisher Addition Lake Redstone Sub.
	LAKE REDSTONE DEVELO		i Meriaku i Sultindak ki esperjetenda je da de uzuket en 	Donald D. Todd, etux	376100 W. Deed	1971 July	او	2:35 PM	362	Lot 24 Mockingbird Add. to Lake Redstone Sub.
	LAKE REDSTONE DEVELOR	_		Wayne J. Viktora, etux	376101 W. Deed	1971 July	وا	2:35 PM	362	
	LAKE REDSTONE DEVELO			Richard Sellini, etux	376102 W. Deed	1971 July	او	2:35 F	1	Lot 52 Kingfisher Addition to Lake Redstage Sub.
	LAKE REDSTONE DEVELO	•		Klaus D. Backwinkel, etux	376206	971 July			363	
	LAKE REDSTONE DEVELOR		.,,	Duane L. Gardner, etux	376207 W. Deed	1971	İ	10:50 A	363	Dove Lot 19 Mourning/Add. Lake Redstone Sub., etc.
	LAKE REDSTONE DEVELO			Conrad P. Herold, etux	376208 W. Deed	1971		10:50 A	363	1
	LAKE REDSTONE DEVELO			Richard F. Hershner, etu	376209	1971	Ī	10:50 A	363	Parcel 204 - Lake Redstone Certified Pt: SW-NW-
	LAKE REDSTONE DEVELO		•	Joseph D. Mosler, etux	376210 W. Deed	1971		10:50 A	363	Lot 17 Woodpecker Addition Lake Redstone Sub., etc.
	LAKE REDSTONE DEVELOR			Stanley J. Swiatek, etux	376211	1971 July	15	10:50 A	∥36 M 51	Lot 51 Mourning Dove Add. Lake Redstone Sub., etc.
2	LAKE REDSTONE DEVELOP			Gerald L. Werbach. etux	376308 W-Deed	1971	10	1:55 PM	363	Lots 1 % 3 Falcon Add to Lake Redstone Sub. etc.
	LAKE REDSTONE DEVELOR	MENT CORP.		Larry R. Zirk, etal	376487 W.Deed	1971 July		2:40 PM	363	
	LAKE REDSTONE DEVELOP	MENT CORP.		Roswitha L. Mix	376635 W.Deed	1971		11:4CAM	363	Lot 10Bunting Add Lake Redstone Sub. etc.
	LAKE REDSTONE DEVELOP			James 1. Murty, etux	376636 W.Deed	1971 Aug.		11:40 A	363_	Lot 34 Cardinal Add Lake Redstone Sub. etc.
	LAKE REDSTONE DEVELOP	MENT CORP.		Ralph E.Sippy etux	_376637 W.Deed		4	11:40 A	363_ 386_	Lot 31 Magpie Add Lake Redstone Sub. etc.
	LAKE REDSTONE DEVELOP	MENT CORP.		Rôbert E. Westrand, etux	_376638 W.Deed	1971 Aug.	- 1	11:110 AM	363	Lot 12 Bunting Add Lake Redstone Sub. etc.
	LAKE REDSTONE DEVELOP	MENT_CORP.		Clinton R. West, etux	376641 W.Deed		_4	1:45 PM	363	Lot 20 Bunting Add Lake Redstone Sub. etc.
	LAKE_REDSTONE_DEVELOP	MENT_CORP.		Casimir_SFulara, etux	376745 W.Deed	1971 Aug.	10_	3:35 PM	363 451	Lot 10 Goldfinch Add Lake Redstone Sub
							·	·		<u> </u>

160-X

	FAULTLESS RECORD INDEX	RANTOR			1	DATE	OF R	RECEPTIO	N	, 2004	H. C. MILLER CO., MILWAUKEE Y-88757
	SURNAME	GIVEN NAMES A TO K	GIVEN NAMES L TO Z	GRANTEE	1. NO. OF INSTRUMENT 2. KIND OF INSTRUMENT	<del> </del>	DAY	HOUR	PART OF DAY	1. BOOK 2. PAGE	DESCRIPTION OF LANDS
	LAKE REDSTONE DEVELO	OPMENT CORP.		JosephiD. Mosier, etux	376932 W. Deed 376933	1971 Aug. 1971	20	1:25	PM	_363 _563 _363	Lot 17 Woodpecker Addition to Lake Redstone Sub, etc.
	LAKE REDSTONE DEVELO	MENT CORP.		Thomas H. Brown, Etal	W. Deed	Aug.	20	1:25	PM	565	Lot 68 Cardinal Addition to Lake Redstone Sub., etc.
	LAKE REDSTONE DEVELO	PMENT CORP.		Henry Findora, etux	376934_ W. Deed 377088	1971 Aug. 1971	20	1:25	P	363 4 567 363	Lot 69 Cardinal Addition to Lake Redstone Sub., etc.
	LAKE REDSTONE DEVELO	MENT CORP.		Donald C. Ankebrant, etu: Branigar Lake		Aug. 1971		2:05	PM.	. 687 364	Lot 21 Bob-O-Link Add. Lake Redstone Sub., etc.  Lot 30 in Mourning Dove Addition to Lake Redstone
_	LAKE REDSTONE DEVELO	MENT CORP.		Properties of Wisconsin, In	c. W. Deed	Sept.	1	1:20	PM	21	Subdivision, etc.
	LAKE REDSTONE DEVELO	MENT CORP.		Branigar Lake Properties of Wisconsin, Inc.	377257 W.Deed.	1971 Sept.	8	8:30	AM	364 103 364	Lot 17 Cardinal Add to Lake Redstone Sub.  Lot 59 in Falcon Addition to Lake Redstone
٠.,	LAKE REDSTONE DEVELO	PMENT CORP.		Donald W. Daly, etux Branigar Lake	377337 W. Deed 377362	Sept.		1:20	PM	176 <sup>4</sup>	Subdivision, etc Lot 22 Meadowlark Addition to Lake Redstone
	LAKE REDSTONE DEVELOR	MENT CORP.		Properties of Wisconsin, Inc				8:30	AM		Subdivision, etc.
	LAKE_REDSTONE_DEVELO	PMENT CORP.		John J. Coudek, etux	W.Deed 377481		20	2:05 P	M.		Lot #5 Mourning Dove Add Lake Redstone Sub.
	LAKE REDSTONE DEVELO	PMENT CORP.		James E. Garry, etal	W.Deed 377482		20	2:05	PM_	283	Lot 12 Jay And Lake Redstone Sub.
* 172	LAKE REDSTONE DEVELO	PMENT_CORP	·	Edward J. Michaelis, etux	W.Deed	Sept	20	2:05	PM.	284	Lot 11 Kingfisher Add Lake dedstone Sub.
••	LAKE REDSTONE DEVELO	PMENT CORP.		Gwendolyn L. O'Halloran	377483 W. Deed	1971 Sept	20	2:05	PM.	285	Lot 16 Kingfisher Add Lake Redstone Sub.
	LAKE REDSTONE DEVELO	PMENT CORP.		George L. Peacock, etux	377484	1971 Sept	20	2:05_	PM	286	Lot #62 Chickadee Add Lake Redstone Sub.
	LAKE REDSTONE DEVELO	PMENT CORP.		Frank Populorum, etux	377485		20_	2:05	PM	364 287	Lot #51 Chickadee Add Lake Redstone Sub.
	LAKE REDSTONE DEVELO	PMENT CORP.		John G. Valente, etux	3771,86 W.Deed		20	2:05	PM	364 288	Lot 11 Goldfinch Add to Lake Redstone Sub.
	LAKE REDSTONE DEVELO	PMENT CORP.		Walter F. Trachsel, etux	377558 W. Deed.	1971 Sept.	22	1:15	PM	364 345	Lot 46 Mourning Dove Add. Lake Redstone Sub., etc.
	LAKE_REDSTONE_DEVELO	FMENT CORP.		Theodore F. Steele, etal	377714— W.Deed	1971 Sept.	30	1:25	PM	364 497	Lot 77 Goldfinch Add to Lake Redstone Sub. etc.
	LAKE REDSTONE DEVELO			Walter C. Kohlhoff, etux	377715	1971		1:25		364_	Lot 58 Falcon Add Lake Redstone Sub. etc.
	LAKE REDSTONE DEVELO	1		Edward J. Wojtal	377761 W.Deed	41 '		1:25		364	Lot 12 Kingfisher Add to Lake Redstone Sub.
	LAKE REDSTONE DEVELO			Robert P. Smith, etux	377867 W.Deed	1971 Oct.		1:30		364	Lot 18 Falcon Add Lake Redstone Sub. etc.
	LAKE REDSTONE DEVELOR			Branigar Lake Properties of Wisconsin, Inc.	377998_ W.Deed	1971- Oct.	-	.8:30		365	Lot #3 Loon Add Lake Redstone Sub. etc.
	LAKE REDSTONE DEVELOR			berwyn Hundertmark	378128	1971		1:10		365	Lot 17 Catbird Add Lake Redstone Sub. etc.
.	LAKE REDSTONE DEVELOR	İ	•	Anthony Alvarez, etux	378175	1971 Oct.		11:00		365	Lot 16 Bobwhite Add to Lake Redstone Sub.
-			,		378176	1971				365	1 - 1 - 1 - 1 - 1 - 1 - 1 - 1 - 1 - 1 -
	LAKE REDSTONE DEVELO			Erwin E. Becker etux	W.Deed 378177	1971	1 1	11:00		365	Lot 46 Chickadee Add Lake Redstone Sub.
.	LAKE REDSTONE DEVELOR			William T. Bennison, etux	378178	1971		11:00		365	Lot 30 Bluebird Add to Lake Redstone Sub.
	LAKE REDSTONE DEVELOR			Roderick L. Carlson, etux	1	0ct. 1971		11:00		365	Lot 64 Cathird Add to Lake Redstone Sub. etc. Pt: Swa Nwa, Nwa Swa Sec. 24, NEW SEW Sec. 23, T13N-R3E Tn Lavalle
	LAKE REDSTONE DEVELOR			Rudolf W. Link, etux		0ct.		11:00		182 365	Lot 210 Certified Add Lake Redstone Sub.
!!	LAKE REDSTONE DEVELOP	MENT CORP		Fred H. Koenecke, etux	378181	1971		11:00		365	Lot 32 Bluebird Add Lake Redstone Sub.
	LAKE REDSTONE DEVELOP			James b. O'Brien, Jr.etal	378182	Oct. 1971		11:00	1 1	365	Lot 19 Chickadee Add to Lake Redstone Sub., etc.
"	LAKE REDSTONS DEVELOP			Clarence J. Pattock, etux	378183	1971		11:00		365	Lot 26 Bluebird Add Lake Redstone Sub.
	LAKE REDSTONE DEVELOP			Kenneth A. Roedger, etux	378184	Oct. 2				-365	Lot 42 Chickadee Add to Take Redstone Sub. etc.
·	LAKE REDSTONE DEVELOP	•		Rudy R. Wucherer, etux	378212	1971		11:00		365	Lot 57 Chickadee Add to Lake Redstone Sub.
.	LAKE REDSTONE DEVELO		·	Norbert J. Bartnicki, etux	378213	0ct.		1:10		365.	Lot 24 Falcon Add Lake Redstone Sub. etc.
	LAKE REDSTONE DEVELOR			L.A.Nypaard	W.Deed 378233	1971		1:10		365	Lot 76 Eagle Add Lake Redstone Sub. etc.
	LAKE REDSTONE DEVELO			John H. Bogatitus, etux	W.Deed 378231	0ct. 1971		1:05		365	Lot 28 Bunting Add to Lake Redstone Sub., etc.
	LAKE REDSTONE DEVELO			Louis L. Deutsch, etux	W.Deed 378235	1971		1:05		365	Lot 45 Falcon Add Lake Redstone Sub. etc.
	LAKE REDSTONE DEVELO			M.Kathleen Towslee Haynes	W.Deed 378236	0ct.		1:05		. 365	Lot 54 Eagle Add to Lake Redstone Sub. etc.
	LAKE REDSTONE DEVELO			Jorgen E. Herum, etux	W.Deed. 378237	0ct. 1971		1:05		365	Lot 47 Goldfinch Add Lake Redstone Sub.
	LAKE REDSTONE DEVELO			Alfred R. Jolly, etux	₩.Deed. 378238	Oct. 1971		1:05		365	Lot 15 Eagle Add to Lake Redstone Sub.
~	LAKE REDSTONE DEVELO			Alfred .d. Jolly, etux	W.Deed 378239	Oct. 1971	_28	1:05	РМ	21 <sub>1</sub> 5	Lot 57 Falcon Add to Lake Redstone Sub. etc.
	LAKE REDŞTONE.DEVELO	PMENT CORP.	, .	Ralph T. Lambert, etux	W.Deed 378240		28	1:05	PM	247 365	Lot 50 Falcon Add Lake Redstone Sub. etc.
	LAKE REDSTONE DEVELO	İ		George H. Newman, etux.	W.Deed 378259	0ct. 1971	.  -	1:05		365	Lot 88 Goldfinch Add Lake Redstone Sub. etc.
	LAKE REDSTONE DEVELOR		/	Kenneth H. Hoover, etux	W. Deed 378260	0ct.	29	l	1 1	365	
	LAKE REDSTONE DEVELOR			Joseph J. Taylor, etal.	W. Deed 378261	] 1971	.		F	365	Lots 75 & 76 Goldfinch Add. Lake Redstone Sub., etc.
	LAKE REDSTONE DEVELOR			Edward J. Wojcik	W. Deed _378262	1971		11:15		365	Lot 46 Goldfinch Addition to Lake Redstone Sub.
	LAKE REDSTONE DEVELOR			Jack L. Jester, etux	W. Deed 378365	0ct. 1971				265 365_	Lot 14 Goldfinch Addition to Lake Redstone Sub.
	LAKE REDSTONE DEVELO	PMENT CORP.		John R. Caswell, etux	W. Deed	Nov.	. 3.	10:40	AM A	353	Lot 35 Goldfinch Addition to Lake Redstone Sub., etc.
!		i	!		<b>ii</b>	g.,	ı!		السل	i	<u> </u>

160-Y

	FAULTLESS RECORD INDEX  G F	RANTOR	, , , , , , , , , , , , , , , , , , , ,	T	1	DATE O	)F REC	CEPTION	T	H. C. MILLER CO., MILWAUKEE Y-98757
	SURNAME	GIVEN NAMES A TO K	GIVEN NAMES L TO Z	GRANTEE	1. NO. OF INSTRUMENT 2. KIND OF INSTRUMENT	MONTH D		HOUR PART OF DAY	1	DESCRIPTION OF LANDS
	LAKE REDSTONE DEVELOP	MENT CORP.		Harold R. Clark, etal	378366 W. Deed 378367	1971 Nov. 1971	3 1	.0:40 АМ	365 355 365	Lot 27 Goldfinch Addition to Lake Redstone Sub., etc
	LAKE REDSTONE DEVELOP	MENT CORP.		Robert F. Cox, etux	W. Deed	Nov.	3 10	.0:40 AM		Lot 34 Goldfinch Addition to Lake Redstone Sub., etc
	LAKE REDSTONE DEVELOR	MENT CORP.		Charles I. Haase	378368 W.Deed 378369		3 10	.0:40 дм	359	Lot 26 Goldfinch Addition to Lake Redstone Sub., etc
	LAKE REDSTONE DEVELOP	MENT CORP.		Edward Peters, Jr., etal	378369 W. Deed 37837և	1971 Nov. 1971	3 10	0:40 ам	365 361 365	Lot 85 Goldfinch Addition to Lake Redstone Sub., etc
	LAKE REDSTONE DEVELOP	PMENT CORP.		Hilmer F. Gebhard, etux	378374 W. Geed 378375	1971 Nov. 1971	3	1:00 PM	364	Lot 11 Hummingbird Add. to Lake Redstone Sub.,etc.
	LAKE REDSTONE DEVELO	PMENT CORP.		William J. Scalet	W. Deed	Nov.	31	L:00 PM	365 366 365	Lot 14 Mockingbird Add. to Lake Redstone Sub.
	LAKE REDSTONE DEVELO	PMENT CORP.		James M. Greighton, etux	378376 W. Deed 378377	1971 Nov. 3 1971	3  1.	.:00 PM	365 367 365	Lot 3 Owl Add. to Lake Redstone Sub., etc.
	LAKE REDSTONE DEVEL	PMENT_CORP.		Thomas B. Carew, etux	W. Deed_	1971 Nov. 1971	3	1:00 PM		Lot 39 Mockingbird Add. to Lake hedstone Sub.,
	LAKE_REDSTONE_DEVELOR	PMENT_CORP.		Walter C. Silliman, etux	378378 W. Deed 378379	1971 Nov. 1971	3	1:00 PM	370_	Lot 45 Kingfisher Add. to Lake Redstone Sub.
	· LAKE REDSTONE DEVELO	OPMENT CORP.		James E. Hewett, etux	W. Deed		3 1	:00 PM	365 365	Iot 15 Hummingbird Add. to Lake Redstone Sub., etc
	LAKE REDSTONE DEVELOP	MENT CORP.		Edward . Ennis, etux	W.Deed			:05 FM_	386 365	Lot 4 Meadowlark Add to Lake Redstone Sub. etc.
	LAKE REDSTONE DEVELOR	MENT CORP.		Fred H. Koenecke, etux	W.Deed		4_3	3:05 PM	365 388 365	Lot 43 Mockingbird Add Lake Redstone Sub. etc.
	LAKE REDSTONE DEVELOP	MENT CORP.		Silvino L. Leon, etux	W.Deed	IL_' '	ц 3	3:05.PM		Lot 10 Owl Add Lake Medstone Sub., etc.
	LAKE REDSTONE DEVELOP	MENT_CORP.		Robert W. Palmer, etux	W.Deed	1971 Nov. 4 1971	43	3:05 PM		Lot 13 Mockingbird Add Lake Redstone Sub.
	LAKE REDSTONE DEVELOP	MENT CORP.		Gilman B. Stiegman, etux	W.Deed	1971 Nov. 1 1971	نها	3:05 PM	365 365	Lot 1 Kingfisher Add Lake Redstone Sub. etc.
,	LAKE REDSTONE DEVELOP			Robert b. Weber, etux	W.Deed	Nov. 4	4 . 3	3:05 PM	. 395	Lot 9 Owl Add to Lake Redstone Sub. etc.
	LAKE REDSTONE DEVELOP			Philip B. Altamore, etux	378424 W.Deed 378425	1971 Nov.	51	12:55 PM	365 _406 _365	Lot 46 Falcon Add Lake Redstone Sub. etc.
	LAKE REDSTONE DEVELOP	MENT CORP.		F. Jean Cramer	W.Deed	Nov.	5 1	12:55 PN	_408	Lot 20 Falcon Add to Lake Redstone Sub., etc.
	LAKE REDSTONE DEVELOP	MENT CORP.		James A. Forester, etux	378426 W.Deed 378427		.5 .1	12:55PM	11	Lot 2 Bob-0-Link Add Lake Redstone Sub. etc.
	LAKE REDSTONE DEVELOP	MENT CORP.		Gerald F. Leese, etux	378427— W.Deed 378428—	1971 Nov. 1971	5 1	12:55 PM	-365 112 -365	Lot 25 Bluebird Add Lake Redstone Sub.
	LAKE REDSTONE DEVELOP	MENT CORP.		Silvino L. Leon, etux	378428 W.Deed 378429		5 1	12:55 PM		Lot 66 Lake Redstone (Original) Sub.
	LAKE REDSTONE DEVELOP	MENT CORP.		Silvino L. Leon, etux	378429 ₩•Deed 378430	1971 Nov. 1971	5 1	12 <b>:</b> 55 PN		Lot 67 Lake Redstone (Original) Sub.
	LAKE REDSTONE DEVELOP	MENT CORP.		Robert £. Mathews, etux	378430 W.Deed 378431		5 1	12:55PM		Pt: NE NW4 Sec. 12, Tl3N R3E Town of LaValle
	LAKE REDSTONE DEVELOP	MENT CORP.		Christian I. Nelson, etux	W.Deed 378432		5 1	12:55 PM		Lot 49 Bluebird Add Lake Redstone Sub. etc.
	LAKE REDSTONE DEVELOR	MENT CORP.		James A. Seegert, etux	W.Deed 378432 378432	1971 Nov. 1971	5 1	12:55 PN		Lot 68 Lake Redstone (Original Sub.
	LAKE REDSTONE DEVELOP	MENT CORP.		Gilbert J. Swanson, etux	W.Deed 378434	1971 Nov. 1971	5 1	12:55PM	419 365_	Lot 55 Chickadee Add Lake Redstone Sub.
	LAKE REDSTONE DEVELOP	MUNT CORP.		Donald A.Talakowski, etux	W.Deed	1971 Nov. 5	5 1	12 <b>:</b> 55 PN		Lot 23 Eagle Add Lake Redstone Sub.
	LAKE REDSTONE DEVELOP	MENT CORP.		Donald R. Voss, Jr. etux	B 1	Nov. 5	5. 1	12:55 PN	421 365	Lots 17 & 18 Falcon Add Lake Redstone Sub. etc.
	LAKE REDSTONE DEVELOP			Donald R. Voss, Jr. etux	W.Deed 378481	Nov. 1971		12:55 PM	365	Lot 19 Falcon Add to Lake Redstone Sub. etc. Lot 35 Catbird Addition to Lake Redstone
	LAKE REDSTONE DEVELOR	The second second second second second second second second second second second second second second second second second second second second second second second second second second second second second second second second second second second second second second second second second second second second second second second second second second second second second second second second second second second second second second second second second second second second second second second second second second second second second second second second second second second second second second second second second second second second second second second second second second second second second second second second second second second second second second second second second second second second second second second second second second second second second second second second second second second second second second second second second second second second second second second second second second second second second second second second second second second second second second second second second second second second second second second second second second second second second second second second second second second second second second second second second second second second second second second second second second second second second second second second second second second second second second second second second second second second second second second second second second second second second second second second second second second second second second second second second second second second second second second second second second second second second second second second second second second second second second second second second second second second second second second second second second second second second second second second second second second second second second second second second second second second second second second second second second second secon		Richard A. Anderson, etux	W. Deed 378482	Nov. 8			_454 _365_	Subdivision, etc.
	LAKE REDSTONE DEVELO			Leila M. Boss	W. Deed 378483	Nov. 8	ĺ	:30 PM	456 365	Lot 24 Bunting Addition to Lake Redstone Sub., etc.
	LAKE REDITONE DEVELO	PMENT CORP.		John F. Leppin, etux	W. Deed 378484	Nov. 8	8 3:	:30 PM	458 365	Lot 36 Goldfinch Addition to Lake Redstone Sub., etc.
	LAKE REDSTONE DEVELO	PMENT CORP.		Brian L. Weatherwax			8 3	3:30 PM		Lot 27 Jay Addition to Lake Redstone Sub., etc.
	LAKE REDISTONE DEVELO	PHENT CORP.	1	Thomas B. Carew, etux	11	1971 Nov. 1971	9 8	3:10 AM	463 _365	Lot 20 Mourning Dove Add to Lake Redstone Sub. etc
	LAKE REDSTONE DEVELO	PMENT CORP.	"	Waldo B. Fredrickson, etux	W.Deed	Nov. 1971	9 8	3:10 AM	165 165 365	Lots 66 & 67 Mourning Dove Add Lake Redstone Sub.etc. Town of LaValle, etc.
	LAKE REDSTONE DEVELO	PMENT CORP.		William Wesselak, etal .	W.Deed	Jov.		3:10 AM	467	Lot 201 Cert. Add to Lake Redstone Sub. in SW 4 NW 224-13-
	LAKE REDSTONE DEVEL	OPMENT CORP.		John W. Keifer, etux	378492 ₩•Deed 378493	1971 Nov.	9.8	3: 10 AM	365 1469 365	Lot 62 Mourning Dove Add Lake Redstone Sub.
	LAKE REDSTONE DEVELO	PMENT CORP .		Dennis A. Loeffler, etux	W.Deed		.9 8	3:10 AM	1470 1475	Lot 33 Mourning Dove Add to Lake Redstone Sub. etc.
	LAKE REDSTONE DEVELO	PMENT CORP.		Ralph G.Smith, etal	W.Deed		9 8	3:10 AM	472 365	Lot 61 Mourning Dove Add to Lake Redstone Sub. 6 3
	LAKE REDSTONE DEVELO	PMENT CORP.		Michael J. Adamske	W.Deed		10   1	10:45AM	508 365	Lot 32 Magpie Add Lake Redstone Sub. etc.
	IAKE REDSTONE DEVELO	PMENT CORP.		Joseph W. Jerome, etux	W.Deed		10   1	10:45 AM	509 .365	Lot 13 Mourning Dove Add Lake Redstone Sub. etc.
	LAKE REDSTONE DEVELO	PMENT CORP.		Allen R. Lloyd, etux	W.Deed.		10 1	10:45 AM	511 _ 365 _	Lot 19 Mourning Dove Add Lake Redstone Sub. etc.
	LAKE REDSTONE DEVELO	PMENT CORP.		Harold W. Neuschaefer, etu	W. Deed 378535	Nov. 1		10:45 AM	513 _365_	Lot 53 Mourning Dove Add Lake Redstone Sub. etc.
	LAKE REDSTONE DEVELO	PMENT CORP.		Michael E. Wilkens, Sr.eta	L_W.Deed	Nov. 1	10_   1	10:45 AM	515 365	Lot 13 Meadowlark Add Lake Redstone Sub. etc.
	LAKE REDSTONE DEVELO	PMENT CORP.		Douglas R. Lowney, etux	₩.Deed 378646	Nov. 10 1971		2:30 PM	598 _365	Lot 11 Bluebird Add Lake Redstone Sub.
	_LAKE_REDSTONE_DEVELO	PMENT CORP.		Randolph R. Sala	₩.Deed 378647		16 2	2:30 PM		Lot#33 Swallow Add Lake Redstone Sub. etc.
	LAKE REDSTONE DEVELO	PMENT CORP.		Robert M. Snyder, etux	378047 W.Deed		16_2	?:30_PM		Lot_#10_Canary_Add_Lake Redstone Sub.
•							1.			

(160-Z

ALEX REDISTOR DIVIDIONAL CORP.   These Sententians, lets:   Sententians   Sententians   Sententians   Sententians   Sententians   Sententians   Sententians   Sententians   Sententians   Sententians   Sententians   Sententians   Sententians   Sententians   Sententians   Sententians   Sententians   Sententians   Sententians   Sententians   Sententians   Sententians   Sententians   Sententians   Sententians   Sententians   Sententians   Sententians   Sententians   Sententians   Sententians   Sententians   Sententians   Sententians   Sententians   Sententians   Sententians   Sententians   Sententians   Sententians   Sententians   Sententians   Sententians   Sententians   Sententians   Sententians   Sententians   Sententians   Sententians   Sententians   Sententians   Sententians   Sententians   Sententians   Sententians   Sententians   Sententians   Sententians   Sententians   Sententians   Sententians   Sententians   Sententians   Sententians   Sententians   Sententians   Sententians   Sententians   Sententians   Sententians   Sententians   Sententians   Sententians   Sententians   Sententians   Sententians   Sententians   Sententians   Sententians   Sententians   Sententians   Sententians   Sententians   Sententians   Sententians   Sententians   Sententians   Sententians   Sententians   Sententians   Sententians   Sententians   Sententians   Sententians   Sententians   Sententians   Sententians   Sententians   Sententians   Sententians   Sententians   Sententians   Sententians   Sententians   Sententians   Sententians   Sententians   Sententians   Sententians   Sententians   Sententians   Sententians   Sententians   Sententians   Sententians   Sententians   Sententians   Sententians   Sententians   Sententians   Sententians   Sententians   Sententians   Sententians   Sententians   Sententians   Sententians   Sententians   Sententians   Sententians   Sententians   Sententians   Sententians   Sententians   Sententians   Sententians   Sententians   Sententians   Sententians   Sententians   Sententians   Sententian	
LAKE RESPOND ENVIRONMENT CORP.  AND ADDITIONS SOURCE STATEMENT CORP.  LAKE RESPONDE ENVIRONMENT CORP.  LAKE RESPONDE ENVIRONMENT CORP.  LAKE RESPONDE ENVIRONMENT CORP.  LAKE RESPONDE ENVIRONMENT CORP.  LAKE RESPONDE ENVIRONMENT CORP.  LAKE RESPONDE ENVIRONMENT CORP.  LAKE RESPONDE ENVIRONMENT CORP.  LAKE RESPONDE ENVIRONMENT CORP.  LAKE RESPONDE ENVIRONMENT CORP.  LAKE RESPONDE ENVIRONMENT CORP.  LAKE RESPONDE ENVIRONMENT CORP.  LAKE RESPONDE ENVIRONMENT CORP.  LAKE RESPONDE ENVIRONMENT CORP.  LAKE RESPONDE ENVIRONMENT CORP.  LAKE RESPONDE ENVIRONMENT CORP.  LAKE RESPONDE ENVIRONMENT CORP.  LAKE RESPONDE ENVIRONMENT CORP.  LAKE RESPONDE ENVIRONMENT CORP.  LAKE RESPONDE ENVIRONMENT CORP.  LAKE RESPONDE ENVIRONMENT CORP.  LAKE RESPONDE ENVIRONMENT CORP.  LAKE RESPONDE ENVIRONMENT CORP.  LAKE RESPONDE ENVIRONMENT CORP.  LAKE RESPONDE ENVIRONMENT CORP.  LAKE RESPONDE ENVIRONMENT CORP.  LAKE RESPONDE ENVIRONMENT CORP.  LAKE RESPONDE ENVIRONMENT CORP.  LAKE RESPONDE ENVIRONMENT CORP.  LAKE RESPONDE ENVIRONMENT CORP.  LAKE RESPONDE ENVIRONMENT CORP.  LAKE RESPONDE ENVIRONMENT CORP.  LAKE RESPONDE ENVIRONMENT CORP.  LAKE RESPONDE ENVIRONMENT CORP.  LAKE RESPONDE ENVIRONMENT CORP.  LAKE RESPONDE ENVIRONMENT CORP.  LAKE RESPONDE ENVIRONMENT CORP.  LAKE RESPONDE ENVIRONMENT CORP.  LAKE RESPONDE ENVIRONMENT CORP.  LAKE RESPONDE ENVIRONMENT CORP.  LAKE RESPONDE ENVIRONMENT CORP.  LAKE RESPONDE ENVIRONMENT CORP.  LAKE RESPONDE ENVIRONMENT CORP.  LAKE RESPONDE ENVIRONMENT CORP.  LAKE RESPONDE ENVIRONMENT CORP.  LAKE RESPONDE ENVIRONMENT CORP.  LAKE RESPONDE ENVIRONMENT CORP.  LAKE RESPONDE ENVIRONMENT CORP.  LAKE RESPONDE ENVIRONMENT CORP.  LAKE RESPONDE ENVIRONMENT CORP.  LAKE RESPONDE ENVIRONMENT CORP.  LAKE RESPONDE ENVIRONMENT CORP.  LAKE RESPONDE ENVIRONMENT CORP.  LAKE RESPONDE ENVIRONMENT CORP.  LAKE RESPONDE ENVIRONMENT CORP.  LAKE RESPONDE ENVIRONMENT CORP.  LAKE RESPONDE ENVIRONMENT CORP.  LAKE RESPONDE ENVIRONMENT CORP.  LAKE RESPONDE ENVIRONMENT CORP.  LAKE RESPONDE ENVIRONMENT CORP.  LAKE RESPONDE ENVIRONMENT COR	
LAKE REDITIONS DEVELOPMENT CORP.  Victor Saften, etax  Victor Saften, etax  Victor Saften, etax  Victor Saften, etax  Victor Saften, etax  Victor Saften, etax  Victor Saften, etax  Victor Saften, etax  Victor Saften, etax  Victor Saften, etax  Victor Saften, etax  Victor Saften, etax  Victor Saften, etax  Victor Saften, etax  Victor Saften, etax  Victor Saften, etax  Victor Saften, etax  Victor Saften, etax  Victor Saften, etax  Victor Saften, etax  Victor Saften, etax  Victor Saften, etax  Victor Saften, etax  Victor Saften, etax  Victor Saften, etax  Victor Saften, etax  Victor Saften, etax  Victor Saften, etax  Victor Saften, etax  Victor Saften, etax  Victor Saften, etax  Victor Saften, etax  Victor Saften, etax  Victor Saften, etax  Victor Saften, etax  Victor Saften, etax  Victor Saften, etax  Victor Saften, etax  Victor Saften, etax  Victor Saften, etax  Victor Saften, etax  Victor Saften, etax  Victor Saften, etax  Victor Saften, etax  Victor Saften, etax  Victor Saften, etax  Victor Saften, etax  Victor Saften, etax  Victor Saften, etax  Victor Saften, etax  Victor Saften, etax  Victor Saften, etax  Victor Saften, etax  Victor Saften, etax  Victor Saften, etax  Victor Saften, etax  Victor Saften, etax  Victor Saften, etax  Victor Saften, etax  Victor Saften, etax  Victor Saften, etax  Victor Saften, etax  Victor Saften, etax  Victor Saften, etax  Victor Saften, etax  Victor Saften, etax  Victor Saften, etax  Victor Saften, etax  Victor Saften, etax  Victor Saften, etax  Victor Saften, etax  Victor Saften, etax  Victor Saften, etax  Victor Saften, etax  Victor Saften, etax  Victor Saften, etax  Victor Saften, etax  Victor Saften, etax  Victor Saften, etax  Victor Saften, etax  Victor Saften, etax  Victor Saften, etax  Victor Saften, etax  Victor Saften, etax  Victor Saften, etax  Victor Saften, etax  Victor Saften, etax  Victor Saften, etax  Victor Saften, etax  Victor Saften, etax  Victor Saften, etax  Victor Saften, etax  Victor Saften, etax  Victor Saften, etax  Victor Saften, etax  Victor Saften, et	
LAKE REDSTORE ENVELOPENT CORP.  LAKE REDSTORE DEVELOPENT CORP.  LAKE REDSTORE DEVELOPENT CORP.  LAKE REDSTORE DEVELOPENT CORP.  LAKE REDSTORE DEVELOPENT CORP.  LAKE REDSTORE DEVELOPENT CORP.  LAKE REDSTORE DEVELOPENT CORP.  LAKE REDSTORE DEVELOPENT CORP.  LAKE REDSTORE DEVELOPENT CORP.  LAKE REDSTORE DEVELOPENT CORP.  LAKE REDSTORE DEVELOPENT CORP.  LAKE REDSTORE DEVELOPENT CORP.  LAKE REDSTORE DEVELOPENT CORP.  LAKE REDSTORE DEVELOPENT CORP.  LAKE REDSTORE DEVELOPENT CORP.  LAKE REDSTORE DEVELOPENT CORP.  LAKE REDSTORE DEVELOPENT CORP.  LAKE REDSTORE DEVELOPENT CORP.  LAKE REDSTORE DEVELOPENT CORP.  LAKE REDSTORE DEVELOPENT CORP.  LAKE REDSTORE DEVELOPENT CORP.  LAKE REDSTORE DEVELOPENT CORP.  LAKE REDSTORE DEVELOPENT CORP.  LAKE REDSTORE DEVELOPENT CORP.  LAKE REDSTORE DEVELOPENT CORP.  LAKE REDSTORE DEVELOPENT CORP.  LAKE REDSTORE DEVELOPENT CORP.  LAKE REDSTORE DEVELOPENT CORP.  LAKE REDSTORE DEVELOPENT CORP.  LAKE REDSTORE DEVELOPENT CORP.  LAKE REDSTORE DEVELOPENT CORP.  LAKE REDSTORE DEVELOPENT CORP.  LAKE REDSTORE DEVELOPENT CORP.  LAKE REDSTORE DEVELOPENT CORP.  LAKE REDSTORE DEVELOPENT CORP.  LAKE REDSTORE DEVELOPENT CORP.  LAKE REDSTORE DEVELOPENT CORP.  LAKE REDSTORE DEVELOPENT CORP.  LAKE REDSTORE DEVELOPENT CORP.  LAKE REDSTORE DEVELOPENT CORP.  LAKE REDSTORE DEVELOPENT CORP.  LAKE REDSTORE DEVELOPENT CORP.  LAKE REDSTORE DEVELOPENT CORP.  LAKE REDSTORE DEVELOPENT CORP.  LAKE REDSTORE DEVELOPENT CORP.  LAKE REDSTORE DEVELOPENT CORP.  LAKE REDSTORE DEVELOPENT CORP.  LAKE REDSTORE DEVELOPENT CORP.  LAKE REDSTORE DEVELOPENT CORP.  LAKE REDSTORE DEVELOPENT CORP.  LAKE REDSTORE DEVELOPENT CORP.  LAKE REDSTORE DEVELOPENT CORP.  LAKE REDSTORE DEVELOPENT CORP.  LAKE REDSTORE DEVELOPENT CORP.  LAKE REDSTORE DEVELOPENT CORP.  LAKE REDSTORE DEVELOPENT CORP.  LAKE REDSTORE DEVELOPENT CORP.  LAKE REDSTORE DEVELOPENT CORP.  LAKE REDSTORE DEVELOPENT CORP.  LAKE REDSTORE DEVELOPENT CORP.  LAKE REDSTORE DEVELOPENT CORP.  LAKE REDSTORE DEVELOPENT CORP.  LAKE REDSTORE DEVELOPENT CORP.  LAKE REDSTORE DEVELOPENT CORP.	
LAKE REDSTONE DEFILICATION ONLY   Development Corp.   Harvid A. Rablely, etux   77889   1971   2   115 PM   76   105 PM   7689   1971   1972   115 PM   76   105 PM   7689   1971   1971   1971   1971   1971   1971   1971   1971   1971   1971   1971   1971   1971   1971   1971   1971   1971   1971   1971   1971   1971   1971   1971   1971   1971   1971   1971   1971   1971   1971   1971   1971   1971   1971   1971   1971   1971   1971   1971   1971   1971   1971   1971   1971   1971   1971   1971   1971   1971   1971   1971   1971   1971   1971   1971   1971   1971   1971   1971   1971   1971   1971   1971   1971   1971   1971   1971   1971   1971   1971   1971   1971   1971   1971   1971   1971   1971   1971   1971   1971   1971   1971   1971   1971   1971   1971   1971   1971   1971   1971   1971   1971   1971   1971   1971   1971   1971   1971   1971   1971   1971   1971   1971   1971   1971   1971   1971   1971   1971   1971   1971   1971   1971   1971   1971   1971   1971   1971   1971   1971   1971   1971   1971   1971   1971   1971   1971   1971   1971   1971   1971   1971   1971   1971   1971   1971   1971   1971   1971   1971   1971   1971   1971   1971   1971   1971   1971   1971   1971   1971   1971   1971   1971   1971   1971   1971   1971   1971   1971   1971   1971   1971   1971   1971   1971   1971   1971   1971   1971   1971   1971   1971   1971   1971   1971   1971   1971   1971   1971   1971   1971   1971   1971   1971   1971   1971   1971   1971   1971   1971   1971   1971   1971   1971   1971   1971   1971   1971   1971   1971   1971   1971   1971   1971   1971   1971   1971   1971   1971   1971   1971   1971   1971   1971   1971   1971   1971   1971   1971   1971   1971   1971   1971   1971   1971   1971   1971   1971   1971   1971   1971   1971   1971   1971   1971   1971   1971   1971   1971   1971   1971   1971   1971   1971   1971   1971   1971   1971   1971   1971   1971   1971   1971   1971   1971   1971   1971   1971   1971   1971   1971   1971   1971   1971   1971   1971   1971   19	
HATE REDSTORE DEVELOPENT COEP.  Hardida, Balador, stax  Randolph B. Edgren, stax  170800  170800  170800  170800  170800  170800  170800  170800  170800  170800  170800  170800  170800  170800  170800  170800  170800  170800  170800  170800  170800  170800  170800  170800  170800  170800  170800  170800  170800  170800  170800  170800  170800  170800  170800  170800  170800  170800  170800  170800  170800  170800  170800  170800  170800  170800  170800  170800  170800  170800  170800  170800  170800  170800  170800  170800  170800  170800  170800  170800  170800  170800  170800  170800  170800  170800  170800  170800  170800  170800  170800  170800  170800  170800  170800  170800  170800  170800  170800  170800  170800  170800  170800  170800  170800  170800  170800  170800  170800  170800  170800  170800  170800  170800  170800  170800  170800  170800  170800  170800  170800  170800  170800  170800  170800  170800  170800  170800  170800  170800  170800  170800  170800  170800  170800  170800  170800  170800  170800  170800  170800  170800  170800  170800  170800  170800  170800  170800  170800  170800  170800  170800  170800  170800  170800  170800  170800  170800  170800  170800  170800  170800  170800  170800  170800  170800  170800  170800  170800  170800  170800  170800  170800  170800  170800  170800  170800  170800  170800  170800  170800  170800  170800  170800  170800  170800  170800  170800  170800  170800  170800  170800  170800  170800  170800  170800  170800  170800  170800  170800  170800  170800  170800  170800  170800  170800  170800  170800  170800  170800  170800  170800  170800  170800  170800  170800  170800  170800  170800  170800  170800  170800  170800  170800  170800  170800  170800  170800  170800  170800  170800  170800  170800  170800  170800  170800  170800  170800  170800  170800  170800  170800  170800  170800  170800  170800  170800  170800  170800  170800  170800  170800  170800  170800  170800  170800  170800  1708000  170800  1708000  170800  170800  170800  1708000  1708000	, m × ,
LAKE REDSTONE DEVELOPENT CORP.  AND REDSTONE DEVELOPENT CORP.  LAKE REDSTONE DEVELOPENT CORP.  AND REDSTONE DEVELOPENT CORP.  AND REDSTONE DEVELOPENT CORP.  AND REDSTONE DEVELOPENT CORP.  AND REDSTONE DEVELOPENT CORP.  AND REDSTONE DEVELOPENT CORP.  AND REDSTONE DEVELOPENT CORP.  AND REDSTONE DEVELOPENT CORP.  AND REDSTONE DEVELOPENT CORP.  AND REDSTONE DEVELOPENT CORP.  AND REDSTONE DEVELOPENT CORP.  AND REDSTONE DEVELOPENT CORP.  AND REDSTONE DEVELOPENT CORP.  AND REDSTONE DEVELOPENT CORP.  AND REDSTONE DEVELOPENT CORP.  AND REDSTONE DEVELOPENT CORP.  AND REDSTONE DEVELOPENT CORP.  AND REDSTONE DEVELOPENT CORP.  AND REDSTONE DEVELOPENT CORP.  AND REDSTONE DEVELOPENT CORP.  AND REDSTONE DEVELOPENT CORP.  AND REDSTONE DEVELOPENT CORP.  AND REDSTONE DEVELOPENT CORP.  AND REDSTONE DEVELOPENT CORP.  AND REDSTONE DEVELOPENT CORP.  AND REDSTONE DEVELOPENT CORP.  AND REDSTONE DEVELOPENT CORP.  AND REDSTONE DEVELOPENT CORP.  AND REDSTONE DEVELOPENT CORP.  AND REDSTONE DEVELOPENT CORP.  AND REDSTONE DEVELOPENT CORP.  AND REDSTONE DEVELOPENT CORP.  AND REDSTONE DEVELOPENT CORP.  AND REDSTONE DEVELOPENT CORP.  AND REDSTONE DEVELOPENT CORP.  AND REDSTONE DEVELOPENT CORP.  AND REDSTONE DEVELOPENT CORP.  AND REDSTONE DEVELOPENT CORP.  AND REDSTONE DEVELOPENT CORP.  AND REDSTONE DEVELOPENT CORP.  AND REDSTONE DEVELOPENT CORP.  AND REDSTONE DEVELOPENT CORP.  AND REDSTONE DEVELOPENT CORP.  AND REDSTONE DEVELOPENT CORP.  AND REDSTONE DEVELOPENT CORP.  AND REDSTONE DEVELOPENT CORP.  AND REDSTONE DEVELOPENT CORP.  AND REDSTONE DEVELOPENT CORP.  AND REDSTONE DEVELOPENT CORP.  AND REDSTONE DEVELOPENT CORP.  AND REDSTONE DEVELOPENT CORP.  AND REDSTONE DEVELOPENT CORP.  AND REDSTONE DEVELOPENT CORP.  AND REDSTONE DEVELOPENT CORP.  AND REDSTONE DEVELOPENT CORP.  AND REDSTONE DEVELOPENT CORP.  AND REDSTONE DEVELOPENT CORP.  AND REDSTONE DEVELOPENT CORP.  AND REDSTONE DEVELOPENT CORP.  AND REDSTONE DEVELOPENT CORP.  AND REDSTONE DEVELOPENT CORP.  AND REDSTONE DEVELOPENT CORP.  AND REDSTONE DEVELOPENT CORP.  AND REDSTONE DEVELOPENT CORP.	
LAKE REDSTONE DEVELOPENT CORP.  LAKE REDSTONE DEVELOPENT CORP.  LAKE REDSTONE DEVELOPENT CORP.  LAKE REDSTONE DEVELOPENT CORP.  LAKE REDSTONE DEVELOPENT CORP.  AND ADDRESS OF THE STRUCTURE CORP.  AND ADDRESS OF THE STRUCTURE CORP.  AND ADDRESS OF THE STRUCTURE CORP.  AND ADDRESS OF THE STRUCTURE CORP.  LAKE REDSTONE DEVELOPENT CORP.  LAKE REDSTONE DEVELOPENT CORP.  LAKE REDSTONE DEVELOPENT CORP.  LAKE REDSTONE DEVELOPENT CORP.  LAKE REDSTONE DEVELOPENT CORP.  LAKE REDSTONE DEVELOPENT CORP.  LAKE REDSTONE DEVELOPENT CORP.  LAKE REDSTONE DEVELOPENT CORP.  LAKE REDSTONE DEVELOPENT CORP.  LAKE REDSTONE DEVELOPENT CORP.  LAKE REDSTONE DEVELOPENT CORP.  LAKE REDSTONE DEVELOPENT CORP.  LAKE REDSTONE DEVELOPENT CORP.  LAKE REDSTONE DEVELOPENT CORP.  LAKE REDSTONE DEVELOPENT CORP.  LAKE REDSTONE DEVELOPENT CORP.  LAKE REDSTONE DEVELOPENT CORP.  LAKE REDSTONE DEVELOPENT CORP.  LAKE REDSTONE DEVELOPENT CORP.  LAKE REDSTONE DEVELOPENT CORP.  LAKE REDSTONE DEVELOPENT CORP.  LAKE REDSTONE DEVELOPENT CORP.  LAKE REDSTONE DEVELOPENT CORP.  LAKE REDSTONE DEVELOPENT CORP.  LAKE REDSTONE DEVELOPENT CORP.  LAKE REDSTONE DEVELOPENT CORP.  LAKE REDSTONE DEVELOPENT CORP.  LAKE REDSTONE DEVELOPENT CORP.  LAKE REDSTONE DEVELOPENT CORP.  LAKE REDSTONE DEVELOPENT CORP.  LAKE REDSTONE DEVELOPENT CORP.  LAKE REDSTONE DEVELOPENT CORP.  LAKE REDSTONE DEVELOPENT CORP.  LAKE REDSTONE DEVELOPENT CORP.  LAKE REDSTONE DEVELOPENT CORP.  LAKE REDSTONE DEVELOPENT CORP.  LAKE REDSTONE DEVELOPENT CORP.  LAKE REDSTONE DEVELOPENT CORP.  LAKE REDSTONE DEVELOPENT CORP.  LAKE REDSTONE DEVELOPENT CORP.  LAKE REDSTONE DEVELOPENT CORP.  LAKE REDSTONE DEVELOPENT CORP.  LAKE REDSTONE DEVELOPENT CORP.  LAKE REDSTONE DEVELOPENT CORP.  LAKE REDSTONE DEVELOPENT CORP.  LAKE REDSTONE DEVELOPENT CORP.  LAKE REDSTONE DEVELOPENT CORP.  LAKE REDSTONE DEVELOPENT CORP.  LAKE REDSTONE DEVELOPENT CORP.  LAKE REDSTONE DEVELOPENT CORP.  LAKE REDSTONE DEVELOPENT CORP.  LAKE REDSTONE DEVELOPENT CORP.  LAKE REDSTONE DEVELOPENT CORP.  LAKE REDSTONE DEVELOPENT CORP.  LAKE REDSTONE	
LAKE REDSTONE DEVELOPENT CORP.  Johnsen E. Blomgren, etw. W. Deed LAKE REDSTONE DEVELOPENT CORP.  LAKE REDSTONE DEVELOPENT CORP.  LAKE REDSTONE DEVELOPENT CORP.  Albert W. Opal, etw. W. Deed LAKE REDSTONE DEVELOPENT CORP.  LAKE REDSTONE DEVELOPENT CORP.  Albert W. Opal, etw. W. Deed LAKE REDSTONE DEVELOPENT CORP.  LAKE REDSTONE DEVELOPENT CORP.  LAKE REDSTONE DEVELOPENT CORP.  LAKE REDSTONE DEVELOPENT CORP.  LAKE REDSTONE DEVELOPENT CORP.  LAKE REDSTONE DEVELOPENT CORP.  LAKE REDSTONE DEVELOPENT CORP.  LAKE REDSTONE DEVELOPENT CORP.  LAKE REDSTONE DEVELOPENT CORP.  LAKE REDSTONE DEVELOPENT CORP.  LAKE REDSTONE DEVELOPENT CORP.  LAKE REDSTONE DEVELOPENT CORP.  LAKE REDSTONE DEVELOPENT CORP.  LAKE REDSTONE DEVELOPENT CORP.  LAKE REDSTONE DEVELOPENT CORP.  LAKE REDSTONE DEVELOPENT CORP.  LAKE REDSTONE DEVELOPENT CORP.  LAKE REDSTONE DEVELOPENT CORP.  LAKE REDSTONE DEVELOPENT CORP.  LAKE REDSTONE DEVELOPENT CORP.  LAKE REDSTONE DEVELOPENT CORP.  LAKE REDSTONE DEVELOPENT CORP.  LAKE REDSTONE DEVELOPENT CORP.  LAKE REDSTONE DEVELOPENT CORP.  LAKE REDSTONE DEVELOPENT CORP.  LAKE REDSTONE DEVELOPENT CORP.  LAKE REDSTONE DEVELOPENT CORP.  LAKE REDSTONE DEVELOPENT CORP.  LAKE REDSTONE DEVELOPENT CORP.  LAKE REDSTONE DEVELOPENT CORP.  LAKE REDSTONE DEVELOPENT CORP.  LAKE REDSTONE DEVELOPENT CORP.  LAKE REDSTONE DEVELOPENT CORP.  LAKE REDSTONE DEVELOPENT CORP.  LAKE REDSTONE DEVELOPENT CORP.  LAKE REDSTONE DEVELOPENT CORP.  LAKE REDSTONE DEVELOPENT CORP.  LAKE REDSTONE DEVELOPENT CORP.  LAKE REDSTONE DEVELOPENT CORP.  LAKE REDSTONE DEVELOPENT CORP.  LAKE REDSTONE DEVELOPENT CORP.  LAKE REDSTONE DEVELOPENT CORP.  LAKE REDSTONE DEVELOPENT CORP.  LAKE REDSTONE DEVELOPENT CORP.  LAKE REDSTONE DEVELOPENT CORP.  LAKE REDSTONE DEVELOPENT CORP.  LAKE REDSTONE DEVELOPENT CORP.  LAKE REDSTONE DEVELOPENT CORP.  LAKE REDSTONE DEVELOPENT CORP.  LAKE REDSTONE DEVELOPENT CORP.  LAKE REDSTONE DEVELOPENT CORP.  LAKE REDSTONE DEVELOPENT CORP.  LAKE REDSTONE DEVELOPENT CORP.  LAKE REDSTONE DEVELOPENT CORP.  LAKE REDSTONE DEVELOPENT CORP.  LA	
LAKE REDSTONE DEVELOPMENT CORP.  Thomas E. Blengren, et ux  The property of the property of the property of the property of the property of the property of the property of the property of the property of the property of the property of the property of the property of the property of the property of the property of the property of the property of the property of the property of the property of the property of the property of the property of the property of the property of the property of the property of the property of the property of the property of the property of the property of the property of the property of the property of the property of the property of the property of the property of the property of the property of the property of the property of the property of the property of the property of the property of the property of the property of the property of the property of the property of the property of the property of the property of the property of the property of the property of the property of the property of the property of the property of the property of the property of the property of the property of the property of the property of the property of the property of the property of the property of the property of the property of the property of the property of the property of the property of the property of the property of the property of the property of the property of the property of the property of the property of the property of the property of the property of the property of the property of the property of the property of the property of the property of the property of the property of the property of the property of the property of the property of the property of the property of the property of the property of the property of the property of the property of the property of the property of the property of the property of the property of the property of the property of the property of the property of the property of the property of the property of the property of the property of the property of th	
LAKE REDSTONE DEVELOPMENT CORP.   Nohammed Chadli Fellah, etux   N. Deed   Dec   16 2:50   PM 260   Lot 22 in Mourning Dove Add. to Lake Redstone Sub., etc.   N. Deed   Dec   16 2:50   PM 260   Lot 22 in Mourning Dove Add. to Lake Redstone Sub., etc.   N. Deed   Dec   Lot 25   PM 260   Lot 22 in Mourning Dove Add. to Lake Redstone Sub., etc.   N. Deed   N. Deed   N. Deed   N. Deed   N. Deed   N. Deed   N. Deed   N. Deed   N. Deed   N. Deed   N. Deed   N. Deed   N. Deed   N. Deed   N. Deed   N. Deed   N. Deed   N. Deed   N. Deed   N. Deed   N. Deed   N. Deed   N. Deed   N. Deed   N. Deed   N. Deed   N. Deed   N. Deed   N. Deed   N. Deed   N. Deed   N. Deed   N. Deed   N. Deed   N. Deed   N. Deed   N. Deed   N. Deed   N. Deed   N. Deed   N. Deed   N. Deed   N. Deed   N. Deed   N. Deed   N. Deed   N. Deed   N. Deed   N. Deed   N. Deed   N. Deed   N. Deed   N. Deed   N. Deed   N. Deed   N. Deed   N. Deed   N. Deed   N. Deed   N. Deed   N. Deed   N. Deed   N. Deed   N. Deed   N. Deed   N. Deed   N. Deed   N. Deed   N. Deed   N. Deed   N. Deed   N. Deed   N. Deed   N. Deed   N. Deed   N. Deed   N. Deed   N. Deed   N. Deed   N. Deed   N. Deed   N. Deed   N. Deed   N. Deed   N. Deed   N. Deed   N. Deed   N. Deed   N. Deed   N. Deed   N. Deed   N. Deed   N. Deed   N. Deed   N. Deed   N. Deed   N. Deed   N. Deed   N. Deed   N. Deed   N. Deed   N. Deed   N. Deed   N. Deed   N. Deed   N. Deed   N. Deed   N. Deed   N. Deed   N. Deed   N. Deed   N. Deed   N. Deed   N. Deed   N. Deed   N. Deed   N. Deed   N. Deed   N. Deed   N. Deed   N. Deed   N. Deed   N. Deed   N. Deed   N. Deed   N. Deed   N. Deed   N. Deed   N. Deed   N. Deed   N. Deed   N. Deed   N. Deed   N. Deed   N. Deed   N. Deed   N. Deed   N. Deed   N. Deed   N. Deed   N. Deed   N. Deed   N. Deed   N. Deed   N. Deed   N. Deed   N. Deed   N. Deed   N. Deed   N. Deed   N. Deed   N. Deed   N. Deed   N. Deed   N. Deed   N. Deed   N. Deed   N. Deed   N. Deed   N. Deed   N. Deed   N. Deed   N. Deed   N. Deed   N. Deed   N. Deed   N. Deed   N. Deed   N. Deed   N. Deed	
LAKE REDSTONE DEVELOPMENT CORP.  Albert W. Opel, etux  379115  LAKE REDSTONE DEVELOPMENT CORP.  LAKE REDSTONE DEVELOPMENT CORP.  LAKE REDSTONE DEVELOPMENT CORP.  LAKE REDSTONE DEVELOPMENT CORP.  LAKE REDSTONE DEVELOPMENT CORP.  LAKE REDSTONE DEVELOPMENT CORP.  LAKE REDSTONE DEVELOPMENT CORP.  LAKE REDSTONE DEVELOPMENT CORP.  LAKE REDSTONE DEVELOPMENT CORP.  LAKE REDSTONE DEVELOPMENT CORP.  LAKE REDSTONE DEVELOPMENT CORP.  LAKE REDSTONE DEVELOPMENT CORP.  LAKE REDSTONE DEVELOPMENT CORP.  LAKE REDSTONE DEVELOPMENT CORP.  LAKE REDSTONE DEVELOPMENT CORP.  LAKE REDSTONE DEVELOPMENT CORP.  LAKE REDSTONE DEVELOPMENT CORP.  LAKE REDSTONE DEVELOPMENT CORP.  LAKE REDSTONE DEVELOPMENT CORP.  LAKE REDSTONE DEVELOPMENT CORP.  LAKE REDSTONE DEVELOPMENT CORP.  LAKE REDSTONE DEVELOPMENT CORP.  LAKE REDSTONE DEVELOPMENT CORP.  LAKE REDSTONE DEVELOPMENT CORP.  LAKE REDSTONE DEVELOPMENT CORP.  LAKE REDSTONE DEVELOPMENT CORP.  LAKE REDSTONE DEVELOPMENT CORP.  LAKE REDSTONE DEVELOPMENT CORP.  LAKE REDSTONE DEVELOPMENT CORP.  LAKE REDSTONE DEVELOPMENT CORP.  LAKE REDSTONE DEVELOPMENT CORP.  LAKE REDSTONE DEVELOPMENT CORP.  LAKE REDSTONE DEVELOPMENT CORP.  LAKE REDSTONE DEVELOPMENT CORP.  LAKE REDSTONE DEVELOPMENT CORP.  LAKE REDSTONE DEVELOPMENT CORP.  LAKE REDSTONE DEVELOPMENT CORP.  LAKE REDSTONE DEVELOPMENT CORP.  LAKE REDSTONE DEVELOPMENT CORP.  LAKE REDSTONE DEVELOPMENT CORP.  LAKE REDSTONE DEVELOPMENT CORP.  LAKE REDSTONE DEVELOPMENT CORP.  LAKE REDSTONE DEVELOPMENT CORP.  LAKE REDSTONE DEVELOPMENT CORP.  LAKE REDSTONE DEVELOPMENT CORP.  LAKE REDSTONE DEVELOPMENT CORP.  LAKE REDSTONE DEVELOPMENT CORP.  LAKE REDSTONE DEVELOPMENT CORP.  LAKE REDSTONE DEVELOPMENT CORP.  LAKE REDSTONE DEVELOPMENT CORP.  LAKE REDSTONE DEVELOPMENT CORP.  LAKE REDSTONE DEVELOPMENT CORP.  LAKE REDSTONE DEVELOPMENT CORP.  LAKE REDSTONE DEVELOPMENT CORP.  LAKE REDSTONE DEVELOPMENT CORP.  LAKE REDSTONE DEVELOPMENT CORP.  LAKE REDSTONE DEVELOPMENT CORP.  LAKE REDSTONE DEVELOPMENT CORP.  LAKE REDSTONE DEVELOPMENT CORP.  LAKE REDSTONE DEVELOPMENT CORP.  LAK	
LAKE REDSTONE DEVELOPMENT CORP. LAKE REDSTONE DEVELOPMENT CORP. LAKE REDSTONE DEVELOPMENT CORP. LAKE REDSTONE DEVELOPMENT CORP. LAKE REDSTONE DEVELOPMENT CORP. LAKE REDSTONE DEVELOPMENT CORP. LAKE REDSTONE DEVELOPMENT CORP. LAKE REDSTONE DEVELOPMENT CORP. LAKE REDSTONE DEVELOPMENT CORP. LAKE REDSTONE DEVELOPMENT CORP. LAKE REDSTONE DEVELOPMENT CORP. LAKE REDSTONE DEVELOPMENT CORP. LAKE REDSTONE DEVELOPMENT CORP. LAKE REDSTONE DEVELOPMENT CORP. LAKE REDSTONE DEVELOPMENT CORP. LAKE REDSTONE DEVELOPMENT CORP. LAKE REDSTONE DEVELOPMENT CORP. LAKE REDSTONE DEVELOPMENT CORP. LAKE REDSTONE DEVELOPMENT CORP. LAKE REDSTONE DEVELOPMENT CORP. LAKE REDSTONE DEVELOPMENT CORP. LAKE REDSTONE DEVELOPMENT CORP. LAKE REDSTONE DEVELOPMENT CORP. LAKE REDSTONE DEVELOPMENT CORP. LAKE REDSTONE DEVELOPMENT CORP. LAKE REDSTONE DEVELOPMENT CORP. LAKE REDSTONE DEVELOPMENT CORP. LAKE REDSTONE DEVELOPMENT CORP. LAKE REDSTONE DEVELOPMENT CORP. LAKE REDSTONE DEVELOPMENT CORP. LAKE REDSTONE DEVELOPMENT CORP. LAKE REDSTONE DEVELOPMENT CORP. LAKE REDSTONE DEVELOPMENT CORP. LAKE REDSTONE DEVELOPMENT CORP. LAKE REDSTONE DEVELOPMENT CORP. LAKE REDSTONE DEVELOPMENT CORP. LAKE REDSTONE DEVELOPMENT CORP. LAKE REDSTONE DEVELOPMENT CORP. LAKE REDSTONE DEVELOPMENT CORP. LAKE REDSTONE DEVELOPMENT CORP. LAKE REDSTONE DEVELOPMENT CORP. LAKE REDSTONE DEVELOPMENT CORP. LAKE REDSTONE DEVELOPMENT CORP. LAKE REDSTONE DEVELOPMENT CORP. LAKE REDSTONE DEVELOPMENT CORP. LAKE REDSTONE DEVELOPMENT CORP. LAKE REDSTONE DEVELOPMENT CORP. LAKE REDSTONE DEVELOPMENT CORP. LAKE REDSTONE DEVELOPMENT CORP. LAKE REDSTONE DEVELOPMENT CORP. LAKE REDSTONE DEVELOPMENT CORP. LAKE REDSTONE DEVELOPMENT CORP. LAKE REDSTONE DEVELOPMENT CORP. LAKE REDSTONE DEVELOPMENT CORP. LAKE REDSTONE DEVELOPMENT CORP. LAKE REDSTONE DEVELOPMENT CORP. LAKE REDSTONE DEVELOPMENT CORP. LAKE REDSTONE DEVELOPMENT CORP. LAKE REDSTONE DEVELOPMENT CORP. LAKE REDSTONE DEVELOPMENT CORP. LAKE REDSTONE DEVELOPMENT CORP. LAKE REDSTONE DEVELOPMENT CORP. LAKE REDSTONE DEVELOPMENT CORP. LAKE REDSTONE DEVELOPMENT CORP	
LAKE REDSTONE DEVELOPMENT CORP.  LAKE REDSTONE DEVELOPMENT CORP.  LAKE REDSTONE DEVELOPMENT CORP.  LAKE REDSTONE DEVELOPMENT CORP.  LAKE REDSTONE DEVELOPMENT CORP.  LAKE REDSTONE DEVELOPMENT CORP.  LAKE REDSTONE DEVELOPMENT CORP.  LAKE REDSTONE DEVELOPMENT CORP.  LAKE REDSTONE DEVELOPMENT CORP.  LAKE REDSTONE DEVELOPMENT CORP.  LAKE REDSTONE DEVELOPMENT CORP.  LAKE REDSTONE DEVELOPMENT CORP.  LAKE REDSTONE DEVELOPMENT CORP.  LAKE REDSTONE DEVELOPMENT CORP.  LAKE REDSTONE DEVELOPMENT CORP.  LAKE REDSTONE DEVELOPMENT CORP.  LAKE REDSTONE DEVELOPMENT CORP.  LAKE REDSTONE DEVELOPMENT CORP.  LAKE REDSTONE DEVELOPMENT CORP.  LAKE REDSTONE DEVELOPMENT CORP.  LAKE REDSTONE DEVELOPMENT CORP.  LAKE REDSTONE DEVELOPMENT CORP.  LAKE REDSTONE DEVELOPMENT CORP.  LAKE REDSTONE DEVELOPMENT CORP.  LAKE REDSTONE DEVELOPMENT CORP.  LAKE REDSTONE DEVELOPMENT CORP.  LAKE REDSTONE DEVELOPMENT CORP.  LAKE REDSTONE DEVELOPMENT CORP.  LAKE REDSTONE DEVELOPMENT CORP.  LAKE REDSTONE DEVELOPMENT CORP.  LAKE REDSTONE DEVELOPMENT CORP.  LAKE REDSTONE DEVELOPMENT CORP.  LAKE REDSTONE DEVELOPMENT CORP.  LAKE REDSTONE DEVELOPMENT CORP.  LAKE REDSTONE DEVELOPMENT CORP.  LAKE REDSTONE DEVELOPMENT CORP.  LAKE REDSTONE DEVELOPMENT CORP.  LAKE REDSTONE DEVELOPMENT CORP.  LAKE REDSTONE DEVELOPMENT CORP.  LAKE REDSTONE DEVELOPMENT CORP.  LAKE REDSTONE DEVELOPMENT CORP.  LAKE REDSTONE DEVELOPMENT CORP.  LAKE REDSTONE DEVELOPMENT CORP.  LAKE REDSTONE DEVELOPMENT CORP.  LAKE REDSTONE DEVELOPMENT CORP.  LAKE REDSTONE DEVELOPMENT CORP.  LAKE REDSTONE DEVELOPMENT CORP.  LAKE REDSTONE DEVELOPMENT CORP.  LAKE REDSTONE DEVELOPMENT CORP.  LAKE REDSTONE DEVELOPMENT CORP.  LAKE REDSTONE DEVELOPMENT CORP.  LAKE REDSTONE DEVELOPMENT CORP.  LAKE REDSTONE DEVELOPMENT CORP.  LAKE REDSTONE DEVELOPMENT CORP.  LAKE REDSTONE DEVELOPMENT CORP.  LAKE REDSTONE DEVELOPMENT CORP.  LAKE REDSTONE DEVELOPMENT CORP.  LAKE REDSTONE DEVELOPMENT CORP.  LAKE REDSTONE DEVELOPMENT CORP.  LAKE REDSTONE DEVELOPMENT CORP.  LAKE REDSTONE DEVELOPMENT CORP.  LAKE REDSTONE DEVELOPMENT CORP.	
LAKE REDSTONE DEVELOPMENT CORP.  LAKE REDSTONE DEVELOPMENT CORP.  LAKE REDSTONE DEVELOPMENT CORP.  LAKE REDSTONE DEVELOPMENT CORP.  LAKE REDSTONE DEVELOPMENT CORP.  LAKE REDSTONE DEVELOPMENT CORP.  LAKE REDSTONE DEVELOPMENT CORP.  LAKE REDSTONE DEVELOPMENT CORP.  LAKE REDSTONE DEVELOPMENT CORP.  LAKE REDSTONE DEVELOPMENT CORP.  LAKE REDSTONE DEVELOPMENT CORP.  LAKE REDSTONE DEVELOPMENT CORP.  LAKE REDSTONE DEVELOPMENT CORP.  LAKE REDSTONE DEVELOPMENT CORP.  LAKE REDSTONE DEVELOPMENT CORP.  LAKE REDSTONE DEVELOPMENT CORP.  LAKE REDSTONE DEVELOPMENT CORP.  LAKE REDSTONE DEVELOPMENT CORP.  LAKE REDSTONE DEVELOPMENT CORP.  LAKE REDSTONE DEVELOPMENT CORP.  LAKE REDSTONE DEVELOPMENT CORP.  LAKE REDSTONE DEVELOPMENT CORP.  LAKE REDSTONE DEVELOPMENT CORP.  LAKE REDSTONE DEVELOPMENT CORP.  LAKE REDSTONE DEVELOPMENT CORP.  LAKE REDSTONE DEVELOPMENT CORP.  LAKE REDSTONE DEVELOPMENT CORP.  LAKE REDSTONE DEVELOPMENT CORP.  LAKE REDSTONE DEVELOPMENT CORP.  LAKE REDSTONE DEVELOPMENT CORP.  LAKE REDSTONE DEVELOPMENT CORP.  LAKE REDSTONE DEVELOPMENT CORP.  LAKE REDSTONE DEVELOPMENT CORP.  LAKE REDSTONE DEVELOPMENT CORP.  LAKE REDSTONE DEVELOPMENT CORP.  LAKE REDSTONE DEVELOPMENT CORP.  LAKE REDSTONE DEVELOPMENT CORP.  LAKE REDSTONE DEVELOPMENT CORP.  LAKE REDSTONE DEVELOPMENT CORP.  LAKE REDSTONE DEVELOPMENT CORP.  LAKE REDSTONE DEVELOPMENT CORP.  LAKE REDSTONE DEVELOPMENT CORP.  LAKE REDSTONE DEVELOPMENT CORP.  LAKE REDSTONE DEVELOPMENT CORP.  LAKE REDSTONE DEVELOPMENT CORP.  LAKE REDSTONE DEVELOPMENT CORP.  LAKE REDSTONE DEVELOPMENT CORP.  LAKE REDSTONE DEVELOPMENT CORP.  LAKE REDSTONE DEVELOPMENT CORP.  LAKE REDSTONE DEVELOPMENT CORP.  LAKE REDSTONE DEVELOPMENT CORP.  LAKE REDSTONE DEVELOPMENT CORP.  LAKE REDSTONE DEVELOPMENT CORP.  LAKE REDSTONE DEVELOPMENT CORP.  LAKE REDSTONE DEVELOPMENT CORP.  LAKE REDSTONE DEVELOPMENT CORP.  LAKE REDSTONE DEVELOPMENT CORP.  LAKE REDSTONE DEVELOPMENT CORP.  LAKE REDSTONE DEVELOPMENT CORP.  LAKE REDSTONE DEVELOPMENT CORP.  LAKE REDSTONE DEVELOPMENT CORP.  LAKE REDSTONE DEVELOPMENT CORP.	TOTAL A SAME AS - 1 (A MARCHANIAN
LAKE REDSTONE DEVELOPMENT CORP.  LAKE REDSTONE DEVELOPMENT CORP.  LAKE REDSTONE DEVELOPMENT CORP.  LAKE REDSTONE DEVELOPMENT CORP.  LAKE REDSTONE DEVELOPMENT CORP.  LAKE REDSTONE DEVELOPMENT CORP.  LAKE REDSTONE DEVELOPMENT CORP.  LAKE REDSTONE DEVELOPMENT CORP.  LAKE REDSTONE DEVELOPMENT CORP.  LAKE REDSTONE DEVELOPMENT CORP.  LAKE REDSTONE DEVELOPMENT CORP.  LAKE REDSTONE DEVELOPMENT CORP.  LAKE REDSTONE DEVELOPMENT CORP.  LAKE REDSTONE DEVELOPMENT CORP.  LAKE REDSTONE DEVELOPMENT CORP.  LAKE REDSTONE DEVELOPMENT CORP.  LAKE REDSTONE DEVELOPMENT CORP.  LAKE REDSTONE DEVELOPMENT CORP.  LAKE REDSTONE DEVELOPMENT CORP.  LAKE REDSTONE DEVELOPMENT CORP.  LAKE REDSTONE DEVELOPMENT CORP.  LAKE REDSTONE DEVELOPMENT CORP.  LAKE REDSTONE DEVELOPMENT CORP.  LAKE REDSTONE DEVELOPMENT CORP.  LAKE REDSTONE DEVELOPMENT CORP.  LAKE REDSTONE DEVELOPMENT CORP.  LAKE REDSTONE DEVELOPMENT CORP.  LAKE REDSTONE DEVELOPMENT CORP.  LAKE REDSTONE DEVELOPMENT CORP.  LAKE REDSTONE DEVELOPMENT CORP.  LAKE REDSTONE DEVELOPMENT CORP.  LAKE REDSTONE DEVELOPMENT CORP.  LAKE REDSTONE DEVELOPMENT CORP.  LAKE REDSTONE DEVELOPMENT CORP.  LAKE REDSTONE DEVELOPMENT CORP.  LAKE REDSTONE DEVELOPMENT CORP.  LAKE REDSTONE DEVELOPMENT CORP.  LAKE REDSTONE DEVELOPMENT CORP.  LAKE REDSTONE DEVELOPMENT CORP.  LAKE REDSTONE DEVELOPMENT CORP.  LAKE REDSTONE DEVELOPMENT CORP.  LAKE REDSTONE DEVELOPMENT CORP.  LAKE REDSTONE DEVELOPMENT CORP.  LAKE REDSTONE DEVELOPMENT CORP.  LAKE REDSTONE DEVELOPMENT CORP.  LAKE REDSTONE DEVELOPMENT CORP.  LAKE REDSTONE DEVELOPMENT CORP.  LAKE REDSTONE DEVELOPMENT CORP.  LAKE REDSTONE DEVELOPMENT CORP.  LAKE REDSTONE DEVELOPMENT CORP.  LAKE REDSTONE DEVELOPMENT CORP.  LAKE REDSTONE DEVELOPMENT CORP.  LAKE REDSTONE DEVELOPMENT CORP.  LAKE REDSTONE DEVELOPMENT CORP.  LAKE REDSTONE DEVELOPMENT CORP.  LAKE REDSTONE DEVELOPMENT CORP.  LAKE REDSTONE DEVELOPMENT CORP.  LAKE REDSTONE DEVELOPMENT CORP.  LAKE REDSTONE DEVELOPMENT CORP.  LAKE REDSTONE DEVELOPMENT CORP.  LAKE REDSTONE DEVELOPMENT CORP.  LAKE REDSTONE DEVELOPMENT CORP.	
LAKE REDSTONE DEVELOPMENT CORP.  LAKE REDSTONE DEVELOPMENT CORP.  LAKE REDSTONE DEVELOPMENT CORP.  LAKE REDSTONE DEVELOPMENT CORP.  LAKE REDSTONE DEVELOPMENT CORP.  LAKE REDSTONE DEVELOPMENT CORP.  LAKE REDSTONE DEVELOPMENT CORP.  LAKE REDSTONE DEVELOPMENT CORP.  LAKE REDSTONE DEVELOPMENT CORP.  LAKE REDSTONE DEVELOPMENT CORP.  LAKE REDSTONE DEVELOPMENT CORP.  LAKE REDSTONE DEVELOPMENT CORP.  LAKE REDSTONE DEVELOPMENT CORP.  LAKE REDSTONE DEVELOPMENT CORP.  LAKE REDSTONE DEVELOPMENT CORP.  LAKE REDSTONE DEVELOPMENT CORP.  LAKE REDSTONE DEVELOPMENT CORP.  LAKE REDSTONE DEVELOPMENT CORP.  LAKE REDSTONE DEVELOPMENT CORP.  LAKE REDSTONE DEVELOPMENT CORP.  LAKE REDSTONE DEVELOPMENT CORP.  LAKE REDSTONE DEVELOPMENT CORP.  LAKE REDSTONE DEVELOPMENT CORP.  LAKE REDSTONE DEVELOPMENT CORP.  LAKE REDSTONE DEVELOPMENT CORP.  LAKE REDSTONE DEVELOPMENT CORP.  LAKE REDSTONE DEVELOPMENT CORP.  LAKE REDSTONE DEVELOPMENT CORP.  LAKE REDSTONE DEVELOPMENT CORP.  LAKE REDSTONE DEVELOPMENT CORP.  LAKE REDSTONE DEVELOPMENT CORP.  LAKE REDSTONE DEVELOPMENT CORP.  LAKE REDSTONE DEVELOPMENT CORP.  LAKE REDSTONE DEVELOPMENT CORP.  LAKE REDSTONE DEVELOPMENT CORP.  LAKE REDSTONE DEVELOPMENT CORP.  LAKE REDSTONE DEVELOPMENT CORP.  LAKE REDSTONE DEVELOPMENT CORP.  LAKE REDSTONE DEVELOPMENT CORP.  LAKE REDSTONE DEVELOPMENT CORP.  LAKE REDSTONE DEVELOPMENT CORP.  LAKE REDSTONE DEVELOPMENT CORP.  LAKE REDSTONE DEVELOPMENT CORP.  LAKE REDSTONE DEVELOPMENT CORP.  LAKE REDSTONE DEVELOPMENT CORP.  LAKE REDSTONE DEVELOPMENT CORP.  LAKE REDSTONE DEVELOPMENT CORP.  LAKE REDSTONE DEVELOPMENT CORP.  LAKE REDSTONE DEVELOPMENT CORP.  LAKE REDSTONE DEVELOPMENT CORP.  LAKE REDSTONE DEVELOPMENT CORP.  LAKE REDSTONE DEVELOPMENT CORP.  LAKE REDSTONE DEVELOPMENT CORP.  LAKE REDSTONE DEVELOPMENT CORP.  LAKE REDSTONE DEVELOPMENT CORP.  LAKE REDSTONE DEVELOPMENT CORP.  LAKE REDSTONE DEVELOPMENT CORP.  LAKE REDSTONE DEVELOPMENT CORP.  LAKE REDSTONE DEVELOPMENT CORP.  LAKE REDSTONE DEVELOPMENT CORP.  LAKE REDSTONE DEVELOPMENT CORP.  LAKE REDSTONE DEVELOPMENT CORP.	
LAKE REDSTONE DEVELOPMENT CORP.  LAKE REDSTONE DEVELOPMENT CORP.  LAKE REDSTONE DEVELOPMENT CORP.  LAKE REDSTONE DEVELOPMENT CORP.  LAKE REDSTONE DEVELOPMENT CORP.  LAKE REDSTONE DEVELOPMENT CORP.  LAKE REDSTONE DEVELOPMENT CORP.  LAKE REDSTONE DEVELOPMENT CORP.  LAKE REDSTONE DEVELOPMENT CORP.  LAKE REDSTONE DEVELOPMENT CORP.  LAKE REDSTONE DEVELOPMENT CORP.  LAKE REDSTONE DEVELOPMENT CORP.  LAKE REDSTONE DEVELOPMENT CORP.  LAKE REDSTONE DEVELOPMENT CORP.  LAKE REDSTONE DEVELOPMENT CORP.  LAKE REDSTONE DEVELOPMENT CORP.  LAKE REDSTONE DEVELOPMENT CORP.  LAKE REDSTONE DEVELOPMENT CORP.  LAKE REDSTONE DEVELOPMENT CORP.  LAKE REDSTONE DEVELOPMENT CORP.  LAKE REDSTONE DEVELOPMENT CORP.  LAKE REDSTONE DEVELOPMENT CORP.  LAKE REDSTONE DEVELOPMENT CORP.  LAKE REDSTONE DEVELOPMENT CORP.  LAKE REDSTONE DEVELOPMENT CORP.  LAKE REDSTONE DEVELOPMENT CORP.  LAKE REDSTONE DEVELOPMENT CORP.  LAKE REDSTONE DEVELOPMENT CORP.  LAKE REDSTONE DEVELOPMENT CORP.  LAKE REDSTONE DEVELOPMENT CORP.  LAKE REDSTONE DEVELOPMENT CORP.  LAKE REDSTONE DEVELOPMENT CORP.  LAKE REDSTONE DEVELOPMENT CORP.  LAKE REDSTONE DEVELOPMENT CORP.  LAKE REDSTONE DEVELOPMENT CORP.  LAKE REDSTONE DEVELOPMENT CORP.  LAKE REDSTONE DEVELOPMENT CORP.  LAKE REDSTONE DEVELOPMENT CORP.  LAKE REDSTONE DEVELOPMENT CORP.  LAKE REDSTONE DEVELOPMENT CORP.  LAKE REDSTONE DEVELOPMENT CORP.  LAKE REDSTONE DEVELOPMENT CORP.  LAKE REDSTONE DEVELOPMENT CORP.  LAKE REDSTONE DEVELOPMENT CORP.  LAKE REDSTONE DEVELOPMENT CORP.  LAKE REDSTONE DEVELOPMENT CORP.  LAKE REDSTONE DEVELOPMENT CORP.  LAKE REDSTONE DEVELOPMENT CORP.  LAKE REDSTONE DEVELOPMENT CORP.  LAKE REDSTONE DEVELOPMENT CORP.  LAKE REDSTONE DEVELOPMENT CORP.  LAKE REDSTONE DEVELOPMENT CORP.  LAKE REDSTONE DEVELOPMENT CORP.  LAKE REDSTONE DEVELOPMENT CORP.  LAKE REDSTONE DEVELOPMENT CORP.  LAKE REDSTONE DEVELOPMENT CORP.  LAKE REDSTONE DEVELOPMENT CORP.  LAKE REDSTONE DEVELOPMENT CORP.  LAKE REDSTONE DEVELOPMENT CORP.  LAKE REDSTONE DEVELOPMENT CORP.  LAKE REDSTONE DEVELOPMENT CORP.  LAKE REDSTONE DEVELOPMENT CORP.	
LAKE REDSTONE DEVELOPMENT CORP.  LAKE REDSTONE DEVELOPMENT CORP.  LAKE REDSTONE DEVELOPMENT CORP.  LAKE REDSTONE DEVELOPMENT CORP.  LAKE REDSTONE DEVELOPMENT CORP.  LAKE REDSTONE DEVELOPMENT CORP.  LAKE REDSTONE DEVELOPMENT CORP.  LAKE REDSTONE DEVELOPMENT CORP.  LAKE REDSTONE DEVELOPMENT CORP.  LAKE REDSTONE DEVELOPMENT CORP.  LAKE REDSTONE DEVELOPMENT CORP.  LAKE REDSTONE DEVELOPMENT CORP.  LAKE REDSTONE DEVELOPMENT CORP.  LAKE REDSTONE DEVELOPMENT CORP.  LAKE REDSTONE DEVELOPMENT CORP.  LAKE REDSTONE DEVELOPMENT CORP.  LAKE REDSTONE DEVELOPMENT CORP.  LAKE REDSTONE DEVELOPMENT CORP.  LAKE REDSTONE DEVELOPMENT CORP.  LAKE REDSTONE DEVELOPMENT CORP.  LAKE REDSTONE DEVELOPMENT CORP.  LAKE REDSTONE DEVELOPMENT CORP.  LAKE REDSTONE DEVELOPMENT CORP.  Robert F. Ott, etux  JAGONG 1972  W. Deed 379805  JAGONG 1972  W. Deed 380076  JAGONG 1972  W. Deed 380076  JAGONG 1972  W. Deed 380076  JAGONG 1972  W. Deed 380076  JAGONG 1972  JAGONG 1972  JAGONG 1972  JAGONG 1972  LOT 30 Robin Addition to Lake Redstone Sub., etc.  JAGONG 1972  LOT 30 Robin Addition to Lake Redstone Sub., etc.  JAGONG 1972  LOT 30 Robin Addition to Lake Redstone Sub., etc.  JAGONG 1972  LOT 30 Robin Addition to Lake Redstone Sub., etc.  JAGONG 1972  LOT 30 Robin Addition to Lake Redstone Sub., etc.  JAGONG 1972  LOT 30 Robin Addition to Lake Redstone Sub., etc.  JAGONG 1972  LOT 30 Robin Addition to Lake Redstone Sub., etc.  JAGONG 1972  LOT 30 Robin Addition to Lake Redstone Sub., etc.  JAGONG 1972  LOT 30 Robin Addition to Lake Redstone Sub., etc.  JAGONG 1972  LOT 30 Robin Addition to Lake Redstone Sub., etc.  JAGONG 1972  LOT 30 Robin Addition to Lake Redstone Sub., etc.  JAGONG 1972  JAGONG 1972  JAGONG 1972  JAGONG 1972  JAGONG 1972  JAGONG 1972  JAGONG 1972  JAGONG 1972  JAGONG 1972  JAGONG 1972  JAGONG 1972  JAGONG 1972  JAGONG 1972  JAGONG 1972  JAGONG 1972  JAGONG 1972  JAGONG 1972  JAGONG 1972  JAGONG 1972  JAGONG 1972  JAGONG 1972  JAGONG 1972  JAGONG 1972  JAGONG 1972  JAGONG 1972  JAGONG 1972  JAGONG 1972  JAGONG 1972  JAGONG 1972  J	To the same of the same of the same of the same of the same of the same of the same of the same of the same of the same of the same of the same of the same of the same of the same of the same of the same of the same of the same of the same of the same of the same of the same of the same of the same of the same of the same of the same of the same of the same of the same of the same of the same of the same of the same of the same of the same of the same of the same of the same of the same of the same of the same of the same of the same of the same of the same of the same of the same of the same of the same of the same of the same of the same of the same of the same of the same of the same of the same of the same of the same of the same of the same of the same of the same of the same of the same of the same of the same of the same of the same of the same of the same of the same of the same of the same of the same of the same of the same of the same of the same of the same of the same of the same of the same of the same of the same of the same of the same of the same of the same of the same of the same of the same of the same of the same of the same of the same of the same of the same of the same of the same of the same of the same of the same of the same of the same of the same of the same of the same of the same of the same of the same of the same of the same of the same of the same of the same of the same of the same of the same of the same of the same of the same of the same of the same of the same of the same of the same of the same of the same of the same of the same of the same of the same of the same of the same of the same of the same of the same of the same of the same of the same of the same of the same of the same of the same of the same of the same of the same of the same of the same of the same of the same of the same of the same of the same of the same of the same of the same of the same of the same of the same of the same of the same of the same of the same of the same of the same of the same of the
LAKE REDSTONE DEVELOPMENT CORP.  Richard E. Clark  Rechard E. Clark  LAKE REDSTONE DEVELOPMENT CORP.  LAKE REDSTONE DEVELOPMENT CORP.  LAKE REDSTONE DEVELOPMENT CORP.  LAKE REDSTONE DEVELOPMENT CORP.  LAKE REDSTONE DEVELOPMENT CORP.  LAKE REDSTONE DEVELOPMENT CORP.  LAKE REDSTONE DEVELOPMENT CORP.  LAKE REDSTONE DEVELOPMENT CORP.  LAKE REDSTONE DEVELOPMENT CORP.  LAKE REDSTONE DEVELOPMENT CORP.  LAKE REDSTONE DEVELOPMENT CORP.  LAKE REDSTONE DEVELOPMENT CORP.  LAKE REDSTONE DEVELOPMENT CORP.  LAKE REDSTONE DEVELOPMENT CORP.  LAKE REDSTONE DEVELOPMENT CORP.  LAKE REDSTONE DEVELOPMENT CORP.  LAKE REDSTONE DEVELOPMENT CORP.  Robert F. Ott, etux  Jacobs Amar.  Jacobs Amar.  Jacobs Amar.  Jacobs Amar.  Jacobs Amar.  Jacobs Amar.  Jacobs Amar.  Jacobs Amar.  Jacobs Amar.  Jacobs Amar.  Jacobs Amar.  Jacobs Amar.  Jacobs Amar.  Jacobs Amar.  Jacobs Amar.  Jacobs Amar.  Jacobs Amar.  Jacobs Amar.  Jacobs Amar.  Jacobs Amar.  Jacobs Amar.  Jacobs Amar.  Jacobs Amar.  Jacobs Amar.  Jacobs Amar.  Jacobs Amar.  Jacobs Amar.  Jacobs Amar.  Jacobs Amar.  Jacobs Amar.  Jacobs Amar.  Jacobs Amar.  Jacobs Amar.  Jacobs Amar.  Jacobs Amar.  Jacobs Amar.  Jacobs Amar.  Jacobs Amar.  Jacobs Amar.  Jacobs Amar.  Jacobs Amar.  Jacobs Amar.  Jacobs Amar.  Jacobs Amar.  Jacobs Amar.  Jacobs Amar.  Jacobs Amar.  Jacobs Amar.  Jacobs Amar.  Jacobs Amar.  Jacobs Amar.  Jacobs Amar.  Jacobs Amar.  Jacobs Amar.  Jacobs Amar.  Jacobs Amar.  Jacobs Amar.  Jacobs Amar.  Jacobs Amar.  Jacobs Amar.  Jacobs Amar.  Jacobs Amar.  Jacobs Amar.  Jacobs Amar.  Jacobs Amar.  Jacobs Amar.  Jacobs Amar.  Jacobs Amar.  Jacobs Amar.  Jacobs Amar.  Jacobs Amar.  Jacobs Amar.  Jacobs Amar.  Jacobs Amar.  Jacobs Amar.  Jacobs Amar.  Jacobs Amar.  Jacobs Amar.  Jacobs Amar.  Jacobs Amar.  Jacobs Amar.  Jacobs Amar.  Jacobs Amar.  Jacobs Amar.  Jacobs Amar.  Jacobs Amar.  Jacobs Amar.  Jacobs Amar.  Jacobs Amar.  Jacobs Amar.  Jacobs Amar.  Jacobs Amar.  Jacobs Amar.  Jacobs Amar.  Jacobs Amar.  Jacobs Amar.  Jacobs Amar.  Jacobs Amar.  Jacobs Amar.  Jacobs Am	الوجود المجادة المجادة المجادة المجادة المجادة المجادة المجادة المجادة المجادة المجادة المجادة المجادة المجادة المجادة المجادة المجادة المجادة المجادة المجادة المجادة المجادة المجادة المجادة المجادة المجادة المجادة المجادة المجادة المجادة المجادة المجادة المجادة المجادة المجادة المجادة المجادة المجادة المجادة المجادة المجادة المجادة المجادة المجادة المجادة المجادة المجادة المجادة المجادة المجادة المجادة المجادة المجادة المجادة المجادة المجادة المجادة المجادة المجادة المجادة المجادة المجادة المجادة المجادة المجادة المجادة المجادة المجادة المجادة المجادة المجادة المجادة المجادة المجادة المجادة المجادة المجادة المجادة المجادة المجادة المجادة المجادة المجادة المجادة المجادة المجادة المجادة المجادة المجادة المجادة المجادة المجادة المجادة المجادة المجادة المجادة المجادة المجادة المجادة المجادة المجادة المجادة المجادة المجادة المجادة المجادة المجادة المجادة المجادة المجادة المجادة المجادة المجادة المجادة المجادة المجادة المجادة المجادة المجادة المجادة المجادة المجادة المجادة المجادة المجادة المجادة المجادة المجادة المجادة المجادة المجادة المجادة المجادة المجادة المجادة المجادة المجادة المجادة المجادة المجادة المجادة المجادة المجادة المجادة المجادة المجادة المجادة المجادة المجادة المجادة المجادة المجادة المجادة المجادة المجادة المجادة المجادة المجادة المجادة المجادة المجادة المجادة المجادة المجادة المجادة المجادة المجادة المجادة المجادة المجادة المجادة المجادة المجادة المجادة المجادة المجادة المجادة المجادة المجادة المجادة المجادة المجادة المجادة المجادة المجادة المجادة المجادة المجادة المجادة المجادة المجادة المجادة المجادة المجادة المجادة المجادة المجادة المجادة المجادة المجادة المجادة المجادة المجادة المجادة المجادة المجادة المجادة المجادة المجادة المجادة المجادة المجادة المجادة المجادة المجادة المجادة المجادة المجادة المجادة المجادة المجادة المجادة المجادة المجادة المجادة المجادة المجادة المجادة المجادة المجادة المجادة المجادة المجادة المجادة المجادة المجادة المجادة المجادة المجادة المجادة المجادة المجادة المجادة المجادة المجادة المجادة المجادة المجادة المجادة المجادة المجادة المجادة المجادة المجادة المجادة المجادة
LAKE REDSTONE DEVELOPMENT CORP.   Richard E. Clark   N. Deed   1972   1972   10   1:00 PM   12h   12h   12h   12h   12h   12h   12h   12h   12h   12h   12h   12h   12h   12h   12h   12h   12h   12h   12h   12h   12h   12h   12h   12h   12h   12h   12h   12h   12h   12h   12h   12h   12h   12h   12h   12h   12h   12h   12h   12h   12h   12h   12h   12h   12h   12h   12h   12h   12h   12h   12h   12h   12h   12h   12h   12h   12h   12h   12h   12h   12h   12h   12h   12h   12h   12h   12h   12h   12h   12h   12h   12h   12h   12h   12h   12h   12h   12h   12h   12h   12h   12h   12h   12h   12h   12h   12h   12h   12h   12h   12h   12h   12h   12h   12h   12h   12h   12h   12h   12h   12h   12h   12h   12h   12h   12h   12h   12h   12h   12h   12h   12h   12h   12h   12h   12h   12h   12h   12h   12h   12h   12h   12h   12h   12h   12h   12h   12h   12h   12h   12h   12h   12h   12h   12h   12h   12h   12h   12h   12h   12h   12h   12h   12h   12h   12h   12h   12h   12h   12h   12h   12h   12h   12h   12h   12h   12h   12h   12h   12h   12h   12h   12h   12h   12h   12h   12h   12h   12h   12h   12h   12h   12h   12h   12h   12h   12h   12h   12h   12h   12h   12h   12h   12h   12h   12h   12h   12h   12h   12h   12h   12h   12h   12h   12h   12h   12h   12h   12h   12h   12h   12h   12h   12h   12h   12h   12h   12h   12h   12h   12h   12h   12h   12h   12h   12h   12h   12h   12h   12h   12h   12h   12h   12h   12h   12h   12h   12h   12h   12h   12h   12h   12h   12h   12h   12h   12h   12h   12h   12h   12h   12h   12h   12h   12h   12h   12h   12h   12h   12h   12h   12h   12h   12h   12h   12h   12h   12h   12h   12h   12h   12h   12h   12h   12h   12h   12h   12h   12h   12h   12h   12h   12h   12h   12h   12h   12h   12h   12h   12h   12h   12h   12h   12h   12h   12h   12h   12h   12h   12h   12h   12h   12h   12h   12h   12h   12h   12h   12h   12h   12h   12h   12h   12h   12h   12h   12h   12h   12h   12h   12h   12h   12h   12h   12h   12h   12h   12h   12h   12h   12h   12h   12h   12h   12h   12	
LAKE REDSTONE DEVELOPMENT CORP.  LAKE REDSTONE DEVELOPMENT CORP.  LAKE REDSTONE DEVELOPMENT CORP.  LAKE REDSTONE DEVELOPMENT CORP.  LAKE REDSTONE DEVELOPMENT CORP.  LAKE REDSTONE DEVELOPMENT CORP.  LAKE REDSTONE DEVELOPMENT CORP.  LAKE REDSTONE DEVELOPMENT CORP.  LAKE REDSTONE DEVELOPMENT CORP.  LAKE REDSTONE DEVELOPMENT CORP.  LAKE REDSTONE DEVELOPMENT CORP.  LAKE REDSTONE DEVELOPMENT CORP.  LAKE REDSTONE DEVELOPMENT CORP.  LAKE REDSTONE DEVELOPMENT CORP.  LAKE REDSTONE DEVELOPMENT CORP.  LAKE REDSTONE DEVELOPMENT CORP.  LAKE REDSTONE DEVELOPMENT CORP.  LAKE REDSTONE DEVELOPMENT CORP.  LAKE REDSTONE DEVELOPMENT CORP.  LAKE REDSTONE DEVELOPMENT CORP.  LAKE REDSTONE DEVELOPMENT CORP.  LAKE REDSTONE DEVELOPMENT CORP.  LAKE REDSTONE DEVELOPMENT CORP.  LAKE REDSTONE DEVELOPMENT CORP.  LAKE REDSTONE DEVELOPMENT CORP.  LAKE REDSTONE DEVELOPMENT CORP.  LAKE REDSTONE DEVELOPMENT CORP.  LAKE REDSTONE DEVELOPMENT CORP.  LAKE REDSTONE DEVELOPMENT CORP.  LAKE REDSTONE DEVELOPMENT CORP.  LAKE REDSTONE DEVELOPMENT CORP.  LAKE REDSTONE DEVELOPMENT CORP.  LAKE REDSTONE DEVELOPMENT CORP.  LAKE REDSTONE DEVELOPMENT CORP.  LAKE REDSTONE DEVELOPMENT CORP.  Dale S. Hamilton, etux  M. Deed  380352  1972  M. Deed  380351  1972  M. Deed  380352  1972  M. Deed  380352  1972  Lot 11 Heron Addition to Lake Redstone Sub., etc.  367  Lot 1974 Add. to Lake Redstone Sub.  Lot 11 Mockingbird Add. to Lake Redstone Sub., etc.  10 11 Heron Addition to Lake Redstone Sub., etc.  380114  367  Lot 1972  Lot 1972  Lot 23 Tanager Addition to Lake Redstone Sub., etc.  380351  Lot 71 Catbird Add Lake Redstone Sub., etc.  380352  Lot 75 Wren Add Lake Redstone Sub., etc.  11 150 AM  150 AM  150 AM  150 AM  150 AM  150 AM  150 AM  150 AM  150 AM  150 AM  150 AM  150 AM  150 AM  150 AM  150 AM  150 AM  150 AM  150 AM  150 AM  150 AM  150 AM  150 AM  150 AM  150 AM  150 AM  150 AM  150 AM  150 AM  150 AM  150 AM  150 AM  150 AM  150 AM  150 AM  150 AM  150 AM  150 AM  150 AM  150 AM  150 AM  150 AM  150 AM  150 AM  150 AM  150 AM  150 AM  150 AM  150 AM  150	
LAKE REDSTONE DEVELOPMENT CORP.  LAKE REDSTONE DEVELOPMENT CORP.  LAKE REDSTONE DEVELOPMENT CORP.  LAKE REDSTONE DEVELOPMENT CORP.  LAKE REDSTONE DEVELOPMENT CORP.  LAKE REDSTONE DEVELOPMENT CORP.  LAKE REDSTONE DEVELOPMENT CORP.  LAKE REDSTONE DEVELOPMENT CORP.  LAKE REDSTONE DEVELOPMENT CORP.  LAKE REDSTONE DEVELOPMENT CORP.  LAKE REDSTONE DEVELOPMENT CORP.  LAKE REDSTONE DEVELOPMENT CORP.  LAKE REDSTONE DEVELOPMENT CORP.  LAKE REDSTONE DEVELOPMENT CORP.  LAKE REDSTONE DEVELOPMENT CORP.  LAKE REDSTONE DEVELOPMENT CORP.  LAKE REDSTONE DEVELOPMENT CORP.  LAKE REDSTONE DEVELOPMENT CORP.  LAKE REDSTONE DEVELOPMENT CORP.  LAKE REDSTONE DEVELOPMENT CORP.  LAKE REDSTONE DEVELOPMENT CORP.  LAKE REDSTONE DEVELOPMENT CORP.  LAKE REDSTONE DEVELOPMENT CORP.  LAKE REDSTONE DEVELOPMENT CORP.  LAKE REDSTONE DEVELOPMENT CORP.  LAKE REDSTONE DEVELOPMENT CORP.  August Gapinske, Jr.,etux  M.Deed Mar. 13 10:10 AM 1413  10:10 PM 127 10 1:00 PM 127 10 1:00 PM 127 127 127 127 127 127 127 127 127 127	
LAKE REDSTONE DEVELOPMENT CORP.  Richard H. Moyer, etux  380077  LAKE REDSTONE DEVELOPMENT CORP.  Herbert B. Schultz, etux  380114  No. Deed  38077  LAKE REDSTONE DEVELOPMENT CORP.  Herbert B. Schultz, etux  380114  W. Deed  380114  Mar.  380114  Mar.  380114  Mar.  380114  Mar.  380114  Mar.  380115  LAKE REDSTONE DEVELOPMENT CORP.  LAKE REDSTONE DEVELOPMENT CORP.  LAKE REDSTONE DEVELOPMENT CORP.  LAKE REDSTONE DEVELOPMENT CORP.  LAKE REDSTONE DEVELOPMENT CORP.  LAKE REDSTONE DEVELOPMENT CORP.  LAKE REDSTONE DEVELOPMENT CORP.  LAKE REDSTONE DEVELOPMENT CORP.  LAKE REDSTONE DEVELOPMENT CORP.  LAKE REDSTONE DEVELOPMENT CORP.  LAKE REDSTONE DEVELOPMENT CORP.  Dale S. Hamilton, etux  M. Deed  Mar.  380178  Mar.  380178  Mar.  380178  Mar.  380178  Mar.  380178  Mar.  380178  Mar.  380178  Mar.  380178  Mar.  380178  Mar.  380178  Mar.  380178  Mar.  380178  Mar.  380178  Mar.  380178  Mar.  380178  Mar.  380178  Mar.  380178  Mar.  380178  Mar.  380178  Mar.  380178  Mar.  380178  Mar.  380178  Mar.  380178  Mar.  380178  Mar.  380178  Mar.  380178  Mar.  380178  Mar.  380178  Mar.  380178  Mar.  380178  Mar.  380178  Mar.  380178  Mar.  380178  Mar.  380178  Mar.  380178  Mar.  380178  Mar.  380178  Mar.  380178  Mar.  380178  Mar.  380178  Mar.  380178  Mar.  380178  Mar.  380178  Mar.  380178  Mar.  380178  Mar.  380178  Mar.  380178  Mar.  380178  Mar.  380178  Mar.  380178  Mar.  380178  Mar.  380178  Mar.  380178  Mar.  380178  Mar.  380178  Mar.  380178  Mar.  380178  Mar.  380178  Mar.  380178  Mar.  380178  Mar.  380178  Mar.  380178  Mar.  380178  Mar.  380178  Mar.  380178  Mar.  380178  Mar.  380178  Mar.  380178  Mar.  380178  Mar.  380178  Mar.  380178  Mar.  380178  Mar.  380178  Mar.  380178  Mar.  380178  Mar.  380178  Mar.  380178  Mar.  380178  Mar.  380178  Mar.  380178  Mar.  380178  Mar.  380178  Mar.  380178  Mar.  380178  Mar.  380178  Mar.  380178  Mar.  380178  Mar.  380178  Mar.  380178  Mar.  380178  Mar.  380178  Mar.  380178  Mar.  380178  Mar.  380178  Mar.  380178  Mar.  380178  Mar	
LAKE REDSTONE DEVELOPMENT CORP.  LAKE REDSTONE DEVELOPMENT CORP.  LAKE REDSTONE DEVELOPMENT CORP.  LAKE REDSTONE DEVELOPMENT CORP.  LAKE REDSTONE DEVELOPMENT CORP.  LAKE REDSTONE DEVELOPMENT CORP.  LAKE REDSTONE DEVELOPMENT CORP.  LAKE REDSTONE DEVELOPMENT CORP.  LAKE REDSTONE DEVELOPMENT CORP.  LAKE REDSTONE DEVELOPMENT CORP.  LAKE REDSTONE DEVELOPMENT CORP.  LAKE REDSTONE DEVELOPMENT CORP.  LAKE REDSTONE DEVELOPMENT CORP.  LAKE REDSTONE DEVELOPMENT CORP.  LAKE REDSTONE DEVELOPMENT CORP.  LAKE REDSTONE DEVELOPMENT CORP.  August Gapinske, Jr., etux  Balondr  W. Deed Mar.  380156  1972  W. Deed Mar.  380178  1972  W. Deed Mar.  380178  1972  W. Deed Mar.  380351  1972  W. Deed Mar.  380351  1972  W. Deed Mar.  380351  1972  W. Deed Mar.  380351  1972  W. Deed Mar.  380351  1972  W. Deed Mar.  380351  1972  W. Deed Mar.  380351  1972  W. Deed Mar.  380351  1972  W. Deed Mar.  380351  1972  W. Deed Mar.  380351  1972  W. Deed Mar.  380351  1972  W. Deed Mar.  380351  1972  W. Deed Mar.  380351  1972  W. Deed Mar.  380351  1972  W. Deed Mar.  380351  1972  W. Deed Mar.  380351  1972  W. Deed Mar.  380351  1972  W. Deed Mar.  380351  1972  W. Deed Mar.  380351  1972  W. Deed Mar.  380351  1972  W. Deed Mar.  380351  1972  W. Deed Mar.  380351  1972  W. Deed Mar.  380351  1972  W. Deed Mar.  380351  1972  W. Deed Mar.  380351  367  Lot 11 Heron Addition to Lake Redstone Sub., etc.  380351  Lot 23 Tanager Addition to Lake Redstone Sub., etc.  380351  Lot 75 Wren Add Lake Redstone Sub., etc.  380352  Lot #23 Canary Add Lake Redstone Sub. etc.  380353  1972  W. Deed Mar.  380351  380367  1972  W. Deed Mar.  380351  380367  1972  W. Deed Mar.  380351  297  11:50 AM  297  11:50 AM  297  11:50 AM  297  11:50 AM  297  11:50 AM  297  11:50 AM  367  Lot 13 Heron Addition to Lake Redstone Sub., etc.  380351  Lot 13 Heron Addition to Lake Redstone Sub., etc.  380351  297  Lot 197  Lot 197  Lot 197  Lot 197  Lot 197  Lot 197  Lot 197  Lot 197  Lot 197  Lot 197  Lot 197  Lot 197  Lot 197  Lot 197  Lot 197  Lot 197  Lot 197  Lot 1	
LAKE REDSTONE DEVELOPMENT CORP.  Edwin R. Matush, etux  380144  W. Deed Mar. 9 1:25 PM 416  LAKE REDSTONE DEVELOPMENT CORP.  Robert F. Ott, etux  380156  1972  W. Deed Mar. 10 10:50 AM 425  LAKE REDSTONE DEVELOPMENT CORP.  George E. Riha, etal  LAKE REDSTONE DEVELOPMENT CORP.  LAKE REDSTONE DEVELOPMENT CORP.  LAKE REDSTONE DEVELOPMENT CORP.  LAKE REDSTONE DEVELOPMENT CORP.  August Gapinske, Jr., etux  W. Deed Mar. 13 10:10 AM 443  380351  1972  W. Deed Mar. 27 11:50 AM 593  380352  1972  LAKE REDSTONE DEVELOPMENT CORP.  Dale S. Hamilton, etux  W. Deed Mar. 27 11:50 AM 593  367  Lot 75 Wren Add Lake Redstone Sub., etc.  380352  1972  10:10 AM 443  10:10 AM 443  10:10 AM 443  10:10 AM 443  10:10 AM 443  10:10 AM 443  10:10 AM 443  10:10 AM 443  10:10 AM 443  10:10 AM 443  10:10 AM 443  10:10 AM 443  10:10 AM 443  10:10 AM 443  10:10 AM 443  10:10 AM 443  10:10 AM 443  10:10 AM 443  10:10 AM 443  10:10 AM 443  10:10 AM 443  10:10 AM 443  10:10 AM 443  10:10 AM 443  10:10 AM 443  10:10 AM 443  10:10 AM 443  10:10 AM 443  10:10 AM 443  10:10 AM 443  10:10 AM 443  10:10 AM 443  10:10 AM 443  10:10 AM 443  10:10 AM 443  10:10 AM 443  10:10 AM 443  10:10 AM 443  10:10 AM 443  10:10 AM 443  10:10 AM 443  10:10 AM 443  10:10 AM 443  10:10 AM 443  10:10 AM 443  10:10 AM 443  10:10 AM 443  10:10 AM 443  10:10 AM 443  10:10 AM 443  10:10 AM 443  10:10 AM 443  10:10 AM 443  10:10 AM 443  10:10 AM 443  10:10 AM 443  10:10 AM 443  10:10 AM 443  10:10 AM 443  10:10 AM 443  10:10 AM 443  10:10 AM 443  10:10 AM 443  10:10 AM 443  10:10 AM 443  10:10 AM 443  10:10 AM 443  10:10 AM 443  10:10 AM 443  10:10 AM 443  10:10 AM 443  10:10 AM 443  10:10 AM 443  10:10 AM 443  10:10 AM 443  10:10 AM 443  10:10 AM 443  10:10 AM 443  10:10 AM 443  10:10 AM 443  10:10 AM 443  10:10 AM 443  10:10 AM 443  10:10 AM 443  10:10 AM 443  10:10 AM 443  10:10 AM 443  10:10 AM 443  10:10 AM 443  10:10 AM 443  10:10 AM 443  10:10 AM 443  10:10 AM 443  10:10 AM 443  10:10 AM 443  10:10 AM 443  10:10 AM 443  10:10 AM 443  10:10 AM 443  10:10 AM 443  10:10	
LAKE REDSTONE DEVELOPMENT CORP.  Robert F. Ott, etux  Robert F. Ott, etux  Robert F. Ott, etux  Robert F. Ott, etux  Robert F. Ott, etux  Robert F. Ott, etux  Robert F. Ott, etux  Robert F. Ott, etux  Robert F. Ott, etux  Robert F. Ott, etux  Robert F. Ott, etux  Robert F. Ott, etux  Robert F. Ott, etux  Robert F. Ott, etux  Robert F. Ott, etux  Robert F. Ott, etux  Robert F. Ott, etux  Robert F. Ott, etux  Robert F. Ott, etux  Robert F. Ott, etux  Robert F. Ott, etux  Robert F. Ott, etux  Robert F. Ott, etux  Robert F. Ott, etux  Robert F. Ott, etux  Robert F. Ott, etux  Robert F. Ott, etux  Robert F. Ott, etux  Robert F. Ott, etux  Robert F. Ott, etux  Robert F. Ott, etux  Robert F. Ott, etux  Robert F. Ott, etux  Robert F. Ott, etux  Robert F. Ott, etux  Robert F. Ott, etux  Robert F. Ott, etux  Robert F. Ott, etux  Robert F. Ott, etux  Robert F. Ott, etux  Robert F. Ott, etux  Robert F. Ott, etux  Robert F. Ott, etux  Robert F. Ott, etux  Robert F. Ott, etux  Robert F. Ott, etux  Robert F. Ott, etux  Robert F. Ott, etux  Robert F. Ott, etux  Robert F. Ott, etux  Robert F. Ott, etux  Robert F. Ott, etux  Robert F. Ott, etux  Robert F. Ott, etux  Robert F. Ott, etux  Robert F. Ott, etux  Robert F. Ott, etux  Robert F. Ott, etux  Robert F. Ott, etux  Robert F. Ott, etux  Robert F. Ott, etux  Robert F. Ott, etux  Robert F. Ott, etux  Robert F. Ott, etux  Robert F. Ott, etux  Robert F. Ott, etux  Robert F. Ott, etux  Robert F. Ott, etux  Robert F. Ott, etux  Robert F. Ott, etux  Robert F. Ott, etux  Robert F. Ott, etux  Robert F. Ott, etux  Robert F. Ott, etux  Robert F. Ott, etux  Robert F. Ott, etux  Robert F. Ott, etux  Robert F. Ott, etux  Robert F. Ott, etux  Robert F. Ott, etux  Robert F. Ott, etux  Robert F. Ott, etux  Robert F. Ott, etux  Robert F. Ott, etux  Robert F. Ott, etux  Robert F. Ott, etux  Robert F. Ott, etux  Robert F. Ott, etux  Robert F. Ott, etux  Robert F. Ott, etux  Robert F. Ott, etux  Robert F. Ott, etux  Robert F. Ott, etux  Robert F. Ott, etux  Robert F. Ott, etux  Robert F. Ott, etu	- ^
LAKE REDSTONE DEVELOPMENT CORP.  LAKE REDSTONE DEVELOPMENT CORP.  LAKE REDSTONE DEVELOPMENT CORP.  LAKE REDSTONE DEVELOPMENT CORP.  LAKE REDSTONE DEVELOPMENT CORP.  August Gapinske, Jr., etux  Dale S. Hamilton, etux  Dale S. Hamilton, etux  380178  W.Deed Mar.  367  W.Deed Mar.  27.  11:50 AM Mar.  27.  11:50 AM Mar.  27.  11:50 AM Mar.  367  Lot 71 Catbird Add Lake Redstone Sub. etc.  Lot 75 Wren Add Lake Redstone Sub., etc.  380352  1972  W.Deed Mar.  380352  1972  1972  11:50 AM Mar.  367  Lot 75 Wren Add Lake Redstone Sub. etc.  27.  11:50 AM Mar.  367  27.  11:50 AM Mar.  367  367  367  367  367  367  367  36	
August Gapinske, Jr., etux  August Gapinske, Jr., etux  N.Deed Mar.  1972  1075  August Gapinske, Jr., etux  N.Deed Mar.  1972  N.Deed Mar.  27. 11-50 AM  380352  1972  10-50 AM  593  367  Lot 75 Wren Add Lake Redstone Sub., etc.  380353  1972  10-50 AM  595  Lot 75 Wren Add Lake Redstone Sub., etc.  380353  1972  10-50 AM  595  10-75 Wren Add Lake Redstone Sub., etc.  380353  1972	
JAKE REDSTONE DEVELOPMENT CORP.  Dale S. Hamilton, etux  W. Deed Mar.  380352 1972  W. Deed Mar.  380353 1972  11:50AM 595 Lot #23 Canary Add Lake Redstone Sub. etc.	<b>I</b>
380353.   1972     367.	
- II HAME IIII III III III III III III III III	
JAKE REDSTONE DEVELOPMENT CORP.  Dale S. Hamilton, etux.  W.Deed Mar. 27 11:50AM 599 Lot #22 Canary Add Lake Redstone Sub. etc.	
380355 1972 367  LAKE REDSTONE DEVELOPMENT CORP. Steven Kovacevich, etal W.Deed Mar. 27 11:50 AM 601 Lot 77 Wren Add to Lake Redstone Sub., etc.	
LAKE REDSTONE DEVELOPMENT CORP.  Louren L. Lewis, etux  W.Deed Apr. 3 11:55 AM 677 Lot 18 Mourning Dove. Add. Lake Redstone Sub. etc.	-
LAKE REDSTONE DEVELORMENT CORP.  Sonia S. Pesick, etal  W.Deed Apr. 3 11:55 AM 679 Lot #29, Bluebird Add Lake Redstone Sub.	
W.Deed Apr. 3 11-35 AM 679 Edt #29, Bluebird Add Lake Redstone Sub.  1972 367  LAKE REDSTONE DEVELOPMENT CORP. Theodore Popp, etux W.Deed Apr. 3 11:55 AM 680 Lot #36 Eagle Add to Lake Redstone Sub.	
IAKE REDSTONE DEVELOPMENT CORP.  Elmer Gray, Jr., etux  W. Deed Apr. 24 2:10 PM 185 Lot 9 Eagle Addition to Lake Redstone, etc.	
180897 1972 368 Lots 7 & 22 Pheasant Add; Lots 25 & 18 Mourning Dove Add  LAKE REDSTONE DEVELOPMENT CORP. Helmut Kunz, etal Affidavit May 1 8:30 AM 267 Lot 31 Goldfinch Add; Lot 7 Jay Add; all Lake Redstone Sub.etc.	a metric 1 1
LAKE REDSTONE DEVELOPMENT CORP.    Allidavit May 1 5:30 AM 207 Lot 31 GoldTinch Add; Lot 7 day Add; all lake Redstone Sub-etc.    380972   1972   368	MANAGE AND PROPERTY.
LAKE REDSTONE DEVELOPMENT CORP.    Allidavit May 3   11:15 Am   325   Chickadee Add Lake Redstone Sub.   380973   1972   368	
LAKE REDSTONE DEVELOPMENT CORP.    Renneth L. Clapper, etux   W.Deed   May   3   11:15   AM   320   Lot #48 Chickadee Add Lake Redstone Sub.    380974   1972     368	
380975 1972 368	
380976 1972   368 Lot #13 Jay Add; Lot #49 Lake Redstone Sub. (Orig);	
IAKE REDSTONE DEVELOPMENT CORP.  Richard J. Karl, etal . Affidavit May 3 11:15 AM 330 Lot #2 Loon Add; Lot#14 Killdeer Add, Lake Redstone Sub.  380977 1972 May 3 11:15 AM 331 Lot 2 Loon Add Lake Redstone Sub. etc.	
380978 1972 368	g ggyranin a n Milane
LAKE REDSTONE DEVELOPMENT CORP.  Richard J. Karl, etux  W.Deed  May 3 II:15 AM 333 Lot #13 Jay Add to Lake Redstone Sub.  380979 1972  LAKE REDSTONE DEVELOPMENT CORP.  Milan J. Panovich, etux  W.Deed  May 3 II:15 AM 333 Lot #13 Jay Add to Lake Redstone Sub.  100 Jake Redstone Sub.  101 Jake Redstone Sub.  102 Jake Redstone Sub.  103 Jay Add to Lake Redstone Sub.  103 Jay Add to Lake Redstone Sub.  104 Jay Add to Lake Redstone Sub.  105 Jay Add to Lake Redstone Sub.  105 Jay Add to Lake Redstone Sub.	
380980 1972 368	
381057 1972 368 Affidavit on Lot 11 & 12 Swallow Add; Lot 16 Woodpecker	y national for all two banks all delegan in the
LAKE REDSTONE DEVELOPMENT CORP.  Walter C. Sterna, etal Affidavit May 5 12:45 PM 379 Add; Lot 52 Chickadee Add; Lot 19 Jay Add; Lot 83 Goldfinch Add; Lot 1 Bob-O-Link Add. all Lake Redstone Sub.	

March   17   17   17   17   17   17   17   1		FAULTLESS RECORD INDEX.	RANTOR			1. NO. OF INSTRUMENT	DATE	OF R	ECEPTION	4	1. BOOK	DECCRIPTION OF LANDS
Act   Reduction 2000   Control   Control   Control   Control   Control   Control   Control   Control   Control   Control   Control   Control   Control   Control   Control   Control   Control   Control   Control   Control   Control   Control   Control   Control   Control   Control   Control   Control   Control   Control   Control   Control   Control   Control   Control   Control   Control   Control   Control   Control   Control   Control   Control   Control   Control   Control   Control   Control   Control   Control   Control   Control   Control   Control   Control   Control   Control   Control   Control   Control   Control   Control   Control   Control   Control   Control   Control   Control   Control   Control   Control   Control   Control   Control   Control   Control   Control   Control   Control   Control   Control   Control   Control   Control   Control   Control   Control   Control   Control   Control   Control   Control   Control   Control   Control   Control   Control   Control   Control   Control   Control   Control   Control   Control   Control   Control   Control   Control   Control   Control   Control   Control   Control   Control   Control   Control   Control   Control   Control   Control   Control   Control   Control   Control   Control   Control   Control   Control   Control   Control   Control   Control   Control   Control   Control   Control   Control   Control   Control   Control   Control   Control   Control   Control   Control   Control   Control   Control   Control   Control   Control   Control   Control   Control   Control   Control   Control   Control   Control   Control   Control   Control   Control   Control   Control   Control   Control   Control   Control   Control   Control   Control   Control   Control   Control   Control   Control   Control   Control   Control   Control   Control   Control   Control   Control   Control   Control   Control   Control   Control   Control   Control   Control   Control   Control   Control   Control   Control   Control   Control   Control   Control   C		SURNAME	GIVEN NAMES A TO K	GIVEN NAMES L TO Z	GRANIEE	2. KIND OF INSTRUMENT		DAY	HOUR	PART OF DAY	2. PAGE	
LES SERVING STEELEMENT SUC.  LES SERVING STEELEMENT SUC.  LES SERVING STEELEMENT SUC.  LES SERVING STEELEMENT SUC.  LES SERVING STEELEMENT SUC.  LES SERVING STEELEMENT SUC.  LES SERVING STEELEMENT SUC.  LES SERVING STEELEMENT SUC.  LES SERVING STEELEMENT SUC.  LES SERVING STEELEMENT SUC.  LES SERVING STEELEMENT SUC.  LES SERVING STEELEMENT SUC.  LES SERVING STEELEMENT SUC.  LES SERVING STEELEMENT SUC.  LES SERVING STEELEMENT SUC.  LES SERVING STEELEMENT SUC.  LES SERVING STEELEMENT SUC.  LES SERVING STEELEMENT SUC.  LES SERVING STEELEMENT SUC.  LES SERVING STEELEMENT SUC.  LES SERVING STEELEMENT SUC.  LES SERVING STEELEMENT SUC.  LES SERVING STEELEMENT SUC.  LES SERVING STEELEMENT SUC.  LES SERVING STEELEMENT SUC.  LES SERVING STEELEMENT SUC.  LES SERVING STEELEMENT SUC.  LES SERVING STEELEMENT SUC.  LES SERVING STEELEMENT SUC.  LES SERVING STEELEMENT SUC.  LES SERVING STEELEMENT SUC.  LES SERVING STEELEMENT SUC.  LES SERVING STEELEMENT SUC.  LES SERVING STEELEMENT SUC.  LES SERVING STEELEMENT SUC.  LES SERVING STEELEMENT SUC.  LES SERVING STEELEMENT SUC.  LES SERVING STEELEMENT SUC.  LES SERVING STEELEMENT SUC.  LES SERVING STEELEMENT SUC.  LES SERVING STEELEMENT SUC.  LES SERVING STEELEMENT SUC.  LES SERVING STEELEMENT SUC.  LES SERVING STEELEMENT SUC.  LES SERVING STEELEMENT SUC.  LES SERVING STEELEMENT SUC.  LES SERVING STEELEMENT SUC.  LES SERVING STEELEMENT SUC.  LES SERVING STEELEMENT SUC.  LES SERVING STEELEMENT SUC.  LES SERVING STEELEMENT SUC.  LES SERVING STEELEMENT SUC.  LES SERVING STEELEMENT SUC.  LES SERVING STEELEMENT SUC.  LES SERVING STEELEMENT SUC.  LES SERVING STEELEMENT SUC.  LES SERVING STEELEMENT SUC.  LES SERVING STEELEMENT SUC.  LES SERVING STEELEMENT SUC.  LES SERVING STEELEMENT SUC.  LES SERVING STEELEMENT SUC.  LES SERVING STEELEMENT SUC.  LES SERVING STEELEMENT SUC.  LES SERVING STEELEMENT SUC.  LES SERVING STEELEMENT SUC.  LES SERVING STEELEMENT SUC.  LES SERVING STEELEMENT SUC.  LES SERVING STEELEMENT SUC.  LES SERVING STEELEMENT SUC.  LES SERVING STEELEMENT SUC.  LES SERVING STEE		LAKE REDSTONE DEVELOP	MENT CORP.		Walter C. Sterna, etux	W. deed 381059	May   1972	5	1		380 368	LOT_12_SWALLOW_Addition_to_Lake_Redstone_Sub.,_etc.
Land Statement Statement of Technology   Statement   Statement   Statement   Statement   Statement   Statement   Statement   Statement   Statement   Statement   Statement   Statement   Statement   Statement   Statement   Statement   Statement   Statement   Statement   Statement   Statement   Statement   Statement   Statement   Statement   Statement   Statement   Statement   Statement   Statement   Statement   Statement   Statement   Statement   Statement   Statement   Statement   Statement   Statement   Statement   Statement   Statement   Statement   Statement   Statement   Statement   Statement   Statement   Statement   Statement   Statement   Statement   Statement   Statement   Statement   Statement   Statement   Statement   Statement   Statement   Statement   Statement   Statement   Statement   Statement   Statement   Statement   Statement   Statement   Statement   Statement   Statement   Statement   Statement   Statement   Statement   Statement   Statement   Statement   Statement   Statement   Statement   Statement   Statement   Statement   Statement   Statement   Statement   Statement   Statement   Statement   Statement   Statement   Statement   Statement   Statement   Statement   Statement   Statement   Statement   Statement   Statement   Statement   Statement   Statement   Statement   Statement   Statement   Statement   Statement   Statement   Statement   Statement   Statement   Statement   Statement   Statement   Statement   Statement   Statement   Statement   Statement   Statement   Statement   Statement   Statement   Statement   Statement   Statement   Statement   Statement   Statement   Statement   Statement   Statement   Statement   Statement   Statement   Statement   Statement   Statement   Statement   Statement   Statement   Statement   Statement   Statement   Statement   Statement   Statement   Statement   Statement   Statement   Statement   Statement   Statement   Statement   Statement   Statement   Statement   Statement   Statement   Statement   Statement   Statement   Statement   Statement		AKE REDSTONE DEVELOPM	ENT CORP.			W. Deed	May	5	12:45	PN	382	Lot 11 Swallow Addition to Lake Redstone Sub., etc.
All REGISTRE DESCRIPTION CONTRICT STORY   All Control 1, 14, 2, 200   All Control 1, 14, 2, 200   All Control 1, 14, 2, 200   All Control 1, 14, 2, 200   All Control 1, 14, 2, 200   All Control 1, 14, 2, 200   All Control 1, 14, 2, 200   All Control 1, 2, 2, 2, 2, 2, 2, 2, 2, 2, 2, 2, 2, 2,		LAKE REDSTONE DEVELO	MENT CORP.	·	Arthur J. Tommet, etux	W. Deed	May	5 1	2:45	PM	384	Lot 16 Woodpecker Add. to Lake Redstone Sub., etc.
Lang Handbort Conference (1982)   Section 2, 1982   Section 2, 1983   Section 2, 1983   Section 2, 1983   Section 2, 1983   Section 2, 1983   Section 2, 1983   Section 2, 1983   Section 2, 1983   Section 2, 1983   Section 2, 1983   Section 2, 1983   Section 2, 1983   Section 2, 1983   Section 2, 1983   Section 2, 1983   Section 2, 1983   Section 2, 1983   Section 2, 1983   Section 2, 1983   Section 2, 1983   Section 2, 1983   Section 2, 1983   Section 2, 1983   Section 2, 1983   Section 2, 1983   Section 2, 1983   Section 2, 1983   Section 2, 1983   Section 2, 1983   Section 2, 1983   Section 2, 1983   Section 2, 1983   Section 2, 1983   Section 2, 1983   Section 2, 1983   Section 2, 1983   Section 2, 1983   Section 2, 1983   Section 2, 1983   Section 2, 1983   Section 2, 1983   Section 2, 1983   Section 2, 1983   Section 2, 1983   Section 2, 1983   Section 2, 1983   Section 2, 1983   Section 2, 1983   Section 2, 1983   Section 2, 1983   Section 2, 1983   Section 2, 1983   Section 2, 1983   Section 2, 1983   Section 2, 1983   Section 2, 1983   Section 2, 1983   Section 2, 1983   Section 2, 1983   Section 2, 1983   Section 2, 1983   Section 2, 1983   Section 2, 1983   Section 2, 1983   Section 2, 1983   Section 2, 1983   Section 2, 1983   Section 2, 1983   Section 2, 1983   Section 2, 1983   Section 2, 1983   Section 2, 1983   Section 2, 1983   Section 2, 1983   Section 2, 1983   Section 2, 1983   Section 2, 1983   Section 2, 1983   Section 2, 1983   Section 2, 1983   Section 2, 1983   Section 2, 1983   Section 2, 1983   Section 2, 1983   Section 2, 1983   Section 2, 1983   Section 2, 1983   Section 2, 1983   Section 2, 1983   Section 2, 1983   Section 2, 1983   Section 2, 1983   Section 2, 1983   Section 2, 1983   Section 2, 1983   Section 2, 1983   Section 2, 1983   Section 2, 1983   Section 2, 1983   Section 2, 1983   Section 2, 1983   Section 2, 1983   Section 2, 1983   Section 2, 1983   Section 2, 1983   Section 2, 1983   Section 2, 1983   Section 2, 1983   Section 2, 1983   Section 2, 1983   Section 2, 1		LAKE REDSTONE DEVELOP	PMENT CORP.		Eugene E. Johnson, etux	W. Deed	May	5	4ز12	PM		Lot 52 Chickadee Add. to Lake Redstone Sub.
Like Ministry Engineering Corp.   Check Sars, when   No.   Check Sars, when   No.   Check Sars, when   No.   Check Sars, when   No.   Check Sars, when   No.   Check Sars, when   No.   Check Sars, when   No.   Check Sars, when   No.   Check Sars, when   No.   Check Sars, when   No.   Check Sars, when   No.   Check Sars, when   No.   Check Sars, when   No.   Check Sars, when   No.   Check Sars, when   No.   Check Sars, when   No.   Check Sars, when   No.   Check Sars, when   No.   Check Sars, when   No.   Check Sars, when   No.   Check Sars, when   No.   Check Sars, when   No.   Check Sars, when   No.   Check Sars, when   No.   Check Sars, when   No.   Check Sars, when   No.   Check Sars, when   No.   Check Sars, when   No.   Check Sars, when   No.   Check Sars, when   No.   Check Sars, when   No.   Check Sars, when   No.   Check Sars, when   No.   Check Sars, when   No.   Check Sars, when   No.   Check Sars, when   No.   Check Sars, when   No.   Check Sars, when   No.   Check Sars, when   No.   Check Sars, when   No.   Check Sars, when   No.   Check Sars, when   No.   Check Sars, when   No.   Check Sars, when   No.   Check Sars, when   No.   Check Sars, when   No.   Check Sars, when   No.   Check Sars, when   No.   Check Sars, when   No.   Check Sars, when   No.   Check Sars, when   No.   Check Sars, when   No.   Check Sars, when   No.   Check Sars, when   No.   Check Sars, when   No.   Check Sars, when   No.   Check Sars, when   No.   Check Sars, when   No.   Check Sars, when   No.   Check Sars, when   No.   Check Sars, when   No.   Check Sars, when   No.   Check Sars, when   No.   Check Sars, when   No.   Check Sars, when   No.   Check Sars, when   No.   Check Sars, when   No.   Check Sars, when   No.   Check Sars, when   No.   Check Sars, when   No.   Check Sars, when   No.   Check Sars, when   No.   Check Sars, when   No.   Check Sars, when   No.   Check Sars, when   No.   Check Sars, when   No.   Check Sars, when   No.   Check Sars, when   No.   Check Sars, when   No.   Check Sars, when   No.   Check Sars		LAKE REDSTONE DEVELOP	MENT CORP.	· · · · · · · · · · · · · · · · · · ·	Richard B. Bly, etux	W. Deed	May	5	12:4	PM	387	Lot 19 Jay Add. to Lake Redstone Sub.
AND PROTOCON TREATMENT CON.   Shorted 3, No.   Shorted 3, No.   Shorted 3, No.   Shorted 3, No.   Shorted 3, No.   Shorted 3, No.   Shorted 3, No.   Shorted 3, No.   Shorted 3, No.   Shorted 3, No.   Shorted 3, No.   Shorted 3, No.   Shorted 3, No.   Shorted 3, No.   Shorted 3, No.   Shorted 3, No.   Shorted 3, No.   Shorted 3, No.   Shorted 3, No.   Shorted 3, No.   Shorted 3, No.   Shorted 3, No.   Shorted 3, No.   Shorted 3, No.   Shorted 3, No.   Shorted 3, No.   Shorted 3, No.   Shorted 3, No.   Shorted 3, No.   Shorted 3, No.   Shorted 3, No.   Shorted 3, No.   Shorted 3, No.   Shorted 3, No.   Shorted 3, No.   Shorted 3, No.   Shorted 3, No.   Shorted 3, No.   Shorted 3, No.   Shorted 3, No.   Shorted 3, No.   Shorted 3, No.   Shorted 3, No.   Shorted 3, No.   Shorted 3, No.   Shorted 3, No.   Shorted 3, No.   Shorted 3, No.   Shorted 3, No.   Shorted 3, No.   Shorted 3, No.   Shorted 3, No.   Shorted 3, No.   Shorted 3, No.   Shorted 3, No.   Shorted 3, No.   Shorted 3, No.   Shorted 3, No.   Shorted 3, No.   Shorted 3, No.   Shorted 3, No.   Shorted 3, No.   Shorted 3, No.   Shorted 3, No.   Shorted 3, No.   Shorted 3, No.   Shorted 3, No.   Shorted 3, No.   Shorted 3, No.   Shorted 3, No.   Shorted 3, No.   Shorted 3, No.   Shorted 3, No.   Shorted 3, No.   Shorted 3, No.   Shorted 3, No.   Shorted 3, No.   Shorted 3, No.   Shorted 3, No.   Shorted 3, No.   Shorted 3, No.   Shorted 3, No.   Shorted 3, No.   Shorted 3, No.   Shorted 3, No.   Shorted 3, No.   Shorted 3, No.   Shorted 3, No.   Shorted 3, No.   Shorted 3, No.   Shorted 3, No.   Shorted 3, No.   Shorted 3, No.   Shorted 3, No.   Shorted 3, No.   Shorted 3, No.   Shorted 3, No.   Shorted 3, No.   Shorted 3, No.   Shorted 3, No.   Shorted 3, No.   Shorted 3, No.   Shorted 3, No.   Shorted 3, No.   Shorted 3, No.   Shorted 3, No.   Shorted 3, No.   Shorted 3, No.   Shorted 3, No.   Shorted 3, No.   Shorted 3, No.   Shorted 3, No.   Shorted 3, No.   Shorted 3, No.   Shorted 3, No.   Shorted 3, No.   Shorted 3, No.   Shorted 3, No.   Shorted		LAKE REDSTONE DEVELO	PMENT CORP.		Glaris Hams, etux	W. Deed	May		12:45	PM		Lot 83 Goldfinch Add. to Lake Redstone Sub., etc.
Martin Registry   Principles   Color   Color   Color   Color   Color   Color   Color   Color   Color   Color   Color   Color   Color   Color   Color   Color   Color   Color   Color   Color   Color   Color   Color   Color   Color   Color   Color   Color   Color   Color   Color   Color   Color   Color   Color   Color   Color   Color   Color   Color   Color   Color   Color   Color   Color   Color   Color   Color   Color   Color   Color   Color   Color   Color   Color   Color   Color   Color   Color   Color   Color   Color   Color   Color   Color   Color   Color   Color   Color   Color   Color   Color   Color   Color   Color   Color   Color   Color   Color   Color   Color   Color   Color   Color   Color   Color   Color   Color   Color   Color   Color   Color   Color   Color   Color   Color   Color   Color   Color   Color   Color   Color   Color   Color   Color   Color   Color   Color   Color   Color   Color   Color   Color   Color   Color   Color   Color   Color   Color   Color   Color   Color   Color   Color   Color   Color   Color   Color   Color   Color   Color   Color   Color   Color   Color   Color   Color   Color   Color   Color   Color   Color   Color   Color   Color   Color   Color   Color   Color   Color   Color   Color   Color   Color   Color   Color   Color   Color   Color   Color   Color   Color   Color   Color   Color   Color   Color   Color   Color   Color   Color   Color   Color   Color   Color   Color   Color   Color   Color   Color   Color   Color   Color   Color   Color   Color   Color   Color   Color   Color   Color   Color   Color   Color   Color   Color   Color   Color   Color   Color   Color   Color   Color   Color   Color   Color   Color   Color   Color   Color   Color   Color   Color   Color   Color   Color   Color   Color   Color   Color   Color   Color   Color   Color   Color   Color   Color   Color   Color   Color   Color   Color   Color   Color   Color   Color   Color   Color   Color   Color   Color   Color   Color   Color   Color   Color   Color   Color   Color   Color   Color   Color		LAKE REDSTONE DEVELO	MENT CORP.			x W. Deed 1 381380	May 1972	5			390 368	Lot 1 Bob-O-Link Add. to Lake Redstone Sub., etc.
Last Sections Revision for 1969		LAKE REDSTONE DEVELOP	MENT CORP.		Edward G. Mitchell, etal	Affidavit	200 123 K K	19	1:20	PM	368	
Mart   Martine   Performance   Martine   Martine   Martine   Martine   Martine   Martine   Martine   Martine   Martine   Martine   Martine   Martine   Martine   Martine   Martine   Martine   Martine   Martine   Martine   Martine   Martine   Martine   Martine   Martine   Martine   Martine   Martine   Martine   Martine   Martine   Martine   Martine   Martine   Martine   Martine   Martine   Martine   Martine   Martine   Martine   Martine   Martine   Martine   Martine   Martine   Martine   Martine   Martine   Martine   Martine   Martine   Martine   Martine   Martine   Martine   Martine   Martine   Martine   Martine   Martine   Martine   Martine   Martine   Martine   Martine   Martine   Martine   Martine   Martine   Martine   Martine   Martine   Martine   Martine   Martine   Martine   Martine   Martine   Martine   Martine   Martine   Martine   Martine   Martine   Martine   Martine   Martine   Martine   Martine   Martine   Martine   Martine   Martine   Martine   Martine   Martine   Martine   Martine   Martine   Martine   Martine   Martine   Martine   Martine   Martine   Martine   Martine   Martine   Martine   Martine   Martine   Martine   Martine   Martine   Martine   Martine   Martine   Martine   Martine   Martine   Martine   Martine   Martine   Martine   Martine   Martine   Martine   Martine   Martine   Martine   Martine   Martine   Martine   Martine   Martine   Martine   Martine   Martine   Martine   Martine   Martine   Martine   Martine   Martine   Martine   Martine   Martine   Martine   Martine   Martine   Martine   Martine   Martine   Martine   Martine   Martine   Martine   Martine   Martine   Martine   Martine   Martine   Martine   Martine   Martine   Martine   Martine   Martine   Martine   Martine   Martine   Martine   Martine   Martine   Martine   Martine   Martine   Martine   Martine   Martine   Martine   Martine   Martine   Martine   Martine   Martine   Martine   Martine   Martine   Martine   Martine   Martine   Martine   Martine   Martine   Martine   Martine   Martine   Martine   Martine   Martine   Mar					Edward G. Mitchell, etux			19	1:20 1	PM		
Any Respond Proceedings   Proceedings   Proceedings   Proceedings   Proceedings   Process   Process   Process   Process   Process   Process   Process   Process   Process   Process   Process   Process   Process   Process   Process   Process   Process   Process   Process   Process   Process   Process   Process   Process   Process   Process   Process   Process   Process   Process   Process   Process   Process   Process   Process   Process   Process   Process   Process   Process   Process   Process   Process   Process   Process   Process   Process   Process   Process   Process   Process   Process   Process   Process   Process   Process   Process   Process   Process   Process   Process   Process   Process   Process   Process   Process   Process   Process   Process   Process   Process   Process   Process   Process   Process   Process   Process   Process   Process   Process   Process   Process   Process   Process   Process   Process   Process   Process   Process   Process   Process   Process   Process   Process   Process   Process   Process   Process   Process   Process   Process   Process   Process   Process   Process   Process   Process   Process   Process   Process   Process   Process   Process   Process   Process   Process   Process   Process   Process   Process   Process   Process   Process   Process   Process   Process   Process   Process   Process   Process   Process   Process   Process   Process   Process   Process   Process   Process   Process   Process   Process   Process   Process   Process   Process   Process   Process   Process   Process   Process   Process   Process   Process   Process   Process   Process   Process   Process   Process   Process   Process   Process   Process   Process   Process   Process   Process   Process   Process   Process   Process   Process   Process   Process   Process   Process   Process   Process   Process   Process   Process   Process   Process   Process   Process   Process   Process   Process   Process   Process   Process   Process   Process   Process   Process   Process   Pr	_	LAKE REDSTONE DEVELOR	MENT CORP.			Affidavit 381983	June 1972				369	Lot #52 Chickadee Add Lake Redstone Sub. Lot 82 Goldfinch Add.; Lot 19 Heron Addition; Lot
LASE REFORMED REVERSIGNET OURS.   December 1, Facelook, etc.   1, 100 Mar.   1, 100 Mar.   1, 100 Mar.   1, 100 Mar.   1, 100 Mar.   1, 100 Mar.   1, 100 Mar.   1, 100 Mar.   1, 100 Mar.   1, 100 Mar.   1, 100 Mar.   1, 100 Mar.   1, 100 Mar.   1, 100 Mar.   1, 100 Mar.   1, 100 Mar.   1, 100 Mar.   1, 100 Mar.   1, 100 Mar.   1, 100 Mar.   1, 100 Mar.   1, 100 Mar.   1, 100 Mar.   1, 100 Mar.   1, 100 Mar.   1, 100 Mar.   1, 100 Mar.   1, 100 Mar.   1, 100 Mar.   1, 100 Mar.   1, 100 Mar.   1, 100 Mar.   1, 100 Mar.   1, 100 Mar.   1, 100 Mar.   1, 100 Mar.   1, 100 Mar.   1, 100 Mar.   1, 100 Mar.   1, 100 Mar.   1, 100 Mar.   1, 100 Mar.   1, 100 Mar.   1, 100 Mar.   1, 100 Mar.   1, 100 Mar.   1, 100 Mar.   1, 100 Mar.   1, 100 Mar.   1, 100 Mar.   1, 100 Mar.   1, 100 Mar.   1, 100 Mar.   1, 100 Mar.   1, 100 Mar.   1, 100 Mar.   1, 100 Mar.   1, 100 Mar.   1, 100 Mar.   1, 100 Mar.   1, 100 Mar.   1, 100 Mar.   1, 100 Mar.   1, 100 Mar.   1, 100 Mar.   1, 100 Mar.   1, 100 Mar.   1, 100 Mar.   1, 100 Mar.   1, 100 Mar.   1, 100 Mar.   1, 100 Mar.   1, 100 Mar.   1, 100 Mar.   1, 100 Mar.   1, 100 Mar.   1, 100 Mar.   1, 100 Mar.   1, 100 Mar.   1, 100 Mar.   1, 100 Mar.   1, 100 Mar.   1, 100 Mar.   1, 100 Mar.   1, 100 Mar.   1, 100 Mar.   1, 100 Mar.   1, 100 Mar.   1, 100 Mar.   1, 100 Mar.   1, 100 Mar.   1, 100 Mar.   1, 100 Mar.   1, 100 Mar.   1, 100 Mar.   1, 100 Mar.   1, 100 Mar.   1, 100 Mar.   1, 100 Mar.   1, 100 Mar.   1, 100 Mar.   1, 100 Mar.   1, 100 Mar.   1, 100 Mar.   1, 100 Mar.   1, 100 Mar.   1, 100 Mar.   1, 100 Mar.   1, 100 Mar.   1, 100 Mar.   1, 100 Mar.   1, 100 Mar.   1, 100 Mar.   1, 100 Mar.   1, 100 Mar.   1, 100 Mar.   1, 100 Mar.   1, 100 Mar.   1, 100 Mar.   1, 100 Mar.   1, 100 Mar.   1, 100 Mar.   1, 100 Mar.   1, 100 Mar.   1, 100 Mar.   1, 100 Mar.   1, 100 Mar.   1, 100 Mar.   1, 100 Mar.   1, 100 Mar.   1, 100 Mar.   1, 100 Mar.   1, 100 Mar.   1, 100 Mar.   1, 100 Mar.   1, 100 Mar.   1, 100 Mar.   1, 100 Mar.   1, 100 Mar.   1, 100 Mar.   1, 100 Mar.   1, 100	Makes appropriate the country of the Part of the other states. The country of the country of the country of the country of the country of the country of the country of the country of the country of the country of the country of the country of the country of the country of the country of the country of the country of the country of the country of the country of the country of the country of the country of the country of the country of the country of the country of the country of the country of the country of the country of the country of the country of the country of the country of the country of the country of the country of the country of the country of the country of the country of the country of the country of the country of the country of the country of the country of the country of the country of the country of the country of the country of the country of the country of the country of the country of the country of the country of the country of the country of the country of the country of the country of the country of the country of the country of the country of the country of the country of the country of the country of the country of the country of the country of the country of the country of the country of the country of the country of the country of the country of the country of the country of the country of the country of the country of the country of the country of the country of the country of the country of the country of the country of the country of the country of the country of the country of the country of the country of the country of the country of the country of the country of the country of the country of the country of the country of the country of the country of the country of the country of the country of the country of the country of the country of the country of the country of the country of the country of the country of the country of the country of the country of the country of the country of the country of the country of the country of the country of the country of the country of the	LAKE REDSTONE DEVELOP	MENT CORP.		Raymond M. Manning, Jr., et			15	11:30	MA (		32 Falcon Addition all Lake Redstone Sub.
LANK RESPONDED REFERENCE SHOPS AND PROBLEM PROPERTY OF PRINTS AND ARREST AND ADDRESS AND ADDRESS AND ADDRESS AND ADDRESS AND ADDRESS AND ADDRESS AND ADDRESS AND ADDRESS AND ADDRESS AND ADDRESS AND ADDRESS AND ADDRESS AND ADDRESS AND ADDRESS AND ADDRESS AND ADDRESS AND ADDRESS AND ADDRESS AND ADDRESS AND ADDRESS AND ADDRESS AND ADDRESS AND ADDRESS AND ADDRESS AND ADDRESS AND ADDRESS AND ADDRESS AND ADDRESS AND ADDRESS AND ADDRESS AND ADDRESS AND ADDRESS AND ADDRESS AND ADDRESS AND ADDRESS AND ADDRESS AND ADDRESS AND ADDRESS AND ADDRESS AND ADDRESS AND ADDRESS AND ADDRESS AND ADDRESS AND ADDRESS AND ADDRESS AND ADDRESS AND ADDRESS AND ADDRESS AND ADDRESS AND ADDRESS AND ADDRESS AND ADDRESS AND ADDRESS AND ADDRESS AND ADDRESS AND ADDRESS AND ADDRESS AND ADDRESS AND ADDRESS AND ADDRESS AND ADDRESS AND ADDRESS AND ADDRESS AND ADDRESS AND ADDRESS AND ADDRESS AND ADDRESS AND ADDRESS AND ADDRESS AND ADDRESS AND ADDRESS AND ADDRESS AND ADDRESS AND ADDRESS AND ADDRESS AND ADDRESS AND ADDRESS AND ADDRESS AND ADDRESS AND ADDRESS AND ADDRESS AND ADDRESS AND ADDRESS AND ADDRESS AND ADDRESS AND ADDRESS AND ADDRESS AND ADDRESS AND ADDRESS AND ADDRESS AND ADDRESS AND ADDRESS AND ADDRESS AND ADDRESS AND ADDRESS AND ADDRESS AND ADDRESS AND ADDRESS AND ADDRESS AND ADDRESS AND ADDRESS AND ADDRESS AND ADDRESS AND ADDRESS AND ADDRESS AND ADDRESS AND ADDRESS AND ADDRESS AND ADDRESS AND ADDRESS AND ADDRESS AND ADDRESS AND ADDRESS AND ADDRESS AND ADDRESS AND ADDRESS AND ADDRESS AND ADDRESS AND ADDRESS AND ADDRESS AND ADDRESS AND ADDRESS AND ADDRESS AND ADDRESS AND ADDRESS AND ADDRESS AND ADDRESS AND ADDRESS AND ADDRESS AND ADDRESS AND ADDRESS AND ADDRESS AND ADDRESS AND ADDRESS AND ADDRESS AND ADDRESS AND ADDRESS AND ADDRESS AND ADDRESS AND ADDRESS AND ADDRESS AND ADDRESS AND ADDRESS AND ADDRESS AND ADDRESS AND ADDRESS AND ADDRESS AND ADDRESS AND ADDRESS AND ADDRESS AND ADDRESS AND ADDRESS AND ADDRESS AND ADDRESS AND ADDRESS AND ADDRESS AND ADDRESS AND ADDRESS AND ADDRESS AND ADDRESS AND ADDRESS AND ADDRESS AND ADDRESS AND ADDRESS AND		LAKE REDSTONE DEVELOP	MENT CORP.		Raymond M. Manning, Jr., e			15	11:30	MA		Lot 82 Goldfinch Add. Lake Redstone Sub., etc.
MAR REPORCE DESTROPED COT.   Reduced 7. Packing , star 7, "each , Jam 50, 1120 for 300		LAKE REDSTONE DEVELOP	MENT_CORP.	adra Austronomialischion volk in der et kalkaland ihre filikliche solk.	Thomas Neese, etux	W. Deed	1972				369	
LASS BESTONES DEVILLOPED TOP:   On Michele, etc.   Accord.   Accord.   Accord.   Accord.   Accord.   Accord.   Accord.   Accord.   Accord.   Accord.   Accord.   Accord.   Accord.   Accord.   Accord.   Accord.   Accord.   Accord.   Accord.   Accord.   Accord.   Accord.   Accord.   Accord.   Accord.   Accord.   Accord.   Accord.   Accord.   Accord.   Accord.   Accord.   Accord.   Accord.   Accord.   Accord.   Accord.   Accord.   Accord.   Accord.   Accord.   Accord.   Accord.   Accord.   Accord.   Accord.   Accord.   Accord.   Accord.   Accord.   Accord.   Accord.   Accord.   Accord.   Accord.   Accord.   Accord.   Accord.   Accord.   Accord.   Accord.   Accord.   Accord.   Accord.   Accord.   Accord.   Accord.   Accord.   Accord.   Accord.   Accord.   Accord.   Accord.   Accord.   Accord.   Accord.   Accord.   Accord.   Accord.   Accord.   Accord.   Accord.   Accord.   Accord.   Accord.   Accord.   Accord.   Accord.   Accord.   Accord.   Accord.   Accord.   Accord.   Accord.   Accord.   Accord.   Accord.   Accord.   Accord.   Accord.   Accord.   Accord.   Accord.   Accord.   Accord.   Accord.   Accord.   Accord.   Accord.   Accord.   Accord.   Accord.   Accord.   Accord.   Accord.   Accord.   Accord.   Accord.   Accord.   Accord.   Accord.   Accord.   Accord.   Accord.   Accord.   Accord.   Accord.   Accord.   Accord.   Accord.   Accord.   Accord.   Accord.   Accord.   Accord.   Accord.   Accord.   Accord.   Accord.   Accord.   Accord.   Accord.   Accord.   Accord.   Accord.   Accord.   Accord.   Accord.   Accord.   Accord.   Accord.   Accord.   Accord.   Accord.   Accord.   Accord.   Accord.   Accord.   Accord.   Accord.   Accord.   Accord.   Accord.   Accord.   Accord.   Accord.   Accord.   Accord.   Accord.   Accord.   Accord.   Accord.   Accord.   Accord.   Accord.   Accord.   Accord.   Accord.   Accord.   Accord.   Accord.   Accord.   Accord.   Accord.   Accord.   Accord.   Accord.   Accord.   Accord.   Accord.   Accord.   Accord.   Accord.   Accord.   Accord.   Accord.   Accord.   Accord.   Accord.   Acc		LAKE REDSTONE DEVELOP	MENT CORP.		Richard F. Buckley, etux	W. Deed	June 1	15_	11:30	AM		
LAGE RESSURE DEFILICATION CORP.   Secret As   Secret As   Secret As   Secret As   Secret As   Secret As   Secret As   Secret As   Secret As   Secret As   Secret As   Secret As   Secret As   Secret As   Secret As   Secret As   Secret As   Secret As   Secret As   Secret As   Secret As   Secret As   Secret As   Secret As   Secret As   Secret As   Secret As   Secret As   Secret As   Secret As   Secret As   Secret As   Secret As   Secret As   Secret As   Secret As   Secret As   Secret As   Secret As   Secret As   Secret As   Secret As   Secret As   Secret As   Secret As   Secret As   Secret As   Secret As   Secret As   Secret As   Secret As   Secret As   Secret As   Secret As   Secret As   Secret As   Secret As   Secret As   Secret As   Secret As   Secret As   Secret As   Secret As   Secret As   Secret As   Secret As   Secret As   Secret As   Secret As   Secret As   Secret As   Secret As   Secret As   Secret As   Secret As   Secret As   Secret As   Secret As   Secret As   Secret As   Secret As   Secret As   Secret As   Secret As   Secret As   Secret As   Secret As   Secret As   Secret As   Secret As   Secret As   Secret As   Secret As   Secret As   Secret As   Secret As   Secret As   Secret As   Secret As   Secret As   Secret As   Secret As   Secret As   Secret As   Secret As   Secret As   Secret As   Secret As   Secret As   Secret As   Secret As   Secret As   Secret As   Secret As   Secret As   Secret As   Secret As   Secret As   Secret As   Secret As   Secret As   Secret As   Secret As   Secret As   Secret As   Secret As   Secret As   Secret As   Secret As   Secret As   Secret As   Secret As   Secret As   Secret As   Secret As   Secret As   Secret As   Secret As   Secret As   Secret As   Secret As   Secret As   Secret As   Secret As   Secret As   Secret As   Secret As   Secret As   Secret As   Secret As   Secret As   Secret As   Secret As   Secret As   Secret As   Secret As   Secret As   Secret As   Secret As   Secret As   Secret As   Secret As   Secret As   Secret As   Secret As   Secret As   Secret As   Secret		LAKE REDSTONE DEVELOR	MENT CORP.		Philip A. Evans, etal	Affidavit	June	30	3:30	PM	1,91	
Dennis   A. September   Dennis   A. September   September   Dennis   A. September   September   Dennis   A. September   Dennis   A. September   Dennis   A. September   Dennis   A. September   Dennis   A. September   Dennis   A. September   Dennis   A. September   Dennis   A. September   Dennis   A. September   Dennis   A. September   Dennis   A. September   Dennis   A. September   Dennis   A. September   Dennis   A. September   Dennis   A. September   Dennis   A. September   Dennis   A. September   Dennis   Dennis   Dennis   Dennis   Dennis   Dennis   Dennis   Dennis   Dennis   Dennis   Dennis   Dennis   Dennis   Dennis   Dennis   Dennis   Dennis   Dennis   Dennis   Dennis   Dennis   Dennis   Dennis   Dennis   Dennis   Dennis   Dennis   Dennis   Dennis   Dennis   Dennis   Dennis   Dennis   Dennis   Dennis   Dennis   Dennis   Dennis   Dennis   Dennis   Dennis   Dennis   Dennis   Dennis   Dennis   Dennis   Dennis   Dennis   Dennis   Dennis   Dennis   Dennis   Dennis   Dennis   Dennis   Dennis   Dennis   Dennis   Dennis   Dennis   Dennis   Dennis   Dennis   Dennis   Dennis   Dennis   Dennis   Dennis   Dennis   Dennis   Dennis   Dennis   Dennis   Dennis   Dennis   Dennis   Dennis   Dennis   Dennis   Dennis   Dennis   Dennis   Dennis   Dennis   Dennis   Dennis   Dennis   Dennis   Dennis   Dennis   Dennis   Dennis   Dennis   Dennis   Dennis   Dennis   Dennis   Dennis   Dennis   Dennis   Dennis   Dennis   Dennis   Dennis   Dennis   Dennis   Dennis   Dennis   Dennis   Dennis   Dennis   Dennis   Dennis   Dennis   Dennis   Dennis   Dennis   Dennis   Dennis   Dennis   Dennis   Dennis   Dennis   Dennis   Dennis   Dennis   Dennis   Dennis   Dennis   Dennis   Dennis   Dennis   Dennis   Dennis   Dennis   Dennis   Dennis   Dennis   Dennis   Dennis   Dennis   Dennis   Dennis   Dennis   Dennis   Dennis   Dennis   Dennis   Dennis   Dennis   Dennis   Dennis   Dennis   Dennis   Dennis   Dennis   Dennis   Dennis   Dennis   Dennis   Dennis   Dennis   Dennis   Dennis   Dennis   Dennis   Dennis   Dennis   Dennis   Dennis   Dennis   D		LAKE REDSTONE DEVELOP	MENT CORP.		Don Nichols, etal	W.Deed	June		3:30	PM	492	
LAKE ENGINEER DEVELOPMENT CORP.  LAKE RESISTORD DEVELOPMENT CORP.  LAKE RESISTORD DEVELOPMENT CORP.  LAKE RESISTORD DEVELOPMENT CORP.  LAKE RESISTORD DEVELOPMENT CORP.  LAKE RESISTORD DEVELOPMENT CORP.  LAKE RESISTORD DEVELOPMENT CORP.  LAKE RESISTORD DEVELOPMENT CORP.  LAKE RESISTORD DEVELOPMENT CORP.  LAKE RESISTORD DEVELOPMENT CORP.  LAKE RESISTORD DEVELOPMENT CORP.  LAKE RESISTORD DEVELOPMENT CORP.  LAKE RESISTORD DEVELOPMENT CORP.  LAKE RESISTORD DEVELOPMENT CORP.  LAKE RESISTORD DEVELOPMENT CORP.  LAKE RESISTORD DEVELOPMENT CORP.  LAKE RESISTORD DEVELOPMENT CORP.  LAKE RESISTORD DEVELOPMENT CORP.  LAKE RESISTORD DEVELOPMENT CORP.  LAKE RESISTORD DEVELOPMENT CORP.  LAKE RESISTORD DEVELOPMENT CORP.  LAKE RESISTORD DEVELOPMENT CORP.  LAKE RESISTORD DEVELOPMENT CORP.  LAKE RESISTORD DEVELOPMENT CORP.  LAKE RESISTORD DEVELOPMENT CORP.  LAKE RESISTORD DEVELOPMENT CORP.  LAKE RESISTORD DEVELOPMENT CORP.  LAKE RESISTORD DEVELOPMENT CORP.  LAKE RESISTORD DEVELOPMENT CORP.  LAKE RESISTORD DEVELOPMENT CORP.  LAKE RESISTORD DEVELOPMENT CORP.  LAKE RESISTORD DEVELOPMENT CORP.  LAKE RESISTORD DEVELOPMENT CORP.  LAKE RESISTORD DEVELOPMENT CORP.  LAKE RESISTORD DEVELOPMENT CORP.  LAKE RESISTORD DEVELOPMENT CORP.  LAKE RESISTORD DEVELOPMENT CORP.  LAKE RESISTORD DEVELOPMENT CORP.  LAKE RESISTORD DEVELOPMENT CORP.  LAKE RESISTORD DEVELOPMENT CORP.  LAKE RESISTORD DEVELOPMENT CORP.  LAKE RESISTORD DEVELOPMENT CORP.  LAKE RESISTORD DEVELOPMENT CORP.  LAKE RESISTORD DEVELOPMENT CORP.  LAKE RESISTORD DEVELOPMENT CORP.  LAKE RESISTORD DEVELOPMENT CORP.  LAKE RESISTORD DEVELOPMENT CORP.  LAKE RESISTORD DEVELOPMENT CORP.  LAKE RESISTORD DEVELOPMENT CORP.  LAKE RESISTORD DEVELOPMENT CORP.  LAKE RESISTORD DEVELOPMENT CORP.  LAKE RESISTORD DEVELOPMENT CORP.  LAKE RESISTORD DEVELOPMENT CORP.  LAKE RESISTORD DEVELOPMENT CORP.  LAKE RESISTORD DEVELOPMENT CORP.  LAKE RESISTORD DEVELOPMENT CORP.  LAKE RESISTORD DEVELOPMENT CORP.  LAKE RESISTORD DEVELOPMENT CORP.  LAKE RESISTORD DEVELOPMENT CORP.  LAKE RESISTORD DEVELOPMENT CORP.  LAKE RE	,	LAKE REDSTONE DEVELOR	MENT_CORP.		Donald J. Neuhengen, etal	Affidavit	July	5	9:55	AM	523	h
LARS REDSTORE DEVELOPMENT CORP.   Domaid J. Neubengern   Milecul   May   5   9,55 km   56		LAKE REDSTONE DEVELOP	MENT_CORP •		Raymond J.Krane, etux	W.Deed	July.	5	9:55	AM	524	
AMERICANONE REFERENCE ORF.   Steve Asarc, char   Afficiart   10   10   10   10   10   10   10   1		LAKE REDSTONE DEVELOR	MENT CORP.		Donald J. Neuhengen	W.Deed	July.	5	9:55	AM	. 526	Dots_7.00, &_9_wren_add_bake_neds_tone_bub.ecc
LAKE REDSTONE DEVILOPMENT CORP.   Stewn Asaro, entar   M. Deed   137   110   137   110   137   138   138   138   138   138   138   138   138   138   138   138   138   138   138   138   138   138   138   138   138   138   138   138   138   138   138   138   138   138   138   138   138   138   138   138   138   138   138   138   138   138   138   138   138   138   138   138   138   138   138   138   138   138   138   138   138   138   138   138   138   138   138   138   138   138   138   138   138   138   138   138   138   138   138   138   138   138   138   138   138   138   138   138   138   138   138   138   138   138   138   138   138   138   138   138   138   138   138   138   138   138   138   138   138   138   138   138   138   138   138   138   138   138   138   138   138   138   138   138   138   138   138   138   138   138   138   138   138   138   138   138   138   138   138   138   138   138   138   138   138   138   138   138   138   138   138   138   138   138   138   138   138   138   138   138   138   138   138   138   138   138   138   138   138   138   138   138   138   138   138   138   138   138   138   138   138   138   138   138   138   138   138   138   138   138   138   138   138   138   138   138   138   138   138   138   138   138   138   138   138   138   138   138   138   138   138   138   138   138   138   138   138   138   138   138   138   138   138   138   138   138   138   138   138   138   138   138   138   138   138   138   138   138   138   138   138   138   138   138   138   138   138   138   138   138   138   138   138   138   138   138   138   138   138   138   138   138   138   138   138   138   138   138   138   138   138   138   138   138   138   138   138   138   138   138   138   138   138   138   138   138   138   138   138   138   138   138   138   138   138   138   138   138   138   138   138   138   138   138   138   138   138   138   138   138   138   138   138   138   138   138   138   138   138   138   138   138   138   138   138   138   138   138   138   138		LAKE REDSTONE DEVELOP	MENT CORP.		Steve Asaro, etux	Affidavit	July	18	12:10	PM	12	Lot 11, Bunting - Lake Redstone Subdivision.
MARE RECORDED BUNGLOWNETH CORP.   Security Plants, citiz.   Africance   April 2004   April 2005   April 2005   April 2005   April 2005   April 2005   April 2005   April 2005   April 2005   April 2005   April 2005   April 2005   April 2005   April 2005   April 2005   April 2005   April 2005   April 2005   April 2005   April 2005   April 2005   April 2005   April 2005   April 2005   April 2005   April 2005   April 2005   April 2005   April 2005   April 2005   April 2005   April 2005   April 2005   April 2005   April 2005   April 2005   April 2005   April 2005   April 2005   April 2005   April 2005   April 2005   April 2005   April 2005   April 2005   April 2005   April 2005   April 2005   April 2005   April 2005   April 2005   April 2005   April 2005   April 2005   April 2005   April 2005   April 2005   April 2005   April 2005   April 2005   April 2005   April 2005   April 2005   April 2005   April 2005   April 2005   April 2005   April 2005   April 2005   April 2005   April 2005   April 2005   April 2005   April 2005   April 2005   April 2005   April 2005   April 2005   April 2005   April 2005   April 2005   April 2005   April 2005   April 2005   April 2005   April 2005   April 2005   April 2005   April 2005   April 2005   April 2005   April 2005   April 2005   April 2005   April 2005   April 2005   April 2005   April 2005   April 2005   April 2005   April 2005   April 2005   April 2005   April 2005   April 2005   April 2005   April 2005   April 2005   April 2005   April 2005   April 2005   April 2005   April 2005   April 2005   April 2005   April 2005   April 2005   April 2005   April 2005   April 2005   April 2005   April 2005   April 2005   April 2005   April 2005   April 2005   April 2005   April 2005   April 2005   April 2005   April 2005   April 2005   April 2005   April 2005   April 2005   April 2005   April 2005   April 2005   April 2005   April 2005   April 2005   April 2005   April 2005   April 2005   April 2005   April 2005   April 2005   April 2005   April 2005   April 2005   April 2005   April 200		LAKE REDSTONE DEVELOP	MENT CORP.		Steve Asaro, etux	W. Deed	July	18	12:10	PM	13	
LAKE REDSTONE DEVELOPMENT CORP.  LAKE REDSTONE DEVELOPMENT CORP.  LAKE REDSTONE DEVELOPMENT CORP.  LAKE REDSTONE DEVELOPMENT CORP.  LAKE REDSTONE DEVELOPMENT CORP.  LAKE REDSTONE DEVELOPMENT CORP.  LAKE REDSTONE DEVELOPMENT CORP.  LAKE REDSTONE DEVELOPMENT CORP.  LAKE REDSTONE DEVELOPMENT CORP.  LAKE REDSTONE DEVELOPMENT CORP.  LAKE REDSTONE DEVELOPMENT CORP.  LAKE REDSTONE DEVELOPMENT CORP.  LAKE REDSTONE DEVELOPMENT CORP.  LAKE REDSTONE DEVELOPMENT CORP.  LAKE REDSTONE DEVELOPMENT CORP.  LAKE REDSTONE DEVELOPMENT CORP.  LAKE REDSTONE DEVELOPMENT CORP.  LAKE REDSTONE DEVELOPMENT CORP.  LAKE REDSTONE DEVELOPMENT CORP.  LAKE REDSTONE DEVELOPMENT CORP.  LAKE REDSTONE DEVELOPMENT CORP.  LAKE REDSTONE DEVELOPMENT CORP.  LAKE REDSTONE DEVELOPMENT CORP.  LAKE REDSTONE DEVELOPMENT CORP.  LAKE REDSTONE DEVELOPMENT CORP.  LAKE REDSTONE DEVELOPMENT CORP.  LAKE REDSTONE DEVELOPMENT CORP.  LAKE REDSTONE DEVELOPMENT CORP.  LAKE REDSTONE DEVELOPMENT CORP.  LAKE REDSTONE DEVELOPMENT CORP.  LAKE REDSTONE DEVELOPMENT CORP.  LAKE REDSTONE DEVELOPMENT CORP.  LAKE REDSTONE DEVELOPMENT CORP.  LAKE REDSTONE DEVELOPMENT CORP.  LAKE REDSTONE DEVELOPMENT CORP.  James M. Schnicht, etcl.  James M. Schnicht, etcl.  James M. Schnicht, etcl.  James M. Schnicht, etcl.  James M. Schnicht, etcl.  James M. Schnicht, etcl.  James M. Schnicht, etcl.  James M. Schnicht, etcl.  James M. Schnicht, etcl.  James M. Schnicht, etcl.  James M. Schnicht, etcl.  James M. Schnicht, etcl.  James M. Schnicht, etcl.  James M. Schnicht, etcl.  James M. Schnicht, etcl.  James M. Schnicht, etcl.  James M. Schnicht, etcl.  James M. Schnicht, etcl.  James M. Schnicht, etcl.  James M. Schnicht, etcl.  James M. Schnicht, etcl.  James M. Schnicht, etcl.  James M. Schnicht, etcl.  James M. Schnicht, etcl.  James M. Schnicht, etcl.  James M. Schnicht, etcl.  James M. Schnicht, etcl.  James M. Schnicht, etcl.  James M. Schnicht, etcl.  James M. Schnicht, etcl.  James M. Schnicht, etcl.  James M. Schnicht, etcl.  James M. Schnicht, etcl.  James M. Schnicht, etcl.  James M		LAKE REDSTONE DEVELOR	MENT CORP.	<u>.</u>	Robert F. Hedwick, etal	Affidavit	Aug.	7	1 <b>:1</b> 0	PM	226	fisher; Lot #2 Quail; Lot #2 Woodpecker Add Lake Redst one Sub-
LAFE RUNTONE DEVELOPMENT CORP.  LAFE RUNTONE DEVELOPMENT CORP.  John F. Herzog, ctux	* 	LAKE REDSTONE DEVELOP	MENT CORP.	· · · · · · · · · · · · · · · · · · ·	Gerald Bellart, etux	W.Deed	Aug.	.7.	1:10	PM	227	Lot 13 Kingfisher Add Lake Redstone Sub.
LANS REDITIONE DEVELOPMENT CORP.   John F. Retroy, ttux   M. Need   Mag. 7   1:10 PN   7:00		LAKE REDSTONE DEVELO	PMENT_CORP.		Robert F. Hedwick, etux	W.Deed	Aug.	. 7.	1:10	РМ	228	Lot 40 Catbird Add Lake Redstone Sub. etc.
LAYS REDSTONE DEVELOPMENT CORP.  LAYS REDSTONE DEVELOPMENT CORP.  LAYS REDSTONE DEVELOPMENT CORP.  Eastriee K. Tacks  Prank L. Zaskowski, obux  107		LAKE REDSTONE DEVELOR	MENT CORP.		John F. Herzog, etux	W.Deed	Aug.	7	1:10	PM	230	Lot 2 Quail Add Lake Redstone Sub. etc.
LAKE REDSTONE DEVELOPMENT CORP.  LAKE REDSTONE DEVELOPMENT CORP.  LAKE REDSTONE DEVELOPMENT CORP.  LAKE REDSTONE DEVELOPMENT CORP.  LAKE REDSTONE DEVELOPMENT CORP.  LAKE REDSTONE DEVELOPMENT CORP.  LAKE REDSTONE DEVELOPMENT CORP.  LAKE REDSTONE DEVELOPMENT CORP.  LAKE REDSTONE DEVELOPMENT CORP.  LAKE REDSTONE DEVELOPMENT CORP.  LAKE REDSTONE DEVELOPMENT CORP.  LAKE REDSTONE DEVELOPMENT CORP.  LAKE REDSTONE DEVELOPMENT CORP.  LAKE REDSTONE DEVELOPMENT CORP.  LAKE REDSTONE DEVELOPMENT CORP.  LAKE REDSTONE DEVELOPMENT CORP.  LAKE REDSTONE DEVELOPMENT CORP.  LAKE REDSTONE DEVELOPMENT CORP.  LAKE REDSTONE DEVELOPMENT CORP.  LAKE REDSTONE DEVELOPMENT CORP.  LAKE REDSTONE DEVELOPMENT CORP.  LAKE REDSTONE DEVELOPMENT CORP.  LAKE REDSTONE DEVELOPMENT CORP.  LAKE REDSTONE DEVELOPMENT CORP.  LAKE REDSTONE DEVELOPMENT CORP.  LAKE REDSTONE DEVELOPMENT CORP.  LAKE REDSTONE DEVELOPMENT CORP.  LAKE REDSTONE DEVELOPMENT CORP.  LAKE REDSTONE DEVELOPMENT CORP.  LAKE REDSTONE DEVELOPMENT CORP.  LAKE REDSTONE DEVELOPMENT CORP.  LAKE REDSTONE DEVELOPMENT CORP.  LAKE REDSTONE DEVELOPMENT CORP.  LAKE REDSTONE DEVELOPMENT CORP.  LAKE REDSTONE DEVELOPMENT CORP.  LAKE REDSTONE DEVELOPMENT CORP.  LAKE REDSTONE DEVELOPMENT CORP.  LAKE REDSTONE DEVELOPMENT CORP.  LAKE REDSTONE DEVELOPMENT CORP.  LAKE REDSTONE DEVELOPMENT CORP.  LAKE REDSTONE DEVELOPMENT CORP.  LAKE REDSTONE DEVELOPMENT CORP.  LAKE REDSTONE DEVELOPMENT CORP.  LAKE REDSTONE DEVELOPMENT CORP.  LAKE REDSTONE DEVELOPMENT CORP.  LAKE REDSTONE DEVELOPMENT CORP.  LAKE REDSTONE DEVELOPMENT CORP.  LAKE REDSTONE DEVELOPMENT CORP.  LAKE REDSTONE DEVELOPMENT CORP.  LAKE REDSTONE DEVELOPMENT CORP.  LAKE REDSTONE DEVELOPMENT CORP.  LAKE REDSTONE DEVELOPMENT CORP.  LAKE REDSTONE DEVELOPMENT CORP.  LAKE REDSTONE DEVELOPMENT CORP.  LAKE REDSTONE DEVELOPMENT CORP.  LAKE REDSTONE DEVELOPMENT CORP.  LAKE REDSTONE DEVELOPMENT CORP.  LAKE REDSTONE DEVELOPMENT CORP.  LAKE REDSTONE DEVELOPMENT CORP.  LAKE REDSTONE DEVELOPMENT CORP.  LAKE REDSTONE DEVELOPMENT CORP.  LAKE REDSTONE DEVELOPMENT CORP.		LAKE REDSTONE DEVELOP	MENT. CORP		James E.Ryan, etux	W.Deed	Aug.	7	1:10	PM	232	Lot 2 Chickadee Add Lake Redstone Sub. etc.
LAKE RESISTONE DEVELOPMENT CORP.  Fredrick L. Eggert, et al.  Alex REDISTONE DEVELOPMENT CORP.  Fredrick L. Eggert, et al.  AKE REDISTONE DEVELOPMENT CORP.  Fredrick L. Eggert, et al.  ALEX REDISTONE DEVELOPMENT CORP.  Fredrick L. Eggert, et al.  ALEX REDISTONE DEVELOPMENT CORP.  Fredrick L. Eggert, et al.  ALEX REDISTONE DEVELOPMENT CORP.  Fredrick L. Eggert, et al.  ALEX REDISTONE DEVELOPMENT CORP.  LAKE REDISTONE DEVELOPMENT CORP.  LAKE REDISTONE DEVELOPMENT CORP.  LAKE REDISTONE DEVELOPMENT CORP.  LAKE REDISTONE DEVELOPMENT CORP.  LAKE REDISTONE DEVELOPMENT CORP.  LAKE REDISTONE DEVELOPMENT CORP.  LAKE REDISTONE DEVELOPMENT CORP.  LAKE REDISTONE DEVELOPMENT CORP.  James M. Studdicka, et al.  ALEX REDISTONE DEVELOPMENT CORP.  LAKE REDISTONE DEVELOPMENT CORP.  LAKE REDISTONE DEVELOPMENT CORP.  LAKE REDISTONE DEVELOPMENT CORP.  LAKE REDISTONE DEVELOPMENT CORP.  LAKE REDISTONE DEVELOPMENT CORP.  LAKE REDISTONE DEVELOPMENT CORP.  LAKE REDISTONE DEVELOPMENT CORP.  LAKE REDISTONE DEVELOPMENT CORP.  LAKE REDISTONE DEVELOPMENT CORP.  LAKE REDISTONE DEVELOPMENT CORP.  LAKE REDISTONE DEVELOPMENT CORP.  LAKE REDISTONE DEVELOPMENT CORP.  LAKE REDISTONE DEVELOPMENT CORP.  LAKE REDISTONE DEVELOPMENT CORP.  LAKE REDISTONE DEVELOPMENT CORP.  LAKE REDISTONE DEVELOPMENT CORP.  LAKE REDISTONE DEVELOPMENT CORP.  LAKE REDISTONE DEVELOPMENT CORP.  James F. Grimm, et al.  James F. Grimm, et al.  James F. Grimm, et al.  James F. Grimm, et al.  James F. Grimm, et al.  James F. Grimm, et al.  James F. Grimm, et al.  James F. Grimm, et al.  James F. Grimm, et al.  James J. Jould No.  James J. Jould No.  James J. Jould No.  James J. Jould No.  James J. Jould No.  James J. Jould No.  James J. Jould No.  James J. Jould No.  James J. Jould No.  James J. Jould No.  James J. Jould No.  James J. Jould No.  James J. Jould No.  James J. Jould No.  James J. Jould No.  James J. Jould No.  James J. Jould No.  James J. Jould No.  James J. Jould No.  James J. Jould No.  James J. Jould No.  James J. Jould No.  James J. Jould No.  James J. Jould No.		LAKE REDSTONE DEVELOR	MENT_CORP.	t dan de la company de la company de la company de la company de la company de la company de la company de la company de la company de la company de la company de la company de la company de la company de la company de la company de la company de la company de la company de la company de la company de la company de la company de la company de la company de la company de la company de la company de la company de la company de la company de la company de la company de la company de la company de la company de la company de la company de la company de la company de la company de la company de la company de la company de la company de la company de la company de la company de la company de la company de la company de la company de la company de la company de la company de la company de la company de la company de la company de la company de la company de la company de la company de la company de la company de la company de la company de la company de la company de la company de la company de la company de la company de la company de la company de la company de la company de la company de la company de la company de la company de la company de la company de la company de la company de la company de la company de la company de la company de la company de la company de la company de la company de la company de la company de la company de la company de la company de la company de la company de la company de la company de la company de la company de la company de la company de la company de la company de la company de la company de la company de la company de la company de la company de la company de la company de la company de la company de la company de la company de la company de la company de la company de la company de la company de la company de la company de la company de la company de la company de la company de la company de la company de la company de la company de la company de la company de la company de la company de la company de la company de la company de la company de la company de la company de la comp	Beatrice M. Tacke	W.Deed	Aug.	.7	1:10	PM	234	Lot 37 Chickadee Add Lake Redstone Sub. etc.
LAKE REDSTONE DEVELOPMENT CORP.  LAKE REDSTONE DEVELOPMENT CORP.  LAKE REDSTONE DEVELOPMENT CORP.  LAKE REDSTONE DEVELOPMENT CORP.  LAKE REDSTONE DEVELOPMENT CORP.  LAKE REDSTONE DEVELOPMENT CORP.  LAKE REDSTONE DEVELOPMENT CORP.  LAKE REDSTONE DEVELOPMENT CORP.  LAKE REDSTONE DEVELOPMENT CORP.  LAKE REDSTONE DEVELOPMENT CORP.  LAKE REDSTONE DEVELOPMENT CORP.  LAKE REDSTONE DEVELOPMENT CORP.  LAKE REDSTONE DEVELOPMENT CORP.  LAKE REDSTONE DEVELOPMENT CORP.  LAKE REDSTONE DEVELOPMENT CORP.  LAKE REDSTONE DEVELOPMENT CORP.  LAKE REDSTONE DEVELOPMENT CORP.  LAKE REDSTONE DEVELOPMENT CORP.  LAKE REDSTONE DEVELOPMENT CORP.  LAKE REDSTONE DEVELOPMENT CORP.  LAKE REDSTONE DEVELOPMENT CORP.  LAKE REDSTONE DEVELOPMENT CORP.  LAKE REDSTONE DEVELOPMENT CORP.  LAKE REDSTONE DEVELOPMENT CORP.  LAKE REDSTONE DEVELOPMENT CORP.  LAKE REDSTONE DEVELOPMENT CORP.  LAKE REDSTONE DEVELOPMENT CORP.  LAKE REDSTONE DEVELOPMENT CORP.  LAKE REDSTONE DEVELOPMENT CORP.  LAKE REDSTONE DEVELOPMENT CORP.  LAKE REDSTONE DEVELOPMENT CORP.  LAKE REDSTONE DEVELOPMENT CORP.  LAKE REDSTONE DEVELOPMENT CORP.  LAKE REDSTONE DEVELOPMENT CORP.  LAKE REDSTONE DEVELOPMENT CORP.  LAKE REDSTONE DEVELOPMENT CORP.  LAKE REDSTONE DEVELOPMENT CORP.  LAKE REDSTONE DEVELOPMENT CORP.  LAKE REDSTONE DEVELOPMENT CORP.  LAKE REDSTONE DEVELOPMENT CORP.  LAKE REDSTONE DEVELOPMENT CORP.  LAKE REDSTONE DEVELOPMENT CORP.  LAKE REDSTONE DEVELOPMENT CORP.  LAKE REDSTONE DEVELOPMENT CORP.  LAKE REDSTONE DEVELOPMENT CORP.  LAKE REDSTONE DEVELOPMENT CORP.  LAKE REDSTONE DEVELOPMENT CORP.  LAKE REDSTONE DEVELOPMENT CORP.  LAKE REDSTONE DEVELOPMENT CORP.  LAKE REDSTONE DEVELOPMENT CORP.  LAKE REDSTONE DEVELOPMENT CORP.  LAKE REDSTONE DEVELOPMENT CORP.  LAKE REDSTONE DEVELOPMENT CORP.  LAKE REDSTONE DEVELOPMENT CORP.  LAKE REDSTONE DEVELOPMENT CORP.  LAKE REDSTONE DEVELOPMENT CORP.  LAKE REDSTONE DEVELOPMENT CORP.  LAKE REDSTONE DEVELOPMENT CORP.  LAKE REDSTONE DEVELOPMENT CORP.  LAKE REDSTONE DEVELOPMENT CORP.  LAKE REDSTONE DEVELOPMENT CORP.  LAKE REDSTONE DEVELOPMENT CORP.	Complete and the second control of the second control of the second control of the second control of the second control of the second control of the second control of the second control of the second control of the second control of the second control of the second control of the second control of the second control of the second control of the second control of the second control of the second control of the second control of the second control of the second control of the second control of the second control of the second control of the second control of the second control of the second control of the second control of the second control of the second control of the second control of the second control of the second control of the second control of the second control of the second control of the second control of the second control of the second control of the second control of the second control of the second control of the second control of the second control of the second control of the second control of the second control of the second control of the second control of the second control of the second control of the second control of the second control of the second control of the second control of the second control of the second control of the second control of the second control of the second control of the second control of the second control of the second control of the second control of the second control of the second control of the second control of the second control of the second control of the second control of the second control of the second control of the second control of the second control of the second control of the second control of the second control of the second control of the second control of the second control of the second control of the second control of the second control of the second control of the second control of the second control of the second control of the second control of the second control of the second control of the second control of the second control of the secon	LAKE REDSTONE DEVELOR	MENT CORP		Frank L. Zazkowski, etux	W.Deed	Aug.	7	1:10	РМ	236	Lot 2 Woodpecker Add Lake Redstone Sub. etc. Lots 91 & 92.Lot 86 Goldfinch Add; Lot 42 Falcon Add
LAKE REDSTONE DEVELOPMENT CORP.  LAKE REDSTONE DEVELOPMENT CORP.  LAKE REDSTONE DEVELOPMENT CORP.  LAKE REDSTONE DEVELOPMENT CORP.  LAKE REDSTONE DEVELOPMENT CORP.  LAKE REDSTONE DEVELOPMENT CORP.  LAKE REDSTONE DEVELOPMENT CORP.  LAKE REDSTONE DEVELOPMENT CORP.  LAKE REDSTONE DEVELOPMENT CORP.  LAKE REDSTONE DEVELOPMENT CORP.  LAKE REDSTONE DEVELOPMENT CORP.  LAKE REDSTONE DEVELOPMENT CORP.  LAKE REDSTONE DEVELOPMENT CORP.  LAKE REDSTONE DEVELOPMENT CORP.  LAKE REDSTONE DEVELOPMENT CORP.  LAKE REDSTONE DEVELOPMENT CORP.  LAKE REDSTONE DEVELOPMENT CORP.  LAKE REDSTONE DEVELOPMENT CORP.  LAKE REDSTONE DEVELOPMENT CORP.  LAKE REDSTONE DEVELOPMENT CORP.  LAKE REDSTONE DEVELOPMENT CORP.  LAKE REDSTONE DEVELOPMENT CORP.  LAKE REDSTONE DEVELOPMENT CORP.  LAKE REDSTONE DEVELOPMENT CORP.  LAKE REDSTONE DEVELOPMENT CORP.  LAKE REDSTONE DEVELOPMENT CORP.  LAKE REDSTONE DEVELOPMENT CORP.  LAKE REDSTONE DEVELOPMENT CORP.  LAKE REDSTONE DEVELOPMENT CORP.  LAKE REDSTONE DEVELOPMENT CORP.  LAKE REDSTONE DEVELOPMENT CORP.  LAKE REDSTONE DEVELOPMENT CORP.  LAKE REDSTONE DEVELOPMENT CORP.  LAKE REDSTONE DEVELOPMENT CORP.  LAKE REDSTONE DEVELOPMENT CORP.  LAKE REDSTONE DEVELOPMENT CORP.  LAKE REDSTONE DEVELOPMENT CORP.  LAKE REDSTONE DEVELOPMENT CORP.  LAKE REDSTONE DEVELOPMENT CORP.  LAKE REDSTONE DEVELOPMENT CORP.  LAKE REDSTONE DEVELOPMENT CORP.  LAKE REDSTONE DEVELOPMENT CORP.  LAKE REDSTONE DEVELOPMENT CORP.  LAKE REDSTONE DEVELOPMENT CORP.  LAKE REDSTONE DEVELOPMENT CORP.  LAKE REDSTONE DEVELOPMENT CORP.  LAKE REDSTONE DEVELOPMENT CORP.  LAKE REDSTONE DEVELOPMENT CORP.  LAKE REDSTONE DEVELOPMENT CORP.  LAKE REDSTONE DEVELOPMENT CORP.  LAKE REDSTONE DEVELOPMENT CORP.  LAKE REDSTONE DEVELOPMENT CORP.  LAKE REDSTONE DEVELOPMENT CORP.  LAKE REDSTONE DEVELOPMENT CORP.  LAKE REDSTONE DEVELOPMENT CORP.  LAKE REDSTONE DEVELOPMENT CORP.  LAKE REDSTONE DEVELOPMENT CORP.  LAKE REDSTONE DEVELOPMENT CORP.  LAKE REDSTONE DEVELOPMENT CORP.  LAKE REDSTONE DEVELOPMENT CORP.  LAKE REDSTONE DEVELOPMENT CORP.  LAKE REDSTONE DEVELOPMENT CORP.		` .			Fredrick L. Eggert, etal.			. 8	9:20	AM	. 239 370	Lot 31,34,Lot 58 Lot 67 Catbird Add Lake Redstone Su
LAKE REDSTONE DEVELOPMENT CORP.  Tranklin 1. Leverton, etual W. Deed Aug. 8 9:20 M 25.  Lake Redstone Development Corp.  Lake Redstone Development Corp.  Louis D. Frete, etux M. Deed Aug. 8 9:20 M 25.  Louis D. Frete, etux M. Deed Aug. 8 9:20 M 25.  Louis D. Frete, etux M. Deed Aug. 8 9:20 M 25.  Louis D. Frete, etux M. Deed Aug. 8 9:20 M 25.  Lake Redstone Development Corp.  Louis D. Frete, etux M. Deed Aug. 8 9:20 M 25.  Louis D. Frete, etux M. Deed Aug. 8 9:20 M 25.  Lake Redstone Development Corp.  Thomas S. Roskope, etux M. Deed Aug. 1972  James W. Studnicka, etal M. Deed Aug. 1972  James W. Studnicka, etal M. Deed Aug. 1972  Richard M. Schmidt, etal M. Deed Aug. 10 12:40 FM 360  Lake Redstone Development Corp.  Lake Redstone Development Corp.  Lake Redstone Development Corp.  Lake Redstone Development Corp.  Lake Redstone Development Corp.  Lake Redstone Development Corp.  Lake Redstone Development Corp.  Lake Redstone Development Corp.  Lake Redstone Development Corp.  Lake Redstone Development Corp.  Lake Redstone Development Corp.  Lake Redstone Development Corp.  Lake Redstone Development Corp.  Lake Redstone Development Corp.  Lake Redstone Development Corp.  Lake Redstone Development Corp.  Lake Redstone Development Corp.  Lake Redstone Development Corp.  Lake Redstone Development Corp.  Lake Redstone Development Corp.  Lake Redstone Development Corp.  Lake Redstone Development Corp.  Lake Redstone Development Corp.  Lake Redstone Development Corp.  Lake Redstone Development Corp.  Lake Redstone Development Corp.  Lake Redstone Development Corp.  Lake Redstone Development Corp.  Lake Redstone Development Corp.  Lake Redstone Development Corp.  Lake Redstone Development Corp.  Lake Redstone Development Corp.  Lake Redstone Development Corp.  Lake Redstone Development Corp.  Lake Redstone Development Corp.  Lake Redstone Development Corp.  Lake Redstone Development Corp.  Lake Redstone Development Corp.  Lake Redstone Development Corp.  Lake Redstone Development Corp.  Lake Redstone Development Corp.		LAKE REDSTONE DEVELOP	MENT CORP.		Ralph P. Albano, etux						_240	Lot 58 Cathird Add Lake Redstone Sub. etc.
LAKE REDSTONE DEVELOPMENT CORP.  LAKE REDSTONE DEVELOPMENT CORP.  LAKE REDSTONE DEVELOPMENT CORP.  LAKE REDSTONE DEVELOPMENT CORP.  LAKE REDSTONE DEVELOPMENT CORP.  LAKE REDSTONE DEVELOPMENT CORP.  LAKE REDSTONE DEVELOPMENT CORP.  LAKE REDSTONE DEVELOPMENT CORP.  LAKE REDSTONE DEVELOPMENT CORP.  LAKE REDSTONE DEVELOPMENT CORP.  LAKE REDSTONE DEVELOPMENT CORP.  LAKE REDSTONE DEVELOPMENT CORP.  LAKE REDSTONE DEVELOPMENT CORP.  LAKE REDSTONE DEVELOPMENT CORP.  LAKE REDSTONE DEVELOPMENT CORP.  LAKE REDSTONE DEVELOPMENT CORP.  LAKE REDSTONE DEVELOPMENT CORP.  LAKE REDSTONE DEVELOPMENT CORP.  LAKE REDSTONE DEVELOPMENT CORP.  LAKE REDSTONE DEVELOPMENT CORP.  LAKE REDSTONE DEVELOPMENT CORP.  LAKE REDSTONE DEVELOPMENT CORP.  LAKE REDSTONE DEVELOPMENT CORP.  LAKE REDSTONE DEVELOPMENT CORP.  LAKE REDSTONE DEVELOPMENT CORP.  LAKE REDSTONE DEVELOPMENT CORP.  LAKE REDSTONE DEVELOPMENT CORP.  LAKE REDSTONE DEVELOPMENT CORP.  LAKE REDSTONE DEVELOPMENT CORP.  LAKE REDSTONE DEVELOPMENT CORP.  LAKE REDSTONE DEVELOPMENT CORP.  LAKE REDSTONE DEVELOPMENT CORP.  LAKE REDSTONE DEVELOPMENT CORP.  LAKE REDSTONE DEVELOPMENT CORP.  LAKE REDSTONE DEVELOPMENT CORP.  LAKE REDSTONE DEVELOPMENT CORP.  LAKE REDSTONE DEVELOPMENT CORP.  LAKE REDSTONE DEVELOPMENT CORP.  LAKE REDSTONE DEVELOPMENT CORP.  LAKE REDSTONE DEVELOPMENT CORP.  LAKE REDSTONE DEVELOPMENT CORP.  LAKE REDSTONE DEVELOPMENT CORP.  LAKE REDSTONE DEVELOPMENT CORP.  LAKE REDSTONE DEVELOPMENT CORP.  LAKE REDSTONE DEVELOPMENT CORP.  LAKE REDSTONE DEVELOPMENT CORP.  LAKE REDSTONE DEVELOPMENT CORP.  LAKE REDSTONE DEVELOPMENT CORP.  LAKE REDSTONE DEVELOPMENT CORP.  LAKE REDSTONE DEVELOPMENT CORP.  LAKE REDSTONE DEVELOPMENT CORP.  LAKE REDSTONE DEVELOPMENT CORP.  LAKE REDSTONE DEVELOPMENT CORP.  LAKE REDSTONE DEVELOPMENT CORP.  LAKE REDSTONE DEVELOPMENT CORP.  LAKE REDSTONE DEVELOPMENT CORP.  LAKE REDSTONE DEVELOPMENT CORP.  LAKE REDSTONE DEVELOPMENT CORP.  LAKE REDSTONE DEVELOPMENT CORP.  LAKE REDSTONE DEVELOPMENT CORP.  LAKE REDSTONE DEVELOPMENT CORP.  LAKE REDSTONE DEVELOPMENT CORP.		_				W.Deed. 383105	Aug.				242 370	WITTER SECTION STATES AND SECTION SECTION SECTION SECTION SECTION SECTION SECTION SECTION SECTION SECTION SECTION SECTION SECTION SECTION SECTION SECTION SECTION SECTION SECTION SECTION SECTION SECTION SECTION SECTION SECTION SECTION SECTION SECTION SECTION SECTION SECTION SECTION SECTION SECTION SECTION SECTION SECTION SECTION SECTION SECTION SECTION SECTION SECTION SECTION SECTION SECTION SECTION SECTION SECTION SECTION SECTION SECTION SECTION SECTION SECTION SECTION SECTION SECTION SECTION SECTION SECTION SECTION SECTION SECTION SECTION SECTION SECTION SECTION SECTION SECTION SECTION SECTION SECTION SECTION SECTION SECTION SECTION SECTION SECTION SECTION SECTION SECTION SECTION SECTION SECTION SECTION SECTION SECTION SECTION SECTION SECTION SECTION SECTION SECTION SECTION SECTION SECTION SECTION SECTION SECTION SECTION SECTION SECTION SECTION SECTION SECTION SECTION SECTION SECTION SECTION SECTION SECTION SECTION SECTION SECTION SECTION SECTION SECTION SECTION SECTION SECTION SECTION SECTION SECTION SECTION SECTION SECTION SECTION SECTION SECTION SECTION SECTION SECTION SECTION SECTION SECTION SECTION SECTION SECTION SECTION SECTION SECTION SECTION SECTION SECTION SECTION SECTION SECTION SECTION SECTION SECTION SECTION SECTION SECTION SECTION SECTION SECTION SECTION SECTION SECTION SECTION SECTION SECTION SECTION SECTION SECTION SECTION SECTION SECTION SECTION SECTION SECTION SECTION SECTION SECTION SECTION SECTION SECTION SECTION SECTION SECTION SECTION SECTION SECTION SECTION SECTION SECTION SECTION SECTION SECTION SECTION SECTION SECTION SECTION SECTION SECTION SECTION SECTION SECTION SECTION SECTION SECTION SECTION SECTION SECTION SECTION SECTION SECTION SECTION SECTION SECTION SECTION SECTION SECTION SECTION SECTION SECTION SECTION SECTION SECTION SECTION SECTION SECTION SECTION SECTION SECTION SECTION SECTION SECTION SECTION SECTION SECTION SECTION SECTION SECTION SECTION SECTION SECTION SECTION SECTION SECTION SECTION SECTION SECTION SECTION SECTION SECTION SECTION SECTION SECTION SECTION SECTION SECT
LAKE REDSTONE DEVELOPMENT CORP.  LAKE REDSTONE DEVELOPMENT CORP.  LAKE REDSTONE DEVELOPMENT CORP.  LAKE REDSTONE DEVELOPMENT CORP.  LAKE REDSTONE DEVELOPMENT CORP.  LAKE REDSTONE DEVELOPMENT CORP.  LAKE REDSTONE DEVELOPMENT CORP.  LAKE REDSTONE DEVELOPMENT CORP.  LAKE REDSTONE DEVELOPMENT CORP.  LAKE REDSTONE DEVELOPMENT CORP.  LAKE REDSTONE DEVELOPMENT CORP.  LAKE REDSTONE DEVELOPMENT CORP.  LAKE REDSTONE DEVELOPMENT CORP.  LAKE REDSTONE DEVELOPMENT CORP.  LAKE REDSTONE DEVELOPMENT CORP.  LAKE REDSTONE DEVELOPMENT CORP.  LAKE REDSTONE DEVELOPMENT CORP.  LAKE REDSTONE DEVELOPMENT CORP.  LAKE REDSTONE DEVELOPMENT CORP.  LAKE REDSTONE DEVELOPMENT CORP.  LAKE REDSTONE DEVELOPMENT CORP.  LAKE REDSTONE DEVELOPMENT CORP.  LAKE REDSTONE DEVELOPMENT CORP.  LAKE REDSTONE DEVELOPMENT CORP.  LAKE REDSTONE DEVELOPMENT CORP.  LAKE REDSTONE DEVELOPMENT CORP.  LAKE REDSTONE DEVELOPMENT CORP.  LAKE REDSTONE DEVELOPMENT CORP.  LAKE REDSTONE DEVELOPMENT CORP.  LAKE REDSTONE DEVELOPMENT CORP.  LAKE REDSTONE DEVELOPMENT CORP.  LAKE REDSTONE DEVELOPMENT CORP.  LAKE REDSTONE DEVELOPMENT CORP.  LAKE REDSTONE DEVELOPMENT CORP.  LAKE REDSTONE DEVELOPMENT CORP.  LAKE REDSTONE DEVELOPMENT CORP.  LAKE REDSTONE DEVELOPMENT CORP.  LAKE REDSTONE DEVELOPMENT CORP.  LAKE REDSTONE DEVELOPMENT CORP.  LAKE REDSTONE DEVELOPMENT CORP.  LAKE REDSTONE DEVELOPMENT CORP.  LAKE REDSTONE DEVELOPMENT CORP.  LAKE REDSTONE DEVELOPMENT CORP.  LAKE REDSTONE DEVELOPMENT CORP.  LAKE REDSTONE DEVELOPMENT CORP.  LAKE REDSTONE DEVELOPMENT CORP.  LAKE REDSTONE DEVELOPMENT CORP.  LAKE REDSTONE DEVELOPMENT CORP.  LAKE REDSTONE DEVELOPMENT CORP.  LAKE REDSTONE DEVELOPMENT CORP.  LAKE REDSTONE DEVELOPMENT CORP.  LAKE REDSTONE DEVELOPMENT CORP.  LAKE REDSTONE DEVELOPMENT CORP.  LAKE REDSTONE DEVELOPMENT CORP.  LAKE REDSTONE DEVELOPMENT CORP.  LAKE REDSTONE DEVELOPMENT CORP.  LAKE REDSTONE DEVELOPMENT CORP.  LAKE REDSTONE DEVELOPMENT CORP.  LAKE REDSTONE DEVELOPMENT CORP.  LAKE REDSTONE DEVELOPMENT CORP.  LAKE REDSTONE DEVELOPMENT CORP.  LAKE REDSTONE DEVELOPMENT CORP.					·		Aug.				244 - 370	
LAKE REDSTONE DEVELOPMENT CORP.  LAKE REDSTONE DEVELOPMENT CORP.  LAKE REDSTONE DEVELOPMENT CORP.  LAKE REDSTONE DEVELOPMENT CORP.  LAKE REDSTONE DEVELOPMENT CORP.  LAKE REDSTONE DEVELOPMENT CORP.  LAKE REDSTONE DEVELOPMENT CORP.  LAKE REDSTONE DEVELOPMENT CORP.  LAKE REDSTONE DEVELOPMENT CORP.  LAKE REDSTONE DEVELOPMENT CORP.  LAKE REDSTONE DEVELOPMENT CORP.  LAKE REDSTONE DEVELOPMENT CORP.  LAKE REDSTONE DEVELOPMENT CORP.  LAKE REDSTONE DEVELOPMENT CORP.  LAKE REDSTONE DEVELOPMENT CORP.  LAKE REDSTONE DEVELOPMENT CORP.  LAKE REDSTONE DEVELOPMENT CORP.  LAKE REDSTONE DEVELOPMENT CORP.  LAKE REDSTONE DEVELOPMENT CORP.  LAKE REDSTONE DEVELOPMENT CORP.  LAKE REDSTONE DEVELOPMENT CORP.  LAKE REDSTONE DEVELOPMENT CORP.  LAKE REDSTONE DEVELOPMENT CORP.  LAKE REDSTONE DEVELOPMENT CORP.  LAKE REDSTONE DEVELOPMENT CORP.  LAKE REDSTONE DEVELOPMENT CORP.  LAKE REDSTONE DEVELOPMENT CORP.  LAKE REDSTONE DEVELOPMENT CORP.  LAKE REDSTONE DEVELOPMENT CORP.  LAKE REDSTONE DEVELOPMENT CORP.  LAKE REDSTONE DEVELOPMENT CORP.  LAKE REDSTONE DEVELOPMENT CORP.  LAKE REDSTONE DEVELOPMENT CORP.  LAKE REDSTONE DEVELOPMENT CORP.  LAKE REDSTONE DEVELOPMENT CORP.  LAKE REDSTONE DEVELOPMENT CORP.  LAKE REDSTONE DEVELOPMENT CORP.  LAKE REDSTONE DEVELOPMENT CORP.  LAKE REDSTONE DEVELOPMENT CORP.  LAKE REDSTONE DEVELOPMENT CORP.  LAKE REDSTONE DEVELOPMENT CORP.  LAKE REDSTONE DEVELOPMENT CORP.  LAKE REDSTONE DEVELOPMENT CORP.  LAKE REDSTONE DEVELOPMENT CORP.  LAKE REDSTONE DEVELOPMENT CORP.  LAKE REDSTONE DEVELOPMENT CORP.  LAKE REDSTONE DEVELOPMENT CORP.  LAKE REDSTONE DEVELOPMENT CORP.  LAKE REDSTONE DEVELOPMENT CORP.  LAKE REDSTONE DEVELOPMENT CORP.  LAKE REDSTONE DEVELOPMENT CORP.  LAKE REDSTONE DEVELOPMENT CORP.  LAKE REDSTONE DEVELOPMENT CORP.  LAKE REDSTONE DEVELOPMENT CORP.  LAKE REDSTONE DEVELOPMENT CORP.  LAKE REDSTONE DEVELOPMENT CORP.  LAKE REDSTONE DEVELOPMENT CORP.  LAKE REDSTONE DEVELOPMENT CORP.  LAKE REDSTONE DEVELOPMENT CORP.  LAKE REDSTONE DEVELOPMENT CORP.  LAKE REDSTONE DEVELOPMENT CORP.  LAKE REDSTONE DEVELOPMENT CORP.		LAKE REDSTONE DEVELOP	MENT CORP.			W.Deed	Aug.	8	9:20	am    	246 370	The second second second second second second second second second second second second second second second second second second second second second second second second second second second second second second second second second second second second second second second second second second second second second second second second second second second second second second second second second second second second second second second second second second second second second second second second second second second second second second second second second second second second second second second second second second second second second second second second second second second second second second second second second second second second second second second second second second second second second second second second second second second second second second second second second second second second second second second second second second second second second second second second second second second second second second second second second second second second second second second second second second second second second second second second second second second second second second second second second second second second second second second second second second second second second second second second second second second second second second second second second second second second second second second second second second second second second second second second second second second second second second second second second second second second second second second second second second second second second second second second second second second second second second second second second second second second second second second second second second second second second second second second second second second second second second second second second second second second second second second second second second second second second second second second second second second secon
LAKE REDSTONE DEVELOPMENT CORP.  LAKE REDSTONE DEVELOPMENT CORP.  LAKE REDSTONE DEVELOPMENT CORP.  LAKE REDSTONE DEVELOPMENT CORP.  LAKE REDSTONE DEVELOPMENT CORP.  LAKE REDSTONE DEVELOPMENT CORP.  Collins Broadcasting Corporation W. Deed Aug. 10 12:h0 FM 322 Lot 57 Cardinal Add. to Lake Redstone Sub., etc.  383212 1972 Aug. 10 12:h0 FM 319 Lot 12 Rob-0-Link Addition to Lake Redstone Sub., etc.  383212 1972 Aug. 10 12:h0 FM 329 Lot 12 Rob-0-Link Addition to Lake Redstone Sub., etc.  383212 1972 Aug. 10 12:h0 FM 320 Lot 12 Rob-0-Link Addition to Lake Redstone Sub., etc.  383213 1972 Aug. 10 12:h0 FM 320 Lot 12 Rob-0-Link Addition to Lake Redstone Sub., etc.  383211 1972 Aug. 10 12:h0 FM 320 Lot 13 Rob-0-Link Add. to Lake Redstone Sub., etc.  383211 1972 Aug. 10 12:h0 FM 323 Lot 57 Cardinal Add. to Lake Redstone Sub., etc.  383212 Lot 13 Rob-0-Link Add. to Lake Redstone Sub., etc.  383213 1972 Aug. 10 12:h0 FM 327 Lot 13 Rob-0-Link Add. to Lake Redstone Sub., etc.  383217 1972 Aug. 10 12:h0 FM 327 Lot 12 Rob-0-Link Add. to Lake Redstone Sub., etc.  383217 1972 Aug. 10 12:h0 FM 327 Lot 12 Rob-0-Link Add. to Lake Redstone Sub., etc.  383217 1972 Aug. 10 12:h0 FM 327 Lot 12 Rob-0-Link Add. to Lake Redstone Sub., etc.  383217 1972 Aug. 10 12:h0 FM 327 Lot 12 Rob-0-Link Add. to Lake Redstone Sub., etc.  383217 1972 Aug. 10 12:h0 FM 327 Lot 12 Rob-0-Link Add. to Lake Redstone Sub., etc.  383217 1972 Aug. 10 12:h0 FM 327 Lot 12 Rob-0-Link Add. to Lake Redstone Sub., etc.  383217 1972 Aug. 10 12:h0 FM 327 Lot 12 Rob-0-Link Add. to Lake Redstone Sub., etc.  383217 1972 Aug. 10 12:h0 FM 327 Lot 12 Rob-0-Link Add. to Lake Redstone Sub., etc.  383219 1972 Aug. 10 12:h0 FM 327 Lot 12 Rob-0-Link Add. to Lake Redstone Sub., etc.  383210 1972 Aug. 10 12:h0 FM 327 Lot 12 Rob-0-Link Add. to Lake Redstone Sub., etc.  383217 1972 Aug. 10 12:h0 FM 327 Lot 12 Rob-0-Link Add. to Lake Redstone Sub., etc.  383217 1972 Aug. 10 12:h0 FM 327 Lot 12 Rob-0-Link Add. to Lake Redstone Sub., etc.  383218 1972 Aug. 10 12:h0 FM 327 Lot 12 Rob-0-Li					, i	W.Deed	Aug.			l	248	
LAKE REDSTONE DEVELOPMENT CORP. LAKE REDSTONE DEVELOPMENT CORP. LAKE REDSTONE DEVELOPMENT CORP. LAKE REDSTONE DEVELOPMENT CORP. LAKE REDSTONE DEVELOPMENT CORP. LAKE REDSTONE DEVELOPMENT CORP. LAKE REDSTONE DEVELOPMENT CORP. LAKE REDSTONE DEVELOPMENT CORP. LAKE REDSTONE DEVELOPMENT CORP. LAKE REDSTONE DEVELOPMENT CORP. LAKE REDSTONE DEVELOPMENT CORP. LAKE REDSTONE DEVELOPMENT CORP. LAKE REDSTONE DEVELOPMENT CORP. LAKE REDSTONE DEVELOPMENT CORP. LAKE REDSTONE DEVELOPMENT CORP. LAKE REDSTONE DEVELOPMENT CORP. LAKE REDSTONE DEVELOPMENT CORP. LAKE REDSTONE DEVELOPMENT CORP. LAKE REDSTONE DEVELOPMENT CORP. LAKE REDSTONE DEVELOPMENT CORP. LAKE REDSTONE DEVELOPMENT CORP. LAKE REDSTONE DEVELOPMENT CORP. LAKE REDSTONE DEVELOPMENT CORP. LAKE REDSTONE DEVELOPMENT CORP. LAKE REDSTONE DEVELOPMENT CORP. LAKE REDSTONE DEVELOPMENT CORP. LAKE REDSTONE DEVELOPMENT CORP. LAKE REDSTONE DEVELOPMENT CORP. LAKE REDSTONE DEVELOPMENT CORP. LAKE REDSTONE DEVELOPMENT CORP. LAKE REDSTONE DEVELOPMENT CORP. LAKE REDSTONE DEVELOPMENT CORP. LAKE REDSTONE DEVELOPMENT CORP. LAKE REDSTONE DEVELOPMENT CORP. LAKE REDSTONE DEVELOPMENT CORP. LAKE REDSTONE DEVELOPMENT CORP. LAKE REDSTONE DEVELOPMENT CORP. LAKE REDSTONE DEVELOPMENT CORP. LAKE REDSTONE DEVELOPMENT CORP. LAKE REDSTONE DEVELOPMENT CORP. LAKE REDSTONE DEVELOPMENT CORP. LAKE REDSTONE DEVELOPMENT CORP. LAKE REDSTONE DEVELOPMENT CORP. LAKE REDSTONE DEVELOPMENT CORP. LAKE REDSTONE DEVELOPMENT CORP. LAKE REDSTONE DEVELOPMENT CORP. LAKE REDSTONE DEVELOPMENT CORP. LAKE REDSTONE DEVELOPMENT CORP. LAKE REDSTONE DEVELOPMENT CORP. LAKE REDSTONE DEVELOPMENT CORP. LAKE REDSTONE DEVELOPMENT CORP. LAKE REDSTONE DEVELOPMENT CORP. LAKE REDSTONE DEVELOPMENT CORP. LAKE REDSTONE DEVELOPMENT CORP. LAKE REDSTONE DEVELOPMENT CORP. LAKE REDSTONE DEVELOPMENT CORP. LAKE REDSTONE DEVELOPMENT CORP. LAKE REDSTONE DEVELOPMENT CORP. LAKE REDSTONE DEVELOPMENT CORP. LAKE REDSTONE DEVELOPMENT CORP. LAKE REDSTONE DEVELOPMENT CORP. LAKE REDSTONE DEVELOPMENT CORP. LAKE REDSTONE DEVELOPMENT CORP. LAKE REDSTONE DEVELOPMENT CORP							1972				. 370	Lot 3h Catbird Add LakeRedstone Sub. etc.
LAKE REDSTONE DEVELOPMENT CORP.  LAKE REDSTONE DEVELOPMENT CORP.  LAKE REDSTONE DEVELOPMENT CORP.  LAKE REDSTONE DEVELOPMENT CORP.  Collins Broadcasting Corporation W. Deed Aug. 10 12:40 PM 320 JONE 14 Development Corp.  LAKE REDSTONE DEVELOPMENT CORP.  Collins Broadcasting Corporation W. Deed Aug. 10 12:40 PM 322 Lot 16 Canary Add. to Lake Redstone Sub., etc. 383214 JONE 1972 JONE DEVELOPMENT CORP.  LAKE REDSTONE DEVELOPMENT CORP.  LAKE REDSTONE DEVELOPMENT CORP.  LAKE REDSTONE DEVELOPMENT CORP.  LAKE REDSTONE DEVELOPMENT CORP.  Richard M. Schmidt, w. Deed Aug. 10 12:40 PM 322 Lot 16 Canary Add. to Lake Redstone Sub., etc. 383214 JONE 320 Lot 57 Cardiral Add. to Lake Redstone Sub., etc. 383216 JONE 320 Lot 57 Cardiral Add. to Lake Redstone Sub., etc. 383216 JONE 320 Lot 57 Cardiral Add. to Lake Redstone Sub., etc. 383216 JONE 320 Lot 57 Cardiral Add. to Lake Redstone Sub., etc. 383217 JONE 320 Lot 12 Bob-O-Link Add. to Lake Redstone Sub., etc. 383216 JONE 320 Lot 57 Cardiral Add. to Lake Redstone Sub., etc. 383216 JONE 320 Lot 12 Bob-O-Link Add. to Lake Redstone Sub., etc. 383216 JONE 320 Lot 57 Cardiral Add. to Lake Redstone Sub., etc. 383216 JONE 320 Lot 370 Lot 12 Bob-O-Link Add. to Lake Redstone Sub., etc. 383216 JONE 320 Lot 57 Cardiral Add. to Lake Redstone Sub., etc. 383216 JONE 320 Lot 370 Lot 12 Bob-O-Link Add. to Lake Redstone Sub., etc. 383216 JONE 320 Lot 57 Cardiral Add. to Lake Redstone Sub., etc. 383216 JONE 320 Lot 370 Lot 12 Bob-O-Link Add. to Lake Redstone Sub., etc. 383216 JONE 320 Lot 370 Lot 12 Bob-O-Link Add. to Lake Redstone Sub., etc. 383216 JONE 320 Lot 370 Lot 12 Bob-O-Link Add. to Lake Redstone Sub., etc. 383216 JONE 320 Lot 370 Lot 12 Bob-O-Link Add. to Lake Redstone Sub., etc. 383216 JONE 320 Lot 370 Lot 370 Lot 370 Lot 370 Lot 370 Lot 370 Lot 370 Lot 370 Lot 370 Lot 370 Lot 370 Lot 370 Lot 370 Lot 370 Lot 370 Lot 370 Lot 370 Lot 370 Lot 370 Lot 370 Lot 370 Lot 370 Lot 370 Lot 370 Lot 370 Lot 370 Lot 370 Lot 370 Lot 370 Lot 370 Lot 370 Lot 370 Lot 370 Lot 370 Lot 370 Lot 370 Lot 37		"				W.Deed 383211	Aug. 1972		1	H	252 370	
LAKE REDSTONE DEVELOPMENT CORP.    Donald A. Camacho, etux   W. Deed   383213   1972   1972   370   10   12:\text{lo PM 322}   10   12:\text{lo PM 322}   10   12:\text{lo PM 322}   10   12:\text{lo PM 322}   10   12:\text{lo PM 322}   10   12:\text{lo PM 322}   10   12:\text{lo PM 322}   10   12:\text{lo PM 322}   10   12:\text{lo PM 322}   10   12:\text{lo PM 322}   10   12:\text{lo PM 322}   10   12:\text{lo PM 322}   10   12:\text{lo PM 322}   10   12:\text{lo PM 322}   10   12:\text{lo PM 322}   10   12:\text{lo PM 322}   10   12:\text{lo PM 322}   10   12:\text{lo PM 322}   10   12:\text{lo PM 322}   10   12:\text{lo PM 322}   10   12:\text{lo PM 322}   10   12:\text{lo PM 322}   10   12:\text{lo PM 322}   10   12:\text{lo PM 322}   10   12:\text{lo PM 322}   10   12:\text{lo PM 322}   10   12:\text{lo PM 322}   10   12:\text{lo PM 322}   10   12:\text{lo PM 322}   10   12:\text{lo PM 322}   10   12:\text{lo PM 322}   10   12:\text{lo PM 322}   10   12:\text{lo PM 322}   10   12:\text{lo PM 322}   10   12:\text{lo PM 322}   10   12:\text{lo PM 322}   10   12:\text{lo PM 322}   10   12:\text{lo PM 322}   10   12:\text{lo PM 322}   10   12:\text{lo PM 322}   10   12:\text{lo PM 322}   10   12:\text{lo PM 322}   10   12:\text{lo PM 322}   10   12:\text{lo PM 322}   10   12:\text{lo PM 322}   10   12:\text{lo PM 322}   10   12:\text{lo PM 322}   10   12:\text{lo PM 322}   10   12:\text{lo PM 322}   10   12:\text{lo PM 322}   10   12:\text{lo PM 322}   10   12:\text{lo PM 322}   10   12:\text{lo PM 322}   10   12:\text{lo PM 322}   10   12:\text{lo PM 322}   10   12:\text{lo PM 322}   10   12:\text{lo PM 322}   10   12:\text{lo PM 322}   10   12:\text{lo PM 322}   10   12:\text{lo PM 322}   10   12:\text{lo PM 322}   10   12:\text{lo PM 322}   10   12:\text{lo PM 322}   10   12:\text{lo PM 322}   10   12:\text{lo PM 322}   10   12:\text{lo PM 322}   10   12:\text{lo PM 322}   10   12:\text{lo PM 322}   10   12:\text{lo PM 322}   10   12:\text{lo PM 322}   10   12:\text{lo PM 322}   10   12:\text{lo PM 322}   10		LAKE REDSTONE DEVELOP	MENT CORP.	···	Richard M. Schmidt, etal	Affidavit	Aug. 1972				319 370	Lot 16 Canary Add. Lake Redstone Sub., etc.
LAKE REDSTONE DEVELOPMENT CORP.  LAKE REDSTONE DEVELOPMENT CORP.  LAKE REDSTONE DEVELOPMENT CORP.  LAKE REDSTONE DEVELOPMENT CORP.  LAKE REDSTONE DEVELOPMENT CORP.  LAKE REDSTONE DEVELOPMENT CORP.  LAKE REDSTONE DEVELOPMENT CORP.  LAKE REDSTONE DEVELOPMENT CORP.  LAKE REDSTONE DEVELOPMENT CORP.  LAKE REDSTONE DEVELOPMENT CORP.  LAKE REDSTONE DEVELOPMENT CORP.  LAKE REDSTONE DEVELOPMENT CORP.  LAKE REDSTONE DEVELOPMENT CORP.  LAKE REDSTONE DEVELOPMENT CORP.  LAKE REDSTONE DEVELOPMENT CORP.  LAKE REDSTONE DEVELOPMENT CORP.  LAKE REDSTONE DEVELOPMENT CORP.  LAKE REDSTONE DEVELOPMENT CORP.  LAKE REDSTONE DEVELOPMENT CORP.  LAKE REDSTONE DEVELOPMENT CORP.  LAKE REDSTONE DEVELOPMENT CORP.  LAKE REDSTONE DEVELOPMENT CORP.  LAKE REDSTONE DEVELOPMENT CORP.  LAKE REDSTONE DEVELOPMENT CORP.  LAKE REDSTONE DEVELOPMENT CORP.  LAKE REDSTONE DEVELOPMENT CORP.  LAKE REDSTONE DEVELOPMENT CORP.  LAKE REDSTONE DEVELOPMENT CORP.  LAKE REDSTONE DEVELOPMENT CORP.  LAKE REDSTONE DEVELOPMENT CORP.  LAKE REDSTONE DEVELOPMENT CORP.  LAKE REDSTONE DEVELOPMENT CORP.  LAKE REDSTONE DEVELOPMENT CORP.  LAKE REDSTONE DEVELOPMENT CORP.  LAKE REDSTONE DEVELOPMENT CORP.  LAKE REDSTONE DEVELOPMENT CORP.  LAKE REDSTONE DEVELOPMENT CORP.  LAKE REDSTONE DEVELOPMENT CORP.  LAKE REDSTONE DEVELOPMENT CORP.  LAKE REDSTONE DEVELOPMENT CORP.  LAKE REDSTONE DEVELOPMENT CORP.  LAKE REDSTONE DEVELOPMENT CORP.  LAKE REDSTONE DEVELOPMENT CORP.  LAKE REDSTONE DEVELOPMENT CORP.  LAKE REDSTONE DEVELOPMENT CORP.  LAKE REDSTONE DEVELOPMENT CORP.  LAKE REDSTONE DEVELOPMENT CORP.  LAKE REDSTONE DEVELOPMENT CORP.  LAKE REDSTONE DEVELOPMENT CORP.  LAKE REDSTONE DEVELOPMENT CORP.  LAKE REDSTONE DEVELOPMENT CORP.  LAKE REDSTONE DEVELOPMENT CORP.  LAKE REDSTONE DEVELOPMENT CORP.  LAKE REDSTONE DEVELOPMENT CORP.  LAKE REDSTONE DEVELOPMENT CORP.  LAKE REDSTONE DEVELOPMENT CORP.  LAKE REDSTONE DEVELOPMENT CORP.  LAKE REDSTONE DEVELOPMENT CORP.  LAKE REDSTONE DEVELOPMENT CORP.  LAKE REDSTONE DEVELOPMENT CORP.  LAKE REDSTONE DEVELOPMENT CORP.  LAKE REDSTONE DEVELOPMENT CORP.	and the two tables and the same of the same of the same of the same of the same of the same of the same of the same of the same of the same of the same of the same of the same of the same of the same of the same of the same of the same of the same of the same of the same of the same of the same of the same of the same of the same of the same of the same of the same of the same of the same of the same of the same of the same of the same of the same of the same of the same of the same of the same of the same of the same of the same of the same of the same of the same of the same of the same of the same of the same of the same of the same of the same of the same of the same of the same of the same of the same of the same of the same of the same of the same of the same of the same of the same of the same of the same of the same of the same of the same of the same of the same of the same of the same of the same of the same of the same of the same of the same of the same of the same of the same of the same of the same of the same of the same of the same of the same of the same of the same of the same of the same of the same of the same of the same of the same of the same of the same of the same of the same of the same of the same of the same of the same of the same of the same of the same of the same of the same of the same of the same of the same of the same of the same of the same of the same of the same of the same of the same of the same of the same of the same of the same of the same of the same of the same of the same of the same of the same of the same of the same of the same of the same of the same of the same of the same of the same of the same of the same of the same of the same of the same of the same of the same of the same of the same of the same of the same of the same of the same of the same of the same of the same of the same of the same of the same of the same of the same of the same of the same of the same of the same of the same of the same of the same of the same of the same of the same of the sam			· · · · · · · · · · · · · · · · · · ·		W. Deed 383213	Aug. 1972	!	!		370	
LAKE REDSTONE DEVELOPMENT CORP.  LAKE REDSTONE DEVELOPMENT CORP.  LAKE REDSTONE DEVELOPMENT CORP.  LAKE REDSTONE DEVELOPMENT CORP.  LAKE REDSTONE DEVELOPMENT CORP.  LAKE REDSTONE DEVELOPMENT CORP.  LAKE REDSTONE DEVELOPMENT CORP.  Richard M. Schmidt,  W. Deed Aug. 10 12:40 PM 327  LAKE REDSTONE DEVELOPMENT CORP.  Richard M. Schmidt,  W. Deed Aug. 10 12:40 PM 327  LAKE REDSTONE DEVELOPMENT CORP.  Richard M. Schmidt,  W. Deed Aug. 10 12:40 PM 327  LAKE REDSTONE DEVELOPMENT CORP.  Richard M. Schmidt,  W. Deed Aug. 10 12:40 PM 327  LAKE REDSTONE DEVELOPMENT CORP.  LAKE REDSTONE DEVELOPMENT CORP.  LAKE REDSTONE DEVELOPMENT CORP.  Richard M. Schmidt,  W. Deed Aug. 10 12:40 PM 330  LAKE REDSTONE DEVELOPMENT CORP.  LAKE REDSTONE DEVELOPMENT CORP.  Richard M. Schmidt,  W. Deed Aug. 10 12:40 PM 330  LAKE REDSTONE DEVELOPMENT CORP.  LAKE REDSTONE DEVELOPMENT CORP.  LAKE REDSTONE DEVELOPMENT CORP.  LAKE REDSTONE DEVELOPMENT CORP.  LAKE REDSTONE DEVELOPMENT CORP.  LAKE REDSTONE DEVELOPMENT CORP.  LAKE REDSTONE DEVELOPMENT CORP.  LAKE REDSTONE DEVELOPMENT CORP.  LAKE REDSTONE DEVELOPMENT CORP.  LAKE REDSTONE DEVELOPMENT CORP.  LAKE REDSTONE DEVELOPMENT CORP.  LAKE REDSTONE DEVELOPMENT CORP.  LAKE REDSTONE DEVELOPMENT CORP.  LAKE REDSTONE DEVELOPMENT CORP.  LAKE REDSTONE DEVELOPMENT CORP.  LAKE REDSTONE DEVELOPMENT CORP.  LAKE REDSTONE DEVELOPMENT CORP.  LAKE REDSTONE DEVELOPMENT CORP.  LAKE REDSTONE DEVELOPMENT CORP.  LAKE REDSTONE DEVELOPMENT CORP.  LAKE REDSTONE DEVELOPMENT CORP.  LAKE REDSTONE DEVELOPMENT CORP.  LAKE REDSTONE DEVELOPMENT CORP.  LAKE REDSTONE DEVELOPMENT CORP.  LAKE REDSTONE DEVELOPMENT CORP.  LAKE REDSTONE DEVELOPMENT CORP.  LAKE REDSTONE DEVELOPMENT CORP.  LAKE REDSTONE DEVELOPMENT CORP.  LAKE REDSTONE DEVELOPMENT CORP.  LAKE REDSTONE DEVELOPMENT CORP.  LAKE REDSTONE DEVELOPMENT CORP.  LAKE REDSTONE DEVELOPMENT CORP.  LAKE REDSTONE DEVELOPMENT CORP.  LAKE REDSTONE DEVELOPMENT CORP.  LAKE REDSTONE DEVELOPMENT CORP.  LAKE REDSTONE DEVELOPMENT CORP.  LAKE REDSTONE DEVELOPMENT CORP.  LAKE REDSTONE DEVELOPMEN		· · · · · · · · · · · · · · · · · · ·			· .	tion W. Deed 383214	Aug. 1972		1 1		370	
LAKE REDSTONE DEVELOPMENT CORP.  LAKE REDSTONE DEVELOPMENT CORP.  LAKE REDSTONE DEVELOPMENT CORP.  LAKE REDSTONE DEVELOPMENT CORP.  Richard M. Schmidt,  W. Deed 383217 1972  LAKE REDSTONE DEVELOPMENT CORP.  Richard M. Schmidt,  W. Deed 383218 1972  LAKE REDSTONE DEVELOPMENT CORP.  LAKE REDSTONE DEVELOPMENT CORP.  LAKE REDSTONE DEVELOPMENT CORP.  LAKE REDSTONE DEVELOPMENT CORP.  LAKE REDSTONE DEVELOPMENT CORP.  LAKE REDSTONE DEVELOPMENT CORP.  LAKE REDSTONE DEVELOPMENT CORP.  LAKE REDSTONE DEVELOPMENT CORP.  LAKE REDSTONE DEVELOPMENT CORP.  LAKE REDSTONE DEVELOPMENT CORP.  LAKE REDSTONE DEVELOPMENT CORP.  LAKE REDSTONE DEVELOPMENT CORP.  LAKE REDSTONE DEVELOPMENT CORP.  LAKE REDSTONE DEVELOPMENT CORP.  LAKE REDSTONE DEVELOPMENT CORP.  LAKE REDSTONE DEVELOPMENT CORP.  LAKE REDSTONE DEVELOPMENT CORP.  LAKE REDSTONE DEVELOPMENT CORP.  LAKE REDSTONE DEVELOPMENT CORP.  LAKE REDSTONE DEVELOPMENT CORP.  LAKE REDSTONE DEVELOPMENT CORP.  LAKE REDSTONE DEVELOPMENT CORP.  LAKE REDSTONE DEVELOPMENT CORP.  LAKE REDSTONE DEVELOPMENT CORP.  LAKE REDSTONE DEVELOPMENT CORP.  LAKE REDSTONE DEVELOPMENT CORP.  LAKE REDSTONE DEVELOPMENT CORP.  LAKE REDSTONE DEVELOPMENT CORP.  LAKE REDSTONE DEVELOPMENT CORP.  LAKE REDSTONE DEVELOPMENT CORP.  LAKE REDSTONE DEVELOPMENT CORP.  LAKE REDSTONE DEVELOPMENT CORP.  LAKE REDSTONE DEVELOPMENT CORP.  LAKE REDSTONE DEVELOPMENT CORP.  LAKE REDSTONE DEVELOPMENT CORP.  LAKE REDSTONE DEVELOPMENT CORP.  LAKE REDSTONE DEVELOPMENT CORP.  LAKE REDSTONE DEVELOPMENT CORP.  LAKE REDSTONE DEVELOPMENT CORP.  LAKE REDSTONE DEVELOPMENT CORP.  LAKE REDSTONE DEVELOPMENT CORP.  LAKE REDSTONE DEVELOPMENT CORP.  LAKE REDSTONE DEVELOPMENT CORP.  LAKE REDSTONE DEVELOPMENT CORP.  LAKE REDSTONE DEVELOPMENT CORP.  LAKE REDSTONE DEVELOPMENT CORP.  LAKE REDSTONE DEVELOPMENT CORP.  LAKE REDSTONE DEVELOPMENT CORP.  LAKE REDSTONE DEVELOPMENT CORP.  LAKE REDSTONE DEVELOPMENT CORP.  LAKE REDSTONE DEVELOPMENT CORP.  LAKE REDSTONE DEVELOPMENT CORP.  LAKE REDSTONE DEVELOPMENT CORP.  LAKE REDSTONE DEVELOPMENT CORP.  LAKE REDSTONE D		LAKE REDSTONE DEVELO	PMENT CORP.		Suzanne J. Gould	W. Deed	Aug.				370	
LAKE REDSTONE DEVELOPMENT CORP.  Kenneth H. Hoover, etux W. Jeed 383217 1972  LAKE REDSTONE DEVELOPMENT CORP.  Richard M. Schmidt, W. Deed Aug. 10 12:40 PM 327 Lot 42 Cardinal Addition to Lake Redstone Sub., etc.  383218 1972  LAKE REDSTONE DEVELOPMENT CORP.  LAKE REDSTONE DEVELOPMENT CORP.  Eugene G. Henke, etal 383219 1972  LAKE REDSTONE DEVELOPMENT CORP.  Ceorge D. Heinz, etux J. Deed Aug. 10 12:40 PM 331 Lot 21, Jay Add. to Lake Redstone Sub.  383219 1972  LAKE REDSTONE DEVELOPMENT CORP.  LAKE REDSTONE DEVELOPMENT CORP.  LAKE REDSTONE DEVELOPMENT CORP.  LAKE REDSTONE DEVELOPMENT CORP.  LAKE REDSTONE DEVELOPMENT CORP.  LAKE REDSTONE DEVELOPMENT CORP.  LAKE REDSTONE DEVEL PMENT CORP.  LAKE REDSTONE DEVEL PMENT CORP.  LAKE REDSTONE DEVEL PMENT CORP.  LAKE REDSTONE DEVEL OPMENT CORP.  LAKE REDSTONE DEVEL OPMENT CORP.  LAKE REDSTONE DEVEL OPMENT CORP.  LAKE REDSTONE DEVEL OPMENT CORP.  LAKE REDSTONE DEVEL OPMENT CORP.  LAKE REDSTONE DEVEL OPMENT CORP.  LAKE REDSTONE DEVEL OPMENT CORP.  LAKE REDSTONE DEVEL OPMENT CORP.  LAKE REDSTONE DEVEL OPMENT CORP.  LAKE REDSTONE DEVEL OPMENT CORP.  LAKE REDSTONE DEVEL OPMENT CORP.  LAKE REDSTONE DEVEL OPMENT CORP.  LAKE REDSTONE DEVEL OPMENT CORP.  LAKE REDSTONE DEVEL OPMENT CORP.  LAKE REDSTONE DEVEL OPMENT CORP.  LAKE REDSTONE DEVEL OPMENT CORP.  LAKE REDSTONE DEVEL OPMENT CORP.  LAKE REDSTONE DEVEL OPMENT CORP.  LAKE REDSTONE DEVEL OPMENT CORP.  LAKE REDSTONE DEVEL OPMENT CORP.  LAKE REDSTONE DEVEL OPMENT CORP.  LAKE REDSTONE DEVEL OPMENT CORP.  LAKE REDSTONE DEVEL OPMENT CORP.  LAKE REDSTONE DEVEL OPMENT CORP.  LAKE REDSTONE DEVEL OPMENT CORP.  LAKE REDSTONE DEVEL OPMENT CORP.  LAKE REDSTONE DEVEL OPMENT CORP.  LAKE REDSTONE DEVEL OPMENT CORP.  LAKE REDSTONE DEVEL OPMENT CORP.  LAKE REDSTONE DEVEL OPMENT CORP.  LAKE REDSTONE DEVEL OPMENT CORP.  LAKE REDSTONE DEVEL OPMENT CORP.  LAKE REDSTONE DEVEL OPMENT CORP.  LAKE REDSTONE DEVEL OPMENT CORP.  LAKE REDSTONE DEVEL PMENT CORP.  LAKE REDSTONE DEVEL PMENT CORP.  LAKE REDSTONE DEVEL PMENT CORP.  LAKE REDSTONE DEVEL PMENT COR		•	· · ·	San 1	James F. Grimm, etux	W. Deed	Aug.	<b>1</b> 0	i i		325 370	
LAKE REDSTONE DEVELOPMENT CORP.  Richard M. Schmidt,  383218 1972  LAKE REDSTONE DEVELOPMENT CORP.  LAKE REDSTONE DEVELOPMENT CORP.  Ceorge D. Heinz, etux  383219 1972  LAKE REDSTONE DEVELOPMENT CORP.  LAKE REDSTONE DEVELOPMENT CORP.  LAKE REDSTONE DEVELOPMENT CORP.  LAKE REDSTONE DEVELOPMENT CORP.  LAKE REDSTONE DEVELOPMENT CORP.  LAKE REDSTONE DEVELOPMENT CORP.  LAKE REDSTONE DEVELOPMENT CORP.  LAKE REDSTONE DEVELOPMENT CORP.  LAKE REDSTONE DEVELOPMENT CORP.  LAKE REDSTONE DEVELOPMENT CORP.  LAKE REDSTONE DEVELOPMENT CORP.  LAKE REDSTONE DEVELOPMENT CORP.  LAKE REDSTONE DEVELOPMENT CORP.  LAKE REDSTONE DEVELOPMENT CORP.  LAKE REDSTONE DEVELOPMENT CORP.  LAKE REDSTONE DEVELOPMENT CORP.  LAKE REDSTONE DEVEL OPMENT CORP.  LAKE REDSTONE DEVEL OPMENT CORP.  LAKE REDSTONE DEVEL OPMENT CORP.  LAKE REDSTONE DEVEL OPMENT CORP.  LAKE REDSTONE DEVEL OPMENT CORP.  LAKE REDSTONE DEVEL OPMENT CORP.  LAKE REDSTONE DEVEL OPMENT CORP.  LAKE REDSTONE DEVEL OPMENT CORP.  LAKE REDSTONE DEVEL OPMENT CORP.  LAKE REDSTONE DEVEL OPMENT CORP.  LAKE REDSTONE DEVEL OPMENT CORP.  LAKE REDSTONE DEVEL OPMENT CORP.  LAKE REDSTONE DEVEL OPMENT CORP.  LAKE REDSTONE DEVEL OPMENT CORP.  LAKE REDSTONE DEVEL OPMENT CORP.  LAKE REDSTONE DEVEL OPMENT CORP.  LAKE REDSTONE DEVEL OPMENT CORP.  LAKE REDSTONE DEVEL OPMENT CORP.  LAKE REDSTONE DEVEL OPMENT CORP.  LAKE REDSTONE DEVEL OPMENT CORP.  LAKE REDSTONE DEVEL OPMENT CORP.  LAKE REDSTONE DEVEL OPMENT CORP.  LAKE REDSTONE DEVEL OPMENT CORP.  LAKE REDSTONE DEVEL OPMENT CORP.  LAKE REDSTONE DEVEL OPMENT CORP.  LAKE REDSTONE DEVEL OPMENT CORP.  LAKE REDSTONE DEVEL OPMENT CORP.  LAKE REDSTONE DEVEL OPMENT CORP.  LAKE REDSTONE DEVEL PRESTONE DEVEL PRESTONE DEVEL DEVEL PRESTONE DEVEL PRESTONE DEVEL PRESTONE DEVEL PRESTONE DEVEL PRESTONE DEVEL PRESTONE DEVEL PRESTONE DEVEL PRESTONE DEVEL PRESTONE DEVEL PRESTONE DEVEL PRESTONE DEVEL PRESTONE DEVEL PRESTONE DEVEL PRESTONE DEVEL PRESTONE DEVEL PRESTONE DEVEL PRESTONE DEVEL PRESTONE DEVEL PRESTONE DEVEL PRESTONE DEVEL PRESTONE DEVEL PRESTONE DEVEL PRESTONE DE		LAKE REDSTONE DEVELO	PMENT CORP.	-	Kenneth H. Hoover, etux	W. Deed	Aug. 1972				327 370_	
LAKE REDSTONE DEVELOPMENT CORP.  LAKE REDSTONE DEVELOPMENT CORP.  LAKE REDSTONE DEVELOPMENT CORP.  LAKE REDSTONE DEVELopment CORP.  LAKE REDSTONE DEVELopment CORP.  LAKE REDSTONE DEVELopment CORP.  LAKE REDSTONE DEVELopment CORP.  LAKE REDSTONE DEVELopment CORP.  LAKE REDSTONE DEVELopment CORP.  LAKE REDSTONE DEVELopment CORP.  LAKE REDSTONE DEVELopment CORP.  LAKE REDSTONE DEVELopment CORP.  LAKE REDSTONE DEVELopment CORP.  LAKE REDSTONE DEVELopment CORP.  LAKE REDSTONE DEVELopment CORP.  LAKE REDSTONE DEVELopment CORP.  LAKE REDSTONE DEVELopment CORP.  LAKE REDSTONE DEVELopment CORP.  LAKE REDSTONE DEVELopment CORP.  LAKE REDSTONE DEVELopment CORP.  LAKE REDSTONE DEVELopment CORP.  LAKE REDSTONE DEVELopment CORP.  LAKE REDSTONE DEVELopment CORP.  LAKE REDSTONE DEVELopment CORP.  LAKE REDSTONE DEVELopment CORP.  LAKE REDSTONE DEVELopment CORP.  LAKE REDSTONE DEVELopment CORP.  LAKE REDSTONE DEVELopment CORP.  LAKE REDSTONE DEVELopment CORP.  LAKE REDSTONE DEVELopment CORP.  LAKE REDSTONE DEVELopment CORP.  LAKE REDSTONE DEVELopment CORP.  LAKE REDSTONE DEVELopment CORP.  LAKE REDSTONE DEVELopment CORP.  LAKE REDSTONE DEVELopment CORP.  LAKE REDSTONE DEVELopment CORP.  LAKE REDSTONE DEVELopment CORP.  LAKE REDSTONE DEVELopment CORP.  LAKE REDSTONE DEVELopment CORP.  LAKE REDSTONE DEVELopment CORP.  LAKE REDSTONE DEVELopment CORP.  LAKE REDSTONE DEVELopment CORP.  LAKE REDSTONE DEVELopment CORP.  LAKE REDSTONE DEVELopment CORP.  LAKE REDSTONE DEVELopment CORP.  LAKE REDSTONE DEVELopment CORP.  LAKE REDSTONE DEVELopment CORP.  LAKE REDSTONE DEVELopment CORP.  LAKE REDSTONE DEVELopment CORP.  LAKE REDSTONE DEVELopment CORP.  LAKE REDSTONE DEVELopment CORP.  LAKE REDSTONE DEVELopment CORP.  LAKE REDSTONE DEVELopment CORP.  LAKE REDSTONE DEVELopment CORP.  LAKE REDSTONE DEVELopment CORP.  LAKE REDSTONE DEVELopment CORP.  LAKE REDSTONE DEVELopment CORP.  LAKE REDSTONE DEVELopment CORP.  LAKE REDSTONE DEVELopment CORP.  LAKE REDSTONE DEVELopment CORP.  LAKE REDSTONE DEVELopment CORP.  LAKE REDSTONE DEVELopment CORP.		LAKE REDSTONE DEVELO	PMENT_CORP		Richard M. Schmidt,	W. Deed	Aug. 1972				329.	Lot 7 Heron Add. Lot 1, Jay Add. Lots 15, 26, 28,
LAKE REDSTONE DEVELOPMENT CORP.  LAKE REDSTONE DEVELOPMENT CORP.  LAKE REDSTONE DEVELOPMENT CORP.  LAKE REDSTONE DEVELOPMENT CORP.  LAKE REDSTONE DEVELOPMENT CORP.  LAKE REDSTONE DEVELOPMENT CORP.  LAKE REDSTONE DEVELOPMENT CORP.  LAKE REDSTONE DEVELOPMENT CORP.  LAKE REDSTONE DEVELOPMENT CORP.  LAKE REDSTONE DEVELOPMENT CORP.  LAKE REDSTONE DEVELOPMENT CORP.  LAKE REDSTONE DEVELOPMENT CORP.  LAKE REDSTONE DEVELOPMENT CORP.  LAKE REDSTONE DEVELOPMENT CORP.  LAKE REDSTONE DEVELOPMENT CORP.  LAKE REDSTONE DEVELOPMENT CORP.  LAKE REDSTONE DEVELOPMENT CORP.  LAKE REDSTONE DEVELOPMENT CORP.  LAKE REDSTONE DEVELOPMENT CORP.  LAKE REDSTONE DEVELOPMENT CORP.  LAKE REDSTONE DEVELOPMENT CORP.  LAKE REDSTONE DEVELOPMENT CORP.  LAKE REDSTONE DEVELOPMENT CORP.  LAKE REDSTONE DEVELOPMENT CORP.  LAKE REDSTONE DEVELOPMENT CORP.  LAKE REDSTONE DEVELOPMENT CORP.  LAKE REDSTONE DEVELOPMENT CORP.  LAKE REDSTONE DEVELOPMENT CORP.  LAKE REDSTONE DEVELOPMENT CORP.  LAKE REDSTONE DEVELOPMENT CORP.  LAKE REDSTONE DEVELOPMENT CORP.  LAKE REDSTONE DEVELOPMENT CORP.  LAKE REDSTONE DEVELOPMENT CORP.  LAKE REDSTONE DEVELOPMENT CORP.  LAKE REDSTONE DEVELOPMENT CORP.  LAKE REDSTONE DEVELOPMENT CORP.  LAKE REDSTONE DEVELOPMENT CORP.  LAKE REDSTONE DEVELOPMENT CORP.  LAKE REDSTONE DEVELOPMENT CORP.  LAKE REDSTONE DEVELOPMENT CORP.  LAKE REDSTONE DEVELOPMENT CORP.  LAKE REDSTONE DEVELOPMENT CORP.  LAKE REDSTONE DEVELOPMENT CORP.  LAKE REDSTONE DEVELOPMENT CORP.  LAKE REDSTONE DEVELOPMENT CORP.  LAKE REDSTONE DEVELOPMENT CORP.  LAKE REDSTONE DEVELOPMENT CORP.  LAKE REDSTONE DEVELOPMENT CORP.  LAKE REDSTONE DEVELOPMENT CORP.  LAKE REDSTONE DEVELOPMENT CORP.  LAKE REDSTONE DEVELOPMENT CORP.  LAKE REDSTONE DEVELOPMENT CORP.  LAKE REDSTONE DEVELOPMENT CORP.  LAKE REDSTONE DEVELOPMENT CORP.  LAKE REDSTONE DEVELOPMENT CORP.  LAKE REDSTONE DEVELOPMENT CORP.  LAKE REDSTONE DEVELOPMENT CORP.  LAKE REDSTONE DEVELOPMENT CORP.  LAKE REDSTONE DEVELOPMENT CORP.  LAKE REDSTONE DEVELOPMENT CORP.  LAKE REDSTONE DEVELOPMENT CORP.  LAKE REDSTONE DEVELOPMENT CORP.		LAKE REDSTONE DEVELO	PMENT CORP.		Eugene G. Henke, etal.	Affidavit	Aug.	10	12:40	PM	370	21 all Jay Add. to Lake Redstone Sub.
LAKE REDSTONE DEVEL PMENT CORP.  Eugene G. Henke, etux  W. Deed Aug. 10 12:40 PM 332 Lot 7 Heron Add. to Lake Redstone Sub., etc.  383221 1972  LAKE REDSTONE DEVEL OPMENT CORP.  LYNN M. Kloster, etux  W. Deed Aug. 10 12:40 PM 332 Lot 7 Heron Add. to Lake Redstone Sub., etc.		LAKE REDSTONE DEVELO	PMENT CORP.	,	George D. Heinz, etux	W. Deed	Aug. 1972				33 <u>1</u> 370_	
LAKE REDSTONE DEVEL OPMENT CORP. Lynn M. Kloster, etux W. Deed Aug. 10 12:40 PM 334 Lot 1 Jay Add. to Lake Redstone Sub., etc.		_LAKE_REDSTONE_DEVEL	PMENT_CORP.	**************************************	_Eugene_G. Henke,_etux	W. Deed383221	Aug. 1972	_10_	1		370	
		LAKE REDSTONE DEVEL			Lynn M. Kloster, etux	W. Deed	Aug.	10	12 <b>:</b> 40	P	_334	Lot_1_Jay_Addto_Lake_Redstone_Sub., etc

(160-BB)

	FAULTLESS-RECORD-INDEX										H. C. NILLER CO. MILWAUKER - Y-80757
		RANTOR GIVEN NAMES A TO K	GIVEN NAMES L TO Z	GRANTEE	1. NO. OF INSTRUMENT 2. KIND OF INSTRUMENT			ECEPTIO HOUR	N PART OF DAY	1. BOOK 2. PAGE	DESCRIPTION OF LANDS
	LAKE REDSTONE DEVELOR			Noyes C. Rockefeller	383222_ W. Deed	Aug.	10	12:ե՜	o Pi		Lot 26 Jay Add. to Lake Redstone Sub., etc.
	LAKE REDSTONE DEVELOR	MENT CORP.		Ralph <sup>D</sup> . Villa, etux				12:40	PM		Lot 28 Jay Add. to Lake Redstone Sub., etc.
	LAKE REDSTONE DEVELOR	MENT CORP.		Glenn H. Wright, etux	3832214 W. Deed			12 <b>;</b> 40	PM	370 340	Lot 15 Jay Addition to Lake Redstone Sub., etc.
	LAKE REDSTONE DEVELOR	MENT CORP.		Raymond Parchem, etal	383284 Affidavit		15	9:15	AM	375	Lot 10 Jay Add. Lot 21 Swallow Add. Lot 6 & 5 Pheasant Add. Lot 21 Lake Redstone Orig. Sub.all Lake Redstone Sub.,etc.
	LAKE REDSTONE DEVELOR	MENT CORP.		Holger J. Alberts, etux			15	9:15	AM		Lot 6 Pheasant Add. to Lake Redstone Sub., etc.
	LAKE REDSTONE DEVELOR	MENT CORP.		Holger J. Alberts, etux		1972 Aug.	15	9:15	AM		Lot 5 Pheasant Add. to Lake Redstone Sub., etc.
	LAKE REDSTONE DEVELO	PMENT CORP.		Lillian M. Eklund, etal	W. Deed	1972 Aug.	.15	9:1	5 AN	370 380	Lot 7 Loon Add. to Lake Redstone Sub., etc.
	LAKE REDSTONE DEVELOR	MENT CORP.		Stig H. Gudmundson, etux		1972 Aug.	15	9:15	AM	370_ 382	Lot 32 Mourning Dove Add. to Lake Redstone Sub., etc.
	LAKE REDSTONE DEVELOR	MENT_CORP.	,	Jay S. Morris, etux	383289 WDeed	1972 Aug.	15	9:15	AM	370 384	Lot 21 Swallow Add. to Lake Redstone Sub., etc.
	LAKE REDSTONE DEVELOR			Raymond Parchem, etux	383290 W. Deed	197 Aug	15	9:15	AM	370_ 385	Lot 10 Jay Add. to Lake Redstone Sub.
	LAKE REDSTONE DEVELOR	PMENT CORP.		Patrick H. Shea, etux	383291_ W. Deed	1972 Aug.	15.	9:15	AM	370 386	Lot 21 Lake Redstone (Original) Sub., etc.
	LAKE REDSTONE DEVELOR			Wendell L. Lepic, etal	383320 Affidavit	1972 Aug.		9:05		370	lots 3,4 & 15 Bob-O-Link Add; Lot 12 Quail Add; Lots20 23,& 33 Robin Add; Lot 25 Wren Add Lake Redstone Sub.
	LAKE REDSTONE DEVELOR			Mark L. Christianson, etux	383321	1972		9:05		370	Lot 23 Robin Add Lake Redstone Sub. etc.
	LAKE REDSTONE DEVELOR	22.20		Florian J. Foote, etux	383322	1972	.	9:05		_370	Lot 12 Quail Add Lake Redstone Sub. etc.
	LAKE REDSTONE DEVELOR			Kenneth G. Hanke, etux	383323	1972		9:05		370	
	LAKE REDSTONE DEVELOR			Wendell L. Lepic, etux	383324 W. Deed	1972		9:05		370	Lot 3 Bob-O-Link Add Lake Redstone Sub. etc.
	LAKE REDSTONE DEVELOR				383325	1972		-		_370	
	LAKE REDSTONE DEVELOR	Aprile in install	•	Donald M. O'Rourke, etux=	W.Deed	1972		9:05		. 370	Lot 33 Robin Add. Lake Redstone Sub. etc.
•	LAKE REDSTONE DEVELOR	, , , , , , , , , , , , , , , , , , , ,	,	Clarence J. Pletzke, etux	W.Deed 383327	Aug. 1972	.			_370	Lot 25 Wren Add Lake Redstone Sub. etc.
	LAKE REDSTONE DEVELOR			Gregory H. Silliman, etux	383328	1972				_370_	Lot 4 Bob-O-Link Add Lake Redstone Sub. etc.
				Kenneth D. Tendick, etux	W.Deed 383329	Aug. 1972	-	9:05		- 370-	
	LAKE REDSTONE DEVELOR		,	John M. Vavrik, etal	Affidavit 383330	1972	-	9:05		370	Lot 37 Catbird Add. Lake Redstone Sub.
	LAKE REDSTONE DEVELOR			Jean P. Vavrik, etal	W.Deed	Aug. 1972		9:05		-370	Lot 37 Catbird Add Lake Redstone Sub. etc. Lot 72, Catbird Add., Lot 24, Chickadee Add., Lots 33&34, Falcon Add., Sub.
	LAKE REDSTONE DEVELO			Robert W.Anderson, etal	Affidavit .383378_	1972		10:35	l I	370	Lots 8&18, Heron Add., Lots 2&45, Mourning Dove Add., etc.all Lake Redstone/
	LAKE REDSTONE DEVELO			Robert W. Anderson, etux	W.Deed 383379 W.Deed	1972			]	370.	Lot 72 Catbird Add. Lake Redstone Sub., etc.
	LAKE REDSTONE DEVELO			Jack Divenere, etux	383380	1972				.370	Lot 24 Chickadee Add. Lake Redstone Sub., etc.
	LAKE REDSTONE DEVELO			Jack T. Janz, etux	W.Deed 383381_	1972				370	Lot 2 Mourning Dove Add. Lake Redstone Sub., etc.
ŕ	LAKE REDSTONE DEVELO			Clarence J. Jensen, etux	W.Deed 383382	1972	- 1	10:35		370-	Lot 8 Heron Add. Lake Redstone Sub., etc.
	LAKE REDSTONE DEVELO		, ,	Eugene F. Julius, etux	W.Deed 383383	1972	ŀ	10:35	1	370 -	Lot 12 Warbler Add. Lake Redstone Sub., etc.
) i	LAKE REDSTONE DEVELO			Alex C. Johnson, etux	W.Deed 383384			10:35 10:35			Lot 17 Pheasant Add. Lake Redstone Sub., etc.
	LAKE REDSTONE DEVELO			James D. Kilgore, etux	W.Deed 383385	H I	- 1		1 1	200	Lot 18 Heron Add. Lake Redstone Sub., etc.
	LAKE REDSTONE DEVELO			Fritz G. Kreiss, etux	W.Deed383386	Aúg.	<b>⊥</b> 7	10:35	AM	470	Lot 34 Falcon Add. Lake Redstone Sub., etc.
	LAKE REDSTONE DEVELO	MENT CORP.		Richard A. Larkin, etux	W.Deed 383387	*1 - 1		10:35	AM		Lot 20 Swallow Add. Lake Redstone Sub., etc.
	LAKE REDSTONE DEVELO	PMENT CORP.		LaVerne H. Solace, etux	W.Deed 383388			10:35	MA	473 370	Lot 33 Falcon Add. Lake Redstone Sub., etc.
	LAKE REDSTONE. DEVELO			Joseph P. Wergin, etux	W.Deed. 383566			10:35	AM	475	Lot 45 Mourning Dove Add. Lake Redstone Sub., etc. Lot 8 Martin Add; Lot 16 Mockingbird Add; Lot 21 Robin Add,
	LAKE REDSTONE DEVELOR			Roy W. Palmer, etal	Affidavit			11:25	AM	55 <b>7</b>	Lot 71 Goldfinch Add; Lot 4 Warbler Add; Lot 44 Bluebird Add Lake Redstone
	LAKE REDSTONE DEVELOR	MENT CORP.		Frances M. Krask	W.Deed	Aug. 1972	25	11:25	АМ	<b>2</b> 10	Lot 8 Martin Add Lake Redstone Sub. etc.
	LAKE REDSTONE DEVELOP	MENT CORP.		Richard A. Pavia, etux	W.Deed 383569	Aug. 1972	25	11:25	АМ		Lot 4 Warbler Add Lake Redstone Sub.
	LAKE REDSTONE DEVELOP	MENT CORP.		Rudolph Sala, etux	W.Deed 383570	Aug. 1972	25	11:25	AM	561 370	Lot 44 Bluebird Add Lake Redstone Sub. etc.
	LAKE REDSTONE DEVELOP	MENT CORP.		Roman R. Sarwas, etux	W.Deed 383571	Aug. 1972	25	11:25	AM		Lot 16 Mockingbird Add Lake Redstone Sub.
	LAKE REDSTONE DEVELOP	MENT CORP.		Dante J. Unti, etux	W.Deed 383572	Aug. 1972	25	11:25	AM		Lot 71 Goldfinch Add Lake "edstone Sub. etc.
	LAKE REDSTONE DEVELOP	MENT CORP.		Dante J.Unti, etux	W.Deed 383617	Aug. 1972	25	11:25	AM		Lot 21 Robin Add Lake Redstone Sub. etc. Lot #18 Catbird Add; Lot #17 Heron Add; Lot #2 Lake
	LAKE, REDSTONE DEVELOP	MENT CORP.		Earl W. Tate, etal	Affidavit 383618_	Aug.	28	11:10	. AM	.587	Redstone(orig); Lot #2 & Lot 13 Warbler Add etc.all Lake Redstone Sub.  Lot_13 Warbler Add to Lake Redstone Sub., etc.
٠.	LAKE REDSTONE DEVELOP	MENT CORP.	, <b>.</b>	Raymond Glub, etux	W.Deed	Aug.	28	11:10	AM	588	
	LAKE REDSTONE DEVELOP	MENT CORP.		Lowell R. Grass, etux	383619 W.Deed	Aug.					Let 31 Robin Add Lake Redstone Sub. etc.
	LAKE REDSTONE DEVELOP	MENT CORP.		Peter Gunseor, etux	383620 W.Deed	1972 Aug.	28	11:10	AM		Lot 17 Heron Add Lake Redstone Sub. etc.
	LAKE REDSTONE DEVELOP	MENT CORP.		Conrad J. Hillesheim, etux	383621 W.Deed 383622	1972 Aug. 1972	.28	11:10	AM		Lot 2 Lake Redstone (Original) Sub.
	LAKE REDSTONE DEVELOP	MENT CORP.		Patrick J. Muldowney, etux		1972 Aug.	28	11:10	AM	370 _ 594	Lot 2 Warbler Add Lake Redstone Sub.
	:				l	H				1	₩

LOCATE	NAME BY	REFERENCE	TO	KEYTABLE	IN	FRONT	OF THIS	SECTION

G	RANTOR		GRANTEE	1. NO. OF INSTRUMENT 2. KIND OF INSTRUMENT	l ———		ECEPTIC		1. BOOK	DESCRIPTION OF LANDS
SURNAME	GIVEN NAMES A TO K	GIVEN NAMES L TO Z		2. KIND OF INSTRUMENT	MONTH	DAY	HOUR	PART OF DAY	2. PAGE	
AKE REDSTONE DEVELOR	MENT CORP.		Robert C. Stevens, etux	W.Deed	11 -	28	11:10	AM.		Lot 23 Heron And Lake Redstone Sub. etc.
AKE_REDSTONE_DEVELOR	MENT CORP.	inglessmonths in the control of the control of the control of the control of the control of the control of the control of the control of the control of the control of the control of the control of the control of the control of the control of the control of the control of the control of the control of the control of the control of the control of the control of the control of the control of the control of the control of the control of the control of the control of the control of the control of the control of the control of the control of the control of the control of the control of the control of the control of the control of the control of the control of the control of the control of the control of the control of the control of the control of the control of the control of the control of the control of the control of the control of the control of the control of the control of the control of the control of the control of the control of the control of the control of the control of the control of the control of the control of the control of the control of the control of the control of the control of the control of the control of the control of the control of the control of the control of the control of the control of the control of the control of the control of the control of the control of the control of the control of the control of the control of the control of the control of the control of the control of the control of the control of the control of the control of the control of the control of the control of the control of the control of the control of the control of the control of the control of the control of the control of the control of the control of the control of the control of the control of the control of the control of the control of the control of the control of the control of the control of the control of the control of the control of the control of the control of the control of the control of the control of the control of the control of the control of the control of the control of the control of the	Earl W. Tate, etux	383624 _W.Deed	1972 Aug.	28_	11:10	AM.	. 370 . 597	Lot 18 Catbird Add Lake Redstone Sub. etc.
AKE REDSTONE DEVELO	MENT CORP.		James_RZeasman,_etux	383625 _W.Deed	1972 Aug.	_28	11:10	AM		Lot 13 Robin Add Lake Redstone Sub. etc.
AKE REDSTONE DEVELO	MENT CORP.		Randolph G. Woodruff, etal	ll .	1972 _Sept_		8:45	.AM	37 <b>1</b> 59	Lot 30 Swallow Add, Lot 18 Kingfisher Add, Lot 1 Falcon Add Lot 19 Meadowlark Add Lake Redstone S
AKE_REDSTONE_DEVELO	MENT_CORP		Charles R. Easley, etal	383888 W.Deed	1972 Sept	8_	8:45	AM_	-371 -60	Lot_18_Kingfisher_Add_Lake_Redstone_Sub
AKE REDSTONE DEVELO		D. PARET FOR FOR AN ENTERTON FOR STANDARD STANDARD WAS NO AN AN ENTERTON STANDARD	James B. Kurtzweil, etux	383889 W.Deed	1972 Sept	8	8:45	AM_	371 61	Lot 30 Swallow Add Lake Redstone Sub etc.
AKE REDSTONE DEVELO	MENT CORP.		Franklin L. Leverton, etux	383890 _W.Deed	1972 Sept	8-	8:45	AM.	37 <b>1</b> 62	Lot 41 Falcon Add Lake Redstone Sub. etc.
AKE REDSTONE DEVELO	MENT CORP.	in the translation of the translation of the translation of the translation of the translation of the translation of the translation of the translation of the translation of the translation of the translation of the translation of the translation of the translation of the translation of the translation of the translation of the translation of the translation of the translation of the translation of the translation of the translation of the translation of the translation of the translation of the translation of the translation of the translation of the translation of the translation of the translation of the translation of the translation of the translation of the translation of the translation of the translation of the translation of the translation of the translation of the translation of the translation of the translation of the translation of the translation of the translation of the translation of the translation of the translation of the translation of the translation of the translation of the translation of the translation of the translation of the translation of the translation of the translation of the translation of the translation of the translation of the translation of the translation of the translation of the translation of the translation of the translation of the translation of the translation of the translation of the translation of the translation of the translation of the translation of the translation of the translation of the translation of the translation of the translation of the translation of the translation of the translation of the translation of the translation of the translation of the translation of the translation of the translation of the translation of the translation of the translation of the translation of the translation of the translation of the translation of the translation of the translation of the translation of the translation of the translation of the translation of the translation of the translation of the translation of the translation of the translation of the transl	Robert W.McKeithen, etux	383891 W.Deed	1972 Sept	_8_	8:45	AM	371 63	Lot-19 Meadowlark-Add-Lake-Redstone Sub. etc.
AKE REDSTONE DEVELO	MENT CORP.		Wisconsin,Inc. Branigar Lake Properties o	384011 W.Deed		14	10:5	5 AM	371 137	Lot #20 Meadowlark Add Lake Redstone Sub. etc.
AKE REDSTONE DEVELO	PMENT CORP.		Richard A. Lewis, etal	384012 _ Affidavit_	1972 Sept	يرر _	10:5	5AM_	37 <b>1</b> 139	Lot #17, Lot #25 Robin Add; Lot #15 Mourning Do Add., Lake Redstone Sub.
AKE_REDSTONE_DEVELO	PMENT CORP.		Parkland Real Estate Corp.	384013 W.Deed	1972		10:5	]	371 140	Lot 17 Robin Add Lake Redstone Sub - etc -
AKE REDSTONE DEVELO			Parkland Real Estate Corp.	384014 W.Deed	1972		10:5		371 142	Lot 25 Robin Add Lake Redstone Sub. etc.
AKE REDSTONE DEVELO			Parkland Real Estate Corp.	384015 W.Deed	1972 Sept		10:5		371. 144	Lot 15 Mourning Dove Add Lake Redstone Sub. etc
KE REDSTONE DEVELOP.		- M - CHI - CHI - CHI - CHI - CHI - CHI - CHI - CHI - CHI - CHI - CHI - CHI - CHI - CHI - CHI - CHI - CHI - CHI - CHI - CHI - CHI - CHI - CHI - CHI - CHI - CHI - CHI - CHI - CHI - CHI - CHI - CHI - CHI - CHI - CHI - CHI - CHI - CHI - CHI - CHI - CHI - CHI - CHI - CHI - CHI - CHI - CHI - CHI - CHI - CHI - CHI - CHI - CHI - CHI - CHI - CHI - CHI - CHI - CHI - CHI - CHI - CHI - CHI - CHI - CHI - CHI - CHI - CHI - CHI - CHI - CHI - CHI - CHI - CHI - CHI - CHI - CHI - CHI - CHI - CHI - CHI - CHI - CHI - CHI - CHI - CHI - CHI - CHI - CHI - CHI - CHI - CHI - CHI - CHI - CHI - CHI - CHI - CHI - CHI - CHI - CHI - CHI - CHI - CHI - CHI - CHI - CHI - CHI - CHI - CHI - CHI - CHI - CHI - CHI - CHI - CHI - CHI - CHI - CHI - CHI - CHI - CHI - CHI - CHI - CHI - CHI - CHI - CHI - CHI - CHI - CHI - CHI - CHI - CHI - CHI - CHI - CHI - CHI - CHI - CHI - CHI - CHI - CHI - CHI - CHI - CHI - CHI - CHI - CHI - CHI - CHI - CHI - CHI - CHI - CHI - CHI - CHI - CHI - CHI - CHI - CHI - CHI - CHI - CHI - CHI - CHI - CHI - CHI - CHI - CHI - CHI - CHI - CHI - CHI - CHI - CHI - CHI - CHI - CHI - CHI - CHI - CHI - CHI - CHI - CHI - CHI - CHI - CHI - CHI - CHI - CHI - CHI - CHI - CHI - CHI - CHI - CHI - CHI - CHI - CHI - CHI - CHI - CHI - CHI - CHI - CHI - CHI - CHI - CHI - CHI - CHI - CHI - CHI - CHI - CHI - CHI - CHI - CHI - CHI - CHI - CHI - CHI - CHI - CHI - CHI - CHI - CHI - CHI - CHI - CHI - CHI - CHI - CHI - CHI - CHI - CHI - CHI - CHI - CHI - CHI - CHI - CHI - CHI - CHI - CHI - CHI - CHI - CHI - CHI - CHI - CHI - CHI - CHI - CHI - CHI - CHI - CHI - CHI - CHI - CHI - CHI - CHI - CHI - CHI - CHI - CHI - CHI - CHI - CHI - CHI - CHI - CHI - CHI - CHI - CHI - CHI - CHI - CHI - CHI - CHI - CHI - CHI - CHI - CHI - CHI - CHI - CHI - CHI - CHI - CHI - CHI - CHI - CHI - CHI - CHI - CHI - CHI - CHI - CHI - CHI - CHI - CHI - CHI - CHI - CHI - CHI - CHI - CHI - CHI - CHI - CHI - CHI - CHI - CHI - CHI - CHI - CHI - CHI - CHI - CHI - CHI - CHI - CHI - CHI - CHI - CHI - CHI - CHI - CHI -	Leon Zdeblick, etal	384101 Affidavit	1972		11:1	]	371	Lot 5, Mockingbird Add. to Lake Redstone sub., e
AKE REDSTONE DEVELO	PMENT CORP.	. Of Michigan Arthur (Arthur and Arthur Arthur Arthur and Arthur and Arthur and Arthur and Arthur and Arthur and Arthur and Arthur and Arthur and Arthur and Arthur and Arthur and Arthur and Arthur and Arthur and Arthur and Arthur and Arthur and Arthur and Arthur and Arthur and Arthur and Arthur and Arthur and Arthur and Arthur and Arthur and Arthur and Arthur and Arthur and Arthur and Arthur and Arthur and Arthur and Arthur and Arthur and Arthur and Arthur and Arthur and Arthur and Arthur and Arthur and Arthur and Arthur and Arthur and Arthur and Arthur and Arthur and Arthur and Arthur and Arthur and Arthur and Arthur and Arthur and Arthur and Arthur and Arthur and Arthur and Arthur and Arthur and Arthur and Arthur and Arthur and Arthur and Arthur and Arthur and Arthur and Arthur and Arthur and Arthur and Arthur and Arthur and Arthur and Arthur and Arthur and Arthur and Arthur and Arthur and Arthur and Arthur and Arthur and Arthur and Arthur and Arthur and Arthur and Arthur and Arthur and Arthur and Arthur and Arthur and Arthur and Arthur and Arthur and Arthur and Arthur and Arthur and Arthur and Arthur and Arthur and Arthur and Arthur and Arthur and Arthur and Arthur and Arthur and Arthur and Arthur and Arthur and Arthur and Arthur and Arthur and Arthur and Arthur and Arthur and Arthur and Arthur and Arthur and Arthur and Arthur and Arthur and Arthur and Arthur and Arthur and Arthur and Arthur and Arthur and Arthur and Arthur and Arthur and Arthur and Arthur and Arthur and Arthur and Arthur and Arthur and Arthur and Arthur and Arthur and Arthur and Arthur and Arthur and Arthur and Arthur and Arthur and Arthur and Arthur and Arthur and Arthur and Arthur and Arthur and Arthur and Arthur and Arthur and Arthur and Arthur and Arthur and Arthur and Arthur and Arthur and Arthur and Arthur and Arthur and Arthur and Arthur and Arthur and Arthur and Arthur and Arthur and Arthur and Arthur and Arthur and Arthur and Arthur and Arthur and Arthur and Arthur and Arthur and Arthur and Arthur and Arthur and Arthur and Arthur a	Leon Zdeblick, etux	384102 W. Deed	1972		11:1	, ,	371	Lot 5 Mockingbird Add. to Lake Redstone Sub., e
			Branigar Lake Properties	384605	1972				371	
AKE REDSTONE DEVELO	AND THE PROPERTY OF THE PROPERTY OF THE PROPERTY OF THE PROPERTY OF THE PROPERTY OF THE PROPERTY OF THE PROPERTY OF THE PROPERTY OF THE PROPERTY OF THE PROPERTY OF THE PROPERTY OF THE PROPERTY OF THE PROPERTY OF THE PROPERTY OF THE PROPERTY OF THE PROPERTY OF THE PROPERTY OF THE PROPERTY OF THE PROPERTY OF THE PROPERTY OF THE PROPERTY OF THE PROPERTY OF THE PROPERTY OF THE PROPERTY OF THE PROPERTY OF THE PROPERTY OF THE PROPERTY OF THE PROPERTY OF THE PROPERTY OF THE PROPERTY OF THE PROPERTY OF THE PROPERTY OF THE PROPERTY OF THE PROPERTY OF THE PROPERTY OF THE PROPERTY OF THE PROPERTY OF THE PROPERTY OF THE PROPERTY OF THE PROPERTY OF THE PROPERTY OF THE PROPERTY OF THE PROPERTY OF THE PROPERTY OF THE PROPERTY OF THE PROPERTY OF THE PROPERTY OF THE PROPERTY OF THE PROPERTY OF THE PROPERTY OF THE PROPERTY OF THE PROPERTY OF THE PROPERTY OF THE PROPERTY OF THE PROPERTY OF THE PROPERTY OF THE PROPERTY OF THE PROPERTY OF THE PROPERTY OF THE PROPERTY OF THE PROPERTY OF THE PROPERTY OF THE PROPERTY OF THE PROPERTY OF THE PROPERTY OF THE PROPERTY OF THE PROPERTY OF THE PROPERTY OF THE PROPERTY OF THE PROPERTY OF THE PROPERTY OF THE PROPERTY OF THE PROPERTY OF THE PROPERTY OF THE PROPERTY OF THE PROPERTY OF THE PROPERTY OF THE PROPERTY OF THE PROPERTY OF THE PROPERTY OF THE PROPERTY OF THE PROPERTY OF THE PROPERTY OF THE PROPERTY OF THE PROPERTY OF THE PROPERTY OF THE PROPERTY OF THE PROPERTY OF THE PROPERTY OF THE PROPERTY OF THE PROPERTY OF THE PROPERTY OF THE PROPERTY OF THE PROPERTY OF THE PROPERTY OF THE PROPERTY OF THE PROPERTY OF THE PROPERTY OF THE PROPERTY OF THE PROPERTY OF THE PROPERTY OF THE PROPERTY OF THE PROPERTY OF THE PROPERTY OF THE PROPERTY OF THE PROPERTY OF THE PROPERTY OF THE PROPERTY OF THE PROPERTY OF THE PROPERTY OF THE PROPERTY OF THE PROPERTY OF THE PROPERTY OF THE PROPERTY OF THE PROPERTY OF THE PROPERTY OF THE PROPERTY OF THE PROPERTY OF THE PROPERTY OF THE PROPERTY OF THE PROPERTY OF THE PROPERTY OF THE PROPERTY OF THE PROPERTY OF THE PROPERTY OF THE PROPERTY OF THE PROPERTY OF THE PROPER	THE MARKET P. COMMUNICATIVE PROGRAMMENT AND PROGRAMMENT UPPER COMMUNICATIVE AND AND ADDRESS AND ADDRESS AND ADDRESS AND ADDRESS AND ADDRESS AND ADDRESS AND ADDRESS AND ADDRESS AND ADDRESS AND ADDRESS AND ADDRESS AND ADDRESS AND ADDRESS AND ADDRESS AND ADDRESS AND ADDRESS AND ADDRESS AND ADDRESS AND ADDRESS AND ADDRESS AND ADDRESS AND ADDRESS AND ADDRESS AND ADDRESS AND ADDRESS AND ADDRESS AND ADDRESS AND ADDRESS AND ADDRESS AND ADDRESS AND ADDRESS AND ADDRESS AND ADDRESS AND ADDRESS AND ADDRESS AND ADDRESS AND ADDRESS AND ADDRESS AND ADDRESS AND ADDRESS AND ADDRESS AND ADDRESS AND ADDRESS AND ADDRESS AND ADDRESS AND ADDRESS AND ADDRESS AND ADDRESS AND ADDRESS AND ADDRESS AND ADDRESS AND ADDRESS AND ADDRESS AND ADDRESS AND ADDRESS AND ADDRESS AND ADDRESS AND ADDRESS AND ADDRESS AND ADDRESS AND ADDRESS AND ADDRESS AND ADDRESS AND ADDRESS AND ADDRESS AND ADDRESS AND ADDRESS AND ADDRESS AND ADDRESS AND ADDRESS AND ADDRESS AND ADDRESS AND ADDRESS AND ADDRESS AND ADDRESS AND ADDRESS AND ADDRESS AND ADDRESS AND ADDRESS AND ADDRESS AND ADDRESS AND ADDRESS AND ADDRESS AND ADDRESS AND ADDRESS AND ADDRESS AND ADDRESS AND ADDRESS AND ADDRESS AND ADDRESS AND ADDRESS AND ADDRESS AND ADDRESS AND ADDRESS AND ADDRESS AND ADDRESS AND ADDRESS AND ADDRESS AND ADDRESS AND ADDRESS AND ADDRESS AND ADDRESS AND ADDRESS AND ADDRESS AND ADDRESS AND ADDRESS AND ADDRESS AND ADDRESS AND ADDRESS AND ADDRESS AND ADDRESS AND ADDRESS AND ADDRESS AND ADDRESS AND ADDRESS AND ADDRESS AND ADDRESS AND ADDRESS AND ADDRESS AND ADDRESS AND ADDRESS AND ADDRESS AND ADDRESS AND ADDRESS AND ADDRESS AND ADDRESS AND ADDRESS AND ADDRESS AND ADDRESS AND ADDRESS AND ADDRESS AND ADDRESS AND ADDRESS AND ADDRESS AND ADDRESS AND ADDRESS AND ADDRESS AND ADDRESS AND ADDRESS AND ADDRESS AND ADDRESS AND ADDRESS AND ADDRESS AND ADDRESS AND ADDRESS AND ADDRESS AND ADDRESS AND ADDRESS AND ADDRESS AND ADDRESS AND ADDRESS AND ADDRESS AND ADDRESS AND ADDRESS AND ADDRESS AND ADDRESS AND ADDRESS AND ADDRESS AND ADDRESS AND ADDRESS AND ADDRESS AND ADDRESS AND ADDRESS AND ADDRES	of Wisconsin, Inc.	W.Deed 384665	1972	9	9:10	AM.	493 371	Lot 15 Lake Redstone (Original) Sub. etc. Lot 14 Quail Add., Lot 16,17,18 Jay Add, Lot 6Kil Add., Lot 51 Cardinal Add, etc. All Lake Redstone
AKE REDSTONE DEVELO	THE RESIDENCE OF THE PROPERTY OF THE PROPERTY OF THE PROPERTY OF THE PROPERTY OF THE PROPERTY OF THE PROPERTY OF THE PROPERTY OF THE PROPERTY OF THE PROPERTY OF THE PROPERTY OF THE PROPERTY OF THE PROPERTY OF THE PROPERTY OF THE PROPERTY OF THE PROPERTY OF THE PROPERTY OF THE PROPERTY OF THE PROPERTY OF THE PROPERTY OF THE PROPERTY OF THE PROPERTY OF THE PROPERTY OF THE PROPERTY OF THE PROPERTY OF THE PROPERTY OF THE PROPERTY OF THE PROPERTY OF THE PROPERTY OF THE PROPERTY OF THE PROPERTY OF THE PROPERTY OF THE PROPERTY OF THE PROPERTY OF THE PROPERTY OF THE PROPERTY OF THE PROPERTY OF THE PROPERTY OF THE PROPERTY OF THE PROPERTY OF THE PROPERTY OF THE PROPERTY OF THE PROPERTY OF THE PROPERTY OF THE PROPERTY OF THE PROPERTY OF THE PROPERTY OF THE PROPERTY OF THE PROPERTY OF THE PROPERTY OF THE PROPERTY OF THE PROPERTY OF THE PROPERTY OF THE PROPERTY OF THE PROPERTY OF THE PROPERTY OF THE PROPERTY OF THE PROPERTY OF THE PROPERTY OF THE PROPERTY OF THE PROPERTY OF THE PROPERTY OF THE PROPERTY OF THE PROPERTY OF THE PROPERTY OF THE PROPERTY OF THE PROPERTY OF THE PROPERTY OF THE PROPERTY OF THE PROPERTY OF THE PROPERTY OF THE PROPERTY OF THE PROPERTY OF THE PROPERTY OF THE PROPERTY OF THE PROPERTY OF THE PROPERTY OF THE PROPERTY OF THE PROPERTY OF THE PROPERTY OF THE PROPERTY OF THE PROPERTY OF THE PROPERTY OF THE PROPERTY OF THE PROPERTY OF THE PROPERTY OF THE PROPERTY OF THE PROPERTY OF THE PROPERTY OF THE PROPERTY OF THE PROPERTY OF THE PROPERTY OF THE PROPERTY OF THE PROPERTY OF THE PROPERTY OF THE PROPERTY OF THE PROPERTY OF THE PROPERTY OF THE PROPERTY OF THE PROPERTY OF THE PROPERTY OF THE PROPERTY OF THE PROPERTY OF THE PROPERTY OF THE PROPERTY OF THE PROPERTY OF THE PROPERTY OF THE PROPERTY OF THE PROPERTY OF THE PROPERTY OF THE PROPERTY OF THE PROPERTY OF THE PROPERTY OF THE PROPERTY OF THE PROPERTY OF THE PROPERTY OF THE PROPERTY OF THE PROPERTY OF THE PROPERTY OF THE PROPERTY OF THE PROPERTY OF THE PROPERTY OF THE PROPERTY OF THE PROPERTY OF THE PROPERTY OF THE PROPERTY OF THE PROPERTY OF THE PROPERTY	. Here presented from the size of the state of the state of the state of the state of the state of the state of the state of the state of the state of the state of the state of the state of the state of the state of the state of the state of the state of the state of the state of the state of the state of the state of the state of the state of the state of the state of the state of the state of the state of the state of the state of the state of the state of the state of the state of the state of the state of the state of the state of the state of the state of the state of the state of the state of the state of the state of the state of the state of the state of the state of the state of the state of the state of the state of the state of the state of the state of the state of the state of the state of the state of the state of the state of the state of the state of the state of the state of the state of the state of the state of the state of the state of the state of the state of the state of the state of the state of the state of the state of the state of the state of the state of the state of the state of the state of the state of the state of the state of the state of the state of the state of the state of the state of the state of the state of the state of the state of the state of the state of the state of the state of the state of the state of the state of the state of the state of the state of the state of the state of the state of the state of the state of the state of the state of the state of the state of the state of the state of the state of the state of the state of the state of the state of the state of the state of the state of the state of the state of the state of the state of the state of the state of the state of the state of the state of the state of the state of the state of the state of the state of the state of the state of the state of the state of the state of the state of the state of the state of the state of the state of the state of the state of the state of the state of the state	Paul E. Anderson, etal	Affidavit 384666	1972				371	
AKE REDSTONE DEVELO	ALTERNATION OF THE PERSON NAMED AND ADDRESS OF THE PERSON OF THE PERSON OF THE PERSON OF THE PERSON OF THE PERSON OF THE PERSON OF THE PERSON OF THE PERSON OF THE PERSON OF THE PERSON OF THE PERSON OF THE PERSON OF THE PERSON OF THE PERSON OF THE PERSON OF THE PERSON OF THE PERSON OF THE PERSON OF THE PERSON OF THE PERSON OF THE PERSON OF THE PERSON OF THE PERSON OF THE PERSON OF THE PERSON OF THE PERSON OF THE PERSON OF THE PERSON OF THE PERSON OF THE PERSON OF THE PERSON OF THE PERSON OF THE PERSON OF THE PERSON OF THE PERSON OF THE PERSON OF THE PERSON OF THE PERSON OF THE PERSON OF THE PERSON OF THE PERSON OF THE PERSON OF THE PERSON OF THE PERSON OF THE PERSON OF THE PERSON OF THE PERSON OF THE PERSON OF THE PERSON OF THE PERSON OF THE PERSON OF THE PERSON OF THE PERSON OF THE PERSON OF THE PERSON OF THE PERSON OF THE PERSON OF THE PERSON OF THE PERSON OF THE PERSON OF THE PERSON OF THE PERSON OF THE PERSON OF THE PERSON OF THE PERSON OF THE PERSON OF THE PERSON OF THE PERSON OF THE PERSON OF THE PERSON OF THE PERSON OF THE PERSON OF THE PERSON OF THE PERSON OF THE PERSON OF THE PERSON OF THE PERSON OF THE PERSON OF THE PERSON OF THE PERSON OF THE PERSON OF THE PERSON OF THE PERSON OF THE PERSON OF THE PERSON OF THE PERSON OF THE PERSON OF THE PERSON OF THE PERSON OF THE PERSON OF THE PERSON OF THE PERSON OF THE PERSON OF THE PERSON OF THE PERSON OF THE PERSON OF THE PERSON OF THE PERSON OF THE PERSON OF THE PERSON OF THE PERSON OF THE PERSON OF THE PERSON OF THE PERSON OF THE PERSON OF THE PERSON OF THE PERSON OF THE PERSON OF THE PERSON OF THE PERSON OF THE PERSON OF THE PERSON OF THE PERSON OF THE PERSON OF THE PERSON OF THE PERSON OF THE PERSON OF THE PERSON OF THE PERSON OF THE PERSON OF THE PERSON OF THE PERSON OF THE PERSON OF THE PERSON OF THE PERSON OF THE PERSON OF THE PERSON OF THE PERSON OF THE PERSON OF THE PERSON OF THE PERSON OF THE PERSON OF THE PERSON OF THE PERSON OF THE PERSON OF THE PERSON OF THE PERSON OF THE PERSON OF THE PERSON OF THE PERSON OF THE PERSON OF THE PERSON OF THE PERSON	- Najakajama jaki sikista jamaka makaraaraamanna muudha on hiddhid diayiddi-boon	Paul E. Anderson, etux	W. Deed 384667	0ct. 1972		10:45		371	Lot 14 Quail Add. Lake Redstone Sub., etc.
AKE REDSTONE DEVELO	AND MANAGEMENT F. OF THE TO COMPANIENCE OF THE OTHER OFFI OF THE TOTAL COMM.	- one open spe housesteelelelelelelelelelelelelelelelelele	Elmer Braun	W. Deed384668	0ct. 1972		10:45		371	Lots 16-17-18 Jay Add Lake Redstone Sub.
AKE REDSTONE DEVELO			Edwin J. Burdick, etux	W. Deed 384669	0ct.		10:45		549 371	Lot 32 Swallow Add. Lake Redstone Sub., etc.
AKE REDSTONE DEVELO	PMENT CORP.	* PRESENTATION FOR COLUMN TO COLUMN TO COLUMN TERRESPONDENCE COLUMN TERRESPONDANCE COLUMN TERRESPONDANCE COLUMN TERRESPONDANCE COLUMN TERRESPONDANCE COLUMN TERRESPONDANCE COLUMN TERRESPONDANCE COLUMN TERRESPONDANCE COLUMN TERRESPONDANCE COLUMN TERRESPONDANCE COLUMN TERRESPONDANCE COLUMN TERRESPONDANCE COLUMN TERRESPONDANCE COLUMN TERRESPONDANCE COLUMN TERRESPONDANCE COLUMN TERRESPONDANCE COLUMN TERRESPONDANCE COLUMN TERRESPONDANCE COLUMN TERRESPONDANCE COLUMN TERRESPONDANCE COLUMN TERRESPONDANCE COLUMN TERRESPONDANCE COLUMN TERRESPONDANCE COLUMN TERRESPONDANCE COLUMN TERRESPONDANCE COLUMN TERRESPONDANCE COLUMN TERRESPONDANCE COLUMN TERRESPONDANCE COLUMN TERRESPONDANCE COLUMN TERRESPONDANCE COLUMN TERRESPONDANCE COLUMN TERRESPONDANCE COLUMN TERRESPONDANCE COLUMN TERRESPONDANCE COLUMN TERRESPONDANCE COLUMN TERRESPONDANCE COLUMN TERRESPONDANCE COLUMN TERRESPONDANCE COLUMN TERRESPONDANCE COLUMN TERRESPONDANCE COLUMN TERRESPONDANCE COLUMN TERRESPONDANCE COLUMN TERRESPONDANCE COLUMN TERRESPONDANCE COLUMN TERRESPONDANCE COLUMN TERRESPONDANCE COLUMN TERRESPONDANCE COLUMN TERRESPONDANCE COLUMN TERRESPONDANCE COLUMN TERRESPONDANCE COLUMN TERRESPONDANCE COLUMN TERRESPONDANCE COLUMN TERRESPONDANCE COLUMN TERRESPONDANCE COLUMN TERRESPONDANCE COLUMN TERRESPONDANCE COLUMN TERRESPONDANCE COLUMN TERRESPONDANCE COLUMN TERRESPONDANCE COLUMN TERRESPONDANCE COLUMN TERRESPONDANCE COLUMN TERRESPONDANCE COLUMN TERRESPONDANCE COLUMN TERRESPONDANCE COLUMN TERRESPONDANCE COLUMN TERRESPONDANCE COLUMN TERRESPONDANCE COLUMN TERRESPONDANCE COLUMN TERRESPONDANCE COLUMN TERRESPONDANCE COLUMN TERRESPONDANCE COLUMN TERRESPONDANCE COLUMN TERRESPONDANCE COLUMN TERRESPONDANCE COLUMN TERRESPONDANCE COLUMN TERRESPONDANCE COLUMN TERRESPONDANCE COLUMN TERRESPONDANCE COLUMN TERRESPONDANCE COLUMN TERRESPONDANCE COLUMN TERRESPONDANCE COLUMN TERRESPONDANCE COLUMN TERRESPONDANCE COLUMN TERRESPONDANCE COLUMN TERRESPONDANCE COLUMN TERRESPONDANCE COLUMN TERRESPONDANCE COLUMN TERRESPONDANCE COLUMN TERRESPONDANCE COLUMN TERRESPONDANCE COLUMN TERRESPONDANCE COLUM	Robert L. Colby, etux	W. Deed 384670	0ct.	11	10:45	AM	550 371	Lot 6 Killdeer Add. Lake Redstone Sub.
AKE REDSTONE DEVELO	WIND AND AND AND AND AND AND AND AND AND A		Walter E. Eggebrecht, etux		0ct.		10:45		551 371	Lot 14 Meadowlark Add Lake Redstone Sub., etc.
AKE REDSTONE DEVELO	PMENT CORP.	and the state of the state of the state of the state of the state of the state of the state of the state of the state of the state of the state of the state of the state of the state of the state of the state of the state of the state of the state of the state of the state of the state of the state of the state of the state of the state of the state of the state of the state of the state of the state of the state of the state of the state of the state of the state of the state of the state of the state of the state of the state of the state of the state of the state of the state of the state of the state of the state of the state of the state of the state of the state of the state of the state of the state of the state of the state of the state of the state of the state of the state of the state of the state of the state of the state of the state of the state of the state of the state of the state of the state of the state of the state of the state of the state of the state of the state of the state of the state of the state of the state of the state of the state of the state of the state of the state of the state of the state of the state of the state of the state of the state of the state of the state of the state of the state of the state of the state of the state of the state of the state of the state of the state of the state of the state of the state of the state of the state of the state of the state of the state of the state of the state of the state of the state of the state of the state of the state of the state of the state of the state of the state of the state of the state of the state of the state of the state of the state of the state of the state of the state of the state of the state of the state of the state of the state of the state of the state of the state of the state of the state of the state of the state of the state of the state of the state of the state of the state of the state of the state of the state of the state of the state of t	Rudolph H. Emmerich, etal	W. Deed 384672	0ct.	11_	10:49	MA		Lot 26 Swallow Add Lake Redstone Sub., etc.
AKE REDSTONE DEVELO	PMENT CORP.	. The approximate and the second of the contraction of the second of the second of the second of the second of the second of the second of the second of the second of the second of the second of the second of the second of the second of the second of the second of the second of the second of the second of the second of the second of the second of the second of the second of the second of the second of the second of the second of the second of the second of the second of the second of the second of the second of the second of the second of the second of the second of the second of the second of the second of the second of the second of the second of the second of the second of the second of the second of the second of the second of the second of the second of the second of the second of the second of the second of the second of the second of the second of the second of the second of the second of the second of the second of the second of the second of the second of the second of the second of the second of the second of the second of the second of the second of the second of the second of the second of the second of the second of the second of the second of the second of the second of the second of the second of the second of the second of the second of the second of the second of the second of the second of the second of the second of the second of the second of the second of the second of the second of the second of the second of the second of the second of the second of the second of the second of the second of the second of the second of the second of the second of the second of the second of the second of the second of the second of the second of the second of the second of the second of the second of the second of the second of the second of the second of the second of the second of the second of the second of the second of the second of the second of the second of the second of the second of the second of the second of the second of the second of the second of the second of the second of the second of the	Arthur J. Fritz, etux	W. Deed 384673	Oct. 1972	11.	10:45	, AM	months are a way a month of the	Lot 2 Martin Add. Lake Redstone Sub., etc.
AKE REDSTONE DEVELO	PMENT CORP.		Henry G. Johnson, etux	W. Deed 384674	Oct.	11	10:45	AM		Lot 1 Woodpecker Add Lake Redstone Sub., etc.
AKE REDSTONE DEVELO	PMENT CORP.	11 MAI AND MAY AND A 12 MAI A 12 MAI A 12 MAI	Stanley J. Kosmatka, etux	W. Deed	1972 Oct.	11	10:49	. AM		Lot 8 Meadowlark Add Lake Redstone Sub., etc.
AKE REDSTONE DEVELO	PMENT CORP.	de anagente mas constitutible on a t t to titlinde and confirmational desiration from	H. Gordon Loken, etux	384675 W. Deed	1972 Oct.	11	10:45	AM		Lot 15 Heron Add Lake Redstone Sub., etc.
AKE REDSTONE DEVELO	PMENT CORP.	The second commonweal to the second second second second second second second second second second second second second second second second second second second second second second second second second second second second second second second second second second second second second second second second second second second second second second second second second second second second second second second second second second second second second second second second second second second second second second second second second second second second second second second second second second second second second second second second second second second second second second second second second second second second second second second second second second second second second second second second second second second second second second second second second second second second second second second second second second second second second second second second second second second second second second second second second second second second second second second second second second second second second second second second second second second second second second second second second second second second second second second second second second second second second second second second second second second second second second second second second second second second second second second second second second second second second second second second second second second second second second second second second second second second second second second second second second second second second second second second second second second second second second second second second second second second second second second second second second second second second second second second second second second second second second second second second second second second second second second second second second second second second second second second second second second second second second second second s	George D. Mills	384676 W. Deed	1972 Oct.	ıı	10:45	_AM	371 562	Lot 51 Cardinal Add Lake Redstone Sub., etc.
AKE REDSTONE DEVELO	PMENT CORP.	SEASONAMENTO DE TRE OPERATIONA ANALYSIS (MINERALIS DE LA CARROLLE DE LA CARROLLE DE LA CARROLLE DE LA CARROLLE DE LA CARROLLE DE LA CARROLLE DE LA CARROLLE DE LA CARROLLE DE LA CARROLLE DE LA CARROLLE DE LA CARROLLE DE LA CARROLLE DE LA CARROLLE DE LA CARROLLE DE LA CARROLLE DE LA CARROLLE DE LA CARROLLE DE LA CARROLLE DE LA CARROLLE DE LA CARROLLE DE LA CARROLLE DE LA CARROLLE DE LA CARROLLE DE LA CARROLLE DE LA CARROLLE DE LA CARROLLE DE LA CARROLLE DE LA CARROLLE DE LA CARROLLE DE LA CARROLLE DE LA CARROLLE DE LA CARROLLE DE LA CARROLLE DE LA CARROLLE DE LA CARROLLE DE LA CARROLLE DE LA CARROLLE DE LA CARROLLE DE LA CARROLLE DE LA CARROLLE DE LA CARROLLE DE LA CARROLLE DE LA CARROLLE DE LA CARROLLE DE LA CARROLLE DE LA CARROLLE DE LA CARROLLE DE LA CARROLLE DE LA CARROLLE DE LA CARROLLE DE LA CARROLLE DE LA CARROLLE DE LA CARROLLE DE LA CARROLLE DE LA CARROLLE DE LA CARROLLE DE LA CARROLLE DE LA CARROLLE DE LA CARROLLE DE LA CARROLLE DE LA CARROLLE DE LA CARROLLE DE LA CARROLLE DE LA CARROLLE DE LA CARROLLE DE LA CARROLLE DE LA CARROLLE DE LA CARROLLE DE LA CARROLLE DE LA CARROLLE DE LA CARROLLE DE LA CARROLLE DE LA CARROLLE DE LA CARROLLE DE LA CARROLLE DE LA CARROLLE DE LA CARROLLE DE LA CARROLLE DE LA CARROLLE DE LA CARROLLE DE LA CARROLLE DE LA CARROLLE DE LA CARROLLE DE LA CARROLLE DE LA CARROLLE DE LA CARROLLE DE LA CARROLLE DE LA CARROLLE DE LA CARROLLE DE LA CARROLLE DE LA CARROLLE DE LA CARROLLE DE LA CARROLLE DE LA CARROLLE DE LA CARROLLE DE LA CARROLLE DE LA CARROLLE DE LA CARROLLE DE LA CARROLLE DE LA CARROLLE DE LA CARROLLE DE LA CARROLLE DE LA CARROLLE DE LA CARROLLE DE LA CARROLLE DE LA CARROLLE DE LA CARROLLE DE LA CARROLLE DE LA CARROLLE DE LA CARROLLE DE LA CARROLLE DE LA CARROLLE DE LA CARROLLE DE LA CARROLLE DE LA CARROLLE DE LA CARROLLE DE LA CARROLLE DE LA CARROLLE DE LA CARROLLE DE LA CARROLLE DE LA CARROLLE DE LA CARROLLE DE LA CARROLLE DE LA CARROLLE DE LA CARROLLE DE LA CARROLLE DE LA CARROLLE DE LA CARROLLE DE LA CARROLLE DE LA CARROLLE DE LA CARROLLE DE LA CARROLLE DE LA CARROLLE	Rodney P. Smith, etux	384677 W. Deed	1972 Oct.	11	10:45	MA	371 563	Lot 19 Woodpecker Add Lake Redstone Sub., etc.
AKE REDSTONE DEVELO	PMENT CORP.		Gustav Sosdian, etux	384678 W. Deed	1972 Oct.	11	10:45	AM	371 565	Lot 25 Chickadee Add Lake Redstone Sub., etc.
LAKE REDSTONE DEVELO	PMENT CORP.	CONSISTENCIA DE PARTO DE PARTO DE PARTO DE PARTO DE PARTO DE PARTO DE PARTO DE PARTO DE PARTO DE PARTO DE PARTO DE PARTO DE PARTO DE PARTO DE PARTO DE PARTO DE PARTO DE PARTO DE PARTO DE PARTO DE PARTO DE PARTO DE PARTO DE PARTO DE PARTO DE PARTO DE PARTO DE PARTO DE PARTO DE PARTO DE PARTO DE PARTO DE PARTO DE PARTO DE PARTO DE PARTO DE PARTO DE PARTO DE PARTO DE PARTO DE PARTO DE PARTO DE PARTO DE PARTO DE PARTO DE PARTO DE PARTO DE PARTO DE PARTO DE PARTO DE PARTO DE PARTO DE PARTO DE PARTO DE PARTO DE PARTO DE PARTO DE PARTO DE PARTO DE PARTO DE PARTO DE PARTO DE PARTO DE PARTO DE PARTO DE PARTO DE PARTO DE PARTO DE PARTO DE PARTO DE PARTO DE PARTO DE PARTO DE PARTO DE PARTO DE PARTO DE PARTO DE PARTO DE PARTO DE PARTO DE PARTO DE PARTO DE PARTO DE PARTO DE PARTO DE PARTO DE PARTO DE PARTO DE PARTO DE PARTO DE PARTO DE PARTO DE PARTO DE PARTO DE PARTO DE PARTO DE PARTO DE PARTO DE PARTO DE PARTO DE PARTO DE PARTO DE PARTO DE PARTO DE PARTO DE PARTO DE PARTO DE PARTO DE PARTO DE PARTO DE PARTO DE PARTO DE PARTO DE PARTO DE PARTO DE PARTO DE PARTO DE PARTO DE PARTO DE PARTO DE PARTO DE PARTO DE PARTO DE PARTO DE PARTO DE PARTO DE PARTO DE PARTO DE PARTO DE PARTO DE PARTO DE PARTO DE PARTO DE PARTO DE PARTO DE PARTO DE PARTO DE PARTO DE PARTO DE PARTO DE PARTO DE PARTO DE PARTO DE PARTO DE PARTO DE PARTO DE PARTO DE PARTO DE PARTO DE PARTO DE PARTO DE PARTO DE PARTO DE PARTO DE PARTO DE PARTO DE PARTO DE PARTO DE PARTO DE PARTO DE PARTO DE PARTO DE PARTO DE PARTO DE PARTO DE PARTO DE PARTO DE PARTO DE PARTO DE PARTO DE PARTO DE PARTO DE PARTO DE PARTO DE PARTO DE PARTO DE PARTO DE PARTO DE PARTO DE PARTO DE PARTO DE PARTO DE PARTO DE PARTO DE PARTO DE PARTO DE PARTO DE PARTO DE PARTO DE PARTO DE PARTO DE PARTO DE PARTO DE PARTO DE PARTO DE PARTO DE PARTO DE PARTO DE PARTO DE PARTO DE PARTO DE PARTO DE PARTO DE PARTO DE PARTO DE PARTO DE PARTO DEPARTO DEPARTO DE PARTO DE PARTO DE PARTO DE PARTO DE PARTO D	Robert C. Stephen, etux	384679 W. Deed	1972 Oct.	11.	10:45	MA	- 371 567	Lots 9 & 10 Heron Add Lake Redstone Sub., etc.
AKE REDSTONE DEVELO	PMENT CORP.	- 3.5 AMAGING 1 1 1 1 1 1 1 1 1 1 1 1 1 1 1 1 1 1 1	Gottfrid Wikman, etux	384680 W. Deed	1972 Oct.	11	10:45	AM	371 569	Lot 26 Wren Add Lake Redstone Sub., etc.
AKE REDSTONE DEVELO	PMENT CORP.		Eric S. Lidh, etal	384742 Affidavit		13	8:30	AM	590 <sup>371</sup>	Lot 6, Bob-0-Link Addition Lake Redstone Sub.
AKE REDSTONE DEVELO	PMENT CORP.	,	Jacob C. Herr, etux	384743 W. Deed	1972 Oct.	13	å: 30	AM	371 591	Lot 6 Bob-0-Link Add. to Lake Hedstone Sub., et
LAKE REDSTONE DEVEL		,	Raymond A. Kuczynski, eta	384831 Affidavit	1972 Oct.	17	10:40	MA	371 660	Lot 4 Canary Addition Lake Redstone Sub.
AKE REDSTONE DEVELO			Raymond A. Kuczynski, et	80.5-1-1-1-1-1-1-1-1-1-1-1-1-1-1-1-1-1-1-1	1972 Oct.		10:40		377	Lot 4 Canary Add. to Lake Redstone Sub.
AKE REDSTONE DEVELO	HE SERVE CONSTRUCTIONS AS A S C TO A PERSONNEL MAN AND THE PROPERTY OF	The same of the same of the same of the same of the same of the same of the same of the same of the same of the same of the same of the same of the same of the same of the same of the same of the same of the same of the same of the same of the same of the same of the same of the same of the same of the same of the same of the same of the same of the same of the same of the same of the same of the same of the same of the same of the same of the same of the same of the same of the same of the same of the same of the same of the same of the same of the same of the same of the same of the same of the same of the same of the same of the same of the same of the same of the same of the same of the same of the same of the same of the same of the same of the same of the same of the same of the same of the same of the same of the same of the same of the same of the same of the same of the same of the same of the same of the same of the same of the same of the same of the same of the same of the same of the same of the same of the same of the same of the same of the same of the same of the same of the same of the same of the same of the same of the same of the same of the same of the same of the same of the same of the same of the same of the same of the same of the same of the same of the same of the same of the same of the same of the same of the same of the same of the same of the same of the same of the same of the same of the same of the same of the same of the same of the same of the same of the same of the same of the same of the same of the same of the same of the same of the same of the same of the same of the same of the same of the same of the same of the same of the same of the same of the same of the same of the same of the same of the same of the same of the same of the same of the same of the same of the same of the same of the same of the same of the same of the same of the same of the same of the same of the same of the same of the same of the sa	Anthony N. Palladino, etal	385012	1972		10:10		372	Lot #7 Quail Add. Lots #58 & #59 Wren Add. Lak Redstone Sub.
AKE REDSTONE DEVELO			Stefano Palladino, etal	385013	1972		10:10		372	Lots 58-59 Wren Add Lake Redstone Sub. êtc.
THE PARTY PROPERTY OF THE PARTY OF THE PARTY OF THE PARTY OF THE PARTY OF THE PARTY OF THE PARTY OF THE PARTY OF THE PARTY OF THE PARTY OF THE PARTY OF THE PARTY OF THE PARTY OF THE PARTY OF THE PARTY OF THE PARTY OF THE PARTY OF THE PARTY OF THE PARTY OF THE PARTY OF THE PARTY OF THE PARTY OF THE PARTY OF THE PARTY OF THE PARTY OF THE PARTY OF THE PARTY OF THE PARTY OF THE PARTY OF THE PARTY OF THE PARTY OF THE PARTY OF THE PARTY OF THE PARTY OF THE PARTY OF THE PARTY OF THE PARTY OF THE PARTY OF THE PARTY OF THE PARTY OF THE PARTY OF THE PARTY OF THE PARTY OF THE PARTY OF THE PARTY OF THE PARTY OF THE PARTY OF THE PARTY OF THE PARTY OF THE PARTY OF THE PARTY OF THE PARTY OF THE PARTY OF THE PARTY OF THE PARTY OF THE PARTY OF THE PARTY OF THE PARTY OF THE PARTY OF THE PARTY OF THE PARTY OF THE PARTY OF THE PARTY OF THE PARTY OF THE PARTY OF THE PARTY OF THE PARTY OF THE PARTY OF THE PARTY OF THE PARTY OF THE PARTY OF THE PARTY OF THE PARTY OF THE PARTY OF THE PARTY OF THE PARTY OF THE PARTY OF THE PARTY OF THE PARTY OF THE PARTY OF THE PARTY OF THE PARTY OF THE PARTY OF THE PARTY OF THE PARTY OF THE PARTY OF THE PARTY OF THE PARTY OF THE PARTY OF THE PARTY OF THE PARTY OF THE PARTY OF THE PARTY OF THE PARTY OF THE PARTY OF THE PARTY OF THE PARTY OF THE PARTY OF THE PARTY OF THE PARTY OF THE PARTY OF THE PARTY OF THE PARTY OF THE PARTY OF THE PARTY OF THE PARTY OF THE PARTY OF THE PARTY OF THE PARTY OF THE PARTY OF THE PARTY OF THE PARTY OF THE PARTY OF THE PARTY OF THE PARTY OF THE PARTY OF THE PARTY OF THE PARTY OF THE PARTY OF THE PARTY OF THE PARTY OF THE PARTY OF THE PARTY OF THE PARTY OF THE PARTY OF THE PARTY OF THE PARTY OF THE PARTY OF THE PARTY OF THE PARTY OF THE PARTY OF THE PARTY OF THE PARTY OF THE PARTY OF THE PARTY OF THE PARTY OF THE PARTY OF THE PARTY OF THE PARTY OF THE PARTY OF THE PARTY OF THE PARTY OF THE PARTY OF THE PARTY OF THE PARTY OF THE PARTY OF THE PARTY OF THE PARTY OF THE PARTY OF THE PARTY OF THE PARTY OF THE PARTY OF THE PARTY OF THE PARTY OF THE PARTY OF THE PARTY OF THE PARTY		The second statement the second statement of the second statement of the second statement of the second statement of the second statement of the second statement of the second statement of the second statement of the second statement of the second statement of the second statement of the second statement of the second statement of the second statement of the second statement of the second statement of the second statement of the second statement of the second statement of the second statement of the second statement of the second statement of the second statement of the second statement of the second statement of the second statement of the second statement of the second statement of the second statement of the second statement of the second statement of the second statement of the second statement of the second statement of the second statement of the second statement of the second statement of the second statement of the second statement of the second statement of the second statement of the second statement of the second statement of the second statement of the second statement of the second statement of the second statement of the second statement of the second statement of the second statement of the second statement of the second statement of the second statement of the second statement of the second statement of the second statement of the second statement of the second statement of the second statement of the second statement of the second statement of the second statement of the second statement of the second statement of the second statement of the second statement of the second statement of the second statement of the second statement of the second statement of the second statement of the second statement of the second statement of the second statement of the second statement of the second statement of the second statement of the second statement of the second statement of the second statement of the second statement of the second statement of the second statement of the second statement of the secon	Í	W.Deed 385014	1972				372	AND THE PROPERTY OF THE PROPERTY OF THE PROPERTY OF THE PROPERTY OF THE PROPERTY OF THE PROPERTY OF THE PROPERTY OF THE PROPERTY OF THE PROPERTY OF THE PROPERTY OF THE PROPERTY OF THE PROPERTY OF THE PROPERTY OF THE PROPERTY OF THE PROPERTY OF THE PROPERTY OF THE PROPERTY OF THE PROPERTY OF THE PROPERTY OF THE PROPERTY OF THE PROPERTY OF THE PROPERTY OF THE PROPERTY OF THE PROPERTY OF THE PROPERTY OF THE PROPERTY OF THE PROPERTY OF THE PROPERTY OF THE PROPERTY OF THE PROPERTY OF THE PROPERTY OF THE PROPERTY OF THE PROPERTY OF THE PROPERTY OF THE PROPERTY OF THE PROPERTY OF THE PROPERTY OF THE PROPERTY OF THE PROPERTY OF THE PROPERTY OF THE PROPERTY OF THE PROPERTY OF THE PROPERTY OF THE PROPERTY OF THE PROPERTY OF THE PROPERTY OF THE PROPERTY OF THE PROPERTY OF THE PROPERTY OF THE PROPERTY OF THE PROPERTY OF THE PROPERTY OF THE PROPERTY OF THE PROPERTY OF THE PROPERTY OF THE PROPERTY OF THE PROPERTY OF THE PROPERTY OF THE PROPERTY OF THE PROPERTY OF THE PROPERTY OF THE PROPERTY OF THE PROPERTY OF THE PROPERTY OF THE PROPERTY OF THE PROPERTY OF THE PROPERTY OF THE PROPERTY OF THE PROPERTY OF THE PROPERTY OF THE PROPERTY OF THE PROPERTY OF THE PROPERTY OF THE PROPERTY OF THE PROPERTY OF THE PROPERTY OF THE PROPERTY OF THE PROPERTY OF THE PROPERTY OF THE PROPERTY OF THE PROPERTY OF THE PROPERTY OF THE PROPERTY OF THE PROPERTY OF THE PROPERTY OF THE PROPERTY OF THE PROPERTY OF THE PROPERTY OF THE PROPERTY OF THE PROPERTY OF THE PROPERTY OF THE PROPERTY OF THE PROPERTY OF THE PROPERTY OF THE PROPERTY OF THE PROPERTY OF THE PROPERTY OF THE PROPERTY OF THE PROPERTY OF THE PROPERTY OF THE PROPERTY OF THE PROPERTY OF THE PROPERTY OF THE PROPERTY OF THE PROPERTY OF THE PROPERTY OF THE PROPERTY OF THE PROPERTY OF THE PROPERTY OF THE PROPERTY OF THE PROPERTY OF THE PROPERTY OF THE PROPERTY OF THE PROPERTY OF THE PROPERTY OF THE PROPERTY OF THE PROPERTY OF THE PROPERTY OF THE PROPERTY OF THE PROPERTY OF THE PROPERTY OF THE PROPERTY OF THE PROPERTY OF THE PROPERTY OF THE PROPERTY OF THE PROPERTY OF THE PROPERTY OF THE PROPER
KE REDSTONE DEVELOR KE REDSTONE DEVELOR			Anthony N. Palladino Gerald J. Luther, etal	W.Deed 385213 Affidavit	1972		10:10 12:25		372 150	Lot 7 Quail Add Lake Redstone Sub. etc. Lot 69 Catbird Addition - Lot 44 Mourning Dove Addition to Lake Redstone Sub.
				385214	1972				372	Lot 69 Catbird Add. to Lake Redstone Sub., etc.
KE REDSTONE DEVELOF			Gerald J. Luther, etux	385215 .	Nov. 1972		12:2		372	
KE REDSTONE DEVELOF KE REDSTONE DEVELOP			Dennis P. Mitsias, etux	W. Deed 385372	Nov. 1972		12:25	1	372	Lot 44 Mourning Dove Add. to Lake Redstone Sub. Lots #35 & #36 Robin Add; Lot #1 Meadowlark Add
u a da e di e digen de giperiyayin da	· · · · · · · · · · · · · · · · · · ·		Austin F. O'Malley, etal	Affidavit	1972		10:15		372	Lake RedstoneSub.
KE REDSTONE DEVELOP			Austin ".0'Malley	W•Deed 385374	Nov. 1972		10:19		372	Lots #35 & #36 Robin Add Lake Redstone Sub-etc
KE REDSTONE DEVELOP			Gerald J. Zuchowski	W.Deed385509	Nov. 1972		0:15		_229_	Lot #1 Meadowlark Add Lake Redstone Sub. etc. Lot #9 Catbird Add; Lot #3 Jay Add, all Lake
AKE REDSTONE DEVELO			Richard H. Hermanson, etal	Affidavit 385510	Nov. 1972	15	9:25	AM	372 325 372	Redstone Sub.  Lot 3 Jay Add Lake Redstone Sub. etc.
AKE REDSTONE DEVELO	PMENT CORP.		Andrew Gorr, etux	W.Deed	Nov.	15	9:25	AM	326	

C.Miller Company

GENERAL INDEX-GRANTOR 160 DD AULTLESS RECORD INDEX GRANTOR DATE OF RECEPTION NO. OF INSTRUMENT BOOK GRANTEE DESCRIPTION OF LANDS GIVEN NAMES KIND OF INSTRUMEN . PAGE SURNAME 385511 Richard H. <sup>H</sup>ermanson, etux LAKE REDSTONE DEVELOPMENT CORP. W.Deed Nov. 15 9:25 AM 328 ot 9 Catbird Add Lake Redstone Sub. etc \_385668 1972 372 LAKE REDSTONE DEVELORMENT CORP. Ronald Klyber, etal 22 10:25 AM Affidavit Nov. 411 Lot 6 Mockingbird Add, Lake Redstone Su 385669 1972 372 22 10:25 AM LAKE REDSTONE DEVELOPMENT CORP Fred L. Steging, etux W.Deed Nov 412 Lot 6 Mockingbird Add Lake Redstone Sub. etc. Lots #25 % #22 Heron Add; Lot #9 Woodpecker Add; Lot 385810 1972 372. #7 Martin Victor I. Galster, etal Lot #27 & #28 Falcon Add; Lot #61 Eagle Add; Lot 9 Robin Add, Lake Redstone/ Affidavit 30 10:00 AM 486\_ Nov. 372 487 385811 1972 Ronald F. Duy, etux ot 9 Woodpecker Add Lake Redstone Sub. etc W.Deed lov. 385812 1972 372 LAKE REDSTONE DEVELORMENT CORP. .30 Barry H. Engquist, etux W.Deed Nov. .10:00AM. 489 Lot 22 Heron Add Lake Redstone Sub. et 385813 1972 372 Joyce A. Fitte W.Deed .30 10:00 AM. LAKE REDSTONE DEVELORMENT CORP 491 Lot 7 Martin Add Lake Redstone Sub. Nov.385814 1972 372 Victor I. Galster, etux 30 10:00 AM Lot 25 Heron Add Lake Redstone Sub. etc W.Deed 493 LAKE REDSTONE DEVELORMENT CORP Nov. 385815 1972 372 Kenneth H. Hoover, etux W.Deed LAKE REDSTONE DEVELORMENT CORP 495 10:00 AM Lot 61 Eagle Add Lake Redstone Sub. Nov. 385816 372 1972 Jack Kanuk, etal 30 Lot 9 Robin Add Lake Redstone Sub. etc LAKE REDSTONE DEVELORMENT CORP W.Deed Nov. 10:00 497 372 500 385817 1972 10:00 AM Lot 27 & 28 Falcon Add Lake Redstone Sub. etc. LAKE REDSTONE DEVELOPMENT CORP. Samuel T. Priola etux W.Deed -30-Nov. 386150... 1972 LAKE REDSTONE DEVELOPMENT CORP. Da**nte J. Unti, etal** Dec. \_\_10:0bam 19 Affidavit .15. Lot#16 Mourning Dove Add, Lake Redstone Sub. 386151 1972 ...37.3. Lot #16 Mourning Dove Add Lake Redstone Sub. etc. Dante J. Unti, etux W.Deed LAKE REDSTONE DEVELOPMENT CORP. 15... 10:00AM Dec. 20 386227 Lot #21 Meadowlark;Lot #8 Lake Redstone(Orig) Lot#1 1972 373 Warbler:Lot#40 Lake Redstone (Orig)Lot #22 Swallow all LakeRedstone Madeline J. Whyte, etal 20 11:15 AM 78. Affidavit Dec. LAKE REDSTONE DEVELO MENT CORP. 386228 1972 373 Mayne F. Parto, etal ot #8 Lake Redstone (Orig) Sub LAKE REDSTONE DEVELOPMENT CORP W. Deed Dec. 79 373 386229 1972 Benjamin F.King, etux V.Deed 20 11:15 AM 80 Lot #40 Lake Redstone (Original) Sub LAKE REDSTONE DEVELOPMENT CORP. Dec. 386230 1972 373 Lot 22 Swallow And Lake Redstone Sub. etc W. Deed 81 LAKE REDSTONE DEVELOPMENT CORP. Frank J. Paul. etux Dec. 11:15 AM 386231 1972 373 LAKE REDSTONE DEVELOPMENT CORP. W.Deed: 20 11:15 AM ...82 Lot #1 Warbler Add Lake Redstone Sub Duane H. Slavik, etal Dec. 386232 1972 373 LAKE REDSTONE DEVELOPMENT CORP. . 83 Lot #21 Meadowlark Add Lake Redstone Sub. etc. W.Deed: 0 11:15AM !adeline J. Whyte, etal: Dec. \_386400 Affidavit 1973 Jan. Lot 3 & 7 Swallow Add. Lot 4, Tanager, Lot 60\_Chickadee Robert E. Clanin, etal LAKE REDSTONE DEVELOPMENT CORP. 10:15 MALot 21 Swallow: Lots 27, 28 & 29 Wren Add. Lake Red tone Sub. 386401 W. eed 1973 Jan. 1763 10:15 AM Robert E. Clanin, etux LAKE REDSTONE DEVELOPMENT CORP. Lot 3, Swallow Addition to Lake Redstone Sub., etc. 386402 W. Deed 373 1**7**8 1973 Jan 10:15 AM Harold V. Hawkinson, etw Lot 4, Tanager Add. to Lake Redstone Sub., etc. LAKE REDSTONE DEVELOPMENT CORP. Lot 7, Swallow Addition to Lake Redstone Sub., etc 373 386413 1973 W. Deed. 187 2 11:15 AM LAKE REDSTONE DEVELOPMENT CORP. Joseph S. Hyzy, etux Jan. 386403 1973 LAKE REDSTONE DEVELOPMENT CORP. Terry L. Jones, etal Lots 27,28, 29 Wren Add. to Lake Redstone Sub. etc. 2 .10:15. Al 180 W. Deed Jan. 386hoh W. Deed 182<sup>3</sup> 273 2 10:15 AMLAKE REDSTONE DEVELOPMENT CORP. Walter S. Micek, et al Jan. Lot 24 Swallow Add. to Lake Redstone Sub., etc. 386405 W. eed 373 183 .973 2 10:15 AM William A. Schaar, etux Lot 60 Chickadee Add. to Lake Redstone Sub. LAKE REDSTONE DEVELOPMENT CORP. Jan. 386514 Affidavit 1973 Jan. ot 15 Killdeer Add. Lot 7 Warbler Add. Lot 3 Canary Add. Lot 8 Karl J. Schoch, etal 10:05 AM IA KE REDSTONE DEVELOPMENT CORP. 22 Tanager Add. Lake Redstone Sub. 386515 W. Deed 1973 Jan. 8 2613 LAKE REDSTONE DEVELOPMENT CORP. 10:05 AM Patricia H. Banachowicz Lot 7 Warbler Add. to Lake Redstone Sub. 386516 1973 W. Deed Jan. 8 LAKE REDSTONE DEVELOPMENT CORP. Charles G. Redwine, etux 10:05 AM Lot 3, Canary Add. to Lake Redstone Sub. .386517. 1973 Lot 15 Killdeer Add. to Lake Redstone Sub., etc. LAKE REDSTONE DEVELOPMENT CORP 10:05 263 W. Deed Karl J. Schoch, etux. Jan. W. Deed 265 265 \_1973 8 10:05 AM TAKE REDSTONE DEVELOPMENT CORP. George A. Whitney, etux Jan. Lot 22 Tanager Add. to Lake Redstone Sub. 400 386667 Affidavit 1973 Jan. 16 9:30 AM LAKE REDSTONE DEVELOPMENT CORP. Norbert P. Ebbers, etal Lot 8 Killdeer Add. Lake Redstone Sub 386668 1973 373 W. Deed 386824 LAKE REDSTONE DEVELOPMENT CORP. Norbert P. Ebbers, etal Jan. 16 9:30 AM 401 Lot 8 Killdeer Add. Lake Redstone Sub. Lot 43 Bluebird Add. Lot 45 Catbird Add. Lot 14 Heron Add. Lot 34 Robin Add. Lots 65 & 66 Wren Add. Lake Redstone Sub. 1973 373 Affidavit LAKE REDSTONE DEVELOPMENT CORP. Jan. 25 Wayne P. Barto, etal. 10:20 AM 508 386825 W. Deed 1973 373 509 LAKE REDSTONE DEVELOPMENT CORP. 25 10:20 AM Wayne P. Barto, etal Lot 43 Bluebird Add. to Lake Redstone Sub., etc. Jan 🔹 386826 373 511 1973 25 10:20 AM LAKE REDSTONE DEVELOPMENT CORP. W. Deed Lot 45 Catbird Add. to Lake Redstone Sub., etc. Jack R. Easley, etux Jan. 386827 W. Deed 373 513 1973 Jan. 25 10:20 AM Lot 14 Heron Add. to Lake Redstone Sub., etc. LAKE REDSTONE DEVELOPMENT CORP. Lloyd L. Johnson, etux 386828 373 515 1973 Jan. 25 10:20 AM LAKE REDSTONE DEVELOPMENT CORP. Harold H. Kuehn, etux W. Deed Lot 34 Robin Add. to Lake Redstone Sub., etc. 386829 1973 ..373 Jan. 25 517 W. Deed 10:20 AM Lots 65 & 66 Wren Add. to Lake Redstone Sub., etc. LAKE\_REDSTONE\_DEVELOPMENT\_CORP. Adolph J. Leitner, etal. Lots 52 & 27 Bluebird Add, Lot 19 Swallow Add, Lot 28 Goldfinch Add. Lot 60 Catbird Add. Lake Redstone Sub. .386830 1973 LAKE REDSTONE DEVELOPMENT CORP. Affidavit 25 Dan G. Pippel, etal Jan. \_386831 1973 W. Deed Jan. 25 10:20 AN 520 Lot 28 Goldfinch Add. to Lake Redstone Sub., etc. LAKE REDSTONE DEVELOPMENT CORP Robert H. Erickson, etux 386832 W. Deed 1973 Jan. 25 373 522 10:20 AM LAKE REDSTONE DEVELOPMENT CORP. Hilmer V. Haag, etux Lot 60 Catbird Add. to Lake Redstone Sub., etc. 386833 1973 W. Deed Lot 19 Swallow Add to Lake Redstone Sub., etc. Jan. 25 10:20 AM 524 LAKE REDSTONE DEVELOPMENT CORP. Gordon L. McQuiggin, etal 386834 W. Deed 373 526 1973 25 10:20 AM LAKE REDSTONE DEVELOPMENT CORP. Dan G. Pippel, etal Jan. Lot 52 Bluebird Add. to Lake Redstone Sub., etc. 386835 W. Deed 386990 373 527 Jan. 1973 25 10:20 William P. Weber AM LAKE REDSTONE DEVELOPMENT CORP. Lot 27 Bluebird Add. to Lake Redstone Sub., et

Lots 51,52,53,54,55 & 56 Goldfingh Add., Lots 59 & 60, Goldfinch Add., Lot 1 Killdeer Add. Lake Redstone Sub.

Lots 59 & 60 Goldfinch Add. to Lake Redstone Sub. etc.

373 657

658

9:25

AM

Feb.

L973

Affidavit

386991

W. Deed

Charles D. Westinicky, etal

Thomas J. Fishbach, etux

LAKE REDSTONE DEVELOPMENT CORP.

LAKE REDSTONE DEVELOPMENT CORP.

FAULTLESS RECORD INDEX								
	RANTOR  GIVEN NAMES A TO K	GIVEN NAMES L TO Z	GRANTEE	1. NO. OF INSTRUMENT 2. KIND OF INSTRUMENT	<del></del>	RECEPTION HOUR PART OF DAY	1. BOOK 2. PAGE	DESCRIPTION OF LANDS
LAKE REDSTONE DEVELOP		-	Frank G. Jonovic, etux		1973 Feb. 5	9:25 AM	373 1 660	Lot 1 Killdeer Add. to Lake Redstone Sub., etc.
LAKE REDSTONE DEVELOP			Charles D. Westinicky, etux	386993 W. Deed	1973 Feb. 5		373	Lots 51, 52, 53, 54, 55 & 56 all in Goldfinch Add. to Lake Redstone Sub., etc.
IAKE REDSTONE DEVELOP	1		John Aguirre, etal	387049 Affidavit	1973 Feb. 7		373	Lots 20 and 46 Catbird Addition to Lake Redstone Sub.
IAKE REDSTONE DEVELOR			Charles F. Adams	387050 W. Deed	1973 Feb. 7	9:30 AM	373	Lot 46 Catbird Add. to Lake Redstone Sub., etc.
IAKE REDSTONE DEVELOR			John Aguirre, etux	387051 W. Deed	1973 Feb. 7	9:30 AM	373	Lot 20, Catbird Add. to Lake Redstone Sub., etc.
				387180	1973		374	Lots 1-2-3 Wren_Add. Lot 10 Grouse, Lot 21 Tanager
IAKE REDSTONE DEVELO	1		Warren L. Dash, etal Warren L. Dash, etux	Affidavit W. Deed	Feb. 15 1973 Feb. 15 1	10:30 AM	374	Lot 23 Goldfinch, Lot 13 Killdeer Add. to Lake Redstore to Lake Lots 1-2-3 Wren Add. to Lake Redstone Sub., etc.
LAKE REDSTONE DEVELO			Robert L. Hammond, etux	387182	1973 Feb. 15		374	Lots 10-Grouse Add. to Lake Redstone Sub., etc.
LAKE REDSTONE DEVELO			Milan Panovich, etux	387183 W. Deed	1973 Feb. 15	10:30 AM	11	Lot 13 Killdeer Add. to Lake Redstone Sub., etc.
LAKE REDSTONE DEVELO	A CONTRACTOR OF THE PROPERTY OF THE PROPERTY OF THE PROPERTY OF THE PROPERTY OF THE PROPERTY OF THE PROPERTY OF THE PROPERTY OF THE PROPERTY OF THE PROPERTY OF THE PROPERTY OF THE PROPERTY OF THE PROPERTY OF THE PROPERTY OF THE PROPERTY OF THE PROPERTY OF THE PROPERTY OF THE PROPERTY OF THE PROPERTY OF THE PROPERTY OF THE PROPERTY OF THE PROPERTY OF THE PROPERTY OF THE PROPERTY OF THE PROPERTY OF THE PROPERTY OF THE PROPERTY OF THE PROPERTY OF THE PROPERTY OF THE PROPERTY OF THE PROPERTY OF THE PROPERTY OF THE PROPERTY OF THE PROPERTY OF THE PROPERTY OF THE PROPERTY OF THE PROPERTY OF THE PROPERTY OF THE PROPERTY OF THE PROPERTY OF THE PROPERTY OF THE PROPERTY OF THE PROPERTY OF THE PROPERTY OF THE PROPERTY OF THE PROPERTY OF THE PROPERTY OF THE PROPERTY OF THE PROPERTY OF THE PROPERTY OF THE PROPERTY OF THE PROPERTY OF THE PROPERTY OF THE PROPERTY OF THE PROPERTY OF THE PROPERTY OF THE PROPERTY OF THE PROPERTY OF THE PROPERTY OF THE PROPERTY OF THE PROPERTY OF THE PROPERTY OF THE PROPERTY OF THE PROPERTY OF THE PROPERTY OF THE PROPERTY OF THE PROPERTY OF THE PROPERTY OF THE PROPERTY OF THE PROPERTY OF THE PROPERTY OF THE PROPERTY OF THE PROPERTY OF THE PROPERTY OF THE PROPERTY OF THE PROPERTY OF THE PROPERTY OF THE PROPERTY OF THE PROPERTY OF THE PROPERTY OF THE PROPERTY OF THE PROPERTY OF THE PROPERTY OF THE PROPERTY OF THE PROPERTY OF THE PROPERTY OF THE PROPERTY OF THE PROPERTY OF THE PROPERTY OF THE PROPERTY OF THE PROPERTY OF THE PROPERTY OF THE PROPERTY OF THE PROPERTY OF THE PROPERTY OF THE PROPERTY OF THE PROPERTY OF THE PROPERTY OF THE PROPERTY OF THE PROPERTY OF THE PROPERTY OF THE PROPERTY OF THE PROPERTY OF THE PROPERTY OF THE PROPERTY OF THE PROPERTY OF THE PROPERTY OF THE PROPERTY OF THE PROPERTY OF THE PROPERTY OF THE PROPERTY OF THE PROPERTY OF THE PROPERTY OF THE PROPERTY OF THE PROPERTY OF THE PROPERTY OF THE PROPERTY OF THE PROPERTY OF THE PROPERTY OF THE PROPERTY OF THE PROPERTY OF THE PROPERTY OF THE PROPERTY OF THE PROPERTY OF THE PROPERTY OF THE PROPERTY OF THE PROPERTY OF THE PROPERTY O		Robert I. Reilly, etux	387184 W. Deed	1973 Feb. 15	10:30 AM	374	Lot 23 Goldfinch Add. to Lake Redstone Sub., etc.
LAKE REDSTONE DEVELO	PMENT CORP.		Walter H. Rutzen, etux	387185 W. Deed	1973 Feb. 15	10:30 AM	374	Lot 21 Tanager Add. to Lake Redstone Sub., Eks
LAKE REDSTONE DEVELO	PMENT CORP.		Terrence F. Triggs, etux	387186 W. Deed	1973 Feb. 15	10:30 AM	374 116	Lot 6 Martin Add. to Lake Redstone Sub., etc.
LAKE REDSTONE DEVELOP	MENT CORP.		Walter F. Upstrom, etal	387323 Affidavit		9:20 AM	37 <u>4</u> 218	Lot 20 Pheasant, Lot 19 Bob-O-Link, Lot 13 & 14 Catbird Add. to Lake Redstone Sub.
LAKE REDSTONE DEVELOP	MENT CORP.		Lawrence H. Mackey, etux	387324 W. Deed	1973 Feb. 27	1	H I	Lots 13 & Lu Catbird Add. to Lake Redstone Sub., etc.
LAKE REDSTONE DEVELO	PMENT CORP.		Raymond E. Rich, etux	387325 W. Deed	973 Feb. 27	9:20 AM		Lot 19 Bob-O-Link Add. to Lake Redstone Sub., etc.
_IAKE_REDSTONE_DEVELO	PMENT_CORP.	·	Walter F. Upstrom, etux	W. Deed	1973 Feb. 27	9:20 AM		Lot 20 Pheasant Add. to Lake Redstone Sub., etc.
LAKE REDSTONE DEVELO	PMENT CORP.		_Robert_W. Roberts, etal	387441 Affidavit 387442		10:35 AM	318	Lot 1, Whippoorwill Add. Lot 10 and 73 Wren Add.  Lot 71 Eagle Add. to Lake Redstone Sub.  Lot 73 in Wren Add. to Lake Redstone Sub. etc.
LAKE REDSTONE DEVELO	PMENT CORP.		Anthony J. Dina, etux	387442 W. Deed 387443	1973 Mar <sub>•</sub> 5	10:35 AM	374 319 374	
LAKE REBSTONE DEVELO	*		Dennis R. Jones etux	387443 W• Deed 387444	1973 Mar <sub>•</sub> 5	10:35 AM	374 321 374	Lot 10 Wren Add. to Lake Redstone Sub. etc.  Lot 71 Eagle Add. to Lake Redstone Sub. also
LAKE REDSTONE DEVELO			Delmar E. McGrew, etux	387444 W. Deed. 387445	Mar. 5:	10:35 AM	374 323 374	undivided 1/5 int. in Lot 21 Eagel Add. etc.  Lot 1 Whippoorwill Add. to Lake Redstone Sub. also
LAKE REDSTONE DEVELO		· · ·	Robert W. Roberts, etux	W. Deed388023	1973	10:35 AM_	324	undivided 1/3 int. in S. 50 ft. Lot 1 etc.
LAKE REDSTONE DEVELOP			Kenneth G. Smith, etal	Affidavit	Apr. 6	10:15 AM		Lot 4 Robin Addition to Lake Redstone Sub.
LAKE REDSTONE DEVELO	A MANAGEMENT OF THE PROPERTY OF THE PROPERTY OF THE PROPERTY OF THE PROPERTY OF THE PROPERTY OF THE PROPERTY OF THE PROPERTY OF THE PROPERTY OF THE PROPERTY OF THE PROPERTY OF THE PROPERTY OF THE PROPERTY OF THE PROPERTY OF THE PROPERTY OF THE PROPERTY OF THE PROPERTY OF THE PROPERTY OF THE PROPERTY OF THE PROPERTY OF THE PROPERTY OF THE PROPERTY OF THE PROPERTY OF THE PROPERTY OF THE PROPERTY OF THE PROPERTY OF THE PROPERTY OF THE PROPERTY OF THE PROPERTY OF THE PROPERTY OF THE PROPERTY OF THE PROPERTY OF THE PROPERTY OF THE PROPERTY OF THE PROPERTY OF THE PROPERTY OF THE PROPERTY OF THE PROPERTY OF THE PROPERTY OF THE PROPERTY OF THE PROPERTY OF THE PROPERTY OF THE PROPERTY OF THE PROPERTY OF THE PROPERTY OF THE PROPERTY OF THE PROPERTY OF THE PROPERTY OF THE PROPERTY OF THE PROPERTY OF THE PROPERTY OF THE PROPERTY OF THE PROPERTY OF THE PROPERTY OF THE PROPERTY OF THE PROPERTY OF THE PROPERTY OF THE PROPERTY OF THE PROPERTY OF THE PROPERTY OF THE PROPERTY OF THE PROPERTY OF THE PROPERTY OF THE PROPERTY OF THE PROPERTY OF THE PROPERTY OF THE PROPERTY OF THE PROPERTY OF THE PROPERTY OF THE PROPERTY OF THE PROPERTY OF THE PROPERTY OF THE PROPERTY OF THE PROPERTY OF THE PROPERTY OF THE PROPERTY OF THE PROPERTY OF THE PROPERTY OF THE PROPERTY OF THE PROPERTY OF THE PROPERTY OF THE PROPERTY OF THE PROPERTY OF THE PROPERTY OF THE PROPERTY OF THE PROPERTY OF THE PROPERTY OF THE PROPERTY OF THE PROPERTY OF THE PROPERTY OF THE PROPERTY OF THE PROPERTY OF THE PROPERTY OF THE PROPERTY OF THE PROPERTY OF THE PROPERTY OF THE PROPERTY OF THE PROPERTY OF THE PROPERTY OF THE PROPERTY OF THE PROPERTY OF THE PROPERTY OF THE PROPERTY OF THE PROPERTY OF THE PROPERTY OF THE PROPERTY OF THE PROPERTY OF THE PROPERTY OF THE PROPERTY OF THE PROPERTY OF THE PROPERTY OF THE PROPERTY OF THE PROPERTY OF THE PROPERTY OF THE PROPERTY OF THE PROPERTY OF THE PROPERTY OF THE PROPERTY OF THE PROPERTY OF THE PROPERTY OF THE PROPERTY OF THE PROPERTY OF THE PROPERTY OF THE PROPERTY OF THE PROPERTY OF THE PROPERTY OF THE PROPERTY OF THE PROPERTY O		Jean C. Smith	W. Deed 388091	1973	10:15 AN	374	Lot 4 Robin Addition to Lake Redstone Sub., etc.  Lots 19 & 21 Pheasant Add. Lot2 Whippoorwill
LAKE REDSTONE DEVELOP			Earl Smith, Jr., etal	Affidavit 388092 W. Deed	Apr. 12 1973 Apr. 12	9:15 AM	731	Add. to Lake Redstone Sub.
LAKE REDSTONE DEVELOP			Earl Smith, Jr.		Apr. 12 1973 Apr. 12		37),	Lots 19 & 21 Pheasant Add. to Lake Redstone Sub., etc
LAKE REDSTONE DEVELO			Donald A. Worman, etux	388154	1973	9:15 AM	375	Lot 2 Whippoorwill Add. To Lake Redstone Sub.,efc.
LAKE REDSTONE DEVELO	A production of the second of the second of the second of the second of the second of the second of the second of the second of the second of the second of the second of the second of the second of the second of the second of the second of the second of the second of the second of the second of the second of the second of the second of the second of the second of the second of the second of the second of the second of the second of the second of the second of the second of the second of the second of the second of the second of the second of the second of the second of the second of the second of the second of the second of the second of the second of the second of the second of the second of the second of the second of the second of the second of the second of the second of the second of the second of the second of the second of the second of the second of the second of the second of the second of the second of the second of the second of the second of the second of the second of the second of the second of the second of the second of the second of the second of the second of the second of the second of the second of the second of the second of the second of the second of the second of the second of the second of the second of the second of the second of the second of the second of the second of the second of the second of the second of the second of the second of the second of the second of the second of the second of the second of the second of the second of the second of the second of the second of the second of the second of the second of the second of the second of the second of the second of the second of the second of the second of the second of the second of the second of the second of the second of the second of the second of the second of the second of the second of the second of the second of the second of the second of the second of the second of the second of the second of the second of the second of the second of the second of the second of the second of the second of the second of the second of		Arthur A. Ziegler, etal	Affidavit 388155 W. Deed	Apr. 16 1973 Apr. 16		375	Lot 8 Mockingbird Add. to Lake Redstone Sub.  Lot 8 Mockingbird Add. to Lake Redstone Sub., etc.
IAKE REDSTONE DEVELO	Commission on the second of the second of the second of the second of the second of the second of the second of the second of the second of the second of the second of the second of the second of the second of the second of the second of the second of the second of the second of the second of the second of the second of the second of the second of the second of the second of the second of the second of the second of the second of the second of the second of the second of the second of the second of the second of the second of the second of the second of the second of the second of the second of the second of the second of the second of the second of the second of the second of the second of the second of the second of the second of the second of the second of the second of the second of the second of the second of the second of the second of the second of the second of the second of the second of the second of the second of the second of the second of the second of the second of the second of the second of the second of the second of the second of the second of the second of the second of the second of the second of the second of the second of the second of the second of the second of the second of the second of the second of the second of the second of the second of the second of the second of the second of the second of the second of the second of the second of the second of the second of the second of the second of the second of the second of the second of the second of the second of the second of the second of the second of the second of the second of the second of the second of the second of the second of the second of the second of the second of the second of the second of the second of the second of the second of the second of the second of the second of the second of the second of the second of the second of the second of the second of the second of the second of the second of the second of the second of the second of the second of the second of the second of the second of the second of the second of th		Arthur A. Ziegler, etux  John D. Montzingo, etal	388427 Affidavit	1973	10:30 AM	375	Lot o Mockingbird Add. to lake Redstone Sub., etc.  Lot 25 Tanager; Lot 9 Lake Redstone Orig.; Lot 73  Catbird Add. all Lake Redstone Sub.
IAKE REDSTONE DEVELO			John D. Montzingo, etal.  John D. Montzingo, etax	388428 	1973	10:30 AM	375	Lot 25 in Tanager Addition to Lake Redstone
IA KE REDSTONE DEVELO			Pearlmarie Pedersen	388429 W. Deed	1973	10:30 AM	375	
IA KE_REDSTONE_DEVELO			Ernest P. W. Silberhorn,	388430	1973	10:30 AM	375	Lot 73 Catbird Add. to Lake Redstone Sub. etc.
IA KE REDSTONE DEVELO			Arthur D. Keever, etal	388431 Affidavit	1973 Apr. 30	10:30 AM	375	Lot 19&78 & 79&61 Catbird Add. Lot 37 Bluebird Add. to Lake Redstone Sub.,
IA KE REDSTONE DEVELO	· · · · · · · · · · · · · · · · · · ·		Erwin H. Pehrens, etux	388432 W. Deed	1973 Apr. 30	10:30 AM	375 192	Lots 78 & 79 Catbird Add. to Lake Redstone Sub., etc
LAKE REDSTONE DEVELO			Martin Calcagno, etal.	388433 W. Deed	1973 Apr. 30		375	Lot 61 Cathird Add. to Lake Redstone Sub., etc.
LAKE REDSTONE DEVELO			Lawrence R. Hagner, etux	38.8434 W. Deed	1973 Apr, 30	10:30 AM	375 1 197	Lot 37 Bluebird Add. to Lake Redstone Sub.
IAKE REDSTONE DEVELO			Arthur D. Keever, etux	388435 W. Deed	1973 Apr. 30		375 198	Lot 19 Catbird Add. to Lake Redstone Sub., etc.
IA KE REDSTONE DEVELO			Walter D. Schoenberger, e	388436 tal_Affidavi	1973 t Apr. 30		375 M 200	Lot 53 Bluebird Lot 1 Mourning Dove Addition-to-
IA KE REDSTONE DE VELO	The same of the same of the same of the same of the same of the same of the same of the same of the same of the same of the same of the same of the same of the same of the same of the same of the same of the same of the same of the same of the same of the same of the same of the same of the same of the same of the same of the same of the same of the same of the same of the same of the same of the same of the same of the same of the same of the same of the same of the same of the same of the same of the same of the same of the same of the same of the same of the same of the same of the same of the same of the same of the same of the same of the same of the same of the same of the same of the same of the same of the same of the same of the same of the same of the same of the same of the same of the same of the same of the same of the same of the same of the same of the same of the same of the same of the same of the same of the same of the same of the same of the same of the same of the same of the same of the same of the same of the same of the same of the same of the same of the same of the same of the same of the same of the same of the same of the same of the same of the same of the same of the same of the same of the same of the same of the same of the same of the same of the same of the same of the same of the same of the same of the same of the same of the same of the same of the same of the same of the same of the same of the same of the same of the same of the same of the same of the same of the same of the same of the same of the same of the same of the same of the same of the same of the same of the same of the same of the same of the same of the same of the same of the same of the same of the same of the same of the same of the same of the same of the same of the same of the same of the same of the same of the same of the same of the same of the same of the same of the same of the same of the same of the same of the same of the same of the same of the same of the same of the same of the same of the sa	`	George E. Gass	388437 W. Deed	1973 Apr. 30	10:30 AM	375	Lot 1 Mourning Dove Addition to Lake Redstone Sub.
IAKE REDSTONE DEVELO	PMENT CORP.		Ruth Holley Schoenberger		1973 Apr. 30	10:30 AM	203	Lot 53_Bluebird_Add. to Lake Redstone_Sub.,etc.
LAKE REDSTONE DEVELO	PMENT CORP.		James R. Willett, etal	388567 Affidavit 388568		9:00 AM	283	Lots 11 & 12 Catbird Add. to Lake Redstone Sub.
LAKE REDSTONE DEVELO	PMENT CORP.		Lawrence H. Mackey, etux	388568 W. Dee d 388569		9:00 AM		Lot 12 Catbird Add. to Lake Redstone Sub., etc.
IAKE REDSTONE DEVELO	PMENT CORP.		James R. Willett, etux	388569 W. Deed 388732	1973 May 4 1973	9:00 AM	<i>i</i> 1 1	Lot 11 Catbird Add. to Lake Redstone Sub., etc.
LAKE REDSTONE DEVELO			Ronald D. Fraley, etal	_Affidavit	May 14		11 1	Lot 32 Robin Addition to Lake Redstone Sub., etc.
LAKE REDSTONE DEVELO		· .	Mercidies Fraley	388733 W. Deed 389555	1973	10:30 A	376	Lot 33 & 62 Catbird Add. Lot 4 Magpie Add. to
IAKE REDSTONE DEVELOF		· · ·	Kenneth J. Zarecki, etal	389555 Affidavit 389556	June 22		376	•
LAKE REDSTONE DEVELO	PMENI CORP.		Le Roy H. Hagemann, etal	W. Deed	June 22	11:00 AM	216	Lot 4 Magpie Add. to Lake Redstone Sub., etc.



GENERAL INDEX-GRANTOR 160-FF GRANTOR воок DESCRIPTION OF LANDS GRANTEE GIVEN NAMES A TO K GIVEN NAMES L TO Z KIND OF INSTRUMEN HOUR 2. PAGE MONTH 38955 1973 218 LAKE REDSTONE DEVELOPMENT\_CORP. 11:00 AM Richard A. Rychel, etux Deed June 22 Lot 62 Catbird Add. to Lake Redstone Sub., etc. 389558 W. Deed 11:00 22 LAKE REDSTONE DEVELOPMENT CORP. ΑM Kenneth J. Zarecki, etux June Lot 33 Catbird Add. to Lake Redstone Sub., etc. 389598 1973 Lot:: 57 Catbird Add. Lot 25 Mockingbird Add. Lot 1 LAKE REDSTONE DE VELOPMENT CORP. Affidavit 25 1:40 PM Harley D. Funke, etal June Swallow Add. Lot 32 Canary Add. Lake Redstone Sub. 389599 376 1973 W. Deed LAKE REDSTONE DEVELOPMENT CORP. Lot 57 Catbird Add. to Lake Redstone Sub., etc. 25\_ 1:40 245 Harley D. Funke, etal June 389600 1973 376 W. Deed LAKE REDSTONE DEVELOPMENT CORP. Lot 15 Swallow Add. to Lake Redstone Sub. etc. Kenneth E. Gullikson, June 248 389601 W. Deed 1973 376 249 June 25 1:40 PM LAKE REDSTONE DEVELOPMENT CORP. Blake E. Waterhouse, etux Lot 25 Mockingbird Add. to Lake Redstone Sub., Exek 389602 376 1973 Lot 32 Canary Add. to Lake Redstone Sub.

Lot 32, 22, 1 Mockingbird Add, Lot 1 & Out Lot 1 Catbird LAKE REDSTONE DEVELOPMENT CORP. W. Deed 25 1:40 PM 250. Robert D. Gerding, etux June. 389658 1973 27 \_10:00 AM LAKE REDSTONE DEVELOPMENT CORP. Affidavi 296 Lot 10 Robin Add. Lot 17 Meadowlark Add. Lake Redstone Sub. Edward E. Connors, etal June 389659 W. Deed 376 297 1973 10:00 AM LAKE REDSTONE DEVELOPMENT CORP. June27 Lot 1 Mockingbird Add. to Lake Redstone Sub., etc. Flora A. Roberts 376 \_389660 W. Deed 1973 299 LAKE REDSTONE DEVELOPMENT CORP. Earl C. Lelivelt, etux 10:00 Iots 1 and Outlot 1 Catbird Add. Lake Redstone Sub., etc. June\_ 389661 W. Deed 376 301 1973 27 10:00 AM IAKE REDSTONE DEVELOPMENT CORP. LaVern C. Levi, etux June Lot 22 Mockingbird Add. to Lake Redstone Sub., Etx 389662 1973 376 302 W. Deed LAKE\_REDSTONE\_DEVELOPMENT\_CORP. Lot I Meadowlark Add. to Lake Redstone Sub..etc. Edward E. Connors, etux June 27 10:00 \_\_3896**63** W. Deed 376 304 1973 27 LAKE REDSTONE DEVELOPMENT CORP. 10:00 AM Ivan L. Rehn, etux June Lot 10 Robin Add. to Lake Redstone Sub., etc. 389870 Affidavit 1973 July 9 376 426 9:55 AM LAKE REDSTONE DEVELOPMENT CORP. Michael O'Shea, etal Lot 8 & 9 Bunting Add. Lake Redstone Sub. 389871 1973 376 W. Deed 9:55 Lot 8 & 9 Bunting Add. Lake Redstone Sub., etc. LAKE REDSTONE DEVELOPMENT CORP. Michael O'Shea, etux July 390101 1973 376 Lot 6 Meadowlark, LOt 5 Lake Redstone Orig. Add. LAKE REDSTONE DEVELORMENT CORP. 3 Affidavit 19 8:55 AM 648 Lot 16 & 18 Swallow Add. to Lake Redstone Sub. Jerome McNellis, etal July 390102 1973 376 649 376 LAKE REDSTONE DEVELOPMENT CORP. etux W.Deed July 19 8:55 AM. Lot 5 Lake Redstone (Orig.) Sub. Lawrence W. Kittleson, 390103 W. Deed July 19 8:55 AM 650 Lot 6 Meadowlark Add. to Lake Redstone Sub., etc. LAKE REDSTONE DEVELOPMENT CORP. Jerome J. McNellis, etux 1973 376 390104 8:55 AM. 652 Lot 18 Swallow Add: to Lake Redstone Sub., etc. LAKE REDSTONE DEVELORMENT CORP. Richard K. Voedisch, etux W. Deed July | 19 | 390105 1973 376 W. Deed. .8**:**55 LAKE REDSTONE DEVELOPMENT CORP. J. July 19 AM. 653 Lot 16 Swallow Add: to Lake Redstone Sub., etc. <u>Edward J. Winski, etux</u> 390122 W. Deed . Parcel of land (208 Certified) in  $SW_{\mu}^{1}NW_{\mu}^{1}$ ,  $NW_{\mu}^{1}SW_{\mu}^{1}$ Sec. 24, T13N, R3E, Town LaValle. Branigar Lake Properties 376 668 1973 July 20 AM LAKE REDSTONE DEVELOPMENT CORP. of Wisconsin, Inc. 10:00 390262 377 Lot 28 Goldfinch Addition; Lot 28 Goldfinch 1973 LAKE REDSTONE DEVELOPMENT CORP. July 30 10:30 Robert H. Erickson, etal Affidavit . AM 26 Addition to Lake Redstone Sub. 390264 377 W. Deed July 30 10:30 LAKE REDSTONE DEVELOPMENT CORP. Robert H. Erickson, etux AM :29 Lot 28 Goldfinch Add, to Lake Redstone Sub., etc. Lot:33 Mockingbird Add. Lot 8 Jay Add. Lot 70 Cathird 390265 Fred C. Nichols, etal Af**f**idavit July 30 LAKE\_REDSTONE\_DEVELOPMENT\_CORP. | 10:30 AM| Add. Lot 29 Swallow Add. to Lake Redstone Sub. 31 390266 1973 LAKE REDSTONE DEVELOPMENT CORP. W. Deed July 30 10:30 32 Lot 29 Swallow Add. to Lake Redstone Sub., etc. Harry Gheblian, etux 390267 1973 W. Deed LAKE\_REDSTONE DEVELOPMENT CORP. Victor H. Miksch, etux\_ July 30 10:30 AM 33. Lot 8 Jay Add. to Lake Redstone Sub., Exx 390268 1973 LAKE REDSTONE DEVELOPMENT CORP. Lot 33 Mockingbird Add. to Lake Redstone Sub., etc. Fred C. Nichols, etux W. Deed July 30 10:30 AM 34 1973 390269\_ 377 Robert L. Weaver, etux W. Deed 10:30 LAKE REDSTONE DEVELOPMENT\_CORP. July |30 AM 36 Lot 70 Catbird Add. to Lake Redstone Sub., etc. 390270 1973 377 Lots 19 & 20 Canary Add. Lot 34 Mockingbird Add. 38 377 39 LAKE REDSTONE DEVELOPMENT CORP. James O. Hall. etal Affidavit July 30 10:30 AM to Lake Redstone Sub. . mx 390271 10:30 LAKE REDSTONE DEVELOPMENT CORP. W. Deed uly 30 AM Curtis A. Conklin, etux Lot 34 Mockingbird Add. to Lake Redstone Sub., etc. 390272 1973 377 LAKE REDSTONE DEVELOPMENT CORP. James O. Hall, etux 30\_ W. Deed July 10:30 AM 41 Lots 19 & 20 Canary Add. to Lake Redstone Sub., etc. 390273 1973 377 Lot 4 Warbler Additionto Lake Redstone Sub., LAKE REDSTONE DEVELOPMENT CORP. 30 10:30 AM Richard A. Pavia, etal Affidavit July .42 1973 390275 377 LAKE REDSTONE DEVELOPMENT CORP. W. Deed July 30 10:30 44 Lot 4 Warbler Add. to Lake Redstone: Sub. Richard A. Pavia, etal .390638 377 1973 LAKE REDSTONE DEVELOPMENT CORP. Aldo J. Giannini, etal. Aug. 16 293 Lot #35, Mockingbird Add. to Lake Redstone Sub. 10:30 AM Affidavit. 1973 Aug. 16 390639 37.7 LAKE REDSTONE DEVELOPMENT CORP. W. Deed\_ 294 Lot 35, Mockingbird Add. to Lake Redstone Sub., etc. Aldo J. Giannini, etux 10:30 \_AM 390720 Affidavit 377 330 Lot 3 Hummingbird = Lot62 Wren; Lot 46 & 1 Bluebird Aug. 10:45 AM LAKE REDSTONE DEVELOPMENT CORP. Edwim M. Lambert, etal 20 Lot 18 Canary Lot 45 Bunting Lot 6 Grouse Add. to Lake Redstone Sub. 390721 1973 Aug. 20 10:45 AM LAKE REDSTONE DEVELORMENT CORP. Charles H. Bocskovits, etux W. Deed 331 Lot 62 Wren Add. to Lake Redstone Sub., etc. 390722 1973 377 333 377 Aug. 20 10:45 AM Frederick J. Iezzi, etux W. Deed Lot 45 Bunting Add. to Lake Redstone Sub., etc. LAKE REDSTONE DEVELOPMENT CORP. 390723 1973 Lot 3 Hummingbird Add. to Lake Redstone Sub, LAKE REDSTONE DEVELOPMENT CORP. Edwin M. Lambert, etux W. Deed Aug 20 10:45 AM 335 390724 1973 377 Aug. 20 10:45 AM 336 W. Deed Lot 46 Bluebird Add. to Lake Redstone Sub., etc. LAKE REDSTONE DEVELOPMENT CORP. John R. Mulder, etux. 390725 W. Deed 377 338 197 [20 | 10:45 AM LAKE REDSTONE DEVELOPMENT CORP. Frank A. Paul, etux Aug. Lot 6 Grouse Add. to Lake Redstone Sub., etc. Richard T. Terhune, etux W. Deed Aug. 377 340 20 10:45 AM LAKE REDSTONE DEVELOPMENT CORP. Lot 1 Bluebird Add. to Lake Redstone Sub., etc. 377 390727 1978 W. Deed 20 10:45 AM Lot 18 Canary Add. to Lake Redstone Sub., etc. Lot 2 Mockingbird Addition and Lot 13, Heron Add. LAKE REDSTONE DEVELOPMENT CORP. Donald J. Weber, etux 342 Aug. 391156 377 1973 636 Affidavit 7 10:30 AM Lake Redstone Sub. LeRoy Donovan, etal Sept. LAKE REDSTONE DEVELOPMENT CORPORATION 391157 1973 377 Lot 13 Heron Add. to Lake Redstone Sub., etc. LAKE REDSTONE DEVELOPMENT CORPORATION. Raymond J. Katz, etux W. Deed .637. Sept 377 639 391158 1973 Sept.

7 10:30 AM

Sept. 17 10:05 AM

378

W. Deed 391310

Affidavit

1973

LeRoy A. Donovan, etux

Lee W. Helquist, etal

Lot 2 Mockingbird Add. to Lake Redstone Sub., etc. Lot 33, 36, Bluebird Add. and Lots 10, 11, 12,

Falcon Add. to Lake Redstone Sub.

LAKE REDSTONE DEVELOPMENT CORPORATION

LAKE REDSTONE DEVELOPMENT CORPORATION

13	LOCATE	NAME	BY	REFERENCE	то	KEYTABLE	IN	FRONT	OF THIS	SECTION

FAULTLESS RECORD INDEX	LOCALE NAME E	T REFERENCE TO K	EYTABLE IN FRONT OF THIS SECTION.							( <u>160-GG</u> )
	ANTOR	CIVEN NAMES	GRANTEE	1. NO. OF INSTRUMENT 2. KIND OF INSTRUMENT	T		ECEPTIO		1. BOOK 2. PAGE	. DESCRIPTION OF LANDS
SURNAME	A TO K	GIVEN NAMES L TO Z		2. 1	MONTH	DAY	HOUR	PART OF DAY		
lake_reds_tone_develop	PMENT CORPORA	TION	Lee W. Helquist, etux	391311 W.Deed	1973 Sept.	17	10:05	AM	. 20	Lot 33, Bluebird Add. to Lake Redstone Sub.
LAKE REDSTONE DEVELOP	PMENT CORPORA	TION	Michael C. Kroll, etux	391312 W. Deed	1973 Sept.	1.7	10:05	AM	378 2 <b>1</b>	Lot 36, Bluebird Add. to Lake Redstone Sub.
IAKE REDSTONE DEVELOP	PMENT CORPORA	TION	William E. Warner, etux	391313 W.Deed	1973 Sept.	17	10:05	AM	_378 22	Lots 10,11,12, Falcon Add. to Lake Redstone But
AKE REDSTONE DEVELOP	MENT CORPORAT	ION	Thomas H. Hener, etal	391558 Affidavit		26	9:15	AM	378 171	Lot 5 Meadowlark Add. Lake Redstone Sub.
AKE REDSTONE DEVELOP		•	Thomas H. Hener, etux	391559 W. Deed	1973 Sept.	26	9:15	AM	378 172	Lot 5 Meadowlark Add. Lake Redstone Sub., etc.
AKE_REDSTONE_DEVELOPM	MENT CORPORAT	ION	Harry E. Hansen, etal	391675 Affidavit	1973 Oct.	3	9:00		378 234	Lot 89 Goldfinch, Lot 28 Swallow, Lot 22 Jay Add. to Lake Redstone Sub.
AKE REDSTONE DEVELOPM			Harry E. Hansen, etux	391676 W. Deed	1973 Oct.		9:00		378 235	Lot 89 Goldfinch Add. to Lake Redstone Sub.,eto
AKE REDSTONE DEVELOPM	MENT CORP.		Walter E. Kozubal, etal	391677 W. Deed	1973 Oct.			АМ	378 236	Lot 22 Jay Add. Lake Redstone Sub.,
AKE REDSTONE DEVELOPM	ÆNT CORP.	в с в опосняю менятической разментической под достой достой достой достой достой достой достой достой достой д	Ronald J. Walkis, etux	391678 W. Deed	1973 Oct.	2	9:00	AM	378 238	Lot 28 Swallow Add. Lake Redstone Sub., etc.
AKE REDSTONE DEVELOP		an amount and and antitate and antitate are a	Walter M. Malanowski, et	392457	197	3	10:00		379	Lot 67 & 68 Eagle Add. Lake Redstone Sub.
LAKE REDSTONE DEVELO			Walter M. Malanowski, etu	392458	1973		10:00		379 52	Lots 67 & 68 Eagle Add. Lake Redstone Sub., et
LAKE REDSTONE DEVELO	house transferencesconsectuates than included Manhall and anadorous use use or in the	A THE CONTRACTOR AND THE CONTRACT OF A STATE CASES OF THE CASES OF THE CASES OF THE CASES OF THE CASES OF THE CASES OF THE CASES OF THE CASES OF THE CASE OF THE CASE OF THE CASE OF THE CASE OF THE CASE OF THE CASE OF THE CASE OF THE CASE OF THE CASE OF THE CASE OF THE CASE OF THE CASE OF THE CASE OF THE CASE OF THE CASE OF THE CASE OF THE CASE OF THE CASE OF THE CASE OF THE CASE OF THE CASE OF THE CASE OF THE CASE OF THE CASE OF THE CASE OF THE CASE OF THE CASE OF THE CASE OF THE CASE OF THE CASE OF THE CASE OF THE CASE OF THE CASE OF THE CASE OF THE CASE OF THE CASE OF THE CASE OF THE CASE OF THE CASE OF THE CASE OF THE CASE OF THE CASE OF THE CASE OF THE CASE OF THE CASE OF THE CASE OF THE CASE OF THE CASE OF THE CASE OF THE CASE OF THE CASE OF THE CASE OF THE CASE OF THE CASE OF THE CASE OF THE CASE OF THE CASE OF THE CASE OF THE CASE OF THE CASE OF THE CASE OF THE CASE OF THE CASE OF THE CASE OF THE CASE OF THE CASE OF THE CASE OF THE CASE OF THE CASE OF THE CASE OF THE CASE OF THE CASE OF THE CASE OF THE CASE OF THE CASE OF THE CASE OF THE CASE OF THE CASE OF THE CASE OF THE CASE OF THE CASE OF THE CASE OF THE CASE OF THE CASE OF THE CASE OF THE CASE OF THE CASE OF THE CASE OF THE CASE OF THE CASE OF THE CASE OF THE CASE OF THE CASE OF THE CASE OF THE CASE OF THE CASE OF THE CASE OF THE CASE OF THE CASE OF THE CASE OF THE CASE OF THE CASE OF THE CASE OF THE CASE OF THE CASE OF THE CASE OF THE CASE OF THE CASE OF THE CASE OF THE CASE OF THE CASE OF THE CASE OF THE CASE OF THE CASE OF THE CASE OF THE CASE OF THE CASE OF THE CASE OF THE CASE OF THE CASE OF THE CASE OF THE CASE OF THE CASE OF THE CASE OF THE CASE OF THE CASE OF THE CASE OF THE CASE OF THE CASE OF THE CASE OF THE CASE OF THE CASE OF THE CASE OF THE CASE OF THE CASE OF THE CASE OF THE CASE OF THE CASE OF THE CASE OF THE CASE OF THE CASE OF THE CASE OF THE CASE OF THE CASE OF THE CASE OF THE CASE OF THE CASE OF THE CASE OF THE CASE OF THE CASE OF THE CASE OF THE CASE OF THE CASE OF THE CASE OF THE CASE OF THE CASE OF THE CASE OF THE CASE OF THE C	Anthony J. Pienkowski, et	392576	1973		10:00		379 186	
LAKE REDSTONE DEVELO			James V. Cunninghan, etu		1973 Nov.				379 187	
an unit di ai ai u talan de <sup>3</sup> 7 . Annia annia annia annia annia annia annia annia annia annia annia annia annia annia annia annia annia annia annia annia annia annia annia annia annia annia annia annia annia annia annia annia annia annia annia annia annia annia annia annia annia annia annia annia annia annia annia annia annia annia annia annia annia annia annia annia annia annia annia annia annia annia annia annia annia annia annia annia annia annia annia annia annia annia annia annia annia annia annia annia annia annia annia annia annia annia annia annia annia annia annia annia annia annia annia annia annia annia annia annia annia annia annia annia annia annia annia annia annia annia annia annia annia annia annia annia annia annia annia annia annia annia annia annia annia annia annia annia annia annia annia annia annia annia annia annia annia annia annia annia annia annia annia annia annia annia annia annia annia annia annia annia annia annia annia annia annia annia annia annia annia annia annia annia annia annia annia annia annia annia annia annia annia annia annia annia annia annia annia annia annia annia annia annia annia annia annia annia annia annia annia annia annia annia annia annia annia annia annia annia annia annia annia annia annia annia annia annia annia annia annia annia annia annia annia annia annia annia annia annia annia annia annia annia annia annia annia annia annia annia annia annia annia annia annia annia annia annia annia annia annia annia annia annia annia annia annia annia annia annia annia annia annia annia annia annia annia annia annia annia annia annia annia annia annia annia annia annia annia annia annia annia annia annia annia annia annia annia annia annia annia annia annia annia annia annia annia annia annia annia annia annia	arma irra menengananan araar akkabirahnya menenganan menengan si			392578	1973		10:00	i i	379	Lot 1 Eagle Add. to Lake Redstone Sub.
AKE_REDSTONE_DEVELOP	MENT CORP.		Anthony J. Pienkowski, et	392658	Nov. 197	3	_		279	Lot 2, Eagle Add. to Lake Redstone Sub.
KE REDSTONE DEVELOPM	MENT CORP.		Rodger R. Parker, etux  Branigar Lake Properties		Nov. 1973			AM	95 379	Volume 247 of Mortgages on page 579.
AKE REDSTONE DEVELOF	MENT CORP.	TOTALE OF THE PROPERTY CONTRACTOR CONTRACTOR CONTRACTOR CONTRACTOR CONTRACTOR CONTRACTOR CONTRACTOR CONTRACTOR CONTRACTOR CONTRACTOR CONTRACTOR CONTRACTOR CONTRACTOR CONTRACTOR CONTRACTOR CONTRACTOR CONTRACTOR CONTRACTOR CONTRACTOR CONTRACTOR CONTRACTOR CONTRACTOR CONTRACTOR CONTRACTOR CONTRACTOR CONTRACTOR CONTRACTOR CONTRACTOR CONTRACTOR CONTRACTOR CONTRACTOR CONTRACTOR CONTRACTOR CONTRACTOR CONTRACTOR CONTRACTOR CONTRACTOR CONTRACTOR CONTRACTOR CONTRACTOR CONTRACTOR CONTRACTOR CONTRACTOR CONTRACTOR CONTRACTOR CONTRACTOR CONTRACTOR CONTRACTOR CONTRACTOR CONTRACTOR CONTRACTOR CONTRACTOR CONTRACTOR CONTRACTOR CONTRACTOR CONTRACTOR CONTRACTOR CONTRACTOR CONTRACTOR CONTRACTOR CONTRACTOR CONTRACTOR CONTRACTOR CONTRACTOR CONTRACTOR CONTRACTOR CONTRACTOR CONTRACTOR CONTRACTOR CONTRACTOR CONTRACTOR CONTRACTOR CONTRACTOR CONTRACTOR CONTRACTOR CONTRACTOR CONTRACTOR CONTRACTOR CONTRACTOR CONTRACTOR CONTRACTOR CONTRACTOR CONTRACTOR CONTRACTOR CONTRACTOR CONTRACTOR CONTRACTOR CONTRACTOR CONTRACTOR CONTRACTOR CONTRACTOR CONTRACTOR CONTRACTOR CONTRACTOR CONTRACTOR CONTRACTOR CONTRACTOR CONTRACTOR CONTRACTOR CONTRACTOR CONTRACTOR CONTRACTOR CONTRACTOR CONTRACTOR CONTRACTOR CONTRACTOR CONTRACTOR CONTRACTOR CONTRACTOR CONTRACTOR CONTRACTOR CONTRACTOR CONTRACTOR CONTRACTOR CONTRACTOR CONTRACTOR CONTRACTOR CONTRACTOR CONTRACTOR CONTRACTOR CONTRACTOR CONTRACTOR CONTRACTOR CONTRACTOR CONTRACTOR CONTRACTOR CONTRACTOR CONTRACTOR CONTRACTOR CONTRACTOR CONTRACTOR CONTRACTOR CONTRACTOR CONTRACTOR CONTRACTOR CONTRACTOR CONTRACTOR CONTRACTOR CONTRACTOR CONTRACTOR CONTRACTOR CONTRACTOR CONTRACTOR CONTRACTOR CONTRACTOR CONTRACTOR CONTRACTOR CONTRACTOR CONTRACTOR CONTRACTOR CONTRACTOR CONTRACTOR CONTRACTOR CONTRACTOR CONTRACTOR CONTRACTOR CONTRACTOR CONTRACTOR CONTRACTOR CONTRACTOR CONTRACTOR CONTRACTOR CONTRACTOR CONTRACTOR CONTRACTOR CONTRACTOR CONTRACTOR CONTRACTOR CONTRACTOR CONTRACTOR CONTRACTOR CONTRACTOR CONTRACTOR CONTRACTOR CONTRACTOR CONTRACTOR CONTRACTOR CONTRACTOR CONTRACTOR CONTRACTOR CONTRACTOR CONTRACTOR CONTRACTOR CONTR	of Wisconsin, Inc. Branigar Lake Properties	W. Deed . 392880	Dec.	6	10:1	5 AM	425 379	Lot 57 Goldfinch Add. Lake Redstone Sub., etc.
AKE REDSTONE DEVELOF	MENT CORP.	or our commissional case for the dissipation distribution desired and	of Wisconsin, Inc.	W. Deed 393291	Dec.	6	10:15	AM	427 380	Lot 58 Goldfinch Add. Lake Redstone Sub., etc.
AKE REDSTONE DEVELOP	MENT CORP.		H. Nelson Halverson, etal			7	10:5	MA ¢		Lot 37 Goldfinch Add. Lake Redstone Sub.
KE REDSTONE DEVELOP	MENT CORP.	AND THE RESIDENCE AND ADDRESS OF THE PROPERTY OF THE PROPERTY OF THE PROPERTY OF THE PROPERTY OF THE PROPERTY OF THE PROPERTY OF THE PROPERTY OF THE PROPERTY OF THE PROPERTY OF THE PROPERTY OF THE PROPERTY OF THE PROPERTY OF THE PROPERTY OF THE PROPERTY OF THE PROPERTY OF THE PROPERTY OF THE PROPERTY OF THE PROPERTY OF THE PROPERTY OF THE PROPERTY OF THE PROPERTY OF THE PROPERTY OF THE PROPERTY OF THE PROPERTY OF THE PROPERTY OF THE PROPERTY OF THE PROPERTY OF THE PROPERTY OF THE PROPERTY OF THE PROPERTY OF THE PROPERTY OF THE PROPERTY OF THE PROPERTY OF THE PROPERTY OF THE PROPERTY OF THE PROPERTY OF THE PROPERTY OF THE PROPERTY OF THE PROPERTY OF THE PROPERTY OF THE PROPERTY OF THE PROPERTY OF THE PROPERTY OF THE PROPERTY OF THE PROPERTY OF THE PROPERTY OF THE PROPERTY OF THE PROPERTY OF THE PROPERTY OF THE PROPERTY OF THE PROPERTY OF THE PROPERTY OF THE PROPERTY OF THE PROPERTY OF THE PROPERTY OF THE PROPERTY OF THE PROPERTY OF THE PROPERTY OF THE PROPERTY OF THE PROPERTY OF THE PROPERTY OF THE PROPERTY OF THE PROPERTY OF THE PROPERTY OF THE PROPERTY OF THE PROPERTY OF THE PROPERTY OF THE PROPERTY OF THE PROPERTY OF THE PROPERTY OF THE PROPERTY OF THE PROPERTY OF THE PROPERTY OF THE PROPERTY OF THE PROPERTY OF THE PROPERTY OF THE PROPERTY OF THE PROPERTY OF THE PROPERTY OF THE PROPERTY OF THE PROPERTY OF THE PROPERTY OF THE PROPERTY OF THE PROPERTY OF THE PROPERTY OF THE PROPERTY OF THE PROPERTY OF THE PROPERTY OF THE PROPERTY OF THE PROPERTY OF THE PROPERTY OF THE PROPERTY OF THE PROPERTY OF THE PROPERTY OF THE PROPERTY OF THE PROPERTY OF THE PROPERTY OF THE PROPERTY OF THE PROPERTY OF THE PROPERTY OF THE PROPERTY OF THE PROPERTY OF THE PROPERTY OF THE PROPERTY OF THE PROPERTY OF THE PROPERTY OF THE PROPERTY OF THE PROPERTY OF THE PROPERTY OF THE PROPERTY OF THE PROPERTY OF THE PROPERTY OF THE PROPERTY OF THE PROPERTY OF THE PROPERTY OF THE PROPERTY OF THE PROPERTY OF THE PROPERTY OF THE PROPERTY OF THE PROPERTY OF THE PROPERTY OF THE PROPERTY OF THE PROPERTY OF THE PROPERTY OF THE PROPERTY OF THE PROPERTY	H. Nelson Halverson, etw			7	10:50	AM	65 380	Lot 37 Goldfinch Add. to Lake Redstone Sub.,e
KE REDSTONE DEVELOP	MENT CORP.		Clarence Ducat, etal.	Affidavit		16	10:1	AM.	164 380	Lot 17 Canary Add. to Lake Redstone Sub.
KE REDSTONE DEVELOP	MENT_CORP.	ANGER MANAGEMENT AND PROPERTY OF PROPERTY AND PROPERTY AND PROPERTY AND PROPERTY AND PROPERTY AND PROPERTY AND PROPERTY AND PROPERTY AND PROPERTY AND PROPERTY AND PROPERTY AND PROPERTY AND PROPERTY AND PROPERTY AND PROPERTY AND PROPERTY AND PROPERTY AND PROPERTY AND PROPERTY AND PROPERTY AND PROPERTY AND PROPERTY AND PROPERTY AND PROPERTY AND PROPERTY AND PROPERTY AND PROPERTY AND PROPERTY AND PROPERTY AND PROPERTY AND PROPERTY AND PROPERTY AND PROPERTY AND PROPERTY AND PROPERTY AND PROPERTY AND PROPERTY AND PROPERTY AND PROPERTY AND PROPERTY AND PROPERTY AND PROPERTY AND PROPERTY AND PROPERTY AND PROPERTY AND PROPERTY AND PROPERTY AND PROPERTY AND PROPERTY AND PROPERTY AND PROPERTY AND PROPERTY AND PROPERTY AND PROPERTY AND PROPERTY AND PROPERTY AND PROPERTY AND PROPERTY AND PROPERTY AND PROPERTY AND PROPERTY AND PROPERTY AND PROPERTY AND PROPERTY AND PROPERTY AND PROPERTY AND PROPERTY AND PROPERTY AND PROPERTY AND PROPERTY AND PROPERTY AND PROPERTY AND PROPERTY AND PROPERTY AND PROPERTY AND PROPERTY AND PROPERTY AND PROPERTY AND PROPERTY AND PROPERTY AND PROPERTY AND PROPERTY AND PROPERTY AND PROPERTY AND PROPERTY AND PROPERTY AND PROPERTY AND PROPERTY AND PROPERTY AND PROPERTY AND PROPERTY AND PROPERTY AND PROPERTY AND PROPERTY AND PROPERTY AND PROPERTY AND PROPERTY AND PROPERTY AND PROPERTY AND PROPERTY AND PROPERTY AND PROPERTY AND PROPERTY AND PROPERTY AND PROPERTY AND PROPERTY AND PROPERTY AND PROPERTY AND PROPERTY AND PROPERTY AND PROPERTY AND PROPERTY AND PROPERTY AND PROPERTY AND PROPERTY AND PROPERTY AND PROPERTY AND PROPERTY AND PROPERTY AND PROPERTY AND PROPERTY AND PROPERTY AND PROPERTY AND PROPERTY AND PROPERTY AND PROPERTY AND PROPERTY AND PROPERTY AND PROPERTY AND PROPERTY AND PROPERTY AND PROPERTY AND PROPERTY AND PROPERTY AND PROPERTY AND PROPERTY AND PROPERTY AND PROPERTY AND PROPERTY AND PROPERTY AND PROPERTY AND PROPERTY AND PROPERTY AND PROPERTY AND PROPERTY AND PROPERTY AND PROPERTY AND PROPERTY AND PROPERTY AND PROPERTY AND PROPERTY AND PROPERTY AND PROPERTY AND PROPERTY AND PROPERTY AN	Clarence Ducat, etux	393432 W. Deed 393845			10:15	АМ	165 380	Lot 17 Canary Add. to Lake Redstone Sub.
KE REDSTONE DEVELO	MENT CORP.	- ANNONAMENOPERIORENMANIAMONIAMONIAMONIAMON POR PROTESTA PROTESTA POR PROTESTA POR PROTESTA POR PROTESTA POR P	Frank P. Aulert, etal	Affidavit	Feb.		10:05	MA	521 380	Lot 17 Quail Addition Lake Redstone Sub.
KE REDSTONE DEVELOP	MENT CORP.	ANTA ATT ANTE ACCOUNTS OF THE STATE OF THE STATE OF THE STATE OF THE STATE OF THE STATE OF THE STATE OF THE STATE OF THE STATE OF THE STATE OF THE STATE OF THE STATE OF THE STATE OF THE STATE OF THE STATE OF THE STATE OF THE STATE OF THE STATE OF THE STATE OF THE STATE OF THE STATE OF THE STATE OF THE STATE OF THE STATE OF THE STATE OF THE STATE OF THE STATE OF THE STATE OF THE STATE OF THE STATE OF THE STATE OF THE STATE OF THE STATE OF THE STATE OF THE STATE OF THE STATE OF THE STATE OF THE STATE OF THE STATE OF THE STATE OF THE STATE OF THE STATE OF THE STATE OF THE STATE OF THE STATE OF THE STATE OF THE STATE OF THE STATE OF THE STATE OF THE STATE OF THE STATE OF THE STATE OF THE STATE OF THE STATE OF THE STATE OF THE STATE OF THE STATE OF THE STATE OF THE STATE OF THE STATE OF THE STATE OF THE STATE OF THE STATE OF THE STATE OF THE STATE OF THE STATE OF THE STATE OF THE STATE OF THE STATE OF THE STATE OF THE STATE OF THE STATE OF THE STATE OF THE STATE OF THE STATE OF THE STATE OF THE STATE OF THE STATE OF THE STATE OF THE STATE OF THE STATE OF THE STATE OF THE STATE OF THE STATE OF THE STATE OF THE STATE OF THE STATE OF THE STATE OF THE STATE OF THE STATE OF THE STATE OF THE STATE OF THE STATE OF THE STATE OF THE STATE OF THE STATE OF THE STATE OF THE STATE OF THE STATE OF THE STATE OF THE STATE OF THE STATE OF THE STATE OF THE STATE OF THE STATE OF THE STATE OF THE STATE OF THE STATE OF THE STATE OF THE STATE OF THE STATE OF THE STATE OF THE STATE OF THE STATE OF THE STATE OF THE STATE OF THE STATE OF THE STATE OF THE STATE OF THE STATE OF THE STATE OF THE STATE OF THE STATE OF THE STATE OF THE STATE OF THE STATE OF THE STATE OF THE STATE OF THE STATE OF THE STATE OF THE STATE OF THE STATE OF THE STATE OF THE STATE OF THE STATE OF THE STATE OF THE STATE OF THE STATE OF THE STATE OF THE STATE OF THE STATE OF THE STATE OF THE STATE OF THE STATE OF THE STATE OF THE STATE OF THE STATE OF THE STATE OF THE STATE OF THE STATE OF THE STATE OF THE STATE OF THE STATE OF THE STATE OF THE STATE OF THE STATE OF THE S	Frank R. Aulert, etux	393846 W. Deed		. 2	10:0	5 A1	522	Lot 17 Quail Add. to Lake Redstone Sub., etc.
KE REDSTONE DEVELORM	ENT CORP.	THE REST OF THE PROPERTY OF THE PROPERTY OF THE PROPERTY OF THE PROPERTY OF THE PROPERTY OF THE PROPERTY OF THE PROPERTY OF THE PROPERTY OF THE PROPERTY OF THE PROPERTY OF THE PROPERTY OF THE PROPERTY OF THE PROPERTY OF THE PROPERTY OF THE PROPERTY OF THE PROPERTY OF THE PROPERTY OF THE PROPERTY OF THE PROPERTY OF THE PROPERTY OF THE PROPERTY OF THE PROPERTY OF THE PROPERTY OF THE PROPERTY OF THE PROPERTY OF THE PROPERTY OF THE PROPERTY OF THE PROPERTY OF THE PROPERTY OF THE PROPERTY OF THE PROPERTY OF THE PROPERTY OF THE PROPERTY OF THE PROPERTY OF THE PROPERTY OF THE PROPERTY OF THE PROPERTY OF THE PROPERTY OF THE PROPERTY OF THE PROPERTY OF THE PROPERTY OF THE PROPERTY OF THE PROPERTY OF THE PROPERTY OF THE PROPERTY OF THE PROPERTY OF THE PROPERTY OF THE PROPERTY OF THE PROPERTY OF THE PROPERTY OF THE PROPERTY OF THE PROPERTY OF THE PROPERTY OF THE PROPERTY OF THE PROPERTY OF THE PROPERTY OF THE PROPERTY OF THE PROPERTY OF THE PROPERTY OF THE PROPERTY OF THE PROPERTY OF THE PROPERTY OF THE PROPERTY OF THE PROPERTY OF THE PROPERTY OF THE PROPERTY OF THE PROPERTY OF THE PROPERTY OF THE PROPERTY OF THE PROPERTY OF THE PROPERTY OF THE PROPERTY OF THE PROPERTY OF THE PROPERTY OF THE PROPERTY OF THE PROPERTY OF THE PROPERTY OF THE PROPERTY OF THE PROPERTY OF THE PROPERTY OF THE PROPERTY OF THE PROPERTY OF THE PROPERTY OF THE PROPERTY OF THE PROPERTY OF THE PROPERTY OF THE PROPERTY OF THE PROPERTY OF THE PROPERTY OF THE PROPERTY OF THE PROPERTY OF THE PROPERTY OF THE PROPERTY OF THE PROPERTY OF THE PROPERTY OF THE PROPERTY OF THE PROPERTY OF THE PROPERTY OF THE PROPERTY OF THE PROPERTY OF THE PROPERTY OF THE PROPERTY OF THE PROPERTY OF THE PROPERTY OF THE PROPERTY OF THE PROPERTY OF THE PROPERTY OF THE PROPERTY OF THE PROPERTY OF THE PROPERTY OF THE PROPERTY OF THE PROPERTY OF THE PROPERTY OF THE PROPERTY OF THE PROPERTY OF THE PROPERTY OF THE PROPERTY OF THE PROPERTY OF THE PROPERTY OF THE PROPERTY OF THE PROPERTY OF THE PROPERTY OF THE PROPERTY OF THE PROPERTY OF THE PROPERTY OF THE PROPERTY OF THE PROPERTY OF TH	Richard D. Loehndorf, et		1974 Mar.	֓֡֡֞֜֞֜֜֞֜֞֜֜֞֜֡֡֓֓֓֡֡֞֜֜֡֡֡֡֡֡֡֡֡֡֡֡֡֡	12:4	5 PM	380 688	Lot 3 Goldfinch Add. to Lake Redstone Sub.
KE REDSTONE DEVELORM	ENT CORP.		Richard D. Doehndorf, et			11	12:45	PM	380 689	Lot 3 Goldfinch Add. to Lake Redstone Sub.
KE REDSTONE DEVELORM	ENT CORP.	. /	Ronald J. Brown, etal	394444 Affidavit	1974 Mar.	29	10:25	AM	381 244	Lot 15 Meadowlark Add. to Lake Redstone Sub.
AKE REDSTONE DEVELOR	PMENT CORP.		Ronald J. Brown, etal	394445 W. Deed		29	10:25	AM	381 245	Lot 15 Meadowlark Add. to Lake Redstone Sub.,et
KE REDSTONE DEVELOP	MENT CORP.	AND MANAGES AND THE OF SALESSEE F. PERSONNELL STATES AND STREET, SALESSEE	Joseph C. Balicek, etal	395071 W. Deed	1974 May	2	10:00	AM	381	
KE REDSTONE DEVELOP		e magas es est des est est en commissional est est est est est est est est est est	Joseph C. Balicek, etal	395072	1974	+	10:00		381	Lot 27 Mockingbird Add. to Lake Redstone Sub.
KE REDSTONE DEVELOP		The later is a sum of the second second second second second second second second second second second second second second second second second second second second second second second second second second second second second second second second second second second second second second second second second second second second second second second second second second second second second second second second second second second second second second second second second second second second second second second second second second second second second second second second second second second second second second second second second second second second second second second second second second second second second second second second second second second second second second second second second second second second second second second second second second second second second second second second second second second second second second second second second second second second second second second second second second second second second second second second second second second second second second second second second second second second second second second second second second second second second second second second second second second second second second second second second second second second second second second second second second second second second second second second second second second second second second second second second second second second second second second second second second second second second second second second second second second second second second second second second second second second second second second second second second second second second second second second second second second second second second second second second second second second second second second second second second second second second second second second second second second second second second second second second second second second second second second second seco	Lorraine J. Hackman, e	395264	1974		10:25		382	Lot 17 Grouse Addition and Lot 14 Bunting Add Lake Redstone Sub.
KE REDSTONE DEVELOP			Wesley L. Brown, etux	395265 W. Deed	1974 May 1		10:25		382	Lot 14 Bunting Add. to Lake Redstone Sub.,etc.
KE_REDSTONE DEVELOR		THE MES MANAGEMENT OF ECONOMISSION PROPERTY STATES AND AND ANALYSIS OF THE	John W. Burgess, etux	395266	1974		10:25	Ī .	382 157	Lot 17 Grouse Add. to Lake Redstone Sub., etc.
AKE REDSTONE DEVELOP		NATIONAL S	Murphy P. Stanton, eta.	395853	1974	+		15 A	382	
THE RESIDENCE AND REPORT OF ADDRESS OF THE PARTY OF THE PARTY OF THE PARTY OF THE PARTY OF THE PARTY OF THE PARTY OF THE PARTY OF THE PARTY OF THE PARTY OF THE PARTY OF THE PARTY OF THE PARTY OF THE PARTY OF THE PARTY OF THE PARTY OF THE PARTY OF THE PARTY OF THE PARTY OF THE PARTY OF THE PARTY OF THE PARTY OF THE PARTY OF THE PARTY OF THE PARTY OF THE PARTY OF THE PARTY OF THE PARTY OF THE PARTY OF THE PARTY OF THE PARTY OF THE PARTY OF THE PARTY OF THE PARTY OF THE PARTY OF THE PARTY OF THE PARTY OF THE PARTY OF THE PARTY OF THE PARTY OF THE PARTY OF THE PARTY OF THE PARTY OF THE PARTY OF THE PARTY OF THE PARTY OF THE PARTY OF THE PARTY OF THE PARTY OF THE PARTY OF THE PARTY OF THE PARTY OF THE PARTY OF THE PARTY OF THE PARTY OF THE PARTY OF THE PARTY OF THE PARTY OF THE PARTY OF THE PARTY OF THE PARTY OF THE PARTY OF THE PARTY OF THE PARTY OF THE PARTY OF THE PARTY OF THE PARTY OF THE PARTY OF THE PARTY OF THE PARTY OF THE PARTY OF THE PARTY OF THE PARTY OF THE PARTY OF THE PARTY OF THE PARTY OF THE PARTY OF THE PARTY OF THE PARTY OF THE PARTY OF THE PARTY OF THE PARTY OF THE PARTY OF THE PARTY OF THE PARTY OF THE PARTY OF THE PARTY OF THE PARTY OF THE PARTY OF THE PARTY OF THE PARTY OF THE PARTY OF THE PARTY OF THE PARTY OF THE PARTY OF THE PARTY OF THE PARTY OF THE PARTY OF THE PARTY OF THE PARTY OF THE PARTY OF THE PARTY OF THE PARTY OF THE PARTY OF THE PARTY OF THE PARTY OF THE PARTY OF THE PARTY OF THE PARTY OF THE PARTY OF THE PARTY OF THE PARTY OF THE PARTY OF THE PARTY OF THE PARTY OF THE PARTY OF THE PARTY OF THE PARTY OF THE PARTY OF THE PARTY OF THE PARTY OF THE PARTY OF THE PARTY OF THE PARTY OF THE PARTY OF THE PARTY OF THE PARTY OF THE PARTY OF THE PARTY OF THE PARTY OF THE PARTY OF THE PARTY OF THE PARTY OF THE PARTY OF THE PARTY OF THE PARTY OF THE PARTY OF THE PARTY OF THE PARTY OF THE PARTY OF THE PARTY OF THE PARTY OF THE PARTY OF THE PARTY OF THE PARTY OF THE PARTY OF THE PARTY OF THE PARTY OF THE PARTY OF THE PARTY OF THE PARTY OF THE PARTY OF THE PARTY OF THE PARTY OF THE PARTY OF THE P				395854	1974			1	382 717	Lot 10 Quail Add. to Lake Redstone Sub.
E REDSTONE DEVELOPM			Murphy P. Stanton, etux	W. Deed 396650	1974		10:15		383	11.1.1.1.1.1.1.1.1.1.1.1.1.1.1.1.1.1.1
KE REDSTONE DEVELOP			Robert O. Kasten, etal	Affidavit 396651 W. Deed	July 1974 July		·		383	
KE REDSTONE DEVELOP		· · · · · · · · · · · · · · · · · · ·	Robert O. Kasten, etux	397959	1974		10:30	l"	385	Lot 18 Quail Add. to Lake Redstone Sub., etc. Lot 55 Falcon Add. and Lot 56 Falcon Add. to
KE_REDSTONE_DEVELOP	MENT CORP.	THE REPORT OF THE PROPERTY OF THE PROPERTY OF THE PROPERTY OF THE PROPERTY OF THE PROPERTY OF THE PROPERTY OF THE PROPERTY OF THE PROPERTY OF THE PROPERTY OF THE PROPERTY OF THE PROPERTY OF THE PROPERTY OF THE PROPERTY OF THE PROPERTY OF THE PROPERTY OF THE PROPERTY OF THE PROPERTY OF THE PROPERTY OF THE PROPERTY OF THE PROPERTY OF THE PROPERTY OF THE PROPERTY OF THE PROPERTY OF THE PROPERTY OF THE PROPERTY OF THE PROPERTY OF THE PROPERTY OF THE PROPERTY OF THE PROPERTY OF THE PROPERTY OF THE PROPERTY OF THE PROPERTY OF THE PROPERTY OF THE PROPERTY OF THE PROPERTY OF THE PROPERTY OF THE PROPERTY OF THE PROPERTY OF THE PROPERTY OF THE PROPERTY OF THE PROPERTY OF THE PROPERTY OF THE PROPERTY OF THE PROPERTY OF THE PROPERTY OF THE PROPERTY OF THE PROPERTY OF THE PROPERTY OF THE PROPERTY OF THE PROPERTY OF THE PROPERTY OF THE PROPERTY OF THE PROPERTY OF THE PROPERTY OF THE PROPERTY OF THE PROPERTY OF THE PROPERTY OF THE PROPERTY OF THE PROPERTY OF THE PROPERTY OF THE PROPERTY OF THE PROPERTY OF THE PROPERTY OF THE PROPERTY OF THE PROPERTY OF THE PROPERTY OF THE PROPERTY OF THE PROPERTY OF THE PROPERTY OF THE PROPERTY OF THE PROPERTY OF THE PROPERTY OF THE PROPERTY OF THE PROPERTY OF THE PROPERTY OF THE PROPERTY OF THE PROPERTY OF THE PROPERTY OF THE PROPERTY OF THE PROPERTY OF THE PROPERTY OF THE PROPERTY OF THE PROPERTY OF THE PROPERTY OF THE PROPERTY OF THE PROPERTY OF THE PROPERTY OF THE PROPERTY OF THE PROPERTY OF THE PROPERTY OF THE PROPERTY OF THE PROPERTY OF THE PROPERTY OF THE PROPERTY OF THE PROPERTY OF THE PROPERTY OF THE PROPERTY OF THE PROPERTY OF THE PROPERTY OF THE PROPERTY OF THE PROPERTY OF THE PROPERTY OF THE PROPERTY OF THE PROPERTY OF THE PROPERTY OF THE PROPERTY OF THE PROPERTY OF THE PROPERTY OF THE PROPERTY OF THE PROPERTY OF THE PROPERTY OF THE PROPERTY OF THE PROPERTY OF THE PROPERTY OF THE PROPERTY OF THE PROPERTY OF THE PROPERTY OF THE PROPERTY OF THE PROPERTY OF THE PROPERTY OF THE PROPERTY OF THE PROPERTY OF THE PROPERTY OF THE PROPERTY OF THE PROPERTY OF THE PROPERTY OF THE PROPERTY OF	Samuel G. Goldman, etal	Affidavit 397960	0ct. 1974		10:30		385	Lake Redstone Sub.
KE REDSTONE DEVELOP	MENT CORP.	Partitions and another the second of the second of the second of the second of the second of the second of the second of the second of the second of the second of the second of the second of the second of the second of the second of the second of the second of the second of the second of the second of the second of the second of the second of the second of the second of the second of the second of the second of the second of the second of the second of the second of the second of the second of the second of the second of the second of the second of the second of the second of the second of the second of the second of the second of the second of the second of the second of the second of the second of the second of the second of the second of the second of the second of the second of the second of the second of the second of the second of the second of the second of the second of the second of the second of the second of the second of the second of the second of the second of the second of the second of the second of the second of the second of the second of the second of the second of the second of the second of the second of the second of the second of the second of the second of the second of the second of the second of the second of the second of the second of the second of the second of the second of the second of the second of the second of the second of the second of the second of the second of the second of the second of the second of the second of the second of the second of the second of the second of the second of the second of the second of the second of the second of the second of the second of the second of the second of the second of the second of the second of the second of the second of the second of the second of the second of the second of the second of the second of the second of the second of the second of the second of the second of the second of the second of the second of the second of the second of the second of the second of the second of the second of the second of the second of the sec	General Realty Corporation	n W. Deed 397961	0ct. 1974	4	10:30	AM	385	Lot 55 Falcon Add. to Lake Redstone Sub., etc.
AKE REDSTONE DEVELO	PMENT CORP.	e man man annel mal malarmet representation e see ser . F. 2 generalisme sanneller see see	General Realty Corporation	n W. Deed 398018	Oct. 1974	4_	10:30	AM	385	Lot 56 Falcon Add. to Lake Redstone Sub., etc.
AKE REDSTONE DEVELO	PMENT CORP.		Raymond E. Goodman, etal		Oct.		10:30	AM	61 385	Lot 7 Tanager Add. to Lake Redstone Sub.
AKE REDSTONE DEVELO	PMENT CORP.		Raymond E. Goodman, etux	MANAGEMENT TO ME TO A STATE OF THE PARTY OF THE PARTY OF THE PARTY OF THE PARTY OF THE PARTY OF THE PARTY OF THE PARTY OF THE PARTY OF THE PARTY OF THE PARTY OF THE PARTY OF THE PARTY OF THE PARTY OF THE PARTY OF THE PARTY OF THE PARTY OF THE PARTY OF THE PARTY OF THE PARTY OF THE PARTY OF THE PARTY OF THE PARTY OF THE PARTY OF THE PARTY OF THE PARTY OF THE PARTY OF THE PARTY OF THE PARTY OF THE PARTY OF THE PARTY OF THE PARTY OF THE PARTY OF THE PARTY OF THE PARTY OF THE PARTY OF THE PARTY OF THE PARTY OF THE PARTY OF THE PARTY OF THE PARTY OF THE PARTY OF THE PARTY OF THE PARTY OF THE PARTY OF THE PARTY OF THE PARTY OF THE PARTY OF THE PARTY OF THE PARTY OF THE PARTY OF THE PARTY OF THE PARTY OF THE PARTY OF THE PARTY OF THE PARTY OF THE PARTY OF THE PARTY OF THE PARTY OF THE PARTY OF THE PARTY OF THE PARTY OF THE PARTY OF THE PARTY OF THE PARTY OF THE PARTY OF THE PARTY OF THE PARTY OF THE PARTY OF THE PARTY OF THE PARTY OF THE PARTY OF THE PARTY OF THE PARTY OF THE PARTY OF THE PARTY OF THE PARTY OF THE PARTY OF THE PARTY OF THE PARTY OF THE PARTY OF THE PARTY OF THE PARTY OF THE PARTY OF THE PARTY OF THE PARTY OF THE PARTY OF THE PARTY OF THE PARTY OF THE PARTY OF THE PARTY OF THE PARTY OF THE PARTY OF THE PARTY OF THE PARTY OF THE PARTY OF THE PARTY OF THE PARTY OF THE PARTY OF THE PARTY OF THE PARTY OF THE PARTY OF THE PARTY OF THE PARTY OF THE PARTY OF THE PARTY OF THE PARTY OF THE PARTY OF THE PARTY OF THE PARTY OF THE PARTY OF THE PARTY OF THE PARTY OF THE PARTY OF THE PARTY OF THE PARTY OF THE PARTY OF THE PARTY OF THE PARTY OF THE PARTY OF THE PARTY OF THE PARTY OF THE PARTY OF THE PARTY OF THE PARTY OF THE PARTY OF THE PARTY OF THE PARTY OF THE PARTY OF THE PARTY OF THE PARTY OF THE PARTY OF THE PARTY OF THE PARTY OF THE PARTY OF THE PARTY OF THE PARTY OF THE PARTY OF THE PARTY OF THE PARTY OF THE PARTY OF THE PARTY OF THE PARTY OF THE PARTY OF THE PARTY OF THE PARTY OF THE PARTY OF THE PARTY OF THE PARTY OF THE PARTY OF THE PARTY OF THE PARTY OF THE PARTY OF THE PARTY OF THE PARTY OF THE PARTY OF		8	10:30	AM.		Lot 7 Tanager Add. to Lake Redstone Sub.
AKE_REDSTONE_DEVELOE	PMENT_CORP.	a a s s, a successions consistent was up us .	Royal V. Flyte, etal	Affidavit	Feb		8:30	AM	730 386	Lot 31 Chickadee Add. to Lake Redstone Sub.
AKE REDSTONE DEVELO	PMENT CORP.	· M · M · C · C · C · M · C · M · C · M · C · C	Royal V. Flyte, etux	399786 W. Deed		18	8:30	MA	731 387	Lot 31 Chickadee Add. to Lake Redstone Sub.,et
KE REDSTONE DEVELOPM	ENT CORP.	- mandale ( = _ mai _ mai _ mai _ mai _ mai _ mandale _ mai _ mai _ mai _ mai _ mai _ mai _ mai _ mai _ mai _ mai _ mai _ mai _ mai _ mai _ mai _ mai _ mai _ mai _ mai _ mai _ mai _ mai _ mai _ mai _ mai _ mai _ mai _ mai _ mai _ mai _ mai _ mai _ mai _ mai _ mai _ mai _ mai _ mai _ mai _ mai _ mai _ mai _ mai _ mai _ mai _ mai _ mai _ mai _ mai _ mai _ mai _ mai _ mai _ mai _ mai _ mai _ mai _ mai _ mai _ mai _ mai _ mai _ mai _ mai _ mai _ mai _ mai _ mai _ mai _ mai _ mai _ mai _ mai _ mai _ mai _ mai _ mai _ mai _ mai _ mai _ mai _ mai _ mai _ mai _ mai _ mai _ mai _ mai _ mai _ mai _ mai _ mai _ mai _ mai _ mai _ mai _ mai _ mai _ mai _ mai _ mai _ mai _ mai _ mai _ mai _ mai _ mai _ mai _ mai _ mai _ mai _ mai _ mai _ mai _ mai _ mai _ mai _ mai _ mai _ mai _ mai _ mai _ mai _ mai _ mai _ mai _ mai _ mai _ mai _ mai _ mai _ mai _ mai _ mai _ mai _ mai _ mai _ mai _ mai _ mai _ mai _ mai _ mai _ mai _ mai _ mai _ mai _ mai _ mai _ mai _ mai _ mai _ mai _ mai _ mai _ mai _ mai _ mai _ mai _ mai _ mai _ mai _ mai _ mai _ mai _ mai _ mai _ mai _ mai _ mai _ mai _ mai _ mai _ mai _ mai _ mai _ mai _ mai _ mai _ mai _ mai _ mai _ mai _ mai _ mai _ mai _ mai _ mai _ mai _ mai _ mai _ mai _ mai _ mai _ mai _ mai _ mai _ mai _ mai _ mai _ mai _ mai _ mai _ mai _ mai _ mai _ mai _ mai _ mai _ mai _ mai _ mai _ mai _ mai _ mai _ mai _ mai _ mai _ mai _ mai _ mai _ mai _ mai _ mai _ mai _ mai _ mai _ mai _ mai _ mai _ mai _ mai _ mai _ mai _ mai _ mai _ mai _ mai _ mai _ mai _ mai _ mai _ mai _ mai _ mai _ mai _ mai _ mai _ mai _ mai _ mai _ mai _ mai _ mai _ mai _ mai _ mai _ mai _ mai _ mai _ mai _ mai _ mai _ mai _ mai _ mai _ mai _ mai _ mai _ mai _ mai _ mai _ mai _ mai _ mai _ mai _ mai _ mai _ mai _ mai _ mai _ mai _ mai _ mai _ mai _ mai _ mai _ mai _ mai _ mai _ mai _ mai _ mai _ mai _ mai _ mai _ mai _ mai _ mai _ mai _ mai _ mai _ mai _ mai _ mai _ mai _ mai _ mai _ mai _ mai _ mai _ mai _ mai _ mai _ mai _ mai _ mai _ mai _ mai _ mai _ mai _ mai _ mai _ mai _ mai _ mai _ mai _ mai _ mai _ mai _ mai _ mai	Roy W. Palmer	400212 W. Deed	1975 Mar.		10:1	рам		Lots 16,17,18 Martin Add. to Lake Redstone Sub. Lot 11 Bob-O-Link Add. & Lot 7 Owl Addition to
KE REDSTONE DEVELOPM	ÆNT_CORP.		Roy W. Palmer, etal	401186 Affidavit	1975 May		10:4	O_AM	_273	Lot 11 Bob-O-Link Add. & Lot 7 Owl Addition to Lake Redstone Sub.
AKE REDSTONE <b>DE</b> VELO	PMENT CORP.	· mo-no morning commission between the commission of the second	Roy W. Palmer	401187 W.Deed		22	10:40	AM	388 274	Lot 7 Owl Add. to Lake Redstone Sub.,etc.
AKE REDSTONE DEVELOE	PMENT CORP.		Roy W. Palmer	401188 W.Deed	1975 May	22	10:4	AM	388 275	Lot 11 Bob-O-Link Add. to Lake Redstone Sub.,

H.C.Miller Company

160-HH > DOCATE NAME BY REFERENCE TO B	GENERAL SEYTABLE IN FRONT OF THIS SECTION.	INDLX	GIVE	-11 N	IOK											
FAULTLESS RECORD INDEX		n .	1													
GRANTOR  SURNAME GIVEN NAMES GIVEN NAMES A TO K L TO Z	GRANTEE	1. NO. OF INSTRUMENT 2. KIND OF INSTRUMENT	[ <del></del>	OF F	HOUR	PART OF DAY	1. BOOK 2. PAGE	DESCRIPTION OF LANDS								
SURNAME GIVEN NAMES A TO K L TO Z			MONTH	221	HOOK	OF DAY										
LAKE REDSTONE DEVELOPMENT CORPORATION .	Harry T. Drayson .	402656 W.Deed	1975	20	.9:00	ΔΜ	.389	Lot 59, Cardinal Add. Lake Redstone Sub., etc. Lot 3, Catbird Add. Lake Redstone Sub., etc.								
	Ralph D. Visk, etal	403187	1975				390	l								
LAKE REDSTONE DEVELOPMENT CORPORATION		Affidavit 403188	1975		10:00		371 390	Lot 47, Lake Redstone Sub. (Original)								
LAKE REDSTONE DEVELOPMENT CORPORATION,	Ralph D. Visk, etux	W.Deed 404430	Sep. 1975	18	10:00	MM_	372 391	Lot 47, Lake Redstone Sub. (Original)								
LAKE REDSTONE DEVELOPMENT CORPORATION	Charles Bemos, etal	Affidavit	Nov	24	10:2	AM	437	Lots 56,57,58,59 Bunting Add.								
AKE REDSTONE DEVELORMENT CORP.	Charles R. Bemos, etal	404431 W. Deed	1975 Nov	24	10:25	AM.	39 <u>1</u> 438	Lots 56,57,58,59 Bunting Add. Lake RedstoneSub.,etc.								
	Edward A. Witkowski, etal	405945 Affidavit	1976 Feb		10:0	DOΔM		Lot_4 Lake Redstone(Orig.)								
AKE REDSTONE DEVELOPMENT CORP.		405946			10:0											
AKE REDSTONE DEVELOPMENT CORP.	Edward A. Witkowski, etu							Lot 4 Of Lake Redstone (Orig) Sub. Lot 8 Catbird Add. and Lot 5 Heron Add. Lake								
AKE REDSTONE DEVELOPMENT CORP.	James C. Springer, etal	407349 Affidavit			10:00			Redstone Sub.								
AKE REDSTONE DEVELOPMENT CORP.	James C. Springer	407350 W. Deed			10:00			Lot 8 Catbird Add. Lake Redstone Sub., etc.								
AKE REDSTONE DEVELOPMENT CORP.	James C. Springer:	407351 W. Deed	1976 May	14	10:00	ΑM	103	Lot 5 Heron Add. Lake Redstone Sub., etc.								
		407984 Affidavit			10:00	-		•								
LAKE REDSTONE DEVELOPMENT CORP.	Chester L. Orcutt, eta.	407985	1976	6			104	Lot 6 Oriole Add. Lake Redstone Sub.								
AKE REDSTONE DEVELOPMENT CORP.	Chester L. Orcutt, etux	W. Deed 411926	Jun 1976	1	10:00	AM C	124 110	Lot 6 OrioleAdd. Lake Redstone Sub.  Pt: NEHNEL SELNEL Sec. 12, T13N, R3E, Tn. LaValle W								
AKE REDSTONE DEVELOPMENT CORP.	Donald L. Mulock, etal	W. Deed	Dec.	21	8:30	AM	90	Pt: $NE_{\uparrow}^{\perp}NE_{\downarrow}^{\perp}$ , $SE_{\uparrow}^{\perp}NE_{\downarrow}^{\perp}$ Sec. 12, T13N, R3E, Tn. Lavalle W. $NW_{\downarrow}^{\perp}NW_{\downarrow}^{\perp}$ , $NE_{\downarrow}^{\perp}NW_{\downarrow}^{\perp}$ , $SW_{\downarrow}^{\perp}NW_{\downarrow}^{\perp}$ , $SW_{\downarrow}^{\perp}NE_{\downarrow}^{\perp}$ Sec. 7, T13N, R41								
LAKE REDSTONE DEVELOPMENT CORP.	Regis A. Balkey, etal	412320 Affidavit	1977 Jan.	10	10:15	AM	110 627	Lot 21 Kingfisher Add.								
LAKE REDSTONE DEVELOPMENT CORP.	Evelyn C. Balkey	412321 W. Deed	1977	1	10:15		110	Lot 21 Kingfisher Add. Lake Redstone Sub.								
	:	412960	197	7			111	Pt: NWLSWL Sec. 1, T13N, R3E; Pt: NELSWL Sec. 14,								
LAKE REDSTONE DEVELOPMENT_CORPORATION	Township of LaValle	Q.C.Deed	Feb.	16	11:07			Tl3N, R3E, etc.								
LAKE REDSTONE DEVELOPMENT CORP.	Victor Safran, etux	413023 W. Deed			10:00		674	Lot 2 Canary Add. Lake Redstone Sub.								
LAKE REDSTONE DEVELOPMENT CORP.	Donald E. Smith, etux	416214 Q.C.Deed			10:00	AM	920 920	Pt: SWHNEH, SEHNWH, NEHNWH and NWHNEH Sec. 14, T13N, R3E, Tn. LaValle								
LAKE REDSTONE DEVELOPMENT CORP.	Donald E. Smith, dux	421645 Q.C.Deed	1978 Mar.	3 7	9:45	AM	1 125	Town of Lavalld								
		428224		I	11:00		135	Pt: SW LNEL, SELNWL, NELNWL & NWLNEL Sec. 14, T13N, RBE Lot 2 Cert. Surv. 46; Lot 17 Eagle Add.; Lot 36 Swallo Add; Lots 37 & 38 Swallow Add. Lake Redstone Sub., etc.								
AKE REDSTONE DEVELOPMENT CORP	Roy W. Palmer	W. Deed	Dec.		11:00	AM	231	Add; Lots 37 & 38 Swallow Add. Lake Redstone Sub., etc.								
			<b></b>													
		And the fact of the state of the state of the state of the state of the state of the state of the state of the state of the state of the state of the state of the state of the state of the state of the state of the state of the state of the state of the state of the state of the state of the state of the state of the state of the state of the state of the state of the state of the state of the state of the state of the state of the state of the state of the state of the state of the state of the state of the state of the state of the state of the state of the state of the state of the state of the state of the state of the state of the state of the state of the state of the state of the state of the state of the state of the state of the state of the state of the state of the state of the state of the state of the state of the state of the state of the state of the state of the state of the state of the state of the state of the state of the state of the state of the state of the state of the state of the state of the state of the state of the state of the state of the state of the state of the state of the state of the state of the state of the state of the state of the state of the state of the state of the state of the state of the state of the state of the state of the state of the state of the state of the state of the state of the state of the state of the state of the state of the state of the state of the state of the state of the state of the state of the state of the state of the state of the state of the state of the state of the state of the state of the state of the state of the state of the state of the state of the state of the state of the state of the state of the state of the state of the state of the state of the state of the state of the state of the state of the state of the state of the state of the state of the state of the state of the state of the state of the state of the state of the state of the state of the state of the state of the state of the state of the state of the state of th														
			<u> </u>			·	 									
		A ANTHONIS CONTRACT MINER IN ANTHONIS OF MINE AND ANY ANY ANY ANY ANY AND AND														
							-									
						. :										
		,														
		And attention pair space company communication control control control control control control control control control control control control control control control control control control control control control control control control control control control control control control control control control control control control control control control control control control control control control control control control control control control control control control control control control control control control control control control control control control control control control control control control control control control control control control control control control control control control control control control control control control control control control control control control control control control control control control control control control control control control control control control control control control control control control control control control control control control control control control control control control control control control control control control control control control control control control control control control control control control control control control control control control control control control control control control control control control control control control control control control control control control control control control control control control control control control control control control control control control control control control control control control control control control control control control control control control control control control control control control control control control control control control control control control control control control control control control control control control control control control control control control control control control control control control control control control control control control control control control control control control control					e er than nathaur northaust anni sair-maidhlinn jan-mar-paylan-filian-main en eilip e									
					:	İ										
					,											
		MILITARY DAVIS AND ADMINISTRATION OF THE STATE OF THE STATE OF THE STATE OF THE STATE OF THE STATE OF THE STATE OF THE STATE OF THE STATE OF THE STATE OF THE STATE OF THE STATE OF THE STATE OF THE STATE OF THE STATE OF THE STATE OF THE STATE OF THE STATE OF THE STATE OF THE STATE OF THE STATE OF THE STATE OF THE STATE OF THE STATE OF THE STATE OF THE STATE OF THE STATE OF THE STATE OF THE STATE OF THE STATE OF THE STATE OF THE STATE OF THE STATE OF THE STATE OF THE STATE OF THE STATE OF THE STATE OF THE STATE OF THE STATE OF THE STATE OF THE STATE OF THE STATE OF THE STATE OF THE STATE OF THE STATE OF THE STATE OF THE STATE OF THE STATE OF THE STATE OF THE STATE OF THE STATE OF THE STATE OF THE STATE OF THE STATE OF THE STATE OF THE STATE OF THE STATE OF THE STATE OF THE STATE OF THE STATE OF THE STATE OF THE STATE OF THE STATE OF THE STATE OF THE STATE OF THE STATE OF THE STATE OF THE STATE OF THE STATE OF THE STATE OF THE STATE OF THE STATE OF THE STATE OF THE STATE OF THE STATE OF THE STATE OF THE STATE OF THE STATE OF THE STATE OF THE STATE OF THE STATE OF THE STATE OF THE STATE OF THE STATE OF THE STATE OF THE STATE OF THE STATE OF THE STATE OF THE STATE OF THE STATE OF THE STATE OF THE STATE OF THE STATE OF THE STATE OF THE STATE OF THE STATE OF THE STATE OF THE STATE OF THE STATE OF THE STATE OF THE STATE OF THE STATE OF THE STATE OF THE STATE OF THE STATE OF THE STATE OF THE STATE OF THE STATE OF THE STATE OF THE STATE OF THE STATE OF THE STATE OF THE STATE OF THE STATE OF THE STATE OF THE STATE OF THE STATE OF THE STATE OF THE STATE OF THE STATE OF THE STATE OF THE STATE OF THE STATE OF THE STATE OF THE STATE OF THE STATE OF THE STATE OF THE STATE OF THE STATE OF THE STATE OF THE STATE OF THE STATE OF THE STATE OF THE STATE OF THE STATE OF THE STATE OF THE STATE OF THE STATE OF THE STATE OF THE STATE OF THE STATE OF THE STATE OF THE STATE OF THE STATE OF THE STATE OF THE STATE OF THE STATE OF THE STATE OF THE STATE OF THE STATE OF THE STATE OF THE STATE OF THE STATE OF THE STATE OF THE STATE OF THE STA	ļ													
		e para per ada tanta per ad tananti per tanta a				:		.								
						~~										
				-												
				.		-										
				-			V I ng genganggannitinnggannggangganggingsitninggann									
								\ \tag{ \tag{ \tag{ \tag{ \tag{ \tag{ \tag{ \tag{ \tag{ \tag{ \tag{ \tag{ \tag{ \tag{ \tag{ \tag{ \tag{ \tag{ \tag{ \tag{ \tag{ \tag{ \tag{ \tag{ \tag{ \tag{ \tag{ \tag{ \tag{ \tag{ \tag{ \tag{ \tag{ \tag{ \tag{ \tag{ \tag{ \tag{ \tag{ \tag{ \tag{ \tag{ \tag{ \tag{ \tag{ \tag{ \tag{ \tag{ \tag{ \tag{ \tag{ \tag{ \tag{ \tag{ \tag{ \tag{ \tag{ \tag{ \tag{ \tag{ \tag{ \tag{ \tag{ \tag{ \tag{ \tag{ \tag{ \tag{ \tag{ \tag{ \tag{ \tag{ \tag{ \tag{ \tag{ \tag{ \tag{ \tag{ \tag{ \tag{ \tag{ \tag{ \tag{ \tag{ \tag{ \tag{ \tag{ \tag{ \tag{ \tag{ \tag{ \tag{ \tag{ \tag{ \tag{ \tag{ \tag{ \tag{ \tag{ \tag{ \tag{ \tag{ \tag{ \tag{ \tag{ \tag{ \tag{ \tag{ \tag{ \tag{ \tag{ \tag{ \tag{ \tag{ \tag{ \tag{ \tag{ \tag{ \tag{ \tag{ \tag{ \tag{ \tag{ \tag{ \tag{ \tag{ \tag{ \tag{ \tag{ \tag{ \tag{ \tag{ \tag{ \tag{ \tag{ \tag{ \tag{ \tag{ \tag{ \tag{ \tag{ \tag{ \tag{ \tag{ \tag{ \tag{ \tag{ \tag{ \tag{ \tag{ \tag{ \tag{ \tag{ \tag{ \tag{ \tag{ \tag{ \tag{ \tag{ \tag{ \tag{ \tag{ \tag{ \tag{ \tag{ \tag{ \tag{ \tag{ \tag{ \tag{ \tag{ \tag{ \tag{ \tag{ \tag{ \tag{ \tag{ \tag{ \tag{ \tag{ \tag{ \tag{ \tag{ \tag{ \tag{ \tag{ \tag{ \tag{ \tag{ \tag{ \tag{ \tag{ \tag{ \tag{ \tag{ \tag{ \tag{ \tag{ \tag{ \tag{ \tag{ \tag{ \tag{ \tag{ \tag{ \tag{ \tag{ \tag{ \tag{ \tag{ \tag{ \tag{ \tag{ \tag{ \tag{ \tag{ \tag{ \tag{ \tag{ \tag{ \tag{ \tag{ \tag{ \tag{ \tag{ \tag{ \tag{ \tag{ \tag{ \tag{ \tag{ \tag{ \tag{ \tag{ \tag{ \tag{ \tag{ \tag{ \tag{ \tag{ \tag{ \tag{ \tag{ \tag{ \tag{ \tag{ \tag{ \tag{ \tag{ \tag{ \tag{ \tag{ \tag{ \tag{ \tag{ \tag{ \tag{ \tag{ \tag{ \tag{ \tag{ \tag{ \tag{ \tag{ \tag{ \tag{ \tag{ \tag{ \tag{ \tag{ \tag{ \tag{ \tag{ \tag{ \tag{ \} \tag{ \tag{ \tag{ \tag{ \tag{ \tag{ \tag{ \tag{ \tag{ \tag{ \tag{ \tag{ \tag{ \tag{ \tag{ \tag{ \tag{ \tag{ \tag{ \tag{ \tag{ \tag{ \tag{ \tag{ \tag{ \tag{ \tag{ \tag{ \tag{ \tag} \} \tag{								
				-	-											
~																
					*3											
	,															
	1		ti l	1	· .			The second second second second second second second second second second second second second second second second second second second second second second second second second second second second second second second second second second second second second second second second second second second second second second second second second second second second second second second second second second second second second second second second second second second second second second second second second second second second second second second second second second second second second second second second second second second second second second second second second second second second second second second second second second second second second second second second second second second second second second second second second second second second second second second second second second second second second second second second second second second second second second second second second second second second second second second second second second second second second second second second second second second second second second second second second second second second second second second second second second second second second second second second second second second second second second second second second second second second second second second second second second second second second second second second second second second second second second second second second second second second second second second second second second second second second second second second second second second second second second second second second second second second second second second second second second second second second second second second second second second second second second second second second second second second second second second second second second second second second second second second second secon								